2009 Report to the Joint Committee On Transportation Oversight

Table of Contents

In Compliance with Revised Statutes of Missouri 21.795 (<u>Paragraph</u> <u>Reference</u>)

Executive Summary

Statute

1.	Financial Statements	Paragraph (1) (a)-(c)
	A. Combined Financial Statements and Schedules	
	with Independent Auditor's Report	D 1 (4) (1)
	B. Total State & Federal Revenue as proposed in 1992 Plan	Paragraph (1) (d)
2.	Program Changes	Paragraph (2)
_,	A. Criteria of Prioritization of Projects	1 m ug up (2)
	B. Projects in the 2009-2013 Highway & Bridge Construct	ion
	Schedule that have been Reprioritized	
	C. Projects Added to the 2009-2013 STIP in FY 2009 or in	the
	2010-2014 Highway and Bridge Construction Schedule	
3.	Forecast of Planned Expenditures	Paragraph (3)
	A. Detailed Work Plan for Five Years (Statewide	6 1 ()
	Transportation Improvement Program)	
	1. Highways and Bridge Construction Schedule	
	2. Other Transportation Modes	
	B. Proposed Allocation of Expenditures for remainder of 1992 Plan	
4.	Schedule of Funds Expended by Project for Construction Work in Progress FY 2009	Paragraph (4)
5 - 6.	Program Estimates Compared to Costs of Projects Completed in 2009	Paragraph (5) & (6)
7.	Recommendations for Statutory or Regulatory Changes	Paragraph (7)
8.	Expenditures by Source of Funds by District	Paragraph (8)
9.	Design-Build Projects Progress	In Compliance with Revised Statutes of Missouri 227.107 Paragraph (16)

Missouri Revised Statutes

Chapter 21 General Assembly Section 21.795

Joint committee on transportation oversight, members, quorum--report, when, contents--meetings, examination of reports, records required to be submitted.

- 21.795. 1. There is established a permanent joint committee of the general assembly to be known as the "Joint Committee on Transportation Oversight" to be composed of seven members of the standing transportation committees of both the senate and the house of representatives and three nonvoting ex officio members. Of the fourteen members to be appointed to the joint committee, the seven senate members of the joint committee shall be appointed by the president pro tem of the senate and minority leader of the senate and the seven house members shall be appointed by the speaker of the house of representatives and the minority floor leader of the house of representatives. No major party shall be represented by more than four members from the house of representatives nor more than four members from the senate. The ex officio members shall be the state auditor, the director of the oversight division of the committee on legislative research, and the commissioner of the office of administration or the designee of such auditor, director or commissioner. The joint committee shall be chaired jointly by both chairs of the senate and house transportation committees. A majority of the committee shall constitute a quorum, but the concurrence of a majority of the members, other than the ex officio members, shall be required for the determination of any matter within the committee's duties.
- 2. The transportation inspector general shall be appointed by majority vote of a group consisting of the speaker of the house of representatives, the minority floor leader of the house of representatives, the president pro tempore of the senate, and the minority floor leader of the senate. It shall be the duty of the inspector general to serve as the executive director of the joint committee on transportation oversight. The compensation of the inspector general and other personnel shall be paid from the joint contingent fund or jointly from the senate and house contingent funds until an appropriation is made therefor. No funds from highway user fees or other funds allocated for the operation of the department of transportation shall be used for the compensation of the inspector general and his or her staff. The joint committee inspector general initially appointed pursuant to this section shall take office January 1, 2004, for a term ending June 30, 2005. Subsequent joint committee on transportation oversight directors shall be appointed for

five year terms, beginning July 1, 2005. Any joint committee on transportation oversight inspector general whose term is expiring shall be eligible for reappointment. The inspector general of the joint committee on transportation oversight shall:

- (1) Be qualified by training or experience in transportation policy, management of transportation organizations, accounting, auditing, financial analysis, law, management analysis, or public administration;
- (2) Report to and be under the general supervision of the joint committee. The joint committee on transportation oversight shall by a majority vote, direct the inspector general to perform specific investigations, reviews, audits, or other studies of the state department of transportation, in which instance the director shall report the findings and recommendations directly to the joint committee on transportation oversight. All investigations, reviews, audits, or other studies performed by the director shall be conducted so that the general assembly can procure information to assist it in formulating transportation legislation and policy for this state;
- (3) Receive and process citizen complaints relating to transportation issues. The inspector general shall, when necessary, submit a written complaint report to the joint committee on transportation oversight and the highways and transportation commission. The complaint report shall contain the date, time, nature of the complaint, and any immediate facts and circumstances surrounding the initial report of the complaint. The inspector general shall investigate a citizen complaint if he or she is directed to do so by a majority of the joint committee on transportation oversight;
- (4) Investigate complaints from current and former employees of the department of transportation if the inspector general receives information from an employee which shows:
 - (a) The department is violating a law, rule, or regulation;
 - (b) Gross mismanagement by department officers;
 - (c) Waste of funds by the department;
- (d) That the department is engaging in activities which pose a danger to public health and safety;
- (5) Maintain confidentiality with respect to all matters and the identities of the complainants or witnesses coming before the inspector general except insofar as disclosures may be necessary to enable the inspector general to carry out duties and to support recommendations;
- (6) Maintain records of all investigations conducted, including any record or document or thing, any summary, writing, complaint, data of any kind, tape or video recordings, electronic transmissions, e-mail, or other paper or electronic documents,

records, reports, digital recordings, photographs, software programs and software, expense accounts, phone logs, diaries, travel logs, or other things, including originals or copies of any of the above. Records of investigations by the inspector general shall be an "investigative report" of law enforcement agency pursuant to the provisions of section 610.100, RSMo. As provided in such section, such records shall be a closed record until the investigation becomes inactive. If the inspector general refers a violation of law to the appropriate prosecuting attorney or the attorney general, such records shall be transmitted with the referral. If the inspector general finds no violation of law or determines not to refer the subject of the investigation to the appropriate prosecuting attorney or the attorney general regarding matters referred to the appropriate prosecuting attorney or the attorney general and the statute of limitations expires without any action being filed, the record shall remain closed. As provided in section 610.100, RSMo, any person may bring an action pursuant to this section in the circuit court having jurisdiction to authorize disclosure of information in the records of the inspector general which would otherwise be closed pursuant to this section. Any disclosure of records by the inspector general in violation of this section shall be grounds for a suit brought by any individual, person, or corporation to recover damages, and upon award to the plaintiff reasonable attorney's fees.

- 3. The department of transportation shall submit a written report prior to November tenth of each year to the governor, lieutenant governor, and every member of the senate and house of representatives. The report shall be posted to the department's Internet website so that general assembly members may elect to access a copy of the report electronically. The written report shall contain the following:
- (1) A comprehensive financial report of all funds for the preceding state fiscal year which shall include a report by independent certified public accountants, selected by the commissioner of the office of administration, attesting that the financial statements present fairly the financial position of the department in conformity with generally accepted government accounting principles. This report shall include amounts of:
- (a) State revenues by sources, including all new state revenue derived from highway users which results from action of the general assembly or voter-approved measures taken after August 28, 2003, and projects funded in whole or in part from such new state revenue, and amounts of federal revenues by source;
 - (b) Any other revenues available to the department by source;
- (c) Funds appropriated, the amount the department has budgeted and expended for the following: contracts, right-of-way purchases, preliminary and construction engineering, maintenance operations and administration;
- (d) Total state and federal revenue compared to the revenue estimate in the fifteen-year highway plan as adopted in 1992.

All expenditures made by, or on behalf of, the department for personal services including fringe benefits, all categories of expense and equipment, real estate and capital improvements shall be assigned to the categories listed in this subdivision in conformity with generally accepted government accounting principles;

- (2) A detailed explanation of the methods or criteria employed to select construction projects, including a listing of any new or reprioritized projects not mentioned in a previous report, and an explanation as to how the new or reprioritized projects meet the selection methods or criteria;
- (3) The proposed allocation and expenditure of moneys and the proposed work plan for the current fiscal year, at least the next four years, and for any period of time expressed in any public transportation plan approved by either the general assembly or by the voters of Missouri. This proposed allocation and expenditure of moneys shall include the amounts of proposed allocation and expenditure of moneys in each of the categories listed in subdivision (1) of this subsection;
- (4) The amounts which were planned, estimated and expended for projects in the state highway and bridge construction program or any other projects relating to other modes of transportation in the preceding state fiscal year and amounts which have been planned, estimated or expended by project for construction work in progress;
- (5) The current status as to completion, by project, of the fifteen-year road and bridge program adopted in 1992. The first written report submitted pursuant to this section shall include the original cost estimate, updated estimate and final completed cost by project. Each written report submitted thereafter shall include the cost estimate at the time the project was placed on the most recent five-year highway and bridge construction plan and the final completed cost by project;
- (6) The reasons for cost increases or decreases exceeding five million dollars or ten percent relative to cost estimates and final completed costs for projects in the state highway and bridge construction program or any other projects relating to other modes of transportation completed in the preceding state fiscal year. Cost increases or decreases shall be determined by comparing the cost estimate at the time the project was placed on the most recent five-year highway and bridge construction plan and the final completed cost by project. The reasons shall include the amounts resulting from inflation, department-wide design changes, changes in project scope, federal mandates, or other factors;
- (7) Specific recommendations for any statutory or regulatory changes necessary for the efficient and effective operation of the department;
- (8) An accounting of the total amount of state, federal and earmarked federal highway funds expended in each district of the department of transportation; and

- (9) Any further information specifically requested by the joint committee on transportation oversight.
- 4. Prior to December first of each year, the committee shall hold an annual meeting and call before its members, officials or employees of the state highways and transportation commission or department of transportation, as determined by the committee, for the sole purpose of receiving and examining the report required pursuant to subsection 3 of this section. The joint committee may also call before its members at the annual meeting, the inspector general of the joint committee on transportation oversight for purposes authorized in this section. The committee shall not have the power to modify projects or priorities of the state highways and transportation commission or department of transportation. The committee may make recommendations to the state highways and transportation commission or the department of transportation. Disposition of those recommendations shall be reported by the commission or the department to the joint committee on transportation oversight.
- 5. In addition to the annual meeting required by subsection 4 of this section, the committee shall meet two times each year. The co-chairs of the committee shall establish an agenda for each meeting that may include, but not be limited to, the following items to be discussed with the committee members throughout the year during the scheduled meeting:
 - (1) Presentation of a prioritized plan for all modes of transportation;
- (2) Discussion of department efficiencies and expenditure of cost-savings within the department;
- (3) Presentation of a status report on department of transportation revenues and expenditures, including a detailed summary of projects funded by new state revenue as provided in paragraph (a) of subdivision (1) of subsection 3 of this section;
 - (4) Review of any report from the joint committee inspector general; and
- (5) Implementation of any actions as may be deemed necessary by the committee as authorized by law.

The co-chairs of the committee may call special meetings of the committee with ten days' notice to the members of the committee, the director of the department of transportation, and the department of transportation.

6. The committee shall submit records of its meetings to the secretary of the senate and the chief clerk of the house of representatives in accordance with sections 610.020 and 610.023, RSMo.

(L. 1998 H.B. 1681 & 1342 merged with S.B. 883, L. 2003 HB 668)

Financial Statements RSMo 21.795.3

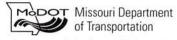
The information in this section is in accordance with the following section of the reporting statute. "3. The department of transportation shall submit a written report prior to November tenth of each year to the governor, lieutenant governor, and every member of the senate and house of representatives. The report shall be posted to the department's Internet website so that general assembly members may elect to access a copy of the report electronically. The written report shall contain the following:

- (1) A comprehensive financial report of all funds for the preceding state fiscal year which shall include a report by independent certified public accountants, selected by the commissioner of the office of administration, attesting that the financial statements present fairly the financial position of the department in conformity with generally accepted government accounting principles. This report shall include amounts of:
- (a) State revenues by sources, including all new state revenue derived from highway users which results from action of the general assembly or voterapproved measures taken after August 28, 2003, and projects funded in whole or in part from such new state revenue, and amounts of federal revenues by source;
- (b) Any other revenues available to the department by source;
- (c) Funds appropriated, the amount the department has budgeted and expended for the following: contracts, right-of-way purchases, preliminary and construction engineering, maintenance operations and administration;
- (d) Total state and federal revenue compared to the revenue estimate in the fifteen-year highway plan as adopted in 1992. All expenditures made by, or on behalf of, the department for personal services including fringe benefits, all categories of expense and equipment, real estate and capital improvements shall be assigned to the categories listed in this subdivision in conformity with generally accepted government accounting principles; ..." Section 21.795.3(1), RSMo Supp. 2002 (L. 2003 TAFP HB 668).

As part of the annual report legislation, MoDOT is required to have its financial data audited by independent certified public accountants. MoDOT retained BKD, LLP, who audited the department's financial statements for the fiscal year ended June 30, 2009.


The audit encompasses the financial operations of the \$2.65 billion dollar agency. The agency is responsible for building and maintaining the 33,676-mile state highway system, as well as for planning and distributing funds for the state's aviation, waterways, railroads and transit needs. MoDOT has facilities in every county in the state and has over 6,400 employees providing services to the citizens of Missouri.

As with last year's report, the fiscal year 2009 auditor's report contains the unqualified opinion of the auditors that the combined financial statements present fairly, in all material respects, the financial position of the department and the results of its operations and cash flows, in conformity with accounting principles generally accepted in the United States.



An agency of the State of Missouri

ANALA Report For the fiscal year ended June 30, 2009



Comprehensive Annual Financial Report

for the fiscal year ended June 30, 2009

Prepared by the Controller's Division under the direction of Roberta Broeker, CPA, Chief Financial Officer and Debbie Rickard, CPA, Controller

Missouri Department of Transportation 105 West Capitol Avenue Jefferson City, MO 65102 (573) 751-2551



an agency of the State of Missouri

Table of Contents

	Page
Introductory Section	
Letter of Transmittal	7
Principal Officials	11
Organizational Chart	12
Financial Section	
Independent Accountants' Report on Financial Statements and Supplementary Information	15
Management's Discussion and Analysis	17
Basic Financial Statements	
Government-wide Financial Statements	
Statements of Net Assets	32
Statements of Activities	33
Fund Financial Statements	
Governmental Funds	
Balance Sheets	36
Reconciliation of the Governmental Funds Balance Sheets to the Statements of Net Assets	39
Statements of Revenues, Expenditures and Changes in Fund Balances	40
Reconciliation of the Governmental Funds Statements of Revenues, Expenditures, and Changes in Fund Balances to the Statements of Activities	43
Proprietary Funds	
Statements of Net Assets	44
Statements of Revenues, Expenses, and Changes in Net Assets	45
Statements of Cash Flows	46
Fiduciary Funds	
Statements of Assets and Liabilities	47
Notes to the Financial Statements	49
Required Supplementary Information	
Budgetary Comparison Schedules – State Highways and Transportation Department Fund	76
Budgetary Comparison Schedules – State Road Fund	77
Budgetary Comparison Schedule – Federal Stimulus Fund	78
Budget Basis to GAAP Reconciliations and Disclosure	79
Schedule of Funding Progress – Other Post-Employment Benefits	80
Combining Financial Statements	
Nonmajor Governmental Funds	
Combining Balance Sheets	82
Combining Statements of Revenues, Expenditures, and Changes in Fund Balances	84
Proprietary Funds – Internal Service	
Combining Statements of Net Assets	88
Combining Statements of Revenues, Expenses, and Changes in Net Assets	89
Combining Statements of Cash Flows	90

Table of Contents

(continued)

	Page
Fiduciary Funds – Agency	
Combining Statements of Assets and Liabilities	93
Combining Statements of Changes in Assets and Liabilities	94
Budgetary Comparison Schedules and Reconciliations – Debt Service and Nonmajor	
Governmental Funds	97
Statistical Section	
Financial Trends	
Net Assets – Government-wide	113
Changes in Net Assets – Government-wide	114
Changes in Fund Balances – Governmental Funds	116
Fund Balances – Governmental Funds	118
Expenditures of Federal Awards	119
Revenue Capacity	
Revenue Base – State Motor Fuel Taxes	120
Revenue Rates – State Motor Fuel Taxes	121
Principal Revenue Suppliers – State Motor Fuel Taxes	122
Debt Capacity	
Legal Debt Limitations	123
Ratios of Outstanding Debt	124
Pledged Revenue Coverage Related to Revenue Bonds	126
Demographic and Economic Information	
Population, Personal Income, and Unemployment Rate	127
Employment Sectors	128
Licensed Drivers with Population Data	129
Vehicle Registrations with Fuel Tax Receipts	130
Operating Information	
Demand and Level of Service Indicators	131
Capital Asset Indicators	134
Employee Full-Time Equivalents	136
Other Information	
Independent Accountants' Report on Internal Control Over Financial Reporting and on Compliance and Other Matters Based on an Audit of the Financial Statements Performed in Accordance with Government Auditing Standards	139



This page intentionally left blank

Introductory Section



This page intentionally left blank

Missouri Department of Transportation



105 West Capitol Avenue P.O. Box 270 Jefferson City, MO 65102 (573) 751-2551 Fax (573) 751-6555 www.modot.org

Pete K. Rahn, Director

September 30, 2009

The Honorable Jay Nixon, Governor
Members of the Missouri Legislature
Members of the Missouri Highways and Transportation Commission
Citizens of the State of Missouri

The Missouri Department of Transportation (MoDOT or the Department) is pleased to submit the Comprehensive Annual Financial Report (CAFR) of the Department for the fiscal year ended June 30, 2009.

Revised Statutes of Missouri, Section 21.795, require the Department, an agency of the State of Missouri, to have an annual financial report audit performed by independent certified public accountants. In fulfillment of this requirement, as well as bond requirements, the Department prepared this CAFR and contracted with the independent auditing firm of BKD. LLP to audit the financial statements.

The objective of the independent audit is to provide a reasonable assurance the financial statements are free from material misstatement. The independent audit involved examining, on a test basis, evidence supporting the amounts and disclosures in the financial statements, assessing the accounting principles used and significant estimates made by management, and evaluating the overall financial statement presentation. The independent auditors concluded, based upon the audit, that there was a reasonable basis for rendering an unqualified opinion and that the Department's financial statements for the fiscal year ended June 30, 2009, are fairly presented, in all material respects, in conformity with accounting principles generally accepted in the United States of America (GAAP). Their report is presented as the first component in the financial section of this report.

GAAP requires management provide a narrative introduction, overview, and analysis to accompany the basic financial statements in the form of Management's Discussion and Analysis. This letter of transmittal is designed to complement Management's Discussion and Analysis, which can be found immediately following the report of the independent auditors, and should be read in conjunction with it.

The CAFR includes all funds from which MoDOT spends, with only MoDOT appropriations reported for the Missouri General Fund. These funds are used to record the financial activities of the Department. Responsibility for both the accuracy of the data and the completeness and fairness of the presentation, including all disclosures, rests with the Department.

To provide a reasonable basis for making these representations, the Department has established a comprehensive internal control framework designed to protect the Department's assets from loss, theft, or misuse and to compile reliable information for the preparation of the financial statements in conformity with GAAP. The Department's internal control includes both automated controls, which are an integral component of the financial accounting system, and comprehensive policies and procedures. In addition, the Department's Audits and Investigations Unit is an independent audit unit that performs operational audits of the various districts, divisions, and units of the Department.

Because the cost of internal controls should not outweigh their benefits, the Department's comprehensive framework of internal control has been designed to provide reasonable rather than absolute assurance that the financial statements are free from material misstatements.

The Honorable Jay Nixon, Governor Members of the Missouri Legislature Members of the Missouri Highways and Transportation Commission Citizens of the State of Missouri

To the best of our knowledge and belief, this financial report is complete and reliable in all material respects and is reported in a manner designed to present fairly the financial position and results of operations of the various funds. All disclosures necessary to enable the reader to gain an understanding of the Department's financial activities have been included.

Profile of the Department

MoDOT works to provide a world-class transportation experience that delights our customers and promotes a prosperous Missouri. The Department is responsible for designing, building, operating, and maintaining Missouri's transportation system - the seventh largest in the United States with more than 33,000 miles of highway and 10,000 bridges. The Department also works to improve airports, river ports, railroads, public transit systems, and pedestrian and bicycle travel.

In 1979 voters of the State passed a constitutional amendment merging the State Highway Department with the Department of Transportation, becoming the Missouri Highways and Transportation Department. In 1996 the Missouri Highways and Transportation Department became the Missouri Department of Transportation by legislative action. The Missouri Highways and Transportation Commission (MHTC or Commission), a six-member bipartisan board, governs the Department. Commission members are appointed by the governor and are confirmed by the Missouri Senate. No more than three commission members may be of the same political party. The Commission appoints MoDOT's director.

The Commission is responsible for the annual update of the Department's five-year Statewide Transportation Improvement Program (STIP) and awards contracts each month for highway projects. The Commission has authority to issue state road bonds secured by highway revenue.

As shown on the organizational chart following this letter, the Department is organized in three operating wheels.

- The System Delivery Wheel includes Program Delivery, System Management, Multimodal Operations, and MoDOT's ten districts. This wheel is responsible for design and construction of new highways and facilities; external civil rights; the five-year STIP; maintenance and safety of the existing highway system; motor vehicle regulations including registration and other licenses, taxes, and fees; and all other modes of transportation.
- The Organizational Support Wheel is responsible for community relations, governmental relations, legal counsel, audits and investigations, and the overall results of the organization to ensure the Department is accountable to taxpayers.
- The System Facilitation Wheel provides support to the Department's districts, divisions, and units, including
 personnel, workforce diversity, budget and finance, accounting, general services, risk management and employee
 benefits, and information systems.

Budgetary Controls

The Commission approves the appropriation request submitted to the State Legislature for all governmental funds reported by MoDOT. The request is developed with input from the districts and central office divisions and units. The legal authority of the State Road Fund budget and amendments is the Commission. The legal authority for all other funds rests with the Legislature, with action on appropriation requests in January through May for the subsequent year's appropriations.

The Department relies on the statewide accounting system to control total expenditures by appropriation, utilizing features in the system to ensure budgetary compliance. Management control reports are used to monitor spending by program, division, or appropriation.

8 Introductory Section

The Honorable Jay Nixon, Governor Members of the Missouri Legislature Members of the Missouri Highways and Transportation Commission Citizens of the State of Missouri

Missouri Economy

Overall manufacturing employment in the state continues to decline. Missouri's unemployment rate is high by historical standards and has been increasing throughout most of 2009. Additionally, Missouri's unemployment rate tends to follow the national rate, and the national rate is expected to rise above 10 percent. Personal income in Missouri continues to grow; however, adverse broader economic conditions have slowed its growth.

MoDOT has significantly contributed to the state in the areas of job creation, personal income growth, and new value added to the economy. An analysis of the 2009-2013 STIP estimates that, on average, each year the plan creates 8,434 additional jobs paying an average wage of \$29,373 per job, \$319.4 million in new personal income annually, and \$595.7 million in new value added to the economy annually.

However, the future state of transportation funding is uncertain. Increased corporate average fuel economy standards (CAFE) and rising transportation costs have a combined effect of lowering gas tax collections. The Department's state fuel tax receipts for fiscal year 2009 fell due to lower vehicle miles traveled, which was a result of rising transportation costs and adverse economic conditions. Sales tax receipts declined sharply due to tighter credit standards, high unemployment, lower personal income growth, and weak consumer outlook.

Federal funds are also uncertain. On August 10, 2005, President Bush signed the Safe, Accountable, Flexible, Efficient Transportation Equity Act: a Legacy for Users (SAFETEA-LU), a multi-year transportation funding bill. This national highway act expires September 30, 2009 and no action has been taken to approve the next authorization act. Current discussions include a possible extension of the current highway act for up to 18 months. In September 2008, Congress, working in conjunction with the President, transferred over \$8.0 billion of federal funds from the General Fund to the Federal Highway Trust Fund to maintain adequate funding to the states. A second transfer of \$7.0 billion was required in August 2009 to maintain solvency.

Construction

As of December 2008, more than 83 percent of Missouri's major highway system roadways are in good or better condition, a 76 percent improvement in the last four years, resulting from the Department's unprecedented amount of work. As of June 2009, customer satisfaction with MoDOT has risen to 85 percent from 68 percent in 2003, of which 24 percent are very satisfied compared to 5 percent in 2003. During 2009, the Department awarded 492 new contracts for transportation projects, including highway and bridge projects totaling \$1.4 billion. This compares to \$915.2 million and \$1.1 billion in 2008 and 2007, respectively. The construction programs have been possible due to Missouri voters approving Constitutional Amendment 3 in 2004, as well as the American Recovery and Reinvestment Act. The amendment provides additional revenue by directing motor vehicle sales and use taxes that formerly were deposited in the State's General Revenue Fund to transportation. The revenues are used to repay bonds the Department has issued. In addition, during 2009 the Commission issued \$142.7 million in federal reimbursement bonds, compared to \$526.8 million and \$800.0 million in state revenue bonds in 2008 and 2007, respectively, to fund new construction.

During 2009, the Department launched the Safe and Sound Bridge Improvement Program, which will replace or rehabilitate 802 of the State's worst bridges. A design-build contract was awarded for 554 of these bridges. The remaining 248 are being awarded using a modified design-bid-build format. There were 110 projects awarded as of June 30, 2009, and 90 are completed and reopened to traffic.

The President signed into law the American Recovery and Reinvestment Act (ARRA) in February 2009. This \$787.0 billion act is intended to stimulate the economy and provide jobs to the American public. ARRA provided \$48.0 billion for transportation projects, with \$788.0 million allocated to Missouri. As of June 30, 2009, the Department has obligated \$321.0 million of the \$525.0 million allocated for the right of way and construction program, and has awarded 103 projects totaling \$208.5 million. The remaining ARRA funds include allocations of \$151.0 million for multimodal projects, \$19.0 million for transportation enhancements, such as a new welcome center, and \$93.0 million for large urban areas.

Introductory Section 9

The Honorable Jay Nixon, Governor Members of the Missouri Legislature Members of the Missouri Highways and Transportation Commission Citizens of the State of Missouri

Long-term financial planning

The Department's 2010 budget, with amendment requests, includes approximately \$1.1 billion in bonds. The Commission, taking advantage of historically low interest rates, has approved accelerating bond issuances originally planned for 2011. Projections beyond the 2010 budget do not include any bond issuances.

The 2010 – 2014 STIP, approved by the Commission in July, includes \$1.4 billion for highway and bridge right of way and construction awards in 2010. Beginning in 2011, an average of only \$524.5 million is available each year for right of way and construction. The Department's 2011 appropriations request approved by the Commission reflects decreased total expenditures of \$245.4 million compared to the current 2010 budget.

Recognizing the impact of transportation on Missourians' quality of life, the Department has developed a plan of action – *A Conversation for Moving Missouri Forward*. The initiative identifies transportation options needed to make Missouri roads safer, create jobs, and improve the quality of life in Missouri. MoDOT has taken the first step in identifying the State's most critical transportation needs. Officials are meeting with community leaders and citizens throughout the State to address top priorities and having *A Conversation for Moving Missouri Forward*.

Other Information

The Department is required to undergo an annual Single Audit in accordance with the provisions of the Single Audit Act Amendments of 1996 and the U.S. Office of Management and Budget Circular A-133, "Audits of States, Local Governments, and Non-Profit Organizations." The Department's information will be included in the State of Missouri's Single Audit for the fiscal year ended June 30, 2009.

Acknowledgements

This CAFR is published to demonstrate our intention to maintain the highest quality standards of public accountability. This report could not have been published without the dedicated efforts of MoDOT employees. The commitment, professionalism, and dedicated efforts of the Controller's Division staff contributed significantly to the timely preparation of the 2009 report.

Respectfully submitted.

Pete Rahn Director Roberta Broeker, CPA Chief Financial Officer

Roberto Brocker

Principal Officials

as of September 30, 2009

С							

David A. Gach Chairman Rudolph E. Farber Vice Chairman Duane S. Michie Member Grace M. Nichols Member Lloyd J. Carmichael Member Stephen R. Miller Member Pam Harlan Secretary

Director's Office

Pete K. Rahn Director Chief Engineer Kevin Keith Roberta Broeker Chief Financial Officer

System Delivery Team

Director of Program Delivery **Dave Nichols** Dennis Heckman State Bridge Engineer State Construction and Materials Engineer Dave Ahlvers Kathy Harvey State Design Engineer Lester Woods External Civil Rights Director Right of Way Director Kelly Lucas Transportation Planning Director Machelle Watkins Don Hillis **Director of System Management** Highway Safety Director Leanna Depue Jim Carney State Maintenance Engineer

Jan Skouby Motor Carrier Services Director Eileen Rackers State Traffic Engineer Brian Weiler **Multimodal Operations Director**

Organizational Support Team

Chief Counsel Rich Tiemeyer Bill Rogers Director of Audits and Investigations Jay Wunderlich Governmental Relations Director Shane Peck Community Relations Director Mara Campbell Organizational Results Director

System Facilitation Team

Debbie Rickard Controller Rudy Nickens **Equal Opportunity and Diversity Director** Beth Ring General Services Director

Micki Knudsen Human Resources Director Mike Miller Information Systems Director Brenda Morris Resource Management Director

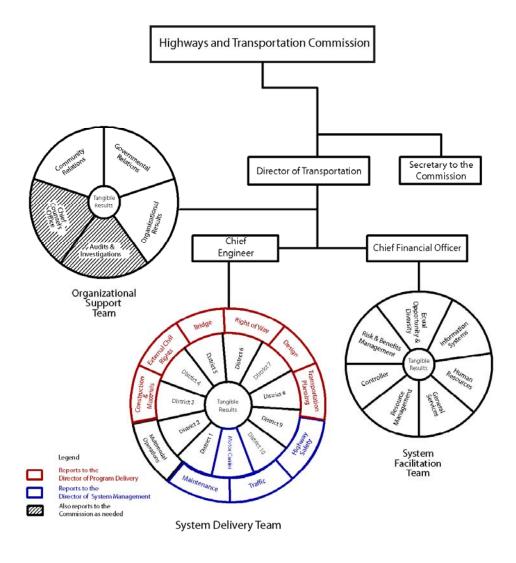
Jeff Padgett Risk and Benefits Management Director

Districts

Don Wichern District 1 Engineer Dan Niec District 2 Engineer Paula Gough District 3 Engineer Beth Wright District 4 Engineer Roger Schwartze District 5 Engineer Ed Hassinger District 6 Engineer Rebecca Baltz District 7 Engineer Kirk Juranas District 8 Engineer Tom Stehn District 9 Engineer Mark Shelton District 10 Engineer

Introductory Section 11

Organizational Chart June 30, 2009



12 Introductory Section



This page intentionally left blank



Independent Accountants' Report on Financial Statements and Supplementary Information

Missouri Highways and Transportation Commission Missouri Department of Transportation Jefferson City, Missouri

We have audited the accompanying financial statements of the governmental activities, each major fund and the aggregate remaining fund information of the Missouri Department of Transportation (Department) as of and for the years ended June 30, 2009 and 2008, which collectively comprise the Department's basic financial statements as listed in the table of contents. These financial statements are the responsibility of the Department's management. Our responsibility is to express opinions on these financial statements based on our audit.

We conducted our audits in accordance with auditing standards generally accepted in the United States of America and the standards applicable to financial audits contained in *Government Auditing Standards*, issued by the Comptroller General of the United States. Those standards require that we plan and perform the audits to obtain reasonable assurance about whether the financial statements are free of material misstatement. An audit includes examining, on a test basis, evidence supporting the amounts and disclosures in the financial statements. An audit also includes assessing the accounting principles used and significant estimates made by management, as well as evaluating the overall financial statement presentation. We believe that our audits provide a reasonable basis for our opinions.

As discussed in *Note 1*, the financial statements of the Missouri Department of Transportation are intended to present the financial position, the changes in financial position and cash flows, where applicable, of only that portion of the governmental activities, each major fund and the aggregate remaining fund information of the State of Missouri that is attributable to the transactions of the Department. They do not purport to, and do not, present fairly the financial position of the State of Missouri as of June 30, 2009 and 2008, and the changes in its financial position and cash flows, where applicable for the years then ended in conformity with accounting principles generally accepted in the United States of America.

In our opinion, the financial statements referred to above present fairly, in all material respects, the respective financial position of the governmental activities, each major fund, and the aggregate remaining fund information of the Missouri Department of Transportation as of June 30, 2009 and 2008, and the respective changes in financial position and cash flows, where applicable, thereof for the years then ended in conformity with accounting principles generally accepted in the United States of America.



Missouri Highways and Transportation Commission Missouri Department of Transportation Page 2

In accordance with *Government Auditing Standards*, we have also issued our report dated September 24, 2009 on our consideration of the Department's internal control over financial reporting and our tests of its compliance with certain provisions of laws, regulations, contracts and grant agreements and other matters. The purpose of that report is to describe the scope of our testing of internal control over financial reporting and compliance and the results of that testing, and not to provide an opinion on the internal control over financial reporting or on compliance. That report is an integral part of an audit performed in accordance with *Government Auditing Standards* and should be considered in assessing the results of our audit.

The accompanying management's discussion and analysis, budgetary information and schedule of funding progress as listed in the table of contents are not a required part of the basic financial statements but are supplementary information required by the Governmental Accounting Standards Board. We have applied certain limited procedures, which consisted principally of inquiries of management regarding the methods of measurement and presentation of the required supplementary information. However, we did not audit the information and express no opinion on it.

Our audits were conducted for the purpose of forming opinions on the financial statements that collectively comprise the Department's basic financial statements. The accompanying supplementary information as listed in the table of contents is presented for purposes of additional analysis and is not a required part of the basic financial statements. Such information has been subjected to the auditing procedures applied in the audits of the basic financial statements and, in our opinion, is fairly stated, in all material respects, in relation to the basic financial statements taken as a whole.

The introductory and statistical sections listed in the table of contents have not been subjected to the auditing procedures applied by us in the audit of the basic financial statements and, accordingly, we express no opinion on them.

BKD, LLP

September 24, 2009

Management's Discussion and Analysis

Management's Discussion and Analysis

The following section of our annual financial report presents our discussion and analysis of the Department's (or MoDOT's) financial performance during the year. It is intended to assist you in understanding how the various statements relate to each other and provide an objective and easily readable analysis of the Department's financial activities based on currently known facts, decisions, and conditions. We encourage readers to consider the information presented here in conjunction with the letter of transmittal included in the introductory section and information presented in the Department's financial statements and notes, which follow this section.

FINANCIAL HIGHLIGHTS

Government-wide Highlights

- The net assets of the Department at the close of the fiscal year were \$25.1 billion, compared to \$25.0 billion at 2008. Of this amount, \$0.6 billion represents the amount available for highways and transportation uses, compared to \$1.0 billion in 2008. This represents a 40.0 percent decrease in the amount available for highways and transportation uses from 2008 compared to a 37.4 percent increase in 2008 from 2007.
- The Department's capital assets totaled \$26.9 billion and \$26.4 billion for fiscal year 2009 and 2008, respectively. This represents a 2.1 percent increase compared to a 1.5 percent increase in 2008 from 2007. Capital assets comprise 96.1 percent of the total noncurrent assets at June 30, 2009 and 2008, respectively. The Department's investment in capital assets, net of related debt, is \$24.5 billion compared to \$23.9 billion in 2008.
- Non-current liabilities of the Department total \$2.5 billion at June 30, 2009 and 2008. This compares to an increase of \$513.0 million in non-current liabilities in 2008 from 2007.

Fund Highlights

- As of the close of the fiscal year, the Department's *governmental funds* reported combined ending fund balances of \$768.5 million, compared to \$1.1 billion in 2008, a 30.1 percent decrease from the prior fiscal year. This is primarily due to increased capital outlays for construction expenditures and a decrease in bond proceeds.
- Approximately 81.9 percent of the Department's governmental fund balances, or \$629.4 million, are available for spending at the Department's discretion in accordance with the purpose of the funds, compared to 90.9 percent, or \$1.0 billion, in 2008.
 - The remaining fund balances are reserved for specific purposes. The total reserved fund balance is \$139.1 million, as compared to \$122.6 million in 2008.
- The proprietary funds reported combined net assets of \$15.2 million at the close of the fiscal year, an increase of \$4.0 million from the previous year's \$11.2 million. This increase is primarily the result of a planned increase in self-insurance premiums charged to the governmental funds. Premiums were decreased in prior years to utilize available balances in the proprietary funds. Restricted investments at the close of both years totaled \$0.3 million, resulting in unrestricted net assets of \$14.9 million and \$10.9 million for fiscal years 2009 and 2008, respectively.

OVERVIEW OF THE FINANCIAL STATEMENTS

This discussion and analysis is an introduction to the Department's basic financial statements, which includes three components: (1) **government-wide financial statements**, (2) **fund financial statements**, and (3) **notes to the financial statements**. This section also contains required supplementary information and combining financial statements.

Government-wide Financial Statements (Reporting the Department as a Whole)

The government-wide financial statements are designed to provide readers an overall picture of the Department's financial position. The statements provide both current and noncurrent information about the Department's financial status, which assist the reader in assessing the Department's economic condition at the end of the fiscal year. These statements are prepared using the economic resources measurement focus and the accrual basis of accounting, which are similar to methods followed by most private-sector businesses. These statements take into account all of the current year's revenues and expenses, even if the related cash has not been received or paid. The government-wide financial statements include two statements: the Statements of Net Assets and the Statements of Activities. These statements take a much longer view of the Department's finances than do the fund-level statements.

- The Statements of Net Assets combine and consolidate all of the Department's assets and liabilities, except fiduciary funds, with the difference between the two reported as "net assets". This includes current financial resources, capital assets and long-term obligations. Over time, increases or decreases in the net assets indicate whether the Department's financial health is improving or deteriorating, respectively. Fiduciary fund resources are not reported, as they are not available to support Department programs.
- The Statements of Activities present information showing how the Department's net assets changed during the fiscal year. The Department reports changes in net assets as soon as the event giving rise to the change occurs, regardless of the timing of the related cash flows. Thus revenues and expenses are reported in the statements for some items that will result in cash flows in future fiscal periods (e.g., uncollected taxes and earned but unused compensated absences).

The Department's basic services are reported as governmental activities, including administration, fleet, facilities, and information systems, maintenance, construction, other modal systems, and other activities. Taxes, fees, and federal grants finance most of these activities.

This report includes two schedules that reconcile the amounts reported on the governmental fund financial statements (prepared using the modified accrual basis of accounting and current financial resources measurement focus) with the governmental activities on the appropriate government-wide statements (prepared using the accrual basis of accounting and economic resources measurement focus). The following summarizes the impact of utilizing Governmental Accounting Standards Board Statement 34 (GASB 34) reporting:

- Capital assets used in governmental activities are not reported on governmental fund statements.
- Other long-term assets that are not available to pay for current period expenditures are not reported on governmental fund statements.
- Internal service fund activities are reported as governmental activities on the government-wide statements, but reported separately as proprietary funds in the fund financial statements.
- Bond issuance costs are capitalized and amortized to expense as governmental activities, but reported as expenditures in the
 governmental fund statements.
- Unless currently due and payable, long-term liabilities, such as capital lease obligations, compensated absences, and others, appear as liabilities only on the government-wide statements.
- Capital outlay spending results in capital assets on the government-wide statements, but are reported as expenditures on the
 governmental fund statements.
- Bond, note, and capital lease issuances result in liabilities on the government-wide statements, but are recorded as other financing sources on the governmental fund statements.
- Certain other outflows represent either increases or decreases in liabilities on the government-wide statements, but are reported as expenditures on the governmental fund statements.

Fund Financial Statements (Reporting the Department's Major Funds)

The fund financial statements provide detailed information about the major individual funds. A fund is an accounting entity with a self-balancing set of accounts the Department uses to keep track of specific sources of funding and spending for a particular purpose. The Department, like other state and local governments, uses fund accounting to ensure and demonstrate compliance with finance-related legal and contractual requirements. All of the funds of the Department can be divided into three categories: governmental funds, proprietary funds, and fiduciary funds. It is important to note these fund categories use different accounting approaches and should be interpreted differently.

• Governmental Funds Most of the basic services provided by the Department are reported in governmental funds. Reporting focuses on how financial resources flow in and out of the funds, and amounts remaining at year-end for future spending. Governmental funds are accounted for using the modified accrual basis of accounting, which measures cash and other assets that can be readily converted to cash. These statements provide a detailed short-term view of the Department's general governmental operations and the basic services it provides. This information should help determine whether there are more or less current financial resources available for the Department's current needs. Because the focus of governmental fund financial statements is narrower than that of government-wide financial statements, it is useful to compare these statements with the governmental activities information presented in the government-wide financial statements. By doing so, readers may better understand the long-term impact of the government's short-term financing decisions. Both the governmental fund Balance Sheets and the governmental fund Statements of Revenues, Expenditures, and Changes in Fund Balances provide a reconciliation to facilitate a comparison between governmental funds and governmental activities in the government-wide statements. These reconciliations are presented on the page immediately following the governmental fund financial statements.

The Department reports four major governmental funds, compared to three major governmental funds in 2008. Information is presented separately in the governmental funds balance sheets and the governmental funds statements of revenues, expenditures, and changes in fund balances for the State Highways and Transportation Department Fund (Highway Fund), the State Road Fund (Road Fund), the State Road Bond Fund, and the Federal Stimulus Fund (Stimulus). The Highway, Road, and Stimulus funds are special revenue funds, used to account for the proceeds of specific revenue sources that are legally restricted to expenditures for specified purposes. The State Road Bond Fund is a debt service fund, which was constitutionally established to receive monies from the state's motor vehicle sales tax and is used to fund the repayment of bonds. Data from other funds are combined into a single, aggregated presentation as nonmajor governmental funds. Examples of the nonmajor funds include statutorily established funds for multimodal activities. Individual fund data for each of these nonmajor governmental funds is provided within combining financial statements following the Notes to the Financial Statements.

• **Proprietary Funds** When the Department charges customers for some of the services it provides, whether to outside customers, other agencies or to units within the Department, these funds are reported in proprietary funds. These funds are used to show activities that operate more like those found in the private sector and utilize full accrual accounting, like the government-wide statements.

The Department has two internal service funds: Missouri Highways and Transportation Commission's (MHTC or Commission) Self-Insurance Plan and the Missouri Department of Transportation and Missouri State Highway Patrol (MSHP) Medical and Life Insurance Plan. Individual data for each of these funds is provided within the combining financial statements following the Notes to the Financial Statements. Internal service fund activities are reported as governmental activities on the government-wide statements with eliminations made to remove the effect of the interfund activity.

• **Fiduciary Funds** Fiduciary funds are used to account for resources held for the benefit of parties outside the Department. These funds are not reflected in the government-wide financial statements because the resources of these funds are not available to support the Department's activities. These agency funds account for monies held on behalf of various political subdivisions and other interested parties.

Notes to the Financial Statements

The *Notes to the Financial Statements* provide additional information that is essential to a full understanding of the data provided in the government-wide and fund financial statements. The notes to the financial statements, which discuss particular accounts in more detail, can be found immediately following the fiduciary funds Statements of Assets and Liabilities.

Required Supplementary Information

A section of *Required Supplementary Information* follows the Notes to the Financial Statements. This section includes budgetary comparisons and a separate reconciliation between the fund balances for budgetary purposes and the fund balances as presented for the major special revenue funds in the governmental fund financial statements. The Budgetary Comparison has been provided for the Department's three major special revenue funds to demonstrate compliance with this budget. The legal authority for approval of the Department's budget and amendments for all funds, except the Road Fund, rests with the State Legislature. The authority for the Road Fund rests with the Commission.

Also included is a schedule that reports information about the funding progress of the MoDOT and MSHP Medical and Life Insurance Plan.

Combining Statements

The Combining Statements section presents statements reporting individual and total columns for nonmajor governmental funds, proprietary (internal service) funds, and fiduciary (agency) funds. This information is presented only in summary form in the basic financial statements.

Budgetary Comparison Schedules and Reconciliations

The Budgetary Comparison Schedules and Reconciliations section includes budgetary comparisons and reconciliations between the fund balances for budgetary purposes and the fund balances as presented for the major debt service and nonmajor special revenue funds in the governmental fund financial statements. The legal authority for approval of these budgets and amendments rests with the State Legislature.

GOVERNMENT-WIDE FINANCIAL ANALYSIS

Statements of Net Assets

As noted earlier, net assets may serve over time as a useful indicator of the Department's financial health. The following tables, graphs, and analyses discuss the financial position and changes in financial position for the Department as a whole as of and for the fiscal years ended June 30, 2009, 2008 and 2007. The Department's combined net assets increased \$130.0 million over the course of this fiscal year's operations, an increase of 0.5 percent. This compares to an increase of \$202.0 million in 2008 from 2007.

The following table, with amounts reported in millions, reflects the condensed financial information derived from the Statements of Net Assets as of June 30, 2009, 2008, and 2007:

Assets	<u>2009</u>	2008	<u>2007</u>	Percent Change 2009-2008
	ф 4 00 7	A 440	0.4.070	(00.4)0/
Current and other assets	\$ 1,097	\$ 1,413	\$ 1,073	(22.4)%
Capital assets, net	<u>26,940</u>	<u>26,392</u>	<u>26,001</u>	2.1
Total assets	<u>28,037</u>	<u>27,805</u>	<u>27,074</u>	(0.8)
Liabilities Current liabilities Noncurrent liabilities Total liabilities	352 2,548 2,900	342 _2,456 _2,798	326 _1,943 _2,269	2.9 3.7 3.6
Net Assets				
Investment in capital assets net of related debt Restricted (internal service fund requirements, equipment purchase commitments,	24,458	23,945	24,016	2.1
debt service)	67	60	60	11.7
Restricted (highways and transportation uses)	612	1,002	729	(38.9)
Total net assets	\$ <u>25,137</u>	\$ <u>25,007</u>	\$ <u>24,805</u>	0.5%

The total assets of the Department were \$28.0 billion, while total liabilities were \$2.9 billion, resulting in a net asset balance of \$25.1 billion. By far, the largest portion of the Department's net assets, \$24.5 billion, 97.6 percent, was invested in capital assets (i.e., land, buildings, equipment, infrastructure, and other), less any related debt outstanding that was needed to acquire or construct the assets. The Department uses capital assets to provide services to citizens; consequently, these assets are not available for future spending. Although the Department's investment in capital assets is reported net of related debt, it should be noted that the resources needed to repay this debt must be provided from other sources, since the capital assets themselves cannot be used to liquidate the liabilities.

Total assets increased \$232.0 million compared to a \$731.0 million increase in 2008 from 2007. This increase is predominantly in the noncurrent assets being depreciated as a result of the Department's infrastructure construction program. Total liabilities increased \$102.6 million compared to a \$529.0 million increase in 2008 from 2007. The Department issued \$142.7 million of bonds in 2009 to finance the construction program.

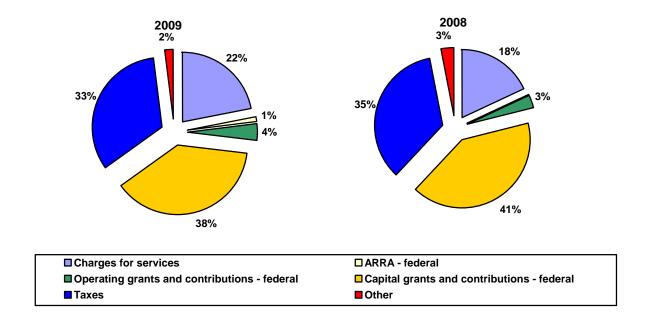
Statements of Activities

The following condensed financial information was derived from the government-wide Statements of Activities and reflects how the Department's net assets changed during the year, compared to the prior year. The information, for the fiscal years ended June 30, 2009, 2008, and 2007, is reported in millions.

	2009	2008	2007	Percent Change 2009-2008
Revenues				
Program revenues				
Charges for services	\$ 479	\$ 405	\$ 352	18.0%
American Recovery and Reinvestment Act	28			100.0
Operating grants and contributions – federal				
government	77	62	79	25.8
Capital grants and contributions – federal				
government	834	908	797	(8.1)
General revenues				
Taxes	734	787	793	(6.6)
Investment earnings	28	52	49	(46.2)
Miscellaneous	<u> 15</u>	<u> </u>	<u> 14</u>	(6.3)
Total revenues	2,195	2,230	2,084	(1.6)
Expenses				
Program expenses				
Administration	35	34	39	2.9
Fleet, facilities and information systems	55	57	55	(3.5)
Maintenance	424	406	379	4.7
Construction	258	241	273	7.1
Multimodal operations	86	74	71	16.2
Interest on debt	107	102	75	3.9
Other state agencies	175	178	170	(1.7)
Self-insurance (workers' compensation and			_	
liability)	19	32	8	(40.6)
Medical and life insurance	90	88	102	2.3
Other post-employment benefits	66	70		(5.7)
Depreciation on assets	<u>750</u>	<u>746</u>	<u>850</u>	0.5
Total expenses	<u>2,065</u>	<u>2,028</u>	<u>2,022</u>	1.8
Changes in net assets	130	202	62	(35.6)
Net assets, beginning of year	25,007	24,805	24,743 \$24,805	0.8
Net assets, end of year	\$ <u>25,137</u>	\$ <u>25,007</u>	\$ <u>24,805</u>	0.5

Governmental Activities

The following chart depicts revenues of the governmental activities, as a percent, for the fiscal years ended June 30, 2009 and 2008:



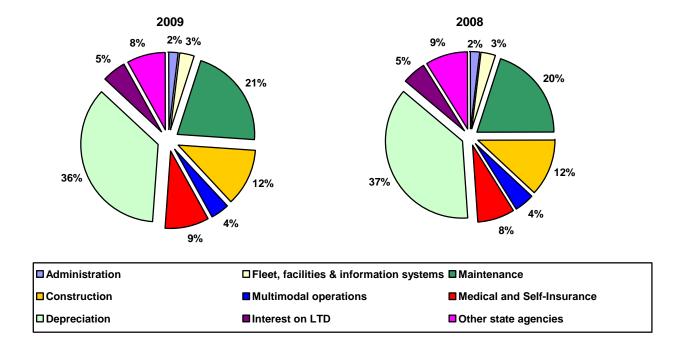
Revenues for the year decreased \$35.0 million as a result of decreases in taxes and federal grants compared to an increase of \$146.0 million in 2008 from 2007. Federal grants decreased \$31.0 million from 2008, even with the influx of \$28.0 million from the American Recovery and Reinvestment Act (ARRA). The following three revenue sources provided \$1.9 billion, 84.8 percent, of the Department's revenues:

- Vehicle licenses, fees, permits, and related taxes, \$524.0 million
- Fuel taxes, \$500.0 million
- Capital grants, \$834.0 million

In 2008, these same revenue sources provided \$2.0 billion, 89.1 percent, of the Department's revenues.

The persistently weakened housing and credit markets, higher fuel and food prices, and slower employment negatively impacted the vehicle licenses, fees, permits, and related taxes. All of these factors caused consumers to restrain spending in 2009. The fuel taxes also decreased due to restraints on consumer spending. Capital grants decreased from 2008 due to a decrease in the amount received in federal aid during the state's fiscal year.

The following chart depicts expenses of the governmental activities for the fiscal years ended June 30, 2009 and 2008.



Expenses for the year increased 1.8 percent. The most significant increases are the construction program, \$17.0 million, and the maintenance program, \$19.0 million. Bond funds were available for system improvements, both capital and non-capital in nature, increasing construction activities. Maintenance expenditures were impacted by increased costs associated with petroleum-based products and fuel.

The Department's expenses for construction and maintenance of the state's highway system totaled \$683.0 million and \$647.0 million in 2009 and 2008, respectively. This represents 33.1 percent and 31.9 percent, of the total expenses for 2009 and 2008, respectively.

FUND FINANCIAL ANALYSIS

As previously mentioned, the Department uses fund accounting to ensure and demonstrate compliance with budgetary and legal requirements. The following is a brief discussion of highlights from the fund financial statements. The purpose of the Department's governmental funds financial statements is to provide information on near-term inflows, outflows, and balances of spendable resources.

Governmental Funds

At the end of the fiscal year, the fund balances of the governmental funds totaled \$768.5 million, a decrease of \$357.9 million from the previous year. This compares to an increase of \$325.7 million in 2008 from 2007. The decrease resulted from a \$44.8 million decrease in revenues, a \$235.8 million increase in expenditures, and a decrease of \$384.1 million in bond proceeds. Maintenance, construction, and capital outlay expenditures, funded by 2008 bond proceeds, account for \$203.9 million of the increased expenditures from 2008. The Department spent approximately \$143.8 million less in 2008 than in 2007 on these same expenditures.

State Highways and Transportation Department Fund (Highway Fund): This fund is established by statute to receive revenues derived from the use of state highways. The fund pays the costs incurred to collect revenues received. As shown on the Balance Sheets, the fund ended the fiscal year with assets of \$122.8 million, liabilities of \$11.6 million, and an unreserved fund balance of \$111.3 million. Amendment 3 included not only a change in revenue allocation, but also changed the Department's expenditure funding. As a result of Amendment 3, the Department's expenditures, with the exception of Motor Carrier Services refunds, are paid from the Road Fund. The Constitution requires the balance of funds remaining after other state agency expenditures be transferred to the Road Fund.

As shown on the Statements of Revenues, Expenditures, and Changes in Fund Balances of the governmental funds, the Highway Fund had \$732.0 million in revenues, a decrease of \$26.9 million from 2007. In 2008, revenues were \$40.4 million more than 2007. The 2009 decrease is predominantly the result of reduced taxes and investment earnings as a result of the weakened economy.

State Road Fund (Road Fund): The Road Fund was constitutionally established to receive monies from the motor vehicle sales tax, the federal government, and other revenues. This is the primary operating fund of the Department and pays to construct, improve and maintain the state highway system, and to administer the Commission and the Department. The fund ended the year with assets of \$785.5 million; a decrease of \$333.8 million from 2008. This compares to an increase in 2008 of \$336.5 million from 2007. Liabilities totaled \$178.9 million, an increase of \$29.1 million from 2008; and fund balances totaled \$606.6 million, a decrease of \$362.8 million from 2008 compared to an increase of \$335.2 million in 2008 from 2007. Reduced taxes and investment earnings as a result of the weakened economy also directly impacted the Road Fund. Additionally, revenues from the federal government were \$74.2 million less than 2008.

State Road Bond Fund (Bond Fund): The Bond Fund was constitutionally established to receive monies from the state's motor vehicle sales tax. Monies are used to fund the repayment of bonds issued by the Commission. The fund was established in fiscal year 2006 as a debt service fund. At the end of this fiscal year, total assets were \$27.1 million, compared to \$24.8 million in 2008. Despite overall decreased collections by the state, the Bond Fund's share of sales tax revenue increased due to the final phase-in of Amendment 3 distributions. Expenditures of the Bond Fund were \$87.4 million in 2009 compared to \$83.0 million in 2008, as revenues were used to repay bonds. As reflected in the budgetary comparison schedules and reconciliation for the non-major funds, this fund was also directly impacted by the weakened economy. As a result of the State's overall reduction in vehicle sales tax revenues, a greater than expected portion of Amendment 3 bond payments were paid from the Road Fund.

Federal Stimulus Fund (Stimulus Fund): The Stimulus Fund was administratively created in March 2009 to receive American Recovery and Reinvestment Act monies as reimbursement for specific transportation-related projects. Funds are transferred from the Stimulus Fund to the fund disbursing the transportation-related project expenditures. The 2009 federal receipts totaled \$28.3 million.

Proprietary Funds

The Department's internal service funds consist of the MHTC Self-Insurance Fund (workers' compensation, fleet liability, and general liability) and the MoDOT and Missouri State Highway Patrol (MSHP) Medical and Life Insurance Plan (medical and life insurance fund). The self-insurance fund receives premiums from the Department for fleet and general liability claims, and from the Department, MSHP, and MoDOT and Patrol Employees' Retirement System (MPERS) for workers' compensation claims. The Department, MSHP, MPERS, and employees of those agencies pay premiums to the medical and life insurance fund.

As shown on the Statements of Net Assets – Proprietary Funds, the total assets increased \$9.5 million in 2009 compared to a decrease of \$4.1 million in 2008. Total current liabilities of the proprietary funds at 2009 were \$40.3 million, an increase of \$4.9 million from 2008. In 2008, total current liabilities of the proprietary funds increased \$2.3 million from 2007. In 2009, both pending self-insurance claims and incurred but not reported claims increased a total of \$3.2 million compared to a \$15.3 million increase in 2008 from 2007.

Total net assets of the internal service funds increased \$4.0 million at the end of the current fiscal year to \$15.2 million compared to a decrease of \$19.4 million in 2008 from 2007. Self-insurance premiums were increased in 2009 to fund the plans based on actuarial calculations. In 2008, a \$15.7 million planned reduction in self-insurance premiums contributed to the reduction in net assets.

The largest operating expenses of the proprietary funds, medical and prescription drug benefits, totaled \$95.7 million compared to \$94.5 million in 2008. This accounts for 74.8 percent of the total operating expenses, compared to 68.0 percent in 2008. This \$1.2 million increase compares to a \$3.0 million increase in 2008 from 2007. The largest fluctuations from fiscal year 2009 were in self-insurance fund expenditures. The Department's fleet vehicle and general liability claims decreased to \$5.4 million in 2009 from \$16.7 million in 2008. The cost in 2007 was \$4.7 million. These claims arise from allegations of injuries or damages caused by the alleged dangerous condition of Department property when the Department has actual or constructive knowledge of the condition. The number of claims has decreased as the Department focuses on promptly mitigating potential dangerous conditions.

Fiduciary Funds

The Department's agency funds are used to account for monies held on behalf of various political subdivisions and other interested parties. These funds act as clearing accounts and thus do not have net assets.

SIGNIFICANT EVENTS FOR THE YEAR ENDED JUNE 30, 2009

On October 1, 2008, the Commission authorized the issuance of up to \$175.0 million in series A 2008 federal reimbursement state road bonds. Proceeds from the issuance of the bonds were used to finance construction and reconstruction costs of the state highway system, primarily the New I-64 design build project. In November 2008, the Department sold \$142.7 million of the authorized bonds. The bonds bear interest payable semiannually, from 3.00 to 5.00 percent and are due in annual installments beginning May 1, 2009. The bonds are callable by the Department, subject to certain provisions. The bonds were issued with ratings of Aa2, AA, and AA- from Moody's Investors Services, Standard and Poor's Ratings Services, and Fitch Inc., respectively. As federal reimbursement state road bonds, the bonds are payable from and secured primarily by a first lien on federal highway reimbursement revenues.

The New I-64 project and the kclCON project were under construction in fiscal year 2009. The revised design-build facet of the Safe and Sound Bridge Improvement Program was awarded in December 2008, with 110 modified design-bid-build projects under construction in fiscal year 2009.

Additional federal revenues became available to all states when the President signed ARRA into law. MoDOT's allocation is \$788.0 million. As of June 30, 2009 the Department has awarded \$208.5 million and spent \$28.3 million on ARRA projects.

In August 2005, the Federal Highway Act entitled Safe Accountable Flexible Efficient Transportation Equity Act: A Legacy for Users (SAFETEA-LU) was passed and signed into law by the President. This act provides federal funding through September 30, 2009. No action has been taken to approve the next authorization act. Current discussions include a possible extension of the existing highway act for 18 months.

The Department, like other entities, has been impacted by increased costs of petroleum products utilized in daily maintenance operations. However, construction project bid amounts and subsequent awards have been at less than programmed amounts. The Department has successfully used a variety of innovations, which focus on getting the most value for each tax dollar, better, faster and cheaper than ever before. Innovations include:

- practical design, governed by three ground rules safety, communication, and quality, delivers "good" projects everywhere, instead of "perfect" projects somewhere;
- value engineering, a systematic process to review and provide recommendations to improve value while addressing the project's purpose and need;
- alternate bidding of materials on specific projects;
- alternate technical concepts allowing the bidder to propose designs with bid submittal; and
- packaging of bids to increase competition among bidders.

As a result of approaching projects using innovative concepts, 461 Statewide Transportation Improvement Program projects totaling \$1.3 billion were awarded in 2009 at 9.0 percent under budget.

In 2009, the Department implemented Governmental Accounting Standards Board, Statement No. 49, *Accounting and Financial Reporting for Pollution Remediation Obligations*. This statement requires the accrual of known and estimable current and future pollution remediation activities. Additional information is presented in the Financing and Other Obligations note disclosure.

CAPITAL ASSETS AND DEBT ADMINISTRATION

Capital Assets (See Notes to the Financial Statements, Capital Assets, for additional information)

The Department's investment in capital assets for its governmental activities as of June 30, 2009, totals \$48.3 billion, with accumulated depreciation of \$21.4 billion, and a net value of \$26.9 billion. The net value represents an increase of \$549.0 million from fiscal year 2008, compared to an increase of \$391.0 million in 2008 from 2007. Depreciation charges totaled \$750.0 million in fiscal year 2009, compared to \$746.0 million in 2008. These assets, with amounts in millions, are summarized in the table below.

	<u>2009</u>	<u>2008</u>	<u>2007</u>	Percent Change 2009-2008
Land	\$ 2,406	\$ 2,359	\$ 2,238	2.0%
Land improvements	7	7	7	
Buildings .	148	137	142	8.0
Equipment	124	123	121	0.8
Vehicles	64	65	72	(1.5)
Infrastructure	21,541	20,864	20,474	3.2
Construction in progress	190	165	213	15.2
Infrastructure in progress	_2,461	2,672	2,734	(7.9)
Total	\$ <u>26,941</u>	\$ <u>26,392</u>	\$ <u>26,001</u>	2.1%

As provided by accounting principles generally accepted in the United States of America (GAAP), the Department records its infrastructure assets at actual or estimated historical cost. Included in infrastructure are more than 33,000 miles of highways and 10,000 bridges that the Department is responsible for maintaining.

The Statewide Transportation Improvement Program (STIP) sets the specific construction projects the Department will undertake in the next five years. It covers highways and bridges, transit, aviation, rail, waterways, enhancements, and other projects. The Program, updated annually, is dynamic with adjustments made to project plans during the life of the STIP based on needs and goals of the Department. The Commission approves adjustments during the fiscal year as circumstances require.

Debt Administration (See Notes to the Financial Statements, Financing and Other Obligations, for additional information)

The following table, reported in millions, presents a summary of the Department's long-term obligations for governmental activities. Additional information about the Department's long-term obligations is presented in the Notes to the Financial Statements.

	<u>2009</u>	2008	<u>2007</u>	Percent Change 2009-2008
State road bonds	\$2,356	\$2,298	\$1,834	2.5%
Premium on bonds and deferred refunding	79	87	68	(9.2)
Advances from other entities and				
State of Missouri component units	27	33	47	(18.2)
Capital lease obligations	20	28	35	(28.6)
Compensated absences	38	37	35	2.7
Other noncurrent liabilities	6	2	7	200.0
Other post-employment benefits	<u>97</u>	<u>51</u>		90.2
Total long-term obligations	2,623	2,536	2,026	3.4
Current portion of long-term obligations	<u>127</u>	<u>131</u>	<u>121</u>	(3.1)
Total noncurrent liabilities	\$ <u>2,496</u>	\$ <u>2,405</u>	\$ <u>1,905</u>	3.8%

The Department's total long-term obligations, excluding pending self-insurance claims, incurred but unreported claims, other post-employment benefits and pollution remediation obligations increased \$41.0 million from 2008, compared to an increase of \$459.0 million in 2008 from 2007. At the end of the current fiscal year, state road bonds total \$2.4 billion, or 92.3 percent, of the total long-term obligations. Revenues collected under Article IV, Section 30(a) and (b) of the Missouri Constitution and revenues collected from federal highway reimbursements secure the bonds. These revenues are state highway users fees, including fuel taxes, sales and use taxes, licenses and fees, and federal highway reimbursements.

The advances from other entities and State of Missouri component units are related to construction projects accelerated to meet the needs of the users. Principal payments are due on various dates through fiscal year 2021.

The Department has entered into various capital lease obligations. The lease-purchase agreements provide a means of financing office and heavy equipment. In addition to equipment lease-purchase agreements, the Department entered into an agreement for an office facility to accommodate the consolidation of motor carrier services in fiscal year 2005. Capital lease payments mature on various dates through fiscal year 2020.

RECENT EVENTS AND FUTURE BUDGETS

The Department's fiscal year 2010 budget for all funds was approved by the Legislature in May 2009 and signed into law by the Governor in June 2009. The fund level is the legal level of control for the Road Fund, with approval of the Road Fund budget by the Commission. The Commission approved the budget for all funds in June 2009, with a total spending plan of \$2.9 billion. This includes \$379.0 million of ARRA construction disbursements.

The Department has three design-build projects in progress. Design-build projects are another innovative concept utilizing contractors for the design and construction of a project. The projects, the New I-64, the kclCON, and the Safe and Sound Bridge Improvement Program, are in various stages of design and construction.

The New I-64 project, which will reconstruct a 10 mile section of I-64 and a portion of I-170, was awarded in November 2006 with a scheduled construction completion of July 2010. This innovative project involved closing a major highway in St. Louis in two phases. The final phase is scheduled to re-open in December 2009.

The kclCON project was awarded in November 2007 and will improve four miles of interstate highway north of downtown Kansas City, including a landmark Christopher S. Bond Bridge, with a scheduled construction completion of October 2011.

Initially, the Department attempted to address the deteriorating condition of 802 of the state's bridges, identified as the Safe and Sound Bridge Improvement Program, with a single, innovative design-build-finance-maintain approach. A contractor was selected in December 2007 subject to final negotiations. Due to volatile credit markets, this avenue proved to be too expensive. In September 2008, the Department ended the design-build-finance-maintain approach and the Commission approved replacement of 554 of the original 802 bridges using a single design-build contract and rehabilitation of the remaining 248 bridges with a modified design-build approach. The design-build project was awarded in December 2008. Project completion will be no later than October 31, 2014, with multiple bridges under construction throughout the state at all times during the construction period.

In September 2007, the United States Department of Transportation (USDOT) announced the "Corridors of the Future" project. The Interstate 70 corridor through Missouri, Illinois, Indiana, and Ohio has been included among six interstates nationwide. The state will look for innovative ways, such as dedicated truck lanes, to reduce congestion, improve freight delivery, and improve traveler safety. An ARRA Transportation Investments Generating Economic Recovery (TIGER) Discretionary Grant Application to reconstruct approximately 30 miles of Interstate 70 using the dedicated truck lane concept was submitted by the September 15, 2009 submission deadline.

On February 28, 2008 the Department entered into an Agreement with the State of Illinois, through the Illinois Department of Transportation, to design and construct a new 4-lane Mississippi River Bridge and approaches in Illinois and Missouri. The project, identified as the New Mississippi River Bridge, includes the main span, as well as Missouri and Illinois approaches, interchanges in both Missouri and Illinois, and a tri-level in Illinois. The total estimated cost of the project at June 30, 2009 is \$660.0 million, with Missouri and Illinois participating in the main span at 26 percent and 74 percent, respectively. The main span and approaches projects are planned for award in fiscal year 2010. All projects are planned for completion by January of 2014.

While SAFETEA-LU provides federal funding through September 30, 2009, the availability of funds from the Federal Highway Trust Fund for future projects concerns Missouri and other states. There has been little or no action on a replacement bill and discussions indicate a continuing resolution for up to 18 months is anticipated. In July 2009, the Commission approved a new five-year transportation construction program that shows spending for Missouri's roads and bridges will plummet in fiscal year 2011. The Statewide Transportation Improvement Program (STIP) identifies transportation projects planned for fiscal years 2010 through 2014. Approximately \$1.4 billion of highway construction is planned for 2010, largely due to additional funding from Amendment 3 bonds, indirect Grant Anticipation Revenue Vehicle (GARVEE or federal reimbursement) bonds on the design build and MRB projects, and ARRA funding. The program, however, decreases to an average of \$503.3 million beginning in 2011. The Department, recognizing the impact of transportation on the quality of life of citizens of the State, has developed a plan of action – *A Conversation for Moving Missouri Forward.* At a minimum the Department has determined the need to address five top priorities: take care of our roads and bridges; provide other ways to get around; rebuild Interstates 70 and 44; tackle needed major projects identified by our planning partners; and meet regional needs.

ECONOMIC CONDITIONS

The current economic environment presents government entities, including state transportation departments, with unusual circumstances and challenges. These conditions could adversely affect our results of operations in future periods. The current instability in the economic and financial markets may negatively impact the various sources that fund the tax revenues for the Department and for other government entities, resulting in delays in collection of receivables and availability of future funding; make it difficult for local government entities to obtain financing to fund their road construction projects; and impact the pricing of materials or availability of contractors for future projects. Such changes affecting funding sources could have a significant impact on the operations, including future highway projects, of the Department. Given the volatility of current economic conditions, the values of assets and liabilities recorded in the financial statements could change rapidly, resulting in material future adjustments in investment values and allowances for receivables. The financial statements have been prepared using values and information currently available to the Commission.

CONTACTING THE DEPARTMENT'S FINANCIAL MANAGEMENT

This financial report is designed to provide the Missouri Department of Transportation's interested parties, including citizens, taxpayers, customers, investors, and creditors, with a general overview of the Department's finances and to demonstrate the Department's accountability for the money it receives. Questions about this report or requests for additional financial information should be addressed to the Missouri Department of Transportation, Controller's Division, P.O. Box 270, Jefferson City, MO 65102. This report is also included in the Report to the Joint Committee on Transportation Oversight and is available on the Department's web site at www.modot.mo.gov after presentation to the Joint Committee.



This page intentionally left blank

Government-wide Financial Statements

Statements of Net Assets

June 30, 2009 and 2008

Governmental Activities

Assets	2009	2008
Current assets		
Cash and cash equivalents	\$ 598,735,695	\$ 963,048,511
Investments	39,982,016	73,785,655
State taxes and fees receivable	133,667,365	131,495,813
	61,450,787	43,796,302
Federal government receivable		
Miscellaneous receivables, net	57,466,415	32,484,425
Contractual agreement	3,090,920	4,003,916
Loans receivable	464,345	460,744
Inventories	47,693,063	42,442,965
Total current assets	<u>942,550,606</u>	<u>1,291,518,331</u>
Noncurrent assets		
Investments	44,517,319	19,273,884
Restricted cash and investments	85,776,969	74,179,226
State taxes and fees receivable		1,823,529
Miscellaneous receivables, net	3,158,049	4,371,316
Loans receivable	2,363,778	1,857,493
Bond issue costs, net	9,261,443	9,351,864
Bond issue costs, swap termination payment	9,555,771	10,510,614
Capital assets	, ,	
Assets not being depreciated	5,056,978,823	5,196,460,656
Assets being depreciated, net	21,883,230,864	21,195,548,214
Total noncurrent assets	27,094,843,016	26,513,376,796
Total assets	<u>28,037,393,622</u>	<u>27,804,895,127</u>
. 0.0. 0.000	<u> </u>	21,001,000,121
Liabilities		
Current liabilities		
Accounts payable	131,346,147	116,547,837
Accrued payroll	25,000,086	23,883,897
Accrued interest payable	26,763,273	26,939,816
Unearned revenue	13,221,004	16,812,920
Pending self-insurance claims	14,514,000	10,766,244
Incurred but not reported claims	14,811,000	16,040,665
Financing and other obligations	127,042,427	131,242,256
Total current liabilities	352,697,937	342,233,635
Noncurrent liabilities		
Pending self-insurance claims	43,102,443	37,936,196
Incurred but not reported claims	8,349,000	12,828,335
Other post-employment benefit obligations	97,456,294	50,691,490
Financing and other obligations	2,398,990,642	2,354,344,207
Total noncurrent liabilities	2,547,898,379	2,455,800,228
Total liabilities		
Total Habilities	2,900,596,316	2,798,033,863
Net Assets		
Invested in capital assets, net of related debt	24,458,154,652	23,945,039,924
Restricted for:	. , ,	. , ,
Internal service fund requirements	300,000	300,000
Debt service	66,581,501	59,634,107
Highways and transportation	611,761,153	1,001,887,233
Total net assets	\$ <u>25,136,797,306</u>	\$25,006,861,264
i otal flot addota	ψ <u>ευ, 100,101,000</u>	Ψ <u>ευ,υυυ,υυ 1,ευ4</u>

The notes to the financial statements are an integral part of these statements

Statements of Activities

Years Ended June 30, 2009 and 2008

Governmental Activities

	2009	<u>2008</u>
Transportation Program Expenses		
Administration	\$ 34,833,876	\$ 33,644,727
Fleet, facilities, and information systems	55,168,440	56,720,928
Maintenance	424,326,995	406,373,925
Construction	257,942,576	240,821,393
Multimodal operations	85,998,873	74,128,293
Interest	106,538,352	102,343,625
Other state agencies	174,587,268	178,318,625
Self-insurance	19,210,374	32,103,153
Medical and life insurance	89,773,985	87,709,554
Other post-employment benefits	65,804,295	69,730,981
Depreciation	<u>749,654,352</u>	746,456,470
Total transportation program expenses	2,063,839,386	<u>2,028,351,674</u>
Transportation Program Revenues		
Charges for services		
Licenses, fees, and permits	290,399,414	291,842,826
Intergovernmental/cost reimbursements/miscellaneous	159,933,443	86,663,652
Interest	78,881	55,170
Employee insurance premiums	<u>29,047,218</u>	26,534,016
Total charges for services	479,458,956	405,095,664
Federal government		
American Recovery and Reinvestment Act	28,278,779	
Operating	76,569,157	62,179,640
Capital	833,838,877	907,955,801
Total federal government	938,686,813	970,135,441
Total transportation program revenues	1,418,145,769	1,375,231,105
Net expense of transportation program	(645,693,617)	(653,120,569)
General Revenues		
Fuel taxes	499,505,811	514,907,684
Sales and use taxes	233,810,373	272,039,067
Unrestricted investment earnings	27,607,331	51,580,915
State appropriations	16,633,764	13,257,327
Gain (loss) on sale of capital assets	(1,927,620)	3,115,323
Total general revenues	<u>775,629,659</u>	<u>854,900,316</u>
Changes in Net Assets	129,936,042	201,779,747
Net Assets, beginning of year	25,006,861,264	24,805,081,517
Net Assets, end of year	\$ <u>25,136,797,306</u>	\$ <u>25,006,861,264</u>



This page intentionally left blank

Fund Financial Statements

Balance Sheets

Governmental Funds June 30, 2009 and 2008

	2009						
	State Highways and Transportation Department Fund	State Road Fund	State Road Bond Fund	Federal Stimulus Fund	Nonmajor Governmental <u>Funds</u>	Total Governmental Funds	
Assets							
Cash and cash equivalents	\$ 9,987,731	\$527,324,603	\$18,804,447	\$	\$22,689,616	\$578,806,397	
State taxes and fees receivable	109,836,125	15,095,944	8,148,922		586,374	133,667,365	
Federal government receivable		41,534,217		10,313,064	9,603,506	61,450,787	
Miscellaneous receivables, net	3,008,182	54,817,634	96,727		492,544	58,415,087	
Contractual agreements		3,090,920				3,090,920	
Loans receivable					2,828,123	2,828,123	
Due from other funds		10,474,881			1,131,685	11,606,566	
Inventories		47,693,063				47,693,063	
Restricted cash and							
investments		<u>85,476,969</u>				<u>85,476,969</u>	
Total assets	\$ <u>122,832,038</u>	\$ <u>785,508,231</u>	\$ <u>27,050,096</u>	\$ <u>10,313,064</u>	\$ <u>37,331,848</u>	\$ <u>983,035,277</u>	
Liabilities and Fund Balances Liabilities							
Accounts payable	\$ 1,067,548	\$116,208,832	\$ 29.090	\$	\$10,850,201	\$128,155,671	
Accrued payroll	6,160,490	18,733,874			105,722	25,000,086	
Deferred revenue	4,334,217	43,944,923			1,468,035	49,747,175	
Due to other funds	, , 			10,313,064	1,293,502	11,606,566	
Total liabilities	11,562,255	178,887,629	29,090	10,313,064	13,717,460	214,509,498	
Fund balances							
Reserved for:							
Debt service		80,000,941				80,000,941	
Loans receivable and							
contractual agreements		8,566,948			2,828,123	11,395,071	
Inventories		47,693,063				47,693,063	
Unreserved, debt service fund			27,021,006			27,021,006	
Unreserved, special							
revenue funds	111,269,783	470,359,650			20,786,265	602,415,698	
Total fund balances	111,269,783	606,620,602	27,021,006		23,614,388	768,525,779	
Total liabilities and fund							
balances	\$ <u>122,832,038</u>	\$ <u>785,508,231</u>	\$ <u>27,050,096</u>	\$ <u>10,313,064</u>	\$ <u>37,331,848</u>	\$ <u>983,035,277</u>	

		2008		
State Highways and Transportation Department Fund	State Road Fund	State Road Bond Fund	Nonmajor Governmental <u>Funds</u>	Total Governmental Funds
\$ 6,645,976 107,660,143 1,385,781 	\$ 912,894,240 14,368,511 37,631,133 33,219,119 4,003,916 833,068 42,442,965	\$14,409,344 10,293,434 120,222 	\$27,002,267 997,254 6,165,169 147,022 2,318,237 	\$ 960,951,827 133,319,342 43,796,302 34,872,144 4,003,916 2,318,237 833,068 42,442,965
\${115,691,900}	73,879,226 \$ <u>1,119,272,178</u>	\$ <u>24,823,000</u>	\$ <u>36,629,949</u>	<u>73,879,226</u> \$ <u>1,296,417,027</u>
\$ 2,259,366 5,995,707 3,889,907 12,144,980	\$ 106,856,798 17,786,808 25,202,468 149,846,074	\$ 17,829 17,829	\$ 5,992,630 101,382 1,080,439 833,068 8,007,519	\$ 115,126,623 23,883,897 30,172,814 833,068 170,016,402
	73,879,226			73,879,226
 	4,003,916 42,442,965 	 24,805,171	2,318,237 	6,322,153 42,442,965 24,805,171
103,546,920 103,546,920	849,099,997 969,426,104	<u></u> 24,805,171	26,304,193 28,622,430	978,951,110 1,126,400,625
\$ <u>115,691,900</u>	\$ <u>1,119,272,178</u>	\$ <u>24,823,000</u>	\$ <u>36,629,949</u>	\$ <u>1,296,417,027</u>



This page intentionally left blank

Reconciliation of the Governmental Funds Balance Sheets to the Statements of Net Assets

Governmental Funds

June 30, 2009 and 2008

	Total		
	2009	2008	
Fund balances – total governmental funds	\$ 768,525,779	\$ 1,126,400,625	
Amounts reported for governmental activities in the statements of net assets are different because:			
Capital assets, net of accumulated depreciation of \$749,654,352 and \$746,456,470 in 2009 and 2008, respectively, used in governmental activities are not financial resources and therefore are not reported in the funds.	26,940,209,687	26,392,008,870	
Deferred assets are not available to pay for current period expenditures and therefore are not reported in the funds.	44,278,870	20,567,204	
Internal service funds are used by management to charge the costs of certain activities to individual funds. The assets and liabilities of the internal service funds are included only in the statements of net assets.			
Medical and life insurance plan Self-insurance plan	15,724,188 (505,796)	10,727,438 512,418	
Certain liabilities, including bonds payable, are not due and payable in the current period and therefore are not reported in the funds.			
Financing and other obligations	(2,526,033,069)	(2,485,586,463)	
Other post-employment benefits obligation Accrued interest payable	(97,456,294) (26,763,273)	(50,691,490) (26,939,816)	
Bond issue costs	18,817,214	19,862,478	
Total net assets – governmental activities	\$ <u>25,136,797,306</u>	\$ <u>25,006,861,264</u>	

Statements of Revenues, Expenditures and Changes in Fund Balances

Governmental Funds

Years Ended June 30, 2009 and 2008

	2009					
	State Highways and Transportation		State		Nonmajor	Total
	Department Fund	State Road Fund	Road Bond Fund	Federal Stimulus Fund	Governmental Funds	Governmental Funds
Revenues				·		
Fuel taxes Sales and use taxes	\$ 499,207,302 42,343,291	\$ 104,383 96,682,301	\$ 88,868,734	\$	\$ 194,126 6,704,325	\$ 499,505,811 234,598,651
Licenses, fees, and permits	187,052,053	101,237,776			2,635,105	290,924,934
Intergovernmental/cost						
reimbursements/miscellaneous Investment earnings	2,113,944 1,288,609	134,530,245 20,869,492	783,883	237	2,460,336 474,553	139,104,525 23,416,774
American Recovery and	1,200,009	20,009,492	700,000	231	474,555	23,410,774
Reinvestment Act				28,278,779		28,278,779
State government		 833,838,877			16,633,764 75,795,258	16,633,764 909,634,135
Federal government Total revenues	732,005,199	1,187,263,074	89,652,617	28,279,016	104,897,467	2,142,097,373
Expenditures Current						
Administration		49,223,636				49,223,636
Fleet, facilities, and information systems		57,690,756				57,690,756
Maintenance		440,982,158			25,161,126	466,143,284
Construction		273,098,680				273,098,680
Multimodal operations		794,564			85,407,410	86,201,974
Capital outlay		1,306,192,873			420,146	1,306,613,019
Debt service		131,153,730	87,436,782			218,590,512
Other state agencies	<u>197,172,197</u>				75,360	197,247,557
Total expenditures	<u>197,172,197</u>	2,259,136,397	87,436,782		<u>111,064,042</u>	<u>2,654,809,418</u>
Excess of revenues over		,				
(under) expenditures	534,833,002	(1,071,873,323)	2,215,835	28,279,016	<u>(6,166,575)</u>	(512,712,045)
Other Financing Sources (Uses)						
Notes issued		1,856,026				1,856,026
Bonds issued		142,735,000				142,735,000
Bond interest rate swap Premium on bonds		2,834,554				2,834,554
Discount on bonds		2,034,334				2,034,334
Capital leases issued		581,389				581,389
Refinancing capital leases issued		,				,
Capital lease termination payment						
Capital asset sales		6,803,382			26,848	6,830,230
Transfers in	(507.440.400)	554,257,470		(00.070.040)	1,131,685	555,389,155
Transfers out Total other financing	<u>(527,110,139)</u>			<u>(28,279,016)</u>		<u>(555,389,155)</u>
sources (uses)	(527,110,139)	709,067,821		(28,279,016)	1,158,533	154,837,199
Net Changes in Fund Balances	7,722,863	(362,805,502)	2,215,835		(5,008,042)	(357,874,846)
Fund Balances,						
beginning of year	103,546,920	969,426,104	24,805,171		28,622,430	1,126,400,625
Fund Balances, end of year	\$ <u>111,269,783</u>	\$ <u>606,620,602</u>	\$ <u>27,021,006</u>	\$ <u></u>	\$ <u>23,614,388</u>	\$ <u>768,525,779</u>

		2008		
State Highways and				
Transportation Department Fund	State Road Fund	State Road Bond Fund	Nonmajor Governmental Funds	Total Governmental Funds
\$ 514,476,995 51,739,035 188,241,382	\$ 115,290 121,086,751 100,090,378	\$ 86,460,258 	\$ 315,399 11,052,984 2,377,706	\$ 514,907,684 270,339,028 290,709,466
1,169,913 3,248,310	78,700,549 41,571,208	 1,275,813	797,652 794,307	80,668,114 46,889,638
758,875,635	907,955,801 1,249,519,977	87,736,071	13,257,327 62,179,640 90,775,015	13,257,327 970,135,441 2,186,906,698
	46,822,090			46,822,090
 199,145,107 199,145,107	58,933,437 417,438,206 264,693,165 668,518 1,143,493,776 114,852,016 2,046,901,208	82,974,747 82,974,747	16,214,286 73,634,440 2,609 91,426 89,942,761	58,933,437 433,652,492 264,693,165 74,302,958 1,143,496,385 197,826,763 199,236,533 2,418,963,823
<u>559,730,528</u>	<u>(797,381,231)</u>	4,761,324	832,254	(232,057,125)
(574,863,959)	4,538,796 526,800,000 (11,118,000) 27,808,178 (169,538) 762,775 22,984,806 (22,559,059) 8,680,990 574,863,959 1,132,592,907		23,683 23,683	4,538,796 526,800,000 (11,118,000) 27,808,178 (169,538) 762,775 22,984,806 (22,559,059) 8,704,673 574,863,959 (574,863,959)
(15,133,431)	335,211,676	4,761,324	855,937	325,695,506
118,680,351	634,214,428	20,043,847	27,766,493	800,705,119
\$ <u>103,546,920</u>	\$ <u>969,426,104</u>	\$ <u>24,805,171</u>	\$ <u>28,622,430</u>	\$ <u>1,126,400,625</u>



This page intentionally left blank

Reconciliation of the Governmental Funds Statements of Revenues, Expenditures and Changes in Fund Balances to the Statements of Activities

Years Ended June 30, 2009 and 2008

	2009	2008
Net changes in fund balances – total governmental funds	\$ (357,874,846)	\$325,695,506
Amounts reported for governmental activities in the statements of activities are different because:		
Governmental funds report capital outlays as expenditures. However, in the statements of activities, the costs of those assets are allocated over their estimated useful lives and reported as depreciation expense. These are the amounts by which capital outlays and donated assets (\$1,306,613,019 and \$1,143,496,385 for 2009 and 2008, respectively) exceeded depreciation (\$749,654,352 and \$746,456,470 for 2009 and 2008, respectively).	556,958,667	397,039,915
In the statements of activities, only the gains on the sale of the capital assets are reported, whereas in the governmental funds, the proceeds from the sale increase financial resources. Thus, the changes in net assets differ from the changes in fund balances by the book value of the assets sold.	(8,757,850)	(5,589,350)
Deferred revenues in the statements of activities that do not provide current financial resources are not reported as revenues in the governmental funds.	23,711,666	4,604,071
Proceeds from the issuance of long-term debt provide current financial resources to governmental funds, but issuing debt increases long-term liabilities in the statements of net assets. Repayment of principal is an expenditure in the governmental funds, but the repayment reduces long-term liabilities in the statements of net assets. These are the net effects of the differences in the treatment of long-term debt obligations and related items.	(44,884,328)	(460,951,496)
Some expenses reported in the statements of activities do not require the use of current financial resources and, therefore, are not reported as expenditures in the governmental		
funds. Compensated absences Interest expense recognition Claims and judgments Other post-employment benefits Pollution remediation obligations	(1,056,340) 8,929,519 (4,150,521) (46,764,804) (153,657)	(1,998,649) 7,388,977 5,696,404 (50,691,490)
Internal service funds are used by management for the medical and life insurance plan and the self-insurance plan. The net revenues of internal service funds are reported with governmental activities.		
Medical and life insurance plan Self-insurance plan	4,996,750 (1,018,214)	(2,907,261) (16,506,880)
Changes in net assets – governmental activities	\$ <u>129,936,042</u>	\$ <u>201,779,747</u>

Statements of Net Assets

Proprietary Funds June 30, 2009 and 2008

Internal Service Funds

	2009	2008
Assets		
Current assets		
Cash and cash equivalents	\$ 19,929,298	\$ 2,096,684
Investments	39,982,016	73,785,655
Miscellaneous receivables	2,209,377	<u>1,983,597</u>
Total current assets	<u>62,120,691</u>	<u>77,865,936</u>
Noncurrent assets	44.547.040	40.070.004
Investments	44,517,319	19,273,884
Restricted investments Total noncurrent assets	<u>300,000</u> 44.817.319	<u>300,000</u> 19.573.884
Total assets	44,817,319 106,938,010	97,439,820
Total assets	100,330,010	97,439,020
Liabilities		
Current liabilities		
Accounts payable	3,190,476	1,421,214
Deferred revenue	7,752,699	7,207,310
Pending self-insurance claims	14,514,000	10,766,244
Incurred but not reported claims	14,811,000	<u>16,040,665</u>
Total current liabilities Noncurrent liabilities	40,268,175	<u>35,435,433</u>
Pending self-insurance claims	43,102,443	37,936,196
Incurred but not reported claims	8,349,000	12,828,335
Total noncurrent liabilities	51,451,443	50,764,531
Total liabilities	91,719,618	86,199,964
		22,122,122
Net Assets		
Restricted net assets	300,000	300,000
Unrestricted net assets	<u> 14,918,392</u>	<u>10,939,856</u>
Total net assets	\$ <u>15,218,392</u>	\$ <u>11,239,856</u>

Statements of Revenues, Expenses and Changes in Net Assets

Proprietary Funds

Years Ended June 30, 2009 and 2008

Internal Service Funds

	2009	2008
Operating Revenues		
Self-insurance premiums		
Highway workers' compensation	\$ 5,000,000	\$ 1,742,267
Highway patrol workers' compensation	3,000,000	3,000,000
Highway fleet vehicle liability		
Highway general liability	6,700,000	6,699,996
Medical insurance premiums		
State	77,527,565	71,095,933
Member	29,047,218	26,534,016
Other	<u>6,458,165</u>	<u>5,619,398</u>
Total operating revenues	<u>127,732,948</u>	<u>114,691,610</u>
Operating Expenses		
Self-insurance programs		
Highway workers' compensation	8,324,511	9,298,019
Highway patrol workers' compensation	4,721,599	5,385,067
Highway fleet vehicle liability	1,396,991	2,023,887
Highway general liability	4,018,529	14,741,382
Other	748,744	654,798
Medical and life insurance program		
Insurance premiums	6,351,102	6,672,934
Medical benefits	77,763,567	76,571,749
Prescription drug benefits	17,873,985	17,873,541
Professional fees	1,634,455	1,505,035
Administrative services	5,176,172	4,079,004
Other	<u>14,195</u>	46,782
Total operating expenses	<u>128,023,850</u>	<u>138,852,198</u>
Operating income (loss)	(290,902)	(24,160,588)
Nonoperating Revenues		
Net appreciation and investment income	4,269,438	4,746,447
Total nonoperating revenues	4,269,438	4,746,447
Changes in Net Assets	3,978,536	(19,414,141)
Net Assets, beginning of year	11,239,856	30,653,997
Net Assets, end of year	\$ <u>15,218,392</u>	\$ <u>11,239,856</u>

Statements of Cash Flows

Proprietary Funds Years Ended June 30, 2009 and 2008

Internal Service Funds

	2009	2008
Cash Flows From Operating Activities Receipts from interfund services provided Payments for interfund services used Payments to suppliers Net cash provided by (used in) operating activities	\$ 127,268,824 (116,699,892) (5,804,304) 4,764,628	\$ 115,034,686 (116,585,513) <u>(6,812,945)</u> (8,363,772)
Cash Flows From Investing Activities Proceeds from sale and maturities of investments Purchase of investments Interest received Investment fees Net cash provided by (used in) investing activities	140,142,352 (130,752,242) 3,773,921 (96,045) 13,067,986	291,084,764 (288,656,100) 4,224,437 (98,895) 6,554,206
Net increase (decrease) in cash and cash equivalents	17,832,614	(1,809,566)
Cash and Cash Equivalents, beginning of year	2,096,684	3,906,250
Cash and Cash Equivalents, end of year	\$ <u>19,929,298</u>	\$ <u>2,096,684</u>
Reconciliation of Operating Income (Loss) to Net Cash Provided by (Used in) Operating Activities Operating income (loss) Adjustments to reconcile operating income (loss) to net cash provided by (used in) operating activities Receivables Prepaid expenses Accounts payable Deferred revenue Net cash provided by (used in) operating activities	\$ (290,902) (464,124) 4,974,265 545,389 \$ 4,764,628	\$ (24,160,588) 343,076 116,999 14,612,563 724,178 \$ (8,363,772)
Noncash Items Impacting Recorded Assets Increase in fair value of investments	\$ <u>829,906</u>	\$ <u>906,376</u>

47

Statements of Assets and Liabilities

Fiduciary Funds June 30, 2009 and 2008

Agency Funds

	2009	2008
Assets		
Cash and cash equivalents	\$29,073,677	\$ 9,163,883
Noncurrent restricted investments	42,788,621	42,313,215
Other	<u> 196,333</u>	438,348
Total assets	\$ <u>72,058,631</u>	\$ <u>51,915,446</u>
Liabilities		
Due to other governments	\$ 4,526,520	\$ 7,232,688
Advances from other governments	<u>67,532,111</u>	44,682,758
Total liabilities	\$ <u>72,058,631</u>	\$ <u>51,915,446</u>



This page intentionally left blank

Notes to the Financial Statements



This page intentionally left blank

INDEX FOR THE NOTES TO THE FINANCIAL STATEMENTS

For the Years Ended June 30, 2009 and 2008

	Page
Note 1 – Summary of Significant Accounting Policies	52
(A) Financial Reporting Entity	
(B) Government-wide and Fund Financial Statements	
1. Government-wide Statements	
2. Fund Financial Statements	
(C) Measurement Focus, Basis of Accounting and Financial Statement Presentation	
Government-wide Financial Statements	
2. Fund Financial Statements	
(D) Assets, Liabilities, and Net Assets	
Cash and Cash Equivalents and Investments	
2. Inventories	
3. Interfund Transactions	
4. Capital Assets	
5. Deferred Revenue	
6. Compensated Absences	
7. Bond Premiums, Discounts, and Issuance Costs	
8. Pollution Remediation Obligations	
Reservations of Fund Balances	
10. Net Assets	
11. Use of Estimates	
12. Reclassifications	
Note 2 - Deposits and Investments	56
Note 3 - Receivables	60
Note 4 - Capital Assets	62
Note 5 - Risk Management	63
(A) Workers' Compensation, Vehicle and General Liabilities	
(B) Other Claims	
Note 6 – Medical and Life Insurance Plan	63
Note 7 – Other Post-Employment Benefits (OPEB)	64
Note 8 - Financing and Other Obligations	65
Note 9 - Tax Revenues	71
Note 10 – Interfund Transactions	71
Note 11 – Defined Benefit Pension Plan	72
Note 12 – Commitments and Contingencies	72
(A) Unemployment Benefits	
(B) Construction Commitments	
(C) Operating Leases	
(D) Federal Funding	
Note 13 – Net Asset and Fund Balance Deficits	73
Note 14 – Accounting Pronouncements	73
Note 15 – Subsequent Event	73

Note 1: Summary of Significant Accounting Policies

The State Highway Department was created in 1913 to act as the agent of the State of Missouri (the State) for public roads. The State Highway Commission was created in 1921 with the passage of the Centennial Road Law and was charged with the administration of the network of connecting state highways, including their location, design, construction, and maintenance.

In 1979, the voters of the State passed a constitutional amendment merging the State Highway Department with the Department of Transportation. By statute, the resulting department was named the Missouri Highways and Transportation Department. The constitutional amendment gave the Highways and Transportation Commission (the MHTC or Commission) the authority over all state transportation programs and facilities. The Commission is a bipartisan body of six members appointed by the Governor, with the consent of the Senate, for a term of six years. In 1996, by legislative action, the Missouri Highways and Transportation Department became the Missouri Department of Transportation (MoDOT or Department).

In 2002, several functions from other state agencies were combined with MoDOT. This was the result of legislative action and the Governor's Executive Order, which created the "One-Stop Shop" for motor carrier services (MCS), railroad operators, and overdimension and overweight permitting. In 2003, by Governor's Executive Order, the Division of Highway Safety was transferred from the Department of Public Safety to MoDOT. This change was part of the Governor's Reorganization Plan of 2003, to merge both the Division of Highway Safety and MoDOT activities related to the state highway system and its safe operation. In 2006, the unit that audits motor carrier operators was transferred to MoDOT from the Department of Revenue. This unit is responsible for auditing International Fuel Tax Agreement tax returns and International Registration Plan applications.

(A) Financial Reporting Entity

Governmental Accounting Standards Board (GASB) Statement 14, *The Financial Reporting Entity*, establishes the criteria to be used for defining primary governments, component units, and related organizations. The Department does not meet the GASB's criteria to be reported as its own primary government or other stand-alone government. It is part of the primary government of the State and, like other state agencies, is included in the financial statements of the State. These financial statements report the funds from which MoDOT spends, with only MoDOT appropriations reported for the Missouri General Fund.

Certain legally separate organizations are involved in transportation-related projects, such as the Missouri Transportation Finance Corporation (MTFC) and other transportation corporations. Although these organizations cooperate with the Department to meet their objectives and are included in the financial statements of the State as blended or discretely presented component units, they are not part of the Department's defined reporting entity.

The State's Comprehensive Annual Financial Report may be obtained by writing to the State of Missouri, Office of Administration, Division of Accounting, P. O. Box 809, Jefferson City, MO 65102, or may be accessed at www.oa.mo.gov/acct/.

(B) Government-wide and Fund Financial Statements

1. Government-wide Statements

The government-wide statements of net assets and statements of activities report the overall financial activities of the Department, except for fiduciary activities. Eliminations have been made to minimize the double-counting of internal activities. The financial activities of the Department consist only of governmental activities, which are primarily supported by State taxes and intergovernmental revenues.

The Department administers a single program – Transportation. The statements of activities demonstrate the degree to which the direct expenses of that function are offset by program revenues. Direct expenses are those that are clearly identifiable with the function. Program revenues include (a) charges paid by the recipients of goods or services offered by the program and (b) grants and contributions that are restricted to meeting the operational or capital requirements of the program. Revenues that are not classified as program revenues, including all taxes, are presented as general revenues.

2. Fund Financial Statements

The fund financial statements provide information about the Department's funds, including its fiduciary funds. Separate statements for each fund category – governmental, proprietary, and fiduciary – are presented. The emphasis of fund financial statements is on major governmental funds, each displayed in a separate column. All remaining governmental funds are aggregated and reported as nonmajor funds.

The Department reports the following major governmental funds:

State Highways and Transportation Department Fund (Highway Fund) – This special revenue fund was established by Section 226.200, Revised Statutes of Missouri (RSMo). This fund receives revenues derived from the use of state highways. This fund pays the costs incurred to collect that revenue, to administer and enforce any state motor vehicle laws or traffic regulations, and to provide other related functions.

State Road Fund (Road Fund) – This special revenue fund was constitutionally established to receive monies from the state's motor vehicle sales tax, the federal government, transfers from the Highway Fund, and other related revenues. Disbursements consist of costs incurred to construct, improve, maintain, and administer the state highway system and for debt service payments.

State Road Bond Fund – This debt service fund was constitutionally established to receive monies from the state's motor vehicle sales tax. Monies are used for the repayment of bonds issued by the Commission to fund the construction and reconstruction of the state highway system or for refunding bonds.

Federal Stimulus Fund – This special revenue fund was administratively created in March 2009 to receive American Recovery and Reinvestment Act monies as reimbursement for specific transportation-related projects.

The Department reports the following additional fund types:

Internal Service Funds – These proprietary funds account for the financing of services provided to other funds within the Department and other participating agencies on a cost-reimbursement basis. These funds are used to account for medical and life insurance coverage and self-insurance activities. Department activity comprises the majority of these funds. These funds are included in the government-wide statements by eliminating off-setting revenues and expenses.

Agency Funds – These fiduciary funds account for monies held on behalf of various political subdivisions and other interested parties and will be used to reimburse the Department for expenditures incurred by the Department on behalf of the previously mentioned parties and to collect and administer registration, license fees, and fuel taxes payable to contiguous states and Canadian provinces. These funds are not included in the government-wide statements, because they are held on behalf of various political subdivisions and other interested parties and they are not available for Department use.

(C) Measurement Focus, Basis of Accounting and Financial Statement Presentation

1. Government-wide Financial Statements

The government-wide, proprietary and fiduciary fund financial statements are reported using the economic resources measurement focus and the accrual basis of accounting. Revenues are recorded when earned and expenses are recorded at the time liabilities are incurred, regardless of when the related cash flows take place. Nonexchange transactions in which the Department gives (or receives) value without directly receiving (or giving) equal value in exchange include fuel taxes, sales and use taxes, Medicare Part D federal subsidy, grants, entitlements, and donations. On an accrual basis, revenues from fuel taxes and sales and use taxes are recognized in the fiscal year in which the underlying exchange transaction occurs. Revenues from Medicare Part D, based on the current funding level from the federal government, are recognized in the fiscal year in which the revenue-generating transaction occurs. Because potential retroactive adjustments to the federal subsidy are not measurable, the revenue impact is recognized in the fiscal period in which an adjustment is made by the federal government. Revenues from grants, entitlements, and donations are recognized in the fiscal year in which all eligibility requirements imposed by the provider have been met.

2. Fund Financial Statements

Governmental funds are reported using the current financial resources measurement focus and the modified accrual basis of accounting. Under this method, all revenue sources are recognized when measurable and available. Revenues are considered to be available when they are collectible within the current period or soon enough thereafter to pay liabilities of the current period. For this purpose, the Department, consistent with the State of Missouri, considers revenues to be available if they are collected within 60 days of the end of the current fiscal year. Expenditures are recorded when the related fund liability is incurred, except for principal and interest on general long-term debt, claims and judgments, and compensated absences, which are recognized as expenditures to the extent they have matured. General capital asset acquisitions are reported as expenditures in governmental funds. Proceeds of general long-term debt and acquisitions under capital leases are recorded as other financing sources.

Proprietary funds distinguish operating revenues and expenses from nonoperating items. The Department's operating revenues and expenses generally result from providing services in connection with the internal service funds' principal ongoing operations. The principal operating revenues are charges for insurance premiums. Operating expenses include self-insurance claims, benefits claims, insurance premiums, and administrative expenses. Investment income is reported as nonoperating revenue.

When both restricted and unrestricted resources are available for use, it is the Department's policy to use restricted resources first, then unrestricted resources as they are needed.

(D) Assets, Liabilities, and Net Assets

1. Cash and Cash Equivalents and Investments

Cash and cash equivalents include cash and repurchase agreements, which are investments with original maturities of three months or less. Investments are valued at fair value.

2. Inventories

Inventories, primarily consisting of maintenance and sign shop materials, are valued at cost using the weighted average method. Inventories are recorded in the governmental funds as expenditures when consumed rather than when purchased.

3. Interfund Transactions

The Department has the following types of interfund transactions between Department funds and funds of other State agencies:

Interfund services provided and used – sales and purchases of goods and services between funds for a price approximating their external exchange value. Interfund services provided and used are reported as revenues in seller funds and as expenditures or expenses in purchaser funds. Internal activity is included in the government-wide statements by eliminating off-setting revenues and expenses.

Transfers – flows of assets (such as cash or goods) without equivalent flows of assets in return and without a requirement for repayment. In governmental funds, transfers are reported as other financing uses in the funds making transfers and as other financing sources in the funds receiving transfers.

4. Capital Assets

Capital assets, such as land, buildings, equipment, and infrastructure assets, are reported at cost (or estimated historical cost) as governmental activities in the government-wide financial statements. Infrastructure assets are those assets that are normally immovable and of value to the citizens of the State of Missouri, such as roads, bridges, streets and sidewalks, drainage systems, lighting systems, and similar items. The Department capitalizes assets with an expected useful life of more than one year with a cost greater than \$1,000 for equipment and \$15,000 for buildings and land improvements. No dollar threshold is set for land and infrastructure. Donated capital assets are recorded at their fair market value at the date of the donation.

Capital assets utilized in the governmental funds are recorded as expenditures in the governmental fund financial statements. Depreciation expense, including amortization of leased capital assets, is recorded in the government-wide financial statements.

Capital assets, including infrastructure, are depreciated or amortized on the straight-line method over the asset's estimated useful life. There is no depreciation recorded for land, permanent easements, construction in progress, and infrastructure in progress. Generally, estimated useful lives are as follows:

Vehicles, machinery and equipment 1 to 20 years
Buildings and other improvements 10 to 50 years
Infrastructure 7 to 50 years

5. Deferred Revenue

The Department has recorded deferred revenue in the Road Fund and Highway Fund relating to long-term cost reimbursement receivables and in nonmajor funds relating to local matches for pass-through funds. Deferred revenue in the internal service funds is employee medical insurance premiums received and held for the subsequent month's coverage. These amounts are reported as deferred because they are unearned as of year-end.

6. Compensated Absences

Under the terms of the Department's personnel policy, Department employees are granted 10 to 14 hours of annual leave per month. Additionally, certain employees can accrue a maximum of 240 hours of compensatory time for unpaid overtime. Employees have accrued annual leave and compensatory time available amounting to \$37,898,074 and \$36,841,734 as of June 30, 2009 and 2008, respectively, that is recorded in the government-wide financial statements. Because employees are not paid for accumulated sick leave upon retirement or termination, no liability has been recorded for accumulated sick leave.

7. Bond Premiums, Discounts, and Issuance Costs

In the government-wide financial statements, bond premiums and discounts, including the deferred amount on refunding as well as issuance costs, are deferred and amortized over the life of the bonds using the effective interest method. Bonds payable are reported net of the applicable bond premium or discount and deferred amount on refunding.

In the fund financial statements, governmental fund types recognize bond premiums and discounts, as well as bond issuance costs, during the current period. The face amount of debt issued is reported as other financing sources. Premiums on debt issuances are reported as other financing sources and discounts are reported as other financing uses. Issuance costs, whether or not withheld from the actual debt proceeds received, are reported as debt service expenditures.

8. Pollution Remediation Obligations

MoDOT estimates the components of expected pollution remediation activities and determines whether expected outlays for those components should be accrued as a liability and expensed or, if appropriate, capitalized. Pollution remediation obligations are measured at the current cost of future activities and are valued using the expected cash flow method, which measures the liability based on probability-weighted amounts. The determined liabilities could change over time due to changes in costs of goods and services, changes in remediation technology or changes in laws and regulations governing the remediation efforts.

9. Reservations of Fund Balances

In the fund financial statements, governmental funds report reservations of fund balances to indicate that a portion of the fund balance is not available for appropriations or is restricted by law or contract for a specific purpose.

10. Net Assets

In the government-wide and proprietary fund financial statements, equity is displayed as follows:

Invested in Capital Assets, Net of Related Debt – This consists of capital assets, net of accumulated depreciation, less the outstanding balances of any bonds, notes, or other borrowings that are attributable to the acquisition, construction, or improvement of those assets.

Restricted – This consists of net assets that are legally restricted by outside parties or by law through constitutional provisions or enabling legislation. This also includes unexpended bond or lease proceeds less the related outstanding liability. Total restricted net assets at June 30, 2009 and June 30, 2008, \$678,642,654 and \$1,061,821,340, respectively, were restricted by enabling legislation.

11. Use of Estimates

The preparation of financial statements in conformity with accounting principles generally accepted in the United States of America (GAAP) requires management to make estimates and assumptions that affect the reported amounts of assets, liabilities, and disclosures of contingent assets and liabilities at the date of the financial statements and the reported amounts of revenues, expenses or expenditures and other changes in net assets or fund balances during the reporting period. Actual results could differ from those estimates.

12. Reclassifications

Certain reclassifications have been made to the 2008 financial statements to conform to the 2009 financial statement presentation. This had no effect on net assets.

Note 2: Deposits and Investments

Cash and investments include amounts held by the State Treasurer's Office as required by the state constitution for all state funds of the primary government. Interest income earned on cash and investments in the State Treasury is allocated to the funds based on the respective investment and cash balances. In addition, cash and investments also include funds held in depository banks, as allowed by state statute.

By policy, investments may include time deposits, linked deposits, certificates of deposit, commercial paper, bankers' acceptances, repurchase agreements and reverse repurchase agreements, U.S. Treasury obligations, and federal agency securities. The Department's investments are reported at fair value. While the majority of the Department's investments are pooled in the State Treasury or with the Department of Revenue, a portion is held at banks outside those state agencies. At June 30, 2009 and 2008, the Department's portfolio of non-pooled funds had \$133,822,474 and \$135,563,506, respectively, of uninsured, unregistered investments held in the Commission's or State's name. Also at June 30, 2009 and 2008, the Department had book balances of \$44,474,493 and \$2,876,789, respectively, of repurchase agreements. Of the total repurchase agreements' bank balances of \$45,759,134 and \$5,389,002 at June 30, 2009 and 2008, respectively, securities were held by a financial institution's trust department in the Commission's or State's name, except that at June 30, 2008, \$2,631,987 was not collateralized.

Interest Rate Risk – The State Treasurer's Office policy states it will minimize the risk the market value of investments will fall due to changes in general interest rates by maintaining an effective duration of less than 1.5 years and holding at least 40 percent of the portfolio's total market value in securities with a maturity of 12 months or less. MoDOT's policy for the investment portfolios of non-pooled funds states they are to be structured so securities mature to meet cash requirements for ongoing operations, thereby avoiding the need to sell securities on the open market prior to maturity. Of the total non-pooled investments, \$133,607,306 is highly sensitive to interest rate changes, because the investments are callable or subject to prepayment. The effective maturities are disclosed based on assumptions provided by the Department's investment advisor.

Credit Risk – The State Treasurer's Office policy states it will minimize the risk of loss due to the failure of a security issuer or backer by pre-approving financial institutions, companies, brokers, and dealers, and conducting regular credit monitoring and due diligence. MoDOT's policy for the investment portfolios of non-pooled funds states they are to be limited to the safest types of securities, as described above. The policies for both portfolios require diversification so potential losses on individual securities will be minimized.

Concentration of Credit Risk – The policies of both the State Treasurer's Office and MoDOT state investments are to be diversified and limits are set to minimize the risk of loss resulting from excess concentration in a specific maturity, issuer or class of security. The asset allocation is periodically reviewed by the State Treasurer and the Department's investment advisor. At June 30, 2009 and 2008, no investments in any one organization (other than those issued or sponsored by the U.S. Government and those in pooled investments) represented five percent of total investments.

At June 30, 2009, the Department's cash and investments consisted of the following:

	State Highways and Transportation Department Fund	State Road Fund	State Road Bond Fund	Nonmajor Funds	Internal Service Funds	Agency Funds
Cash and investments: Cash and investments pooled in the State						
Treasury Cash deposited with	\$9,987,731	\$527,324,603	\$18,804,447	\$22,689,616	\$	\$
banks					2,445	
U.S. agency obligations					84,484,167	
U.S. Treasury obligations					15,168	
Certificate of deposit						
Repurchase agreements					19,926,853	
	\$9,987,731	\$527,324,603	\$18,804,447	\$22,689,616	\$104,428,633	\$
Restricted assets: Cash and investments pooled in the State	·	· · · · · · · · · · · · · · · · · · ·	· _ · _ · _ ·		· · · · · · · · · · · · · · · · · · ·	·
Treasury Cash and investments pooled with the Mo.	\$	\$ 73,665,583	\$	\$	\$	\$
Dept. of Revenue Cash deposited with						4,525,832
banks		5,476,868				205
U.S. agency obligations		6,334,518				42,788,621
U.S. Treasury obligations					200,000	
Certificate of deposit					100,000	
Repurchase agreements						24,547,640
-	\$	\$ <u>85,476,969</u>	\$	\$ <u></u>	\$300,000	\$ <u>71,862,298</u>

At June 30, 2008, the Department's cash and investments consisted of the following:

	State					
	Highways and Transportation Department Fund	State Road Fund	State Road Bond Fund	Nonmajor Funds	Internal Service Funds	Agency Funds
Cash and investments: Cash and investments pooled in the State						
Treasury Cash deposited with	\$6,645,976	\$912,894,240	\$14,409,344	\$27,002,267	\$	\$
banks					5.048	
U.S. agency obligations					93,036,928	
U.S. Treasury obligations					13,364	
Certificate of deposit					9,247	
Repurchase agreements					2,091,636	
,	\$ <u>6,645,976</u>	\$ <u>912,894,240</u>	\$ <u>14,409,344</u>	\$ <u>27,002,267</u>	\$95,156,223	\$
Restricted assets: Cash and investments pooled in the State						
Treasury Cash and investments pooled with the Mo.	\$	\$ 73,879,226	\$	\$	\$	\$
Dept. of Revenue Cash deposited with						7,199,488
banks						1,179,242
U.S. agency obligations						42,313,215
U.S. Treasury obligations					200,000	
Certificate of deposit					100,000	
Repurchase agreements						<u>785,153</u>
	\$	\$ <u>73,879,226</u>	\$	\$ <u></u>	\$ <u>300,000</u>	\$ <u>51,477,098</u>

At June 30, 2009, the Department's investments had the following maturities:

		Investment maturities (in years)				
Investment type	Fair Value	Less than 1	1 to 5	6 to 10		
Repurchase agreements	\$ 44,474,493	\$ 44,474,493	\$	\$		
Certificate of deposit	100,000	100,000				
U.S. Treasury obligations	215,168		215,168			
U.S. agency obligations	133,607,306	71,735,318	58,923,755	2,948,233		
3 , 3	\$ <u>178,396,967</u>	\$116,309,811	\$ <u>59,138,923</u>	\$2,948,233		

At June 30, 2008, the Department's investments had the following maturities:

		Investment mate	urities (in years)
Investment type	Fair Value	Less than 1	1 to 5
Repurchase agreements	\$ 2,876,789	\$ 2,876,789	\$
Certificate of deposit	109,247	109,247	
U.S. Treasury obligations	213,364	213,364	
U.S. agency obligations	135,350,142	110,637,094	24,713,048
	\$ <u>138,549,542</u>	\$ <u>113,836,494</u>	\$ <u>24,713,048</u>

At June 30, 2009 and 2008, the Department's investments were rated as shown below. This disclosure does not include repurchase agreements, pooled investments, or the certificate of deposit.

Investment Type	Moody's	Standard and Poors	Fair Value		
			2009	2008	
U.S. agency obligations	Aaa		\$ 92,128,007	\$133,146,011	
U.S. agency obligations		AAA	31,135,337		
U.S. agency obligations	not rated	not rated	10,343,962	2,204,131	
U.S. Treasury obligations	Aaa		215,168	213,364	
			\$ <u>133,822,474</u>	\$ <u>135,563,506</u>	



This page intentionally left blank

Note 3: Receivables

Reimbursement receivables consist of billings to outside entities for repayment of expenditures incurred by MoDOT. Also included are miscellaneous receivables from contractors and others. Reimbursement receivables are shown net of an allowance for doubtful accounts of \$1,615,773 and \$1,395,296 at June 30, 2009 and 2008, respectively. The Department provides an allowance based upon a review of the outstanding receivables, historical collection information and existing economic conditions.

Contributions receivable consists of amounts due from participating employers and members in the Department's insurance and risk management plans. The federal government receivable represents funds to be received on federally-participating projects. Loans receivables represent loans to cities and counties for nonhighway-related projects, such as airport improvements. The contractual agreement receivable consists of an arrangement with the State's Department of Revenue related to license plate reissuance.

Receivables at June 30, 2009 for the government's individual major funds, nonmajor funds, and internal service funds were as follows:

	State Highways and Transportation Department Fund	State Road Fund	State Road Bond Fund
State taxes, licenses, and fees	\$109,836,125	\$ 15,095,944	\$8,148,922
Federal government Miscellaneous:		41,534,217	
Reimbursements	2,814,617	52,093,979	
Interest	193.565	2.723.655	96,727
Contributions		2,720,000	
Total miscellaneous	3,008,182	54,817,634	96,727
Contractual agreement		3,090,920	
Loans			
	\$ <u>112,844,307</u>	\$ <u>114,538,715</u>	\$ <u>8,245,649</u>

Receivables at June 30, 2008 for the government's individual major funds, nonmajor funds, and internal service funds were as follows:

	State Highways and Transportation Department Fund	State Road Fund	State Road Bond Fund
State taxes, licenses, and fees	\$107,660,143	\$14,368,511	\$10,293,434
Federal government Miscellaneous:		37,631,133	
Reimbursements	1,056,508	27,508,027	
Interest	329,273	5,711,092	120,222
Contributions			
Total miscellaneous	<u>1,385,781</u>	33,219,119	120,222
Contractual agreement		4,003,916	
Loans			
	\$ <u>109,045,924</u>	\$ <u>89,222,679</u>	\$ <u>10,413,656</u>

Federal Stimulus Fund	Nonmajor Funds	Internal Service Funds	Total	Due Within One Year
\$	\$ 586,374	\$	\$133,667,365	\$133,667,365
10,313,064	9,603,506		61,450,787	61,450,787
	421,280	460,557	55.790.433	52,632,384
	71,264	428,653	3,513,864	3,513,864
		1,320,167	1,320,167	1,320,167
	492,544	2,209,377	60,624,464	57,466,415
			3,090,920	3,090,920
	2,828,123		2,828,123	464,345
\$10,313,064	\$ <u>13,510,547</u>	\$2,209,377	\$261,661,659	\$256,139,832

Nonmajor Funds	Internal Service Funds	Total	Due Within One Year
\$ 997,254	\$	\$133,319,342	\$131,495,813
6,165,169		43,796,302	43,796,302
30,089	72,200	28,666,824	24,295,508
116,933	666,997	6,944,517	6,944,517
	1,244,400	1,244,400	1,244,400
147,022	1,983,597	36,855,741	32,484,425
		4,003,916	4,003,916
2,318,237		2,318,237	460,744
\$9,627,682	\$1,983,597	\$220,293,538	\$212,241,200

Note 4: Capital Assets

Changes in capital assets for the year ended June 30, 2009 are summarized below:

	Beginning Balance	Additions	Deletions/ Retirements	Transfers	Ending <u>Balance</u>
Nondepreciable capital assets					
Land	\$ 2,359,039,742	\$ 2,613,065	\$ 6,750,811	\$ 50,727,531	\$ 2,405,629,527
Construction in progress	165,369,263	95,627,872	Ψ 0,730,011	(70,688,234)	190,308,901
Infrastructure in progress	2,672,051,651	1,169,498,939		(1,380,510,195)	2,461,040,395
Total nondepreciable	2,072,031,031	1,100,400,000		(1,000,010,100)	2,401,040,000
capital assets	5,196,460,656	1,267,739,876	6,750,811	(1,400,470,898)	5,056,978,823
Depreciable capital assets	0,100,400,000	1,207,700,070	0,700,011	(1,400,470,000)	0,000,010,020
Land improvements	14,412,383			552,456	14,964,839
Buildings	212,256,354	110,274	1,814,526	18,976,448	229,528,550
Equipment	278,181,633	23,754,010	12,286,633		289,649,010
Vehicles	179,653,968	15,008,859	7,256,815		187,406,012
Infrastructure	41,257,723,313		37,649,253	1,380,510,195	42,600,584,255
Total depreciable capital			<u> </u>		
assets	41,942,227,651	38,873,143	59,007,227	1,400,039,099	43,322,132,666
Accumulated depreciation					
Land improvements	7,462,328	543,181			8,005,509
Buildings	75,387,932	8,135,175	1,313,569	(431,799)	81,777,739
Equipment	154,879,879	21,738,751	11,126,373		165,492,257
Vehicles	115,167,243	15,688,418	6,910,993		123,944,668
Infrastructure	20,393,782,055	703,548,827	37,649,253		21,059,681,629
Total accumulated					
depreciation	20,746,679,437	749,654,352	57,000,188	(431,799)	21,438,901,802
Total depreciable capital					
assets, net	<u>21,195,548,214</u>	(710,781,209)	2,007,039	1,400,470,898	<u>21,883,230,864</u>
Total net capital assets	\$ <u>26,392,008,870</u>	\$ <u>556,958,667</u>	\$ <u>8,757,850</u>	\$	\$ <u>26,940,209,687</u>

Changes in capital assets for the year ended June 30, 2008 are summarized below:

	Beginning Balance	Additions	Deletions/ Retirements	Transfers	Ending Balance
	Dalatice	Additions	Ketirements	Hallsters	Dalance
Nondepreciable capital assets					
Land	\$ 2,238,235,277	\$ 96,566	\$ 2,929,052	\$ 123,636,951	\$ 2,359,039,742
Construction in progress	212,571,687	78,201,436		(125,403,860)	165,369,263
Infrastructure in progress	2,733,987,396	1,028,231,625		(1,090,167,370)	2,672,051,651
Total nondepreciable					
capital assets	5,184,794,360	1,106,529,627	2,929,052	(1,091,934,279)	5,196,460,656
Depreciable capital assets					
Land improvements	13,946,880	21,131		444,372	14,412,383
Buildings	211,685,130	622,846	1,374,159	1,322,537	212,256,354
Equipment	275,888,304	26,504,574	24,211,245		278,181,633
Vehicles	179,636,263	9,818,207	9,800,502		179,653,968
Infrastructure	40,251,481,313		83,925,370	1,090,167,370	41,257,723,313
Total depreciable capital					
assets	40,932,637,890	36,966,758	<u>119,311,276</u>	1,091,934,279	41,942,227,651
Accumulated depreciation					
Land improvements	6,968,256	494,072			7,462,328
Buildings	69,275,452	7,016,771	904,291		75,387,932
Equipment	155,087,868	22,401,896	22,609,885		154,879,879
Vehicles	107,625,275	16,753,400	9,211,432		115,167,243
Infrastructure	19,777,917,094	699,790,331	83,925,370		20,393,782,055
Total accumulated					
depreciation	20,116,873,945	746,456,470	<u>116,650,978</u>		20,746,679,437
Total depreciable capital					
assets, net	20,815,763,945	(709,489,712)	2,660,298	1,091,934,279	21,195,548,214
Total net capital assets	\$ <u>26,000,558,305</u>	\$ <u>397,039,915</u>	\$ <u>5,589,350</u>	\$	\$ <u>26,392,008,870</u>

Note 5: Risk Management

The Department is exposed to various risks of loss related to torts; theft of, damage to, and destruction of assets; errors and omissions; injuries to employees; and natural disasters. In addition, various lawsuits against the Department arise incident to the Department's normal operations. These risks have been classified as workers' compensation, vehicle liability, general liability, condemnation and inverse condemnation, contractor suits, employment suits, environmental regulatory liability, and levy and drainage district suits. It is the policy of the Department to manage its risks internally, with the exception of purchased earthquake and major building insurance policies. No insurance settlements exceeded coverage in the last three years. In addition, all State employees and officers are covered by the State's Legal Expense Fund.

(A) Workers' Compensation, Vehicle and General Liabilities

The Department sets aside assets for the settlement of workers' compensation, vehicle liability and general liability claims in an internal service fund, the MHTC Self-Insurance Fund. Section 537.610, RSMo limits the liability of the State and its public entities on claims within the scope of Sections 537.600 to 537.650 RSMo, except for those claims governed by the provisions of the Missouri Workers' Compensation Law, Chapter 287, RSMo. The limits were \$2,525,423 and \$2,418,992 for all claims arising out of a single accident or occurrence, and \$378,814 and \$362,849 for any one person in a single accident or occurrence, at June 30, 2009 and 2008, respectively, as set by the Missouri Department of Insurance.

Estimated pending self-insurance claims represent the expected losses to be realized on known claims pending and include minor non-incremental claims adjustment expenses. Estimated unreported claims represent expected losses or claims incurred but not reported. Amounts are reported based on actuarial calculations. Liabilities for incurred losses related to workers' compensation, and general and vehicle liability claims are reported at their discounted value, assuming an investment yield of 4 percent.

Changes in pending self-insurance claims and incurred but not reported claims for workers' compensation, vehicle and general liability during the past two years are as follows:

	Beginning Balance	and Estimate Changes	Claim Payments	Ending Balance
2009	\$ 65,171,440	\$18,461,630	\$ 14,856,627	\$ 68,776,443
2008	\$ 51,314,552	\$31,448,355	\$ 17,591,467	\$ 65,171,440

(B) Other Claims

Claims for condemnation and inverse condemnation, contractor suits, levy and drainage district suits, environmental regulatory liability, and employment suits are paid from the State Road Fund. Liabilities are reported when it is probable that a loss has occurred and the amount of that loss can be reasonably estimated. As listed in the Financing and Other Obligations note disclosure, the Department has approximately \$5,926,304 and \$1,775,783 in claims and judgments payable at June 30, 2009 and 2008, respectively. The Department is involved in other such suits for which no liability has been recorded, as a probable loss has not occurred. The aggregate potential liability of all claims deemed probable or possible to result in a loss was estimated to be approximately \$9,111,304 and \$5,589,783 as of June 30, 2009 and 2008, respectively. These estimates are within a range of \$6,961,447 to \$41,555,547 and \$3,167,783 to \$18,674,783 as of June 30, 2009 and 2008, respectively.

Note 6: Medical and Life Insurance Plan

The MoDOT and Missouri State Highway Patrol (MSHP) Insurance Plan (the Medical and Life Insurance Plan) Internal Service Fund accounts for the medical coverage provided on a self-insured basis and life insurance benefits underwritten by a commercial insurance company. These benefits are available to employees, retirees, certain disabled employees, spouses, certain dependents, and survivors of deceased employees and retirees of the Department, the Missouri State Highway Patrol, and the MoDOT and Patrol Employees' Retirement System. Changes to plan benefits and funding are required to be approved by the Commission. Incurred but not reported claims of \$12,000,000 and \$12,400,000 were reported in the Medical and Life Insurance Plan as of June 30, 2009 and 2008, respectively.

Claims incurred but not reported represent estimated unreported claims. This liability is established from an actuarial report, which is based on data provided by the Department and claims administrators. Changes in this incurred but not reported claims liability during the past two years are as follows:

		Current Claims		
	Beginning Balance	and Estimate Changes	Claim <u>Payments</u>	Ending <u>Balance</u>
2009	\$ 12,400,000	\$95,637,552	\$ 96,037,552	\$ 12,000,000
2008	\$ 11,000,000	\$94,445,290	\$ 93,045,290	\$ 12,400,000

Note 7: Other Post-Employment Benefits (OPEB)

The Department provides a portion of health care insurance through the Medical and Life Insurance Plan, as discussed in the prior Note, in accordance with Section 104.270, RSMo. For purposes of reporting OPEB costs and obligations in accordance with Governmental Accounting Standards Board (GASB) Statement 45, the Insurance Plan is considered an agent multiple-employer defined benefit plan. Eligible members are employees who retire from the Department with a minimum of 5 years of state service and who participate in the Medical and Life Insurance Plan. Premiums vary by coverage categories, which include retirees, certain disabled employees, spouses, certain dependents, and survivors of deceased employees and retirees. Members' and the Department's required contribution rates average approximately 51.0 percent and 49.0 percent, respectively, of total premiums. Plan member contributions range from \$11 to \$586 per month. The medical insurance benefits, and employer and member contribution amounts, are recommended by the Medical and Life Insurance Plan's Board of Trustees and are approved by the Commission. The Insurance Plan is financed on a pay-as-you-go basis. These other post-employment benefit costs are included in the Medical and Life Insurance Plan Internal Service Fund.

The Department's portion of the total Plan's annual OPEB cost of \$90.9 million and \$96.3 million was \$65.8 million and \$69.7 million as of June 30, 2009 and 2008, respectively. The Department contributed \$19.0 million in fiscal years 2009 and 2008, 29.0 percent and 27.0 percent, including implicit rate subsidies, during fiscal years 2009 and 2008, respectively. Although funding is not related to payroll amounts, an equivalent Annual Required Contribution (ARC) rate would be 24.6 percent and 26.5 percent of annual covered payroll of \$267,292,152 and \$262,657,307 for fiscal years 2009 and 2008, respectively. The Department's share of the \$136.7 million and \$71.1 million OPEB obligation was \$97.5 million and \$50.7 million at June 30, 2009 and 2008, respectively. MoDOT's share of the changes in the Plan's net OPEB obligation at June 30, 2009 is as follows:

Normal cost	\$ 23,845,869
Amortization payment	42,564,589
Interest on net OPEB obligation	2,534,574
Adjustment to ARC	(3,140,737)
Annual OPEB cost	65,804,295
Contributions	<u>(19,039,491)</u>
Increase in net OPEB obligation	46,764,804
Net OPEB Obligation – beginning of year	<u>50,691,490</u>
Net OPEB Obligation – end of year	\$ <u>97,456,294</u>

Based on an actuarial report dated July 1, 2007, the Plan's total actuarial accrued liability is \$935.7 million. Because the Plan is an internal service fund of the Department, the Plan's assets have not been set aside; therefore, there is no actuarial value of assets. The Department's portion of the actuarial accrued liability at year-end was as follows:

\$ 686,992,459
\$ <u>686,992,459</u>
0%
\$ 267,292,152
257%

Actuarial valuations reflect a long-term perspective and involve estimates of the value of reported amounts and assumptions about the probability of events far into the future. These calculations are subject to continual revision as actual results are compared to past expectations and new estimates are made about the future. A Schedule of Funding Progress, presented as Required Supplementary Information, follows the Notes to the Financial Statements. As allowed by the GASB, this reporting requirement is being implemented prospectively, as data is not available for prior years. Over time, a Schedule of Funding Progress presents trend information about whether the actuarial value of plan assets is increasing or decreasing relative to the actuarial accrued liability for benefits. The actuarial calculations have been based on the substantive plan in place at the time of valuation and on the pattern of cost sharing between the employers and members at that point.

The actuarial methods and assumptions utilized in the valuation were as follows:

Actuarial cost method UAAL amortization method UAAL amortization period, closed/open Investment return (discount) rate Healthcare cost trend rate projected unit credit level dollar amount 30 years, open 5.0% 10%, decreasing to 5% in 2012

Note 8: Financing and Other Obligations

Changes in long-term obligations for the year ended June 30, 2009 were as follows:

Obligation	Beginning Balance	Additions	Reductions	Discount <u>Accreted</u>	Ending Balance	Due Within One Year
State road bonds	\$2,298,080,000	\$142,735,000	\$ 84,890,000	\$	\$2,355,925,000	\$ 88,285,000
Advances from other						
entities	16,042,464	1,556,026	2,904,453		14,694,037	1,577,983
Advances from State of						
Missouri component units	5,829,581	300,000	5,950,343	120,762	300,000	
Federal Highway						
Administration loan	12,169,793				12,169,793	
Capital leases	28,442,871	581,389	9,377,843		19,646,417	8,591,150
Claims and judgments	1,775,783	5,105,895	955,374		5,926,304	2,964,755
Compensated absences	36,841,734	26,526,222	25,469,882		37,898,074	25,469,882
Other post-employment						
benefits	50,691,490	46,764,804			97,456,294	
Pollution remediation		153,657			<u>153,657</u>	<u>153,657</u>
	\$ <u>2,449,873,716</u>	\$ <u>223,722,993</u>	\$ <u>129,547,895</u>	\$ <u>120,762</u>	\$ <u>2,544,169,576</u>	\$ <u>127,042,427</u>
Amortization of financing activ	ity:					
difference					(19,125,686)	
Capital lease termination					(151,960)	
Discount					(145,715)	
Premium					98,743,148	
					\$ <u>2,623,489,363</u>	

Changes in long-term obligations for the year ended June 30, 2008 were as follows:

Obligation	Beginning Balance	Additions	Reductions	Discount Accreted	Ending <u>Balance</u>	Due Within One Year
State road bonds	\$1,833,795,000	\$526,800,000	\$ 62,515,000	\$	\$2,298,080,000	\$ 84,890,000
Advances from other entities	12,923,480	4,538,796	1,419,812		16,042,464	2,704,453
Advances from State of Missouri component units	18,529,744		12,921,073	220,910	5,829,581	5,662,660
Federal Highway Administration loan	15,000,000		2,830,207		12,169,793	
Capital leases	35,224,693	23,747,581	30,529,403		28,442,871	8,753,575
Claims and judgments	7,472,187	313,084	6,009,488		1,775,783	1,650,783
Compensated absences Other post-employment	34,843,085	29,579,434	27,580,785		36,841,734	27,580,785
benefits		50,691,490			50,691,490	
	\$ <u>1,957,788,189</u>	\$635,670,385	\$ <u>143,805,768</u>	\$ 220,910	\$ <u>2,449,873,716</u>	\$ <u>131,242,256</u>
Amortization of financing activ	rity:					
difference					(21,370,987)	
Capital lease termination					(344,719)	
Discount					(160,275)	
Premium					108,280,218	
					\$ <u>2,536,277,953</u>	

Payments on state road bonds are made from the Road Fund and the Road Bond Fund. Compensated absences are liquidated by the governmental funds from which the related salaries are paid. All other long-term obligation payments are made from the Road Fund.

The detail of long-term debt is as follows:

State road bonds:	2009	2008
Series A 2000 State Road bonds, originally issued for \$250,000,000, to accelerate projects in the Department's five-year plan due in annual installments of \$6,610,000 to \$13,315,000 beginning February 1, 2002 through 2013; interest varying from 4.30 percent to 5.63 percent; secured by revenues collected under Article IV, Section 30(b) of the Missouri Constitution.	\$ 38,310,000	\$ 49,700,000
Series A 2001 State Road bonds, originally issued for \$200,000,000, to finance projects in conformity with the priorities established in the 1992 plan developed by the Department due in annual installments of \$7,110,000 to \$10,535,000 beginning February 1, 2003 through 2015; interest varying from 2.25 percent to 5.125 percent; secured by revenues collected under Article IV, Section 30(b) of the Missouri Constitution.	40,115,000	48,890,000
Series A 2002 State Road bonds originally issued for \$203,000,000, to finance projects in conformity with the priorities established in the 1992 plan developed by the Department due in annual installments of \$7,435,000 to \$10,075,000 beginning February 1, 2004 through 2015; interest varying from 3.00 percent to 5.25 percent; secured by revenues collected under Article IV, Section 30(b) of the Missouri Constitution.	46,185,000	54,670,000
Series A 2003 State Road bonds, originally issued for \$254,000,000, to finance projects in conformity with the priorities established in the 1992 plan developed by the Department due in annual installments of \$8,125,000 to \$18,910,000 beginning February 1, 2005 through 2023; interest varying from 2.00 percent to 5.00 percent; secured by revenues collected under Article IV, Section 30(b) of the Missouri Constitution.	146,555,000	157,445,000
Series 2006 Refunding State Road bonds, originally issued for \$394,870,000, to advance refund certain portions of Series A 2000 through 2003 State Road bonds; due in annual installments of \$13,110,000 to \$61,200,000 beginning February 1, 2013 through 2022; interest varying from 4.00 percent to 5.00 percent; secured by revenues collected under Article IV, Section 30(b) of the Missouri Constitution.	394,870,000	394,870,000
Series A 2005 State Road bonds, originally issued for \$278,660,000, to finance projects pursuant to the Smoother, Safer, Sooner road and bridge program, due in annual installments of \$23,835,000 to \$33,940,000 beginning May 1, 2006 through 2015; interest varying from 2.50 percent to 5.00 percent; secured by revenues collected under Article IV, Section 30(b) of the Missouri Constitution.	181,210,000	206,785,000
Series B 2005 State Road bonds, originally issued for \$72,000,000, to finance projects pursuant to the Smoother, Safer, Sooner road and bridge program, demand bonds due in 2015; variable interest rate determined weekly, not to exceed 10 percent or the maximum rate permitted by law; secured by revenues collected under Article IV, Section 30(b) of the Missouri Constitution. See Variable Rate Demand Bonds subsection.	58,920,000	58,920,000
Series A 2006 State Road bonds, originally issued for \$296,670,000, to finance projects pursuant to the Smoother, Safer, Sooner road and bridge program; due in annual installments of \$10,000,000 to \$49,085,000; beginning in 2009 through 2021; interest varying from 3.75 percent to 5.00 percent; secured by revenues collected under Article IV, Section 30(b) of the Missouri Constitution.	286,670,000	296,670,000
Series B 2006 State Road bonds, originally issued for \$503,330,000, to finance projects pursuant to the Smoother, Safer, Sooner road and bridge program due in annual installments of \$67,735,000 to \$121,210,000 beginning in 2022 through 2026; interest varying from 4.50 percent to 5.00 percent; secured by revenues collected under Article IV, Section 30(b) of the Missouri Constitution.	503,330,000	503,330,000

Series A 2007 State Road bonds, originally issued for \$526,800,000, to finance projects pursuant to the Smoother, Safer, Sooner road and bridge program due in annual installments of \$1,600,000 to \$69,765,000 beginning in 2009 through 2027; interest varying from 4.00 percent to 5.25 percent; secured by revenues collected under Article IV, Section 30(b) of the Missouri Constitution.

517,025,000 526,800,000

Series A 2008 Federal Reimbursement State Road Bonds, originally issued for \$142,735,000, to finance federally-eligible projects, including the new I-64 project in St. Louis, due in annual installments of \$7,140,000 to \$12,870,000 beginning in 2011 through 2025; interest varying from 3.00 percent to 5.00 percent; secured by revenues collected from federal highway reimbursements.

<u>142,735,000</u> <u>---</u> \$ 2,355,925,000 \$ 2,298,080,000

The Series 2000, 2001, 2002, and 2003 bonds are Senior Bonds and would take priority in payment over other bonds. The Series A 2005 and Series A and B 2006 bonds are First Lien bonds. The Series B 2005 bonds are Third Lien bonds. The Series A 2007 bonds are Second Lien bonds. The Series A 2008 bonds are First Lien bonds on federal highway reimbursement revenues. As tax-exempt issuances, these bonds are subject to federal arbitrage regulations. Spending requirements have been met and no arbitrage rebates have been owed.

Variable Rate Demand Bonds

The Series B 2005 State Road bonds were issued as variable rate instruments with weekly rate changes. The remarketing agents determine the interest rate as the lowest rate that will permit the bonds to be sold at par. During the year, interest rates ranged from 0.16 percent to 8.41 percent. Accrued interest is paid on a monthly basis. These bonds are demand obligations and are subject to tender. If the tendered bonds cannot be remarketed, the remarketing agents have agreed to purchase the bonds and hold them for a maximum of 180 days. The remarketing agents receive quarterly fees of 7.5 basis points of amounts outstanding to provide the service.

Under an irrevocable letter of credit issued by State Street Bank and Trust Company, the bank is obligated to pay the bond trustee the purchase price of bonds not remarketed. The letter of credit expires July 21, 2012.

If monies are drawn on the letter of credit, the Commission may pay the purchase price of the bonds or obtain a liquidity advance, payable 60 days following the advance, with interest at the federal funds rate plus 0.5 percent. The Commission may enter into a term loan of up to three years bearing interest at a rate equal to the federal funds rate plus 1.5 percent. If the term loan were to be utilized because the outstanding amount of \$58,920,000 was not resold, the Commission would be required to pay approximately \$10,123,000 semi-annually for 3 years, assuming a 1.75 percent interest rate. The Department pays quarterly fees of 17 basis points to the bank.

In October 2008, due to the volatile interest rate environment, one remarketing agent was not able to remarket all of the bonds. As a result, the Commission drew funds three times from the letter of credit, creating bank bonds. The remarketing agent was successful in November 2008 in remarketing the \$2,489,417 in bonds, at a cost of \$8,177. As of June 30, 2009, all bonds have been remarketed and there was no outstanding balance on the letter of credit.

Defeased Debt

In December 2006 (fiscal year 2007), the Commission defeased \$407.6 million of outstanding State Road Bonds by placing funds into an irrevocable trust to provide for future debt service payments of portions of Series 2000 through 2003 bonds. Accordingly, the trust account assets and those portions of the bonds are excluded from the Department's financial statements. The amounts of outstanding bonds considered defeased at June 30, 2009 are as follows:

Bond Series	Principal <u>Defeased</u>
2000 A 2001 A 2002 A 2003 A	\$135,980,000 105,075,000 109,165,000 57,390,000
Total	\$407,610,000

Advances from other entities:	2009	2008
County of St. Charles to provide a location, needs, and cost study of a river crossing on Highway 40 between St. Louis County and St. Charles County; principal due on July 1, 2020; no interest will accrue.	\$ 644,498	\$ 644,498
City of O'Fallon to accelerate a portion of the Route 364 (Page Avenue Extension) project, which consists of constructing a south outer road parallel to Route N between Winghaven Boulevard to Missouri Route K; principal due July 1, 2015; no interest will accrue.	8,835,335	8,835,335
City of Monett to make improvements to Route 60 in Barry County from 1.2 miles east of Route 37 to 1.8 miles east of Route 37; principal due in 2010; no interest will accrue.	1,120,692	1,120,692
City of O'Fallon to extend Bryan Road from Feise Road to Route N across the Route 364 (Page Avenue Extension) right of way; principal due on December 31, 2008; no interest will accrue.		790,000
County of St. Charles to make improvements to Routes I-70 and K; principal due July 1, 2009; no interest will accrue. Final payment was processed in June 2009.		200,000
City of Joplin to make improvements to the intersection of Route FF, Route 43, and 32^{nd} Street; principal due August 31, 2008 and 2009; no interest will accrue.	457,291	2,115,856
City of Columbia to make improvements to Route 763; principal due July 1, 2010; no interest will accrue.	1,251,568	1,251,568
City of Columbia to make improvements to Route 63 at Gans Road; principal due August 1, 2010; no interest will accrue.	970,719	970,719
City of Chillicothe to make improvements to Route 65; principal due August 31, 2010; no interest will accrue.	193,365	58,558
American Energy Producers to make improvements to Route 65; principal due in fiscal year 2011; no interest will accrue.	183,750	55,238
Springfield Underground to make improvements to Route 744; principal due August 1, 2010; no interest will accrue.	998,251	
Joplin Special Road District to make improvements at Route 43 and Douglas Fir Road; principal due August 1, 2011; no interest will accrue.	38,568 \$ 14,694,037	\$ <u>16,042,464</u>

Advances from State of Missouri component units:	2009	2008
Highway 179 Transportation Corporation for the construction of Highway 179; principal payments due yearly through August 1, 2008; principal payments range from \$2,140,734 to \$3,784,974.	\$	\$ 3,784,974
210 Highway Transportation Development District for the widening of 210 Highway; principal payments will occur yearly on July 1, through 2008; principal payments range from \$965,504 to \$2,375,000; no interest will accrue.		- 1,877,686
Missouri Transportation Finance Corporation for right of way and construction-related cost for two additional lanes on Highway 63; principal and interest payments will occur yearly on July 1, through fiscal year 2010; the interest rate is 3.232 percent. Final payment was processed in June 2009.		- 166,921
Missouri Transportation Finance Corporation to make improvements to Route 47 in the City of Warrenton; principal due August 1, 2010; interest to be paid by City.	300,000 \$ 300,000	·
Federal loan: Federal Highway Administration loan; for the extension of Page Avenue in St. Charles; principal payments due beginning fiscal year 2008 through 2011, no interest will accrue.	\$ <u>12,169,79</u> 3	3 \$ <u>12,169,793</u>

Annual debt service requirements to maturity are indicated in the following schedule. The interest amounts for the demand obligation bonds reflect the year-end rate of 0.22 percent and are based upon the current debt service schedule.

Fiscal Year	Principal Due Interest Due		_	Total Due		
State Road Bonds						
2010	\$	88,285,000	\$ 112	,781,500	\$ 2	201,066,500
2011		99,885,000	108	,646,238	:	208,531,238
2012		121,135,000	103	,916,217	2	225,051,217
2013		129,910,000	98	,983,473	2	228,893,473
2014		135,920,000	93	,458,935	2	229,378,935
2015-2019		747,920,000	372	,152,866	1,	120,072,866
2020-2024		750,920,000	178	,197,103	9	929,117,103
2025-2027		281,950,000	22	,096,064	;	304,046,064
	\$ <u>2,</u> :	355,925,000	\$ <u>1,090</u>),232,396	\$ <u>3,</u> 4	446,157,396
Advances from other entities						
2010	\$	1,577,983	\$		\$	1,577,983
2011		3,597,653				3,597,653
2012		38,568				38,568
2013						
2014						
2015-2019		8,835,335				8,835,335
2020-2021	_	644,498				644,498
	\$	14,694,037	\$		\$	14,694,037
Advances from State of Missouri component units						
2011	\$	300,000	\$		\$	300,000
Federal Loan						
2011	\$	12,169,763	\$		\$	12,169,763

House Bill 1742, signed by the Governor on May 30, 2000, authorized the Department to issue bonds of \$2.25 billion through 2006, with no more than \$500.0 million issued in any one year. Under Constitutional Amendment 3, approved by Missouri voters on November 2, 2004, the authority of the Commission to issue State Road bonds is not subject to statutory provisions.

In December 2003, the Commission entered into a line-of-credit with the MTFC. The maximum amount available in the line-of-credit is the total uncommitted balance of the MTFC accounts. The primary purpose of the loan is to finance federally funded construction projects in the event of federal reimbursement delays for Road Fund projects. The Commission will make a lump-sum payment of principal and interest three months after the loan is advanced. At June 30, 2009 and 2008, no advances had been made to MoDOT on the line-of-credit agreement.

Capital lease obligations:

The Department is committed under several capital leases to finance the acquisition of various vehicles and equipment, as well as a building. Lease-purchase agreements for equipment, vehicles, and the building grant a security interest in the related capital assets. The assets acquired through these capital leases are included in capital assets as follows:

	2009	2008
Building	\$ 4,106,522	\$ 3,996,000
Equipment	3,594,246	3,662,053
Vehicles	<u>34,141,487</u>	<u>35,158,106</u>
Total capital leased assets	41,842,255	42,816,159
Accumulated depreciation	<u>16,949,647</u>	13,038,150
Capital leased assets, net	\$ <u>24,892,608</u>	\$ <u>29,778,009</u>

The following schedule presents the future minimum lease payments under the capital leases and the present value of the future minimum lease payments as of June 30, 2009:

2010	\$ 9,026,775
2011	8,511,283
2012	497,709
2013	433,321
2014	414,661
2015-2019	1,980,000
2020	165,000
Total minimum lease payments	21,028,749
Less: amount representing interest	1,382,332
Present value of minimum lease payments	\$ <u>19,646,417</u>

Pollution remediation obligations:

During 2009, MoDOT contracted for site assessment of a chemical contamination and a leaking underground storage tank. The contract, which is outstanding at June 30, 2009 in the amount of \$153,657, will provide information needed to determine any remediation activities and future costs. MoDOT is currently performing control and prevention activities in three instances related to buildings and grounds caused by chemical contamination and moisture intrusion. The potential for pollution remediation exists; however, any future remediation obligations are not yet estimable. There was no reportable liability at June 30, 2008.

Note 9: Tax Revenues

Tax revenues for the fiscal years 2009 and 2008 were as follows:

	State Highways and Transportation Department Fund	State Road Fund	State Road Bond Fund	Nonmajor Funds	Total 2009
Fuel taxes	\$499,207,302	\$ 104,383	\$	\$ 194,126	\$499,505,811
Sales and use taxes	<u>42,343,291</u>	96,682,301	88,868,734	6,704,325	<u>234,598,651</u>
Total tax revenue	\$ <u>541,550,593</u>	\$ 96,786,684	\$ <u>88,868,734</u>	\$ 6,898,451	\$ <u>734,104,462</u>
	State Highways and Transportation Department Fund	State Road Fund	State Road Bond Fund	Nonmajor Funds	Total 2008
Fuel taxes	\$514,476,995	\$ 115,290	\$	\$ 315,399	\$514,907,684
Sales and use taxes	<u>51,739,035</u>	<u>121,086,751</u>	86,460,258	<u>11,052,984</u>	270,339,028
Total tax revenue	\$ <u>566,216,030</u>	\$ <u>121,202,041</u>	\$ 86,460,258	\$ <u>11,368,383</u>	\$785,246,712

Taxes are remitted by the Missouri Department of Revenue to the Department subsequent to collection. The Department receives the following taxes:

- Fuel taxes are paid on the sale of gasoline, aviation fuel used in propelling aircraft with reciprocating engines, and diesel fuel. The taxes are authorized by Sections 142.010 142.350; 155.080 and 155.090; and 142.362 142.621, RSMo, respectively. The tax rate on gasoline and diesel fuels is \$0.17 per gallon. The Department receives 75 percent of the first \$0.11 and 70 percent of the next \$0.06. The remaining tax is distributed to cities and counties. In addition, the Department receives the entire tax on aviation fuel of \$0.09 per gallon.
- Sales and use taxes are paid on the purchase of any new or used motor vehicle or trailer, on vehicles purchased out of state and titled in Missouri, and on the sale of a vehicle between individuals within Missouri. The taxes are authorized by Sections 144.070 and 144.440, RSMo. The general sales tax rate is 3 percent and Proposition C tax (Section 144.701, RSMo) is 1 percent, for a total of 4 percent. In fiscal year 2009, the Department received 75% of the motor vehicle sales tax due to the fully phased-in voter-approved Constitutional Amendment 3. The remainder is distributed to cities, counties, and school districts. The Department receives 100 percent of the 3 percent general use tax and 75 percent of the Proposition C use tax. The other 25 percent of the Proposition C use tax is distributed to cities and counties. In addition, the Department receives sales and use tax on aviation jet fuel, limited to a maximum of \$10.0 million in each calendar year.

Note 10: Interfund Transactions

The Department is required by State statute (RSMo 226.200) to transfer any unspent monies in the Highway Fund to the State Road Fund on a monthly basis. Transfers for the years ended June 30, 2009 and 2008 were as follows:

	20	009	2008		
	Transfers In	Transfers Out	Transfers In	Transfers Out	
State Highways and					
Transportation Department Fund	\$	\$ 527,110,139	\$	\$ 574,863,959	
State Road Fund	554,257,470		574,863,959		
Federal Stimulus Fund		28,279,016			
Nonmajor Funds	1,131,685				
Total transfers	\$ <u>555,389,155</u>	\$ <u>555,389,155</u>	\$ 574,863,959	\$ 574,863,959	

The due to/from amounts in the Road Fund and non-major funds represent interfund services provided and used. Amounts due to/from as of June 30, 2009 and 2008 were as follows:

	20	009	20	800
	Due To	Due From	Due To	Due From
Nonmajor Funds	\$ 1,293,502	\$ 1,131,685	\$	\$833,068
Federal Stimulus Fund	10,313,064			
State Road Fund		<u>10,474,881</u>	833,068	
Total due to/from	\$ <u>11,606,566</u>	\$ <u>11,606,566</u>	\$ <u>833,068</u>	\$ <u>833,068</u>

Note 11: Defined Benefit Pension Plan

The MoDOT and Patrol Employees' Retirement System (MPERS) was established, and is administered by a board of trustees, in accordance with Section 104.020 RSMo. As the plan includes employees outside of the Department, the MPERS is disclosed in accordance with the requirements of a cost-sharing, multiple-employer, public employee retirement plan. The MPERS provides retirement, death, and disability benefits to full-time employees (defined as working at least 1,040 hours annually) with benefits vesting after five years of creditable service. Contributions to the MPERS for fiscal years 2009 and 2008 were 30.72 percent and 31.01 percent, respectively, of covered payroll. The Department made 100 percent of the required contributions of \$82,112,149, \$81,450,011, and \$80,949,952 in 2009, 2008, and 2007, respectively. The MPERS' funded status ratio was 47.30 percent and 59.10 percent as of June 30, 2009 and 2008, respectively.

The MPERS' funding policy provides for actuarially determined and board approved, employer contributions using the entry-age normal cost method on a closed group basis, consisting of normal cost and amortization of any unfunded accrued liabilities over a closed 27-year period from July 1, 2009. (The amortization period will decrease by one year each year.) Actuarially determined rates, expressed as percentages of annual covered payroll, provide for amounts sufficient to fund those benefits designated by State statute to be funded in advance. Employees do not contribute to the MPERS. Any amendments to the plan are established by changes in State statute.

The MPERS issues its own stand-alone financial report, which provides detailed information regarding actuarial assumptions and funding progress. Copies may be requested from the MoDOT and Patrol Employees' Retirement System, P.O. Box 1930, Jefferson City, Missouri 65102 or at www.mpers.org.

Note 12: Commitments and Contingencies

(A) Unemployment Benefits

The Department is subject to the Missouri Employment Security Law. Department employees who qualify are entitled to benefit payments during periods of unemployment. The Department is required to reimburse the Division of Employment Security for benefit payments made to its former employees. The Department has identified no practical method of estimating the amount of future benefit payments that may be made to former employees for wage credits earned prior to June 30, 2009 and 2008. Consequently, this potential obligation is not included in the accompanying basic financial statements. Total reimbursements made by the Department were \$465,917 and \$591,451 for fiscal year 2009 and 2008, respectively.

(B) Construction Commitments

Construction awards outstanding for both state and federal participating projects at June 30, 2009 and 2008 amounted to approximately \$1,702,811,400 and \$1,336,155,047, respectively. The federal portion of this total was \$1,325,150,085 and \$927,641,189, or approximately 77.82 percent and 69.43 percent, for 2009 and 2008, respectively.

(C) Operating Leases

The Department is committed under operating leases for buildings, as well as various office and maintenance equipment. Lease expenditures for the years ended June 30, 2009 and 2008 amounted to \$3,168,618 and \$3,110,562, respectively. Future minimum lease payments for these leases are as follows:

	2009	2008
Year ending:		· · · · · · · · · · · · · · · · · · ·
2009	\$	\$1,007,487
2010	1,477,448	504,436
2011	534,449	472,521
2012	33,768	1,209
2013	1,209	1,209
2014	1,209	1,209
	\$2.048.083	\$1.988.071

(D) Federal Funding

The Department receives federal grants that are subject to review and audit by federal grantor agencies. This could result in requests for reimbursement by the grantor agency for any expenditures disallowed under grant terms. The Department believes such disallowances, if any, would be immaterial.

Note 13: Net Asset and Fund Balance Deficits

The MHTC self-insurance plan fund, an internal service fund, had a net asset deficit of \$505,796 at June 30, 2009. Funding is based on annual actuarial studies and budget availability. Increases in appropriations and claims management should eliminate the deficit over time.

The Highway Safety Fund, a nonmajor fund, had a deficit fund balance at June 30, 2009 of \$489,690. The National Highway Traffic Safety Administration provides financing for the Highway Safety Fund. The Highway Safety Fund expenditures are recorded as incurred and, under the modified accrual basis, the corresponding revenue has been deferred due to the timing of receipts.

Note 14: Accounting Pronouncements

The Department changed its method of accounting for pollution remediation obligations when it implemented GASB Statement No. 49, *Accounting and Financial Reporting for Pollution Remediation Obligations*, in fiscal year 2009. Under the new requirements, the Department's government-wide financial statements reflect the accrual of known and estimable current and future pollution remediation activities, in addition to expanded note disclosures. MoDOT has determined that there were no reportable obligations at June 30, 2008 or July 1, 2008. Fiscal Year 2008 was not restated because sufficient information to apply the provisions of the Statement retroactively does not exist. The Financing and Other Obligations note provides disclosure related to pollution remediation obligations.

The Department will implement GASB Statement 51, *Accounting and Financial Reporting for Intangible Assets*, in fiscal year 2010. Under the new requirements, capital assets reported by the Department will include intangible assets. The Statement requires beginning balances to be restated.

Note 15: Subsequent Event

On September 1, 2009, the Commission authorized the issuance of \$600,000,000 in federal reimbursement state road bonds. These bonds will bear interest, payable semiannually, beginning in 2011. The bonds will be callable by the Department, subject to certain provisions. Proceeds will be used to finance certain construction and reconstruction costs of the state highway system.



This page intentionally left blank

Budgetary Comparison Schedules - State Highways and Transportation Department Fund Year Ended June 30, 2009

With Summarized Financial Information for 2008

	Bı	ıdgete	d An	nounts					Budget Actual	t
	Origin	al		Final		Actual	2	009		2008
Budgetary fund balance,										
beginning of year	\$ 6,64	0,886	\$	6,640,886	\$	6,640,886	\$		\$	
Resources (inflows)										
Fuel taxes	523,39	5,000	Ę	523,395,000	4	99,322,839	(24,0	72,161)	(5	,487,791)
License, fees, and permits	157,15	,	•	157,155,000	1	80,995,931		40,931		,287,895
Vehicle sales and use taxes	49,79	1,000		49,791,000		43,725,339	(6,0	65,661)	16	,793,835
Interest	3,96	3,000		3,963,000		1,401,195	(2,5	61,805)		(647,788)
Intergovernmental/cost										
reimbursements/miscellaneous	8,28	1,000	_	8,281,000		10,592,143	2,3	<u>11,143</u>	_(1	,290,951)
Amount available for										
appropriation	749,22	5,886		749,225,886	_7	42,678,333	(6,5	<u>47,553)</u>	_28	3,655,200
Charges to appropriations (outflows) Appropriations spent by other										
state agencies	219,57	4,033	2	216,153,663	_1	97,131,031	19,0	22,632	7	,179,84 <u>2</u>
Total charges to appropriations	219,57	4,033	2	216,153,663	1	97,131,031	19,0	22,632	7	7,179,842
Transfers to State Road Fund	(500,00	(000,0	<u>(5</u>	536,000,000)	<u>(53</u>	35,588,339)	4	<u>11,661</u>	<u>16</u>	5 <u>,158,992</u>
Budgetary fund balance, end of year	\$ <u>29,65</u>	<u>1,853</u>	\$	(2,927,777)	\$	9,958,963	\$ <u>12,8</u>	<u>86,740</u>	\$ <u>51</u>	<u>,994,034</u>

Variances Between

Budgetary Comparison Schedules – State Road Fund Year Ended June 30, 2009 With Summarized Financial Information for 2008

Variances Between
Final Budget

Budgeted Amounts
and Actual
Original Final Actual 2009 2008

	Original	Final	Actual	2009 2008	
	Original	IIIIaI	Actual	2003	2000
Budgetary fund balance,					
beginning of year	\$ 986,826,058	\$ 986,826,058	\$ 986,826,058	\$	\$
Resources (inflows)	,,,	*,-	, , ,	•	•
Fuel taxes	113,000	113,000	104,383	(8,617)	2,290
License, fees, and permits	126,988,000	126,988,000	98,239,362	(28,748,638)	(14,164,786)
Vehicle sales and use taxes	127,870,000	127,870,000	98,941,390	(28,928,610)	66,736,883
Interest	29,063,000	29,063,000	22,354,438	(6,708,562)	10,519,950
Intergovernmental/cost	20,000,000	20,000,000	,00 ., .00	(0,100,002)	. 0,0 . 0,000
reimbursements/miscellaneous	94,847,000	94,847,000	137,228,060	42,381,060	(28,741,496)
Federal government	886,303,000	886,303,000	829,935,794	(56,367,206)	47,245,887
Bond proceeds	148,401,000	148,401,000	144,468,875	(3,932,125)	140,871,368
Amount available for	140,401,000	140,401,000	144,400,073	(0,002,120)	140,071,000
appropriation	2,400,411,058	2,400,411,058	2,318,098,360	(82,312,698)	222,470,096
Charges to appropriations (outflows)					
Charges to appropriations (outflows) Administration					
Personal service	22,619,416	22,532,976	21,540,053	992,923	1,477,834
Fringe benefits	25,157,804	25,129,371	23,065,634	2,063,737	1,268,818
Expense and equipment	5,427,947	5,467,923	4,607,860	860,063	908,135
Maintenance	0, 121,011	0,101,020	1,007,000	000,000	000,100
Personal service	153,324,343	150,606,030	148,626,314	1,979,716	604,156
Fringe benefits	94,440,878	93,405,347	89,443,932	3,961,415	3,337,880
Expense and equipment	214,238,856	246,875,953	228,126,317	18,749,636	7,111,448
Motorist assist	211,200,000	210,010,000	220,120,011	10,7 10,000	7,111,110
Personal service	1,983,396	1,983,396	1,989,366	(5,970)	14,366
Fringe benefits	1,232,779	1,232,779	1,203,110	29,669	80,622
Expense and equipment	527,437	527,437	512,303	15,134	(31,965)
Construction	027,107	027,107	012,000	10,101	(01,000)
Personal service	90,989,877	89,325,075	84,287,805	5,037,270	3,231,877
Fringe benefits	50,965,327	50,450,412	45,025,893	5,424,519	3,600,293
Expense and equipment	24,450,767	25,519,561	22,968,677	2,550,884	697,436
Contracts	1,229,747,006	1,366,803,379	1,207,686,082	159,117,297	95,905,962
Right of way purchase	40,000,000	97,000,000	80,435,237	16,564,763	4,929,912
Program-bonds	75,096,000	75,096,000	88,891,045	(13,795,044)	
Fleet, facilities, and	10,000,000	70,000,000	00,001,010	(10,100,011)	
information systems					
Personal service	17,072,074	17,052,881	16,479,767	573,114	634,818
Fringe benefits	9,668,464	9,659,272	8,942,458	716,814	865,688
Expense and equipment	88,259,508	87,877,257	79,213,219	8,664,038	4,928,064
Multimodal operations	00,200,000	01,011,201	70,210,210	0,004,000	4,020,004
Personal service	444,927	444,927	413,080	31,847	36,525
Fringe benefits	221,308	221,308	190,247	31,061	28,733
Expense and equipment	308,224	308,224	184.887	123,337	15.361
Bond principal and interest payments	97,277,000	97,277,000	111,064,469	(13,787,469)	19,288,326
Total charges to appropriations	2,243,453,338	2,464,796,508	2,264,897,755	199,898,754	148,934,289
Transfers from Foderal Stimulus Fund		125 000 000	47 OCE OCO	107 024 040	
Transfers from Federal Stimulus Fund	500,000,000	125,000,000	17,965,952	107,034,048	(16 159 000)
Transfers from Highway Fund	500,000,000	536,000,000	535,588,339	(411,661)	(16,158,992)
Budgetary fund balance, end of year	\$ <u>656,957,720</u>	\$ <u>596,614,550</u>	\$ <u>606,754,896</u>	\$ <u>10,140,347</u>	\$ <u>355,245,393</u>

Required Supplementary Information
Budgetary Comparison Schedules – Federal Stimulus Fund
Year Ended June 30, 2009 Established March 2009

	Original and Final Budgeted Amounts	Actual	Variances Between Final Budget and Actual	
Budgetary fund balance, beginning of year Resources (inflows)	\$	\$	\$	
American Recovery and Reinvestment Act Interest	107,250,000	17,965,715 237	(89,284,285) 237	
Amount available for appropriation	107,250,000	17,965,952	(89,284,048)	
Transfers to State Road Fund	(125,000,000)	(17,965,952)	107,034,048	
Transfers to Multimodal Federal Fund	(11,500,000)		11,500,000	
Budgetary fund balance, end of year	\$ <u>(29,250,000)</u>	\$	\$ <u>29,250,000</u>	

Budget Basis to GAAP Reconciliations and Disclosure

Years Ended June 30, 2009 and 2008

The following are reconciliations of the differences between the State's budgetary basis and accounting principles generally accepted in the United States of America (GAAP) basis for 2009:

	State Highways and Transportation Department Fund	State Road Fund	Federal Stimulus Fund
Fund balance, budgetary basis	\$ 9,958,963	\$ 606,754,896	\$
Receivables	112,844,307	114,538,715	10,313,064
Due from other funds	·	10,474,881	
Inventories		47,693,063	
Payables	(7,228,038)	(134,942,706)	
Deferred revenues	(4,334,217)	(43,944,923)	
Escrowed funds		5,476,028	
Due to other funds			(10,313,064)
Change in fair value of investments	28,768	<u>570,648</u>	
Fund balance, GAAP basis	\$ <u>111,269,783</u>	\$ <u>606,620,602</u>	\$

The following are reconciliations of the differences between the State's budgetary basis and accounting principles generally accepted in the United States of America (GAAP) basis for 2008:

	State Highways and Transportation	
	Department Fund	State Road Fund
Fund balance, budgetary basis	\$ 6,640,886	\$ 986,826,058
Receivables	109,045,924	89,222,679
Due from other funds		833,068
Inventories		42,442,965
Payables	(8,255,073)	(124,643,606)
Deferred revenues	(3,889,907)	(25,202,468)
Change in fair value of investments	5,090	(52,592)
Fund balance, GAAP basis	\$ <u>103,546,920</u>	\$ <u>969,426,104</u>

Budgetary Principles and Presentation

The budgetary comparison schedules are presented on the State's budgetary basis of accounting. Under this basis, revenues are recognized when cash is received. Expenditures are recognized for cash disbursements made during the fiscal year and for adjustments made in the lapse period, as defined by the Office of Administration.

All governmental funds reported by MoDOT have legally adopted annual budgets. The legal authority for approval of the Department's budget and amendments for the State Highways and Transportation Department Fund and the Federal Stimulus Fund rests with the State Legislature. Remaining budgeted amounts are not available at the end of the lapse period. The Commission approves the State Road Fund budget and amendments. The fund level is the legal level of control for the State Road Fund. However, at any time, the Commission may approve the Department to spend more or less than the State Legislature or the fund level of the State Road Fund, which will drive the Department's budget to be higher or lower than the other legal limits.

The Department develops its budget through processes involving the districts and the central office divisions and units. Upon Commission approval, the legislative budget request is sent to the Office of Administration on October 1, and is forwarded to the Governor's Office. The Governor develops a recommendation regarding the budget and forwards both the budget request and the recommendation to the Legislature. The Legislature generally acts on budget matters during January through May. The Governor has veto authority and generally acts on those matters in June. Upon Commission approval, the Department then internally distributes available funds based on input and feedback from the districts and the central office divisions and units.

Schedule of Funding Progress
Other Post-Employment Benefits

Actuarial	Actuarial	Actuarial Accrued	Unfunded AAL	Funded	Covered	Percentage of Covered Payroll ((b-a)/c)
Valuation	Value of	Liability (AAL)	(UAAL)	Ratio	Payroll	
Date	<u>Assets (a)</u>	(b)	(b-a)	(a/b)	(c)	
7/1/2007		\$686,992,459	\$686,992,459	0%	\$262.657.307	262%

Actuarial valuations are performed biennially. The July 1, 2007 actuarial valuation was used for the fiscal years 2008 and 2009 financial statements. The Department is the majority employer participating in the Insurance Plan. The Plan's total actuarial accrued liability is \$935.7 million. As allowed by the GASB, this reporting requirement is being implemented prospectively, as prior years' data is not available.

11441 00 0

Because the Plan is an internal service fund of the Department, the Plan's assets have not been set aside; therefore, there is no actuarial value of assets. This results in a calculated funded ratio of zero percent. The Insurance Plan is financed on a pay-asyou-go basis. The plan is not related to covered payroll; the required information is displayed for information purposes. Refer to the Medical and Life Insurance Plan and Other Post-Employee Benefits disclosures in the Notes to the Financial Statements for further information on the Insurance Plan.

Combining Financial Statements Nonmajor Governmental Funds

Combining Balance Sheets

Nonmajor Governmental Funds – Special Revenue June 30, 2009

With Summarized Financial Information for 2008

	Multimodal			State	
	Federal Fund and	State	Aviation	Transportation	MCS
	Missouri General Fund	Transportation Fund	Trust Fund	Assistance Revolving Fund	Federal Fund
Assets					
Cash and cash equivalents	\$ 449,252	\$606,934	\$14,416,943	\$ 705,295	\$105,818
State taxes and fees receivable		217,248	231,762		
Federal government receivable	6,329,774				111,298
Miscellaneous receivables, net	385,897		53,303	17,961	
Loans receivable				2,828,123	
Due from other funds	<u>1,131,685</u>				
Total assets	\$ <u>8,296,608</u>	\$ <u>824,182</u>	\$ <u>14,702,008</u>	\$ <u>3,551,379</u>	\$ <u>217,116</u>
Liabilities and Fund Balances					
Liabilities					
Accounts payable	\$7,629,259	\$ 301	\$ 1,206,939	\$	\$111,298
Accrued payroll	27,954	8,310	27,986		
Deferred revenue	26,705				
Due to other funds	<u> 14,967</u>	4,548	13,788		
Total liabilities	<u>7,698,885</u>	<u>13,159</u>	<u>1,248,713</u>		<u>111,298</u>
Fund Balances					
Reserve for loans receivable				2,828,123	
Unreserved, special revenue funds	597,723	811,023	13,453,295	723,256	<u>105,818</u>
Total fund balances	597,723	<u>811,023</u>	13,453,295	<u>3,551,379</u>	<u>105,818</u>
Total liabilities and fund balances	\$ <u>8,296,608</u>	\$ <u>824,182</u>	\$ <u>14,702,008</u>	\$ <u>3,551,379</u>	\$ <u>217,116</u>

Grade				To	otal
Crossing Safety Fund	Railroad Expense Fund	Highway Safety Fund	Motorcycle Safety Fund	2009	2008
\$4,988,488 137,364 35,383 \$5,161,235	\$919,271 \$ <u>919,271</u>	\$ 256,405 3,162,434 \$ 3,418,839	\$241,210 \$ <u>241,210</u>	\$22,689,616 586,374 9,603,506 492,544 2,828,123 1,131,685 \$37,331,848	\$27,002,267 997,254 6,165,169 147,022 2,318,237 \$36,629,949
\$ 26,610 35,383 61,993	\$ 4,833 23,318 632,048 14,684 674,883	\$1,870,961 18,154 773,899 1,245,515 3,908,529	\$ 	\$10,850,201 105,722 1,468,035 1,293,502 13,717,460	\$ 5,992,630 101,382 1,080,439 833,068 8,007,519
5,099,242 5,099,242 \$5,161,235	244,388 244,388 \$ <u>919,271</u>	(489,690) (489,690) \$ <u>3,418,839</u>	241,210 241,210 \$ 241,210	2,828,123 20,786,265 23,614,388 \$37,331,848	2,318,237 26,304,193 28,622,430 \$36,629,949

Combining Statements of Revenues, Expenditures and Changes in Fund Balances

Nonmajor Governmental Funds – Special Revenue Year Ended June 30, 2009 With Summarized Financial Information for 2008

	Multimodal Federal Fund and Missouri General Fund	State Transportation Fund	Aviation Trust Fund	State Transportation Assistance Revolving Fund	MCS Federal Fund
Revenues					
Fuel taxes	\$	\$	\$ 194,126	\$	\$
Sales and use taxes		2,369,111	4,335,214		
Licenses, fees, and permits Intergovernmental/cost					
reimbursements/miscellaneous	2,424,003		3,061		
Investment earnings		70	378,489	95,959	
State government	16,633,764				
Federal government	<u>51,750,890</u>				<u>1,116,507</u>
Total revenues	<u>70,808,657</u>	<u>2,369,181</u>	4,910,890	<u>95,959</u>	<u>1,116,507</u>
Expenditures Current					
Maintenance					1,117,291
Multimodal operations	71,765,666	3,121,332	7,834,256		
Capital outlay			300,000		
Other state agencies		0.404.000	43,660	2,608	4 4 4 7 0 0 4
Total expenditures	<u>71,765,666</u>	3,121,332	<u>8,177,916</u>	2,608	<u>1,117,291</u>
Excess of revenues over (under)					
expenditure	(957,009)	<u>(752,151)</u>	(3,267,026)	93,351	(784)
Other Financing Sources					
Capital asset sales					21,348
Transfers in	1,131,685				,
Total other financing sources	1,131,685				21,348
Net Changes in Fund Balances	174,676	(752,151)	(3,267,026)	93,351	20,564
Fund Balances, beginning of year	423,047	<u>1,563,174</u>	16,720,321	3,458,028	85,254
Fund Balances, end of year	\$ <u>597,723</u>	\$ <u>811,023</u>	\$ <u>13,453,295</u>	\$ <u>3,551,379</u>	\$ <u>105,818</u>

Grade				To	otal
Crossing Safety Fund	Railroad Expense Fund	Highway Safety Fund	Motorcycle Safety Fund	2009	2008
\$ 1,500,827	\$ 751,582	\$ 	\$ 382,696	\$ 194,126 6,704,325 2,635,105	\$ 315,399 11,052,984 2,377,706
23,293 35 1,524,155	764 752,346	9,020 22,927,861 22,936,881	195 382,891	2,460,336 474,553 16,633,764 75,795,258 104,897,467	797,652 794,307 13,257,327 62,179,640 90,775,015
1,998,783 120,146 15,554 2,134,483	687,373 <u>8,921</u> 696,294	23,690,441 23,690,441	353,394 4,617 358,011	25,161,126 85,407,410 420,146 75,360 111,064,042	16,214,286 73,634,440 2,609 91,426 89,942,761
<u>(610,328)</u>	56,052	<u>(753,560)</u>	24,880	(6,166,575)	832,254
 	5,500 	 		26,848 1,131,685 1,158,533	23,683 23,683
(610,328)	61,552	(753,560)	24,880	(5,008,042)	855,937
<u>5,709,570</u>	<u>182,836</u>	263,870	216,330	28,622,430	27,766,493
\$ <u>5,099,242</u>	\$ <u>244,388</u>	\$ <u>(489,690)</u>	\$ <u>241,210</u>	\$ <u>23,614,388</u>	\$ <u>28,622,430</u>



This page intentionally left blank

Combining Financial Statements Proprietary Funds

Combining Statements of Net Assets

Proprietary Funds – Internal Service June 30, 2009

With Summarized Financial Information for 2008

	MoDOT & MSHP MHTC		To	otal
	Medical and Life Insurance Plan	Self-Insurance Plan	2009	2008
Assets				
Current assets				
Cash and cash equivalents	\$ 9,571,269	\$10,358,029	\$ 19,929,298	\$ 2,096,684
Investments	12,565,120	27,416,896	39,982,016	73,785,655
Miscellaneous receivables	<u>1,888,508</u>	320,869	2,209,377	1,983,597
Total current assets	<u>24,024,897</u>	38,095,794	62,120,691	77,865,936
Noncurrent assets				
Investments	14,343,345	30,173,974	44,517,319	19,273,884
Restricted investments	100,000	200,000	300,000	300,000
Total noncurrent assets	<u>14,443,345</u>	30,373,974	44,817,319	19,573,884
Total assets	<u>38,468,242</u>	68,469,768	<u>106,938,010</u>	97,439,820
Liabilities				
Current liabilities				
Accounts payable	2,991,355	199,121	3,190,476	1,421,214
Deferred revenue	7,752,699		7,752,699	7,207,310
Pending self-insurance claims		14,514,000	14,514,000	10,766,244
Incurred but not reported claims	12,000,000	2,811,000	14,811,000	<u>16,040,665</u>
Total current liabilities	22,744,054	<u>17,524,121</u>	40,268,175	35,435,433
Noncurrent liabilities				
Pending self-insurance claims		43,102,443	43,102,443	37,936,196
Incurred but not reported claims		8,349,000	8,349,000	12,828,335
Total noncurrent liabilities		<u>51,451,443</u>	51,451,443	50,764,531
Total liabilities	22,744,054	<u>68,975,564</u>	91,719,618	<u>86,199,964</u>
Net Assets				
Restricted net assets	100,000	200,000	300,000	300,000
Unrestricted net assets	<u>15,624,188</u>	(705,796)	14,918,392	10,939,856
Total net assets	\$ <u>15,724,188</u>	\$ <u>(505,796)</u>	\$ <u>15,218,392</u>	\$ <u>11,239,856</u>

Combining Statements of Revenues, Expenses and Changes in Net Assets

Proprietary Funds – Internal Service Year Ended June 30, 2009 With Summarized Financial Information for 2008

	MoDOT & MSHP MHTC		То	Total	
	Medical and Life Insurance Plan	Self-Insurance Plan	2009	2008	
Operating Revenues					
Self-insurance premiums					
Highway workers' compensation	\$	\$ 5,000,000	\$ 5,000,000	\$ 1,742,267	
Highway patrol workers' compensation		3,000,000	3,000,000	3,000,000	
Highway fleet vehicle liability					
Highway general liability		6,700,000	6,700,000	6,699,996	
Medical insurance premiums	77 507 505		77 507 505	74 005 000	
State	77,527,565		77,527,565	71,095,933	
Member	29,047,218		29,047,218	26,534,016	
Other	6,083,249	<u>374,916</u>	6,458,165	5,619,398	
Total operating revenues	112,658,032	<u>15,074,916</u>	127,732,948	<u>114,691,610</u>	
Operating Expenses					
Self-insurance programs					
Highway workers' compensation		8,324,511	8,324,511	9,298,019	
Highway patrol workers' compensation		4,721,599	4,721,599	5,385,067	
Highway fleet vehicle liability		1,396,991	1,396,991	2,023,887	
Highway general liability		4,018,529	4,018,529	14,741,382	
Other		748,744	748,744	654,798	
Medical and life insurance program		·		•	
Insurance premiums	6,351,102		6,351,102	6,672,934	
Medical benefits	77,763,567		77,763,567	76,571,749	
Prescription drug benefits	17,873,985		17,873,985	17,873,541	
Professional fees	1,634,455		1,634,455	1,505,035	
Administrative services	5,176,172		5,176,172	4,079,004	
Other	14,195		14,195	46,782	
Total operating expenses	<u>108,813,476</u>	19,210,374	<u>128,023,850</u>	138,852,198	
Operating income (loss)	3,844,556	(4,135,458)	(290,902)	(24,160,588)	
Nonoperating Revenues					
Net appreciation and investment income	1,152,194	3,117,244	4,269,438	4,746,447	
Total nonoperating revenues	1,152,194	3,117,244	4,269,438	4,746,447	
Changes in Net Assets	4,996,750	(1,018,214)	3,978,536	(19,414,141)	
Net Assets, beginning of year	10,727,438	512,418	11,239,856	30,653,997	
Net Assets, end of year	\$ <u>15,724,188</u>	\$ <u>(505,796)</u>	\$ <u>15,218,392</u>	\$ <u>11,239,856</u>	

Combining Statements of Cash Flows

Proprietary Funds – Internal Service Year Ended June 30, 2009

With Summarized Financial Information for 2008

	MoDOT & MSHP	MHTC	Total	
	Medical and Life Insurance Plan	Self-Insurance Plan	2009	2008
Cash Flows From Operating Activities				
Receipts from interfund services provided	\$ 112,133,286	\$ 15,135,538	\$127,268,824	\$115,034,686
Payments for interfund services used	(101,843,265)	(14,856,627)	(116,699,892)	(116,585,513)
Payments to suppliers	(5,244,706)	(559,598)	(5,804,304)	(6,812,945)
Net cash provided by (used in) operating				
activities	<u>5,045,315</u>	(280,687)	4,764,628	(8,363,772)
Cash Flows From Investing Activities				
Proceeds from sale and maturities of investments	44,785,405	95,356,947	140,142,352	291,084,764
Purchase of investments	(43,156,500)	(87,595,742)	(130,752,242)	(288,656,100)
Interest received	1,057,940	2,715,981	3,773,921	4,224,437
Investment fees	(27,186)	(68,859)	(96,045)	(98,895)
Net cash provided by (used in)				
investing activities	2,659,659	10,408,327	<u>13,067,986</u>	6,554,206
Net increase (decrease) in cash and cash				
equivalents	7,704,974	10,127,640	17,832,614	(1,809,566)
				,
Cash and Cash Equivalents, beginning of year	<u>1,866,295</u>	230,389	2,096,684	3,906,250
Cash and Cash Equivalents, end of year	\$ <u>9,571,269</u>	\$ <u>10,358,029</u>	\$ <u>19,929,298</u>	\$ <u>2,096,684</u>
Reconciliation of Operating Income (Loss) to Net Cash Provided by (Used in) Operating Activities Operating income (loss) Adjustments to reconcile operating income (loss) to net cash provided by (used in) operating activities	\$ 3,844,556	\$ (4,135,458)	\$ (290,902)	\$ (24,160,588)
Receivables Prepaid expenses	(524,746)	60,622	(464,124)	343,076 116,999
Accounts payable Deferred revenue	1,180,116 <u>545,389</u>	3,794,149	4,974,265 545,389	14,612,563 724,178
Net cash provided by (used in) operating activities	\$ <u>5,045,315</u>	\$ <u>(280,687)</u>	\$ <u>4,764,628</u>	\$ <u>(8,363,772)</u>
Noncash Items Impacting Recorded Assets Increase in fair value of investments	\$ <u>151,247</u>	\$ <u>678,659</u>	\$ <u>829,906</u>	\$ <u>906,376</u>

Combining Financial Statements Fiduciary Funds



This page intentionally left blank

Combining Statements of Assets and Liabilities

Fiduciary Funds – Agency June 30, 2009

With Summarized Financial Information for 2008

			To	tal
	Local Fund	MCS Agency Fund	2009	2008
Assets				
Cash and cash equivalents	\$24,547,845	\$4,525,832	\$29,073,677	\$ 9,163,883
Noncurrent restricted investments	42,788,621		42,788,621	42,313,215
Other	<u>195,645</u>	688	196,333	438,348
Total assets	\$ <u>67,532,111</u>	\$ <u>4,526,520</u>	\$ <u>72,058,631</u>	\$ <u>51,915,446</u>
Liabilities				
Due to other governments	\$	\$4,526,520	\$ 4,526,520	\$ 7,232,688
Advances from other governments	<u>67,532,111</u>	. 	67,532,111	44,682,758
Total liabilities	\$ <u>67,532,111</u>	\$ <u>4,526,520</u>	\$ <u>72,058,631</u>	\$ <u>51,915,446</u>

Combining Statements of Changes in Assets and Liabilities

Fiduciary Funds – Agency Years ended June 30, 2009 and 2008

	2009			
Local Fund	Beginning Balance	Additions	<u>Deductions</u>	Ending Balance
Assets Cash and cash equivalents Noncurrent restricted investments Other Total assets	\$ 1,964,395 42,313,215 405,148 \$44,682,758	\$187,630,873 130,726,178 	\$165,047,423 130,250,772 1,798,021 \$297,096,216	\$24,547,845 42,788,621 <u>195,645</u> \$ <u>67,532,111</u>
Liabilities Advances from other governments Total liabilities	\$ <u>44,682,758</u> \$ <u>44,682,758</u>	\$ <u>55,582,080</u> \$ <u>55,582,080</u>	\$ <u>32,732,727</u> \$ <u>32,732,727</u>	\$ <u>67,532,111</u> \$ <u>67,532,111</u>
MCS Agency Fund Assets Cash and cash equivalents Other Total assets	\$ 7,199,488 33,200 \$ 7,232,688	\$185,125,533 	\$187,799,189	\$ 4,525,832 688 \$ 4,526,520
Liabilities Due to other governments Total liabilities	\$ <u>7,232,688</u> \$ <u>7,232,688</u>	\$ <u>185,263,443</u> \$ <u>185,263,443</u>	\$ <u>187,969,611</u> \$ <u>187,969,611</u>	\$ <u>4,526,520</u> \$ <u>4,526,520</u>
Totals Assets Cash and cash equivalents Noncurrent restricted investments Other Total assets	\$ 9,163,883 42,313,215 438,348 \$51,915,446	\$372,756,406 130,726,178 	\$352,846,612 130,250,772 	\$29,073,677 42,788,621 196,333 \$ <u>72,058,631</u>
Liabilities Due to other governments Advances from other governments Total liabilities	\$ 7,232,688 44,682,758 \$ <u>51,915,446</u>	\$185,263,443 _55,582,080 \$240,845,523	\$187,969,611 <u>32,732,727</u> \$ <u>220,702,338</u>	\$ 4,526,520 67,532,111 \$ <u>72,058,631</u>

2008				
Beginning Balance	Additions	<u>Deductions</u>	Ending <u>Balance</u>	
\$ 1,476,848	\$241,011,486	\$240,523,939	\$ 1,964,395	
19,675,200	220,075,707	197,437,692	42,313,215	
130,083	<u>651,463</u>	<u>376,398</u>	405,148	
\$21,282,131	\$ <u>461,738,656</u>	\$ <u>438,338,029</u>	\$44,682,758	
\$21,282,131	\$ <u>43,235,476</u>	\$ <u>19,834,849</u>	\$44,682,758	
\$21,282,131	\$ <u>43,235,476</u>	\$ <u>19,834,849</u>	\$44,682,758	
\$11,749,973 <u>81,853</u> \$ <u>11,831,826</u> \$11,831,826	\$190,092,039 <u>806,893</u> \$ <u>190,898,932</u> \$190,898,932	\$194,642,524 <u>855,546</u> \$ <u>195,498,070</u> \$195,498,070	\$ 7,199,488 33,200 \$_7,232,688	
\$ <u>11,831,826</u>	\$ <u>190,898,932</u>	\$ <u>195,498,070</u>	\$ <u>7,232,688</u>	
\$13,226,821	\$431,103,525	\$435,166,463	\$ 9,163,883	
19,675,200	220,075,707	197,437,692	42,313,215	
211,936	1,458,356	1,231,944	<u>438,348</u>	
\$ <u>33,113,957</u>	\$652,637,588	\$633,836,099	\$ <u>51,915,446</u>	
\$11,831,826	\$190,898,932	\$195,498,070	\$ 7,232,688	
21,282,131	<u>43,235,476</u>	19,834,849	44,682,758	
\$ <u>33,113,957</u>	\$ <u>234,134,408</u>	\$215,332,919	\$ <u>51,915,446</u>	



This page intentionally left blank

Budgetary Comparison Schedules and Reconciliations Debt Service and Nonmajor Governmental Funds

Debt Service - State Road Bond Fund

Year Ended June 30, 2009

With Summarized Financial Information for 2008

	Final Budgeted	Final Budgeted	Final E	s Between Budget Actual
	Amounts	Actual	2009	2008
Budgetary fund balance, beginning of year Resources (inflows)	\$ 14,410,327	\$ 14,410,327	\$	\$
Vehicle sales and use tax	118,743,000	91,013,245	(27,729,755)	3,446,907
Interest	1,617,000	760,600	(856,400)	79,017
Amount available for appropriation	134,770,327	106,184,172	(28,586,155)	3,525,924
Charges to appropriations (outflows)				
Bond principal and interest payments	118,743,000	87,422,406	31,320,594	28,775,728
Total charges to appropriations	118,743,000	87,422,406	31,320,594	<u>28,775,728</u>
Budgetary fund balance, end of year	\$ <u>16,027,327</u>	\$ <u>18,761,766</u>	\$ <u>2,734,439</u>	\$ <u>32,301,652</u>

The following are reconciliations of the differences between the State's budgetary basis and accounting principles generally accepted in the United States of America (GAAP) basis:

Reconciliation to GAAP	Actual <u>2009</u>	Actual 2008
Budgetary fund balance, end of year Receivables Payables Change in fair value of investments	\$18,761,766 8,245,649 (29,090) <u>42,681</u>	\$14,410,327 10,413,656 (17,829) (983)
GAAP basis fund balance, end of year	\$ <u>27,021,006</u>	\$ <u>24,805,171</u>

Nonmajor Governmental – Multimodal Federal and Missouri General Fund Year Ended June 30, 2009

With Summarized Financial Information for 2008

	Final Budgeted		Variances Between Final Budget and Actual	
	Amounts	Actual	2009	2008
Budgetary fund balance, beginning of year Resources (inflows)	\$ 1,359,916	\$ 1,359,916	\$	\$
State appropriations Intergovernmental/cost	24,892,698	16,247,867	(8,644,831)	(2,939,087)
reimbursement/miscellaneous		1,585,761	1,585,761	1,601,757
American Recovery and Reinvestment Act	7,250,000		(7,250,000)	
Federal government	41,223,000	49,069,569	7,846,569	4,346,467
Amount available for appropriation	74,725,614	<u>68,263,113</u>	(6,462,501)	3,009,137
Charges to appropriations (outflows) Maintenance				
Personal service	67,337	57,012	10,325	
Expense and equipment	16,040	13,115	2,925	
Multimodal operations			•	
Personal service	539,586	388,788	150,798	161,944
Fringe benefits	275,470	206,562	68,908	63,568
Expense and equipment	478,500	305,232	173,268	258,167
Program	142,784,675	66,827,438	75,957,237	56,564,036
Mississippi Parkway Commission				
Program	50,000	15,714	34,286	
Total charges to appropriations	144,211,608	67,813,861	76,397,747	57,047,715
Transfer from Federal Stimulus Fund	11,500,000		(11,500,000)	
Budgetary fund balance, end of year	\$ <u>(57,985,994)</u>	\$ <u>449,252</u>	\$ <u>58,435,246</u>	\$ <u>60,056,852</u>

The following are reconciliations of the differences between the State's budgetary basis and accounting principles generally accepted in the United States of America (GAAP) basis:

Reconciliation to GAAP	Actual 	Actual <u>2008</u>
Budgetary fund balance, end of year	\$ 449,252	\$ 1,359,916
Receivables	6,715,671	3,648,453
Due from other funds	1,131,685	
Payables	(7,657,213)	(3,669,331)
Deferred revenues	(26,705)	(900,441)
Due to other funds	(14,967)	(15,550)
GAAP basis fund balance, end of year	\$ <u>597,723</u>	\$ <u>423,047</u>

Nonmajor Governmental - State Transportation Fund Year Ended June 30, 2009

With Summarized Financial Information for 2008

	Final Budgeted		Variances Between Final Budget and Actual	
	Amounts	Actual	2009	2008
Budgetary fund balance, beginning of year Resources (inflows)	\$1,302,771	\$1,302,771	\$	\$
Sales and use taxes	2,700,000	2,426,303	(273,697)	(64,413)
Interest		70	70	1,087
Intergovernmental/cost				
reimbursements/miscellaneous				227
Amount available for appropriation	4,002,771	3,729,144	(273,627)	(63,099)
Charges to appropriations (outflows) Multimodal operations				
Personal service	159,835	139,633	20,202	11,547
Fringe benefits	79.468	65,125	14.343	3,805
Expense and equipment	61,346	36,106	25,240	27,068
Program	2,925,000	2,881,346	43,654	
Total charges to appropriations	3,225,649	3,122,210	103,439	42,420
Budgetary fund balance, end of year	\$ <u>777,122</u>	\$ <u>606,934</u>	\$ <u>(170,188)</u>	\$ <u>(20,679)</u>

The following are reconciliations of the differences between the State's budgetary basis and accounting principles generally accepted in the United States of America (GAAP) basis:

Reconciliation to GAAP	Actual 	Actual <u>2008</u>
Budgetary fund balance, end of year	\$606,934	\$1,302,771
Receivables Payables	217,248 (8,611)	274,439 (9,440)
Due to other funds	<u>(4,548)</u>	(4,596)
GAAP basis fund balance, end of year	\$ <u>811,023</u>	\$ <u>1,563,174</u>

Tion Financial Section

Nonmajor Governmental - Aviation Trust Fund

Year Ended June 30, 2009

With Summarized Financial Information for 2008

	Final Budgeted	Final Budgeted		s Between Budget Actual
	Amounts	Actual	2009	2008
Budgetary fund balance, beginning of year Resources (inflows)	\$16,325,259	\$16,325,259	\$	\$
Fuel taxes	300,000	196,732	(103,268)	(13,261)
Sales and use taxes	5,700,000	4,777,063	(922,937)	2,963,668
Interest	653,863	414,429	(239,434)	145,533
Intergovernmental/cost			, ,	
reimbursements/miscellaneous		3,060	3,060	
Amount available for appropriation	22,979,122	21,716,543	(1,262,579)	3,095,940
Charges to appropriations (outflows)				
Multimodal operations				
Personal service	482,604	470,404	12,200	21,811
Fringe benefits	266,467	252,742	13,725	5,990
Expense and equipment	391,894	391,894		
Program	10,500,000	6,186,361	4,313,639	3,942,015
Other state agenices	43,660	43,660		
Total charges to appropriations	<u>11,684,625</u>	7,345,061	4,339,564	3,969,816
Budgetary fund balance, end of year	\$ <u>11,294,497</u>	\$ <u>14,371,482</u>	\$ <u>3,076,985</u>	\$ <u>7,065,756</u>

The following are reconciliations of the differences between the State's budgetary basis and accounting principles generally accepted in the United States of America (GAAP) basis:

Reconciliation to GAAP	Actual 2009	Actual <u>2008</u>
Budgetary fund balance, end of year	\$14,371,482	\$16,325,259
Receivables	285,065	776,044
Payables	(1,234,925)	(400,501)
Due to other funds	(13,788)	(15,357)
Change in fair value of investments	45,461	34,876
GAAP basis fund balance, end of year	\$ <u>13,453,295</u>	\$ <u>16,720,321</u>

Nonmajor Governmental – State Transportation Assistance Revolving Fund Year Ended June 30, 2009

With Summarized Financial Information for 2008

	Final Budgeted		Variances Between Final Budget and Actual	
	Amounts	Actual	2009	2008
Budgetary fund balance, beginning of year Resources (inflows)	\$1,120,292	\$1,120,292	\$	\$
Interest Intergovernmental/cost	75,941	95,274	19,333	53,292
reimbursements/miscellaneous Amount available for appropriation	529,000 1,725,233	<u>465,114</u> <u>1,680,680</u>	(63,886) (44,553)	(85,223) (31,931)
Charges to appropriations (outflows) Multimodal operations				
Program	975,000	975,000		4,900
Other state agencies	<u>2,608</u>	<u>2,608</u>		4.000
Total charges to appropriations	<u>977,608</u>	977,608		4,900
Budgetary fund balance, end of year	\$ <u>747,625</u>	\$ <u>703,072</u>	\$ <u>(44,553)</u>	\$ <u>(27,031)</u>

The following are reconciliations of the differences between the State's budgetary basis and accounting principles generally accepted in the United States of America (GAAP) basis:

Reconciliation to GAAP	Actual 2009	Actual
Budgetary fund balance, end of year Receivables Change in fair value of investments	\$ 703,072 2,846,084 \$	\$1,120,292 2,335,343 2,393
GAAP basis fund balance, end of year	\$ <u>3,551,379</u>	\$ <u>3,458,028</u>

Nonmajor Governmental – MCS Federal Fund

Year Ended June 30, 2009

With Summarized Financial Information for 2008

	Final Budgeted		Final E	s Between Budget Actual
	Amounts	<u>Actual</u>	2009	2008
Budgetary fund balance, beginning of year Resources (inflows) Intergovernmental/cost	\$ 83,320	\$ 83,320	\$	\$
reimbursements/miscellaneous		21,348	21,348	17,534
Federal government	2,000,000	<u>1,227,257</u>	<u>(772,743)</u>	<u>(210,888)</u>
Amount available for appropriation	<u>2,083,320</u>	<u>1,331,925</u>	<u>(751,395)</u>	<u>(193,354)</u>
Charges to appropriations (outflows) Maintenance				
Program	2,000,000	1,226,107	(773,893)	266,995
Total charges to appropriations	2,000,000	<u>1,226,107</u>	(773,893)	<u>266,995</u>
Budgetary fund balance, end of year	\$ <u>83,320</u>	\$ <u>105,818</u>	\$ <u>22,498</u>	\$ <u>73,641</u>

The following are reconciliations of the differences between the State's budgetary basis and accounting principles generally accepted in the United States of America (GAAP) basis:

Reconciliation to GAAP	Actual 2009	Actual <u>2008</u>
Budgetary fund balance, end of year Receivables Payables	\$ 105,818 111,298 (111,298)	\$ 83,320 222,048 (220,114)
GAAP basis fund balance, end of year	\$ <u>105,818</u>	\$ <u>85,254</u>

Nonmajor Governmental - Grade Crossing Safety Fund

Year Ended June 30, 2009

With Summarized Financial Information for 2008

	Final Budgeted		Final	s Between Budget Actual
	Amounts	Actual	2009	2008
Budgetary fund balance, beginning of year Resources (inflows)	\$5,961,035	\$5,961,035	\$	\$
License, fees, and permits	1,300,000	1,409,774	109,774	(247,969)
Interest				480
Intergovernmental/cost reimbursements/miscellaneous Amount available for appropriation	7,261,03 <u>5</u>	42,105 7,412,914	42,105 151,879	<u>5,410</u> (242,079)
Charges to appropriations (outflows) Multimodal operations				
Program	4,982,250	2,408,872	2,573,378	4,007,358
Other state agencies	<u>15,554</u>	<u>15,554</u>		
Total charges to appropriations Transfer to Railroad Expense Fund	4,997,804 (100,000)	<u>2,424,426</u> 	<u>2,573,378</u> <u>100,000</u>	4,007,358 100,000
Budgetary fund balance, end of year	\$ <u>2,163,231</u>	\$ <u>4,988,488</u>	\$ <u>2,825,257</u>	\$ <u>3,765,279</u>

The following are reconciliations of the differences between the State's budgetary basis and accounting principles generally accepted in the United States of America (GAAP) basis:

Reconciliation to GAAP	Actual 	Actual <u>2008</u>
Budgetary fund balance, end of year	\$4,988,488	\$5,961,035
Receivables	172,747	76,687
Payables	(26,610)	(316,553)
Deferred revenues	(35,383)	(11,599)
GAAP basis fund balance, end of year	\$ <u>5,099,242</u>	\$ <u>5,709,570</u>

Nonmajor Governmental - Railroad Expense Fund

Year Ended June 30, 2009

With Summarized Financial Information for 2008

	Final Budgeted		Final	s Between Budget Actual
	Amounts	<u>Actual</u>	2009	2008
Budgetary fund balance, beginning of year Resources (inflows)	\$ 389,235	\$ 389,235	\$	\$
License, fees, and permits Intergovernmental/cost	800,000	1,220,731	420,731	(141,092)
reimbursements/miscellaneous		764	764	66,941
Amount available for appropriation	<u>1,189,235</u>	<u>1,610,730</u>	<u>421,495</u>	<u>(74,151)</u>
Charges to appropriations (outflows)				
Multimodal operations				
Personal service	446,612	369,243	77,369	73,797
Fringe benefits	263,972	184,259	79,713	69,521
Expense and equipment	253,953	129,036	124,917	124,856
Other state agencies	8,921	8,921		
Total charges to appropriations	973,458	691,459	281,999	268,174
Transfer from Grade Crossing Safety Fund	100,000		(100,000)	(100,000)
Budgetary fund balance, end of year	\$ <u>315,777</u>	\$ <u>919,271</u>	\$ <u>603,494</u>	\$ <u>194,023</u>

The following are reconciliations of the differences between the State's budgetary basis and accounting principles generally accepted in the United States of America (GAAP) basis:

Reconciliation to GAAP	Actual 	Actual <u>2008</u>
Budgetary fund balance, end of year	\$ 919,271	\$ 389,235
Payables Deferred revenues	(28,151) (632,048)	(24,543) (168,399)
Due to other funds	<u>(14,684)</u>	(13,457)
GAAP basis fund balance, end of year	\$ <u>244,388</u>	\$ <u>182,836</u>

Nonmajor Governmental - Highway Safety Fund

Year Ended June 30, 2009

With Summarized Financial Information for 2008

	Final Budgeted		Variances Final E and A	Budget
	Amounts	Actual	2009	2008
Budgetary fund balance, beginning of year Resources (inflows) Intergovernmental/cost	\$ 181,344	\$ 181,344	\$	\$
reimbursements/miscellaneous		9,044	9,044	11,307
Federal government	26,000,000	22,833,994	(3,166,006)	(12,330,061)
Amount available for appropriation	<u>26,181,344</u>	23,024,382	(3,156,962)	(12,318,754)
Charges to appropriations (outflows)				
Maintenance				
Personal service	356,502	322,534	33,968	19,972
Fringe benefits	193,839	156,848	36,991	34,076
Expense and equipment	55,000	54,974	26	136
Program	30,000,000	22,233,621	7,766,379	4,732,011
Total charges to appropriations	30,605,341	22,767,977	7,837,364	4,786,195
Budgetary fund balance, end of year	\$ <u>(4,423,997)</u>	\$ <u>256,405</u>	\$ <u>4,680,402</u>	\$ <u>(7,532,559)</u>

The following are reconciliations of the differences between the State's budgetary basis and accounting principles generally accepted in the United States of America (GAAP) basis:

Reconciliation to GAAP	Actual 2009	Actual <u>2008</u>
Budgetary fund balance, end of year	\$ 256,405	\$ 181,344
Receivables	3,162,434	2,294,668
Payables	(1,889,115)	(1,428,034)
Deferred revenues	(773,899)	
Due to other funds	<u>(1,245,515)</u>	<u>(784,108)</u>
GAAP basis fund balance, end of year	\$ <u>(489,690)</u>	\$ <u>263,870</u>

Nonmajor Governmental – Motorcycle Safety Fund Year Ended June 30, 2009

With Summarized Financial Information for 2008

	Final Budgeted		Final E	s Between Budget Actual
	Amounts	Actual	2009	2008
Budgetary fund balance, beginning of year Resources (inflows)	\$241,826	\$241,826	\$	\$
License, fees, and permits	425,000	382,891	(42,109)	(30,033)
Amount available for appropriation	666,826	624,717	(42,109)	(30,033)
Charges to appropriations (outflows) Maintenance				
Program	425,000	378,890	46,110	
Other state agencies	4,617	4,617	<u></u>	
Total charges to appropriations	<u>429,617</u>	<u>383,507</u>	<u>46,110</u>	
Budgetary fund balance, end of year	\$ <u>237,209</u>	\$ <u>241,210</u>	\$ <u>4,001</u>	\$ <u>(30,033)</u>

The following are reconciliations of the differences between the State's budgetary basis and accounting principles generally accepted in the United States of America (GAAP) basis:

Reconciliation to GAAP	Actual 	Actual <u>2008</u>
Budgetary fund balance, end of year Payables	\$241,210 	\$241,826 (25,496)
GAAP basis fund balance, end of year	\$ <u>241,210</u>	\$ <u>216,330</u>



This page intentionally left blank



This page intentionally left blank

Index and Overview Statistical Section

Iteration of the performance over time. Iteration of the performance over tim
Changes in Net Assets – Government-wide 114 Changes in Fund Balances – Governmental Funds 116 Fund Balances – Governmental Funds 118 Expenditures of Federal Awards 119 Revenue Capacity These schedules are intended to assist in understanding and assessing the factors affecting Missouri's fuel tax, the Department's largest source of income. Revenue Base – State Motor Fuel Taxes 120 Revenue Rates – State Motor Fuel Taxes 121 Principal Revenue Suppliers – State Motor Fuel Taxes 122 Rebet Capacity These schedules are intended to assist in understanding and assessing the Department's surrent burden and the Department's ability to issue additional debt in the future. Regal Debt Limitations 123 Ratios of Outstanding Debt 124 Peledged Revenue Coverage Related to Revenue Bonds 126 Remographic and Economic Information These schedules are intended to assist in understanding the environment in which
Changes in Fund Balances – Governmental Funds Industry Balances – Industry Balances Industry Balances –
tund Balances – Governmental Funds Expenditures of Federal Awards 119 Revenue Capacity These schedules are intended to assist in understanding and assessing the factors affecting dissouri's fuel tax, the Department's largest source of income. Revenue Base – State Motor Fuel Taxes Revenue Rates – State Motor Fuel Taxes 120 Revenue Suppliers – State Motor Fuel Taxes 121 Principal Revenue Suppliers – State Motor Fuel Taxes 122 Rebt Capacity These schedules are intended to assist in understanding and assessing the Department's further burden and the Department's ability to issue additional debt in the future. Regal Debt Limitations 123 Ratios of Outstanding Debt Pledged Revenue Coverage Related to Revenue Bonds 126 Remographic and Economic Information These schedules are intended to assist in understanding the environment in which
Revenue Capacity These schedules are intended to assist in understanding and assessing the factors affecting Missouri's fuel tax, the Department's largest source of income. Revenue Base – State Motor Fuel Taxes Revenue Rates – State Motor Fuel Taxes Revenue Suppliers – State Motor Fuel Taxes Revenue Rates – State Motor Fuel Ta
Revenue Capacity These schedules are intended to assist in understanding and assessing the factors affecting Missouri's fuel tax, the Department's largest source of income. Revenue Base – State Motor Fuel Taxes 120 Revenue Rates – State Motor Fuel Taxes 121 Principal Revenue Suppliers – State Motor Fuel Taxes 122 Pebt Capacity These schedules are intended to assist in understanding and assessing the Department's current burden and the Department's ability to issue additional debt in the future. Regal Debt Limitations 123 Ratios of Outstanding Debt 124 Peledged Revenue Coverage Related to Revenue Bonds 126 Demographic and Economic Information These schedules are intended to assist in understanding the environment in which
These schedules are intended to assist in understanding and assessing the factors affecting Missouri's fuel tax, the Department's largest source of income. Revenue Base – State Motor Fuel Taxes 120 Revenue Rates – State Motor Fuel Taxes 121 Principal Revenue Suppliers – State Motor Fuel Taxes 122 Pebt Capacity These schedules are intended to assist in understanding and assessing the Department's furrent burden and the Department's ability to issue additional debt in the future. Regal Debt Limitations 123 Ratios of Outstanding Debt 124 Peledged Revenue Coverage Related to Revenue Bonds 126 Remographic and Economic Information These schedules are intended to assist in understanding the environment in which
Missouri's fuel tax, the Department's largest source of income. Revenue Base – State Motor Fuel Taxes 120 Revenue Rates – State Motor Fuel Taxes 121 Principal Revenue Suppliers – State Motor Fuel Taxes 122 Pebt Capacity These schedules are intended to assist in understanding and assessing the Department's current burden and the Department's ability to issue additional debt in the future. Regal Debt Limitations 123 Ratios of Outstanding Debt 124 Pledged Revenue Coverage Related to Revenue Bonds 126 Demographic and Economic Information These schedules are intended to assist in understanding the environment in which
Revenue Base – State Motor Fuel Taxes Revenue Rates – State Motor Fuel Taxes Principal Revenue Suppliers – State Motor Fuel Taxes 122 123 126 126 127 128 129 129 129 120 120 121 121 122 122
Revenue Rates – State Motor Fuel Taxes 121 Principal Revenue Suppliers – State Motor Fuel Taxes 122 Debt Capacity These schedules are intended to assist in understanding and assessing the Department's surrent burden and the Department's ability to issue additional debt in the future. Legal Debt Limitations 123 Ratios of Outstanding Debt 124 Pledged Revenue Coverage Related to Revenue Bonds 126 Demographic and Economic Information These schedules are intended to assist in understanding the environment in which
Principal Revenue Suppliers – State Motor Fuel Taxes Debt Capacity These schedules are intended to assist in understanding and assessing the Department's purrent burden and the Department's ability to issue additional debt in the future. Degal Debt Limitations Eatios of Outstanding Debt Dedged Revenue Coverage Related to Revenue Bonds Demographic and Economic Information These schedules are intended to assist in understanding the environment in which
Debt Capacity These schedules are intended to assist in understanding and assessing the Department's current burden and the Department's ability to issue additional debt in the future. Legal Debt Limitations Latios of Outstanding Debt Ledged Revenue Coverage Related to Revenue Bonds Demographic and Economic Information These schedules are intended to assist in understanding the environment in which
These schedules are intended to assist in understanding and assessing the Department's surrent burden and the Department's ability to issue additional debt in the future. Legal Debt Limitations Ratios of Outstanding Debt Pledged Revenue Coverage Related to Revenue Bonds Legal Debt Limitations 123 124 124 126 126 126 127 128 128 129 129 120 120 120 120 120 120 121 121 122 123 124 125 126 126 127 128 128 129 129 120 120 120 120 120 120 120 120 120 120
rurrent burden and the Department's ability to issue additional debt in the future. legal Debt Limitations 123 Ratios of Outstanding Debt 124 Pledged Revenue Coverage Related to Revenue Bonds 126 Demographic and Economic Information These schedules are intended to assist in understanding the environment in which
rurrent burden and the Department's ability to issue additional debt in the future. legal Debt Limitations 123 Ratios of Outstanding Debt 124 Pledged Revenue Coverage Related to Revenue Bonds 126 Demographic and Economic Information These schedules are intended to assist in understanding the environment in which
Ratios of Outstanding Debt Pledged Revenue Coverage Related to Revenue Bonds 126 Demographic and Economic Information These schedules are intended to assist in understanding the environment in which
Pledged Revenue Coverage Related to Revenue Bonds Demographic and Economic Information These schedules are intended to assist in understanding the environment in which
Pledged Revenue Coverage Related to Revenue Bonds Demographic and Economic Information These schedules are intended to assist in understanding the environment in which
hese schedules are intended to assist in understanding the environment in which
hese schedules are intended to assist in understanding the environment in which
<u> </u>
The Department's financial activities take place.
Population, Personal Income, and Unemployment Rate 127
Employment Sectors 128
icensed Drivers with Population Data 129
ehicle Registrations with Fuel Tax Receipts 130
Operating Information
These schedules are intended to provide information about the Department's services
nd infrastructure.
Demand and Level of Service Indicators 131
Capital Asset Indicators 134
imployee Full-Time Equivalents 136

Sources:

Unless otherwise stated, information in the following tables is derived from the Missouri Department of Transportation (MoDOT) annual financial reports for the years shown.

Note:

The objective of this statistical section is to provide users with historical perspective by presenting information for multiple years. Over time, data for the most recent ten years will be presented. In fiscal year 2002, the Department implemented Governmental Accounting Standards Board Statement 34, Basic Financial Statements - and Management's Discussion and Analysis - for State and Local Governments; consequently, schedules presenting government-wide information commence with that year. In other cases, schedules originate with the year that the Department began tracking the information, the tracking process or data collection system changed, or it became administratively feasible to report retroactively.



This page intentionally left blank

Financial Trends Net Assets – Government-wide

Years Ended June 30

(Amounts in Thousands)

	Invested in capital assets,			
<u>Year</u>	net of related debt	Restricted	Total	
2009	\$24,458,155	\$ 678,642	\$25,136,797	
2008	23,945,040	1,061,821	25,006,861	
2007	24,016,417	788,665	24,805,082	
2006	24,341,909	401,282	24,743,191	
2005	24,234,053	387,012	24,621,065	
2004	23,952,946	511,414	24,464,360	
2003	23,937,412	457,734	24,395,146	
2002	23,967,986	390,330	24,358,316	

Note:

Amounts for 2003 and 2004 include the restatement of beginning balances due to transfers of Motor Carriers and Highway Safety functions from other state agencies.

Financial Trends Changes in Net Assets – Government-wide Years Ended June 30

(Amounts in Thousands)

	2009	2008	2007
Transportation Program Expenses			
Administration	\$ 34,834	\$ 33,645	\$ 38,887
Fleet, facilities, and information systems	55,168	56,721	54,400
Maintenance	424,327	406,374	378,902
Construction	257,943	240,821	273,086
Multimodal operations	85,999	74,128	71,268
Interest	106,538	102,344	75,228
Other state agencies	174,587	178,319	169,906
Missouri Constitution Article X refunds			
Self-insurance	19,210	32,103	7,854
Medical and life insurance	89,774	87,710	102,642
Other postemployment benefits	65,804	69,731	
Depreciation	<u>749,654</u>	746,456	849,957
Total transportation program expenses	<u>2,063,838</u>	<u>2,028,352</u>	2,022,130
Transportation Program Revenues			
Charges for services			
Licenses, fees, and permits	290,399	291,843	259,086
Employee insurance premiums	29,047	26,534	25,369
Other	<u> 160,012</u>	<u>86,719</u>	<u>67,816</u>
Total charges for services	479,458	405,096	352,271
Federal government			
American Recovery and Reinvestment Act	28,279		
Operating	76,569	62,179	78,588
Capital	<u>833,839</u>	907,956	<u>797,196</u>
Total federal government	<u>938,687</u>	<u>970,135</u>	875,784
Total transportation program revenues	<u>1,418,145</u>	<u>1,375,231</u>	<u>1,228,055</u>
Net expense of transportation program	(645,693)	<u>(653,121)</u>	<u>(794,075)</u>
General Revenues			
Fuel taxes	499,506	514,908	517,648
Sales and use taxes	233,810	272,039	275,259
Unrestricted investment earnings	27,607	51,581	49,301
State appropriations	16,634	13,257	12,283
Donated assets			441
Gain (loss) on sale of capital assets	(1,928)	<u>3,115</u>	1,034
Total general revenues	<u>775,629</u>	<u>854,900</u>	<u>855,966</u>
Changes in Net Assets	\$ <u>129,936</u>	\$ <u>201,779</u>	\$ <u>61,891</u>

Note:

Government-wide financial statements are prepared on a full accrual basis and include transactions related to capital assets and long-term obligations. These statements also include the effects of eliminating off-setting revenues and expenses related to the Department's internal service funds.

2006	2005	2004	2003	2002
\$ 30,838	\$ 29,703	\$ 29,318	\$ 37,040	\$ 39,832
53,222	55,976	43,603	53,789	59,672
362,163	375,323	314,965	271,003	255,408
165,494	210,298	197,761	223,029	225,074
60,530	52,978	46,880	46,607	50,725
53,543	43,465	39,276	33,366	20,505
146,969	178,506	166,271	165,215	166,295
			133	
27,387	21,998	15,916	15,502	20,977
92,952	82,474	68,194	64,209	54,257
829,556	689,699	771,756	913,227	992,712
1,822,654	<u>1,740,420</u>	<u>1,693,940</u>	<u>1,823,120</u>	<u>1,885,457</u>
299,892	282,058	268,830	272,755	261,831
26,216	26,024	23,909	21,504	21,191
<u>46,165</u>	41,838	74,598	80,109	60,145
372,273	349,920	367,337	374,368	343,167
		40.050		
61,630	57,497	43,050	24,569	22,190
<u>768,173</u>	<u>770,568</u>	<u>660,350</u>	<u>742,415</u>	<u>809,268</u>
<u>829,803</u>	<u>828,065</u>	703,400	<u>766,984</u>	<u>831,458</u>
<u>1,202,076</u>	<u>1,177,985</u>	<u>1,070,737</u>	<u>1,141,352</u>	<u>1,174,625</u>
(620,578)	(562,435)	(623,203)	<u>(681,768)</u>	(710,832)
522,896	518,990	515,048	497,781	495,629
182,465	181,462	180,213	178,057	185,895
24,450	5,352	(12,846)	16,865	18,210
11,453	11,769	11,299	10,389	17,385
4		162	13,277	
<u>1,436</u>	<u>1,567</u>	(2,238)	(3,117)	
<u>742,704</u>	<u>719,140</u>	691,638	<u>713,252</u>	<u>717,119</u>
\$ <u>122,126</u>	\$ <u>156,705</u>	\$ <u>68,435</u>	\$ <u>31,484</u>	\$ <u>6,287</u>

Financial Trends Changes in Fund Balances-Governmental Funds

Years Ended June 30

(Amounts in Thousands)

	2009	2008	2007
Revenues	<u> </u>		<u> </u>
Fuel taxes	\$ 499,506	\$ 514,908	\$ 517,648
Sales and use taxes	234,599	270,339	275,259
Licenses, fees, and permits	290,925	290,709	259,086
Intergovernmental/cost reimbursements/miscellaneous	139,105	80,668	89,997
Investment earnings	23,417	46,890	44,388
American Recovery and Reinvestment Act	28,279		
State government	16,634	13,257	12,283
Federal government	909,634	970,135	<u>877,795</u>
Total revenues	2,142,099	2,186,906	2,076,456
Expenditures			
Administration	49,224	46,822	45,797
Fleet, facilities, and information systems	57,691	58,933	58,759
Maintenance	466,143	433,653	436,796
Construction	273,099	264,693	300,579
Multimodal operations	86,202	74,303	71,485
Capital outlay	1,306,613	1,143,496	1,248,304
Debt service - principal	103,123	88,097	105,630
Debt service - interest	115,468	109,730	89,997
Missouri Constitution Article X refunds			
Other state agencies	197.248	199.237	189.409
Total expenditures	2,654,811	2,418,964	2,546,756
Excess of revenues over (under) expenditures	(512,712)	(232,058)	(470,300)
Other Financing Sources (Uses)			
Notes issued	1,856	4,539	406
Bonds issued	142,735	526,800	800,000
Refunding bonds issued			394,870
Refunding bonds escrow payment			(432,408)
Bond interest rate swap		(11,118)	
Premium on bonds	2,835	27,808	73,180
Discount on bonds		(170)	
Capital leases issued	581	763	1,355
Refinancing capital leases issued		22,985	
Capital lease termination payment		(22,559)	
Capital asset sales	6,830	8,705	8,679
Transfers in	555,389	574,864	523,744
Transfers out	<u>(555,389)</u>	<u>(574,864)</u>	(523,744)
Total other financing sources (uses)	154,837	557,753	846,082
Net Changes in Fund Balances	\$ <u>(357,875)</u>	\$ <u>325,695</u>	\$ <u>375,782</u>
Debt service as a percentage of noncapital expenditures Debt service as a percentage of total revenues	16% 10%	16% 9%	15% 9%

Notes:

Some amounts have been recategorized for comparability.

Governmental fund financial statements are prepared on a modified accrual basis to report changes in net current financial resources. These statements differ from cash-based budget reports primarily because revenues are recognized if they are collected within 60 days of the end of the fiscal year and expenditures are recorded when the related liability is incurred, except that certain long-term obligations are recognized to the extent they have matured.

2006	2005	2004	2003	2002
\$ 522,896	\$ 518,990	\$ 515,048	\$ 497,781	\$ 495,629
182,465	181,462	180,213	178,057	185,895
299,892	282,058	268,830	272,755	261,831
53,652	53,254	73,892	75,533	45,867
22,256	3,230	(12,812)	17,204	15,999
11,453	11,769	11,299	10,389	17,385
<u>827,791</u>	<u>828,065</u>	<u>703,400</u>	<u>766,984</u>	<u>831,458</u>
1,920,405	1,878,828	1,739,870	1,818,703	1,854,064
42,843	41,088	40,352	46,428	47,156
68,753	67,791	56,791	69,386	69,956
411,847	406,185	339,673	292,536	271,571
190,713	228,985	219,217	227,374	231,851
60,676	53,092	46,989	46,689	50,791
1,252,825	918,733	1,038,713	1,076,363	1,171,815
73,919	56,094	40,330	31,833	27,024
57,776	45,096	33,214	28,961	21,466
169,726 2,329,078	194,682 2,011,746	180,851 1,996,130	133 <u>177,369</u> 1,997,072	
(408,673)	(132,918)	(256,260)	(178,369)	(219,699)
1,787 350,660 21,336	17,122 	2,277 254,000 9,559	23,230 22	33,376 403,000 11,892
2,646	44,468	3,312	5,362	34,295
6,669	5,941	3,341	2,598	6,935
570,592	136,487	166,206	185,502	165,212
(570,592)	<u>(136,487)</u>	(166,206)	(185,502)	(165,212)
383,098	67,531	272,489	31,212	489,498
\$ <u>(25,575)</u>	\$ <u>(65,387)</u>	\$ <u>16,229</u>	\$ <u>(147,157)</u>	\$ <u>269,799</u>
12%	9%	8%	7%	5%
7%	5%	4%	3%	3%

Financial Trends Fund Balances – Governmental Funds

Years Ended June 30

(Amounts in Thousands)

<u>Year</u>	Reserved	Unreserved, <u>Special Revenue</u>	Unreserved, <u>Debt Services</u>	Total_
2009	\$ 139,089	\$ 602,416	\$ 27,021	\$ 768,526
2008	122,644	978,951	24,805	1,126,400
2007	116,356	664,305	20,044	800,705
2006	116,682	299,664	8,577	424,923
2005	139,366	311,132		450,498
2004	33,076	482,809		515,885
2003	28,299	470,566		498,865
2002	30,097	610,768		640,865
2001	35,529	331,457		366,986
2000	35,400	142,052		177,452

Notes:

Amounts for 2003 and 2004 include restatement of beginning balances due to transfers of Motor Carriers and Highway Safety functions from other state agencies.

Amounts for 2002 include the restatement of beginning balances due to the implementation of Governmental Accounting Standards Board Statement 34.

Financial Trends Expenditures of Federal Awards

Years Ended June 30

(Amounts in Thousands)

Roads				
and Bridges	<u>Multimodal</u>	Motor Carriers	Highway Safety	Total
\$ 909,643	\$46,440	\$1,410	\$17,208	\$ 974,701
800,933	47,658	1,327	34,637	884,555
764,803	45,148	1,434	28,596	839,981
764,091	34,203	2,733	20,057	821,084
660,692	28,588	2,458	13,132	704,870
742,640	27,633	1,175		771,448
809,262	21,567			830,829
	\$909,643 800,933 764,803 764,091 660,692 742,640	and Bridges Multimodal \$ 909,643 \$46,440 800,933 47,658 764,803 45,148 764,091 34,203 660,692 28,588 742,640 27,633	and Bridges Multimodal Motor Carriers \$ 909,643 \$46,440 \$1,410 800,933 47,658 1,327 764,803 45,148 1,434 764,091 34,203 2,733 660,692 28,588 2,458 742,640 27,633 1,175	and Bridges Multimodal Motor Carriers Highway Safety \$ 909,643 \$46,440 \$1,410 \$17,208 800,933 47,658 1,327 34,637 764,803 45,148 1,434 28,596 764,091 34,203 2,733 20,057 660,692 28,588 2,458 13,132 742,640 27,633 1,175

Source:

MoDOT Schedule of Expenditures of Federal Awards prepared for inclusion in the State Auditor's single audit report for the State of Missouri

Notes:

Includes State Emergency Management Agency amounts.

Fiscal year 2009 data is not yet available.

Motor Carriers and Highway Safety grants for fiscal years 2002, and 2002-2003, respectively, were reported with other state agencies.

Revenue Capacity Revenue Base – State Motor Fuel Taxes

Years Ended June 30

(Amounts in Thousands)

			Missouri		Distribution	
<u>Year</u>	Gallons	Net State <u>Receipts</u>	Constitution Article X Refunds	<u>Cities</u>	Counties	<u>MoDOT</u>
2009	4,002,068	\$ 680,862	\$	\$ 101,685	\$ 79,750	\$ 499,427
2008	4,182,599	710,246		106,357	83,418	520,471
2007	4,141,906	704,071		105,875	83,036	515,160
2006	4,156,348	707,856		104,820	82,208	520,828
2005	4,182,914	710,343		106,890	83,831	519,622
2004	4,125,374	700,217		105,657	82,868	511,692
2003	4,005,507	679,397	437	101,791	79,832	497,337
2002	3,938,484	669,724		98,640	77,351	493,733
2001	3,834,656	653,674	7,307	98,426	77,192	470,749
2000	3,971,313	673,891	13,492	101,019	79,227	480,153

Source:

MoDOT Resource Management Division

Notes:

Amounts are provided on a cash basis.

Dollar amounts are shown net of motor fuel tax refunds.

Revenue Capacity Revenue Rates – State Motor Fuel Taxes

Years Ended June 30 (Cents per Gallon)

	Total	Local	
<u>Year</u>	Fuel Tax Rate	<u>Governments</u>	<u>MoDOT</u>
2009	17.00	4.55	12.45
2008	17.00	4.55	12.45
2007	17.00	4.55	12.45
2006	17.00	4.55	12.45
2005	17.00	4.55	12.45
2004	17.00	4.55	12.45
2003	17.00	4.55	12.45
2002	17.00	4.55	12.45
2001	17.00	4.55	12.45
2000	17.00	4.55	12.45

Source:

MoDOT Resource Management Division

Note:

Motor fuel tax rates are established by Chapter 142, RSMo. Increases in these rates require a statutory change.

Revenue Capacity Principal Revenue Suppliers State Motor Fuel Taxes

Year Ended June 30 (Amounts in Thousands)

2009

Gallons from top ten suppliers Net Revenue from top ten suppliers Net Revenue from all suppliers Percentage from top ten suppliers 3,333,457 \$ 566,688 \$ 680,862 83%

Sources:

Net revenue from top ten suppliers: Missouri Department of Revenue

Net revenue from all suppliers: MoDOT Resource Management Division

Remainder extrapolated

Notes:

Top ten supplier information is released by the Department of Revenue only in the aggregate. Information on individual suppliers is not available. There are 120 total suppliers.

Principal revenue payer information is to be reported comparatively for fiscal year 2009 and fiscal year 2000. However, information for fiscal year 2000 is not readily available from the Department of Revenue.

Debt Capacity Legal Debt Limitations

Years Ended June 30

(Amounts in Thousands)

Year	Legal Limitations	Debt Issued Applicable To Limit (cumulative par)	Legal Debt Margin (excess available)	Ratio of Debt To Legal Limit
2009	\$ n/a	\$	\$	%
2008	n/a			
2007	n/a			
2006	n/a			
2005	2,250,000	907,000	1,343,000	40
2004	2,250,000	907,000	1,343,000	40
2003	2,250,000	653,000	1,597,000	29
2002	2,250,000	653,000	1,597,000	29
2001	2,250,000	250,000	2,000,000	11
2000	no authority			

Source:

MoDOT Resource Management Division

Notes:

Legal debt limitations apply only to road revenue bonds.

Sections 226.133 and 226.134 RSMo, authorized the issuance of road revenue bonds from 2001 through 2006, with a legal limit of \$2.25 billion.

n/a = Article IV of the Missouri Constitution, amended in 2005, authorized the issuance of road revenue bonds, not subject to any legal limitations.

Debt Capacity Ratios of Outstanding Debt

Years Ended June 30

(Amounts in Thousands)

	Debt Outstanding at June 30				
<u>Year</u>	Road Bonds	<u>Loans</u>	Capital Leases	Total	
2009	\$2,355,925	\$ 27,164	\$ 19,646	\$ 2,402,735	
2008	2,298,080	34,042	28,443	2,360,565	
2007	1,833,795	46,453	35,225	1,915,473	
2006	1,119,885	68,376	43,505	1,231,766	
2005	828,500	80,830	53,514	962,844	
2004	861,000	95,249	17,221	973,470	
2003	630,455	101,338	22,982	754,775	
2002	646,390	93,069	28,674	768,133	
2001	250,000	92,325	2,474	344,799	
2000		91,508	782	92,290	

Sources:

Personal Income: United States Department of Commerce, Bureau of Economic Analysis

Population: United States Department of Commerce, Census Bureau

Notes:

Personal income and population are reported on a calendar year basis within the applicable fiscal year.

Ratio of Debt to Income		Ratio of Debt	to Population
Personal Income	Percentage of Personal Income	<u>Population</u>	Per Capita
\$205,288,000	1.17%	5,912	\$ 406
198,757,000	1.19	5,878	402
188,399,000	1.02	5,838	328
178,036,000	0.69	5,788	213
170,392,000	0.57	5,745	168
164,163,000	0.59	5,706	171
160,014,000	0.47	5,676	133
155,843,000	0.49	5,642	136
149,979,000	0.23	5,606	62
140,867,000	0.07	5,468	17

Debt Capacity Pledged Revenue Coverage Related to Revenue Bonds

Years Ended June 30 (Amounts in Thousands)

	Pledged Revenues			Debt Ser			
<u>Year</u>	Revenues	Operating Expenses	Net Pledged Revenues <u>Available</u>	<u>Principal</u>	Interest	<u>Total</u>	Debt Coverage <u>Ratio</u>
2009	\$ 997,990	\$ 279,971	\$718,019	\$84,896	\$113,591	\$198,487	3.6
2008	1,049,645	279,823	769,822	62,515	105,105	167,620	4.6
2007	1,024,787	269,210	755,577	73,350	82,049	155,399	4.9
2006	973,087	245,217	727,870	59,275	53,122	112,397	6.5
2005	904,978	545,048	359,930	32,500	43,785	76,285	4.7
2004	893,734	501,226	392,508	23,455	31,086	54,541	7.2
2003	867,255	476,193	391,062	15,935	28,041	43,976	8.9
2002	865,950	467,158	398,792	6,610	18,488	25,098	15.9
2001	846,204	486,232	359,972	,	·	·	
2000	848,666	446,244	402,422				

Source:

MoDOT Controller's Division

Notes:

Certain prior year amounts were revised due to a change in source.

Amounts are presented on a cash basis.

Revenues consist of various percentages of the state motor fuel tax, sales and use taxes, and motor vehicle fees, as set by the State's constitution and statutes. Revenues are reported net of motor fuel tax refunds, and certain costs of collection.

Operating expenses consist of retirement benefit costs, the cost of enforcement of motor vehicle laws, and costs of other highway-related activities. Prior to fiscal year 2006, additional MoDOT operating expenses, principally personnel expenses and administrative costs, were paid from the highway fund.

Demographic and Economic Information Population, Personal Income, and Unemployment Rate

Years Ended December 31 (Amounts in Thousands)

<u>Year</u>	<u>Population</u>	Personal <u>Income</u>	Per Capita Personal Income	Unemployment Rate
2008	5,912	\$205,288,000	\$35	6.0%
2007	5,878	198,757,000	34	5.1
2006	5,838	188,399,000	32	5.2
2005	5,788	178,036,000	31	6.3
2004	5,745	170,392,000	30	5.9
2003	5,706	164,163,000	29	5.9
2002	5,676	160,014,000	28	5.7
2001	5,642	155,843,000	28	4.8
2000	5,606	149,979,000	27	3.2
1999	5,468	140,867,000	26	3.4

Sources:

Population: United States Department of Commerce, Census Bureau

Personal Income, Per Capita Personal Income, and Unemployment Rate: United States Department of Commerce, Bureau of Economic Analysis

Demographic and Economic Information Employment Sectors

Years Ended December 31

(Amounts in Thousands)

	2008			1999		
	Employees	<u>Rank</u>	Percentage	Employees	Rank	Percentage
Trade, transportation, and utilities	552	1	20%	551	1	20%
Government	445	2	16	418	2	15
Education and health services	389	3	14	330	4	12
Professional and business services	343	4	12	312	5	11
Leisure and hospitality	295	5	10	269	6	10
Manufacturing	291	6	10	376	3	14
Financial activities	166	7	6	159	7	6
Construction, natural resources, and mining	157	8	6	146	8	5
Other services	121	9	4	113	9	4
Information	<u>64</u>	10	2	<u>75</u>	10	3
Total	2,823		<u>100</u> %	2,749		<u>100</u> %

Source:

United States Department of Labor, Bureau of Labor Statistics

Note:

Information on employers is provided at the more general level of employment sectors, rather than the top ten specific employers of the State of Missouri. This data is more relevant to the mission of a transportation system.

Demographic and Economic Information Licensed Drivers with Population Data

Years Ended June 30

(Amounts in Thousands)

<u>Year</u>	Licensed Drivers	Change in <u>Licensed Drivers</u>	<u>Population</u>	Change in Population
2008	4,197	35	5,878	40
2007	4,162	22	5,838	50
2006	4,140	5	5,788	43
2005	4,135	87	5,745	39
2004	4,048	82	5,706	30
2003	3,966	35	5,676	34
2002	3,931	69	5,642	36
2001	3,862	6	5,606	138
2000	3,856	16	5,468	30
1999	3,840		5,438	

Sources:

Licensed Drivers: Missouri Department of Revenue for federal reporting

Population: United States Department of Commerce, Census Bureau

Notes:

Fiscal year 2009 licensed drivers data is not yet available.

Licensed drivers data for 2001 and prior are reported on a calendar year basis.

Population is reported on a calendar year basis within the applicable fiscal year.

Demographic and Economic Information Vehicle Registrations with Fuel Tax Receipts

Years Ended June 30

(Amounts in Thousands)

Fiscal <u>Year</u>	Registrations	Percentage Change in <u>Registrations</u>	Net State Fuel Tax Receipts	Percentage Change in <u>Fuel Tax Receipts</u>	Fuel Tax Receipts per Registration
2008	5,961	(0.6)%	\$ 710,246	0.9%	119
2007	5,997	(0.7)%	704,071	(0.5)	117
2006	6,040	7.1	707,856	(0.4)	117
2005	5,609	(1.9)	710,343	1.4	127
2004	5,715	13.0	700,217	3.0	123
2003	4,974	(7.8)	679,397	1.4	137
2002	5,362	10.1	669,724	2.4	125
2001	4,819	(3.3)	653,674	(3.1)	136
2000	4,980	4.3	673,891	5.0	135
1999	4,766		640,178		134

Sources:

Registrations: Missouri Department of Revenue, Missouri State Highway Patrol, and MoDOT for federal reporting

Fuel Tax Receipts: MoDOT Resource Management Division, cash basis

Notes:

Fiscal year 2009 registrations data is not yet available.

Registration data from 2001 and prior are reported on a calendar year basis.

Operating Information Demand and Level of Service Indicators

Years Ended December 31

Daily Vehicle Miles Traveled (Amounts in Thousands)

		Announts in mousant			
<u>Year</u>	Non-State <u>Highways</u>	State <u>Highways</u>	Total Public Highways	Population (Amounts in Thousands)	Average Daily Miles <u>Per Capita</u>
2008	68,086	130,703	198,789	5,912	33.6
2007	69,150	134,149	203,299	5,878	34.6
2006	55,829	132,758	188,587	5,838	32.3
2005	55,763	132,604	188,367	5,788	32.5
2004	55,874	132,635	188,509	5,745	32.8
2003	55,162	130,945	186,107	5,706	32.6
2002	55,615	131,130	186,745	5,676	32.9

Sources:

Daily Vehicle Miles Traveled: MoDOT Transportation Planning Division

Population: United States Department of Commerce, Census Bureau

Note:

Certain 2007 data was revised by source

Operating Information Demand and Level of Service Indicators

Years Ended December 31

Frei	ght	Ton	nage	Ву	Mode
/ A .			In Th		\

(Amounts In Thousands)					Travel Information by Mode			
<u>Year</u>	Port	Motor Carrier (1)	Aviation	Rail	Number of Transit Passengers (2)	Number of Amtrak Rail Passengers (2)	Number of Business Capable Airports	
2009	n/a-cy	n/a-cy	n/a-cy	n/a-cy	n/a-src	579,000	n/a-cy	
2008	n/a-src	361,000	240	n/a-src	72,300,000	532,000	32	
2007	2,300	444,000	260	410,000	68,200,000	433,000	30	
2006	2,200	399,000	267	441,000	70,400,000	433,000	29	
2005	2,300	418,000	278	400,000	66,000,000	422,000	29	
2004	2,400	419,000	282	405,000	64,600,000	402,000	29	
2003	2,400	385,000	290	395,000	65,100,000	390,000	27	
2002	2,400	363,000	299	380,000	67,700,000	427,000	27	

Source:

MoDOT Tracker - Measures of Departmental Performance

Notes:

- (1) Motor carrier data may not directly reflect exact industry tonnage amounts and should only be used to indicate general industry trends.
- (2) Measured on a fiscal year basis.
- (3) In 2006, bond funding was not available for new construction.
- (4) Measured in the fall of each year; current process began in 2005.

n/a-cy = not available - calendar year basis.

n/a-src = not available - external source provides data.

Road and Brid	ge Projects		Safety				
Number of Miles of New 4-lane Corridors Completed (3)	Percent of Projects Completed on Time (2)	Number of Fatalities from Traffic Crashes	Number of Disabling Injuries from Traffic Crashes	Percent of Major Roads' Stripes Meeting Expectations (4)			
n/a-cy	93%	n/a-cy	n/a-cy	n/a-cy			
61	91	960	6,933	96%			
30	88	992	7,743	96			
15	76	1,096	8,150	95			
57	73	1,257	8,624	93			
63	72	1,130	8,857	n/a			
73	71	1,232	8,730	n/a			
45	73	1,208	9,156	n/a			

Operating Information Capital Asset Indicators (1)

Years Ended December 31

<u>Year</u>	Centerline Miles (2)	Percentage of Major Highways <u>In Good Condition (3)</u>	Number of <u>Deficient Bridges</u>
2008	33,676	83%	2,838
2007	33,685	78	2,844
2006	33,681	74	2,836
2005	32,423	61	2,892
2004	32,403	47	2,907
2003	32,397	45	2,959
2002	32,340	45	3,029

Sources:

MoDOT Tracker - Measures of Departmental Performance

Centerline miles provided by Transportation Planning Division

Notes:

- (1) Assets of non-highway modes are not owned by the state. MoDOT administers funds to those entities, primarily through federal and state grants.
- (2) Beginning in 2006, outer roadways were included in the mileage report.
- (3) The Department's emphasis on Smooth Roads Initiative projects in 2005 and 2006 significantly increased the condition of major highways.

Operating Information Capital Asset Indicators Years Ended December 31

			Total P	ublic Centerlin	e Miles		
Functional Classification	2008	<u>2007</u>	<u>2006</u>	<u>2005</u>	<u>2004</u>	2003	2002
Rural							
Interstate	722	722	800	800	801	801	799
Freeway/Expressway	2				15		2
Principal Arterial	3,116	3,117	3,246	3,171	3,175	3,196	3,170
Minor Arterial	3,927	3,927	4,076	4,135	4,025	4,015	3,916
Collector	1	3	63	3	6	3	6
Major Collector	16,210	16,213	16,381	16,458	16,723	16,692	16,820
Minor Collector	5,961	5,966	5,995	5,949	5,771	5,775	5,740
Local	875	869	922	21	25	56	55
Urban							
Interstate	459	459	381	381	380	380	382
Freeway/Expressway	397	399	343	344	330	329	285
Principal Arterial	808	811	701	694	702	708	729
Minor Arterial	516	513	352	340	334	335	334
Collector	437	442	234	110	98	90	57
Major Collector			1	1	1		24
Minor Collector							
Local	<u>245</u>	244	<u> 186</u>	16	17	17	21
Total Centerline Miles	33,676	33,685	33,681	32,423	32,403	32,397	32,340
Statewide Composite							
Interstate	1,181	1,181	1,181	1,181	1,181	1,181	1,181
Freeway/Expressway	399	399	343	344	345	329	287
Arterial Systems	8,367	8,368	8,375	8,340	8,236	8,254	8,149
Collector Systems	22,609	22,624	22,674	22,521	22,599	22,560	22,647
Local	1,120	1,113	1,108	37	42	73	76
Total Centerline Miles	33,676	33,685	33,681	32,423	32,403	32,397	32,340

Source:

MoDOT Transportation Planning Division

Note:

Beginning in 2006, outer roadways were included in the mileage report.

Operating Information Employee Full-Time Equivalents (FTE) Years Ended June 30

	<u>2009</u>	<u>2008</u>	<u>2007</u>	<u>2006</u>	<u>2005</u>	<u>2004</u>	<u>2003</u>	<u>2002</u>
District 1	447	446	462	455	449	445	447	443
District 2	460	454	474	465	475	478	473	476
District 3	416	442	455	470	467	465	448	457
District 4	803	792	833	840	826	805	768	797
District 5	516	529	546	544	537	516	514	516
District 6	920	904	925	933	953	945	924	928
District 7	439	462	488	501	499	473	480	485
District 8	531	532	540	545	542	523	525	525
District 9	452	446	468	493	475	453	448	446
District 10	536	536	534	564	553	531	496	521
Director's and Commission								
Secretary Offices	10	10	10	10	11	13	13	13
Organizational Support	139	142	150	138	124	133	146	153
Team								
System Delivery Team	660	709	736	751	747	718	683	628
System Facilitation Team	<u>315</u>	320	<u>330</u>	321	<u>345</u>	<u>341</u>	<u>334</u>	<u>346</u>
Total	6,644	6,724	<u>6,951</u>	7,030	<u>7,003</u>	6,839	6,699	6,734

Source:

State of Missouri payroll reporting system

Other Information



This page intentionally left blank



Independent Accountants' Report on Internal Control Over Financial Reporting and on Compliance and Other Matters Based on an Audit of the Financial Statements Performed in Accordance with Government Auditing Standards

Missouri Highway and Transportation Commission Missouri Department of Transportation Jefferson City, Missouri

We have audited the financial statements of the governmental activities, each major fund and the aggregate remaining fund information of the Missouri Department of Transportation as of and for the year ended June 30, 2009 which collectively comprise its basic financial statements, and have issued our report thereon dated September 24, 2009. We conducted our audit in accordance with auditing standards generally accepted in the United States of America and the standards applicable to financial audits contained in *Government Auditing Standards*, issued by the Comptroller General of the United States.

Internal Control Over Financial Reporting

In planning and performing our audit, we considered the Department's internal control over financial reporting as a basis for designing our auditing procedures for the purpose of expressing our opinions on the financial statements, but not for the purpose of expressing an opinion on the effectiveness of the Department's internal control over financial reporting. Accordingly, we do not express an opinion on the effectiveness of the Department's internal control over financial reporting.

A control deficiency exists when the design or operation of a control does not allow management or employees, in the normal course of performing their assigned functions, to prevent or detect misstatements on a timely basis. A significant deficiency is a control deficiency, or a combination of control deficiencies, that adversely affects the Department's ability to initiate, authorize, record, process or report financial data reliably in accordance with generally accepted accounting principles such that there is more than a remote likelihood that a misstatement of the Department's financial statements that is more than inconsequential will not be prevented or detected by the Department's internal control.

A material weakness is a significant deficiency, or a combination of significant deficiencies, that results in more than a remote likelihood that a material misstatement of the financial statements will not be prevented or detected by the Department's internal control.



Missouri Highway and Transportation Commission Missouri Department of Transportation Page 2

Our consideration of internal control over financial reporting was for the limited purpose described in the first paragraph of this section and would not necessarily identify all deficiencies in internal control that might be significant deficiencies or material weaknesses. We did not identify any deficiencies in internal control over financial reporting that we consider to be material weaknesses as defined above.

Compliance and Other Matters

As part of obtaining reasonable assurance about whether the Department's financial statements are free of material misstatement, we performed tests of its compliance with certain provisions of laws, regulations, contracts and grant agreements, noncompliance with which could have a direct and material effect on the determination of financial statement amounts. However, providing an opinion on compliance with those provisions was not an objective of our audit and, accordingly, we do not express such an opinion. The results of our tests disclosed no instances of noncompliance or other matters that are required to be reported under *Government Auditing Standards*.

This report is intended solely for the information and use of the governing body, management and others within the Department and is not intended to be and should not be used by anyone other than these specified parties.

BKD, LLP

September 24, 2009

Total State & Federal Revenue as proposed in the 1992 Plan RSMo 21.795.3(1)(d)

The information in this section is in accordance with the highlighted portion in the following section of the reporting statute. "3. The department of transportation shall submit a written report prior to November tenth of each year to the governor, lieutenant governor, and every member of the senate and house of representatives. The report shall be posted to the department's Internet website so that general assembly members may elect to access a copy of the report electronically. The written report shall contain the following:

- (1) A comprehensive financial report of all funds for the preceding state fiscal year which shall include a report by independent certified public accountants, selected by the commissioner of the office of administration, attesting that the financial statements present fairly the financial position of the department in conformity with generally accepted government accounting principles. This report shall include amounts of:
- (a) State revenues by sources, amounts of federal revenues by source;
- (b) Any other revenues available to the department by source;
- (c) Funds appropriated, the amount the department has budgeted and expended for the following: contracts, right-of-way purchases, preliminary and construction engineering, maintenance operations and administration;
- (d) Total state and federal revenue compared to the revenue estimate in the fifteen-year highway plan as adopted in 1992. All expenditures made by, or on behalf of, the department for personal services including fringe benefits, all categories of expense and equipment, real estate and capital improvements shall be assigned to the categories listed in this subdivision in conformity with generally accepted government accounting principles; ..." Section 21.795.3, RSMo 2002 (L. 2003 TAFP HB 668). (emphasis added).

SCHEDULE OF 2009 TOTAL STATE AND FE	DERAL REVENUE
This data is presented to provide financial information to com-	ply with RSMo 21.795.3(1)(d)

Total State and Federal Revenue Comparison - RSMO 21.795.3(1)(d) Fiscal Year 2009 Actual Revenue Comparison in Fifteen Year Plan Format (Dollars in Millions)

	Actual		Actual
	<u>FY 09</u>	<u>3/10/92</u>	Less: 3/10/92
Current State Revenue ¹	\$853	\$842	\$11
From Funding Package	170	184	(14)
Total State Revenue	1,023	1,026	(3)
Estimated Federal Funds ²	731	566	165
Total Funds Available	\$1,754	\$1,592	\$162

Notes:

¹Incidental revenue was not included in current revenue in the 1992 Plan projections. Therefore, for a direct comparison, incidental revenue is excluded from the FY 09 actual.

 $^{^2\}mbox{The}$ federal funds variance is due to increased apportionments from SAFETEA-LU.

Criteria for Project Prioritization RSMo 21.795.3(2)

Introduction

The information in this section is in accordance with the highlighted portion in the following section of the reporting statute. "(2) A detailed explanation of the methods or criteria employed to select construction projects, including a listing of any new or reprioritized projects not mentioned in a previous report, and an explanation as to how the new or reprioritized projects meet the selection methods or criteria; ..." Section 21.795.3(2), RSMo Supp. 2002 (L. 2003 TAFP HB 668) (emphasis added).

The Five-Year Highway and Bridge Construction Schedule establishes work for 2010-2014. As each year of the plan is completed, a new year is added. Except for improvements specified in Sections 2B and 2C, schedules for 2010-2014 are the same as in last year's report.

The Missouri Highways and Transportation Commission endorsed the Planning Framework in March of 2004. The framework is an open and transparent process for project selection and prioritization that includes public participation. The public involvement in planning, project development and programming activities is a key element in gaining public acceptance critical to the success of any transportation improvement program. In Missouri, the approach is to primarily seek involvement from four groups. These groups are: (1) metropolitan planning organizations, (2) regional planning commissions, (3) local officials, and (4) the general public. Through public involvement, Missourians have a say in how transportation dollars are spent.

Metropolitan planning organizations represent urbanized areas with populations over 50,000. They are responsible for planning, including transportation planning, within their regions. Regional planning commissions represent multi-county rural regions and are charged with coordinating functions of local governments, including transportation planning. The public is involved in the planning process in two ways: 1) through electing the local officials who comprise the regional planning commission and metropolitan planning organization boards of directors; and 2) through direct contact with MoDOT, metropolitan planning organizations, regional planning commissions or local officials.

Public involvement for development of transportation improvements begins several years before the projects actually appear in the Statewide Transportation Improvement Program.

Transportation planning consists of a series of decisions that direct the use of current and future available resources to accomplish Missouri's transportation goals. The current transportation planning process can be summarized in the following steps:

1. Develop state's transportation vision and a plan to accomplish it

- 2. Identify and prioritize needs
- 3. Develop solutions and design projects
- 4. Prioritize and select projects for construction

Each process is detailed on the following pages.

Develop State's Transportation Vision and a Plan to Accomplish It

MoDOT's long-range transportation planning initiative called *Missouri Advanced Planning* or *MAP* identified the state's transportation vision. *MAP* also helped identify what the public expects of the state transportation system and goals for taking care of it. Finally, it identified the values that guide needs and project prioritization for the next several years.

The vision is Missouri's ideal transportation system as identified by Missourians. However, it's unlikely that Missouri can afford all the components of the ideal system, so *MAP* also includes policies and goals for achieving the highest-priority components of the transportation vision. This required working with planning partners and citizens to determine where Missouri's transportation dollars should be spent.

Identify and Prioritize Needs

There are many transportation problems, often called needs, on Missouri's transportation system. Identifying these needs is a continuous process and crucial for successful planning. For example, one need might be redesigning a high-accident location, such as an intersection; another need might be a location improvement that helps a new business move products more efficiently. There are two levels of needs identification, regional and statewide, and they are classified in two groups, physical system condition needs, which target the state of repair of road and bridge components, and functional needs, which target how well the transportation system is operating.

Statewide needs are identified formally through the long-range transportation planning process, which includes public outreach. These needs typically cross several county lines and involve interstates and U.S. highways.

MoDOT districts work with planning partners to identify regional transportation needs. Specific methods and timeframes are discussed in the implementation section of MoDOT's Planning Framework for guiding transportation decisions and investments.

Prioritizing needs is the process of deciding which problems, from the list of identified needs, should be addressed first. This can be a difficult task given a wide variety of needs. Not only do needs have different subject matter – safety, maintenance or economic development – they have varying time horizons. A structurally deficient bridge might be a more immediate need than the concern for meeting air quality standards in metropolitan areas. However, simply being an immediate need does not imply higher priority. Perhaps the deficient bridge is no longer needed and can be closed, while not meeting air quality standards could have a significant fiscal impact on future transportation projects and serious environmental consequences. These complicated decisions require a coordinated effort from many groups.

Needs prioritization is based on the goals in Missouri's long-range transportation plan. MoDOT districts work with planning partners to prioritize regional needs annually. Both regional and statewide needs will be prioritized using the processes established in MoDOT's Planning Framework, which are based primarily on objective data. Using the results of the prioritization process as a starting point, MoDOT districts will work with planning partners to divide needs into three categories.

- High Resources are focused on addressing these needs first. They are the first to be selected for preliminary engineering.
- Medium These needs may be addressed as additional resources become available.
- Low No work is in progress to address these needs at this time.

Develop Solutions and Design Projects

When the high-priority needs have been identified, they are evaluated to find the best solution to the problem based on engineering expertise, public input and financial considerations. After a solution is agreed upon, design plans are started and a transportation need becomes a transportation project.

Determining the cause of a problem is often more complicated than might be expected. For instance, a high incidence of accidents at a given intersection might be due to poor sight distances, weather conditions, signal timing, roadway geometry or even reckless driving. Identifying the primary reason or combination of reasons for the problem is key to developing effective solutions.

Once a problem is identified, the natural tendency for any problem-solver is to immediately offer *the* solution. Effective planning requires developing many possible solutions to capture the most efficient and effective solutions. MoDOT engineers and planners are experts at generating good solutions to transportation problems. MoDOT staff is even more effective when working with local and regional officials to generate the solutions. This process reveals issues and concerns that may not have previously been evident.

The public's involvement in defining needs and determining the appropriate solutions will take several forms. The public may actually initiate the investigation of needs by contacting MoDOT or its planning partners. The public, through its local officials, has representation in determining the best solution for the transportation need. As MoDOT develops public involvement plans for specific projects, the public will have further opportunity to review concepts and provide input.

Prioritize and Select Projects for Construction

Deciding which projects to do and when to do them is a complicated and often controversial matter. Gathering and discerning public input is crucial to realizing the full benefit of available funds for Missouri's transportation system. MoDOT relies on local and regional planning agencies for this process.

The project prioritization processes are based primarily on data and serve as a starting place for determining the best candidates for funding. There are separate project prioritization processes for each category in MoDOT's funding distribution method.

MoDOT recognizes the need for a balance between taking care of the current transportation system and expanding the system to accommodate anticipated future demand. As a result, transportation funding is divided accordingly. The nature of this balance is adjusted through the level of funds in each category. The project prioritization processes include the following.

- Safety
- Taking care of the system
- Regional and emerging needs
- Major projects
- Interstates and Major Bridges

Projects are divided into three categories - high, medium and low, within each funding category. The high-priority project list is fiscally constrained to five years of funding and is not a commitment for construction. Each time projects are prioritized, existing projects not yet programmed for construction will be reevaluated.

Projects are prioritized against other projects in the same group. Larger projects of statewide significance are compared with one another. Smaller projects and those intended to take care of the existing system are compared with one another. MoDOT works with local and regional officials to determine the priority of the projects in each group.

However, each of Missouri's seven metropolitan planning organizations located in Columbia, Joplin, Kansas City, St. Joseph, St. Louis, Jefferson City and Springfield, prepare a transportation improvement program within its respective metropolitan planning areas. These transportation improvement plans are the accumulation of federally funded projects proposed by their local governments and MoDOT. MoDOT utilizes public input received throughout the year to develop its submittal for the metropolitan planning organizations transportation improvement plan.

Each metropolitan planning organization has approved public involvement plans for its respective areas that allow for review and feedback from individual citizens, organizations, agencies and local area governments. Using public input as one of its decision factors, the metropolitan planning organizations determines the projects in its area that will be programmed for construction. These transportation improvement plans are integrated into the five-year Statewide Transportation Improvement Program without modification.

Public Review Period

After a preliminary draft of the Statewide Transportation Improvement Program, based on public and engineering input is developed, a 30-day public review period begins. During this public review period, the program is distributed to MoDOT districts for public access. Citizens have the opportunity to provide written comments, verbal comments or telephone comments (by calling 1-888-ASK MODOT) or email comments to district representatives

during this period. The Statewide Transportation Improvement Program is also available on MoDOT's website at http://www.modot.org.

Changes are made in response to comments before a final draft is developed and presented to the Missouri Highways and Transportation Commission for approval. Input from this part of the process will be used to measure the effectiveness of the program to evaluate its production process and to begin making improvements on next year's program. The Statewide Transportation Improvement Program becomes effective when approved by the commission, the Federal Highway Administration and the Federal Transit Administration.

Program Amendments

Projects can be amended to the Statewide Transportation Improvement Program and to a metropolitan area transportation improvement program. The public involvement process for Statewide Transportation Improvement Program amendments will occur prior to incorporating the project in the program. Public involvement on projects inside a metropolitan planning organization area will be done by the metropolitan planning organization according to its approved transportation improvement program amendment process.

A seven-day public comment period will be provided for amended projects. Citizens will have the opportunity to telephone, email, or write comments during this period.

Introduction

The information in this section is in accordance with the highlighted portion in the following section of the reporting statute. "(2) A detailed explanation of the methods or criteria employed to select construction projects, including a listing of any new or reprioritized projects not mentioned in a previous report, and an explanation as to how the new or reprioritized projects meet the selection methods or criteria; ..." Section 21.795.3(2), RSMo Supp. 2002 (L. 2003 TAFP HB 668) (emphasis added).

This section identifies projects in the 2009-2013 Highway and Bridge Construction Schedule reprioritized in the 2010-2014 schedule and in state fiscal year 2009.

Projects delayed, accelerated or removed are considered reprioritized. Reprioritization occurs when working with planning organizations, adjusting to unforeseen circumstances or amending schedules to accommodate changes in environmental review or right of way acquisition. With multi-year projects, reprioritization is a normal aspect of the construction process and reflects an effort to efficiently manage the schedule.

An explanation for the date change is included with each project.

The total number of projects reprioritized (delayed, accelerated and/or removed) is 121, which represents 17 percent of the projects in the 2009-2013 Highway and Bridge Schedule. This amount is lower than last year's amount of 122.

KEY

County location of project		Job number used to track project costs		State fiscal year in which project is now to be awarded		
County	Route	Job No.	2009-2013 STIP SFY	Current SFY or Award Date		Description of Location/Improvement
					Reason(s):
	Route location of project		State fiscal year in which project was to be awarded in the previous STIP			Details of project description, improvement and location of project
	location of		project was to be awarded		Reason proj	

Reason projects were reprioritized from the 2009-2013 Highway and Construction Program

County	Route	Job No.	2009-2013 STIP SFY	Current SFY or Award Date	Description of Improvement / Location
Atchison	136	1P1057	2011	Removed	Widen lanes and improve shoulders from Rte. M to Rte. 71 near Burlington Junction.
					Reason(s): The project was removed due to the work being incorporated into another project. (1P0980)
Buchanan	169	1P1021	2011	2010	Resurface pavement and improve shoulders from I-29 north exit to Loop 29 (Belt Hwy.) in St. Joseph.
					Reason(s): The project was accelerated to provide smoother pavement as part of the Better Roads Brighter Future program.
Buchanan	169	1S0977	2011	2010	Resurface driving lanes and shoulders from Loop 29 (Pear St.) to Rte. FF in St. Joseph.
					Reason(s): The project was accelerated to provide smoother pavement as part of the Better Roads Brighter Future program.
Buchanan	29	110792	2010	2009	Replace bridge deck and add sidewalks on the Pickett Road overpass 0.5 mile south of Rte. 36 in St. Joseph.
				Was Awarded: 2009	Reason(s): The project was accelerated due to coordination with outside agencies.
Harrison	69	1P1011	2009	Removed	Intersection improvements at Rte. 13 in Bethany.
					Reason(s): The project was removed due to the work being incorporated into another project. (1P1017)

County	Route	Job No.	2009-2013 STIP SFY	Current SFY or Award Date	Description of Improvement / Location
Harrison	69	1P1012	2009	Removed	Intersection improvements at Rte. 136 near Bethany. Reason(s): The project was removed due to the work being incorporated into another project. (1P1017)
					Neason(s). The project was removed due to the work being incorporated into another project. (TP 1017)
Holt	159	1P2175	2012	2010	Reimbursement to the Nebraska Dept of Roads (NDOR) for bridge repairs on the bridge over the Missouri River at Rulo, Nebraska.
					Reason(s): The project was accelerated due to coordination with outside agencies.
Nodaway	136	1P0978	2009	Removed	Resurface pavement and improve shoulders from One Hundred and Two River to south of Rte. 46 near Ravenwood.
					Reason(s): The project was removed due to the work being incorporated into another project. (1P1060)
Nodaway	136	1P1058	2010	Removed	Widen lanes and improve shoulders from Rte. J in Nodaway County to Rte. 169 in Stanberry.
					Reason(s): The project was removed due to the work being incorporated into another project. (1P0979)
Nodaway	136	1P1059	2009	Removed	Widen lanes and improve shoulders from 1 mile south of Rte. 46 to Rte. J near Conception Junction.
					Reason(s): The project was removed due to the work being incorporated into another project. (1P0976)

County	Route	Job No.	2009-2013 STIP SFY	Current SFY or Award Date	Description of Improvement / Location
Various	Various	1L1000	2010	Removed	Resurface pavement to provide smoother pavement in the northwest Missouri area.
					Reason(s): The project was removed due to being a root project, from which other projects were split. (1L1000/D/E)
Various	Various	1P1053	2009	2010	On-call workzone enforcement on various routes in northwest Missouri.
					Reason(s): The project is being rolled over to FY 2010 for on-call work zone enforcement.
Adair	63	2P0483	2011	Removed	Relieve congestion and improve safety east of Kirksville from 2 miles north of Rte. P to 3 miles south of Rte. 6.
					Reason(s): The project was removed and replaced by job number 2P0483H.
Various	Various	212162	2010	Removed	On-call preventive maintenance and pavement repair on various statewide interstate routes for SFY 2010.
					Reason(s): The project was removed due to being a root project, from which other projects were split. (2l2162B - 2l2162V)
Various	Various	2L1000	2010	Removed	Resurface pavement to provide smoother pavement in the north central Missouri area.
					Reason(s): The project was removed due to being a root project, from which other projects were split. (2L1000B, 2L1000C)

County	Route	Job No.	2009-2013 STIP SFY	Current SFY or Award Date	Description of Improvement / Location
Various	Various	2P0789	2009	2010	On-call workzone enforcement at various locations in District 2.
					Reason(s): The project is being rolled over to FY 2010 for on-call work zone enforcement.
Various	Various	2P2166	2011	Removed	Improve bridge decks in the north central Missouri area.
					Reason(s): The project was removed due to the work being incorporated into another project. (2P2165)
Lincoln	61	3P2147	2011	2013	Pavement treatment on northbound lanes from 1.5 miles north of Rte. Z south to 0.2 mile south of Rte. K and Rte. V.
					Reason(s): The project was delayed to accelerate a higher regional priority.
Pike	61	3P0772	2010	Removed	Pavement treatments on southbound lanes from 0.8 mile south of Rte. HH south to 0.2 mile north of Rte. OO (2 disconnected sections).
					Reason(s): The project was removed due to the work being incorporated into another project. (3P0771).
Pike	61	3P0777	2011	2013	Pavement treatments on NB and SB lanes from 0.5 mile south of Rte. 19 in Ralls County south to 0.7 mile south of Rte. UU in Pike County (3 disconnected sections).
					Reason(s): The project was delayed to accelerate a higher regional priority.

County	Route	Job No.	2009-2013 STIP SFY	Current SFY or Award Date	Description of Improvement / Location
Ralls	61	3P0778B	2011	2014	Pavement treatment on various sections of Rte. 61 in Ralls and Pike counties and Rte. 54 in Audrain County (6 disconnected sections). Reason(s): The project was delayed to accelerate a higher regional priority.
Ralls	J	3L1000B	2010	2009	Thin lift overlay from Rte. 36 to Rte. EE.
				Was Awarded: 2009	Reason(s): The project was accelerated to be let in combination with 1S2009V, 1S2009W, 1S2009T and 1S2009U for cost savings.
Warren	В	3S2172	2011	2010	Intersection and outer road improvements 0.2 mile south of I-70. *Economic Recovery Project* Reason(s): The project was accelerated due to federal economic recovery bill.
Clay	169	4U1314B	2011	2012	Paving, median drainage, and metal wall rehabilitation along northbound lanes from north of Downtown Airport to south of Rte. 9 interchange in the City of North Kansas City. Reason(s): The project was delayed due to coordination with outside agencies.
Clay	283	4S1928	2010	2013	Pavement treatments from Rte. 69 to Rte. 9 in the City of Kansas City. Reason(s): The project was delayed due to better than expected pavement condition.

County	Route	Job No.	2009-2013 STIP SFY	Current SFY or Award Date	Description of Improvement / Location
Clay	291	4P1953	2009	2010	Pavement treatments from Rte. 33 to Rte. 210 in the City of Liberty.
					Reason(s): The project was delayed due to better than expected pavement condition.
Jackson	150	4U1130	2010	Removed	Capacity improvements from Rte. 71 to Rte. 291.
					Reason(s): The project was removed and will completed by Economic Recovery Project 4U1130D.
Jackson	291	4P1956	2009	2010	Pavement improvements from Rte. 210 to south of Rte. 78 in the cities of Sugar Creek and Independence.
					Reason(s): The project was delayed due to better than expected pavement condition.
Jackson	35	412012	2010	2011	Bridge maintenance and rehabilitation over 23rd Street Trafficway.
					Reason(s): The project was delayed in order to let in combination with 4l2277 and 4l2278.
Jackson	350	4P2250	2009	2010	Payment to City of Raytown for access management study from I-435 to I-470.
					Reason(s): The project was delayed due to the design of plans being behind schedule.

County	Route	Job No.	2009-2013 STIP SFY	Current SFY or Award Date	Description of Improvement / Location
Jackson	435	4l1121B	2012	2011	Interchange revisions at Front Street in the City of Kansas City. Reason(s): The project was accelerated due to coordination with outside agencies.
Jackson	435	411597	2012	2010	Construct new half diamond interchange at Route 40/I-435, replace Blue Ridge Cut-off bridge over I-70, add lanes to I-70 and modify some ramps. *Economic Recovery Project* Reason(s): The project was accelerated due to federal economic recovery bill.
Jackson	435	411930	2010	2009 Was Awarded: 2009	Pavement and shoulder treatments from the Missouri River to Rte. 24 in the City of Kansas City. Reason(s): The project was accelerated due to conditions deteriorating faster than expected.
Jackson	435	411964	2009	2010	Resurfacing from Rte. 78 to Rte. 24 in the City of Kansas City. Reason(s): The project was delayed due to better than expected pavement condition.
Jackson	435	4Q1768B	2009	2010	Intelligent Transportation System (ITS) expansion on I-435 in Jackson and Clay counties. Reason(s): The project was delayed due to required Coordination with kclCON design/build project.

County	Route	Job No.	2009-2013 STIP SFY	Current SFY or Award Date	Description of Improvement / Location
Jackson	7	4S1752	2009	2010	Improve intersection at Colbern Road.
					Reason(s): The project was delayed to accelerate a higher regional priority.
Jackson	70	411790	2011	2010	Rehabilitate eastbound bridges from Troost to Rte. 40. *Economic Recovery Project*
					Reason(s): The project was accelerated due to federal economic recovery bill.
Johnson	50	4P1973	2009	2010	Resurfacing and shoulder treatments on the westbound lanes from Jackson County line to Rte. HH.
					Reason(s): The project was delayed due to better than expected pavement condition.
Platte	29	411819	2010	Removed	Pavement repair at various locations from Rte. 273 to Vivion Road.
					Reason(s): The project was removed due to the work being incorporated into another project. (4I1979)
Platte	29	411979	2011	2009	Resurface pavement and shoulders on northbound and southbound lanes at various locations from Rte. 273 to Vivion Road. *Economic Recovery Project*
				Was Awarded: 2009	Reason(s): The project was accelerated due to federal economic recovery bill.

County	Route	Job No.	2009-2013 STIP SFY	Current SFY or Award Date	Description of Improvement / Location
Platte	29	4Q1767B	2009	2010	ITS expansion at various locations on I-29 and I-35 and I-435 in Kansas City.
					Reason(s): The project was delayed due to redesigns.
Various	Various	2l2161F	2009	2010	On-call interstate asphalt repair at various locations in District 4.
					Reason(s): The project was delayed due to bids being rejected by the MHTC.
Various	Various	2l2161G	2009	Removed	On-call interstate concrete pavement repair at various locations in District 4.
					Reason(s): The project was removed due to work being completed by MoDOT forces.
Various	Various	411854	2009	2010	Pavement repair on major routes at various locations in the urban area.
					Reason(s): The project was delayed due to bids being rejected by the MHTC.
Camden	5	5P0592F	2009	2010	Paving for shared-four lane pavement on relocation from 1.1 miles south of new Rte. 54 / Rte. 5 interchange to 0.8 mile south of Laclede County line.
					Reason(s): The project was delayed to achieve a more advantageous bidding situation. Construction on the grading project (5P0592A) that preceded this contract was behind schedule, thus letting this contract (5P0592F) on the original schedule would have resulted in high bids.

County	Route	Job No.	2009-2013 STIP SFY	Current SFY or Award Date	Description of Improvement / Location
Camden	5	5P0914	2010	2011	Pavement treatment from Rte.7, just south of Camdenton, to 0.7 mile south of Laclede Co. including Rte. P. Reason(s): The project was delayed due to conflict with another project on the same route being behind schedule.
Cooper	70	512154	2011	2009 Was Awarded: 2009	Pavement improvements on the westbound lanes from 0.3 mile east of Rte. B to the Saline County line. *Economic Recovery Project* Reason(s): The project was accelerated due to federal economic recovery bill.
Miller	17	5P0887	2010	2009 Was Awarded: 2009	Replace bridge over the Osage River 1 mile east of Tuscumbia. Project involves bridge J0719. *Economic Recovery Project* Reason(s): The project was accelerated due to federal economic recovery bill.
Various	Various	500010	2009	2010	On-call work zone enforcement at various locations in District 5. Reason(s): The project is being rolled over to FY 2010 for on-call work zone enforcement.
Various	Various	5Q0974	2009	2010	Installation of Closed Circuit TV along I-70, I-29 and I-35. Reason(s): The project was delayed due to redesigns.

County	Route	Job No.	2009-2013 STIP SFY	Current SFY or Award Date	Description of Improvement / Location
Franklin	44	612017	2010	2009	Improve roadway surface from west of Rte. 30 to Rte. 50 and Rte. O/Pin Oak Creek to east of Rte. 100.
				Was Awarded: 2009	Reason(s): The project was accelerated due to conditions deteriorating faster than expected.
Franklin	47	6P2091	2010	2009	Safety and capacity improvements at Country Club Lane.
					Reason(s): The project was accelerated due to conditions deteriorating faster than expected.
Franklin	AP	6L0900F	2010	2009	Thin lift pavement treatment from the beginning of state maintenance to Rte. NN.
				Was Awarded: 2009	Reason(s): The project was accelerated due to conditions deteriorating faster than expected.
Franklin	OR 44	612066	2009	2010	Add restrooms to the Shaw Nature Reserve in Gray Summit.
					Reason(s): The project was delayed due to coordination with outside agencies.
Jefferson	30	6S1908	2009	2013	Replace bridge deck and resurface on eastbound and westbound lanes over Saline Creek.
					Reason(s): The project was delayed due to better than expected pavement conditions.

County	Route	Job No.	2009-2013 STIP SFY	Current SFY or Award Date	Description of Improvement / Location
Jefferson	30	6S2184	2010	2009	Signal and lighting improvements at Delores Road.
				Was Awarded: 2009	Reason(s): The project was accelerated to address safety concerns.
Jefferson	ММ	6S2167	2010	2011	Pavement treatment on Rte. MM from Geerdes Road to Rte. 30 and Rte. W from Rte. 30 to 0.4 mile north of Rte. 30.
					Reason(s): The project was delayed due to conflict with 6S2027B. Additional work is required on 6S2027B before preventative maintenance can be completed for 6S2167.
Jefferson	NN	6L0900B	2010	2009	Thin asphalt overlay from Rte. 30 to Rte. O.
				Was Awarded: 2009	Reason(s): The project was accelerated due to conditions deteriorating faster than expected.
Jefferson	Р	6S1904	2009	2010	Replace box culverts and pipes at various locations from north of Rte. 110 to south of Rte. A.
					Reason(s): The project was delayed due to a right of way condemnation process.
St. Charles	364	6U1028P	2011	2010	Extend Page Ave. from Rte. 94 (0.3 mile west of Harvester) to 0.6 mile east of Central School Rd. at Woodstream. \$245,000 '08 Appropriation. *Economic Recovery Project*
					Reason(s): The project was accelerated due to federal economic recovery bill.

County	Route	Job No.	2009-2013 STIP SFY	Current SFY or Award Date	Description of Improvement / Location
St. Charles	370	6P1943	2010	2011	Rehabilitate bridges 0.3 mile east of I-70 over the Norfolk and Western Railroad.
					Reason(s): The project was delayed due to traffic control problems associated with I-70 (6P1943) and Rte. 370 (6P1944) being scheduled for closure at the same time.
St. Charles	370	6P1944	2010	2011	Rehabilitate eastbound and westbound bridges over the Missouri River.
					Reason(s): The project was delayed due to traffic control problems associated with I-70 (6P1944) and Rte. 370 (6P1943) being scheduled for closure at the same time.
St. Charles	67	6P2126	2010	2011	Pavement treatment from Cinder Road to south of the Missouri River Bridge and Rte. 370 from I-70 to Elm Point Industrial Drive.
					Reason(s): The project was delayed due to better than expected pavement condition.
St. Charles	70	611734	2009	2010	Capacity improvements at Fifth Street.
					Reason(s): The project was delayed due to coordination with outside agencies.
St. Charles	94	6S1955	2010	2009	Pavement overlay and add shoulders from Rte. H/J intersection to Rte. 67.
				Was Awarded: 2009	Reason(s): The project was accelerated due to conditions deteriorating faster than expected.

County	Route	Job No.	2009-2013 STIP SFY	Current SFY or Award Date	Description of Improvement / Location
St. Charles	N	6S1952	2009	2011	Widen and realign Rte. N to raise out of the flood plain from 0.15 mile west of Eagle Hill Lane to 0.15 mile east of Eagle Hill Lane.
					Reason(s): The project was delayed due to coordination with outside agencies.
St. Charles	N	6S1988	2009	2011	Widen and realign Rte. N from Meadowlake Drive to Dardenne Farms Drive.
					Reason(s): The project was delayed due to coordination with outside agencies.
St. Louis	100	6S2085	2010	2012	Resurfacing and pavement improvements from Rte. 141 to Westglen Farms Drive.
					Reason(s): The project was delayed due to additional requirements after establishment of the award date.
St. Louis	170	612068	2009	2010	Interchange improvements and sidewalks at Scudder Road.
					Reason(s): The project was delayed due to coordination with outside agencies.
St. Louis	270	612082	2010	2011	Pavement treatment at I-270 and I-70 ramps.
					Reason(s): The project was delayed due to coordination of adjacent projects.

County	Route	Job No.	2009-2013 STIP SFY	Current SFY or Award Date	Description of Improvement / Location
St. Louis	270	612130	2010	2011	Pavement treatment on I-270 from east of I-170 to west of I-170 and west of Lilac to east of Bellefontaine Road and I-70 from west of Union to east of Kingshighway. Reason(s): The project was delayed due to better than expected pavement condition.
St. Louis	44	6l2107B	2010	Removed	Restripe existing roadway back to 4 lanes in each direction and resurface pavement from Murdoch Avenue to I-55. Reason(s): The project was removed due to the work being incorporated into another project. (6I2009)
St. Louis	44	612123	2010	2009 Was Awarded: 2009	Asphalt shoulder repair from I-270 to Rte. 109. Reason(s): The project was accelerated due to conditions deteriorating faster than expected.
St. Louis	44 OR	612078	2010	2009 Was Awarded: 2009	Pavement treatment on north outer road from Rte. 141 to end of state maintenance and south outer road from Rte. 141 to Rudder Road. Reason(s): The project was accelerated due to conditions deteriorating faster than expected.
St. Louis	70	611956	2010	2009 Was Awarded: 2009	Pavement repair and resurface shoulders at Earth City Expressway ramps and mainline. Reason(s): The project was accelerated due to conditions deteriorating faster than expected.

County	Route	Job No.	2009-2013 STIP SFY	Current SFY or Award Date	Description of Improvement / Location
St. Louis	СС	6S1806	2009	2010	Replace bridge over Bonhomme Creek at Long Road. Reason(s): The project was delayed due to coordination with outside agencies.
St. Louis	СС	6S1980	2010	2011	Bridge improvements over Caulks Creek. Reason(s): The project was delayed due to coordination with outside agencies.
St. Louis	Hanley Rd.	600009	2009	2010	Widen and replace ramp and sidewalks from I-64 to Laclede Station Road. Reason(s): The project was delayed due to coordination with outside agencies.
St. Louis	Rudder Rd.	611959	2010	2009 Was Awarded: 2009	Pavement treatment and shoulders from the Rudder Rd. and I-44 exit ramp to the Meramec River in Fenton and Yarnell Road under I-44. Reason(s): The project was accelerated due to conditions deteriorating faster than expected.
St. Louis City	64	6l0985J	2009	2010	Seismic retrofit and replace drainage system from west of 11th Street to west of 7th Street. Reason(s): The project was delayed due to a right of way condemnation process.

County	Route	Job No.	2009-2013 STIP SFY	Current SFY or Award Date	Description of Improvement / Location
St. Louis City	64	610985M	2009	2010	Seismic retrofit work next to General Services Administration federal building between 11th Street and 14th Street.
					Reason(s): The project was delayed due to a right of way condemnation process.
St. Louis City	64	612022	2009	2010	Bridge deck repair and resurface the westbound I-64 off-ramp at 9th Street.
					Reason(s): The project was delayed due to a right of way condemnation process.
St. Louis City	70	612019	2010	2012	Payment to IDOT for deck seal on the Martin Luther King Bridge.
					Reason(s): The project was delayed due to coordination with outside agencies.
St. Louis City	70	612189	2011	2009	Replace bridges over I-70 at Madison and St. Louis Avenue.
				Was Awarded: 2009	Reason(s): The project was accelerated due to conditions deteriorating faster than expected.
St. Louis City	Loughbor ough Ave.	600014	2009	2010	Widen bridge from Loughborough Drive to I-55 interchange.
					Reason(s): The project was delayed due to coordination with outside agencies.

County	Route	Job No.	2009-2013 STIP SFY	Current SFY or Award Date	Description of Improvement / Location
St. Louis City	Shaw Blvd.	612069	2009	2010	Sidewalks, streetscape improvements, and lighting on Shaw Boulevard from Kingshighway to Tower Grove and south to Magnolia.
					Reason(s): The project was delayed due to coordination with outside agencies.
St. Louis City	Tucker Street	600013	2009	2010	New structures, pavement and roadway improvements between O'Fallon St. and Washington Ave. (In cooperation with St. Louis City and the Mississippi River Bridge Team). To be awarded by St. Louis City. *Economic Recovery Project* Reason(s): The project was delayed due to coordination with outside agencies.
Various	Various	6P2044	2010	2011	Bridge, pavement and traffic systems preservation and operational improvements on various routes in the St. Louis area. Reason(s): The project was delayed to accelerate a higher regional priority.
Various	Various	6Q2036	2009	2010	Provide ITS devices from I-64 to north of I-70. Reason(s): The project was delayed to be let in combination with 6P2260 for cost savings.
Various	Various	6Q2037	2009	2010	Provide ITS devices from north of I-64 to Rte. 61/67. Reason(s): The project was delayed to be let in combination with 6P2259 for cost savings.

County	Route	Job No.	2009-2013 STIP SFY	Current SFY or Award Date	Description of Improvement / Location
Various	Various	6Q2037E	2009	2013	ITS maintenance and operations at various locations. Reason(s): The project was delayed due to work being performed by another project (6l1756).
Various	Various	6Q2039	2012	2013	ITS operation and expansion from Allenton Road/Six Flags exit to Rte. 50. Reason(s): The project was delayed to accelerate a higher regional priority.
Various	Various	6Q2246	2012	2014	ITS operation and expansion on Rte. 100 from Rte. 109 to McKnight Road and Rte. M to South Point Road and Rte. 50 from Rte. 44 to Rte. 47 East. Reason(s): The project was delayed to accelerate a higher regional priority.
Barry	60	7P0824B	2011	2009 Was Awarded: 2009	Construct alternating/intermittent passing lanes from 0.6 mile east of Bus. 60 West in Monett to 0.3 mile east of Rte. 14. *Economic Recovery Project* Reason(s): The project was accelerated due to federal economic recovery bill.
Barry	60	7P0869	2011	2009 Was Awarded: 2009	Construct alternating/intermittent passing lanes from east of Chapell Drive in Monett to Kansas Avenue in Republic. *Economic Recovery Project* Reason(s): The project was accelerated due to federal economic recovery bill.

County	Route	Job No.	2009-2013 STIP SFY	Current SFY or Award Date	Description of Improvement / Location
Newton	166	7P0834	2010	Removed	Resurface from the Kansas state line to I-44. Reason(s): Project was removed due to the scope of work being accomplished by a permit project in 2008.
Newton	60	7P0866	2009	2010	Resurface disconnected sections from east of Rte. E to 0.7 mile west of Rtes. M and W. Reason(s): The project was delayed to achieve a more advantageous bidding situation.
Greene	160	8S0758	2009	2010	Relocate west outer road and Weaver Rd. intersection 1.0 mile south of Rte. 60 (James River Freeway) at Weaver Road. Reason(s): The project was delayed due to coordination with outside agencies.
Greene	65	8P0605B	2011	2010 Was Awarded: 2010	Grading, paving to add lanes for divided six-lanes from Rte. D (Sunshine Street) to Rte. 60 (James River Freeway). *Economic Recovery Project* Reason(s): The project was accelerated due to federal economic recovery bill.
Greene	65	8P0605C	2011	Removed	Capacity improvements from Rte. D (Sunshine Street) to Battlefield Rd. in Springfield. Reason(s): The project was removed due to the work being incorporated into another project. (8P0605B)

County	Route	Job No.	2009-2013 STIP SFY	Current SFY or Award Date	Description of Improvement / Location
Greene	65	8P0605D	2011	2010 Was Awarded: 2010	Grading and paving to add lanes for divided six-lanes from Bus. 65 (Chestnut Expressway) to Rte. D (Sunshine Street) in Springfield. Amendment 3 will fund 4.6 million and ARRA will fund 6.2 million. *Economic Recovery Project* Reason(s): The project was accelerated due to federal economic recovery bill.
Greene	Various	8P0761	2009	2010	Design and construct a traffic management center for Springfield area. To be let by the City of Springfield. Fed. No. ITS-0329(801) 100% fed. Fed. No. ITS-0429(801) 50% Fed. 10% Springfield, 10% MoDOT Operations, 30% soft match from previous work. Reason(s): The project was delayed due to coordination with outside agencies preparing plans.
Greene	Various	8Q0830B	2009	2011	Phase II of field device deployment of the Intelligent Transportation System on various routes in the Springfield Area. Reason(s): The project was delayed due to coordination with outside agencies preparing plans.
Laclede	5	8P0854C	2011	2010	Construct five lanes in Lebanon. *Economic Recovery Project* Reason(s): The project was accelerated due to federal economic recovery bill.
Laclede	5	8P0902	2009	2010	Grading and paving for shared four-lane roadway, turn lanes between Camden County line and Lebanon. Reason(s): The project was delayed to be let in combination with 5P0592F for cost savings.

County	Route	Job No.	2009-2013 STIP SFY	Current SFY or Award Date	Description of Improvement / Location
Laclede	IS44E TO RTJ	8P0894D	2011	2010	Thin pavement treatment on the ramps at the interchanges with Rtes. Y/J, A/C and Dove Road. Reason(s): The project was accelerated to be let in combination with 810905 for cost savings.
Taney	160	8P0813B	2010	2009	Improve intersection capacity and safety at Coy Boulevard in Forsyth.
				Was Awarded: 2009	Reason(s): The project was accelerated due to coordination with outside agencies.
Taney	65	8P0798	2009	2011	Replace interchange ramps at Rte. 248 (Shepherd of the Hills Expressway/Branson Landing Boulevard).
					Reason(s): The project was delayed due to coordination with outside agencies.
Various	Various	8L1000	2010	Removed	SFY 2010 pavement treatment on minor routes throughout non-metropolitan District 8.
					Reason(s): The project was removed due to being a root project, from which other projects were split. (8L1000B, 8L1000C, 8L1000D)
Webster	IS44E TO RTB	8P0894F	2010	2009	Thin pavement treatment on the I-44 ramps at Rte. B and Rte. 38 interchange.
				Was Awarded: 2009	Reason(s): The project was accelerated to be let in combination with 8l0903 and 8l0904 for cost savings.

County	Route	Job No.	2009-2013 STIP SFY	Current SFY or Award Date	Description of Improvement / Location
Various	Various	9P2158	2011	Removed	Resurface and shoulder repair on various routes across the South Central district.
					Reason(s): The project was removed due to being a root project, from which other projects were split. (9P2158B, 9P2158C, 9P2158D, 9P2158E)
Various	Various	9P2159	2010	Removed	On call guard cable and guard rail repair on various routes and counties in the South Central District.
					Reason(s): This project was removed because work will be accomplished by job number 9P2154.
Cape Girardeau	55	010767A	2009	2010	Construction of outer road system from East Main Street Interchange to Co. Rd. 618, 2.4 miles north of the Rtes. 61&34 interchange.
					Reason(s): The project was delayed due to the design of plans being behind schedule.
Cape Girardeau	55	010767B	2009	2010	Construction of outer road along SB lane from East Main Street Interchange to Bainbridge Road.
					Reason(s): The project was delayed due to the design of plans being behind schedule.
Madison	72	0P0884C	2010	Removed	Paving for relocation of Rte. 72 north of its current location with Rte. OO. Cost share project with Madison County.
					Reason(s): The project was removed due to the work being incorporated into another project. (0P0884B)

County	Route	Job No.	2009-2013 STIP SFY	Current SFY or Award Date	Description of Improvement / Location
Mississippi	57	010983	2010	2009 Was Awarded:	Pavement treatment (alternate pavement treatment project) of Northbound lanes from west of Rte. 105 to the Mississippi River bridge.
				2009	Reason(s): The project was accelerated due to conditions deteriorating faster than expected.
New Madrid	55	012147	2011	2010	Construction of new Welcome Center on I-55 at Marston. *Economic Recovery Project*
					Reason(s): The project was accelerated due to federal economic recovery bill.
Pemiscot	55	010972	2009	2010	Grading, drainage, paving and structures for rest area/welcome center adjacent to northbound lane, north of the Arkansas State line at Hayti.
					Reason(s): The project was delayed to be let in combination with (0l2147) for cost savings.
St. Francois	OR 67	0S0966	2009	2010	Construct east outer road for Rte. 67 from Parkway Drive to Rte. 8 in Desloge.
					Reason(s): The project was delayed due to the design of plans being behind schedule.
Various	Various	0P2149	2009	2010	SAFETEA-LU High Risk Rural Road Program for safety improvements at various locations throughout the state.
					Reason(s): The project was delayed due to additional requirements after establishment of the award date.

County	Route	Job No.	2009-2013 STIP SFY	Current SFY or Award Date	Description of Improvement / Location
Various	Various	0P2161	2009	Removed	On-call guardcable and guardrail repair in the Southeast Missouri area.
					Reason(s): The project was removed due to being a root project, from which other projects were split. (0P2161B, C, D and E)

Total Count of Projects Reprioritized: 121

Access: T:\planning\OTPM\reports\Accountability\Reprioritized 2009.mdb

Query: qry Reprioritized in 2009 - 2013 STIP; Report: rpt Reprioritized 2010-2014 SFY 2009

Tables: Final Reprioritized SFY 2009

Introduction

The information in this section is in accordance with the highlighted portion in the following section of the reporting statute. "(2) A detailed explanation of the methods or criteria employed to select construction projects, including a listing of any new or reprioritized projects not mentioned in a previous report, and an explanation as to how the new or reprioritized projects meet the selection methods or criteria; ..." Section 21.795.3(2), RSMo Supp. 2002 (L. 2003 TAFP HB 668) (emphasis added).

This section lists projects identified after the previous schedule was approved and have been added in state fiscal year 2009 or state fiscal years 2010-2014 of the Highway and Bridge Construction Schedule.

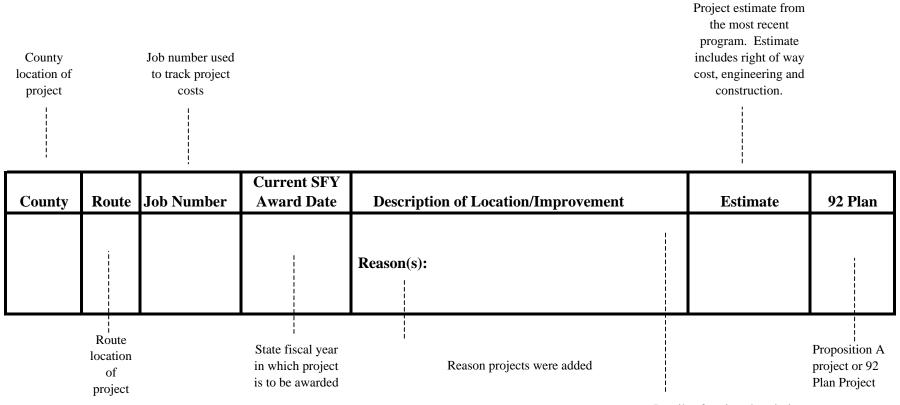
MoDOT does not fully program the five-year construction schedule, although funding is assigned to specific categories such as safety or major projects. This allows the department to effectively use its resources and react to evolving needs that cannot be predicted at the start of the five-year period.

The total number of projects added is 533, which represents 73 percent of the projects in the 2009-2013 Highway and Bridge Construction Schedule. This amount is lower than last year's amount of 356. An explanation for the project changes is included with each project.

About half of the projects were added due to implementation of the revised Safe and Sound Bridge Program and due to funding made available by the federal economic recovery bill.

RSMo 21.795.3(2)

Key



Details of project description, improvement and location of project

RSMo 21.795.3(2)

County	Route	Job Number	Current SFY Award Date	Description of Improvement / Location	Estimate	'92 Plan
Andrew	29	2l2162C	2010	On-call preventive maintenance and pavement repair from Rte. K to Rte. 92 in Platte County. Includes I-229 in Andrew and Buchanan counties. Reason(s): This project was added to provide timely repairs as needed for on-call projects and due to splitting projects.	\$423	No
Andrew	59	1B0801R	2010	Bridge rehabilitation on Rte. 59 over I-29 and Bus. Rte. 71 over I-29. Funded by GARVEE. Project involves twin bridges A0726. Part of the Safe and Sound Bridge Program. Reason(s): The project was added to implement the revised Safe and Sound Bridge Program.	\$2,715	No
Andrew	С	1S2009E	2009 Amendment	Thin lift overlay from Rte. 48 to Rte. E. *Economic Recovery Project* Reason(s): This project was made possible due to federal economic recovery bill.	\$394	No
Andrew	Н	1B0801B	2009 Amendment	Bridge rehabilitation on Rte H over Pedlar Creek. Project involves bridge L0633. Funded by GARVEE. Part of the Safe and Sound Bridge Program. Reason(s): The project was added to implement the revised Safe and Sound Bridge Program.	\$268	No
Atchison	111	1S2009G	2009 Amendment	Thin lift overlay from Rte. 136 to I-29. *Economic Recovery Project* Reason(s): This project was made possible due to federal economic recovery bill.	\$334	No

RSMo 21.795.3(2)

County	Route	Job Number	Current SFY Award Date	Description of Improvement / Location	Estimate	'92 Plan
Atchison	136	1P2161	2010 Amendment	Painting, redeck and bridge repairs of Missouri River bridge at Brownville, NE (ARRA Funds providing \$9 million, \$5,654 million funded by other sources). Cost share with Nebraska. *Economic Recovery Project* Reason(s): This project was made possible due to federal economic recovery bill.	\$15,710	No
Atchison	29	2I2162B	2010	On-call preventive maintenance and pavement repair from the Iowa state line to Rte. K in Andrew County. Reason(s): This project was added to provide timely repairs as needed for on-call projects and due to splitting projects.	\$423	No
Atchison	59	1S2009M	2009 Amendment	Thin lift overlay from the Iowa State line to Rte. 136. *Economic Recovery Project* Reason(s): This project was made possible due to federal economic recovery bill.	\$516	No
Atchison	0	1S2009F	2009 Amendment	Thin lift overlay from Rte. C to Rte. 136. *Economic Recovery Project* Reason(s): This project was made possible due to federal economic recovery bill.	\$476	No
Buchanan	29	1 2181	2012	Pavement treatment to extend pavement life 1.5 miles south of Rte. O, near Faucett, to Platte Co. Reason(s): This project was added to provide preventive maintenance and to extend life of the pavement.	\$2,503	No

RSMo 21.795.3(2)

County	Route	Job Number	Current SFY Award Date	Description of Improvement / Location	Estimate	'92 Plan
Buchanan	31	1S2009L	2009	Thin lift overlay from Rte. 36 to Rte. 169. *Economic Recovery Project*	\$315	No
			Amendment	Reason(s): This project was made possible due to federal economic recovery bill.		
Buchanan	36	1P2183	2010	Remove existing surface and place a new surface on bridge over 9th Street, 0.5 miles east of the Missouri River, in St. Joseph. Project involves bridge L0320. Reason(s): This project was added to provide preventative bridge maintenance and to extend the life of the bridge.	\$162	No
Buchanan	45	1P2171	2012	Resurface driving lanes and shoulders from Rte. 59, near Rushville, to Platte County. Reason(s): The project was added to improve the pavement condition.	\$576	No
Buchanan	59	1P2188	2010	Thin lift overlay on roadway and shoulders from Rte. K to Karnes Road, in St. Joseph. Reason(s): The project was added to improve the pavement condition.	\$595	No
Buchanan	759	1P2186	2010	Resurface roadway and shoulders w/ pavement repair. *Economic Recovery Project* Reason(s): This project was made possible due to federal economic recovery bill.	\$1,980	No

RSMo 21.795.3(2)

County	Route	Job Number	Current SFY Award Date	Description of Improvement / Location	Estimate	'92 Plan
Buchanan	AC	1S2154	2010 Amendment	Resurface roadway and shoulders (3 3/4"), Major Route. *Economic Recovery Project* Reason(s): This project was made possible due to federal economic recovery bill.	\$2,191	No
Buchanan	DD	1\$2009J	2009 Amendment	Thin lift overlay from Rte. 371 to Rte. MM. *Economic Recovery Project* Reason(s): This project was made possible due to federal economic recovery bill.	\$222	No
Buchanan	0	1B0801F	2009 Amendment	Bridge rehabilitation on Rte. O over I-29, Rte. 169 over I-29, and Rte. CC over South Fork of Bee Creek. Funded by GARVEE. Project involves bridges A0024, A0699 and A2565. Part of the Safe and Sound Bridge Program. Reason(s): The project was added to implement the revised Safe and Sound Bridge Program.	\$3,346	No
Buchanan	St. Joseph Regional Port	1W0001	2010 Let By Others	Truck staging area along stockyard expressway, intersection improvements. *Economic Recovery Project* Reason(s): This project was made possible due to federal economic recovery bill.	\$1,300	No
Caldwell	A	1B0801H	2010 Amendment	Bridge rehabilitation on Rte. A over Dead Oak Creek, Rte. 116 over North Mud Creek and Rte. N over Mud Creek. Funded by GARVEE. Project involves bridges A1785, A1468, N0536. Part of the Safe and Sound Bridge Program. Reason(s): The project was added to implement the revised Safe and Sound Bridge Program.	\$1,003	No

RSMo 21.795.3(2)

County	Route	Job Number	Current SFY Award Date	Description of Improvement / Location	Estimate	'92 Plan
Caldwell	U	1B0801Q	2011	Bridge rehab on Rte. U over Otter Creek, Rte. HH over Plum Creek in Caldwell County, on Rte. V over I-35 and Rte. K over Castile Creek in Clinton County. Funded by GARVEE. Project involves bridges N0735, R0526, R0226, and N0736. Part of SAS Bridge. Reason(s): The project was added to implement the revised Safe and Sound Bridge Program.	\$1,759	No
Clinton	A	1S2009H	2009 Amendment	Thin lift overlay from Rte. 69 to Rte. H. *Economic Recovery Project* Reason(s): This project was made possible due to federal economic recovery bill.	\$609	No
Daviess	35	2I2162E	2010	On-call preventive maintenance and pavement repair from Rte. 6 in Daviess County to Rte. 92 in Clay County. Reason(s): This project was added to provide timely repairs as needed for on-call projects and due to splitting projects.	\$423	No
Daviess	6	1S2164	2010	Install centerline rumble stripes from I-35 in Daviess County to Trenton in Grundy County. Reason(s): The project was added due to emerging safety needs.	\$164	No
Daviess	DD	1L1000E	2010	Thin lift overlay from Rte. 69 to Rte. 6, near Gallatin. Reason(s): The project was added due to splitting projects.	\$489	No

RSMo 21.795.3(2)

County	Route	Job Number	Current SFY Award Date	Description of Improvement / Location	Estimate	'92 Plan
Daviess	НН	1B0801N	2011	Bridge rehabilitation on Rte. HH over Marrowbone Creek, on Rte. V over Muddy Creek, on Rte. T over Sampson Creek, and on Rte. Z over drainage ditch. Funded by GARVEE. Project involves bridges R0378, P0830, N0262 and R0073. Part of SAS Bridge. Reason(s): The project was added to implement the revised Safe and Sound Bridge Program.	\$2,522	No
Dekalb	169	3S2009C	2009 Amendment	Pavement and shoulder improvements from Rte. 31 and Rte. to I-29. *Economic Recovery Project* Reason(s): This project was made possible due to federal economic recovery bill.	\$2,585	No
Dekalb	33	1B0801L	2010	Bridge rehabilitation on Rte. 33 over West Fork Lost Creek and Branch of Lost Creek. Funded by GARVEE. Project involves bridges A0286 and A0284. Part of the Safe and Sound Bridge Program. Reason(s): The project was added to implement the revised Safe and Sound Bridge Program.	\$3,980	No
Dekalb	36	1B0801S	2011	Bridge improvements on Rte. 36 over Castile Creek and Grindstone Creek. Funded by GARVEE. Project involves bridges A1591 and A1594. Part of the Safe and Sound Bridge Program. Reason(s): The project was added to implement the revised Safe and Sound Bridge Program.	\$1,558	No
Dekalb	С	1B0801E	2009 Amendment	Bridge rehabilitation on Rte. C over Grindstone Creek, on Rte. E over North Fork Lost Creek, Rte V over 3rd Fork latte River. Project involves bridges P0216, N0036, N0215. Funded by GARVEE. Part of the Safe and Sound Bridge Program. Reason(s): The project was added to implement the revised Safe and Sound Bridge Program.	\$880	No

RSMo 21.795.3(2)

County	Route	Job Number	Current SFY Award Date	Description of Improvement / Location	Estimate	'92 Plan
Dekalb	F	1B0801P	2011	Bridge rehabilitation on Rte. F over Crooked Creek in Dekalb County and Rte. 169 over Old Channel Island Creek in Gentry County. Funded by GARVEE. Project involves bridges N0870 and F0327. Part of the Safe and Sound Bridge Program. Reason(s): The project was added to implement the revised Safe and Sound Bridge Program.	\$1,189	No
Dekalb	J	1B0801M	2010	Bridge rehabilitation on Rte. J over abandoned railroad. Funded by GARVEE. Project involves bridge T0659. Part of the Safe and Sound Bridge Program. Reason(s): The project was added to implement the revised Safe and Sound Bridge Program.	\$470	No
Gentry	85	1B0801O	2011	Bridge rehabilitation on Rte. 85 at Thompson bridge. Funded by GARVEE. Project involves bridge H0223. Part of the Safe and Sound Bridge Program. Reason(s): The project was added to implement the revised Safe and Sound Bridge Program.	\$226	No
Gentry	BB	1B0801G	2009 Amendment	Bridge rehabilitation on Rte. BB over Island Creek and Rte. RA on East Brushy Creek. Funded by GARVEE. Project involves bridges N1000, and A3015. Part of the Safe and Sound Bridge Program. Reason(s): The project was added to implement the revised Safe and Sound Bridge Program.	\$719	No
Harrison	146	1L1000D	2010	Thin lift overlay from Rte. 136 to Grundy County. Reason(s): The project was added due to splitting projects.	\$914	No

RSMo 21.795.3(2)

County	Route	Job Number	Current SFY Award Date	Description of Improvement / Location	Estimate	'92 Plan
Harrison	35	2l2162D	2010	On-call preventive maintenance and pavement repair from the lowa state line to Rte. 6 in Daviess County. Reason(s): This project was added to provide timely repairs as needed for on-call projects and due to splitting projects.	\$423	No
Harrison	М	1B0801D	2009 Amendment	Bridge rehabilitation on Rte. M over Big Muddy Creek and Rte. HH over Lotts Creek, and Rte. NN over Honey Creek and Brushy Creek. Funded by GARVEE. Project involves bridges N0353, N0874, N0874, P0979, P0980. Part of the Safe and Sound Bridge Program. Reason(s): The project was added to implement the revised Safe and Sound Bridge Program.	\$1,090	No
Harrison	ММ	1B0801I	2010	Bridge rehabilitation on Rte. MM over Sugar Creek and Fox Creek and Rte. AA over Big Creek. Funded by GARVEE. Project involves bridges N0925, N0270 and R0009. Part of the Safe and Sound Bridge Program. Reason(s): The project was added to implement the revised Safe and Sound Bridge Program.	\$1,192	No
Holt	113	1\$2009	2009 Amendment	Thin lift overlay on Spur 113 in Holt County from Rte. 113 to Rte. A and on Rte. A in Nodaway County from Spur 113 to Rte. 71. *Economic Recovery Project* Reason(s): This project was made possible due to federal economic recovery bill.	\$715	No
Holt	159	1P0777	2011 Let By Others	Replace bridge over the Missouri River at Rulo, Nebraska. Nebraska is lead state, and will be awarded by the Nebraska Department of Roads. Cost reflects MoDOT share of the project. Project involves bridge L0097. Funded by FHWA Highway Bridge Program. Reason(s): The project was added due to additional funding made available from FHWA 2009 Highway Bridge Program and due to coordination from outside agencies.	\$16,888	No

RSMo 21.795.3(2)

County	Route	Job Number	Current SFY Award Date	Description of Improvement / Location	Estimate	'92 Plan
Nodaway	136	1P2187B	2010	Pavement treatment on driving lanes from the Rte. 46 intersection to the 102 River bridge in Maryville. Reason(s): This project was added to provide preventive maintenance and to extend life of the pavement.	\$158	No
Nodaway	246	1S2009K	2009 Amendment	Thin lift overlay from Rte. 148 to Rte. E. *Economic Recovery Project* Reason(s): This project was made possible due to federal economic recovery bill.	\$405	No
Nodaway	71	1P2187	2010	Pavement treatment on northbound driving lanes from Business Rte. 71 (south) to north of Rte. A, near Maryville. Reason(s): This project was added to provide preventive maintenance and to extend life of the pavement.	\$447	No
Nodaway	A	1B0801K	2011	Bridge rehabilitation on Rte. A over Elkhorn Creek and on Rte. VV over Long Branch. Funded by GARVEE. Project involves bridge L0196 and N0039. Part of the Safe and Sound Bridge Program. Reason(s): The project was added to implement the revised Safe and Sound Bridge Program.	\$1,170	No
Nodaway	IJ	1B0801C	2009 Amendment	Bridge rehabilitation on Rte. JJ over West Fork 102 River, on Rte. 275 on Kings River bridge, on Rte. M on Long Branch bridge. Funded by GARVEE. Project involves bridges L0736, H0973, and N0274. Part of the Safe and Sound Bridge Program. Reason(s): The project was added to implement the revised Safe and Sound Bridge Program.	\$1,275	No

RSMo 21.795.3(2)

County	Route	Job Number	Current SFY Award Date	Description of Improvement / Location	Estimate	'92 Plan
Nodaway	PP	1B0801J	2010	Bridge rehabilitation on the Maupin bridge and over Huff Creek on Rte. PP. Funded by GARVEE. Project involves bridges R0082 and R0081. Part of the Safe and Sound Bridge Program. Reason(s): The project was added to implement the revised Safe and Sound Bridge Program.	\$963	No
Various	Various	1L1100	2011	Thin lift overlay on rural roadways in Northwest Missouri. Reason(s): The project was added to improve pavement.	\$1,110	No
Various	Various	1L1200	2012	Thin lift overlay on various routes in Northwest Missouri. Reason(s): Project was added to improve minor route pavement.	\$1,110	No
Various	Various	1P1979	2010	Milling rumble strips in the edgelines on various major routes in District 1. Funded by MoDOT operations. Reason(s): The project was added due to emerging safety needs.	\$52	No
Various	Various	1P2184	2010	On-call guardcable and guardrail repair contract on various major routes in District 1. Reason(s): This project was added to provide timely repairs as needed for on-call projects.	\$323	No

RSMo 21.795.3(2)

County	Route	Job Number	Current SFY Award Date	Description of Improvement / Location	Estimate	'92 Plan
Various	Various	1P2189	2011	Pavement treatment to extend pavement life on various major routes in Northwest Missouri. Reason(s): This project was added to provide preventive maintenance and to extend life of the pavement.	\$515	No
Various	Various	1P2196	2012	Pavement treatment to extend pavement life on various major routes in Northwest Missouri. Reason(s): The project was added due to emerging maintenance needs.	\$516	No
Various	Various	2\$2009B	2009 Amendment	Cold in place recycling in Nodaway (Rtes. EE, H, W), Caldwell (Rte. F), Harrison (Rtes. MM, M, K), DeKalb (Rte. E), Daviess (Rtes. E, K), Worth (Rtes. W, YY), Andrew (Rte. H) and Gentry (Rte. H) Counties as funds are available. *Economic Recovery Project* Reason(s): This project was made possible due to federal economic recovery bill.	\$4,285	No
Worth	169	1P2170	2010	Resurface pavement and improve shoulders from Iowa state line to Rte. 46, at Grant City. Reason(s): The project was added to improve the pavement condition.	\$1,467	No
Adair	63	2P0483H	2009 Amendment	Relieve congestion and improve safety east of Kirksville from 2 miles north of Rte. P to 3 miles south of Rte. 6. (ARRA \$18m, \$2.3m in right of way amended, \$1.317m funded from other sources). *Economic Recovery Project* Reason(s): This project was made possible due to federal economic recovery bill.	\$20,702	No

RSMo 21.795.3(2)

County	Route	Job Number	Current SFY Award Date	Description of Improvement / Location	Estimate	'92 Plan
Adair	63	2P0483I	2011	Relieve congestion and improve safety east of Kirksville from .25 miles south of Rte. 6 to 2 miles south of Rte. 6. Major project made possible by Amendment 3 and City of Kirksville. Reason(s): The project was added due to splitting projects.	\$12,107	Yes
Carroll	24	2P2167	2010 Amendment	Intersection improvements at Show Me Ethanol 1.0 mile east of Carrollton. Cost share project. Initial funding by Show Me Ethanol. Payback with 2P2167B. Reason(s): The project was added to implement a cost share/cost participation project.	\$411	No
Carroll	24	2P2167B	2012 Amendment	Payback to Show Me Ethanol for the acceleration of cost share project 2P2167. Add turn lanes at ethanol plant entrance. Cost Share program to payback in SFY12. Reason(s): This project was added to allow payback for an accelerated cost share/cost participation project.	\$178	No
Carroll	41	2P0755	2009 Amendment	Right of way to replace existing superstructure of bridge K0999 over Missouri River at Miami. Reason(s): The project was added due to timely acquisition of right of way for a previously programmed construction project.	\$5	No
Carroll	41	3S2009B	2009 Amendment	Pavement and shoulder improvements from Rte. 24 to Rte. 240 in Saline and Carroll counties. *Economic Recovery Project* Reason(s): This project was made possible due to federal economic recovery bill.	\$1,701	No

RSMo 21.795.3(2)

County	Route	Job Number	Current SFY Award Date	Description of Improvement / Location	Estimate	'92 Plan
Carroll	М	2B0801D	2009 Amendment	Bridge rehabilitation on Rte. M over Bridge Creek, on Rte. W over Moniteau Creek, on Rte F over Edmondson Creek and Rte. TT over Slough Creek. Funded by GARVEE. Project involves bridges N0631, N0919, R0474 and N0595. Part of SAS Bridge. Reason(s): The project was added to implement the revised Safe and Sound Bridge Program.	\$1,394	No
Grundy	146	2L1000B	2010	Resurface pavement to provide smoother pavement from the Harrison county line to Rte. 6. Reason(s): The project was added to improve the pavement and due to splitting projects.	\$657	No
Howard	240	3S2009D	2009 Amendment	Pavement and shoulder improvements from Rte. 5 to Rte. 40. *Economic Recovery Project* Reason(s): This project was made possible due to federal economic recovery bill.	\$1,474	No
Howard	5	2P0428	2010	Remove bridge K0744 over Katy Trail 0.6 mile north of Rte. 40 in New Franklin. Project funded by FHWA FY 2009 Highway Bridge Program. Reason(s): The project was added due to additional funding made available from Federal Highway and Bridge Program.	\$1,292	Yes
Linn	36	1S2009B	2009 Amendment	Thin lift overlay from Rte. 36 to Rte. 11. *Economic Recovery Project* Reason(s): This project was made possible due to federal economic recovery bill.	\$170	No

RSMo 21.795.3(2)

County	Route	Job Number	Current SFY Award Date	Description of Improvement / Location	Estimate	'92 Plan
Linn	5	2L1000C	2010	Resurface pavement to provide smoother pavement from Rte. 36 to Rte. E. Reason(s):	\$433	No
				The project was added to improve the pavement and due to splitting projects.		
Livingston	190	1S2009P	2009	Thin lift overlay from the Daviess County line to Rte. 65. *Economic Recovery Project*	\$1,259	No
			Amendment	Reason(s): This project was made possible due to federal economic recovery bill.		
Macon	156	1S2009C	2009	Thin lift overlay from Rte. 63 to Knox County line. *Economic Recovery Project*	\$733	No
			Amendment	Reason(s): This project was made possible due to federal economic recovery bill.		
Macon	156	2B0801E	2010	Bridge rehabilitation on Rte. 156 over Bear Creek. Funded by GARVEE. Project involves bridge R0408. Part of the Safe and Sound Bridge Program. Reason(s):	\$823	No
				The project was added to implement the revised Safe and Sound Bridge Program.		
Macon	D	1S4009S	2009	Thin lift overlay from Rte. 63 to Rte. 156 in LaPlata. *Economic Recovery Project*	\$110	No
			Amendment	Reason(s): This project was made possible due to federal economic recovery bill.		

RSMo 21.795.3(2)

County	Route	Job Number	Current SFY Award Date	Description of Improvement / Location	Estimate	'92 Plan
Putnam	136	1S2009D	2009 Amendment	Thin lift overlay from Rte. 63 to Rte. N in Schuyler and Putnam counties. *Economic Recovery Project* Reason(s): This project was made possible due to federal economic recovery bill.	\$603	No
Putnam	EE	2B0801H	2010	Bridge rehabilitation on Rte. EE over West Locust Creek. Funded by GARVEE. Project involves bridge N0860. Part of the Safe and Sound Bridge Program. Reason(s): The project was added to implement the revised Safe and Sound Bridge Program.	\$384	No
Randolph	24	2P0779B	2010	Pavement treatment and improve shoulders from 2.1 miles east of Huntsville to Rte. JJ. Reason(s): The project was added due to splitting projects.	\$1,068	No
Randolph	24	2P0779C	2010	Resurface pavement and improve shoulders from just east of Rte. JJ to 1.0 mile east of Rte. 63. Reason(s): The project was added due to splitting projects.	\$862	No
Randolph	24	2P0779D	2010	Construct left turn lane and provide signal improvements from 0.3 miles east of Rte. JJ to Business Rte. 63. Cost Share project with the City of Moberly. Reason(s): The project was added to implement a cost share/cost participation project.	\$973	No

RSMo 21.795.3(2)

County	Route	Job Number	Current SFY Award Date	Description of Improvement / Location	Estimate	'92 Plan
Randolph	24	2P0779Z	2012	Payment from the Cost Share program for the advancement of 2P0779D to the City of Moberly. Reason(s): The project was added to allow payback for an accelerated project.	\$428	No
Randolph	A	1S2009Q	2009	Thin lift overlay from Bus. Rte. 63 to Rte. B. *Economic Recovery Project*	\$717	No
			Amendment	Reason(s): This project was made possible due to federal economic recovery bill.		
Saline	127	2B0801C	2009 Amendment	Bridge rehabilitation on Rte. 127 over Salt Fork Creek and Blackwater River and on Rte. YY over Finney Creek. Funded by GARVEE. Project involves bridges X0916, L0890 and A1066. Part of the Safe and Sound Bridge Program. Reason(s): The project was added to implement the revised Safe and Sound Bridge Program.	\$2,584	No
Saline	127	2B0801F	2011	Bridge rehabilitation on Rte. 127 over KCS railroad. Funded by GARVEE. Project involves bridge L0392. Part of the Safe and Sound Bridge Program. Reason(s): The project was added to implement the revised Safe and Sound Bridge Program.	\$1,187	No
Saline	240	1S2009O	2009 Amendment	Thin lift overlay from east of Rte. 65 to Rte. 41. *Economic Recovery Project* Reason(s): This project was made possible due to federal economic recovery bill.	\$93	No

RSMo 21.795.3(2)

County	Route	Job Number	Current SFY Award Date	Description of Improvement / Location	Estimate	'92 Plan
Saline	41	1S2009R	2009 Amendment	Thin lift overlay from Rte. 240 to Rte. TT. *Economic Recovery Project* Reason(s): This project was made possible due to federal economic recovery bill.	\$767	No
Saline	65	2P2169	2009 Amendment	Intersection improvements at Rte. UU 5.6 miles south of Marshall. Cost share project with Saline County. County providing \$145,860. D2 providing \$140,140. Payback to D2 with 2P2169Z in 2012. Reason(s): The project was added to implement a cost share/cost participation project.	\$324	No
Saline	65	2P2169Z	2012 Amendment	Payback to District 2 from the Cost Share program for the acceleration of 2P2169. Reason(s): The project was added to allow payback for an accelerated cost share project.	\$140	No
Saline	70	2 2152	2012	Replace pavement under overpasses at Rtes. YY, K/EE, and 127. Resurface eastbound and westbound lanes including shoulders from Lafayette County line to the Blackwater River. Reason(s): The project was added to improve the pavement condition.	\$11,134	No
Saline	AC	2B0801I	2010	Bridge rehabilitation on Rte. AC over Pierre Fleche Creek. Funded by GARVEE. Project involves bridge N0662. Part of the Safe and Sound Bridge Program. Reason(s): The project was added to implement the revised Safe and Sound Bridge Program.	\$384	No

RSMo 21.795.3(2)

County	Route	Job Number	Current SFY Award Date	Description of Improvement / Location	Estimate	'92 Plan
Saline	VV	2B0801G	2011	Bridge rehabilitation on Rte. VV over Brushy Creek. Funded by GARVEE. Project involves bridge N0432. Part of the Safe and Sound Bridge Program. Reason(s): The project was added to implement the revised Safe and Sound Bridge Program.	\$521	No
Schuyler	202	1S2009N	2009 Amendment	Thin lift overlay from the Iowa State line to Rte. 63. *Economic Recovery Project* Reason(s): This project was made possible due to federal economic recovery bill.	\$652	No
Schuyler	С	2B0801B	2009 Amendment	Bridge rehabilitation on Rte C over North Fabius River, Rte. J over South Fork Fabius River, Rte. V over North Fork Mid Fabius River, & Rte. 11 over North Fork Salt River. Funded by GARVEE. Involves bridges N0706, N0239, N0228, A0117. Part of SAS Bridge. Reason(s): The project was added to implement the revised Safe and Sound Bridge Program.	\$1,181	No
Various	Various	2 2164	2012	On-call preventive maintenance and pavement repair on various statewide interstate routes for SFY 2012. Reason(s): This project was added to provide timely repairs as needed for on-call projects.	\$8,018	No
Various	Various	2P1979	2010 Amendment	Milling rumble strips in the edgelines of various major routes in various counties in District 2. Funded by Open Container Funds. Reason(s): The project was added due to emerging safety needs.	\$475	No

RSMo 21.795.3(2)

County	Route	Job Number	Current SFY Award Date	Description of Improvement / Location	Estimate	'92 Plan
Various	Various	2P2170	2010	On-call guardrail repair at various locations throughout District 2. Reason(s): This project was added to provide timely repairs as needed for on-call projects.	\$54	No
Various	Various	2\$2009C	2009 Amendment	Cold in place recycling in Putnam (Route 129), Schuyler (Route N), Sullivan (Routes 129, C), Linn (Route 129), Saline (Route 127), Randolph (Route K), Carroll (Route UU). Work will be completed as funds are available. *Economic Recovery Project* Reason(s): The project was added due to additional funding made available from the federal economic recovery bill.	\$3,216	No
Audrain	15	3S2178	2009 Amendment	Pavement improvements from 1.1 miles north of Rte. 22 to 0.2 mile north of Rte. 54. *Economic Recovery Project* Reason(s): This project was made possible due to federal economic recovery bill.	\$804	No
Audrain	К	3B0801F	2009 Amendment	Bridge rehabilitation on Rte. K over Sandy Creek in Audrain County and Rte. M over Lost Creek diversion in Lincoln County. Funded by GARVEE. Project involves bridges N0244 and N0385. Part of the Safe and Sound Bridge Program. Reason(s): The project was added to implement the revised Safe and Sound Bridge Program.	\$1,185	No
Clark	С	3B0801I	2010	Bridge rehabilitation on Rte. C over BNSF railroad and Rte. NN over Fox River. Funded by GARVEE. Project involves bridges R0232 and P0548. Part of the Safe and Sound Bridge Program. Reason(s): The project was added to implement the revised Safe and Sound Bridge Program.	\$1,221	No

RSMo 21.795.3(2)

County	Route	Job Number	Current SFY Award Date	Description of Improvement / Location	Estimate	'92 Plan
Knox	С	3B0801B	2009 Amendment	Bridge rehabilitation on Rte. C over North Fork South Fabius River in Knox County and Rte. H over South Wyaconda River in Scotland County. Funded by GARVEE. Project involves bridges N0457 and L0295. Part of the Safe and Sound Bridge Program. Reason(s): The project was added to implement the revised Safe and Sound Bridge Program.	\$805	No
Lincoln	С	3\$2195	2010 Let By Others	Payment for historic lighting from Elm Tree Rd in Moscow Mills to west ramps of Rte. 61 interchange. Total ARRA funds are \$79,900. City of Moscow Mills is project sponsor. *Economic Recovery Project* Reason(s): This project was made possible due to federal economic recovery bill.	\$80	No
Lincoln	DD	3B0801D	2009 Amendment	Bridge rehabilitation on Rte DD over Bear Creek in Lincoln County, Rte AC over Cuivre River, Rte. F over Bear Creek in Montgomery County & Rte. P over Spencer Creek in Ralls County. Funded by GARVEE. Involves bridges A2050, N0862, R0550, R0495 (SAS). Reason(s): The project was added to implement the revised Safe and Sound Bridge Program.	\$2,012	No
Lincoln	EE	1S2009Z	2009 Amendment	Thin lift overlay from Rte. Y to Rte. 47. *Economic Recovery Project* Reason(s): This project was made possible due to federal economic recovery bill.	\$291	No
Lincoln	КК	1S3009A	2009 Amendment	Thin lift overlay from Old Rte. 61 to Rte. W. *Economic Recovery Project* Reason(s): This project was made possible due to federal economic recovery bill.	\$518	No

RSMo 21.795.3(2)

County	Route	Job Number	Current SFY Award Date	Description of Improvement / Location	Estimate	'92 Plan
Lincoln	W	3B0801K	2011	Rehab. bridge on Rte. W over Bryants Cr. in Lincoln Co., Rte. WW over Mud Cr. in Pike Co., Rte. J over Ely Cr. and Rte. E over Malaruni Cr. in Ralls Co. Funded by GARVEE. Involves bridges R0437, A0502, R0503, K0443. Part of SAS Bridge. Reason(s): The project was added to implement the revised Safe and Sound Bridge Program.	\$1,693	No
Marion	24	3B0801M	2010	Rehabilitate bridge on Rte. 24 over North River and Bus. Rte. 61 over Rte. 24. Funded by GARVEE. Project involves bridges A1444 and A0555. Part of the Safe and Sound Bridge Program. Reason(s): The project was added to implement the revised Safe and Sound Bridge Program.	\$3,233	No
Marion	24	3P2158	2010	Rehabilitate bridges over North Fabius River 0.9 mile north of Rte. 6 (near Taylor). *Economic Recovery Project* Reason(s): This project was made possible due to federal economic recovery bill.	\$2,860	No
Marion	СС	3B0801L	2011	Rehabilitate bridge on Rte. CC over South Fork North River in Marion County and Rte. T over Salt River in Shelby County. Funded by GARVEE. Project involves bridges N0752 and R0464. Part of the Safe and Sound Bridge Program. Reason(s): The project was added to implement the revised Safe and Sound Bridge Program.	\$1,699	No
Marion	W	1S2009W	2009 Amendment	Thin lift overlay on Rte. W from Rte. 61 north junction to Rte. 61 south junction, and Rte. 61 outer road from Rte. W to 0.3 mile south of Rte. W. *Economic Recovery Project* Reason(s): This project was made possible due to federal economic recovery bill.	\$148	No

RSMo 21.795.3(2)

County	Route	Job Number	Current SFY Award Date	Description of Improvement / Location	Estimate	'92 Plan
Monroe	15	3S2009E	2009 Amendment	Pavement and shoulder improvements from Rte. 154 north junction to 1.1 miles north of Rte. 22. *Economic Recovery Project* Reason(s): This project was made possible due to federal economic recovery bill.	\$2,741	No
Monroe	A	3B0801G	2011	Rehabilitate bridge on Rte. A over Mid Fork Salt River, Rte. D over Long Branch Creek in Monroe County and Rte. E over Youngs Creek in Aurdrain County. Funded by GARVEE. Involves bridges R0468, T0916, and R0478. Part of the Safe and Sound Bridge Program. Reason(s): The project was added to implement the revised Safe and Sound Bridge Program.	\$2,626	No
Monroe	С	3B0801E	2009 Amendment	Bridge rehabilitation on Rte. C over Elk Fork Salt River in Monroe County and Rte. E over Wayaconda River in Lewis County. Funded by GARVEE. Project involves bridges A2298 and R0322. Part of the Safe and Sound Bridge Program. Reason(s): The project was added to implement the revised Safe and Sound Bridge Program.	\$1,715	No
Monroe	W	1S2009V	2009 Amendment	Thin lift overlay from Rte. 24 to Rte. J. *Economic Recovery Project* Reason(s): This project was made possible due to federal economic recovery bill.	\$213	No
Montgomery	19	3P2192	2010	Resurfacing from near Rte. B (just north of Montgomery City) to 1.7 miles south of Rte. I-70. *Economic Recovery Project* Reason(s): This project was made possible due to federal economic recovery bill.	\$3,005	No

RSMo 21.795.3(2)

County	Route	Job Number	Current SFY Award Date	Description of Improvement / Location	Estimate	'92 Plan
Pike	79	3P2171C	2010	Rehabilitate bridge on Rte. 79 over Sugar Creek 0.1 mile south of Rte. B in Pike County and on Rte. 151 over Elk Fork Salt River 1.7 miles south of Rte. 24 in Monroe County. Project involves bridges A4057 and A3252. Reason(s): This project was added to provide preventative bridge maintenance and to extend the life of bridges and due to splitting projects.	\$178	No
Pike	С	3B0801C	2009 Amendment	Bridge rehabilitation on Rte. C over South Spencer Creek. Funded by GARVEE. Project involves bridge T0880. Part of the Safe and Sound Bridge Program. Reason(s): The project was added to implement the revised Safe and Sound Bridge Program.	\$386	No
Ralls	EE	1S2009U	2009 Amendment	Thin lift overlay from Rte. J to Rte. 19. *Economic Recovery Project* Reason(s): This project was made possible due to federal economic recovery bill.	\$238	No
Ralls	J	1S2009T	2009 Amendment	Thin lift overlay from Rte. EE to Rte. 154. *Economic Recovery Project* Reason(s): This project was made possible due to federal economic recovery bill.	\$414	No
Scotland	136	3B0801H	2012	Rehabilitate bridge on Bus. Rte. 136 over abandoned KCS railroad. Funded by GARVEE. Project involves bridge L0130. Part of the Safe and Sound Bridge Program. Reason(s): The project was added to implement the revised Safe and Sound Bridge Program.	\$270	No

RSMo 21.795.3(2)

County	Route	Job Number	Current SFY Award Date	Description of Improvement / Location	Estimate	'92 Plan
Scotland	D	3B0801J	2010	Rehabilitate bridge on Rte. D over North Fork Mid Fabius River. Funded by GARVEE. Project involves bridge N0465. Part of the Safe and Sound Bridge Program. Reason(s): The project was added to implement the revised Safe and Sound Bridge Program.	\$335	No
Shelby	151	1S3009B	2009 Amendment	Thin lift overlay from Bus. Rte. 36 to Rte. 24. *Economic Recovery Project* Reason(s): This project was made possible due to federal economic recovery bill.	\$1,211	No
Various	Various	2S2009D	2009 Amendment	Cold in place recycling in Shelby (Rtes. J, N) Clark (Rte. H), Marion (Rtes. K, U), Montgomery (Rtes. 70 outer road, FF, ZZ), Audrain (Rte. O), Monroe (Rte. O). Work will be completed as funds are available. *Economic Recovery Project* Reason(s): This project was made possible due to federal economic recovery bill.	\$3,216	No
Various	Various	3P1979	2010 Amendment	Milling rumble strips in the edgelines of various major routes in various counties in District 3. Funded by Open Container Funds. Reason(s): The project was added due to emerging safety needs.	\$531	No
Various	Various	3P2179	2010	On-call work zone law enforcement at various locations in northeast Missouri. Reason(s): The project was added to provide for safer work zones in District 3.	\$11	No

RSMo 21.795.3(2)

County	Route	Job Number	Current SFY Award Date	Description of Improvement / Location	Estimate	'92 Plan
Various	Various	3P2180	2011	Preventive maintenance of various bridges in northeast Missouri. Reason(s): This project was added to provide preventative bridge maintenance and to extend the life of bridges.	\$1,099	No
Various	Various	3P2191	2010	Payback for on-call contract for guardrail and guardcable repair at various locations in northeast Missouri, transferring funds to operating budget. Reason(s): This project was added to provide timely repairs as needed for on-call projects.	\$353	No
Warren	47	3P2167	2014	Bridge replacement over Lake Creek 0.1 mile south of Rte. 94 south junction. Project involves bridge K0094. Reason(s): The project was added to improve the bridge condition.	\$1,626	No
Warren	70	3l2175	2012	Pavement treatments on eastbound lanes from 0.5 mile west of Rte. 47 to the St. Charles County line. Reason(s): The project was added to improve the pavement condition.	\$4,065	No
Warren	J	1S2009S	2009 Amendment	Thin lift overlay from Rte. 47 to the Warren County line in Lincoln County, and from the Lincoln County line to I-70 north outer road in Warren County. *Economic Recovery Project* Reason(s): This project was made possible due to federal economic recovery bill.	\$640	No

RSMo 21.795.3(2)

County	Route	Job Number	Current SFY Award Date	Description of Improvement / Location	Estimate	'92 Plan
Warren	TT	1S2009X	2009	Thin lift overlay from Rte. T to Rte. 94. *Economic Recovery Project*	\$198	No
			Amendment	Reason(s): This project was made possible due to federal economic recovery bill.		
Cass	2	1S3009E	2009	Thin lift overlay from Commercial St. to Rte. ZZ. *Economic Recovery Project*	\$883	No
			Amendment	Reason(s): This project was made possible due to federal economic recovery bill.		
Cass	2	4B0802B	2009	Bridge rehabilitation on Rte. 2 over Grand River, on Rte. O over Grand River and Poney Creek. Funded by GARVEE. Project involves bridges A1391, N0777 and A0627. Part of the Safe and Sound Bridge Program.	\$1,946	No
			Amendment	Reason(s): The project was added to implement the revised Safe and Sound Bridge Program.		
Cass	7	4B0801I	2013	Bridge rehabilitation on Rte. 7 north of 227th Street in Cass County, Rte. 69 over Branch Williams Creek in Clay County, & Rte. M over Honey Creek in Henry County. Funded by GARVEE. Bridges, G0986, J0331, S0880. Part of the Safe and Sound Bridge Program. Reason(s): The project was added to implement the revised Safe and Sound Bridge Program.	\$1,694	No
Cass	71	4P1989	2013	Conversion to Interstate standards at various locations in Cass County.	\$12,060	No
				Reason(s): The project was added to improve capacity.		

RSMo 21.795.3(2)

County	Route	Job Number	Current SFY Award Date	Description of Improvement / Location	Estimate	'92 Plan
Cass	В	4B0802C	2009 Amendment	Bridge rehabilitation on Rte. B over Knob Creek. Funded by GARVEE. Project involves bridge T0649. Part of the Safe and Sound Bridge Program. Reason(s): The project was added to implement the revised Safe and Sound Bridge Program.	\$633	No
Cass	W	4B0802E	2012	Bridge rehabilitation on Rte. W over Grand River, on Rte. Z over Clear Creek and Rte. O over Owens Creek. Funded by GARVEE. Project involves bridges N0837, N0485, and Y0875. Part of the Safe and Sound Bridge Program. Reason(s): The project was added to implement the revised Safe and Sound Bridge Program.	\$1,126	No
Clay	1	4P2266	2010 Amendment	ADA Sidewalk improvements from Vivion Road to 72nd Street. *Economic Recovery Project* Reason(s): This project was made possible due to federal economic recovery bill.	\$1,738	No
Clay	10	4B0801J	2010	Bridge rehabilitation on Rte. 10 over Rte. 69 in Clay County and over Fishing River in Ray County. Funded by GARVEE. Project involves bridges L0535 and G0950. Part of the Safe and Sound Bridge Program. Reason(s): The project was added to implement the revised Safe and Sound Bridge Program.	\$1,361	No
Clay	169	4P2253	2010 Amendment	Roadway improvements from I-29 to Englewood Road in the city of Kansas City. Funding from unprogrammed SFY 2009 district balance. Reason(s): The project was added to improve road.	\$880	No

RSMo 21.795.3(2)

County	Route	Job Number	Current SFY Award Date	Description of Improvement / Location	Estimate	'92 Plan
Clay	169	4P2265	2010	ADA Sidewalk improvements from Rte. 92 to Rte. KK. *Economic Recovery Project*	\$1,738	No
			Amendment	Reason(s): This project was made possible due to federal economic recovery bill.		
Clay	269	4U1303E	2010	Bridge repairs on the Chouteau Bridge. Funding from unobligated Federal Earmark balance.	\$2,078	Yes
			Amendment	Reason(s): The project was added to improve the bridge condition.		
Clay	283	4P2282	2010	Payment to the City of Kansas City for improvements to the North Oak Corridor. SAFETEA-LU earmark \$400,000.	\$400	No
			Let By Others	Reason(s):		
				The project was added to allow payback for an earmark project that provides safety improvements for the North Oak Corridor in Kansas City.		
Clay	35	412270	2010	Repair slides at two locations between southbound Pleasant Valley Road and I-435.	\$536	No
				Reason(s):		
				The project was added due to emergency repairs.		
Clay	69	1S3009F	2009	Thin lift overlay from the Clinton County line to Rte. 92. *Economic Recovery Project*	\$366	No
			Amendment	Reason(s): This project was made possible due to federal economic recovery bill.		

RSMo 21.795.3(2)

County	Route	Job Number	Current SFY Award Date	Description of Improvement / Location	Estimate	'92 Plan
Clay	9	4S1921	2010	Rehabilitate Heart of America bridge structure over the Missouri River, including addition of a bicycle & pedestrian facility. (Balance of project being funded by other sources; total project costs are \$7.1 million) *Economic Recovery Project* Reason(s): This project was made possible due to federal economic recovery bill.	\$7,860	No
Clay	92	4B0801M	2011	Bridge rehabilitation on Rte. 92 over First Creek in Clay County and Rte. B over Platte River in Platte County. Funded by GARVEE. Project involves bridges J0923 and X0401. Part of the Safe and Sound Bridge Program. Reason(s): The project was added to implement the revised Safe and Sound Bridge Program.	\$2,020	No
Henry	52	1S3009G	2009 Amendment	Thin lift overlay from the St. Clair County line to Rte. 13. *Economic Recovery Project* Reason(s): This project was made possible due to federal economic recovery bill.	\$913	No
Henry	7	4B0801H	2010 Amendment	Bridge rehabilitation on Rte. 7 over Deer Creek, Fields Creek overflow, Fields Creek, Big Creek overflow, and Big River. Funded by GARVEE. Project involves bridges A1663, A3698, A3699, A3832 and A3702. Part of the Safe and Sound Bridge Program. Reason(s): The project was added to implement the revised Safe and Sound Bridge Program.	\$7,356	No
Henry	С	4B0801K	2011	Bridge rehabilitation on Rte. C over Barker Creek and Rte. Z over Big Otter Creek. Funded by GARVEE. Project involves bridges A3881 and A3695. Part of the Safe and Sound Bridge Program. Reason(s): The project was added to implement the revised Safe and Sound Bridge Program.	\$2,211	No

RSMo 21.795.3(2)

County	Route	Job Number	Current SFY Award Date	Description of Improvement / Location	Estimate	'92 Plan
Henry	К	4B0801L	2011	Bridge rehabilitation on Rte. K over South Grand River, Rte. N over Big Cr., Rte. O over Honey Cr. in Henry County and Rte. B over Big Cr. in Johnson County. Funded by GARVEE. Bridges K0792, P0795, A0287 and N0963. Part of SAS Bridge. Reason(s): The project was added to implement the revised Safe and Sound Bridge Program.	\$4,630	No
Henry	N	4B0801G	2009 Amendment	Bridge rehabilitation on Rte. N over Honey Creek. Funded by GARVEE. Project involves bridges R0506. Part of the Safe and Sound Bridge Program. Reason(s): The project was added to implement the revised Safe and Sound Bridge Program.	\$603	No
Jackson	150	4B0802G	2011	Bridge rehabilitation on Rte. 150 over East Branch Big Creek and Rte. 7 over Big Rock Creek. Funded by GARVEE. Project involves bridges A2262 and A2447. Part of the Safe and Sound Bridge Program. Reason(s): The project was added to implement the revised Safe and Sound Bridge Program.	\$1,266	No
Jackson	150	4U1130D	2010 Amendment	Widen from two lanes to four lanes from Horridge Road to Rte. 291. *Economic Recovery Project* Reason(s): This project was made possible due to federal economic recovery bill.	\$18,435	No
Jackson	435	4l1597B	2010	Utility relocation at Rte. 40/l-435. Let in combination with 4l1597. Reason(s): The project was added to relocate utilites in advance of construction and due to splitting projects.	\$725	No

RSMo 21.795.3(2)

County	Route	Job Number	Current SFY Award Date	Description of Improvement / Location	Estimate	'92 Plan
Jackson	435	4Q1769B	2010	Intelligent Transportation System (ITS) expansion of ramp meters along I-435 from State Line Road to Manchester/103rd Street. Reason(s): The project was added due to Intelligent Transportation System operations and due to splitting projects.	\$252	No
Jackson	470	4Q1769C	2010	Intelligent Transportation System (ITS) expansion of dynamic message sign boards and cameras along I-470 from Raytown Road to Rte. 40 and along Rte. 50 from I-470 to 3rd Street. Reason(s): The project was added due to Intelligent Transportation System operations and due to splitting projects.	\$1,037	No
Jackson	50	4P2211	2010	Complete diamond interchange at Bynum Rd. (Balance of project being funded by other sources; total project costs are \$7.4 million) *Economic Recovery Project* Reason(s): This project was made possible due to federal economic recovery bill.	\$7,939	No
Jackson	7	4S1842	2010 Amendment	Right of way for resurfacing and shoulder treatments from Rte. 24 to Pink Hill Road in Independence. Reason(s): To allow timely acquisition of right of way for previously programmed construction project.	\$3,624	No
Jackson	7	4S1962	2010 Amendment	Construction of shoulder from Colbern Road to Rte. 50 near the City of Lake Lotowana and right of way for construction of turn lanes. Reason(s): To allow timely acquisition of right of way for previously programmed construction project.	\$3,855	No

RSMo 21.795.3(2)

County	Route	Job Number	Current SFY Award Date	Description of Improvement / Location	Estimate	'92 Plan
Jackson	70	411790B	2011	Rehabilitate westbound bridges from Troost to eastern junction of Rte. 40 in cities of Kansas City and Independence. Reason(s): The project was added to improve the bridge condition and due to splitting projects.	\$9,944	No
Jackson	70	412259	2012	Pavement and shoulder treatments from I-670 to I-435 within the limits of Kansas City. Reason(s): The project was added to improve the pavement condition.	\$9,869	No
Jackson	71	4B0802D	2013	Bridge rehabilitation on Rte. 71 in Grandview City. Funded by GARVEE. Project involves bridge H0595. Part of the Safe and Sound Bridge Program. Reason(s): The project was added to implement the revised Safe and Sound Bridge Program.	\$619	No
Jackson	71	4Q1769D	2010	Intelligent Transportation System (ITS) expansion from I-70 to Rte. 7. Reason(s): The project was added due to Intelligent Transportation System operations and due to splitting projects.	\$1,255	No
Jackson	Blue Ridge Blvd./350	4B0802H	2012	Bridge rehabilitation on Blue Ridge Blvd. over Rte. 350. Funded by GARVEE. Project involves bridge L0126. Part of the Safe and Sound Bridge Program. Reason(s): The project was added to implement the revised Safe and Sound Bridge Program.	\$1,757	No

RSMo 21.795.3(2)

County	Route	Job Number	Current SFY Award Date	Description of Improvement / Location	Estimate	'92 Plan
Jackson	Troost Ave.	400048	2010 Let By Others	Replace bridge over Brush Creek. To be awarded by Kansas City. State ARRA funds-\$5M, MARC ARRA funds-\$8M, Kansas City funds-\$12.206M. Total cost-\$25.206M, cost reflects MoDOT and MARC's share. *Economic Recovery Project* Reason(s): This project was made possible due to federal economic recovery bill.	\$13,000	No
Jackson	W	4B0802F	2010	Bridge rehabilitation on Rte. W over Union Pacific railroad. Funded by GARVEE. Project involves twin bridges A2350. Project to be let in combination with 4B0802F. Part of the Safe and Sound Bridge Program. Reason(s): The project was added to implement the revised Safe and Sound Bridge Program.	\$1,541	No
Jackson	W	4P2272	2010	Bridge improvements over Blue River. Project involves bridge A2351. Project will be let in combination with 4B0802F. Reason(s): This project was added to provide preventative bridge maintenance and to extend the life of bridges.	\$2,374	No
Johnson	13	4P1138E	2010	Construction of drainage structures for connection of Rte. 50 interchange to Veteran's Road. Reason(s): The project was added due to splitting projects for two-lane roadway relocation.	\$509	Yes
Johnson	13	4P1138F	2010	Grading and paving for connection from Rte. 50 interchange to Veteran's Road. Reason(s): The project was added due to splitting projects for two-lane roadway relocation.	\$767	Yes

RSMo 21.795.3(2)

County	Route	Job Number	Current SFY Award Date	Description of Improvement / Location	Estimate	'92 Plan
Johnson	13	4P2184	2011	Pavement improvements from Bus. 50 to Rte. DD in the City of Warrensburg. Reason(s):	\$596	No
				This project was added to provide preventive maintenance and to extend life of the pavement.		
Johnson	131	3S2009H	2009 Amendment	Pavement improvements from Rte. 50 to Rte. 2. *Economic Recovery Project* Reason(s): This project was made possible due to federal economic recovery bill.	\$1,740	No
Johnson	50	4P1973B	2009	Resurfacing and shoulders treatments on eastbound lanes from Jackson County line to Rte. HH.	\$7,104	No
				Reason(s): The project was added due to splitting projects and due to deteriorating pavement conditions.		
Johnson	00	4B0801F	2009 Amendment	Bridge rehabilitation on Rte. OO over Honey Creek and Rte. ZZ over Panther Creek. Funded by GARVEE. Project involves bridges N0865 and N0552. Part of the Safe and Sound Bridge Program. Reason(s): The project was added to implement the revised Safe and Sound Bridge Program.	\$1,105	No
Lafayette	13	4B0801N	2010	Bridge rehabilitation on Rte. 13 over Davis Creek, on Rte. 24 over Big Sni-A-Bar Creek and Little Sni-A-Bar Creek, and Rte. O over KCS Railroad. Funded by GARVEE. Bridges G0818, L0597, L0610, and A0660. Part of the Safe and Sound Bridge Program. Reason(s): The project was added to implement the revised Safe and Sound Bridge Program.	\$4,310	No

RSMo 21.795.3(2)

County	Route	Job Number	Current SFY Award Date	Description of Improvement / Location	Estimate	'92 Plan
Lafayette	13	4P2172	2011	Pavement improvements from Rte. 24 to the limits of the City of Lexington.	\$173	No
				Reason(s): This project was added to provide preventive maintenance and to extend life of the pavement.		
Lafayette	13	4P2172B	2011	Pavement improvements from the limits of the City of Lexington to 1.3 miles east of Rte. E.	\$280	No
				Reason(s): The project was added due to splitting projects to provide preventive maintenance and to extend life of the pavement.		
Lafayette	13	4P2258	2010	Bridge Repair over I-70. Project involves bridge A4599.	\$263	No
				Reason(s): The project was added to improve the bridge condition.		
Lafayette	70	412261	2009	Pavement improvements on the eastbound and westbound lanes from the Jackson County line to Johnson Drive in the city of Odessa. *Economic Recovery Project*	\$8,348	No
			Amendment	Reason(s): This project was made possible due to federal economic recovery bill.		
Lafayette	FF	1S3009H	2009	Thin lift overlay from Gillespie Drive to Rte. O. *Economic Recovery Project*	\$747	No
			Amendment	Reason(s): This project was made possible due to federal economic recovery bill.		

RSMo 21.795.3(2)

County	Route	Job Number	Current SFY Award Date	Description of Improvement / Location	Estimate	'92 Plan
Platte	273	3S2009F	2009 Amendment	Pavement improvements on Rte. 273 from Rte. JJ to I-29 and Spur 92 from Rte. 273 to Rte. 92. *Economic Recovery Project* Reason(s): This project was made possible due to federal economic recovery bill.	\$1,255	No
Platte	45	1S3009C	2009 Amendment	Thin lift overlay from Rte. 273 to Spur 45 south. *Economic Recovery Project* Reason(s): This project was made possible due to federal economic recovery bill.	\$718	No
Platte	45	4P2148	2010	Replace bridge and approach over the BNSF Railroad near latan. Project involves bridge K0698. Cost share project with Kansas City Power & Light. MoDOT's portion of the project is a total of \$2,281,862 for 4P2148B. Reason(s): The project was added to implement a cost share/cost participation project.	\$4,699	No
Platte	45	4P2148B	2009 Amendment	Improvements to the bridge and approach over Bear Creek near latan. Project involves bridge K0491. Cost share project with Kansas City Power & Light. Reason(s): The project was added to implement a cost share/cost participation project.	\$1,402	No
Platte	45	4P2148Z	2011	Payback from the Cost Share program to KCPL for acceleration of 4P2148 and 4P2148B. Reason(s): The project was added to allow payback for an accelerated project.	\$2,221	No

RSMo 21.795.3(2)

County	Route	Job Number	Current SFY Award Date	Description of Improvement / Location	Estimate	'92 Plan
Platte	635	412271	2012	Rehabilitate bridge over Union Pacific Railroad and Missouri River. KDOT to reimburse 50% of costs. Involves bridge A1800. Project relates to 4l2014. Reason(s): The project was added to implement a cost share/cost participation project.	\$2,346	No
Platte	635	4P1772	2009 Amendment	Repair slide 0.5 mile north of High Drive in Riverside. Reason(s): The project was added to prevent damage to the roadway.	\$836	No
Platte	9	4U1192	2010 Amendment	Replace bridge over White Aloe Branch 0.2 mile south of Rte. FF. Suballocated MARC ARRA providing \$105,000 and \$599,000 provided by other sources. Cost share with the City of Parkville. Project involves bridge F0151. *Economic Recovery Project* Reason(s): This project was made possible due to federal economic recovery bill and added to implement a cost share/cost participation project.	\$904	No
Platte	92	4P1925B	2009	Resurfacing and shoulder treatments from Bethel Road to 0.4 mile east of Winan Road. Project is within limits of MARC MPO. Reason(s): The project was added due to splitting projects to differentiate between urban and rural funding.	\$497	No
Platte	92	4P1972	2010	Payment to City of Platte City for geometric improvements at the intersections of Marshall and Hampton Roads. Cost share project with Platte City. MoDOT will pay 50% up to a maximum of \$385,100. Reason(s): The project was added to implement a cost share/cost participation project.	\$388	No

RSMo 21.795.3(2)

County	Route	Job Number	Current SFY Award Date	Description of Improvement / Location	Estimate	'92 Plan
Platte	92	4P2176	2009 Amendment	Pavement improvements from Hampton Lane to east of I-29 near Platte City. Funding from delay of project 4P1973 to SFY 2010. Reason(s): The project was added to improve the pavement condition.	\$488	No
Platte	н	4B0801C	2009 Amendment	Bridge rehabilitation on Rte. H over I-29. Funded by GARVEE. Project involves bridge A103. Part of the Safe and Sound Bridge Program. Reason(s): The project was added to implement the revised Safe and Sound Bridge Program.	\$1,198	No
Platte	N	4S1951	2010 Let By Others	Payment to City of Platte City for roadway improvements from Rte. 92 to the southern city limits of Platte City. Cost share project with Platte City. MoDOT will pay 50% up to a maximum of \$775,000. Reason(s): The project was added to implement a cost share/cost participation project.	\$776	No
Platte	V	4B0801B	2009 Amendment	Bridge rehabilitation on Rte. CC over Clear Creek and Jordan bridge on Rte V. Funded by GARVEE. Project involves bridges N0713 and N0711. Part of the Safe and Sound Bridge Program. Reason(s): The project was added to implement the revised Safe and Sound Bridge Program.	\$873	No
Ray	10	4P2173	2011	Pavement improvements from just east of Route C to Route 13. Reason(s): This project was added to provide preventive maintenance and to extend life of the pavement.	\$968	No

RSMo 21.795.3(2)

County	Route	Job Number	Current SFY Award Date	Description of Improvement / Location	Estimate	'92 Plan
Ray	210	4P2284	2012	Pavement improvements from Rte. O near Orrick to Rte. 10 just west of Richmond.	\$1,768	No
				Reason(s):		
				The project was added to improve the pavement condition.		
Ray	С	1S3009D	2009	Thin lift overlay from Rte. U to Rte. 10. *Economic Recovery Project*	\$314	No
				Reason(s):		
			Amendment	This project was made possible due to federal economic recovery bill.		
Ray	EE	4S2248	2009	Replace bridge over the Burlington Northern Santa Fe (BNSF) Railroad 0.1 mile north of Route 210. \$350,000 from BNSF Railroad.	\$863	No
				Reason(s):		
			Amendment	The project was added to implement a cost share/cost participation project.		
Ray	Н	4B0801E	2009	Bridge rehabilitation on Rte H over Willow Creek and Rte E over Platte River. Funded by GARVEE. Project involves bridges A0525 and T0575. Part of the Safe and Sound Bridge Program.	\$1,025	No
				Reason(s):		
			Amendment	The project was added to implement the revised Safe and Sound Bridge Program.		
Ray	М	1S3009I	2009	Thin lift overlay from Rte. C to Rte. 10. *Economic Recovery Project*	\$350	No
				Reason(s):		
			Amendment	This project was made possible due to federal economic recovery bill.		

RSMo 21.795.3(2)

County	Route	Job Number	Current SFY Award Date	Description of Improvement / Location	Estimate	'92 Plan
Various	Various	2l2162F	2010	On-call interstate asphalt repair at various locations in District 4. Reason(s):	\$423	No
Various	Various	2 2162G	2010	This project was added to provide timely repairs as needed for on-call projects and due to splitting projects. On-call interstate concrete pavement repair at various locations in District 4.	\$423	No
vanous	vanous	212162G	2010	Reason(s): This project was added to provide timely repairs as needed for on-call projects and due to splitting projects.	\$423	NO
Various	Various	4P1979	2010	Milling rumble strips in the edgelines on various major routes in rural District 4. Funded by MoDOT operations. Reason(s): The project was added due to emerging safety needs.	\$199	No
Various	Various	4P1979B	2010	Milling rumble strips in the edgelines on various major routes in urban District 4. Funded by MoDOT operations. Reason(s): The project was added due to emerging safety needs.	\$441	No
Various	Various	4P2270	2010	On-call workzone enforcement in the rural District 4 area. Reason(s): The project was added to provide for safer work zones in District 4.	\$7	No

RSMo 21.795.3(2)

County	Route	Job Number	Current SFY Award Date	Description of Improvement / Location	Estimate	'92 Plan
Various	Various	4P2271	2010	On-call workzone enforcement in the District 4 urban area.	\$181	No
				Reason(s):		
				The project was added to provide for safer work zones in District 4.		
Various	Various	4P2273	2010	Pavement repair on major routes at various locations in the urban District 4 area.	\$569	No
				Reason(s):		
				This project was added to provide preventive maintenance and to extend life of the pavement.		
Various	Various	4P2283	2010	Pavement treatments on various routes in the urban area.	\$3,216	No
				Reason(s):		
				This project was added to provide preventive maintenance and to extend life of the pavement.		
Various	Various	4Q2268	2014	Motorist assist operations and staff in District 4 for SFY 2014. These funds will be transferred to the District	\$1,750	No
				Operations budget.		
				Reason(s):		
				The project was added due to motorist assist operations.		
Various	Various	4Q2269	2014	SFY 2014 ITS operations at various locations in Jackson, Platte, Clay and Cass Counties. \$1.710 million funded from KDOT.	\$4,328	No
				Reason(s): The project was added due to Intelligent Transportation Systems.		
				The project was added due to intelligent Transportation Systems.		

RSMo 21.795.3(2)

County	Route	Job Number	Current SFY Award Date	Description of Improvement / Location	Estimate	'92 Plan
Benton	65	5P0889	2009 Amendment	Bridge deck rehabilitation over Osage River just south of Warsaw. Involves bridge A3021. *Economic Recovery Project* Reason(s): This project was made possible due to federal economic recovery bill.	\$2,091	No
Benton	65	5P0892C	2010	Grading, drainage, paving and right of way acquisition from 0.3 mile north of Lincoln to 0.6 mile south of Lincoln near Rte. H. Reason(s): The project was added to improve capacity and due to splitting projects.	\$7,037	Yes
Benton	65	5P0892D	2010	Demolition of various structures from south of the Rte. 52 (Cole Camp Jct.) to Warsaw. Project does not include demolition within the City of Lincoln. Reason(s): The project was added to prepare roadway for construction (demolition projects) and due to splitting projects.	\$135	Yes
Benton	7	5P0866	2009 Amendment	Rehabilitation of bridges on Rte. 83 over Truman Lake near Mockingbird Road; Rte. 65 over the Osage River near Warsaw; and Rte. 7 over Truman Lake. Project involves bridges A3465 and A3464. *Economic Recovery Project* Reason(s): This project was made possible due to federal economic recovery bill.	\$7,336	No
Benton	83	5P0888	2009 Amendment	Rehabilitation of bridge deck over Truman Reservoir. Project involves bridge A3689. *Economic Recovery Project* Reason(s): This project was made possible due to federal economic recovery bill.	\$3,675	No

RSMo 21.795.3(2)

County	Route	Job Number	Current SFY Award Date	Description of Improvement / Location	Estimate	'92 Plan
Boone	124	5B0801J	2010	Bridge rehabilitation on Rte. 124 over Perche Creek and Rte. NN over Perche Creek. Funded by GARVEE. Project involves bridges L0200 and R0023. Part of the Safe and Sound Bridge Program. Reason(s): The project was added to implement the revised Safe and Sound Bridge Program.	\$1,200	No
Boone	40	5B0801I	2010	Bridge rehabilitation on Rte. 40 over I-70. Funded by GARVEE. Project involves bridge A0172. Part of the Safe and Sound Bridge Program. Reason(s): The project was added to implement the revised Safe and Sound Bridge Program.	\$1,084	No
Boone	63	5P0806	2010 Let By Others Amendment	Build a railroad bridge over Rte. 63 north of Rte. B in Columbia. *Economic Recovery Project* Reason(s): This project was made possible due to federal economic recovery bill.	\$8,467	No
Boone	63	5P0907Z	2011	Payment to City of Columbia for construction of the interchange at Gans Road from the Cost Share Program. Refund to City of Columbia for advancement of 5P0907. Reason(s): The project was added to allow payback for an accelerated project.	\$971	No
Boone	70	5l2164B	2012	Pavement treatment on the westbound lanes from the Callaway County line to 1.0 mile east of Lake of the Woods interchange. Reason(s): The project was added to improve the pavement condition.	\$686	No

RSMo 21.795.3(2)

County	Route	Job Number	Current SFY Award Date	Description of Improvement / Location	Estimate	'92 Plan
Boone	70 OR	1S3009N	2009	Thin lift overlay from Rte. 63 Connector to Rte. Z. *Economic Recovery Project* Reason(s):	\$314	No
			Amendment	This project was made possible due to federal economic recovery bill.		
Boone	740	5P2170	2010 Amendment	Pavement improvements on westbound and eastbound lanes from Broadway to Rte. 63. *Economic Recovery Project* Reason(s): This project was made possible due to federal economic recovery bill.	\$3,921	No
Boone	Sorrels Overpass Dr./70	5B0801H	2013	Bridge rehabilitation on Sorrels Overpass Drive over I-70. Funded by GARVEE. Project involves bridge A0491. Part of the Safe and Sound Bridge Program. Reason(s): The project was added to implement the revised Safe and Sound Bridge Program.	\$462	No
Boone	Z	1\$3009K	2009 Amendment	Thin lift overlay from Rte. 124 to I-70. *Economic Recovery Project* Reason(s): This project was made possible due to federal economic recovery bill.	\$863	No
Callaway	70	2l2162J	2010	On-call preventive maintenance and pavement repair from Rte. YY (Williamsburg exit) to Rte. T in Foristell. Reason(s): This project was added to provide timely repairs as needed for on-call projects and due to splitting projects.	\$423	No

RSMo 21.795.3(2)

County	Route	Job Number	Current SFY Award Date	Description of Improvement / Location	Estimate	'92 Plan
Callaway	70	5I2168B	2012	Pavement improvements on westbound lanes from 0.3 miles east of Rte. 54 to Boone County line. Reason(s): The project was added to improve the pavement condition.	\$1,601	No
Callaway	94	5B0801M	2011	Bridge rehabilitation on Rte. 94 over Auxvasse Creek. Funded by GARVEE. Project involves Bridge A0989. Part of the Safe and Sound Bridge Program. Reason(s): The project was added to implement the revised Safe and Sound Bridge Program.	\$958	No
Callaway	А	5B0801L	2010	Bridge rehabilitation on Rte. Z over I-70. Funded by GARVEE. Project involves bridge A0025. Part of the Safe and Sound Bridge Program. Reason(s): The project was added to implement the revised Safe and Sound Bridge Program.	\$707	No
Callaway	D	5B0801B	2009 Amendment	Bridge rehabilitation on Rte. D over I-70, on Rte. JJ over I-70, Rte. M over I-70, and Rte. J over I-70. Funded by GARVEE. Project involves bridges A0028, L1000, L0943, AND L0911. Part of the Safe and Sound Bridge Program. Reason(s): The project was added to implement the revised Safe and Sound Bridge Program.	\$2,561	No
Callaway	E	5B0801E	2009 Amendment	Bridge rehabilitation on Rte. E at Four Mile bridge, Rte. D over Moniteau Creek, and Rte. HH over Smith Fork Creek. Funded by GARVEE. Project involves bridges A1833, N0447, and A1868. Part of the Safe and Sound Bridge Program. Reason(s): The project was added to implement the revised Safe and Sound Bridge Program.	\$1,111	No

RSMo 21.795.3(2)

County	Route	Job Number	Current SFY Award Date	Description of Improvement / Location	Estimate	'92 Plan
Callaway	00	5\$2171	2010	Widen to 3-lane to add capacity and improve safety in Holts Summit. *Economic Recovery Project* Reason(s): This project was made possible due to federal economic recovery bill.	\$995	No
Camden	5	5P2159	2010 Amendment	Widen to three lanes through Sunrise Beach. (ARRA funds providing \$848 thousand, \$202 thousand funded by other sources). *Economic Recovery Project* Reason(s): This project was made possible due to federal economic recovery bill.	\$927	No
Camden	54	5P0932	2011	Intersection improvements at Rte. V and Lake Road 54-68. Reason(s): The project was added due to emerging safety needs.	\$1,317	No
Camden	54	5P2184	2010 Let By Others	Payment for construction of sidewalks on Rte. 54 in City of Osage Beach. Total ARRA funds are \$260,900. City of Osage Beach is project sponsor. *Economic Recovery Project - Enhancement* Reason(s): This project was made possible due to federal economic recovery bill.	\$261	No
Camden	D	5P0347H	2010	Shoreline stabilization 0.2 miles north of Rte. D at the Lake of the Ozarks in Ha Ha Tonka State Park. This project provides compensation for shoreline impacts at the Lake of the Ozarks and jurisdictional pond impacts associated with 5P0347A, B, E and G. Reason(s): The project was added due to coordination with outside agencies and due to splitting projects. This project will provide shoreline stabilization to meet permit requirements projects.	\$81	No

RSMo 21.795.3(2)

County	Route	Job Number	Current SFY Award Date	Description of Improvement / Location	Estimate	'92 Plan
Camden	Knob Hollow Rd.	0P0931G	2010	Modify low water crossing over the Little Niangua River at Bannister Ford, northwest of Route N, near Macks Creek. For stream mitigation of Rte. 67 corridor in Madison, Wayne, and Butler Counties. Funded by District 10. Reason(s): This project was added to meet NEPA mitigation requirements and due to splitting projects.	\$385	Yes
Cole	17	1S3009L	2009 Amendment	Thin lift overlay from Rte. 54 from Brush Creek. *Economic Recovery Project* Reason(s): This project was made possible due to federal economic recovery bill.	\$995	No
Cole	50	5P0819	2010	Geometric improvements at Rte. 179 interchange in Jefferson City. *Economic Recovery Project*	\$7,136	No
Cole	50	350019	2010	Reason(s): This project was made possible due to federal economic recovery bill.	φ <i>τ</i> ,130	NO
Cole	С	3\$20091	2009 Amendment	Pavement improvements from Rte. AA to Rte. 52. *Economic Recovery Project* Reason(s): This project was made possible due to federal economic recovery bill.	\$2,635	No
Cole	Т	5B0801K	2013	Bridge rehabilitation on Rte. T over Grays Creek in Cole County, Rte. M over Burris Bridge in Miller County, and Rte. J over Brushy Creek in Morgan County. Funded by GARVEE. Involves bridges A0774, N0799, and R0364. Part of SAS Bridge. Reason(s): The project was added to implement the revised Safe and Sound Bridge Program.	\$1,532	No

RSMo 21.795.3(2)

County	Route	Job Number	Current SFY Award Date	Description of Improvement / Location	Estimate	'92 Plan
Cooper	179	5B0801C	2009 Amendment	Bridge rehabilitation on Rte. 179 over I-70, on Rte. 41 over I-70 and Rte. 5 over I-70. Funded by GARVEE. Project involves bridges A0008, L0944, and A0124. Part of the Safe and Sound Bridge Program. Reason(s): The project was added to implement the revised Safe and Sound Bridge Program.	\$2,549	No
Cooper	70	2I2162H	2010	On-call preventive maintenance and pavement repair from Rte. F near Oak Grove to Rte. K in Cooper County. Reason(s): This project was added to provide timely repairs as needed for on-call projects and due to splitting projects.	\$423	No
Cooper	70	2 2162	2010	On-call preventive maintenance and pavement repair from Rte. K to Rte. YY (Williamsburg exit) in Callaway County. Reason(s): This project was added to provide timely repairs as needed for on-call projects and due to splitting projects.	\$423	No
Cooper	70	512166	2009 Amendment	Installation of guardrail protection for Dynamic Message Signs (DMS) at various locations from Jackson County to Warren County. To be paid for with Section 154 (Open Container Transfer) funding. Reason(s): The project was added to improve safety around dynamic message signs.	\$179	No
Cooper	ВВ	5B0801F	2009 Amendment	Bridge rehabilitation on Rte. BB at the Harlan bridge, and Rte F. over Sugar Creek. Funded by GARVEE. Project involves bridges N0982 and R0256. Part of the Safe and Sound Bridge Program. Reason(s): The project was added to implement the revised Safe and Sound Bridge Program.	\$1,035	No

RSMo 21.795.3(2)

County	Route	Job Number	Current SFY Award Date	Description of Improvement / Location	Estimate	'92 Plan
Cooper	М	5B0801G	2009 Amendment	Bridge rehabilitation on Rte. M over Chouteau Creek. Funded by GARVEE. Project involves bridge R0590. Part of the Safe and Sound Bridge Program. Reason(s): The project was added to implement the revised Safe and Sound Bridge Program.	\$648	No
Maries	28	1S3009J	2009 Amendment	Thin lift overlay from Rte. 63 to Dixon. *Economic Recovery Project* Reason(s): This project was made possible due to federal economic recovery bill.	\$954	No
Moniteau	87	1S3009M	2009 Amendment	Thin lift overlay from Rte. O to Rte. C. *Economic Recovery Project* Reason(s): This project was made possible due to federal economic recovery bill.	\$623	No
Morgan	D	5B0801N	2010	Bridge rehabilitation on Rte. D over Richland Creek. Funded by GARVEE. Project involves bridge A1866. Part of the Safe and Sound Bridge Program. Reason(s): The project was added to implement the revised Safe and Sound Bridge Program.	\$527	No
Pettis	65	5B0801O	2010	Bridge rehabilitation on Rte. 65 over Heaths Creek and Cedar Creek. Project funded by GARVEE. Project involves bridges A2294 & A0812 (twin bridges) and A0811. Part of the Safe and Sound bridge program. Reason(s): The project was added to implement the revised Safe and Sound Bridge Program.	\$3,092	No

RSMo 21.795.3(2)

County	Route	Job Number	Current SFY Award Date	Description of Improvement / Location	Estimate	'92 Plan
Pettis	н	5B0801D	2009 Amendment	Bridge rehabilitation on Rte. H over Muddy Creek, Rte. E over Flat Creek and Basin Fork, Rte. Y over Muddy Creek, and Rte. C over Brush Creek. Funded by GARVEE. Project involves bridges A0732, N0724, N0723, P0611 and A3691 Part of SAS Bridge. Reason(s): The project was added to implement the revised Safe and Sound Bridge Program.	\$3,154	No
Pettis	Y	5S2178	2010	Intersection improvements at Winchester Road in Sedalia. *Economic Recovery Project*	\$437	No
				Reason(s): This project was made possible due to federal economic recovery bill.		
Various	Various	5B0800	2009 Amendment	Design-Build Safe and Sound Bridge Project. Includes 554 bridge replacement projects around the state. Reason(s): The project was added to implement the revised Safe and Sound Bridge Program.	\$495,500	No
Various	Various	5L1200	2012	Annual resurfacing of various minor routes across the district in the Central Missouri Area. Reason(s): The project was added to improve the pavement condition.	\$5,045	No
Various	Various	5L1300	2013	Annual resurfacing of various minor routes across the district in the Central Missouri area. Reason(s): The project was added to improve the pavement condition.	\$5,046	No

RSMo 21.795.3(2)

County	Route	Job Number	Current SFY Award Date	Description of Improvement / Location	Estimate	'92 Plan
Various	Various	5L1400	2014	Annual resurfacing of various minor routes across the district in the Central Missouri area.	\$5,047	No
				Reason(s): The project was added to improve the pavement condition.		
Various	Various	5O2009	2010	Governor's office coordination activities for Missouri ARRA transportation funding.	\$42	No
				Reason(s):		
				This project was made possible due to federal economic recovery bill.		
Various	Various	5P1979	2010	Milling and rumble strips in the edgelines of various major routes in various counties in District 5. Funded by Open Container Funds.	\$409	No
				Reason(s):		
			Amendment	The project was added due to emerging safety needs.		
Various	Various	5P1979B	2010	Milling and rumble strips in the edgelines of various major routes within the urban boundaries of the metropolitan planning organizations in District 5. Includes portions of Cole, Callaway and Boone Counties. Funded by Open Container Funds.	\$121	No
				Reason(s):		
				The project was added due to emerging safety needs and due to splitting projects.		
Franklin	44	6B0801E	2010	Bridge rehabilitation on I-44 over Rte. O Pin Oak Creek. Funded by GARVEE. Project involves bridges L0866 (East) and L0866 (West) - Twin Bridges. Part of the Safe and Sound Bridge Program.	\$1,640	No
				Reason(s):		
				The project was added to implement the revised Safe and Sound Bridge Program.		

RSMo 21.795.3(2)

County	Route	Job Number	Current SFY Award Date	Description of Improvement / Location	Estimate	'92 Plan
Franklin	44	610735Z	2012	Payment to the City of Pacific from the Cost Share program for the acceleration of 6I0735D interchange improvements and Osage Street capacity improvements. Reason(s): The project was added to allow payback for an accelerated cost share project.	\$552	Yes
Franklin	44	612011	2010 Amendment	Rebuild pavement from Viaduct Street to Route 100 West. *Economic Recovery Project* Reason(s): This project was made possible due to federal economic recovery bill.	\$28,111	No
Franklin	44	6l2011C	2010	Noise abatement associated with the full-depth pavement replacement on e/w bound lanes from west of Viaduct Street in Pacific to Rte. O/Pin Oak Creek. *Economic Recovery Project* Reason(s): This project was made possible due to federal economic recovery bill.	\$629	No
Franklin	44	6l2017B	2011	Improve roadway surface from Rte. 50 to Rte. O/Pin Oak Creek. Reason(s): The project was added due to splitting projects.	\$465	No
Franklin	44	9Q2165B	2010 Amendment	Installation of MoDOT furnished video equipment along I-44 in St. Louis TMA area. Funded by MoDOT Central Office Traffic Operations. Reason(s): This project was added to provide timely information to travelers.	\$279	No

RSMo 21.795.3(2)

County	Route	Job Number	Current SFY Award Date	Description of Improvement / Location	Estimate	'92 Plan
Franklin	44 OR	6S2000	2012	Relocate outer road from 0.2 mile east of Rte. AF to 0.2 mile east of Acid Mine Road. Cost share with the City of Sullivan. Maximum cost share funds \$2,476,000. Reason(s): The project was added to implement a cost share/cost participation project.	\$6,059	No
Franklin	AT	6B0801F	2013	Bridge rehabilitation on Rte. AT over Pin Oak Creek. Funded by GARVEE. Project involves bridge H0205. Part of the Safe and Sound Bridge Program. Reason(s): The project was added to implement the revised Safe and Sound Bridge Program.	\$621	No
Franklin	С	6B0801L	2009 Amendment	Bridge rehabilitation on Rte. C over Boeuf Creek. Funded by GARVEE. Project involves bridge A0273. Accelerated from 2010 SFY. Part of the Safe and Sound Bridge Program. Reason(s): The project was added to implement the revised Safe and Sound Bridge Program.	\$983	No
Franklin	PP	6B0801C	2009 Amendment	Bridge rehabilitation on Rte. PP over Hoosier Creek. Funded by GARVEE. Project involves bridge R0262. Part of the Safe and Sound Bridge Program. Reason(s): The project was added to implement the revised Safe and Sound Bridge Program.	\$419	No
Jefferson	141	6B0801I	2011	Bridge rehabilitation on Rte. 141 over Rte. 21. Funded by GARVEE. Project involves bridge A2672. Part of the Safe and Sound Bridge Program. Reason(s): The project was added to implement the revised Safe and Sound Bridge Program.	\$881	No

RSMo 21.795.3(2)

County	Route	Job Number	Current SFY Award Date	Description of Improvement / Location	Estimate	'92 Plan
Jefferson	30	6B0801D	2009 Amendment	Bridge rehabilitation on Rte. 30 over Dulin Creek. Funded by GARVEE. Project involves bridge A3046. Part of the Safe and Sound Bridge Program. Reason(s): The project was added to implement the revised Safe and Sound Bridge Program.	\$767	No
Jefferson	30	6P2256D	2009	Signal optimization from Summit Road to Clerview Drive. Funded with CMAQ funds. Reason(s): The project was added due to splitting projects.	\$45	No
Jefferson	55	6B0801B	2009 Amendment	Bridge rehabilitation on I-55 over Rte. 61 and Isle Dubois Creek. Funded by GARVEE. Project involves north and southbound bridges A2223, A1991. Part of the Safe and Sound Bridge Program. Reason(s): The project was added to implement the revised Safe and Sound Bridge Program.	\$2,199	No
Jefferson	55	6B0801H	2010	Bridge rehabilitation on I-55 over Sunshine Drive. Funded by GARVEE. Project involves bridge A0504. Part of the Safe and Sound Bridge Program. Reason(s): The project was added to implement the revised Safe and Sound Bridge Program.	\$2,668	No
Jefferson	55	6I1010B	2010	Add lanes and widen/replace two bridges between north of Rte. M and north of Rte. Z. *Economic Recovery Project* Reason(s): This project was made possible due to federal economic recovery bill.	\$19,046	No

RSMo 21.795.3(2)

County	Route	Job Number	Current SFY Award Date	Description of Improvement / Location	Estimate	'92 Plan
Jefferson	55	6l1010D	2010	Interchange improvements at Rte. M. Project will be funded with earmark MO006 of \$4,479,646.02 and Motor Carrier Grant with MoDOT's portion being 50% of \$590,000 or \$295,000. Reason(s): This project was added to reduce congestion at the interchange.	\$6,840	Yes
Jefferson	61	6\$2262	2012 Amendment	Relocate Scenic Drive to provide two lanes in each direction and widen McNutt Street (Rte. 61 Spur) between Rte. 61/67 and I-55. Cost share project with the City of Herculaneum. Maximum cost share funds \$4 million. Reason(s): The project was added to implement a cost share/cost participation project.	\$9,471	No
Jefferson	В	6L1100B	2010	Resurface from Rte. 30 to Rte. 21. Reason(s): This project was added to provide preventive maintenance and to extend life of the pavement and due to splitting projects.	\$690	No
Jefferson	EE	6L1000B	2010	Resurface from Rte. B to the end of state maintenance. Reason(s): This project was added to provide preventive maintenance to extend life of the pavement and due to splitting projects.	\$174	No
Jefferson	М	6S2249	2010	Intersection improvements at Rte. M and Caitlin Drive, Rte. 141 at Old Missouri State Road and Rte. 30 at Main Drive/Redwood Drive. Reason(s): The project was added due to emerging safety needs.	\$243	No

RSMo 21.795.3(2)

County	Route	Job Number	Current SFY Award Date	Description of Improvement / Location	Estimate	'92 Plan
Jefferson	Р	6L1000C	2011	Resurface from Rte. A to Rte. 110. Reason(s):	\$696	No
				The project was added due to emerging maintenance needs and due to splitting projects.		
Jefferson	V	6L1000D	2010	Resurface from Rte. JJ to Rte. E. Reason(s):	\$643	No
				The project was added due to emerging maintenance needs and due to splitting projects.		
Jefferson	Various	6P2261	2010	Provide traffic signal interconnect and networking system on Rte. 21 at Rte. B and Rte. A, Rte. 61/67 from Rte. 61 to Meyer Road and Rte. Z from I-55 to Rte. 61/67. Maximum CMAQ funds - \$858,200. Reason(s): The project was added to improve traffic flow.	\$1,035	No
Jefferson	Y	6B0801G	2010	Bridge rehabilitation on Rte. Y over Dry Creek and Rte. V over Joachim Creek. Funded by GARVEE. Project involves bridges A2569 and A2274. Part of the Safe and Sound Bridge Program. Reason(s): The project was added to implement the revised Safe and Sound Bridge Program.	\$1,127	No
St. Charles	364	6U1028Q	2010 Amendment	Extend Page Ave. from 0.6 mile east of Central School Road at Woodstream to 0.3 mile west of Central School Road. *Economic Recovery Project* Reason(s): This project was made possible due to federal economic recovery bill.	\$26,713	No

RSMo 21.795.3(2)

County	Route	Job Number	Current SFY Award Date	Description of Improvement / Location	Estimate	'92 Plan
St. Charles	70	6P2256F	2009	Signal optimization at Bryan Road interchange and Lake St. Louis Blvd. Interchange. Funded with CMAQ Funds. Reason(s): The project was added due to splitting projects and to improve traffic flow.	\$60	No
St. Charles	70	6P2256G	2009	Signal optimization at Mid Rivers Mall Drive interchange and Cave Springs interchange. Funded with CMAQ Funds. Reason(s): The project was added due to splitting projects and to improve traffic flow.	\$36	No
St. Charles	94	6P2260	2010	Provide traffic signal interconnect and networking system Rte. 94 from 5th Street to Kingshighway, I-70 to Rte. 364 and Jungs Station Road to Rte. D. Maximum CMAQ funds - \$1,514,000. Reason(s): The project was added to improve traffic flow.	\$2,264	No
St. Charles	В	6B0801J	2011	Bridge rehabilitation on Rte. B over Dardenne Creek. Funded by GARVEE. Project involves bridge A0873. Part of the Safe and Sound Bridge Program. Reason(s): The project was added to implement the revised Safe and Sound Bridge Program.	\$867	No
St. Louis	100	6S2183	2010	Improve signal and lighting at New Ballwin Road. Reason(s): The project was added due to emerging safety needs.	\$296	No

RSMo 21.795.3(2)

County	Route	Job Number	Current SFY Award Date	Description of Improvement / Location	Estimate	'92 Plan
St. Louis	141	6P2254	2009 Amendment	Add right turn lane at Centurion. CMAQ funds providing \$47,000. District funds providing \$12,000 by delaying 6S1908 to SFY 2013. Maximum CMAQ funds \$82,000. Reason(s): This project was added to reduce congestion at the intersection.	\$70	No
St. Louis	141	6P2259	2010	Provide traffic signal interconnect and networking system from Gravois Bluffs Road to Arnold Church Road. Maximum CMAQ funds - \$452,000. Reason(s): The project was added to improve traffic flow.	\$747	No
St. Louis	141	6U0807	2010 Amendment	Relocate and construct Rte. 141 from Rte.40 to Rte. 340 (Olive Blvd). In cooperation with St. Louis County, construct Rte. 141 from Rte. 340 (Olive Blvd) to Rte. 364 (Page Ave). *Economic Recovery Project* Reason(s): This project made possible due to federal economic recovery bill.	\$81,689	No
St. Louis	141	6U0807E	2010	Grading for utility relocations at Rte. 340. *Economic Recovery Project* Reason(s): This project was made possible due to federal economic recovery bill and due to splitting projects for the excavation required to relocate the utilities.	\$441	No
St. Louis	180	6S2214	2010	Signal and lighting reconstruction at Pennridge Drive, Hanley Road, McKibbon Road. Reason(s): The project was added due to emerging safety needs.	\$637	No

RSMo 21.795.3(2)

County	Route	Job Number	Current SFY Award Date	Description of Improvement / Location	Estimate	'92 Plan
St. Louis	21	6P2257	2010	Provide traffic signal interconnect and networking system on Rte. 21 from Baptist Church Road to Rte. 141, Rte. 61 from I-55 to Mehl Avenue and Rte. 50 from Rte. 61/67 to Barracksview Road. Maximum CMAQ funds - \$972,000. Reason(s): The project was added to improve traffic flow.	\$1,102	No
St. Louis	231	6P2256B	2009	Signal optimizations from Sappington Barracks Roads to Becker Road. Funded with CMAQ funds. Reason(s): The project was added to improve traffic flow and due to splitting projects.	\$48	No
St. Louis	270	6B0801K	2012	Bridge rehabilitation on south outer road I-270 over Coldwater Creek. Funded by GARVEE. Project involves bridge A0210. Part of the Safe and Sound Bridge Program. Reason(s): The project was added to implement the revised Safe and Sound Bridge Program.	\$478	No
St. Louis	270	612252	2010 Amendment	Add a right turn lane at the intersection of northbound I-270 and eastbound Rte. 180. Maximum CMAQ funding - \$253,600. \$131,000 funded by District STIP funds. Reason(s): The project was added to improve traffic flow and safety at the intersection.	\$451	No
St. Louis	270 OR	6S2182	2010	Safety improvement at Clayton Road. Reason(s): The project was added due to emerging safety needs.	\$135	No

RSMo 21.795.3(2)

County	Route	Job Number	Current SFY Award Date	Description of Improvement / Location	Estimate	'92 Plan
St. Louis	40	6P2147	2009 Amendment	Construct westbound exit ramp and eastbound entrance ramp at the Spirit of St. Louis Boulevard. Cost share with St. Louis County (\$227 plus R/W), City of Chesterfield (\$227 plus R/W), Developer (\$700) and MTFC loan(\$1,393) to county. Payback in SFY 2011 Reason(s): The project was added to implement a cost share/cost participation project.	\$2,260	No
St. Louis	40	6P2147Z	2011 Amendment	Payback for the acceleration of 6P2147. From cost share program to county for MTFC loan. Up to a maximum of \$1,392,659 in 2011. Reason(s): The project was added to allow payback for an accelerated cost share project.	\$1,393	No
St. Louis	44 OR	612253	2010 Amendment	Expand existing park and ride facility at Rte. 141. Maximum CMAQ funds \$160,000. \$47,000 funded by District STIP funds. Reason(s): The project was added to improve capacity.	\$260	No
St. Louis	50	6P2256C	2009	Signal optimization on Rte. 50 from Mueller Court to Barrackview Road and on Rte. 61 from Lindbergh Blvd to Butler Hill Road. Funded with CMAQ funds. Reason(s): The project was added to improve traffic flow and due to splitting projects.	\$52	No
St. Louis	61	6S2216	2010	Replace lighting facilities at Clayton Road. Funding from District Operating budget. Reason(s): The project was added due to emerging safety needs.	\$310	No

RSMo 21.795.3(2)

County	Route	Job Number	Current SFY Award Date	Description of Improvement / Location	Estimate	'92 Plan
St. Louis	67	6P2300	2010	Signal and lighting facilities at the intersection with Schuetz and Baur Rd. Funding from District Operating budget. Reason(s): The project was added to improve traffic flow.	\$249	No
St. Louis	67	6Q2037H	2010	Provide ITS devices from Rte. 267 to the Missouri River. Reason(s): The project was added due to splitting projects to improve traffic flow on another route.	\$1,369	No
St. Louis	67 & AC	6P2283	2010 Amendment	ADA Sidewalk improvements on Rte. 67 from I-270 to Old St. Charles Rd.; and on Rte. AC from Rte. 67 (Lindbergh) to I-270. *Economic Recovery Project* Reason(s): This project was made possible due to federal economic recovery bill.	\$2,304	No
St. Louis	70	612004	2012	Rehabilitate bridge at Earth City Expressway. Project involves bridge A3207. Reason(s): The project was added to improve the bridge condition.	\$1,207	No
St. Louis	70	612005	2012	Rehabilitate bridge on the westbound Blanchette bridge over the Missouri River. Project involves bridge L0561. Reason(s): The project was added to improve the bridge condition.	\$67,734	No

RSMo 21.795.3(2)

County	Route	Job Number	Current SFY Award Date	Description of Improvement / Location	Estimate	'92 Plan
St. Louis	N	6P2256E	2009	Signal optimization from UMSL to Brotherton/Woodstock and from Airport Road-Herford Ave. to Dunn Road. Funded with CMAQ funds. Reason(s): The project was added due to splitting projects and to improve traffic flow.	\$55	No
St. Louis City	30	6P2282	2010	Complete signal and lighting facility reconstruction with new ADA facilities at Nebraska Avenue. Reason(s): The project was added due to emerging safety needs.	\$343	No
St. Louis City	55	6l1541C	2010	Replace bridges at Delor Street and Holly Hills Road over I-55. Project involves bridges A1081R and A1078R. Reason(s): The project was added to replace bridges and due to splitting projects.	\$3,533	No
St. Louis City	55	6P2256I	2009	Signsl optimization at Arsenal, Broadway, and Loughborough interchanges. Funded with CMAQ funds. Reason(s): The project was added due to splitting projects and to improve traffic flow.	\$25	No
St. Louis City	64	611248	2013 Amendment	Add ramps & auxiliary lanes at Tower Grove Ave, replace Newstead Ave, Tower Grove Ave & Taylor Ave bridges K0466, K0465, L0668 from Kingshighway Blvd to Boyle Ave. Cost share project with Washington University Medical Center. \$4 million in 2012 & 2013. Reason(s): The project was added to implement a cost share/cost participation project.	\$16,582	No

RSMo 21.795.3(2)

County	Route	Job Number	Current SFY Award Date	Description of Improvement / Location	Estimate	'92 Plan
St. Louis City	64	612235	2009 Let By Others Amendment	Purchase and install signal and pedestrian facilities at the I-64 westbound on-ramp at Broadway Street. Cost participation project between St. Louis Cardinals and MoDOT. MoDOT maximum is \$75,000. City to let project. Cost represents MoDOT's share. Reason(s): The project was added to implement a cost share/cost participation project.	\$90	No
St. Louis City	70	610984B	2010	Construct new Mississippi River Bridge from North Broadway to the Missouri approach of the Mississippi River. Project let by MoDOT with \$213 million in funding from IDOT, a SAFETEA-LU earmark of \$75 million for Missouri and a GARVEE loan. Reason(s): The project was added due to splitting projects.	\$19,409	No
St. Louis City	70	610984C	2010	Construct new Mississippi River Bridge from the Mississippi River to Rte. 3 in Illinois (Illinois approach). Project let by MoDOT with \$213 million in funding from IDOT, a SAFETEA-LU earmark of \$75 million for Missouri and a GARVEE loan. Reason(s): The project was added due to splitting projects.	\$66,482	No
St. Louis City	70	6U1086C	2011	New bridge over I-70 at Cass Avenue and pavement, drainage, signals, and lighting at Broadway and Cass Avenue intersection. Involves bridge A6426. Project funded with a GARVEE loan. Reason(s): The project was added due to splitting projects to accommodate phased construction at the Missouri interchange.	\$18,795	Yes
St. Louis City	70	6U1086D	2010	Demolition contract for the Mississippi River Bridge projects from the new MRB to I-70 west and to St. Louis City at Cass Avenue. Funding from a GARVEE loan. Reason(s): The project was added to prepare roadway for construction (demolition projects) and due to splitting projects.	\$1,894	Yes

RSMo 21.795.3(2)

County	Route	Job Number	Current SFY Award Date	Description of Improvement / Location	Estimate	'92 Plan
St. Louis City	St. Louis Regional Port	6W0001	2010	Municipal dock improvements. *Economic Recovery Project* Reason(s): This project was made possible due to federal economic recovery bill.	\$400	No
St.Louis	55	6P2256H	2009	Signal optimization at Bayless Avenue, Butler Hill Road, and Reavis Barracks Roads interchanges. Funded with CMAQ Funds. Reason(s): The project was added due to splitting projects and to improve traffic flow.	\$26	No
Various	Various	2l2162K	2010	On-call interstate concrete pavement repair at various locations in St. Louis metro area. Reason(s): This project was added to provide timely repairs as needed for on-call projects and due to splitting projects.	\$423	No
Various	Various	2l2162L	2010	On-call interstate asphalt pavement repair at various locations in Franklin and Jefferson Counties. Reason(s): This project was added to provide timely repairs as needed for on-call projects and due to splitting projects.	\$423	No
Various	Various	2l2162M	2010	On-call interstate asphalt pavement repair at various locations in St. Charles and St. Louis Counties and St. Louis City. Reason(s): This project was added to provide timely repairs as needed for on-call projects and due to splitting projects.	\$423	No

RSMo 21.795.3(2)

County	Route	Job Number	Current SFY Award Date	Description of Improvement / Location	Estimate	'92 Plan
Various	Various	6l2123B	2010	Asphalt shoulder repair on various major routes in District 6. Reason(s):	\$335	No
				The project was added due to splitting projects to provide preventive maintenance and to extend life of the pavement.		
Various	Various	6P1979	2010	Milling rumble strips in the edgeline on various major routes in District 6. Funded by MoDOT Operations. Reason(s):	\$439	No
				The project was added due to emerging safety needs.		
Various	Various	6P2256	2010 Amendment	Signal optimizations in St. Louis, St. Charles and Jefferson Counties. Maximum CMAQ funds - \$279,000. Reason(s): The project was added to improve traffic flow.	\$19	No
Various	Various	6P2258	2010	Provide traffic signal interconnect and networking system Rte. 67 from Rte. 94 to Rte. 367, Rte. AC from Hazelwood Central to Rte. 67 and Rte. 367 from I-270 to Jennings Station Road. Maximum CMAQ funds - \$1.7 million. Reason(s): The project was added to improve traffic flow.	\$2,486	No
Various	Various	6P2293	2010	On call work zone enforcement on various routes. Reason(s): The project was added to provide for safer work zones in District 6.	\$21	No

RSMo 21.795.3(2)

County	Route	Job Number	Current SFY Award Date	Description of Improvement / Location	Estimate	'92 Plan
Barry	37	7P0859B	2012	Resurface from south of Rte. 60 to the Arkansas state line.	\$7,787	No
				Reason(s): The project was added to improve pavement condition on a major route.		
Barry	86	3S2009N	2009	Pavement, shoulder improvements and rumble stripes from Rte. F to 2.9 miles east of Rte. H. *Economic Recovery Project* Reason(s):	\$1,530	No
			Amendment	This project was made possible due to federal economic recovery bill.		
Barton	126	7B0801S	2011	Bridge rehabilitation on Rte. 126 over north Fork Spring River. Funded by GARVEE. Project involves bridge A0730. Part of the Safe and Sound Bridge Program. Reason(s): The project was added to implement the revised Safe and Sound Bridge Program.	\$603	No
Barton	71	7B0801K	2011	Bridge rehabilitation on Rte. 71 over BNSF and MNA Railroads. Funded by GARVEE. Project involves bridges A2701 & A0685. Part of the Safe and Sound Bridge Program. Reason(s): The project was added to implement the revised Safe and Sound Bridge Program.	\$3,269	No
Barton	71	7P0589	2009 Amendment	Convert at-grade intersection at Rte. 126 to an interchange as part of the upgrade to I-49. *Economic Recovery Project* Reason(s): This project was made possible due to federal economic recovery bill.	\$6,740	No

RSMo 21.795.3(2)

County	Route	Job Number	Current SFY Award Date	Description of Improvement / Location	Estimate	'92 Plan
Barton	71	7P0797C	2009 Amendment	Convert at-grade intersections at Rtes. DD and EE interchanges as part of the upgrade to I-49. *Economic Recovery Project* Reason(s): This project was made possible due to federal economic recovery bill.	\$6,490	No
Barton	71	7P0797D	2009 Amendment	Convert at-grade intersections at Rtes. V and C to interchanges as part of the upgrade to I-49. *Economic Recovery Project* Reason(s): This project was made possible due to federal economic recovery bill.	\$5,706	No
Barton	71	7P0824H	2010	Resurface disconnected sections of southbound lanes from 2.7 miles south of Rte. 126 to Rte. 96. Reason(s): The project was added to improve the pavement and due to splitting projects.	\$5,895	No
Bates	52	1S3009O	2009 Amendment	Thin lift overlay from Rte. BB to 1.6 miles east of Rte. W. *Economic Recovery Project* Reason(s): This project was made possible due to federal economic recovery bill.	\$293	No
Bates	71	7B0801H	2011	Bridge rehabilitation on Rte. 71 over Miami Creek and over Rte. 52 Funded by GARVEE. Project involves bridges A1106 and A1995. Part of the Safe and Sound Bridge Program. Reason(s): The project was added to implement the revised Safe and Sound Bridge Program.	\$5,102	No

RSMo 21.795.3(2)

County	Route	Job Number	Current SFY Award Date	Description of Improvement / Location	Estimate	'92 Plan
Bates	71	7P0590	2009 Amendment	Convert at-grade intersection at Rte. 52 (south) to interchange as part of the upgrade to I-49. *Economic Recovery Project* Reason(s): This project was made possible due to federal economic recovery bill.	\$7,868	No
Bates	71	7P2165	2009 Amendment	Resurface disconnected sections of northbound lanes from Rte. 18 to Rtes. A/B. Funding from unprogrammed SFY 2009 district balance. Reason(s): The project was added to improve the pavement condition.	\$3,721	No
Bates	D	7B0801B	2009 Amendment	Bridge rehabilitation on Rte. D over Stewart Creek and Ladies Bridge on Rte. M. Funded by GARVEE. Project involves bridges P0682 and A3814. Part of the Safe and Sound Bridge Program. Reason(s): The project was added to implement the revised Safe and Sound Bridge Program.	\$809	No
Bates	N	7B0801R	2011	Bridge rehabilitation on Rte. N over Double Branch Creek. Project funded by GARVEE. Project involves bridge R0205. Part of the Safe and Sound Bridge Program. Reason(s): The project was added to implement the revised Safe and Sound Bridge Program.	\$516	No
Dade	245	7\$0789	2010	Rehabilitate bridge over Stockton Lake 0.1 mile south of Cedar County line. Project involves bridge A2084. Project funded by FHWA FY 2009 Highway Bridge Program. Reason(s): The project was added to improve the bridge condition.	\$6,696	No

RSMo 21.795.3(2)

County	Route	Job Number	Current SFY Award Date	Description of Improvement / Location	Estimate	'92 Plan
Dade	N	7B0801E	2009 Amendment	Bridge rehabilitation on Rte. N over Muddy Creek and Rte O in Jasper County on Buck bridge. Funded by GARVEE. Project involves bridge R0325 and T0775. Part of the Safe and Sound Bridge Program. Reason(s): The project was added to implement the revised Safe and Sound Bridge Program.	\$1,364	No
Dade	U	7B0801M	2010	Bridge rehabilitation on Rte. U over Big Sac River. Project funded by GARVEE. Project involves bridge R0491. Part of the Safe and Sound Bridge Program. Reason(s): The project was added to implement the revised Safe and Sound Bridge Program.	\$754	No
Dade	Z	7B0801D	2009 Amendment	Bridge rehabilitation on Rte. Z over Limestone Creek and Glass Hollow bridge and Rte. B at Campbell bridge. Funded by GARVEE. Project involves bridges R0285, R0395 and R0284. Part of the Safe and Sound Bridge Program. Reason(s): The project was added to implement the revised Safe and Sound Bridge Program.	\$1,848	No
Jasper	171	7B0801N	2011	Bridge rehabilitation on Rte. 171 over MNA Railroad. Project funded by GARVEE. Project involves bridge L0290. Part of the Safe and Sound Bridge Program. Reason(s): The project was added to implement the revised Safe and Sound Bridge Program.	\$2,061	No
Jasper	249	7P2158	2009 Amendment	Acquire right of way for repair of slides from 17th Street to Zora Street. Reason(s): This project was added to prevent encroachment upon adjacent landowners.	\$42	No

RSMo 21.795.3(2)

County	Route	Job Number	Current SFY Award Date	Description of Improvement / Location	Estimate	'92 Plan
Jasper	71	7P0824G	2010	Resurface disconnected sections of northbound lanes from 1.8 miles north of Rte. 160 to 0.6 mile south of Rte. K in Jasper County. Reason(s): This project was added to provide preventive maintenance and to extend life of the pavement and due to splitting projects.	\$5,224	No
Jasper	71	7P0824I	2010	Resurface disconnected sections of southbound and northbound lanes from Rte. 96 to 0.3 mile south of I-44. Reason(s): This project was added to provide preventive maintenance and to extend life of the pavement and due to splitting projects.	\$3,536	No
Jasper	ВВ	7B0801O	2010	Bridge rehabilitation on Rte. BB over Deer Creek. Project funded by GARVEE. Project involves bridge A1885. Part of the Safe and Sound Bridge Program. Reason(s): The project was added to implement the revised Safe and Sound Bridge Program.	\$358	No
Jasper	FF	7\$0770	2009 Amendment	Intersection improvements at Main Street in Joplin. Cost-share project with the City of Joplin. City of Joplin paying for initial project costs, with reimbursement by MoDOT occurring in FY 2010. Reason(s): The project was added to implement a cost share/cost participation project.	\$1,801	No
Jasper	FF	7S0770Z	2010 Amendment	Payback to the City of Joplin from the Cost Share program for the acceleration of 7S0770. Reason(s): The project was added to allow payback for an accelerated cost share project.	\$995	No

RSMo 21.795.3(2)

County	Route	Job Number	Current SFY Award Date	Description of Improvement / Location	Estimate	'92 Plan
Jasper	FF	7S2161	2009 Amendment	Construct turn lanes and improved geometrics at the intersection of Rte. FF and Prigmor Avenue and widen Rte. FF to include a center two-way left-turn lane from US 71 to Prigmor Avenue. *Economic Recovery Project* Reason(s): This project was made possible due to federal economic recovery bill.	\$2,285	No
Jasper	FF	7U0605B	2009 Amendment	Construct turn lanes and improved geometrics at the intersection of Rte. FF and Prigmor Avenue and widen Rte. FF to include a center two-way left-turn lane from US 71 to Prigmor Avenue. Project relates to 7S2161. *Economic Recovery Project* Reason(s): This project was made possible due to federal economic recovery bill.	\$2,235	No
Jasper	JJ	1S3009V	2009 Amendment	Thin lift overlay from Rte. Z to Rte. P. *Economic Recovery Project* Reason(s): This project was made possible due to federal economic recovery bill.	\$332	No
Jasper	Р	1S3009U	2009 Amendment	Thin lift overlay from Rte. J to Rte. 66. *Economic Recovery Project* Reason(s): This project was made possible due to federal economic recovery bill.	\$271	No
Lawrence	39	1S3009R	2009 Amendment	Thin lift overlay from Rte. 60 to 1.5 miles north of Rte. 248. *Economic Recovery Project* Reason(s): This project was made possible due to federal economic recovery bill.	\$752	No

RSMo 21.795.3(2)

County	Route	Job Number	Current SFY Award Date	Description of Improvement / Location	Estimate	'92 Plan
Lawrence	39	7P0852	2009 Amendment	Intersection improvements at Prospect Street in Aurora. City funding initial project costs up to \$236,510 and District 7 funding the remaining \$36,490, with reimbursement by cost share program in SFY 2012. Reason(s): The project was added to implement a cost share/cost participation project.	\$357	No
Lawrence	39	7P0852Z	2012 Amendment	Future payback from the cost share program to the City of Aurora (\$82,510) and District 7 (\$36,490) for the acceleration of 7P0852. Reason(s): The project was added to allow payback for an accelerated cost share project.	\$119	No
Lawrence	60	7B0801P	2011	Bridge rehabilitation on Rte. 60 over Spring River. Funded by GARVEE. Project involves bridge A0871. Part of the Safe and Sound Bridge Program. Reason(s): The project was added to implement the revised Safe and Sound Bridge Program.	\$1,209	No
McDonald	В	7B0801Q	2012	Bridge rehabilitation on Rte. B over Buffalo Creek. Funded by GARVEE. Project involves bridge X0567. Part of the Safe and Sound Bridge Program. Reason(s): The project was added to implement the revised Safe and Sound Bridge Program.	\$561	No
Newton	43	7\$2148	2009 Amendment	Intersection improvements at Douglas Fir Road. Cost-share project with Joplin Special Road District (JSRD). JSRD funding acceleration of project, with MoDOT reimbursement of 50 percent of project costs up to a maximum of \$297,000 in SFY 2012. Reason(s): The project was added to implement a cost share/cost participation project.	\$589	No

RSMo 21.795.3(2)

County	Route	Job Number	Current SFY Award Date	Description of Improvement / Location	Estimate	'92 Plan
Newton	43	7S2148Z	2012 Amendment	Payback for intersection improvements at Douglas Fir Road. Cost-share project with Joplin Special Road District (JSRD). JSRD funding acceleration of project, with MoDOT reimbursement of 50 percent of project, with MoDOT reimbursement in SFY 2012. Reason(s): The project was added to allow payback for an accelerated cost share project.	\$297	No
Newton	44	2l2162N	2010	On-call preventive maintenance and pavement repair from the Oklahoma state line to Greene County.	\$423	No
				Reason(s): This project was added to provide timely repairs as needed for on-call projects and due to splitting projects.		
Newton	44	9Q2165D	2010 Amendment	Installation of MoDOT furnished video equipment along I-44 in Newton County. Funded by MoDOT Central Office and District 7 Traffic Operations. Reason(s): The project was added to provide timely information to travelers.	\$526	No
Newton	60	7P0849	2009 Amendment	Construct new intersection at Howard Bush Drive 1 mile east of Bus. 71 in Neosho. Cost-share project with City of Neosho. \$230,000 from Neosho, \$230,000 from cost share with a maximum of \$264,000. Reason(s): The project was added to implement a cost share/cost participation project.	\$528	No
Newton	86	3S2009M	2009 Amendment	Pavement, shoulder improvements and rumble stripes from Rte. P to 0.2 mile west of Rte. 71. *Economic Recovery Project* Reason(s): This project was made possible due to federal economic recovery bill.	\$1,225	No

RSMo 21.795.3(2)

County	Route	Job Number	Current SFY Award Date	Description of Improvement / Location	Estimate	'92 Plan
Newton	Various	702164	2009 Amendment	Construct connections to new Rte. 60 intersection on High Street and Howard Bush Drive in Neosho. Project to be let in combination with 7P0849. Project funded and constructed by City of Neosho. Reason(s): This project was added to improve an intersection in conjunction with a cost share/cost participation project.	\$170	No
Newton	W	7B0801C	2009 Amendment	Bridge rehabilitation on Rte. W over Shoal Creek and Rte. O over Turnback Creek. Funded by GARVEE. Project involves bridges L0348 and R0163. Part of the Safe and Sound Bridge Program. Reason(s): The project was added to implement the revised Safe and Sound Bridge Program.	\$1,156	No
St. Clair	13	7P0824F	2010	Resurface disconnected sections of northbound lanes from 0.4 mile south of Rte. 82 to 2 miles south of Rte. UU. Reason(s): This project was added to provide preventive maintenance and due to splitting projects.	\$2,426	No
St. Clair	13	7P2163	2010	Rehabilitate bridge over Osage River/Truman Lake 0.2 mile south of Rte. B. Project involves bridge A3648. Project funded by FHWA FY 2009 Highway Bridge Program. Reason(s): The project was added to improve the bridge condition.	\$7,339	No
St. Clair	52	1S3009P	2009 Amendment	Thin lift overlay from 1.0 mile west of Rte. P to 1.8 miles east of Rte. A. *Economic Recovery Project* Reason(s): This project was made possible due to federal economic recovery bill.	\$256	No

RSMo 21.795.3(2)

County	Route	Job Number	Current SFY Award Date	Description of Improvement / Location	Estimate	'92 Plan
St. Clair	В	7B0801G	2010 Amendment	Bridge rehabilitation over Monegaw Creek and Little Monegaw Creek. Funded by GARVEE. Project involves bridges A3643 and A3642. Part of the Safe and Sound Bridge Program. Reason(s): The project was added to implement the revised Safe and Sound Bridge Program.	\$2,050	No
Various	Various	7P1979	2010	Milling rumble strips in the edgelines on various major routes in District 7. Funded by MoDOT operations. Reason(s): The project was added to improve safety on major routes.	\$268	No
Various	Various	7P2169	2010	On-call repair for guardcable and guardrail in the Southwest Missouri area. Project relates to 7M0015 and 7M0016. Reason(s): This project was added to provide timely repairs as needed for on-call projects.	\$401	No
Various	Various	7P2170	2010	On-call workzone enforcement in the Southwest Missouri area. Reason(s): The project was added to provide for safer work zones in District 7.	\$11	No
Vernon	54	7P2159	2009 Amendment	Signal improvement at Bus. 71 (east) in Nevada. Funded with transfer from District Operating Budget. Reason(s): This project was added to replace signal equipment.	\$222	No

RSMo 21.795.3(2)

County	Route	Job Number	Current SFY Award Date	Description of Improvement / Location	Estimate	'92 Plan
Vernon	71	7B0801I	2011	Bridge rehabilitation on Rte. 71 over MNA Railroad. Funded by GARVEE. Project involves bridge A1342. Part of the Safe and Sound Bridge Program. Reason(s): The project was added to implement the revised Safe and Sound Bridge Program.	\$2,404	No
Vernon	71	7B0801J	2011	Bridge rehabilitation on Rte. 71 over Little Osage River. Funded by GARVEE. Project involves bridges F0285, F0284, and F0283. Part of the Safe and Sound Bridge Program. Reason(s): The project was added to implement the revised Safe and Sound Bridge Program.	\$2,815	No
Vernon	71	7P0863	2010	Replace barriers south of Highland Avenue in Nevada. Reason(s): The project was added due to emerging safety needs.	\$687	No
Vernon	ВВ	1S3009T	2009 Amendment	Thin lift overlay from Rte. 54 to Rte. F. *Economic Recovery Project* Reason(s): This project was made possible due to federal economic recovery bill.	\$384	No
Vernon	DD	7B0801L	2010	Bridge rehabilitation on Rte. DD over Clear Creek, Rte. F over Little Drywood Creek, and Rte. H over Marmaton River. Funded by GARVEE. Project involves bridges P0949, R0229, and A1829. Part of the Safe and Sound Bridge Program. Reason(s): The project was added to implement the revised Safe and Sound Bridge Program.	\$2,203	No

RSMo 21.795.3(2)

County	Route	Job Number	Current SFY Award Date	Description of Improvement / Location	Estimate	'92 Plan
Vernon	К	1S3009Q	2009	Thin lift overlay from Bus. 71 to County Road 507. *Economic Recovery Project*	\$165	No
			Amendment	Reason(s): This project was made possible due to federal economic recovery bill.		
Vernon	W	1S3009S	2009	Thin lift overlay from Rte. 54 to .9 mile north of Highland. *Economic Recovery Project*	\$138	No
			Amendment	Reason(s): This project was made possible due to federal economic recovery bill.		
Vernon	WW	7B0801F	2009	Bridge rehabilitation on Rte WW over Townsend Slough bridge. Funded by GARVEE. Project involves bridge A0185. Part of the Safe and Sound Bridge Program.	\$549	No
			Amendment	Reason(s): The project was added to implement the revised Safe and Sound Bridge Program.		
Dallas	65	8P2215	2010	Add center turn lane for 1.0 mile north of Route 32. *Economic Recovery Project*	\$1,298	No
				Reason(s): This project was made possible due to federal economic recovery bill.		
Dallas	73	8S0853	2009 Amendment	Construct new two-lane roadway for Rte. 73 relocation from 2.0 miles north of Rte. 32 in Buffalo to Rte. 65. Cost Share project with City of Buffalo providing \$75,000 and Dallas County providing \$270,000 and Cost Share program providing \$528,000. Reason(s): The project was added to implement a cost share/cost participation project.	\$1,560	No

RSMo 21.795.3(2)

County	Route	Job Number	Current SFY Award Date	Description of Improvement / Location	Estimate	'92 Plan
Greene	125	8B0802B	2010	Replace bridge on Rte. 125 over James River. Funded by GARVEE. Project involves bridge X0710. Part of the Safe and Sound Bridge Program. Reason(s): The project was added to implement the revised Safe and Sound Bridge Program.	\$2,725	No
Greene	160	8P2194	2009 Amendment	Geometric improvements and signal at Jackson Street in Willard. Cost participation project with the City of Willard, Willard R-2 School District and Greene County. \$125,439 from Willard. \$295,561 from District. Reason(s): The project was added to implement a cost share/cost participation project.	\$452	No
Greene	266	1S4009B	2009 Amendment	Thin lift overlay from Rte. AB to Farm Road 107 (ARRA funds providing \$90 thousand, \$26 thousand funded by other sources). *Economic Recovery Project* Reason(s): This project was made possible due to federal economic recovery bill.	\$129	No
Greene	44	2l2161Y	2009	On-call preventive maintenance and pavement repair in Greene County. Reason(s): The project was added due to splitting projects.	\$152	No
Greene	44	2l2162O	2010	On-call preventive maintenance and pavement repair in Greene County. Reason(s): This project was added to provide timely repairs as needed for on-call projects and due to splitting projects.	\$152	No

RSMo 21.795.3(2)

County	Route	Job Number	Current SFY Award Date	Description of Improvement / Location	Estimate	'92 Plan
Greene	44	812172	2010	Bridge improvements on interstate bridges over Broadway, Grant and National streets in Springfield. Involves bridges A0444, A0445, A0447. To be let in combination with projects 8I0754 and 8P0881F. Reason(s): The project was added to improve the bridge condition.	\$1,349	No
Greene	44	812198	2012	Pavement treatment from Lawrence County to the Ozarks Transportation Organization boundary near Rte. 60. Reason(s): The project was added to improve the pavement condition.	\$4,733	No
Greene	44	9Q2165C	2010 Amendment	Installation of MoDOT furnished video equipment along I-44 in Greene County. This project is fully funded by the MoDOT Central Office Traffic Operations. Reason(s): This project was added to provide timely information to travelers.	\$324	No
Greene	60	8P0791	2010 Amendment	Interchange improvements at James River Freeway and National Avenue in Springfield. (Suballocated OTO ARRA providing \$4.569 million, \$6.245 million being dunded by others). *Economic Recovery Project* Reason(s): This project was made possible due to federal economic recovery bill. The project was added to implement a cost share/cost participation project.	\$12,403	No
Greene	65	8P0605E	2010 Amendment	Grading, paving to add lanes for divided six-lanes from I-44 to Bus. Rte. 65 (Chestnut Expressway) in Springfield. *Economic Recovery Project* Reason(s): This project was made possible due to federal economic recovery bill.	\$13,078	No

RSMo 21.795.3(2)

County	Route	Job Number	Current SFY Award Date	Description of Improvement / Location	Estimate	'92 Plan
Greene	65	8P2218	2010	Install median guard cable from south of Rte. 60 (James River Freeway) in Springfield to the Finley River bridge in Ozark. To be paid with Section 154 (Open Container Transfer) funding. Reason(s): The project was added due to emerging safety needs.	\$664	No
Greene	65/44 LP	8\$2150	2011	Pedestrian accommodations on Bus. 65/Loop 44 (Glenstone Avenue). Funded by Transportation Enhancement funds allocated by the Ozarks Transportation Organization. Reason(s): The project was added due to pedestrian accommodations and ADA accessibility.	\$244	No
Greene	AB	1S4009C	2009 Amendment	Thin lift overlay from Rte. 160 to Rte. 266. (ARRA providing \$362 thousand, \$16 thousand funded by other sources) *Economic Recovery Project* Reason(s): This project was made possible due to federal economic recovery bill.	\$408	No
Greene	D	8 S 2153	2009 Amendment	Relocate Bedford Avenue intersection to the west to connect with Eastgate Avenue 0.2 mile east of Rte. 65 in Springfield. Cost participation project with Springfield. Reason(s): The project was added to implement a cost share/cost participation project.	\$537	No
Greene	D	8S2195	2010	Hydro demolition and low slump overlay on bridges over the BNSF railway and Pearson Creek east of Springfield. Reason(s): The project was added to improve the bridge condition.	\$1,059	No

RSMo 21.795.3(2)

County	Route	Job Number	Current SFY Award Date	Description of Improvement / Location	Estimate	'92 Plan
Greene	EE	1S3009W	2009 Amendment	Thin lift overlay from Rte. AB to Rte. 160. *Economic Recovery Project* Reason(s): This project was made possible due to federal economic recovery bill.	\$397	No
Greene	Н	1S4009F	2009 Amendment	Thin lift overlay from south of Rte. KK to north of Valley Water Mill Rd. (ARRA providing \$284 thousand, \$196 thousand funded by other sources) *Economic Recovery Project* Reason(s): This project was made possible due to federal economic recovery bill.	\$518	No
Greene	UU	8B0801D	2010	Bridge rehabilitation on Rte. UU over Clear Creek. Funded by GARVEE. Project involves bridge N0471. Part of the Safe and Sound Bridge Program. Reason(s): The project was added to implement the revised Safe and Sound Bridge Program.	\$405	No
Laclede	44	812200	2012	Pavement treatment through the urban limits of Lebanon. Reason(s): The project was added to improve the pavement condition.	\$2,361	No
Laclede	44	812202	2012	Rehabilitate pavement on the westbound lanes between the Gasconade River and Bear Creek. Reason(s): The project was added to improve the pavement condition.	\$977	No

RSMo 21.795.3(2)

County	Route	Job Number	Current SFY Award Date	Description of Improvement / Location	Estimate	'92 Plan
Laclede	А	8B0801E	2010	Bridge rehabilitation on Rte. A over I-44. Funded by GARVEE. Project involves bridge A0599. Part of the Safe and Sound Bridge Program. Reason(s): The project was added to implement the revised Safe and Sound Bridge Program.	\$556	No
Polk	215	1S4009E	2009 Amendment	Thin lift overlay from Rte. 123 to Rte. 13. (ARRA providing \$423 thousand, \$100 thousand funded by other sources) *Economic Recovery Project* Reason(s): This project was made possible due to federal economic recovery bill.	\$564	No
Polk	AA	8B0801B	2009 Amendment	Bridge rehabilitation on Rte. AA over Hominy Creek and Rte. 32 over the Niangua River. Funded by GARVEE. Project involves bridges A2008 and L0339. Part of the Safe and Sound Bridge Program. Reason(s): The project was added to implement the revised Safe and Sound Bridge Program.	\$1,201	No
Polk	Н	3\$2009O	2009 Amendment	Pavement and shoulder improvements from Rte. 32 to Rte. WW. (ARRA providing \$2.057 million, \$720 thousand funded by other sources). *Economic Recovery Project* Reason(s): This project was made possible due to federal economic recovery bill.	\$2,973	No
Polk	Т	8B0801C	2011	Bridge rehabilitation on Rte. T over Bear Creek and Rte. 123 over Little Sac River. Funded by GARVEE. Project involves bridges A2009 and A2081. Part of the Safe and Sound Bridge Program. Reason(s): The project was added to implement the revised Safe and Sound Bridge Program.	\$2,585	No

RSMo 21.795.3(2)

County	Route	Job Number	Current SFY Award Date	Description of Improvement / Location	Estimate	'92 Plan
Stone	265	1S4009D	2009	Thin lift overlay from Rte. 76 to Rte. 165. *Economic Recovery Project*	\$364	No
			Amendment	Reason(s): This project was made possible due to federal economic recovery bill.		
Taney	65	8P0798B	2009	Demolish structure(s) on existing right-of-way at Rte. 248 interchange in Branson. Funding from unprogrammed SFY 2009 district balance. Reason(s):	\$50	No
			Amendment	The project was added to demolish structure in advance of construction.		
Taney	76	8P0799	2010 Amendment	Construct roundabout and new bridge over Lake Taneycomo. To be let in combination with 8P0764. *Economic Recovery Project*. Reason(s): This project was made possible due to federal economic recovery bill.	\$12,847	No
Taney	76	8P2216	2010	Pedestrian accommodations on Rte. 76 in Branson. Funded by District 8 non-metropolitan Transportation Enhancement funds. Reason(s): The project was added due to pedestrian accommodations and ADA accessibility.	\$265	No
Taney	76	8S2149	2010 Amendment	ADA Sidewalk improvements from Roark Valley Road to Gretna (Branson). *Economic Recovery Project* Reason(s): This project was made possible due to federal economic recovery bill.	\$1,197	No

RSMo 21.795.3(2)

County	Route	Job Number	Current SFY Award Date	Description of Improvement / Location	Estimate	'92 Plan
Taney	ВВ	8L1000B	2010	Thin pavement treatment from Bus. 65 in Hollister to end of route.	\$264	No
				Reason(s):		
				The project was added to improve the pavement and due to splitting projects.		
Taney	F	8L1000C	2010	Thin pavement treatment from east of Rte. 65 to Rte. 160 near Walnut Shade.	\$352	No
				Reason(s):		
				The project was added to improve the pavement and due to splitting projects.		
Various	Various	8P1979	2010	Milling rumble strips in the edgeline on various major routes in rural District 8. Funded by MoDOT Operations.	\$676	No
				Reason(s):		
				The project was added due to emerging safety needs.		
Various	Various	8P1979B	2010	Milling rumble strips in the edgelines on various major routes in urban District 8. Funded by MoDOT Operations.	\$234	No
				Reason(s):		
				The project was added due to emerging safety needs.		
Various	Various	8P2205	2010	Deck repairs on various bridges throughout the Ozarks Transportation Organization area.	\$1,016	No
				Reason(s):		
				The project was added to improve the bridge condition.		

RSMo 21.795.3(2)

County	Route	Job Number	Current SFY Award Date	Description of Improvement / Location	Estimate	'92 Plan
Various	Various	8P2208	2013	SFY 2013 on-call work zone enforcement in the Ozarks Transportation Organization area. Reason(s):	\$39	No
				The project was added to provide for safer work zones in District 8.		
Various	Various	8P2209	2013	SFY 2013 on-call work zone enforcement in non-metropolitan District 8.	\$19	No
				Reason(s): The project was added to provide for safer work zones in District 8.		
Various	Various	8P2210	2014	SFY 2014 on-call work zone enforcement in the Ozarks Transportation Organization area.	\$30	No
				Reason(s): The project was added to provide for safer work zones in District 8.		
Various	Various	8P2211	2014	SFY 2014 on-call work zone enforcement in non-metropolitan District 8.	\$20	No
				Reason(s): The project was added to provide for safer work zones in District 8.		
Various	Various	8Q0830D	2010 Let By Others	Installation of Phase I Intelligent Transportation System on various Rtes. in the Springfield Area. To be let by City of Springfield. Project involves Federal ITS projects ITS-0329(801) and ITS-0429(801). Reason(s): The project was added due to splitting projects and due to Intelligent Transportation System operations.	\$888	No

RSMo 21.795.3(2)

County	Route	Job Number	Current SFY Award Date	Description of Improvement / Location	Estimate	'92 Plan
Various	Various	8Q2212	2014	SFY 2014 operations and maintenance of OzarksTraffic intelligent transportation system throughout the Ozarks Transportation Organization Area. Reason(s): The project was added due to Intelligent Transportation System operations.	\$664	No
Webster	44	2l2162P	2010	On-call preventive maintenance and pavement repair in Webster and Laclede Counties. Reason(s): This project was added to provide timely repairs as needed for on-call projects and due to splitting projects.	\$271	No
Webster	60 OR	8P2206	2010 Amendment	Thin pavement treatment on Rte. 60 outer roads, Burlington and Blue Bird Lane, 3 miles east of Fordland. Funded by District STIP funds. Reason(s): The project was added to improve the pavement condition.	\$110	No
Webster	A	8L1000D	2010	Thin pavement treatment from south of Rte. 38 in Marshfield to Rte. FF. Reason(s): The project was added to improve the pavement and due to splitting projects.	\$498	No
Webster	В	1\$3009Z	2009 Amendment	Thin lift overlay from Rte. AD to Bus. Rte. 60 (ARRA providing \$220 thousand, \$64 thousand funded by other sources). *Economic Recovery Project* Reason(s): This project was made possible due to federal economic recovery bill.	\$308	No

RSMo 21.795.3(2)

County	Route	Job Number	Current SFY Award Date	Description of Improvement / Location	Estimate	'92 Plan
Webster	К	1S3009Y	2009 Amendment	Thin lift overlay from Rte. 60 to south of railroad (ARRA providing \$47 thousand, \$32 thousand funded by other sources). *Economic Recovery Project* Reason(s): This project was made possible due to federal economic recovery bill.	\$87	No
Webster	PP	1S3009X	2009 Amendment	Thin lift overlay from Rte. 60 to 1.0 mile west of Rte. FF. (ARRA providing \$69 thousand, \$29 thousand funded by other sources). *Economic Recovery Project* Reason(s): This project was made possible due to federal economic recovery bill.	\$108	No
Carter	60	9S2194	2010	ADA sidewalk improvements on Bus. 60 from Oliver Street to Alexander Street in Van Buren, MO. *Economic Recovery Project-Enhancement* Reason(s): This project was made possible due to federal economic recovery bill.	\$98	No
Carter	J	9\$2176	2009 Amendment	Resurface from Rte. 60 to Rte. K (ARRA providing \$365 thousand through Forest Highway Funds, \$45 thousand funded by other sources). *Economic Recovery Project* Reason(s): This project was made possible due to federal economic recovery bill.	\$435	No
Crawford	19	9P2189	2012	Resurface from I-44 to Rte. PP. Reason(s): The project was added to improve the pavement condition.	\$638	No

RSMo 21.795.3(2)

County	Route	Job Number	Current SFY Award Date	Description of Improvement / Location	Estimate	'92 Plan
Crawford	44	912168	2009 Amendment	Pavement rehabilitation on westbound lanes from 0.6 mile west of Rte. H to Phelps County line. *Economic Recovery Project* Reason(s): This project was made possible due to federal economic recovery bill.	\$1,030	No
Crawford	М	9B0801B	2009 Amendment	Bridge rehabilitation on Rte. M over the Meramec River and Rte. 185 over Indian Creek. Funded by GARVEE. Project involves bridges X0758 and A0763. Part of the Safe and Sound Bridge Program. Reason(s): The project was added to implement the revised Safe and Sound Bridge Program.	\$1,403	No
Dent	19	9P2172	2009 Amendment	Asphalt overlay of Rte. 19 (near and through Salem) from Rte. 68 to Rte. B. This project is part of District's Minor Road Program utilizing funds to be transferred from District Operations budget. Reason(s): The project was added to improve the pavement condition.	\$405	No
Howell	17	1S4009I	2009 Amendment	Thin lift overlay from Rte. 60 in Mt. View to Rte. 160. *Economic Recovery Project* Reason(s): This project was made possible due to federal economic recovery bill.	\$1,083	No
Howell	17	9B0801C	2009 Amendment	Bridge rehabilitation on Rte. 17 over the Eleven Point River and the Harrison bridge on Rte. O. Funded by GARVEE. Project involves bridges A0509 and R0244. Part of the Safe and Sound Bridge Program. Reason(s): The project was added to implement the revised Safe and Sound Bridge Program.	\$1,183	No

RSMo 21.795.3(2)

County	Route	Job Number	Current SFY Award Date	Description of Improvement / Location	Estimate	'92 Plan
Howell	17	9P2158B	2011	Resurface from Rte. 63 South to the Arkansas State line. Reason(s): The project was added to improve the pavement and due to splitting projects.	\$1,104	No
Howell	60	9P2185	2010	Resurface from 0.1 mile east of CRD 1550 to Rte. NN. Reason(s): This project was added to provide preventive maintenance and to extend life of the pavement.	\$923	No
Howell	60	9P2192	2013	Resurface westbound lanes from the Rte. 60/Bus. 60 Ramp to the Texas County line. Reason(s): The project was added to improve the pavement condition.	\$2,607	No
Howell	63	9P2170	2009 Amendment	Asphalt overlay of Bus. 63 (Willow Springs) from south of Rte. 60/63 North to north of Rte. 60/63 South. This project is part of District's Minor Road Program utilizing funds to be transferred from District Operations budget. Reason(s): The project was added to improve the pavement condition.	\$283	No
Howell	63	9P2177	2012	Capacity improvements to complete four-lane undivided roadway from Rte. 160 to Bus. 63 South. Reason(s): The project was added to improve capacity.	\$7,369	No

RSMo 21.795.3(2)

County	Route	Job Number	Current SFY Award Date	Description of Improvement / Location	Estimate	'92 Plan
Howell	BUS 63	9P2175	2009 Amendment	Asphalt mill and fill from Rte. 63 North to Broadway in West Plains. *Economic Recovery Project* Reason(s): This project was made possible due to federal economic recovery bill.	\$539	No
Iron	21	9P2158D	2011	Resurface from Rte. N to Rte. E. Reason(s): The project was added to improve the pavement and due to splitting projects.	\$2,717	No
Iron	21	9P2173	2009 Amendment	Asphalt overlay of Rte. 21 from Rte. E to Rte. 49. This project is part of District's Minor Road Program utilizing funds to be transferred from District Operations budget. Reason(s): The project was added to improve the pavement condition.	\$485	No
Iron	221	9B0801G	2013	Bridge rehabilitation over Branch Knob Creek. Funded by GARVEE. Project involves bridge P0457. Part of the Safe and Sound Bridge Program. Reason(s): The project was added to implement the revised Safe and Sound Bridge Program.	\$619	No
Iron	32	9P2158C	2011	Resurface from Rte. KK to Rte. 21. Reason(s): The project was added to improve the pavement condition and due to splitting projects.	\$1,696	No

RSMo 21.795.3(2)

County	Route	Job Number	Current SFY Award Date	Description of Improvement / Location	Estimate	'92 Plan
Iron	М	9\$2193	2010	ADA sidewalk improvements on Rte. M from Shepherd Mountain Road to Burnett Street in Ironton, MO. *Economic Recovery Project-Local Enhancement* Reason(s): This project was made possible due to federal economic recovery bill.	\$113	No
Iron/Reynolds	KK/TT	9S0609	2009 Amendment	Asphalt overlay from Rte. 32 to Rte. TT (on Rte. KK) and from Rte. KK to Rte. 72 (on Rte. TT). Funding from Forest Highway Funding. Reason(s): The project was added to improve the pavement condition.	\$1,094	No
Oregon	63	9P2180	2012	Resurface from Rte. 19 South to the Arkansas state line (southbound and northbound lanes). Reason(s): The project was added to improve the pavement condition.	\$1,687	No
Oregon	E	9B0801F	2009 Amendment	Bridge rehabilitation on Rte. E over Louse Creek and Rte. W over Brazil Creek. Funded by GARVEE. Project involves bridges T0497 and R0444. Part of the Safe and Sound Bridge Program. Reason(s): The project was added to implement the revised Safe and Sound Bridge Program.	\$1,154	No
Phelps	44	2l2162R	2010	On-call pavement repair from Rte. 63 in Phelps County to Rte. 30 in Franklin County. Reason(s): This project was added to provide timely repairs as needed for on-call projects and due to splitting projects.	\$423	No

RSMo 21.795.3(2)

County	Route	Job Number	Current SFY Award Date	Description of Improvement / Location	Estimate	'92 Plan
Phelps	44	912166	2009 Amendment	Major pavement rehabilitation/reconstruction on westbound lanes from Business Loop 44 (Rolla) to Sugartree Road Interchange. *Economic Recovery Project* Reason(s): This project was made possible due to federal economic recovery bill.	\$13,582	No
Phelps	63	9P2190	2012	Resurface from Maries County line to north of I-44. Reason(s): The project was added to improve the pavement condition.	\$2,832	No
Phelps	8	9P2182	2012	Resurface from I-44 to Rte. 68 in St. James. Reason(s): This project was added to provide preventive maintenance and to extend life of the pavement.	\$1,018	No
Phelps	E	9S2174	2009 Amendment	Asphalt overlay on Rte. E from Rte. HH to north of I-44 (Rolla). This project is part of District's Minor Road Program utilizing funds to be transferred from District Operations budget. Reason(s): The project was added to improve the pavement condition.	\$71	No
Phelps	К	9B0801D	2009 Amendment	Bridge rehabilitation on Rte. K over Spring Creek and Rte. M over Corn Creek. Funded by GARVEE. Project involves bridges A0524 and A1879. Part of the Safe and Sound Bridge Program. Reason(s): The project was added to implement the revised Safe and Sound Bridge Program.	\$1,049	No

RSMo 21.795.3(2)

County	Route	Job Number	Current SFY Award Date	Description of Improvement / Location	Estimate	'92 Plan
Phelps	KK	9S2191	2010	Resurface from Rte. 8 to Rte. ZZ. Reason(s):	\$286	No
				The project was added to improve the pavement condition.		
Pulaski	17	9P2169	2009	Asphalt overlay on Rte. 17 from north of Miller County Line to Bus. Loop 44. This project is part of District's Minor Road Program utilizing funds to be transferred from District Operations budget. Reason(s):	\$731	No
			Amendment	The project was added to improve the pavement condition.		
Pulaski	44	2l2162Q	2010	On-call pavement repair from Laclede County to Rte. 63 in Phelps County. Reason(s):	\$423	No
				This project was added to provide timely repairs as needed for on-call projects and due to splitting projects.		
Pulaski	44 LP	9P2178	2009	Asphalt mill and fill from SP 44 to Rte. H/I-44 in St. Robert/Waynesville. *Economic Recovery Project*	\$1,332	No
			Amendment	Reason(s): This project was made possible due to federal economic recovery bill.		
Ripley	142	1S4009H	2009	Thin lift overlay from Rte. V west of Doniphan to Rte. 160 in Doniphan. *Economic Recovery Project*	\$811	No
			Amendment	Reason(s): This project was made possible due to federal economic recovery bill.		

RSMo 21.795.3(2)

County	Route	Job Number	Current SFY Award Date	Description of Improvement / Location	Estimate	'92 Plan
Shannon	60	9P2197	2010	Resurface from Rte. M in Shannon County to Rte. C in Carter County.	\$3,658	No
				Reason(s):		
				The project was added to improve pavement.		
Texas	17	1S4009G	2009	Thin lift overlay from Rte. 106 in Summersville to Rte. 60 in Mt. View. *Economic Recovery Project*	\$649	No
				Reason(s):		
			Amendment	This project was made possible due to federal economic recovery bill.		
Texas	32	9P2158E	2011	Resurface from Rte. 63 to Rte. 72.	\$1,363	No
				Reason(s):		
				This project was added to provide preventive maintenance and to extend life of the pavement and due to splitting projects.		
Texas	60	9B0801I	2010	Bridge rehabilitation over Beeler Creek. Funded by GARVEE. Project involves bridge A2536. Part of the Safe and Sound Bridge Program.	\$571	No
				Reason(s):		
				The project was added to implement the revised Safe and Sound Bridge Program.		
Texas	60 BUS	9P2171	2009	Asphalt overlay of Bus. 60 (Cabool) from east of Rte. 181 to Rte. 63. This project is part of District's Minor Road Program utilizing funds to be transferred from District Operations budget.	\$113	No
			Amendment	Reason(s): The project was added to improve the pavement condition.		

RSMo 21.795.3(2)

County	Route	Job Number	Current SFY Award Date	Description of Improvement / Location	Estimate	'92 Plan
Texas	63	9B0801H	2010	Bridge rehabilitation over Bender Creek and Arthur Creek. Funded by GARVEE. Project involves bridges A0671 and A0672. Part of the Safe and Sound Bridge Program. Reason(s): The project was added to implement the revised Safe and Sound Bridge Program.	\$2,437	No
Various	44	912179	2010	Guardrail protection of Dynamic Message Signs on I-44 from Oklahoma state line to St. Louis metro area. This is a statewide project utilizing Open Container Penalty Funds. Reason(s): The project was added due to emerging safety needs.	\$336	No
Various	44	9Q2165	2010 Amendment	Installation of MoDOT furnished video equipment along I-44 from Oklahoma State Line to Franklin Co., excluding Greene Co. Funded by MoDOT Central Office Traffic Operations. Reason(s): This project was added to provide timely information to travelers.	\$1,427	No
Various	СС	9\$0610	2010	Resurface from Rte. 181 (Dora) to Rte. 63 (West Plains). Pavement Treatment utilizing Forest Highway Funds. Reason(s): This project was added to provide preventive maintenance and to extend life of the pavement.	\$1,233	No
Various	Various	9P1979	2010	Milling rumble strips in the edgelines on various major routes in District 9. Funded by MoDOT Operations. Reason(s): The project was added due to emerging safety needs.	\$63	No

RSMo 21.795.3(2)

County	Route	Job Number	Current SFY Award Date	Description of Improvement / Location	Estimate	'92 Plan
Washington	21	3S2009P	2009 Amendment	Pavement improvements from 1.7 miles south of Rte. 8 in Potosi to Rte. N in Iron County. *Economic Recovery Project* Reason(s): This project was made possible due to federal economic recovery bill.	\$2,908	No
Washington	U	9B0801E	2009 Amendment	Bridge rehabilitation on Rte. U over Big River. Funded by GARVEE. Project involves bridge A0460. Part of the Safe and Sound Bridge Program. Reason(s): The project was added to implement the revised Safe and Sound Bridge Program.	\$1,066	No
Bollinger	34	0P0922	2012	Grading, paving, drainage and build bridge 0.6 mile west of Rte. ZZ at Glen Allen to 1 mile east of Rte. ZZ. Reason(s): The project was added to provide a new bridge.	\$4,071	No
Butler	142	1S4009M	2009 Amendment	Thin lift overlay from Rte. WW in Poplar Bluff to Rte. 158. *Economic Recovery Project* Reason(s): This project was made possible due to federal economic recovery bill.	\$356	No
Butler	М	1S4009L	2009 Amendment	Thin lift overlay from County Road 462 to Rte. 67. *Economic Recovery Project* Reason(s): This project was made possible due to federal economic recovery bill.	\$472	No

RSMo 21.795.3(2)

County	Route	Job Number	Current SFY Award Date	Description of Improvement / Location	Estimate	'92 Plan
Butler	π	0B0801B	2009 Amendment	Bridge rehabilitation on Rte. TT over Ten Mile Creek. Funded by GARVEE. Project involves bridge N0762. Part of the Safe and Sound Bridge Program. Reason(s): The project was added to implement the revised Safe and Sound Bridge Program.	\$488	No
Cape Girardeau	55	0P2161D	2009	Guardcable repair from Rte. E to I-57. Reason(s): The project was added due to splitting projects.	\$28	No
Cape Girardeau	К	0S2184	2009 Amendment	Rehabilitate pavement surface from Rte. I-55 to Kingshighway in Cape Girardeau. *Economic Recovery Project* Reason(s): This project was made possible due to federal economic recovery bill.	\$493	No
Cape Girardeau	SEMO Regional Port	0W0001	2010 Let By Others Amendment	Construction of high water rail line that will allow port rail to operate during high water events. *Economic Recovery Project* Reason(s): This project was made possible due to federal economic recovery bill.	\$1,100	No
Cape Girardeau	W	0P2183	2010 Amendment	Resurface and improve shoulders from LaSalle Ave. to Lexington Ave. *Economic Recovery Project* Reason(s): This project was made possible due to federal economic recovery bill.	\$2,420	No

RSMo 21.795.3(2)

County	Route	Job Number	Current SFY Award Date	Description of Improvement / Location	Estimate	'92 Plan
Madison	67	0P2186	2010	Pavement replacement to improve vertical clearance under Rte. 67/72 bridge. Reason(s): The project was added to improve vertical clearance of bridge.	\$784	No
Mississippi	62	0S2189	2011	Rehabilitate existing pavement from Marshall Street to I-57 in Charleston. Reason(s): The project was added to improve the pavement condition.	\$1,395	No
Mississippi	62	1S4009N	2009 Amendment	Thin lift overlay from Rte. B in Bertrand to the City of Charleston. *Economic Recovery Project* Reason(s): This project was made possible due to federal economic recovery bill.	\$367	No
Mississippi	UU	0B0801I	2010	Bridge rehabilitation on Rte. UU over I-57. Funded by GARVEE. Project involves bridge A0465. Part of the Safe and Sound Bridge Program. Reason(s): The project was added to implement the revised Safe and Sound Bridge Program.	\$626	No
New Madrid	EE	0S2190	2010	Remove guardrail and shape shoulders at Marston. Reason(s): The project was added to improve traffic flow and maintenance needs.	\$344	No

RSMo 21.795.3(2)

County	Route	Job Number	Current SFY Award Date	Description of Improvement / Location	Estimate	'92 Plan
New Madrid	New Madrid Regional Port	0W0002	2010 Let By Others Amendment	Rail extension, switch, crossings and siding for new tenant. *Economic Recovery Project* Reason(s): This project was made possible due to federal economic recovery bill.	\$728	No
New Madrid	W	0B0801G	2009 Amendment	Bridge rehabilitation on Rte. W over Lit River Ditch, on Rte. EE over Lit River Ditch #29, on Rte W over Drain Ditch #45 and Rte. B over Little Muddy Creek. Funded by GARVEE. Project involves bridges N0372, N0413, A0160, and T0663. Part of SAS Bridge. Reason(s): The project was added to implement the revised Safe and Sound Bridge Program.	\$2,374	No
Pemiscot	164	1S4009P	2009 Amendment	Thin lift overlay from Rte. D to Rte. DD. *Economic Recovery Project* Reason(s): This project was made possible due to federal economic recovery bill.	\$126	No
Pemiscot	337/D	0S0742	2010 Amendment	Grading and paving from Rte. I-155 to Rte. 84. Paving of County Road 337 to provide a more direct access to the Pemiscot County Port Authority. Funding from Delta Regional Authority. CRD 337 will become a MoDOT route. Reason(s): This project was added to improve port access.	\$2,242	No
Pemiscot	55	012171	2009 Amendment	Pavement rehabilitation of northbound lanes from the Arkansas state line to I-155. *Economic Recovery Project* Reason(s): This project was made possible due to federal economic recovery bill.	\$16,270	No

RSMo 21.795.3(2)

County	Route	Job Number	Current SFY Award Date	Description of Improvement / Location	Estimate	'92 Plan
Pemiscot	55	012173	2009 Amendment	Pavement rehabilitation of north and south bound lanes from Rte. 84 to Scott County. *Economic Recovery Project* Reason(s): This project was made possible due to federal economic recovery bill.	\$18,550	No
Pemiscot	55	012188	2011	erchange lighting at Routes O, E, U, and A. ason(s): e project was added due to emerging safety needs.		No
Pemiscot	D	1S4009O	2009 Amendment	Thin lift overlay from Rte. U to Rte. 164. *Economic Recovery Project* Reason(s): This project was made possible due to federal economic recovery bill.	\$438	No
Pemiscot	DD	1S4009Q	2009 Amendment	Thin lift overlay from Rte. 164 to the Arkansas State line. *Economic Recovery Project* Reason(s): This project was made possible due to federal economic recovery bill.	\$552	No
Perry	51	0B0801H	2010	Bridge rehabilitation over Bois Brule Creek. Funded by GARVEE. Project involves bridge G0823. Part of the Safe and Sound Bridge Program. Reason(s): The project was added to implement the revised Safe and Sound Bridge Program.	\$916	No

RSMo 21.795.3(2)

County	Route	Job Number	Current SFY Award Date	Description of Improvement / Location	Estimate	'92 Plan
Perry	51	3S2009Q	2009	Pavement improvements from I-55 to Rte. 72. *Economic Recovery Project*	\$1,858	No
			Amendment	Reason(s): This project was made possible due to federal economic recovery bill.		
Perry	55	012176	2012	Pavement rehabilitation of north and south bound lanes of Route I-55 from Perryville to Benton.	\$18,146	No
				Reason(s): The project was added to improve the pavement condition.		
Perry	N	0B0801F	2009 Amendment	Bridge rehabilitation on Rte N over Goose Creek, Rte. BB over Main Drainage Ditch, Rte. AE over Drain Ditch #14. Funded by GARVEE. Project involves bridges R0087, N0405 and N0579. Part of the Safe and Sound Bridge Program. Reason(s): The project was added to implement the revised Safe and Sound Bridge Program.	\$1,010	No
Scott	55	0P2161C	2009	Guardrail repair on I-55 from I-57 to the Arkansas State line and all of I-155. Reason(s): The project was added due to splitting projects.	\$28	No
Scott	55	2l2161X	2009	On-call preventive maintenance and pavement repair (asphalt only) from Rte. 60 in Scott County to the Arkansas State line and all of I-155. Reason(s): The project was added due to splitting projects.	\$315	No

RSMo 21.795.3(2)

County	Route	Job Number	Current SFY Award Date	Description of Improvement / Location	Estimate	'92 Plan
Scott	55	2I2162U	2010	On-call preventive maintenance and pavement repair (concrete only) from Rte. 60 in Scott County to the Arkansas state line and all of I-155. Reason(s): This project was added to provide timely repairs as needed for on-call projects and due to splitting projects.	\$316	No
Scott	55	2I2162V	2010	On-call preventive maintenance and pavement repair (asphalt only) from Rte. 60 in Scott County to the Arkansas State line and all of I-155. Reason(s): This project was added to provide timely repairs as needed for on-call projects and due to splitting projects.	\$316	No
Scott	55 OR	010943	2010	Construct outer road connection from Rte. K in Scott City north to existing outer road south of Rte. AB. SAFTEA-LU earmark MO170 for \$5 million. Reason(s): The project was added to improve traffic flow.	\$5,844	No
Scott	61	0P2170	2009 Amendment	Widen & resurfacing to construct left turn lane near Rte. HH/ZZ. Cost share project with City of Sikeston and Scott County. Initial funding from Delta Regional Authority, STIP funds, City of Sikeston, and local funds. Payback \$151,000 CS program 0P2170Z. Reason(s): The project was added to implement a cost share/cost participation project.	\$433	No
Scott	61	0P2170Z	2012 Amendment	Future payback from the cost share program to the City of Sikeston and Scott County for the acceleration of 0P2170. Initial funding from Delta Regional Authority, STP, and Sikeston. Reason(s): The project was added to allow payback for an accelerated cost share project.	\$151	No

RSMo 21.795.3(2)

County	Route	Job Number	Current SFY Award Date	Description of Improvement / Location	Estimate	'92 Plan
Scott	К	0S2169	2009 Amendment	Adding turn lanes at Rte. K/M/I-55 interchange in Scott City. Funding provided by Scott City and federal earmark. Reason(s): The project was added to implement a cost share/cost participation project.	\$447	No
St. Francois	221	0S0880	2011	tridge deck replacement over Rte. 67 1.7 miles south of Rte. 32. Project involves bridge A0281. Reason(s): the project was added to improve the bridge condition.		No
St. Francois	47	1S4009J	2009 Amendment	Thin lift overlay from the Washington County line to the City of Bonne Terre. *Economic Recovery Project* Reason(s): This project was made possible due to federal economic recovery bill.	\$261	No
St. Francois	47	1S4009K	2009 Amendment	Thin lift overlay from City of Bonne Terre to Rte. 67. *Economic Recovery Project* Reason(s): This project was made possible due to federal economic recovery bill.		No
St. Francois	67	0B0801D	2009 Amendment	Bridge rehabilitation on Rte. 67 over Big River and over St. Francis River, Rte. O over Koen Creek, and Rte F over Wolf Creek. Funded by GARVEE. Project involves bridges L0645, A0258, A2276, and A0841. Part of the Safe and Sound Bridge Program. Reason(s): The project was added to implement the revised Safe and Sound Bridge Program.	\$4,224	No

RSMo 21.795.3(2)

County	Route	Job Number	Current SFY Award Date	Description of Improvement / Location	Estimate	'92 Plan
St. Francois	67	0P2159	2011	Roundabout installations at interchange of Rtes. 67, 221, and W in Farmington.	\$2,847	No
				Reason(s):		
				The project was added due to emerging safety needs.		
St. Francois	67	0P2161E	2009	Guardrail and guardcable repair from the Jefferson County line to Rte. E in Madison County.	\$28	No
				Reason(s):		
				The project was added due to splitting projects.		
St. Francois	67	0S2185	2010	Construct east outer road from Northwood Drive in Bonne Terre to Hedgeapple Road. Remove median crossing and at-grade access at Hedgeapple Road to improve safety.	\$1,617	No
				Reason(s):		
				The project was added due to emerging safety needs.		
St. Francois	8	0B0801C	2010	Bridge rehabilitation on Rte. 8 over Big River. Funded by GARVEE. Project involves bridge L0216. Part of the Safe and Sound Bridge Program.	\$1,559	No
				Reason(s):		
			Amendment	The project was added to implement the revised Safe and Sound Bridge Program.		
St. Francois	W	0S2182	2014	Pavement treatment and construct new traffic signals at Route W and Black Knight Drive, and from Westmount Dr. to Rte. 32 in the City of Farmington. City of Farmington is providing \$250,000.	\$1,695	No
				Reason(s):		
				The project was added to implement a cost share/cost participation project.		

RSMo 21.795.3(2)

County	Route	Job Number	Current SFY Award Date	Description of Improvement / Location		'92 Plan
Ste. Genevieve	55	012187	2010	Interchange lighting at Routes N, O, Y, and OO.	\$587	No
				Reason(s):		
				The project was added due to emerging safety needs.		
Ste. Genevieve	55	0P2161B	2009	Guardrail repair on I-55 from Rte. 32 to I-57 and all of I-57.	\$28	No
				Reason(s):		
				The project was added due to splitting projects.		
Ste. Genevieve	55	2l2162S	2010	On-call preventive maintenance and pavement repair (concrete only) from Rte. 32 in Ste. Genevieve County to Rte. 60 in Scott County, also all of I-57 in Mississippi County.	\$316	No
				Reason(s):		
				This project was added to provide timely repairs as needed for on-call projects and due to splitting projects.		
Ste. Genevieve	55	2l2162T	2010	On-call preventive maintenance and pavement repair (asphalt only) from Rte. 32 in Ste. Genevieve county to Rte. 60 in Scott County, also all of I-57 in Mississippi County.	\$316	No
				Reason(s):		
				This project was added to provide timely repairs as needed for on-call projects and due to splitting projects.		
Ste. Genevieve	В	0S2198	2010	Bridge replacement, asphalt overlay, widening, and shoulders from Rte. 32 to Coffman. *Economic Recovery Project*	\$4,285	No
				Reason(s):		
				This project was made possible due to federal economic recovery bill.		

RSMo 21.795.3(2)

County	Route	Job Number	Current SFY Award Date	Description of Improvement / Location	Estimate	'92 Plan
Ste. Genevieve	н	1S4009R	2009 Amendment	Thin lift overlay from Rte. 51 to Rte. 61. *Economic Recovery Project* Reason(s): This project was made possible due to federal economic recovery bill.	\$429	No
Ste. Genevieve	N	0B0801E	2009 Amendment	ridge rehabilitation on Rte. N over Saline Creek and Rte. 177 over Indian Creek. Funded by GARVEE. roject involves bridges N0849 and A0764. Part of the Safe and Sound Bridge Program. eason(s): ne project was added to implement the revised Safe and Sound Bridge Program.		No
Ste. Genevieve	New Bourbon Regional Port	0W0003	2010 Let By Others Amendment	Dock and dolphin construction, site development. *Economic Recovery Project* Reason(s): This project was made possible due to federal economic recovery bill.	\$1,433	No
Stoddard	N	0B0801J	2010	Bridge rehabilitation on Rte. N over Castor River. Funded by GARVEE. Project involves bridge N0382. Part of the Safe and Sound Bridge Program. Reason(s): The project was added to implement the revised Safe and Sound Bridge Program.		No
Stoddard	Y	0\$0963Z	2012	Payback from the Cost Share program to Stoddard County for the acceleration of 0S0963. Reason(s): The project was added to allow payback for an accelerated cost share project.	\$890	No

RSMo 21.795.3(2)

County	Route	Job Number	Current SFY Award Date	Description of Improvement / Location	Estimate	'92 Plan
Various	Various	0P1979	2010 Amendment	Milling and rumble strips in the edgelines of various major routes in various counties in District 10. Funded by Open Container Funds. Reason(s): The project was added due to emerging safety needs.		No
Various	Various	0Q2168	2010 Amendment	Dynamic message signs and closed-circuit TV on I-57 and Rte. 60. \$800,000 from Delta Region Transportation Development Program for the Rural Sagety Innovation Program. \$200,000 from Traffic Dividion. Reason(s): The project was added to improve traveler information.	\$1,089	No
Wayne	34	0P0876	2010 Amendment	Grading, paving, drainage and resurfacing of Rte. 34 from Piedmont to Rte. 67. *Economic Recovery Project* Reason(s): This project was made possible due to federal economic recovery bill.	\$18,254	No

RSMo 21.795.3(2)

(Dollars in Thousands)

County	Route	Job Number	Current SFY Award Date	Description of Improvement / Location	Estimate	'92 Plan

Count of Projects: 533 \$1,786,520

Count of Amendments: 236

Estimate: This field contains the current estimate for the project consisting of CN-EST + CN_ENGTOT (CONTIG+ENG) +RW_EST + PRE_ENG+ UTILITIES + NONCONTR.

T:\Planning\OTPM\Reports\Accountabiliy\2009\Projects Added 2009.mdb

Query: qry Projects Added 2010-2014 STIP; Report: Rpt Projects added to 2010-2014 STIP; Table: Final Projects Added for SFY 2009; Reasons: T\planning\stap\data\reasons.dbf;

Criteria: Adv_Const <>'P' (Payback); CurrentSFY: between 2009 and 2015

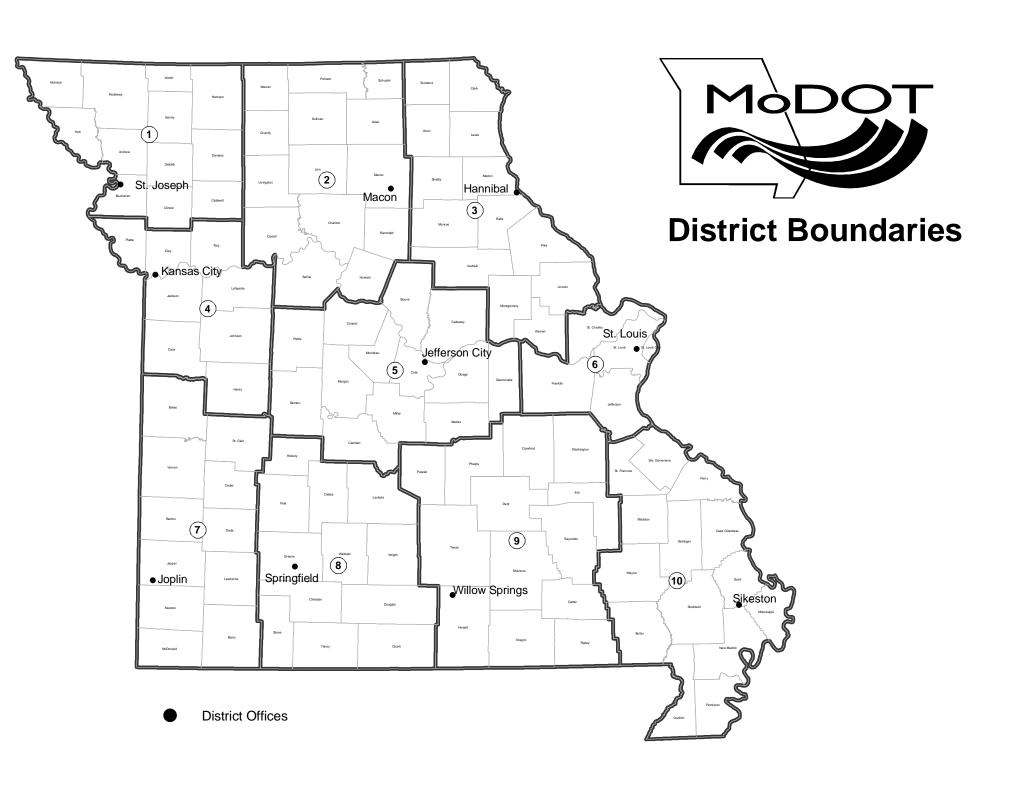
Highway and Bridge Construction Schedule RSMo 21.795.3(3)

Introduction

The information in this section is in accordance with the highlighted portion in the following section of the reporting statute. "(3) The proposed allocation and expenditure of moneys and the proposed work plan for the current fiscal year, at least the next four years, and for any period of time expressed in any public transportation plan approved by either the general assembly or by the voters of Missouri. This proposed allocation and expenditure of moneys shall include the amounts of proposed allocation and expenditure of moneys in each of the categories listed in subdivision (1) of this subsection; ..." Section 21.795.3(3), RSMo Supp. 2002 (L. 2003 TAFP HB 668) (emphasis added).

MoDOT has proposed a specific plan for highway construction covering the next five years. The plan relies only on currently anticipated revenues, and it specifies projects assumed to be placed under contract or authorized for right-of-way acquisition in the state fiscal years 2010 through 2014. As each year of the plan is completed, a new year is added. This plan also includes other modes of transportation.

The 2010–2014 STIP incorporates new projects in 2014. This happens each year – as one year of projects is completed, another year is added. The construction schedule identifies all projects located on the state system.



Missouri Department of Transportation Contact Information

Central Office

Pete K. Rahn, Director

P.O. Box 270

Jefferson City, MO 65102

Tel.: 1-888-ASK-MODOT

Fax: 573-751-6555

www.modot.org

Transportation Planning

Machelle Watkins, Trans. Planning Director Beth Wright, District Engineer

P.O. Box 270

Jefferson City, MO 65102

Tel.: 573-526-1374

Fax: 573-526-8052

District 1, Northwest Area

Don Wichern, District Engineer

3602 North Belt Highway

St. Joseph, MO 64506-1399

Tel.: 816-387-2350

Fax: 816-387-2359

District 2, North Central Area

Dan Niec, District Engineer

902 N. Missouri St.

P.O. Box 8

Macon, MO 63552

Tel.: 660-385-3176

Fax: 660-385-4195

District 3, Northeast Area

Paula Gough, District Engineer

1711 South Hwy 61

P.O. Box 1067

Hannibal, MO 63401

Tel.: 573-248-2490

Fax: 573-248-2497

District 4, Kansas City Area

600 Northeast Colbern Road

Lee's Summit, MO 64086

Tel.: 816-622-6500 Fax: 816-622-0699

District 5, Central Area

Roger Schwartze, District Engineer

1511 Missouri Boulevard

P.O. Box 718

Jefferson City, MO 65102

Tel.: 573-751-3322

Fax: 573-522-1059

District 6, St. Louis Area

Ed Hassinger, District Engineer

1590 Woodlake Drive

Chesterfield, MO 63017-5712

Tel.: 314-340-4100

Fax: 314-340-4119

District 7, Southwest Area

Becky Baltz, District Engineer

3901 East 32nd Street

Joplin, MO 64804

Tel.: 417-629-3300

Fax: 417-629-3140

District 8, Springfield Area

Kirk Juranas, District Engineer

3025 East Kearney Street

P.O. Box 868

Springfield, MO 65801

Tel.: 417-895-7600

Fax: 417-895-7711

District 9, South Central Area

Tom Stehn, District Engineer

910 Springfield Road

P.O. Box 220

Willow Springs, MO 65793

Tel.: 417-469-3134

Fax: 417-469-4555

District 10, Southeast Area

Mark Shelton, District Engineer

2675 North Main Street

P.O. Box 160

Sikeston, MO 63801

Tel.: 573-472-5333

Fax: 573-472-5381

Regional Planning Commissions and Metropolitan Planning Organizations Contact Information

Mr. Steve W. Etcher Mr. Stephen H. Duke Ms. Janice McMillan

Executive Director Executive Director Deputy Director for Planning & Trans. Svcs

Boonslick Regional Planning Bootheel Regional Planning and Economic Capital Area Metropolitan Planning

CommissionDevelopment CommissionOrganization111 Steinhagen105 E North MainCity of Jefferson

 P.O. Box 429
 Dexter, MO 63841
 320 East McCarty Street

 Warrenton, MO 63383
 Tel.: 573-614-5178
 Jefferson City, MO 65101

Tel.: 636-456-3473 Fax: 573-614-5182 Tel.: 573-634-6424 Fax: 636-456-2329 E-Mail: sduke@newwavecomm.net Fax: 573-634-6329

E-Mail: etcher@boonslick.org E-Mail: jmcmillan@jeffcitymo.org

Mr. Tim Teddy Mr. Les Sterman Mr. Randy Railsback
Director of Planning & Development Executive Director Executive Director

Columbia Area Transportation Study

Executive Director

Executive Director

Executive Director

Green Hills Regional Planning

OrganizationGovernmentsCommissionCity of ColumbiaOne Memorial Dr., Ste. 16001104 Main Street

701 East Broadway, City Building
P.O. Box 6015

St. Louis, MO 63102

Tel.: 314-421-4220

Trenton, MO 64683

E-Mail: ttteddy@gocolumbiamo.com

Columbia, MO 65205 Fax: 314-231-6120 Tel.: 660-359-5636 Tel.: 573-874-7214 E-Mail: Les.Sterman@ewgateway.org Fax: 660-359-3096

Fax: 573-442-8828 E-Mail: randy@ghrpc.org

Section 1 - 3

Mr. Harry Rogers Mr. Troy Bolander Mr. Stanley "Bud" Hayes **Executive Director** Planning & Community Dev. Manager **Executive Director Joplin Area Transportation Study Harry S Truman Coordinating Council Kaysinger Basin Regional Planning** 24943 DeMott **Organization Commission** Joplin, MO 64801 City of Joplin 908 North 2nd Street P.O. Box 388 602 South Main Street Clinton, MO 64735 Webb City, MO 64870 Joplin, MO 64801 Tel.: 660-885-3393 Tel.: 417-782-3515 Tel.: 417-624-0820 ext. 510 Fax: 660-885-4166 Fax: 417-782-2043 Fax: 417-625-4738 E-Mail: bud@kaysinger.com E-Mail: hrogers@hstcc.org E-Mail: TBolande@joplinmo.org Mr. Jim Dickerson Ms. Robin Fitzgerald Mr. Richard Cavender **Executive Director Executive Director Executive Director** Mark Twain Regional Council of Lake of the Ozarks Council of Local **Meramec Regional Planning** Governments Governments Commission P.O. Box 786 42494 Delaware Lane No. 4 Industrial Drive Camdenton, MO 65020 Perry, MO 63462 St. James, MO 65559 Tel.: 573-346-5616 Tel.: 573-565-2203 Tel.: 573-265-2993 Fax: 573-346-2007 Fax: 573-565-2205 Fax: 573-265-3550 E-Mail: jdickerson@copic.ext.missouri.edu E-Mail: FitzgeraldCoG@rallstech.com E-Mail: rac@meramecregion.org Mr. David Warm Mr. Edward Siegmund Mr. Tom Bliss **Executive Director Executive Director** Executive Director **Mid-America Regional Council Mid-Missouri Regional Planning Mo-Kan Regional Council** Commission 206 E. Broadway 1302 Faraon Street 600 Broadway, Ste. 200 St. Joseph, MO 64501 P.O. Box 140 Kansas City, MO 64105 Ashland, MO 65010 Tel.: 816-233-3144 Tel.: 816-474-4240 Tel.: 573-657-9779 Fax: 816-233-8498 Fax: 816-421-7758 Fax: 573-657-2829 E-Mail: tom@mo-kan.org E-Mail: edwardsiegmund@mmrpc.org E-Mail: dwarm@marc.org

Mr. Nate Walker	Mr. Tye Parsons	Ms. Felicity Brady
Executive Director	Executive Director	Executive Director
Northeast Missouri Regional Planning	Northwest Missouri Regional Council of	Ozark Foothills Regional Planning
Commission	Governments	Commission
326 East Jefferson Street	114 West Third	3019 Fair Street
P.O. Box 248	Maryville, MO 64468	Poplar Bluff, MO 63902
Memphis, MO 63555	Tel.: 660-582-5121	Tel.: 573-785-6402
Tel.: 660-465-7281	Fax: 660-582-7264	Fax: 573-686-5467
Fax: 660-465-7163	E-Mail: tye@nwmorcog.org	E-Mail: felicity@ofrpc.org
E-Mail: NateWalker@nemorpc.org		
Mr. Dandy White	Mr. Johnny Murroll	Mr. Chaupany Duahhait
Mr. Randy White Executive Director	Mr. Johnny Murrell Executive Director	Mr. Chauncey Buchheit Executive Director
Pioneer Trails Regional Planning	South Central Ozark Council of	Southeast Missouri Regional Planning
Commission	Governments	and Economic Development Commission
002 G G 1 G D 102	4407.C	2 2 3 3 3 3 3 3 3 3 3 3 3 3 3 3 3 3 3 3
802 S. Gordon St. Room 102	4407 County Road 2340	One West St. Joseph Street
P.O. Box 123	P.O. Box 100	P.O. Box 366
Concordia, MO 64020-0123	Pomona, MO 65789-0100	Perryville, MO 63775
Tel.: 660-463-7934	Tel.: 417-256-4226	Tel.: 573-547-8357
Fax: 660-463-7944	Fax: 417-256-6188	Fax: 573-547-7283
E-Mail: Randy@trailsrpc.org	E-Mail: jmurrell@scocog.org	E-Mail: cbuchheit@semorpc.org
Ms. Diane May	Mr. Tim Conklin	Mr. Andy Clements
Executive Director	Executive Director	Asst. Dir. of Public Works and Trans.
Southwest Missouri Council of	Ozarks Transportation Organization	St. Joseph Area Transportation Study
Governments	•	Organization
901 South National Avenue	117 Park Central Sq., Ste. 107	City Hall
Springfield, MO 65897	Springfield, MO 65806	1100 Frederick Avenue
Tel.: 417-836-6900	Tel.: 417-836-5442	St. Joseph, MO 64501
Fax: 417-836-4146	Fax: 417-862-6013	Tel.: 816-271-4653
E-Mail: dianemay@missouristate.edu	E-Mail: tconklin@ozarkstransportation.org	Fax: 816-271-5355
		E-Mail: aclements@ci.st-joseph.mo.us
		= ===== setements o enst josephiliotas

Glossary of Acronyms

Document Acronyms

TEA-21 Transportation Efficiency Act for the Twenty-first Century

MPO Metropolitan Planning Organization
TMA Transportation Management Area

STIP Statewide Transportation Improvement Program

STP Surface Transportation Program
TIP Transportation Improvement Program
LRTP Long-Range Transportation Plan

SFY State Fiscal Year (ex. July 2000 - June 2001)

FFY Federal Fiscal Year (ex. October 2000 - September 2001)

ITS Intelligent Transportation System FHWA Federal Highway Association

DEMO Demonstration R/W Right of Way

PE Preliminary Engineering

DED Department of Economic Development

CE Construction Engineering

Federal Funding Category Acronyms

NHS National Highway System STP Surface Transportation Program

MPO Acronyms

CATSO Columbia Area Transportation Study Organization

EWGCC East-West Gateway Coordinating Council
JATSO Joplin Area Transportation Study Organization

MARC Mid-America Regional Council

SATSO Springfield Area Transportation Study Organization SJATS St. Joseph Area Transportation Study Organization



Transportation Planning

2217 St. Marys Blvd. P.O. Box 270

Jefferson City, MO 65102

Phone (573) 526-8058 Fax (573) 526-8052

STATE FISCAL YEAR PROJECT BUDGETING

				EERING)
			7/2009- 6/2010	7/2010- 6/2014
County: Andrew		Scoping for bridge improvements over Rte. DD, 1.5 miles south of I-229 near St. Joseph.	1	5
Route: IS 29	Job No: 1I2156	Fed State Local		
		0 6 0		
County: Andrew	lah Na. 400552	Scoping for bridge replacement over the 102 River near Rosendale.	10	200
Route: MO 48	Job No: 1S0553	Fed State Local 0 210 0		
Carrate or A malmans			1	50
County: Andrew Route: MO 48	Job No: 1S1051	Scoping for bridge improvements over the Platte River, 0.6 mile east of Rte. D, near Rosendale. Fed State Local	1	50
Noute. WIO 40	30D NO. 131031	0 0 0		
County: Andrew		Scoping to resurface northbound lanes and shoulders from north of Rte. 59 interchange to I-29 interchange near	1	5
Route: US 71	Job No: 1P1039		'	"
toute. GG 71	005 110. 11 1000	Fed State Local		
		0 6 0		
County: Atchison Route: IS 29 Job No: 1I2180		Pavement improvements to extend pavement life on the southbound lane 0.6 miles south of Rte. B to 1.6 miles north Rte. 136, near Rock Port.	of 1	5
		Fed State Local		
		0 6 0		
County: Atchison		Scoping for bridge improvements over I-29, near Rock Port.	5	20
Route: RT B	Job No: 1S0960	Fed State Local		
		0 25 0		
County: Atchison		Scoping for bridge imrprovements over Middle Fork Tarkio Creek, near Westboro.	5	20
Route: RT O	Job No: 1S2165	Fed State Local		
		0 25 0		
County: Buchanan		Scoping for roadway improvements from I-29 to Rte. FF in St. Joseph.	5	10
Route: US 169	Job No: 1U0752	Fed State Local		
		0 15 0		
County: Buchanan		Scoping to improve pavement condition from Rte. 169 (Belt Highway) to Rte. 371 (22nd Street) in St. Joseph.	1	5
Route: LP 29	Job No: 1S2169	Fed State Local		
		0 6 0		
County: Buchanan	1.1.11.480405	Scoping for pavement improvements in the eastbound lane, from east of Rte. AC to east of Rte. 31, in Dekalb County	. 1	5
Route: US 36	Job No: 1P2195	Fed State Local		
<u> </u>		v v		
County: Buchanan	Lab Na ABOEGE	Scoping for bridge improvements over BNSF Railroad from 3.0 miles north of Rte. KK (north junction).	5	300
Route: US 59	Job No: 1P0565	Fed State Local 0 305 0		
County Breshamer		0 303 0	+	20
County: Buchanan Route: US 59	Job No: 1P0816	Scoping for intersection improvements at Rtes. 752 and U in St. Joseph. Fed State Local	5	30
Noute. U3 33	JUD NO. 1F0616	0 State Local 0 35 0	1	
County: Buchanan		0 25 0	1	5
County: Buchanan	Inh No: 192192	Scoping for bridge improvements over I-29, 1.0 mile east of Rte. 371 near Faucett.	1] 3
Toute. ITI DD	JOD 140. 132192			
Route: RT DD	Job No: 1S2192	Fed State Local 0 6 0		



Transportation Planning

2217 St. Marys Blvd. P.O. Box 270

Jefferson City, MO 65102

STATE FISCAL YEAR

Phone (573) 526-8058 Fax (573) 526-8052

			PROJECT BUDGETING (ENGINEERING)	
			7/2009- 6/2010	7/2010- 6/2014
County: Clinton Route: IS 35	Job No: 112158	Scoping for bridge improvements over 232nd Street (county road), 2.9 miles south of Rte. 116 near Lathrop. Fed State Local 0 6 0	1	5
County: Daviess Route: RT B	Job No: 1S2168	Scoping for bridge improvements over I-35 3.0 miles west of Coffey. Fed State Local 0 11 0	1	10
County: Daviess Route: RT C	Job No: 1S2167	Scoping for bridge improvements over I-35 1.0 mile east of Rte. 69. Fed State Local 0 11 0	1	10
County: Daviess Route: RT KK	Job No: 1S2166	Scoping for bridge improvements over I-35 1.0 mile west of Rte. 69. Fed State Local 0 11 0	1	10
County: Dekalb Route: LP 35	Job No: 1S2153	Scoping to improve pavement condition from Rte. 36 to I-35 in Cameron. Fed State Local 0 6 0	1	5
County: Gentry Route: MO 85	Job No: 1S0877	Scoping for roadway improvements from Bus. 136 in Albany to Rte. P. Fed State Local 0 6 0	1	5
County: Gentry Route: RT B	Job No: 1S2194	Scoping for Section 14 streambank protection project at the bridge over Grantham Creek 1.0 mile north of Rte. O. Fed State Local 0 11 0	1	10
County: Harrison Route: RT F	Job No: 1S1052	Scoping for bridge improvements on bridge over Little Creek, 0.5 mile east of Rte. W, near Bethany. Fed State Local 0 6 0	1	5
County: Nodaway Route: MO 46	Job No: 1S0889	Scoping for roadway improvements from Maryville west city limits to east city limits. Fed State Local 0 6 0	1	5
County: Nodaway Route: RT C	Job No: 1S0992	Scoping to replace bridge deck over Mill Creek 0.7 mile east of Rte. YY, near Elmo. Fed State Local 0 25 0	5	20
County: Nodaway Route: RT NN	Job No: 1S1050	Scoping to improve bridge over the Platte River, 1.0 mile west of Rte. 46, near Parnell. Fed State Local 0 6 0	1	5
County: Worth Route: US 169	Job No: 1P1980	Scoping for roadway improvements from Rte. 46 in Grant City to Rte. 136 in Gentry County. Fed State Local 0 6 0	1	5
County: Worth Route: MO 246	Job No: 1S1049	Scoping for bridge improvements on bridge over the Platte River, 1.0 mile east of Rte. 46, near Sheridan. Fed State Local 0 6 0	1	5



Transportation Planning

2217 St. Marys Blvd.

P.O. Box 270

STATE FISCAL YEAR

Jefferson City, MO 65102 Phone (573) 526-8058 Fax (573) 526-8052

									EERING)
								7/2009- 6/2010	7/2010- 6/2014
County: Worth Route: RT YY	Job No: 1S2193	Scoping for Section 14 strear near the town of Worth.	nbank protection pr	oject at the Midd	le Fork of t	he Grand River 0.3 mi	les east of Rte. W,	1	10
					Fed 0	State 11	Local 0		
		Fed 0	State 830	Local 0		District Engin	eering Total:	60	770



Transportation Planning

2217 St. Marys Blvd. P.O. Box 270

Jefferson City, MO 65102

STATE FISCAL YEAR PROJECT BUDGETING

Phone (573) 526-8058 Fax (573) 526-8052

			(ENGIN	EERING)
			7/2009- 6/2010	7/2010- 6/2014
County: Adair		Bridge improvements over Mussell Fork drainage areas 0.2 mile east of Sullivan Co.	10	0
Route: MO 11	Job No: 2S0412	Fed State Local		
		$0 \qquad \qquad 10 \qquad \qquad 0$		
County: Adair		Scoping for bridge improvement over Floyd Creek 3.3 miles south of Rte. J. Project involves bridge S0569.	5	5
Route: MO 11	Job No: 2S2159	Fed State Local		
		0 10 0		
County: Adair		Scoping to provide smoother pavement and upgrade shoulders from Rte. 63 to Knox County line.	5	0
Route: MO 6	Job No: 2P0781	Fed State Local		
		0 5 0		
County: Carroll		Scoping for bridge improvements over Tater Hill Creek 1.1 miles north of Rte. 65. Project involves bridge T0267.	5	0
Route: RTZ	Job No: 2S2185	Fed State Local		
		0 5 0		
County: Chariton		Scoping for bridge improvements over Mussel Fork River 0.1 mile west of Keytesville. Project involves bridge H0520.	5	0
Route: US 24	Job No: 2P2182	Fed State Local		
		0 5 0		
County: Chariton		Scoping for bridge improvements over Middle Fork Chariton River overflow 1.5 miles east of Rte. 129. Project involves	5	0
Route: US 24	Job No: 2P2183	bridge G0891.		
		Fed State Local		
		0 5 0		
County: Grundy		Scoping to provide smoother pavement and upgrade shoulders from Trenton to Rte. 63.	5	0
Route: MO 6	Job No: 2P0782	Fed State Local		
		0 5 0		
County: Linn		Scoping for bridge improvements over Clark Branch 0.8 mile west of Rte. ZZ. Project involves bridge T0806.	5	0
Route: RT WW	Job No: 2S2158	Fed State Local	•	
		0 5 0		
County: Linn		Scoping for bridge improvements over Van Dorsen Creek 3.1 miles east of Rte. 5. Project involves bridge T0807.	5	0
Route: RT WW	Job No: 2S2187	Fed State Local	·	•
	000 110. 202 101	0 5 0		
County: Livingston		Scoping for bridge improvements over IMLR railroad 0.5 mile north of Chillicothe. Project involves bridge Y0570.	40	100
Route: RT V	Job No: 2S0787	Fed State Local	40	100
toute. It'l	005 110. 200707	0 140 0		
County: Macon		Scoping for bridge improvements over BNSF R.R. in La Plata. Project involves bridge K0516.	5	0
Route: RT D	Job No: 2S2168	Fed State Local	5	"
Coule. KID	JOD 110. 232 100			
County Mason		v v	-	_
County: Macon	Job No: 2S2160	Scoping for bridge improvement over Mussel Fork 2.7 miles west of Rte. JJ. Project involves bridge N0251.	5	0
Route: RT J	JOD INO: 252160	Fed State Local 0 5 0		
		<u> </u>	_	_
County: Macon		Scoping for bridge improvements over Brush Creek 1.4 miles west of Rte 129. Project involves bridge N0972.	5	0
Route: RT WW	Job No: 2S2181	Fed State Local		
		0 5 0		



Transportation Planning

2217 St. Marys Blvd.

P.O. Box 270

Jefferson City, MO 65102

Phone (573) 526-8058 Fax (573) 526-8052

							(ENGIN	EERING)
							7/2009- 6/2010	7/2010- 6/2014
ounty: Mercer		Scoping for bridge improve	nents over Union Pa	cific railroad in Mercer. Pr	oject involves bridge	Y0438.	5	0
Route: RT M	Job No: 2S0788			Fed	State	Local		
				0	5	0		
county: Mercer		Scoping for bridge improver	nents over Brush Cr	eek 5.7 miles south of Rte.	B. Project involves be	ridge P0670.	5	0
loute: RT P	Job No: 2S2179			Fed	State	Local		
				0	5	0		
County: Putnam		Scoping for bridge improve	nents over Elm Bran	ch 1.1 miles east of Rte. 13	Project involves b	ridge J0400.	5	0
Route: US 136	Job No: 2P2186			Fed	State	Local		
				0	5	0		
ounty: Putnam		Scoping for bridge improver	ments over Shoal Cr	eek 2.2 miles north of Rte.	129. Project involves	bridge N0074.	5	0
Route: RT CC	Job No: 2S2180			Fed	State	Local		
				0	5	0		
ounty: Saline		Scoping for bridge improver	nents over Thrailkill		•	-	5	0
Route: RT O	Job No: 2S2184			Fed	State	Local		
				0	5	0		
County: Schuyler		Scoping for bridge improve	nents over south for	k north Fabius River 0.7 mil	es west of Rte. CC. F	Project involves bridge	10	10
Route: RT C	Job No: 2S2174	P0234.			~			
				Fed	State	Local		
				0	20	0		
County: Sullivan		Scoping for bridge improve	nents over Newtown		•	· ·	10	10
Route: MO 139	Job No: 2S2176			Fed	State	Local		
			Q	0	20	0		
		Fed	State	Local	Dietriet Engi	nooring Total:	150	125
		U	275	U	DISHICK ENGI	neering Total:	150	125



Transportation Planning

2217 St. Marys Blvd. P.O. Box 270

Jefferson City, MO 65102

Phone (573) 526-8058 Fax (573) 526-8052

				EERING)
			7/2009- 6/2010	7/2010- 6/2014
County: Audrain		Value Engineering Study for corridor improvements from Mexico to Bowling Green.	25	0
Route: US 54	Job No: 3P0533	Fed State Local		
		0 25 0		
County: Clark	lah Na. 200404	Scoping for bridge improvements over Honey Creek and Buck Run Creek, 0.9 mile north and 1.5 miles south of Rte. Z.	10	0
Route: US 61	Job No: 3P2181	Fed State Local 0 10 0		
County: Knox		Scoping for bridge replacement over South Fabius Creek 1.5 miles south of Rte. AA.	1	0
Route: MO 15	Job No: 3P0443	Fed State Local	1	"
Noute. WO 13	30b No. 3F 0443	0 1 0		
County: Knox		Scoping for bridge replacement over Salt River 2 miles east of Macon County line.	1	0
Route: MO 156	Job No: 3S0445	Fed State Local	•	1
touto. III o 100	000 110. 000 110	$\begin{array}{cccccccccccccccccccccccccccccccccccc$		
County: Knox Route: MO 6	Job No: 3P2151	Scoping for pavement and shoulder treatment from Rte. 15 north junction in Knox County east to Rte. 61 in Marion County.	2	0
toute. WO	JOD NO. 3P2191	Fed State Local		
		$\begin{array}{cccccccccccccccccccccccccccccccccccc$		
county: Lewis		Scoping for bridge improvement over Wyaconda River 1.1 miles north of Bus. Rte. 61 in LaGrange.	1	0
coute: RTB	Job No: 3S2160	Fed State Local		1
	302 1101 332 133	0 1 0		
County: Lewis		Scoping for bridge improvement over Middle Fabius River 2.3 miles south of Rte. Y.	1	0
Route: RT H	Job No: 3S2161	Fed State Local	-	1
		0 1 0		
County: Lincoln		Scoping for intersection improvements at Fairgrounds Road and Ellis Avenue in Troy.	20	0
Route: MO 47	Job No: 3P2174	Fed State Local		
		0 20 0		
ounty: Lincoln		Scoping for corridor improvements from Rte. KK south junction in Lincoln County south to Rte. A in St. Charles County.	25	0
Route: US 61	Job No: 3P0596B	Fed State Local		
		0 25 0		
County: Lincoln		Scoping for bridge improvement over Bryant's Creek 3.6 miles west of Rte. 79.	5	0
Route: RT CC	Job No: 3S2183	Fed State Local		
		0 5 0		
County: Lincoln		Scoping for bridge improvement over Cuivre River 4.3 miles north of Rte. 47.	5	0
Route: RT H	Job No: 3S0597	Fed State Local		
		0 5 0		
County: Lincoln		Scoping for bridge improvement over Big Creek 0.2 mile south of Rte. U South junction.	5	0
Route: RT J	Job No: 3S2182	Fed State Local		1
		0 5 0		
County: Lincoln		Scoping for bridge improvement over Crooked Creek 1.5 miles south of Rte. C.	5	0
Route: RT MM	Job No: 3S2184	Fed State Local		1
		0 5 0		



Transportation Planning

2217 St. Marys Blvd. P.O. Box 270

Jefferson City, MO 65102

Phone (573) 526-8058 Fax (573) 526-8052

					EERING)
				7/2009- 6/2010	7/2010- 6/2014
	: Lincoln		Scoping for streambank stabilization to protect bridge over Sulphur Creek 1.4 miles west of Rte. HH.	1	0
Route:	RTZ	Job No: 3S0788	Fed State Local		
0			0 1 0	40	
County:	: Marion US 61	Job No: 3P0714	Scoping for intersection improvements at West Ely Road and Pleasant Street in Hannibal. Fed State Local	10	0
Noute.	03 01	300 No. 3F 07 14	0 10 0		
County	: Marion		Scoping for pavement improvements from 0.3 mile north of Rte. T in Marion County to Rtes. E and N in Ralls County.	5	0
	MO 79	Job No: 3P2193	Fed State Local		
			0 5 0		
County:	: Marion		Scoping for bridge replacement over Cherry Branch. 0.3 mile north of Rte. CC.	1	0
Route:	RT K	Job No: 3S2162	Fed State Local		
			$0 \qquad \qquad 1 \qquad \qquad 0$		
	: Monroe MO 154	Job No: 3S2190	Scoping for preventive maintenance of various bridges on Routes 154, 107 and FF in Monroe County and Route J in Ralls County.	5	5
			Fed State Local		
			0 10 0		
	: Monroe		Scoping for pavement treatment from Randolph County line east to 0.2 mile west of Rte. 154.	1	0
Route:	US 24	Job No: 3P2153	Fed State Local		
			0 1 0		
County:	: Monroe		Scoping for bridge rehabilitation over Long Branch. 2.8 miles south of Rte. D.	1	0
Route:	RT Z	Job No: 3S2163	Fed State Local		
			0 1 0		
	: Monroe	I-I- N 000404	Scoping to redeck bridge over Brush Creek. 1.9 miles north of Rte. D.	1	0
coute:	RT Z	Job No: 3S2164	Fed State Local 0 1 0		
			v i		
county:	: Montgomery MO 161	Job No: 3S0623	Scoping for bridge improvement over Smith Branch 3.4 miles south of Rte. 19. Fed State Local	1	0
toute.	IVIO 161	JUD 140. 330623			
	: Montgomery IS 70	Job No: 3I2176	Scoping for pavement treatments on eastbound lanes from 1.9 miles west of Rtes. E and Y interchange in Montgomery County to 0.5 mile west of Rte. 47 in Warren County.	5	0
toute.	15 70	300 No. 312 17 0	Fed State Local		
County	: Montgomery		Scoping for pavement treatments on westbound lanes from 1.1 miles east of Rte. F to the Callaway County line.	5	0
	IS 70	Job No: 312188	Fed State Local		
			0 5 0		
County	: Montgomery		Scoping for pavement treatments on eastbound lanes from 1.0 mile west of Rte. 161 to 2.1 miles east of Rte. F.	5	0
	IS 70	Job No: 312189	Fed State Local	1	
			0 5 0		
	: Montgomery		Scoping for bridge improvements over Loutre River 2.2 miles west of Rte. 161.	5	0
Route:	IS 70	Job No: 312195	Fed State Local		
			0 5 0		



Transportation Planning

2217 St. Marys Blvd. P.O. Box 270

Jefferson City, MO 65102

STATE FISCAL YEAR PROJECT BUDGETING

			(ENGIN	EERING)
			7/2009- 6/2010	7/2010- 6/2014
County: Montgomery		Scoping to redeck bridge over Elkhorn Creek. 0.6 mile west of Rte. E.	1	0
Route: RT CC	Job No: 3S2165	Fed State Local		
		0 1 0		
County: Pike		Scoping for bridge improvement over Peno Creek 1.1 miles south of Rte. B.	5	0
Route: OR 61	Job No: 3P2185	Fed State Local		
		0 5 0		
County: Pike		Scoping for slide correction at various locations from 0.3 mile south of Rte. TT, south 0.7 miles.	10	0
Route: MO 79	Job No: 3P2177	Fed State Local		
		0 10 0		
County: Ralls		Scoping for pavement treatment from 0.2 mile east of Rte. 61 in Ralls County south to Rte. J in Audrain County.	1	0
Route: MO 19	Job No: 3P2152	Fed State Local		
		0 1 0		
County: Ralls		Scoping for Hannibal Expressway from Rte. F in Marion County to south of Rte M in Ralls County.	25	0
Route: US 61	Job No: 3P0426	Fed State Local		
		0 25 0		
County: Ralls		Scoping for bridge improvement over Turkey Creek 2.6 miles west of Rte. 61.	1	0
Route: RT A	Job No: 3S2166	Fed State Local		
		$0 \qquad \qquad 1 \qquad \qquad 0$		
County: Scotland		Scoping for bridge improvement over South Wyaconda River 2.4 miles west of Rte. 15.	5	0
Route: RT C	Job No: 3S2186	Fed State Local		
		0 5 0		
County: Shelby		Scoping for bridge rehabilitation over Salt River 3.5 miles north of Rte. 36.	1	0
Route: RT N	Job No: 3S2169	Fed State Local		
		0 1 0		
County: Shelby		Scoping to redeck bridge over Tiger Fork of North River 0.7 mile south of Rte. J.	1	0
Route: RT W	Job No: 3S2168	Fed State Local		
		0 1 0		
County: Various		Scoping for SFY 2012 thin lift overlay program for various routes in northeast Missouri.	1	3
Route: Var	Job No: 3L1200	Fed State Local		
		0 4 0		
County: Various		Scoping for SFY 2013 thin lift overlay program for various routes in northeast Missouri.	1	4
Route: Var	Job No: 3L1300	Fed State Local		
		0 5 0		
County: Various		Scoping for SFY 2014 thin lift overlay program for various routes in northeast Missouri.	1	4
Route: Var	Job No: 3L1400	Fed State Local		
		0 5 0		
County: Warren		Scoping for an Environmental Impact Statement and Location Study from Rte. 94 south to Fifth Street in Washington.	150	49
toute: MO 47	Job No: 3P2155	Fed State Local		
		0 199 0		



Transportation Planning

2217 St. Marys Blvd. P.O. Box 270

Jefferson City, MO 65102

							PROJECT	SCAL YEAR BUDGETING EERING)
							7/2009- 6/2010	7/2010- 6/2014
County: Warren		Scoping for roadway improv	rements from 1.4 mil	es south of Rte. CC to 0.7 i	mile north of Rte. N.		15	0
Route: MO 47	Job No: 3P2156			Fed	State	Local		
1				0	15	0		
County: Warren Route: MO 47	Job No: 3P2194	Scoping for pavement treatr sections).	ment from 1.2 miles	north of Rte. CC to Missour	i River bridge at Wash	nington (2 disconnected	5	0
				Fed	State	Local		
				0	5	0		
County: Warren		Scoping for bridge improver	nent over Lost Creel	3.2 miles east of Rte. B.			5	0
Route: MO 94	Job No: 3S2187	1 0 0 1		Fed	State	Local		
				0	5	0		
County: Warren		Scoping for bridge improver	nent over Indian Car	np Creek 2.4 miles north of	f Rte. I-70.		5	0
Route: RT J	Job No: 3S0517	3 1 1 3 1 7 1		Fed	State	Local		
				0	5	0		
		Fed	State	Local				
		0	450	0	District Engir	neering Total:	385	65



Transportation Planning

2217 St. Marys Blvd. P.O. Box 270

Jefferson City, MO 65102

Phone (573) 526-8058 Fax (573) 526-8052

STATE FISCAL YEAR

			PROJECT	BUDGETING EERING)
			7/2009- 6/2010	7/2010- 6/2014
County: Clay Route: IS 35	Job No: 4l1773	Scoping to improve interchange at Rte. 291. Fed State Local 0 5 0	5	0
County: Clay Route: IS 35	Job No: 4l1789	Scoping for bridge rehabilitation from the Clinton County line to the Metropolitan Planning Organization boundary. Fed State Local 0 10 0	10	0
County: Clay Route: MO 92	Job No: 4P1748	Scoping for capacity improvements from Nation Road to I-35. Fed State Local 0 200 0	80	120
County: Henry Route: MO 13	Job No: 4P1892	Scoping to rehabilitate bridge over the South Grand River. Fed State Local 0 10 0	10	0
County: Henry Route: BU 13	Job No: 4S1935	Scoping for pavement rehabilitation from Rte. 7 to Rte. 13. Fed State Local 0 5 0	5	0
County: Henry Route: MO 18	Job No: 4S2276	Scoping for bridge improvements on bridge over Grand River. Fed State Local 0 10 0	10	0
County: Henry Route: MO 52	Job No: 4P1876	Fed State Local	2	0
County: Henry Route: MO 7	Job No: 4P2215	Scoping for bridge improvements at bridges over Dillon Creek and Big River Overflow. Fed State Local 0 5 0	5	0
County: Henry Route: MO 7	Job No: 4P2231	Scoping to upgrade guardrail at various bridge locations over the Big Creek. Fed State Local 0 2 0	2	0
County: Jackson Route: US 50	Job No: 4P2233	Scoping for intersection and outer road improvements at Todd George Road, Blackwell Road, and Smart Road in the City of Lee's Summit. Fed State Local 0 5 0	5	0
County: Johnson Route: MO 13	Job No: 4P2178	Scoping for pavement improvements from NW County Road 400 to Cooper Road in the City of Warrensburg. Fed State Local 0 5 0	5	0
County: Johnson Route: MO 23	Job No: 4S1142	Scoping for bridge replacement, guardrail improvements, and pavement over Blackwater River 3.3 miles north of Rte. E Fed State Local 0 10 0	. 10	0
County: Johnson Route: US 50	Job No: 4P2230	Scoping for roadway improvements from County Road 821 to County Road 671. Fed State Local 0 5 0	5	0



Transportation Planning

2217 St. Marys Blvd. P.O. Box 270

Jefferson City, MO 65102

STATE FISCAL YEAR

						PROJECT BUDGET	
						7/2009- 6/2010	7/2010- 6/2014
County: Johnson Route: RT W	Job No: 4S2216	Scoping to improve bridge over Blackwater River.	Fed	State	Local	5	0
0 1 1 6 11		0	0	5	0		
County: Lafayette Route: BU 13	Job No: 4S2217	Scoping to improve culvert .20 of a mile west of First Street of	Fed	lear the City of Higgi State	nsville. Local	5	0
Noute. Bo 10	00D NO. 4022 17		0	5	0		
County: Lafayette		Scoping for guardcable upgrades in the rural area.	-	-	•	2	0
Route: IS 70	Job No: 4I2190	and the second s	Fed	State	Local		
			0	2	0		
County: Lafayette		Scoping for basic interchange lighting at various locations in	District 4.			5	0
Route: IS 70	Job No: 4I2202		Fed	State	Local		
			0	5	0		
County: Platte		Scoping for bridge improvements at the Platte River bridge.				15	0
Route: IS 29	Job No: 4I2018		Fed 0	State	Local		
		0 : (1 : 1 : 1 : 1 : 1 : 1 : 1 : 1 : 1 :		15	0		
County: Platte	Job No: 4P2005	Scoping for roadway improvements at Rte. H in the City of W		Ct. t	т 1	5	0
Route: MO 45	JOD INO: 4P2005		Fed 0	State 5	Local 0		
County: Platte		Scoping for bridge replacement over the Platte River.	<u> </u>	3	U	30	0
Route: MO 45	Job No: 4P2203	Scoping for bridge replacement over the Flatte River.	Fed	State	Local	30	"
Noute. In 45	00D NO. 41 2200		0	30	0		
County: Platte		Scoping for bridge replacement over Rte. 45 in the City of Be	verly			5	0
Route: MO 92	Job No: 4P2152	ocoping ior amage replacement over their io in the only or an	Fed	State	Local		
			0	5	0		
County: Platte		Scoping for capacity improvements from the Kansas State Li	ne to I-29.			5	0
Route: MO 92	Job No: 4P1342B		Fed	State	Local		
			0	5	0		
County: Platte		Scoping to improve bridge at I-29.				5	0
Route: RT HH	Job No: 4S2218		Fed	State	Local		
			0	5	0		
County: Platte		Scoping to improve bridge at Bee Creek.		_		5	0
Route: RT Z	Job No: 4S2219		Fed	State	Local		
			0	5	0		
County: Ray Route: MO 13	Job No: 4P1888	Scoping for bridge maintenance over the Missouri River.	Fod	State	Local	5	0
Route. WO 13	JUD INO. 47 1888		Fed 0	State 5	Local 0		
County: Pov		Scoping for thin pavement improvements from Business 10 t	· ·	3	U	1	0
County: Ray Route: Old Route 10	Job No: 4S2264	Scoping for thin pavement improvements from Business 10 t	Fed	State	Local	1	"
toute: Old Route 10	000 NO. 702204		0	1 State	0		



Transportation Planning

2217 St. Marys Blvd.

P.O. Box 270 Jefferson City, MO 65102

Phone (573) 526-8058 Fax (573) 526-8052

STATE FISCAL YEAR

								PROJECT I	BUDGETING EERING)
								7/2009- 6/2010	7/2010- 6/2014
County: Ray		Scoping to improve bridge a	at Kinny Creek.					5	0
Route: RT Z	Job No: 4S2220]	Fed	State	Local		
					0	5	0		
County: Various		Scoping for a Supplementa	Environmental Impa	ct Statement study	from St	Louis to Kansas City		10	0
Route: I-70	Job No: 411341L		·	•	Fed	State	Local		
					0	10	0		
County: Various		Scoping for thin pavement t	reatments at various	locations in the rur	ral Distric	ct 4 area.		5	0
Route: Var	Job No: 4S2204]	Fed	State	Local		
					0	5	0		
County: Various		Scoping to improve commu	ter lots at various loc	ations.				5	0
Route: Var	Job No: 4P2252				Fed	State	Local		
					0	5	0		
		Fed	State	Local					
		0	392	0		District Engin	eering Total:	272	120



Transportation Planning

2217 St. Marys Blvd. P.O. Box 270

Jefferson City, MO 65102

Phone (573) 526-8058 Fax (573) 526-8052

					EERING)
				7/2009- 6/2010	7/2010- 6/2014
County: Route:	Cass MO 2	Job No: 4S2151	Scoping for structure replacement 1 mile east of Rte. 71 over Muddy Creek between Eastwood Street west junction and Eastwood Street east junction in City of Harrisonville.	5	0
			Fed State Local 0 5 0		
ounty:			Scoping for pavement improvements from Rte. VV to Cedar Street in Pleasant Hill.	5	0
loute:	MO 7	Job No: 4S1975	Fed State Local 0 5 0		
ounty:	Cass		Scoping for capacity improvements from Commercial Street to Rte. EE near the city of Harrisonville.	5	0
oute:	MO 7	Job No: 4P2257	Fed State Local		
	0		0 5 0	40	20
ounty: oute:		Job No: 4P1475	Scoping for signal improvements, replace bridge, and capacity improvements at the Rte. 291 interchange. Fed State Local	10	20
,			0 30 0		
ounty:			Scoping for location study at South Rockhaven Road north of Harrisonville.	5	0
oute:	US 71	Job No: 4P2227	Fed State Local 0 5 0		
unty:	Cass		Project scoping for a location study at 211th Street from Route Y to Route J in the city of Peculiar.	5	0
oute:		Job No: 4P2247	Fed State Local	J	
			0 5 0		
ounty:		Job No: 4S2280	Scoping for roadway improvements at Union Pacific Railroad in Strasburg.	20	0
oute.	KIE	JUD INO. 432200	Fed State Local 0 20 0		
ounty:	Cass		Scoping for pavement improvements from Rte. 58 to Rte. 71 near the City of Raymore.	5	0
oute:	RT J	Job No: 4S2179	Fed State Local		
	0		0 5 0		
ounty:		ER RD Job No: 4S2030	Scoping for pavement treatments from north of bridge over South Grand River to Rte. A near city of Archie. Fed State Local	2	0
ounty:			Scoping for roadway improvements from 200' south of Wabash Drive intersection to I-35 interchange.	5	0
oute:	MO 1	Job No: 4S1600	Fed State Local 0 5 0		
ounty:	Clav		Scoping for pavement and bridge improvements from I-29 south to the north end of the Broadway Bridge.	15	0
oute:	US 169	Job No: 4S1670	Fed State Local		
			0 15 0		
ounty:	Clay US 169	Job No: 4U1165	Scoping for intersection improvements at 96th Street 0.2 mile north of Rte. 152. Fed State Local	5	0
oule.	03 103	JUD NO. 401165	$\begin{array}{cccccccccccccccccccccccccccccccccccc$		
ounty:	Clay		Scoping for grading, paving and bridge at interchange with 108th Street 2.0 miles north of Rte. 152 in Kansas City area.	3	0
	US 169	Job No: 4U1166	Fed State Local		
			0 3 0		



Transportation Planning

2217 St. Marys Blvd. P.O. Box 270

Jefferson City, MO 65102

STATE FISCAL YEAR PROJECT BUDGETING

						EERING)
					7/2009- 6/2010	7/2010- 6/2014
County: Clay		Scoping for location and design of interchange between 126th St. to 132nd S			5	0
Route: US 169	Job No: 4P2008	Fed 0	State 5	Local 0		
County: Clay		Scoping to improve median barrier from Briarcliff Road to the Broadway Brid		v	1	0
Route: US 169	Job No: 4S2235	Kansas City.	9			
		Fed	State	Local		
		0	1	0		
County: Clay		Scoping for investigation of mine at Briarcliff Parkway.			10	0
Route: US 169	Job No: 4P2254	Fed	State	Local		
		0	10	0		
County: Clay		Capacity improvements from west of Eldon Road to east of Rte. 291.			10	0
Route: MO 210	Job No: 4U1114	Fed	State	Local		
		0	10	0		
County: Clay		Scoping for pavement treatments from Walker Road to I-435 in the City of Ka	ansas City.		3	0
Route: MO 210	Job No: 4S2165	Fed	State	Local		
		0	3	0		
County: Clay		Scoping for bicycle/pedestrian improvements on the Chouteau bridge.			5	0
loute: MO 269	Job No: 4U1303F		State	Local		
		0	5	0		
County: Clay		Scoping to convey ownership to the City of Kansas City.			2	0
Route: MO 283	Job No: 4S2232	Fed	State	Local	_	
	552 1151 15==5=	0	2	0		
ounty: Clay oute: IS 35	Job No: 4l2149	Scoping for bridge rehabilitation from the Metropolitan Planning Organization (Armour Road).	boundary south of F	Rte. 92 to Rte. 210	5	0
		Fed	State	Local		
		0	5	0		
ounty: Clay		Scoping for ramp improvements at Rte. 210.	-	· · · · · · · · · · · · · · · · · · ·	5	0
oute: IS 435	Job No: 4l1980	Fed	State	Local	"	
	005 110. 111000	0	5	0		
ounty: Clay		Scoping to replace bridge over drainage ditch.			5	0
Route: IS 435	Job No: 4l2223	Fed	State	Local		
loute. 10 400	005 No. 412220	n eu	5	0		
County: Jackson		Scoping for intersection improvements at Botts Road in the city of Kansas Ci		•	10	0
Route: MO 150	Job No: 4P2251	Fed	State	Local	'0	"
toute. WO 130	300 No. 4F 223 I	0	10	0		
ounty: Jackson		Scoping for intersection improvements at Thunderbird Road in the city of Kal		V	10	0
Route: MO 150	Job No: 4P2251B	Fed	State	Local	'0	"
Toute. IVIO 130	JUD 110. 4P2231B	rea O	10	0		
Savata Lagles		· · · · · · · · · · · · · · · · · · ·	10	U	+ -	
County: Jackson	Job No: 4P2222	Scoping for bridge improvements at Union Pacific railroad bridge.	04-4-	T1	5	0
toute: US 24	JOD NO: 4P2222	Fed 0	State	Local		
		<u> </u>	5	0		



Transportation Planning

2217 St. Marys Blvd. P.O. Box 270

Jefferson City, MO 65102

STATE FISCAL YEAR PROJECT BUDGETING

				EERING)
			7/2009- 6/2010	7/2010- 6/2014
County: Jackson		Scoping for pavement improvements from Rte. 7 to east of the City limits of Buckner.	5	0
Route: US 24	Job No: 4P2234	Fed State Local		
		0 5 0		
County: Jackson		Scoping for outer road study/design from Courtney Road to Kentucky Road.	5	0
Route: 291 OR	Job No: 4S1940	Fed State Local		
		0 5 0		
County: Jackson		Feasibility study for improvements from Kansas State Line to I-670.	150	0
Route: IS 35	Job No: 412275	Fed State Local		
		0 150 0		
County: Jackson		Scoping for bridge improvements st Southwest Boulevard and BNSF Railroad.	20	0
Route: IS 35	Job No: 4I2277	Fed State Local		
		0 20 0		
County: Jackson		Scoping for bridge improvements to bridge over Southwest Boulevard and BNSF Railroad on southboud I-35.	20	0
Route: IS 35	Job No: 4I2278	Fed State Local		
		0 20 0		
County: Jackson		Scoping to re-align roadway westbound from Sterling Road to Maple Street in Raytown.	10	0
Route: MO 350	Job No: 4S1746	Fed State Local		
		0 10 0		
County: Jackson		Scoping for pavement improvements between 63rd Street and 87th Street in the City of Kansas City.	1	0
Route: IS 435	Job No: 4I2155	Fed State Local		
		$0 \qquad \qquad 1 \qquad \qquad 0$		
County: Jackson		Scoping for pavement improvements from 87th Street to Rte. 71 in the City of Kansas City.	2	0
Route: IS 435	Job No: 4I2156	Fed State Local		
		0 2 0		
County: Jackson		Scoping for improvements to bridge over Missouri River within Kansas City.	1	0
Route: IS 435	Job No: 412263	Fed State Local		
		$0 \qquad \qquad 1 \qquad \qquad 0$		
County: Jackson		Scoping for purpose and need statement, and traffic analysis of I-470 corridor from 39th Street to Blue Ridge Boulevard.	5	0
Route: IS 470	Job No: 4I1942	Fed State Local		
		0 5 0		
County: Jackson		Scoping for pavement treatments from Raytown Road to View High Drive in the City of Kansas City.	2	0
Route: IS 470	Job No: 4I2158	Fed State Local		
		0 2 0		
County: Jackson		Scoping for capacity improvements from 39th Street to Rte. 50 in the cities of Lee's Summit and Independence.	5	0
Route: IS 470	Job No: 4I1942B	Fed State Local	_	1
•		0 5 0		1
County: Jackson		Scoping for interchange improvements at I-70 in the City of Independence.	5	0
Route: IS 470	Job No: 4I1942C	Fed State Local		1
		0 5 0		



Transportation Planning

2217 St. Marys Blvd. P.O. Box 270

Jefferson City, MO 65102

STATE FISCAL YEAR

			PROJECT	BUDGETING EERING)
			7/2009- 6/2010	7/2010- 6/2014
County: Jackson		Scoping for pavement improvements from I-470 to the Jackson County line.	10	0
Route: US 50	Job No: 4P2281	Fed State Local		
		0 10 0		
County: Jackson		Scoping for bridge rehabilitation at Broadway, Charlotte, and Holmes bridges in downtown Kansas City.	200	200
Route: IS 670	Job No: 4I2023	Fed State Local 0 400 0		
0 / 1 1		* ***	_	
County: Jackson Route: IS 670	Job No: 4I1710B	Scoping for lighting Study at Bartle Hall.	5	0
Roule. 13 6/0	JOD NO. 411710B	Fed State Local 0 5 0		
County: Jackson		Scoping for pavement improvements from south of Rte. 40 to Moreland School Road in Blue Springs.	3	0
Route: MO 7	Job No: 4S2162	Fed State Local	3	"
Noute. WO	JUD 140. 432 102			
County: Jackson		Scoping for First Tier Environmental Impact Statement from Kansas State line to just east of I-470 interchange.	50	0
Route: IS 70	Job No: 4I1486B	Fed State Local	30	"
route. 10 70	000 No. 411400D	0 50 0		
County: Jackson		Scoping for bridge improvement on east and westbound bridges from Rte. 7 to the Saline County line.	10	0
Route: IS 70	Job No: 4I1788	Fed State Local	'	"
intouto. IC 10	005 110. 1111 00			
County: Jackson		Scoping for bridge improvements at the Manchester Trafficway within Kansas City.	1	0
Route: IS 70	Job No: 4I1916	Fed State Local		
		$0 \qquad \qquad 1 \qquad \qquad 0$		
County: Jackson		Scoping for pavement treatments at Little Blue Parkway in Independence.	2	0
Route: IS 70	Job No: 412022	Fed State Local		
		0 2 0		
County: Jackson		Scoping to rehabilitate various overhead bridges from 23rd Street to Phelps Road.	20	0
Route: IS 70	Job No: 4I2150	Fed State Local		
		0 20 0		
County: Jackson		Scoping for basic interchange lighting at various locations.	2	0
Route: IS 70	Job No: 4I2199	Fed State Local		
		0 2 0		
County: Jackson		Planning study on Rte. 71 outer roads in the City of Grandview.	5	0
Route: US 71	Job No: 4P2237	Fed State Local		
		0 5 0		
County: Jackson	1 1 M 4B00=0	Improve interchange at 155th Street in the cities of Grandview, Belton and Kansas City.	5	0
Route: US 71	Job No: 4P2256	Fed State Local		
		0 5 0		
County: Jackson	I-b N 400000	Scoping for intersection and roadway improvements to Rte. AA south of relocated Rte. 40 in the city of Grain Valley.	8	9
Route: RT AA	Job No: 4S2029B			
		0 17 0		



Transportation Planning

2217 St. Marys Blvd. P.O. Box 270

Jefferson City, MO 65102

STATE FISCAL YEAR PROJECT BUDGETING

							(ENGIN	EERING)
							7/2009- 6/2010	7/2010- 6/2014
County: Jackson		Scoping for bridge approa	ach repair to improve th	e transition from pavement t	to bridge in the urban		5	0
Route: Var	Job No: 4P2191			Fed	State	Local		
				0	5	0		
County: Platte		Scoping for pavement reh	abilitation from Rte. N	to Rte. 1.			5	0
Route: MO 152	Job No: 4S1926			Fed	State	Local		
				0	5	0		
County: Platte		Scoping for pavement trea	atments from Rte. 9 to	64th Street (Prairie View) in	Kansas City.		2	0
Route: OR 29	Job No: 4I2185			Fed	State	Local		
				0	2	0		
ounty: Platte		Scoping to improve bridge	es at Rte. 45, 56th Stre	et, 72nd Street, and Route A	\ A.		5	0
Route: IS 29	Job No: 412221			Fed	State	Local		
				0	5	0		
ounty: Platte		Scoping for pavement trea	atments from Cosby to	Roanridge in the City of Kar	nsas City.		2	0
oute: MO 45	Job No: 4P2169		•	Fed	State	Local		
				0	2	0		
ounty: Platte		Scoping for roadway impr	ovements from Route I	K to I-435 in Platte County.			5	0
oute: MO 45	Job No: 4U1108C			Fed	State	Local		
				0	5	0		
ounty: Platte		Scoping for bridge improv	rements from I-29 interd	change to north end of Misso	ouri River bridge.		2	0
oute: IS 635	Job No: 4I1643	cooping to anage impro-		Fed	State	Local	_	
				0	2	0		
ounty: Platte		Scoping for grading pavir	ng and drainage to upg	rade to 4 lanes from Gatewa	av to Old Pike		2	0
oute: US 69	Job No: 4P1750	cooping for grading, pavil	ig and dramage to apg	Fed	State	Local	_	•
	000			0	2	0		
ounty: Platte		Sconing for payement imp	provements from NW C	ateway Avenue to Rte. 9 (R	Piverway Blyd)		3	0
oute: US 69	Job No: 4S2171	ecoping for pavement imp	orovernento ironi i i i i	Fed	State	Local		
oute. 00 00	005 No. 402 II I			0	3	0		
ounty: Platte		Scoping for bridge replace	ament at Line Creek in	the City of Piverside		•	10	10
oute: US 69	Job No: 4S2206	Scoping for bridge replace	cilient at Line Greek in	Fed	State	Local	'0	'0
outc. OO 03	005 No. 402200			0	20	0		
ounty: Platte		Scoping for bridge improv	romante over the Misse		20	V	20	0
ounty. Platte oute: US 69	Job No: 4P2279	Scoping for bridge improv	cilicilis over the Misso	Fed	State	Local	20	"
.outc. 00 03	300 NO. 4F 22/9			0	20	0		
ounty: Various		Cooping to ungrade access	trail and tarminals at	vious locations in the unber-		U		_
ounty: Various loute: Var	Job No: 4P2207	Scoping to upgrade guard	ıran enu terminais at va	rious locations in the urban	State	Logal	5	0
oute. Val	JUD INU. 4F22U1			Fed	State 5	Local 0		
		т. 1	C+-+-	<u> </u>	3	U		
		Fed 0	State 1,023	Local 0	District Engir	neering Total:	784	239
		U	1,023	U	District Engli	icering rotal.	104	



Transportation Planning

2217 St. Marys Blvd. P.O. Box 270

Jefferson City, MO 65102

Phone (573) 526-8058 Fax (573) 526-8052

				EERING)
			7/2009- 6/2010	7/2010- 6/2014
County: Benton		Scoping for pavement improvements from south of Rte. 52 Jct. to Warsaw adjacent to new lanes.	56	61
Route: US 65	Job No: 5P0915	Fed State Local		
		0 117 0		
County: Benton Route: MO 7	Job No: 5P0933	Scoping for bridge rehabilitation over the Osage River, 1.4 miles west of Rte. 65 north junction. Project involves bridge A3017.	5	5
		Fed State Local		
		0 10 0		
County: Benton		Scoping for pavement improvements from Rte. PP in Tightwad to Rte. 65 in Warsaw.	75	50
Route: MO 7	Job No: 5P2155	Fed State Local		
		0 125 0		
County: Benton		Scoping for bridge improvements over Truman Reservoir, 4.5 miles west of Rte. 65. Project involves bridge A3692.	10	42
Route: RT T	Job No: 5S2180	Fed State Local		
		0 52 0		
County: Boone		Scoping and design for a full diamond interchange at Rte. 63 and Rte. H intersection.	100	0
Route: US 63	Job No: 5P0738	Fed State Local		
		0 100 0		
County: Boone		Scoping for interchange capacity and safety improvements at Rte. 63 and WW in the City of Columbia.	5	0
Route: US 63	Job No: 5P0891	Fed State Local	J	"
rtoute. 30 00	005 110: 01 000 1			
County: Boone		Scoping for pavement improvements on northbound lanes from 0.5 mile north of Rte. 124 to the Randolph County line.	10	0
Route: US 63	Job No: 5P0964	Fed State Local	10	"
reduce. OO 00	000 110. 01 0304	0 10 0		
County: Boone		Scoping for bridge improvements on four bridges in the westbound lanes at various locations in Columbia. Includes	5	10
Route: IS 70	Job No: 5l2172	Bridge L0284 over Rte. 763, L0845 over West Blvd., L0846 over Garth Blvd. and L0947 over Hominy Creek.	5	10
Noute. 13 70	300 NO. 312 172	Fed State Local		
		0 15 0		
County: Boone		Scoping for pavement improvements on the eastbound lanes from the Lake of the Woods interchange to the bridge over	5	10
Route: IS 70	Job No: 5l2176	Cedar Creek (L0332).	5	10
		Fed State Local		
		0 15 0		
County: Boone		Scoping to complete environmental study from Rte. 63 to I-70 in Columbia.	20	0
Route: 740	Job No: 5S0636	Fed State Local		
		0 20 0		
County: Boone Route: MO 740	Job No: 5S0842	Scoping for roadway improvements to reduce congestion and improve safety from I-70 to Rte. TT (Broadway) in Columbia.	10	0
		Fed State Local		
		0 10 0		
County: Boone		Scoping for pavement improvements at the intersection of Brown Station Road.	2	0
Route: RT B	Job No: 5S2165	Fed State Local	-	"
ROULE RIB				



Transportation Planning

2217 St. Marys Blvd. P.O. Box 270

Jefferson City, MO 65102

STATE FISCAL YEAR PROJECT BUDGETING

		(ENGIN	EERING)
		7/2009- 6/2010	7/2010- 6/2014
Job No: 5S2182	Scoping for bridge and roadway improvements from 0.1 mile north of Perche Creek to 0.5 mile north of the Columbia city limits. Project includes bridges A0557 over Perche Creek and A0558 over Rocky Fork Creek.	5	25
	Fed State Local 0 30 0		
Job No: 5S0927	Scoping for bridge improvements on two bridges over Stinson Creek. Project involves bridges H0645 and 1555013 (maintained by City of Fulton).	10	0
	Fed State Local 0 10 0		
	Scoping for pavement improvements on eastbound lanes from the crossover at Old Rte. 54 to the Audrain County line.	5	5
Job No: 5P0959	Fed State Local 0 10 0		
Job No: 5P0956	Scoping for pavement improvements on eastbound lanes from 0.1 mile east of Rte. AA/OO interchange to County Road 318.	2	5
	Fed State Local 0 7 0		
Job No: 5P0958	Scoping for pavement improvements on westbound lanes from Audrain County line to crossover at Old Rte. 54. Fed State Local	5	5
Job No: 5P2156	Scoping and design for a bicycle/pedestrian bridge attachment across the Missouri River at the Cole/Callaway County	150	0
333 1131 31 2133	Fed State Local 0 150 0		
	Scoping for environmental and location study for new AmerenUE powerplant access southwest of Fulton.	5	0
Job No: 5P2161	Fed State Local 0 5 0		
Job No: 5P2175	Scoping for pavement improvements on the westbound lanes from 0.4 mile west of Rte. AA/OO interchange in Holts Summit to the Missouri River Bridge.	5	10
	Fed State Local 0 15 0		
Job No: 510972	Scoping for pavement improvements on the westbound lanes from the Rte. D overpass, 2.0 miles west of Williamsburg, to Auxvasse Creek.	2	2
	Fed State Local 0 4 0		
Joh No: 550906	Scoping for consultant design of interchange south of Edgewood Drive.	5	0
005 No. 350300	0 5 0		
Job No: 5S0906B		10	0
	Fed State Local 0 10 0		
	Job No: 580927 Job No: 5P0959 Job No: 5P0956 Job No: 5P0958 Job No: 5P2156 Job No: 5P2161 Job No: 5P2175 Job No: 510972 Job No: 5S0906	Job No: \$\$2182 limits. Project includes bridges A0557 over Perche Creek and A0558 over Rocky Fork Creek. Gastac Local O 30 O	Scoping for bridge and roadway improvements from 0.1 mile north of Perche Creek to 0.5 mile north of the Columbia city 5 limits. Project includes bridges A0557 over Perche Creek and A0558 over Rocky Fork Creek. State Source A0558 over Rocky Fork Creek. State Local 30 0 10 0 10 0



Transportation Planning

2217 St. Marys Blvd. P.O. Box 270

Jefferson City, MO 65102

STATE FISCAL YEAR PROJECT BUDGETING

			(ENGIN	EERING)
			7/2009- 6/2010	7/2010- 6/2014
County: Cole		Scoping for pavement improvements on the westbound lanes from Truman Boulevard to 0.6 mile west of Rte. D.	15	35
Route: US 50	Job No: 5P0965	Fed State Local		
		0 50 0		
County: Cole		Scoping for pavement improvements on the eastbound lanes from 0.6 mile west of Rte. D to Truman Boulevard.	15	35
Route: US 50	Job No: 5P0966	Fed State Local		
		0 50 0		
County: Cole Route: US 50	Job No: 5P0969	Scoping for pavement improvements on eastbound lanes from 0.1 mile west of Lisletown Road to the concrete pavement just west of Big Meadows Road.	5	10
		Fed State Local		
		0 15 0		
County: Cole Route: US 50	Job No: 5P0820E	Scoping for an environmental impact statement and location study from Missouri Blvd. to Eastland Drive in Jefferson 3 City.	20	0
		Fed State Local		
		0 20 0		
County: Cole Route: US 54	Job No: 5P2174	Scoping for pavement improvements from the Missouri River Bridge to 0.25 mile west of Stadium Blvd. in Jefferson City. Includes ramps at Rte. 50/54/63 interchange (tri-level).	5	10
		Fed State Local		
		0 15 0		
County: Cooper Route: IS 70	Job No: 512169	Scoping for pavement improvements on eastbound lanes from 1.2 miles east of the Lamine River to 0.4 miles west of Rte. 87.	10	5
		Fed State Local		
		0 15 0		
County: Cooper		Scoping for pavement improvements from I-70 north to Main St. (old Rte. B) in Boonville.	5	10
Route: MO 87	Job No: 5S2177	Fed State Local		
		0 15 0		
County: Gasconade		Scoping for intersection improvements at Rte. J, 6.0 miles west of Hermann.	5	10
Route: MO 100	Job No: 5S2181	Fed State Local		
		0 15 0		
County: Miller Route: MO 17	Job No: 5P0928	Scoping for bridge improvements over Saline Creek, 3.2 miles north of Rte. 52, near Tuscumbia. Project involves bridge H0119.	100	100
		Fed State Local		
		0 200 0		
County: Miller		Scoping for safety improvements at the intersection of Rte. 17, in Iberia.	5	5
Route: MO 42	Job No: 5P2183	Fed State Local	-	
		0 10 0		
County: Moniteau Route: MO 5	Job No: 5P2158	Scoping for pavement improvements from Rte. 50 in Tipton to Rte. 52 west junction, in Versailles. Includes Rte. 52 from Rte. 5 east junction to Rte. C.	70	68
		Fed State Local		
		0 138 0		



Transportation Planning

2217 St. Marys Blvd.

P.O. Box 270 Jefferson City, MO 65102

Phone (573) 526-8058 Fax (573) 526-8052

STATE FISCAL YEAR

							PROJECT I	BUDGETING EERING)
							7/2009- 6/2010	7/2010- 6/2014
County: Morgan Route: MO 5	Job No: 5P2160	Scoping for pavement improjunction.	vements from the Rt	e. 52 west junction in Vers	sailles to 0.2 mile soutl	n of Rte. TT south	20	0
				Fed	State	Local		
				0	20	0		
County: Osage		Scoping for roadway improv	ements from Sugar (Creek to 2.0 miles south or	f Rte. B, near Meta.		10	0
Route: MO 133	Job No: 5P2167	, ,	· ·	Fed	State	Local		
				0	10	0		
County: Osage		Scoping for environmental w	ork from Rte. 50 to t	he existing four-lane in Ro	olla.		10	0
Route: US 63	Job No: 5P0950			Fed	State	Local		
				0	10	0		
County: Osage		Scoping for pavement impro	vements from 0.5 mi	ile south of Rte. 50 to Rte.	P in Freeburg.		10	0
Route: US 63	Job No: 5P2157			Fed	State	Local		
				0	10	0		
County: Pettis		Scoping for bridge improven	nents over Flat Creel	k, 2.6 miles south of Rte. 5	0. Involves bridge A2	124.	10	0
Route: RT U	Job No: 5S2150			Fed	State	Local		
				0	10	0		
		Fed	State	Local				
		0	1,340	0	District Engi	neering Total:	822	518



Transportation Planning

2217 St. Marys Blvd. P.O. Box 270

Jefferson City, MO 65102

Phone (573) 526-8058 Fax (573) 526-8052

						EERING)
					7/2009- 6/2010	7/2010- 6/2014
County: Franklin		Scoping for pavement treatment from the Gasconade County line to Rte. KK.			70	30
Route: MO 100	Job No: 6P2204	Fed	State	Local		
		0	100	0		
County: Franklin		Scoping for pavement treatment from Rte. AT to I-44 in Gray Summit.			35	10
Route: MO 100	Job No: 6P2206	Fed	State	Local		
		0	45	0		
County: Franklin		Scoping for intersection improvements at Rte. MM in Gray Summit.			5	0
Route: MO 100	Job No: 6S2227	Fed	State	Local		
		0	5	0		
County: Franklin		Scoping for pavement improvements from Rte. H to north outer road I-44.			5	4
Route: MO 185	Job No: 6S2193	Fed	State	Local		
		0	9	0		
County: Franklin		Scoping from safety improvements at Rte. 50.			10	5
Route: IS 44	Job No: 612295	Fed	State	Local		
		0	15	0		
County: Franklin		Scoping to rebuild pavement from Pin Oak Creek to Rte. 100 West.			1	10
Route: IS 44	Job No: 6l2011B	Fed	State	Local		
		0	11	0		
County: Franklin		Scoping to relocate north outer road and the signalization of Rte. 47 at the I-4	14 interchange in St.	Clair.	10	20
Route: MO 47	Job No: 6P2286	Fed	State	Local		
		0	30	0		
County: Franklin		Scoping for pavement improvements from Rte. 100 to Rte. 47.			17	10
Route: RT A	Job No: 6S2194	Fed	State	Local		
		0	27	0		
County: Franklin		Scoping for pavement treatment from Rte. 50 to Rte. 100.			20	10
Route: RT AT	Job No: 6S2205	Fed	State	Local		
		0	30	0		
County: Franklin		Scoping for safety improvements at various locations on Rte. T and Rte. V.			5	0
Route: RT T	Job No: 6S2228	Fed	State	Local		
		0	5	0		
County: Franklin		Scoping to improve existing ITS devices at various locations in Franklin Cour	ntv.		90	140
Route: Var	Job No: 612298	Fed	State	Local		
		0	230	0		
County: Jefferson		Scoping to install lighting facilities at Rte. M.			5	7
Route: MO 21	Job No: 6P2292	Fed	State	Local		
		0	12	0		1
County: Jefferson		Scoping to resurface pavement from Rte. PP to Rte. B.			100	165
Route: MO 30	Job No: 6S2077	Fed	State	Local	'	
		0	265	0		1



Transportation Planning

2217 St. Marys Blvd.

P.O. Box 270 Jefferson City, MO 65102

STATE FISCAL YEAR

						PROJECT I	BUDGETING EERING)
						7/2009- 6/2010	7/2010- 6/2014
County: Jefferson		Scoping to rehabilitate bridge over Glaize Creek south of Rte.	MM.			10	20
Route: US 61	Job No: 6S2093		Fed	State	Local		
			0	30	0		
County: Jefferson		Scoping for roadway improvements from Rte. 30 to Rte. 21.		_		30	10
Route: RT B	Job No: 6S2191		Fed	State	Local		
			0	40	0		
County: Jefferson	I-I-N000007F	Scoping to widen Rte. MM to 5 lanes, new connection Dulin C				450	180
Route: RT MM	JOD NO: 652027E	Hillsboro House Springs Road to Rte. 30 and new connection	Fed				
			0	State 630	Local 0		
O		Occasion for a second and about designed and a formation of the second and a second a second and	<u> </u>		U		
County: Jefferson Route: RT Z	Job No: 3S2009L	Scoping for pavement and shoulder improvements from Rte.	Fed Fed	State	Local	5	0
Roule. RIZ	JOD INO. 352009L		0	5	0		
County St Charles		Scoping for grading, drainage, paving and bridges for Page Av			U	10	0
County: St. Charles Route: 364	Job No: 6U1028	Scoping for grading, drainage, paving and bridges for Page Av	venue from Rie. Fed	. N (MIC Rivers Maii D State	Local	10	"
Roule. 364	JOD 140. 60 1026		reu	10	0		
County St Charles		Cooping for grading poving lighting signals one way outer to	odo and bridge		-	1,700	0
County: St. Charles Route: 364	lob No: 6111028E	Scoping for grading, paving, lighting, signals, one way outer roll west of Central School Rd.	bads and bridge	s Rte. 94 at Mid Rive	rs Mail Dr. to .3 mile	1,700	"
Roule. 364	JUD INO. 60 1026	west of Certifal School Ru.	Fed	State	Local		
			1.360	340	0		
County: St. Charles		Scoping for grading, drainage, bridges and interchange for Pa	-10 0 0		and to McCluer Poad	10	0
Route: 364	Job No: 6U1028 E		Fed	State	Local	10	"
10ute. 30-	30D NO. 00 1020 L	,	0	10	0		
County: St. Charles		Scoping for pavement treatment east and west of Rte. DD (we	ethound lanes		· ·	5	0
Route: US 40	Job No: 6P2275	Scoping for pavement treatment east and west of rite. DD (we	Fed	State	Local	3	"
route. 30 40	000 NO. 01 2210		0	5	0		
County: St. Charles		Scoping for bridge maintenance on the Lewis Bridge over the	Missouri River			100	0
Route: US 67	Job No: 6P2031	Ocoping for bridge maintenance on the Lewis Bridge over the	Fed	State	Local	100	"
toute. GG C.	000 110. 01 200 1		0	100	0		
County: St. Charles		Scoping to replace fence along I-70 South Outer Road from D	ardenne Creek	to west of Rte. C.		5	0
Route: IS 70	Job No: 611751	cooping to replace ferroe along 1.70 countries at 1.70 countries a	Fed	State	Local	· ·	•
. 10 . 10	000 1101 0111 01		0	5	0		
County: St. Charles		Scoping to add a westbound through lane from TR Hughes Bo	ulevard interch	ange to Rte. K		5	0
Route: IS 70	Job No: 612002	cooping to dud a woodboard among that of the transfer be	Fed	State	Local	· ·	•
. 100.101	000 110. 0.2002		0	5	0		
County: St. Charles		Scoping for pavement treatment from the Warren County line	to Lake Saint Lo	ouis Boulevard		60	120
Route: OR 70	Job No: 6I2241	335pg for paromone a salamone from the realism country line	Fed	State	Local		.20
			0	180	0		
County: St. Charles		Scoping for pavement treatment from Rte. 79 to Rte. 94.	· · ·		•	50	50
obunty. On Onanies	Job No: 612240	cooping for purement treatment from two. 70 to two. 94.	Fed	State	Local		"
Route: OR 70	JOD NO 612240		reo	otate	LOCAL		



Transportation Planning

2217 St. Marys Blvd. P.O. Box 270

Jefferson City, MO 65102

Phone (573) 526-8058 Fax (573) 526-8052

STATE FISCAL YEAR

			PROJECT	BUDGETING EERING)
			7/2009- 6/2010	7/2010- 6/2014
County: St. Charles Route: IS 70	Job No: 6l2276	Scoping for pavement treatment from Rte. K to Rte. C. Fed State Local	5	0
		0 5 0		
County: St. Charles		Scoping for pavement treatment from Wentzville Parkway to Lake St. Louis Boulevard.	5	0
Route: IS 70	Job No: 612277	Fed State Local		
		0 5 0		
County: St. Charles		Scoping to add left turn lanes at Rte. Y and Hackmann Road.	20	10
Route: MO 79	Job No: 6P2201	Fed State Local		
		0 30 0		
County: St. Charles		Scoping to add left turn lane at Vomund Road and Dyer Road.	40	25
Route: MO 79	Job No: 6P2294	Fed State Local		
		0 65 0		
County: St. Charles		Scoping to improve signal facility to arterial ITS requirements from I-70 to Rte. 40.	70	120
Route: MO 94	Job No: 6S1837	Fed State Local		
		0 190 0		
County: St. Charles		Scoping for pavement improvements and shoulder widening from west of Rte. D to Walnut Springs Drive.	5	0
Route: MO 94	Job No: 3S2009J	Fed State Local		
		0 5 0		
County: St. Charles		Scoping for shoulder improvements from Burlington Northern railroad to Rte. H/J interchange.	5	0
Route: MO 94	Job No: 3S2009K			
		0 5 0		
County: St. Charles Route: RT C	Job No: 6S2274	Scoping to construct the I-70 Reliever Road from Rte 370 to Rte. 79 from 1.0 mile north of Salt River Road to Salt River Road.	5	0
		Fed State Local		
		0 5 0		
County: St. Charles		Scoping for pavement improvements from Rte. Z to Rte. 94.	5	0
Route: RT D	Job No: 6S2192	Fed State Local		
		0 5 0		
County: St. Charles		Scoping to widen pavement and add shoulders from 0.25 mile west of Rte. 40/61 to 0.35 mile east of Sommers Road.	23	0
Route: RT DD	Job No: 6S2281	Fed State Local		
		0 23 0		
County: St. Charles		Scoping to improve the existing ITS devices from I-70 to I-64.	60	60
Route: RT K	Job No: 6Q1846	Fed State Local		
		0 120 0		
County: St. Charles		Scoping to construct a soundwall at Clear Creek Drive.	5	0
Route: RT K	Job No: 6S2137	Fed State Local		
		0 5 0		
County: St. Charles		Scoping for capacity improvement of left turn lane and shoulders from Round Tower East Drive to Weiss Road.	10	0
Route: RT N	Job No: 6S2101	Fed State Local	1 .	
		0 10 0		1



Transportation Planning

2217 St. Marys Blvd. P.O. Box 270

Jefferson City, MO 65102

STATE FISCAL YEAR PROJECT BUDGETING

				EERING)
			7/2009- 6/2010	7/2010- 6/2014
County: St. Charles		Scoping to replace culverts east and west of Parr Road intersection.	10	0
Route: RT P	Job No: 6S2088	Fed State Local		
		0 10 0		
County: St. Louis		Scoping to rehabilitate and widen bridge at Rte. 100.	5	5
Route: MO 109	Job No: 6S1974	Fed State Local		
		0 10 0		
County: St. Louis		Scoping for roundabout at Pond Grover Loop Road.	50	10
Route: MO 109	Job No: 6S2046	Fed State Local		
		0 60 0		
County: St. Louis		Scoping for pavement treatment from south of Rte. 100 to the Meramec River.	400	120
Route: MO 109	Job No: 6S2198	Fed State Local		
		0 520 0		
County: St. Louis		Scoping for signal and lighting reconstruction at Lucas and Hunt Road.	10	0
Route: MO 115	Job No: 6P2264	Fed State Local		
		0 10 0		
County: St. Louis		Scoping for signal and lighting reconstruction at Brown Road.	10	0
Route: MO 115	Job No: 6P2265	Fed State Local		
		0 10 0		
County: St. Louis		Scoping to relocate MSD sewer facilities from north of St. Luke's Hospital Drive to north of Rte. AB.	300	0
Route: MO 141	Job No: 6U0807D			
		0 300 0		
County: St. Louis Route: MO 21	Job No: 6P2296	Scoping to improve signal facilities to arterial ITS on Rte. 21 from Rte. 141 to Rte. 30 and on Rte. 231 from Sappington Barracks Road to Becker Road.	1	180
		Fed State Local		
		0 181 0		
County: St. Louis		Scoping for signal and lighting reconstruction at Sappington Road.	5	0
Route: MO 231	Job No: 6S2217	Fed State Local		
		0 5 0		
County: St. Louis		Scoping for signal and lighting reconstruction at Hoffmeister Avenue.	10	0
Route: MO 231	Job No: 6P2266	Fed State Local	'*	*
		0 10 0		
County: St. Louis		Scoping for signal and lighting reconstruction at Telegraph Road/Kingston Drive.	10	0
Route: MO 231	Job No: 6P2267	Fed State Local	'*	*
	332 . 13. 3. ==3.	0 10 0		
County: St. Louis		Scoping to install lighting facilities at Fine Road.	5	7
Route: MO 231	Job No: 6P2291	Fed State Local	1	'
touto. MO 201	000 NO. 01 2291	0 12 0		
County: St. Louis		Scoping for signal and lighting reconstruction at Buckley Road.	10	0
Route: MO 267	Job No: 6S2268		"	"
Noute. IVIO 201	JUD INU. 032200	Fed State Local 0 10 0		
		V 10 U		



Transportation Planning

2217 St. Marys Blvd.

P.O. Box 270 Jefferson City, MO 65102

STATE FISCAL YEAR

			PROJECT I	BUDGETING EERING)
			7/2009- 6/2010	7/2010- 6/2014
County: St. Louis		Scoping for signal and lighting reconstruction at Reavis Barracks Road.	10	0
Route: MO 267	Job No: 6S2269	Fed State Local		
		0 10 0		
County: St. Louis		Scoping to rehabilitate bridge over Conway Road.	43	43
Route: IS 270	Job No: 612090	Fed State Local		
0 1 01 1			_	
County: St. Louis Route: IS 270	Job No: 6l2231	Scoping for pavement treatment at the Rte. H (Riverview) interchange. Fed State Local	5	10
Roule. 13 2/0	JOD INO. 61223 1	Fed State Local 0 15 0		
County: St. Louis		<u> </u>	165	490
Route: IS 270	Job No: 6l2233	Scoping for bridge improvements at Rte. AC. Fed State Local	165	490
Noute. 13 270	JOD NO. 612233	0 655 0		
County: St. Louis		Scoping for barrier wall upgrade from Rte. N to Rte. AC.	15	15
Route: IS 270	Job No: 6 2245	Fed State Local	13	13
10dic. 10 270	305 No. 0122-13	0 30 0		
County: St. Louis		Scoping for signing and striping improvements from McDonnell Blvd to east of Rte. 367.	5	0
Route: IS 270	Job No: 612288	Fed State Local		"
Noute. 10 210	000 110. 012200	0 5 0		
County: St. Louis		Scoping to improve existing ITS devices from Rte. B/NN to River Des Peres Blvd.	60	90
Route: MO 30	Job No: 6Q1845	Fed State Local	"	""
rtoute. In C CC	000 110. 041010	0 150 0		
County: St. Louis		Scoping for signal and lighting improvement at Seibert.	5	0
Route: MO 30	Job No: 6S2219	Fed State Local		
		0 5 0		
County: St. Louis		Scoping to improve the existing ITS devices from Rte. 100 to Ferguson Avenue.	60	65
Route: MO 340	Job No: 6Q1847	Fed State Local		
		0 125 0		
County: St. Louis		Scoping to replace aged lighting facilities at Tempo Road.	10	0
Route: MO 340	Job No: 6P2270	Fed State Local		
		0 10 0		
County: St. Louis		Scoping for signal and lighting facility reconstruction and turning radius improvements at Rte. JJ (Ballas Road).	5	10
Route: MO 340	Job No: 6P2273	Fed State Local		
		0 15 0		
County: St. Louis Route: MO 366	Job No: 6S2255	Scoping for signal modifications, pedestrian accomodations, and sidewalks from McKenzie Road to Kenrick Manor Road.	10	7
		Fed State Local		
		0 17 0		
County: St. Louis Route: US 40	Job No: 6P1436	Scoping to construct a new bridge and rehabilitate existing bridge to connect a new outer roadway from 1 mile west of to 1 mile east of Missouri River.	800	0
		Fed State Local		
		640 160 0		



Transportation Planning

2217 St. Marys Blvd. P.O. Box 270

Jefferson City, MO 65102

Phone (573) 526-8058 Fax (573) 526-8052

					(ENGIN	EERING)
					7/2009- 6/2010	7/2010- 6/2014
County: St. Louis		Scoping for pavement treatment from east of Boone's Crossing to east of S	Spirit Blvd. in the Ches	terfield Valley.	40	85
Route: OR 40	Job No: 612199	Fed	State	Local		
		0	125	0		
County: St. Louis		Scoping for pavement treatment east and west of Antire Road.			10	0
Route: IS 44	Job No: 612026	Fed	State	Local		
		0	10	0		
County: St. Louis		Scoping to rehabilitate retaining wall from Big Bend Blvd. to west of Elm Av	enue.		30	0
Route: IS 44	Job No: 612239	Fed	State	Local		
		0	30	0		
County: St. Louis		Scoping to complete Access Justification Report (AJR) to add westbound r	amps to I-44 at Rte. 6	6 State Park.	25	0
Route: IS 44	Job No: 612263	Fed	State	Local		
		0	25	0		
County: St. Louis		Scoping for pavement treatment from the Franklin County line to east of Six	x Flags Road.		5	0
Route: IS 44	Job No: 612278	Fed	State	Local		
	000	0	5	0		
County: St. Louis		Scoping for a traffic/operations study at the I-270 interchange.	-	•	177	0
Route: IS 44	Job No: 612285	Fed	State	Local	'''	"
(outc. 10 44	005 No. 012203	159	18	0		
County: St. Louis		Scoping for pavement and shoulder treatment to eliminate ponding from we			80	0
Route: IS 44	Job No: 6 2299	Fed	State	Local	00	"
Noute. 13 44	30D NO. 012299	0	80	0		
County: St. Louis		Scoping for roadway improvements from Rte. 61 to south of Richardson Ro		<u> </u>	10	25
Route: IS 55	Job No: 6 2135		State	Local	10	25
Route. 13 55	JOD NO. 612 135	Fed 0	35	Local 0		
2		<u> </u>	33	U	_	
County: St. Louis	I-I- N 010040	Scoping for signal and lighting reconstruction at Bayless.	G	Y 1	5	0
Route: IS 55	Job No: 612218	Fed	State	Local		
		v	5	0		
County: St. Louis		Scoping to improve signal facilities to arterial ITS from Rte. 267 to Rte. 110			90	120
Route: US 61	Job No: 6Q1843	Fed	State	Local		
		0	210	0		
County: St. Louis		Scoping to resurface from I-270 to Norfolk Southern Railroad.			125	500
Route: US 67	Job No: 6S1957	Fed	State	Local		
		0	625	0		
County: St. Louis		Scoping for bridge improvements at Deer Creek.		<u> </u>	5	24
Route: US 67	Job No: 6S2210	Fed	State	Local		
		0	29	0		
County: St. Louis		Scoping to replace lighting facilities at I-64.			5	12
Route: US 67	Job No: 6S2215	Fed	State	Local		
		0	17	0	1	



Transportation Planning

2217 St. Marys Blvd. P.O. Box 270

Jefferson City, MO 65102

			PROJECT I	SCAL YEAR BUDGETING EERING)
			7/2009- 6/2010	7/2010- 6/2014
County: St. Louis Route: IS 70	Job No: 6l2104	Scoping to rehabilitate (preventive and routine maintenance including expansion devices and approach pavements) of 11 bridges at the I-170 interchange.	25	575
		Fed State Local 0 600 0		
County: St. Louis		Scoping for pavement treatment on the Earth City interchange.	40	40
Route: IS 70	Job No: 6l2238	Fed State Local 0 80 0		
County: St. Louis Route: IS 70	Job No: 6l2232	Scoping for bridge improvements at I-270 directional interchanges. Fed State Local	200	620
	000 NO. 012202	0 820 0		
County: St. Louis Route: IS 70	Job No: 6l2244	Scoping for guardrail upgrades at I-170 interchange. Fed State Local	3	3
Noute. 13 70	300 No. 612244	0 6 0		
County: St. Louis Route: IS 70	Job No: 6l2271	Scoping to replace aged lighting facilities at Fee Fee Road.	10	0
Roule. 13 70	JOD NO. 612271	Fed State Local 0 10 0		
County: St. Louis		Scoping to add guardrail, signing, barrier wall from Jennings Station Road to west of I-170.	10	0
Route: IS 70	Job No: 6I2287	Fed State Local 0 10 0		
County: St. Louis		Scoping for bridge improvements at Hibler Creek.	5	32
Route: RT AB	Job No: 6S2211	Fed State Local 0 37 0		
County: St. Louis		Scoping for pavement treatment from Coldwater Creek to Rte. 67.	30	30
Route: RT AC	Job No: 6S2230	Fed State Local 0 60 0		
County: St. Louis		Scoping for pavement treatment from Rte. 180 to Rte. 67.	50	50
Route: RT B	Job No: 6S2229	Fed State Local 0 100 0		
County: St. Louis Route: RT D	Job No: 6P2297	Scoping to improve signal facilities to arterial ITS on Rte. D from I-270 to Skinker Blvd, on Rte. 180 from I-270 to Skinker Blvd and on Rte. 115 from I-70 to Goodfellow Blvd.	1	130
		Fed State Local		
County: St. Louis		0 131 0 Scoping for signal improvement at I-270 and Connolly Road at McCluer High School.	5	4
Route: RT N	Job No: 6S2179	Fed State Local		
County: St. Louis City		0 9 0 Scoping for pavement treatment from the St. Louis City limits to Spring Avenue.	20	15
Route: MO 100	Job No: 6P2236	Fed State Local	20	'3
Country St. Louis City		0 35 0	40	
County: St. Louis City Route: MO 100	Job No: 6P2280	Scoping to improve existing ADA ramps from Broadway Street to McCausland Avenue. Fed State Local	10	2
		0 12 0		



Transportation Planning

2217 St. Marys Blvd. P.O. Box 270

Jefferson City, MO 65102

Phone (573) 526-8058 Fax (573) 526-8052

			(ENGINE	EERING)
			7/2009- 6/2010	7/2010- 6/2014
county: St. Louis City coute: MO 115	Job No: 6P2237	Scoping for pavement treatment on Rte 115 from the St. Louis City limits to Salisbury Street and Salisbury Street from Natural Bridge Road to I-70.	30	30
		Fed State Local		
		0 60 0		
ounty: St. Louis City		Scoping to replace aged lighting facilities from Riverview Drive to east of I-170.	10	0
loute: IS 270	Job No: 612272	Fed State Local		
		0 10 0		
ounty: St. Louis City		Scoping to replace existing signal and lighting facilities at Morganford Road.	5	15
oute: MO 30	Job No: 6P2289	Fed State Local		
		0 20 0		
ounty: St. Louis City		Scoping to replace existing signal and lighting facilities at Arsenal Avenue.	5	15
oute: MO 30	Job No: 6P2290	Fed State Local		
		0 20 0		
ounty: St. Louis City		Scoping for pavement treatment from the St. Louis City limits to Brannon Avenue.	15	15
oute: MO 366	Job No: 6S2234	Fed State Local		
		0 30 0		
ounty: St. Louis City		Scoping to remove and replace existing bridge deck and roadway improvements at Jamison Avenue.	20	0
oute: IS 44	Job No: 612089	Fed State Local		
		0 20 0		
ounty: St. Louis City		Scoping to resurface from I-44 to 4500 South Broadway.	30	30
oute: IS 55	Job No: 612125	Fed State Local		
		0 60 0		
ounty: St. Louis City oute: IS 55	Job No: 6I2301	Scoping to construct new two bridges over River Des Peres at grade and connecting Germania Avenue with Carondolet Avenue at the on and off ramps of I-55.	250	350
		Fed State Local		
		0 600 0		
ounty: St. Louis City		Bridge painting on the Poplar Street bridge. Project involves bridge A1500.	50	0
oute: IS 55	Job No: 612302	Fed State Local		
		0 50 0		
ounty: St. Louis City oute: IS 64	Job No: 6l2020	Scoping to rehabilitate bridge deck from 21st Street to Broadway, from Broadway to the Poplar Street Bridge and resurface on the I-64 Poplar Street Bridge Approach from 21st St. to the Poplar St. Bridge.	300	450
		Fed State Local		
		0 750 0		
ounty: St. Louis City oute: IS 64	Job No: 6l2021	Scoping to repair the conventional deck from 21st Street to Broadway, from Broadway to the Poplar St. Bridge and resurface on the I-64 Poplar St. Bridge Approach from 21st Street to Poplar St. Bridge.	300	450
		Fed State Local		
		0 750 0		
ounty: St. Louis City		Scoping for bridge improvements on eastbound I-64 on-ramp at 22nd Street.	10	40
oute: IS 64	Job No: 612222	Fed State Local		
		0 50 0		



Transportation Planning

2217 St. Marys Blvd.

P.O. Box 270

STATE FISCAL YEAR PROJECT BUDGETING

Dollars In Thousands

Jefferson City, MO 65102 Phone (573) 526-8058 Fax (573) 526-8052

								(ENGIN	EERING)
								7/2009- 6/2010	7/2010- 6/2014
County: St. Louis City		Scoping for bridge improve	ments on the westboo	und I-64 on-ramp at	14th Str	reet.		5	20
Route: IS 64	Job No: 612223			Fe	ed	State	Local		
				(0	25	0		
County: St. Louis City		Scoping for safety and sign	nal improvements at 1	4th Street, Jeffersor	Street,	Martin Luther King D	rive and Pendleton.	10	12
Route: RT D	Job No: 6S2212		·	Fe	ed	State	Local		
				(0	22	0		
County: St. Louis City		Scoping for safety and sign	nal improvements at H	lamilton Avenue and	d Goodfe	ellow Boulevard.		10	12
Route: RT D	Job No: 6S2213	, , ,	•		ed	State	Local		
				(0	22	0		
County: St. Louis City		Scoping for signal improve	ments at Skinker Ave	nue, Hodiamont Ave	enue and	d Tucker Boulevard.		15	10
Route: RT D	Job No: 6S2242	1 0 0 1			ed	State	Local		
					0	25	0		
County: Various		Scoping estimates for proje	ects in the district.					60	0
Route: Var	Job No: 6P2131	3		Fe	ed	State	Local		
				(0	60	0		
County: Various		Scoping for preventive mai	ntenance treatment o	n various interstate i	routes ir	District 6.		5	0
Route: Var	Job No: 612279				ed	State	Local		
. 10010.	000 . 10. 0.22. 0			(0	5	0		
		Fed	State	Local					
		2,159	10,851	0		District Engir	neering Total:	7,236	5,774



Transportation Planning

2217 St. Marys Blvd. P.O. Box 270

Jefferson City, MO 65102

Phone (573) 526-8058 Fax (573) 526-8052

				EERING)
			7/2009- 6/2010	7/2010- 6/2014
County: Barry Route: US 60	Job No: 7P2173	Scoping for westbound bridge improvements over Arkansas and Missouri Railroad 0.3 mile east of Rte. 37 in Monett. Fed State Local 0 5 0	5	0
County: Barton		Scoping for roadway improvements 30th Road 2.6 miles south of Rte. 160.	250	0
Route: US 71	Job No: 7P0797B		250	l "
	000 0.0.2	$\begin{array}{cccccccccccccccccccccccccccccccccccc$		
County: Bates		Scoping for roadway improvements 3.1 miles south of Rte. 52 (east) to 1.0 mile north of routes A and B.	1	0
Route: US 71	Job No: 7P0659	Fed State Local		
		0 1 0		
County: Bates Route: US 71	Job No: 7P0797	Scoping to determine needed improvements for future upgrade from Cass County to Rte. 71/Rte. 249 interchange in Jasper County.	1	0
		Fed State Local		
		0 1 0		
County: Bates		Scoping for potential roadway improvements at Rte. TT.	2	0
Route: US 71	Job No: 7P0797J	Fed State Local		
		0 2 0		
County: Bates		Scoping for roadway improvements at routes AA and E.	583	0
Route: US 71	Job No: 7P0797K			
		0 583 0		
County: Cedar		Scoping for bridge improvement over Sac River 3.3 miles east of Route 39.	3	0
Route: MO 215	Job No: 7S2166	Fed State Local		
		0 3 0		
County: Dade		Scoping for bridge improvement over Stockton Lake 0.4 mile east of Rte. H.	3	0
Route: RTY	Job No: 7S2167	Fed State Local		
		0 3 0		
County: Jasper		Design for repair of slides from 17th Street to Zora Street.	5	0
Route: MO 249	Job No: 7P2158	Fed State Local		
• • •		0 5 0		
County: Jasper	lah Na: 700700	Scoping for roadway improvements at Zora Street in Joplin.	1	0
Route: MO 43	Job No: 7S0788	Fed State Local 0 1 0		
Ot I		v = v	4	
County: Jasper Route: IS 44	lab No: 710975	Scoping for pavement improvements from 0.9 mile east of Rte. 71/Rte. 249 interchange to 1.5 miles east of Rte. 37.	1	0
Roule. 13 44	Job No: 710875	Fed State Local 0 1 0		
County: Iconor		Scoping for roadway and bridge improvements from east of Rte. 249 to Rte. 66.	10	142
County: Jasper Route: IS 44	Job No: 7I2181	Fed State Local	10	142
110ute. 13 44	JUD NO. 112101	0 152 0		
County: Jacob		Scoping for roadway improvements from Rte. 171 (MacArthur Blvd.) to 10th Street in Webb City.	1	0
County: Jasper Route: BU 71	Job No: 7P0752	Fed State Local	1	"
Noute. DU / I	JUD NO. 1FU152			
		0 1 0		



Transportation Planning

2217 St. Marys Blvd. P.O. Box 270

Jefferson City, MO 65102

STATE FISCAL YEAR

			PROJECT	BUDGETING EERING)
			7/2009- 6/2010	7/2010- 6/2014
County: Jasper Route: US 71	Job No: 7P0825	Scoping for sign modifications from I-44 to 1.0 mile south of Rte. H in McDonald County. Fed State Local 0 10 0	10	0
County: Jasper Route: Var	Job No: 7P0847	Scoping for location study for potential new north/south corridor on west side of Joplin metropolitan area. Fed State Local 0 1 0	1	0
County: Mcdonald Route: 71	Job No: 7P0601	Scoping for future grading, bridges and paving to provide a freeway from Pineville (Rte. H) to the Arkansas State line. Fed State Local 800 200 0	1,000	0
County: Newton Route: IS 44	Job No: 710691	Scoping for bridge improvements at Bus. 71 (Range Line Road) in Joplin. Fed State Local 0 5 0	5	0
County: Newton Route: US 60	Job No: 7P2177	Scoping for roadway improvements at Kodiak Road in Neosho. Fed State Local 0 2 0	2	0
County: Newton Route: US 60	Job No: 7P2178	Scoping for roadway improvements 0.4 mile east of Kodiak Road in Neosho. Fed State Local 0 2 0	2	0
County: Newton Route: US 60	Job No: 7P2179	Scoping for roadway improvements 0.3 mile east of Bus. 71 in Neosho. Fed State Local 0 2 0	2	0
County: Newton Route: MO 86	Job No: 7P2162	Scoping for roadway improvements at McCord Street in Neosho. Fed State Local 0 1 0	1	0
County: St. Clair Route: MO 13	Job No: 7P2149	Scoping for roadway improvements at intersections with Rte. V and county road SE 250. Fed State Local 0 1 0	1	0
County: Various Route: Var	Job No: 7P2180	Scoping for striping improvements on various routes in the Southwest Missouri area. Fed State Local 0 2 0	2	0
County: Various Route: Var	Job No: 7P0842	Design for SFY 2011 pavement improvements on major roadways in the Southwest Missouri area. Fed State Local 0 4 0	2	2
County: Various Route: Var	Job No: 7P0859	Design for SFY 2012 pavement improvements on major roadways in the Southwest Missouri area. Fed State Local 0 3 0	1	2
County: Various Route: Var	Job No: 7P0878	On-call surveying for change in route status and to sell excess right of way on various routes in District 7. Fed State Local 0 5 0	5	0



Transportation Planning

2217 St. Marys Blvd. P.O. Box 270

Jefferson City, MO 65102

Phone (573) 526-8058 Fax (573) 526-8052

STATE FISCAL YEAR

							PROJECT I	BUDGETING EERING)
							7/2009- 6/2010	7/2010- 6/2014
County: Various		Scoping for SFY 2013 paven	nent improvements o	n major roadways in the Sc	outhwest Missouri are	ea.	1	2
Route: Var	Job No: 7P2155			Fed	State	Local		
				0	3	0		
County: Various Route: Var	Job No: 7P2160	Staff surveying for change in area.	route status and to s	sell excess right of way on v	various routes in the	Southwest Missouri	5	0
				Fed	State	Local		
				0	5	0		
County: Various		Scoping for SFY 2014 paven	nent improvements o				1	4
Route: Var	Job No: 7P2175			Fed	State	Local		
				0	5	0		
County: Various		Scoping for pavement improv	vements on minor rou	utes in the Southwest Misso	ouri area.		1	4
Route: Var	Job No: 7S2172			Fed	State	Local		
				0	5	0		
County: Various		Scoping for safety improvement	ents at various locati	ons in the Southwest Misso	ouri area.		1	1
Route: Var	Job No: 7P2171			Fed	State	Local		
				0	2	0		
County: Vernon		Scoping for signal improvement	ents at Rtes. W/BB ir	n Nevada.			2	0
Route: US 54	Job No: 7P2174			Fed	State	Local		
				0	2	0		
County: Vernon		Scoping for roadway improve	ements at Rte. DD.				513	0
Route: US 71	Job No: 7P0797E			Fed	State	Local		
				0	513	0		
County: Vernon		Scoping for roadway improve	ements at Rte. E.				501	0
Route: US 71	Job No: 7P0797F			Fed	State	Local		
				0	501	0		
County: Vernon		Scoping for roadway improve	ements at Rte. M.				509	0
Route: US 71	Job No: 7P0797G			Fed	State	Local		
				0	509	0		
County: Vernon		Scoping for roadway improve	ements at Rte. D.				501	0
Route: US 71	Job No: 7P0797H			Fed	State	Local		
				0	501	0		
County: Vernon		Scoping for potential roadwa	y improvements at R	te. TT.			2	0
Route: US 71	Job No: 7P0797I		, ,	Fed	State	Local		
				0	2	0		
County: Vernon		Scoping for signal improvement	ents at Walnut Street	in Nevada.			2	0
Route: BU 71	Job No: 7P2176	, 5 : 5 : 4		Fed	State	Local		
				0	2	0		
County: Vernon		Scoping for roadway improve	ements at County Ro	ad 290 1.3 miles north of R	te. M.		5	0
Route: US 71	Job No: 7P0797L	, 5 : : : : : : : : : : : : : : : : : :	,	Fed	State	Local		1
				0	5	0		
		Fed	State	Local	District Engir		3,944	157



3,301

800

Transportation Planning

2217 St. Marys Blvd.

P.O. Box 270

Jefferson City, MO 65102

Phone (573) 526-8058 Fax (573) 526-8052

District Engineering Total:

STATE FISCAL YEAR								
PROJECT BUDGETING								
(ENGINEERING)								
7/2009-	7/2010-							
6/2010	6/2014							
3,944	157							

Section 3 - 34
District 7

Dollars In Thousands



Transportation Planning

2217 St. Marys Blvd. P.O. Box 270

Jefferson City, MO 65102

Phone (573) 526-8058 Fax (573) 526-8052

				EERING)
			7/2009- 6/2010	7/2010- 6/2014
County: Christian		Scoping for pedestrian improvements/ADA accommodations at Washington Avenue in downtown Billings.	10	0
Route: US 60	Job No: 8P2221	Fed State Local		
		0 10 0		
County: Dallas		Scoping for bridge improvements over Coatney Branch north of Buffalo.	5	0
Route: MO 73	Job No: 8S2169	Fed State Local		
		0 5 0		
County: Dallas		Scoping for bridge improvements over Greasy Creek south of Buffalo.	5	0
Route: RT F	Job No: 8S2170	Fed State Local		
		0 5 0		
County: Greene Route: MO 13 Jo	Job No: 8P2214	Scoping to provide safety enhancements from Pinewood Drive 6.9 miles north of Springfield to 490th County Road 2.8 miles south of Bolivar.	10	0
		Fed State Local		
		0 10 0		
County: Greene Route: US 60	Job No: 8P0683	Scoping for roadway improvements and develop plans for corridor preservation from Farm Road 247 to east of Rogersville.	5	0
		Fed State Local		
		0 5		
County: Laclede		Scoping for bridge improvements over the Gasconade River.	15	0
Route: MO 32	Job No: 8P2162	Fed State Local		
		0 15 0		
County: Laclede		Scoping for bridge improvements over Osage Branch.	15	0
Route: MO 32	Job No: 8P2163	Fed State Local		
		0 15 0		
County: Laclede		Scoping for westbound bridge improvements over Gasconade River.	20	0
Route: IS 44	Job No: 812167	Fed State Local		
		0 20 0		
County: Laclede Route: IS 44	Job No: 8I2159	Scoping to improve interchange efficiency and operations and to provide pedestrian accommodations at the Rte. 5 interchange in Lebanon.	10	0
		Fed State Local		
		0 10 0		
County: Laclede		Scoping to improve system efficiency, intersection operations and safety in Lebanon.	3	0
Route: MO 5	Job No: 8P0854	Fed State Local		
		0 3 0		
County: Ozark		Scoping to rehabilitate bridge over the North Fork of the White River.	10	20
Route: US 160	Job No: 8P2207	Fed State Local	'*	-~
	332 .10. 31 ==01	0 30 0		
County: Ozark		Scoping for bridge improvements over Pond Fork south of Rte. D.	5	0
Route: MO 95	Job No: 8S2171	Fed State Local		l
	000 110. 002 111	0 5 0		



Transportation Planning

2217 St. Marys Blvd.

P.O. Box 270 Jefferson City, MO 65102

Phone (573) 526-8058 Fax (573) 526-8052

							(ENGINEERIN			
							7/2009- 6/2010	7/2010- 6/2014		
County: Polk		Scoping for slide repair on E	Bridge A2082 over th	e Turkey Creek arm of Lake	e Stockton.		25	0		
Route: MO 215	Job No: 8S2197		_	Fed	State	Local				
				0	25	0				
County: Taney		Scoping for safety and capa	city needs from Rte.	F to Rte. 76 in Forsyth.			5	0		
Route: US 160	Job No: 8P0813			Fed	State	Local				
				0	5	0				
County: Webster		Scoping for bridge improver	ments over Greer Cre	eek east of Marshfield.			15	0		
Route: MO 38	Job No: 8S2174			Fed	State	Local				
				0	15	0				
County: Webster	Scoping for bridge improvements over Fork Osage Branch east of Marshfield.							0		
Route: MO 38	Job No: 8S2168			Fed	State	Local				
				0	15	0				
County: Webster		Scoping to signalize the inte	ersection at West Clir	nton Avenue.			20	0		
Route: US 60	Job No: 8P2213			Fed	State	Local				
				0	20	0				
County: Webster		Scoping for pavement impro	ovements and pedes	trian accommodations on R	oute A in downtown N	/larshfield.	10	0		
Route: RT A	Job No: 8\$2220		•	Fed	State	Local				
				0	10	0				
		Fed	State	Local						
		0	223	0	District Engir	neering Total:	203	20		



Transportation Planning

2217 St. Marys Blvd.

P.O. Box 270 Jefferson City, MO 65102

STATE FISCAL YEAR PROJECT BUDGETING

					EERING)
				7/2009- 6/2010	7/2010- 6/2014
	Christian		Scoping to improve the Route 160 (Massey Boulevard) and Mount Vernon Street intersection in Nixa.	5	0
Route:	MO 14	Job No: 8P2219	Fed State Local		
			0 5 0		
	Christian		Scoping to improve system efficiency and capacity from Valley Water Mill Road in Springfield to Rte. F in Ozark.	5	10
Route:	US 65	Job No: 8P0605	Fed State Local		
<u> </u>	01 1 11		0 10	4=	
County: Route:	Christian	Job No: 8P2156	Scoping for northbound bridge improvement over Farmer's Branch 1.5 miles north of Rte. J. Fed State Local	15	0
Roule.	US 65	JOD NO. 8P2136	Fed State Local 0 15 0		
Country	Christian		Scoping for northbound bridge improvement over Finley River in Ozark.	10	0
County. Route:		Job No: 8P2161	Fed State Local	10	"
Noute.	03 03	305 No. 8F 2 10 1	0 10 0		
County:	Greene		Scoping to improve capacity and safety from Rte. 123 in Willard to I-44 in Springfield.	3	0
	US 160	Job No: 8P0601	Fed State Local	"	"
touto.	00 100	005 110. 01 0001			
County: Greene Route: US 60 Jo	Job No: 8P0792	Scoping to improve interchange safety and capacity at James River Freeway and Rte. 160 (Campbell Avenue) in Springfield.	75	0	
			Fed State Local		
			0 75 0		
	County: Greene Coute: US 60 Job No: 8P0	Job No: 8P0683D	Scoping for corridor preservation for Rtes. 60/J/NN interchange with corresponding outer roads from west of Highland Springs Road to east of Farm Road 213.	5	0
			Fed State Local		
			0 5 0		
	Greene		Scoping for corridor preservation for interchange at Rte. 125 and outer roads from west of FR 213 to FR 247.	5	0
Route:	US 60	Job No: 8P0683E	Fed State Local		
			0 5 0		
	Greene		Scoping to improve safety and capacity at Oakwood Avenue/Farm Road 93 intersection in Republic.	5	0
Route:	US 60	Job No: 8P2154	Fed State Local 0 5 0		
2 1			· · · · · · · · · · · · · · · · · · ·	252	
County: Route:	Greene	Job No: 8P0850	Scoping to improve interchange capacity at Rte. 65 / Bus. 65 (Chestnut Expressway).	270	0
Route:	US 65	JOD NO: 8P0850	Fed State Local 0 270 0		
`auntuu	Greene		Scoping for northbound bridge improvement over Lake Springfield 0.6 mile south of Rte. 60.	15	0
County.		Job No: 8P2158	Fed State Local	15	"
Noute.	03 03	300 NO. 8F2 138	0 15 0		
County: Route:	Greene BU 65	Job No: 8P2196	Scoping for a railroad crossing grade separation at Chestnut Expressway and the BNSF railway 0.2 mile west of Route 65.	20	0
	= - 		Fed State Local		
			0 0 0		1



Transportation Planning

2217 St. Marys Blvd.

P.O. Box 270 Jefferson City, MO 65102

Phone (573) 526-8058 Fax (573) 526-8052

									EERING)
								7/2009- 6/2010	7/2010- 6/2014
County:	Greene		Scoping to construct sound at	atement at variou	s locations from I-44 to Route	e 60.		25	5
Route:	US 65	Job No: 8P0605F			Fed	State	Local		
					0	30	0		
County:	Greene		Scoping for intersection impro	vements at Kearn	ey and National in Springfield	l.		5	0
Route:	MO 744	Job No: 8S0790			Fed	State	Local		
					0	5	0		
County:	Greene		Scoping to install guardrail and replace nonstandard guardrail in the Ozarks Transportation Organization area.					2	0
Route: '	Var	Job No: 8P2175			Fed	State	Local		
					0	2	0		
County:	Greene		Scoping for preventive mainte	nance on various	bridges in the Ozarks Transp	ortation Organization	area.	15	0
Route:	RT YY	Job No: 8P2217			Fed	State	Local		
1					0	15	0		
County:	Greene		Scoping to extend Rte. ZZ (W	ilson's Creek Boul	evard) from Rte M (Republic	Road) to Rte. MM ar	nd eliminate at-grade	2	0
	ZZ AND MM	Job No: 8S0836	railroad crossing in Republic.		, , , , ,	,	ŭ		
1			0 1		Fed	State	Local		
1					0	2	0		
			Fed	State	Local				
			0	497	0	District Engin	eering Total:	482	15



Transportation Planning

2217 St. Marys Blvd. P.O. Box 270

Jefferson City, MO 65102

STATE FISCAL YEAR

				7/2009- 6/2010	7/2010- 6/2014
Job No: 9S2187	Scoping for roadway improvements from County Rd M-127 to Rte. 60. Fed S 0	state 5	Local 0	5	0
Job No: 9P0542			Local 0	10	0
Job No: 9P0543			Local 0	5	0
Job No: 9S2162			Local 0	25	0
Job No: 9P0590			Local 0	10	0
Job No: 9P0591			Local 0	10	0
Job No: 9S0593			Local 0	15	0
Job No: 9S0544			Local 0	15	0
Job No: 910576	Fed S	tate	Local 0	50	0
Job No: 9I2167			Local 0	1	31
Job No: 912183	Business Loop 44 (Rolla).		change to	100	0
Job No: 9P2146	Scoping for capacity improvements on Rte. 63 from Maries County line to Route CC (Fed S	100 southside of Rolla). tate	0 Local	50	0
Job No: 9P2183	Scoping for roadway improvements from Rte. 68 to the Dry Fk Creek Bridge. Fed S	state	Local	60	0
	Job No: 9P0543 Job No: 9S2162 Job No: 9P0590 Job No: 9P0591 Job No: 9S0593 Job No: 9S0544 Job No: 9I2167 Job No: 9I2183 Job No: 9P2146	Scoping for roadway improvements on Rte. 32 from Rte. P to Rte. 72 South. Fed Soping for roadway improvements on Rte. 32 from Rte. AC in Dent County to Rte. D Fed Soping for roadway and safety improvements 1.5 miles east of Route E. Scoping for roadway and safety improvements 1.5 miles east of Route E. Scoping for roadway improvements from Rte. 49 South to Rte. 49 North. Fed Soping for roadway improvements from Rte. 49 South to Rte. 49 North. Fed Soping for bridge improvements from Rte. K to Rte. 143. Job No: 990591 Scoping for roadway improvements from Rte. 21 North to Rte. 21 South. Fed Soping for roadway improvements from Rte. 21 North to Rte. 21 South. Fed Soping for roadway improvements from Rte. Y to Rte. P. Scoping for roadway improvements from Rte. Y to Rte. P. Scoping for rehabilitation of EB lanes on I-44 from east of Rte. 63 in Rolla to Rte. 68 in Fed Soping for pavement improvements on I-44 WBL from Rte. D to Rte. J. Fed Soping for major pavement rehabilitation/reconstruction on eastbound lanes from Subusiness Loop 44 (Rolla). Fed Soping for capacity improvements on Rte. 63 from Maries County line to Route CC (Fed Soping for roadway improvements from Rte. 68 to the Dry Fk Creek Bridge. Fed Soping for roadway improvements from Rte. 68 to the Dry Fk Creek Bridge. Fed Soping for roadway improvements from Rte. 68 to the Dry Fk Creek Bridge.	Scoping for roadway improvements on Rte. 32 from Rte. P to Rte. 72 South. Fed O 10 Scoping for roadway improvements on Rte. 32 from Rte. AC in Dent County to Rte. DD in Iron County. Scoping for roadway and safety improvements 1.5 miles east of Route E. Job No: 982162 Scoping for roadway and safety improvements 1.5 miles east of Route E. Fed State 0 25 Scoping for roadway improvements from Rte. 49 South to Rte. 49 North. Fed State 0 10 Scoping for bridge improvements from Rte. 49 South to Rte. 49 North. Fed State 0 10 Scoping for roadway improvements from Rte. 49 South to Rte. 21 South. Fed State 0 10 Scoping for roadway improvements from Rte. 21 North to Rte. 21 South. Fed State 0 15 Scoping for roadway improvements from Rte. Y to Rte. P. Job No: 980593 Scoping for roadway improvements from Rte. Y to Rte. P. Job No: 990576 Scoping for readway improvements from Rte. Y to Rte. P. Scoping for roadway improvements from Rte. Y to Rte. P. Scoping for readway improvements from Rte. P. Scoping for readway improvements from Rte. P. Scoping for roadway improvements from Rte. P. Fed State 0 10 Scoping for pavement improvements on I-44 WBL from Rte. D to Rte. J. Fed State 0 100 Scoping for major pavement rehabilitation/reconstruction on eastbound lanes from Sugartree Road interced by State Red O 100 Scoping for capacity improvements on Rte. 63 from Maries County line to Route CC (southside of Rolla). Fed State 0 50 Scoping for roadway improvements from Rte. 68 to the Dry Fk Creek Bridge. Fed State	Scoping for roadway improvements on Rte. 32 from Rte. P to Rte. 72 South. Fed State Local 0 10 0 0 Scoping for roadway improvements on Rte. 32 from Rte. AC in Dent County to Rte. DD in Iron County. Fed State Local 0 5 0 0 Scoping for roadway and safety improvements 1.5 miles east of Route E. Job No: 990591 Scoping for roadway improvements 1.5 miles east of Route E. Scoping for roadway improvements from Rte. 49 South to Rte. 49 North. Fed State Local 0 25 0 Scoping for roadway improvements from Rte. 49 North. Fed State Local 0 10 0 Scoping for bridge improvements from Rte. K to Rte. 143. Fed State Local 0 10 0 Scoping for roadway improvements from Rte. 21 North to Rte. 21 South. Job No: 990593 Scoping for roadway improvements from Rte. 21 North to Rte. 21 South. Fed State Local 0 15 0 Scoping for roadway improvements from Rte. Y to Rte. P. Job No: 990544 Scoping for roadway improvements from Rte. Y to Rte. P. Scoping for roadway improvements from Rte. Y to Rte. P. Scoping for rehabilitation of EB lanes on I-44 from east of Rte. 63 in Rolla to Rte. 68 in St. James. Fed State Local 0 50 0 Scoping for pavement improvments on I-44 WBL from Rte. D to Rte. J. Scoping for major pavement rehabilitation/reconstruction on eastbound lanes from Sugartree Road interchange to Business Loop 44 (Rolla). Scoping for capacity improvements on Rte. 63 from Maries County line to Route CC (southside of Rolla). Scoping for roadway improvements from Rte. 68 to the Dry Fk Creek Bridge. Fed State Local 0 50 0 Scoping for roadway improvements from Rte. 68 to the Dry Fk Creek Bridge. Fed State Local 0 50 0	Scoping for roadway improvements on Rte. 32 from Rte. P to Rte. 72 South. Fed State Local 0 10 0 0 10 0 0 0 10 0



Transportation Planning

2217 St. Marys Blvd.

P.O. Box 270

STATE FISCAL YEAR PROJECT BUDGETING

Jefferson City, MO 65102 Phone (573) 526-8058 Fax (573) 526-8052

						(ENGIN	EERING)
						7/2009- 6/2010	7/2010- 6/2014
	Outer road extension impro	vements in northwest	quadrant of Rte. H and I-4-	4.		40	0
Job No: 910585			Fed	State	Local		
			0	40	0		
	Scoping for roadway impro	vements from the end	of state maintenance to I-4	14.		20	0
Job No: 9S0588			Fed	State	Local		
			0	20	0		
	Scoping for roadway safety	and capacity improve	ements from Rte. 106 to Rte	e. 60.		30	0
Job No: 9P0582	, , ,	. , ,	Fed	State	Local		
			0	30	0		
	Scoping for bridge capacity	improvements from F	Rte. E to Rte. V.			30	0
Job No: 9S0583	,	•	Fed	State	Local		
			0	30	0		
	Scoping for roadway impro	vements from Rte. 21	north to Rte. 67.			10	0
Job No: 9P2186	3 · · · · · · · · · · · · · · · · · · ·			State	Local		
			0	10	0		
	Scoping for roadway safety	and capacity improve	ements from Rte. AW to Rte	e. 63.		40	0
Job No: 9P0581	, , ,	. , ,	Fed	State	Local		
			0	40	0		
	Scoping for roadway capac	ity improvements on F	Route 63 from Route U to F	Route 60.		35	0
Job No: 9P2161	cooping to training tapas	,			Local		
			0	35	0		
	Scoping for roadway impro	vements from Rte. T to	o Rte. 8			10	0
Job No: 9S0549	cooping ior rodurial impro			State	Local		
			0	10	0		
	Scoping for intersection imp	provements at Rte 8 a	and Rte. 21 in Potosi	•	· · · · · · · · · · · · · · · · · · ·	15	0
Job No: 9P2188	cooping for interestation imp	5. 5 . 5 . 11101110 at 1 100. 0 t		State	Local	'	1
000 110. 01 2100			0	15	0		
	Fed	State	Local		•		
	0	617	0	District Engir	neering Total:	586	31
	Job No: 980588 Job No: 980583 Job No: 980583 Job No: 980583	Job No: 910585 Scoping for roadway impro Scoping for roadway safety Job No: 9P0582 Scoping for roadway safety Scoping for roadway impro Scoping for roadway impro Scoping for roadway safety Scoping for roadway safety Scoping for roadway safety Scoping for roadway safety Scoping for roadway capac Scoping for roadway impro Scoping for roadway impro Scoping for roadway impro Scoping for roadway impro	Job No: 910585 Scoping for roadway improvements from the end Job No: 980588 Scoping for roadway safety and capacity improve Job No: 980583 Scoping for bridge capacity improvements from F Job No: 980583 Scoping for roadway improvements from Rte. 21 Job No: 980581 Scoping for roadway safety and capacity improve Job No: 980581 Scoping for roadway safety and capacity improve Job No: 980589 Scoping for roadway capacity improvements on F Job No: 980549 Scoping for roadway improvements from Rte. T to Scoping for intersection improvements at Rte. 8 a Job No: 980549 Scoping for intersection improvements at Rte. 8 a Fed State	Job No: 9I0585 Scoping for roadway improvements from the end of state maintenance to I-Fed 0 Scoping for roadway safety and capacity improvements from Rte. 106 to Rte Fed 0 Scoping for bridge capacity improvements from Rte. E to Rte. V. Job No: 9S0583 Scoping for roadway improvements from Rte. 21 north to Rte. 67. Job No: 9P2186 Scoping for roadway improvements from Rte. 21 north to Rte. 67. Fed 0 Scoping for roadway safety and capacity improvements from Rte. AW to Rte Fed 0 Scoping for roadway capacity improvements on Route 63 from Route U to I Fed 0 Scoping for roadway improvements from Rte. T to Rte. 8. Job No: 9P2188 Scoping for intersection improvements at Rte. 8 and Rte. 21 in Potosi. Fed 0 Fed 0 Fed 0 Scoping for intersection improvements at Rte. 8 and Rte. 21 in Potosi.	Scoping for roadway improvements from the end of state maintenance to I-44. Fed State 0 20 20	Scoping for roadway improvements from the end of state maintenance to I-44. Fed State Local 0 20 0 0	Outer road extension improvements in northwest quadrant of Rte. H and I-44. Fed State Local O 40 O O



2010 - 2014 Scoping and Design Projects

Transportation Planning

2217 St. Marys Blvd. P.O. Box 270

Jefferson City, MO 65102

STATE FISCAL YEAR PROJECT BUDGETING

Phone (573) 526-8058 Fax (573) 526-8052

					EERING)
				7/2009- 6/2010	7/2010- 6/2014
	Bollinger		Scoping for new and existing alignment from 1 mile east of Rte. ZZ to Marble Hill city limits.	10	10
Route:	MO 34	Job No: 0P0874	Fed State Local		
			0 20 0		
	Bollinger		Scoping for pavement improvements from Rte. 51 in Marble Hill to Rte. 72/34 intersection.	10	10
Route:	MO 34	Job No: 0P2196	Fed State Local		
			0 20 0		
County: Route:	Butler PP	Job No: 0S0919	Scoping to rebuild 5-way intersection, improve sight distance and reduce 20 degree curve 1.5 miles west of Poplar Bluff at Co. Road 441 (Township Line Road)	10	0
			Fed State Local		
			0 10 0		
	Butler		Scoping for bridge widening Pike Creek.	10	10
Route:	RT PP	Job No: 0S2191	Fed State Local		
			0 20 0		
County:	Cape Girardeau		Scoping for widening and stabilized shoulders on Rte. 25 from Rte. 61 in Jackson to Rte. 74 in Dutchtown.	10	0
Route:	MO 25	Job No: 0S0921	Fed State Local		
			$0 \qquad \qquad 10 \qquad \qquad 0$		
County:	Cape Girardeau		Scoping for bridge widening Bloomfield Road.	10	10
Route:	IS 55	Job No: 012192	Fed State Local		
			0 20 0		
County:	Cape Girardeau		Scoping for operational improvements to I-55. East Main Street interchange to Rte. K/M in Scott City.	50	0
Route:	IS 55	Job No: 012197	Fed State Local		
			0 50 0		
	Mississippi US 60	Job No: 0S0923	Scoping for widening existing pavement with shoulders at Mississippi River Bridge to Rte. I-57, 62, 60, interchange at Charleston.	10	0
			Fed State Local		
			$0 \qquad \qquad 10 \qquad \qquad 0$		
County:	Perry		Scoping for rehabilitation of bridge L0135 over Mississippi River near Chester.	10	0
Route:	MO 51	Job No: 0P2157	Fed State Local		
			$0 \qquad \qquad 10 \qquad \qquad 0$		
County:	Perry		Scoping for pavement rehabilitation from Perryville to McBride.	10	10
Route:	MO 51	Job No: 0P2194	Fed State Local		
			0 20 0		
County:	Perry		Scoping for pavement rehabilitation from I-55 to Perryville.	10	10
Route:		Job No: 0S2193	Fed State Local		
			0 20 0		
County:	Scott		Scoping for interchange improvements at Rte. I-55 south of Scott City.	300	0
Route:		Job No: 010956	Fed State Local		
			0 300 0		
County.	Ste. Genevieve		Scoping for intersection improvements at Rte. O.	10	10
	MO 32	Job No: 0P2195	Fed State Local]	
			0 20 0		I



2010 - 2014 Scoping and Design Projects

Transportation Planning

2217 St. Marys Blvd.

P.O. Box 270

Jefferson City, MO 65102

Phone (573) 526-8058 Fax (573) 526-8052

STATE FISCAL YEAR PROJECT BUDGETING

								(ENGINE	EERING)
								7/2009- 6/2010	7/2010- 6/2014
County: Stoddard Route: MO 25 Scoping for resurfacing existing pavement and widening for turn lanes where needed from the north urban limits of Bernie to Rte. 53 in Holcomb.							rth urban limits of	10	0
				Fe	d	State	Local		
				0		10	0		
		Fed 0	State 540	Local 0		District Engineering Total:		470	70



2010 - 2014 Scoping and Design Projects

Transportation Planning

2217 St. Marys Blvd.
P.O. Box 270
Jefferson City, MO 65102
Phone (573) 526-8058 Fax (573) 526-8052

STATE FISCAL YEAR PROJECT BUDGETING (ENGINEERING)

DISTRICT	Fed	State	Local	7/2009- 6/2010	7/2010- 6/2014
District 1	0	830	0	60	770
District 2	0	275	0	150	125
District 3	0	450	0	385	65
District 4 Rural	0	392	0	272	120
District 4 Urban	0	1,023	0	784	239
District 5	0	1,340	0	822	518
District 6	2,159	10,851	0	7,236	5,774
District 7	800	3,301	0	3,944	157
District 8 Rural	0	223	0	203	20
District 8 Urban	0	497	0	482	15
District 9	0	617	0	586	31
District 10	0	540	0	470	70
Summary	2,959	20,339	0	15,394	7,904



District 1 *MoDOT's Northwest District*





2217 St. Marys Blvd.

P.O. Box 270

Construction contigency applied to construction cost in the year the project is awarded.	STATE FISCAL YEAR PROJECT BUDGETING					
Fhree percent inflation compounded annually is applied to right-of-way and construction costs in program years 2, 3, 4, and 5. No inflation is applied to the Funding From Other Sources (FFOS) or Payments.	7/2009-	7/2010-	7/2011-	7/2012-	7/2013-	
Engineering includes PE costs, CE costs and R/W incidentals.	6/2010	6/2011	6/2012	6/2013	6/2014	
County: Andrew Resurface pavement from the I-29 interchange north of St. Joseph to Rte. 371 interchange. Engineering	g: 406	0	0	0	0	
Route: IS 229	v. 0	0	0	0	0	
Job No.: 111033	v.	U	· ·	•	U	
Length: 12.11 MPO: Y	n: 5,735	0	0	0	0	
Fund Cat: Statewide Interstate And Major Bridge AC-State: 5,161 State: 980 Local: 0	S: 0	0	0	0	0	
Sec Cat: Preventative Maint Award Date: Winter 10 Anticipated Fed Cat: I/M Federal Oversight Paymen	ts: 0	0	0	0	(
County: Andrew On-call preventive maintenance and pavement repair from Rte. K to Rte. 92 in Platte Engineering	g: 28	0	0	0	(
Route: IS 29 County. Includes I-229 in Andrew and Buchanan counties.	v. 0	0	0	0	0	
Job No.: 212162C		U	· ·	U	U	
Length: 56.84 MPO: Y	n: 395	0	0	0	0	
Fund Cat: Statewide Interstate And Major Bridge Fed: 0 State: 423 Local: 0 FFC	S: 0	0	0	0	0	
Sec Cat: Preventative Maint Award Date: Spring 10 Anticipated Fed Cat: State Payment	ts: 0	0	0	0	0	
County: Andrew Bridge rehabilitation on Rte. 59 over I-29 and Bus. Rte. 71 over I-29. Funded by GARVEE. Engineerin	g: 348	0	0	0	0	
Route: US 59 Project involves twin bridges A0726. Part of the Safe and Sound program.	v· 0	0	0	0	0	
Job No.: 1B0801R		•	· ·	•		
Length: 0.10 MPO: Y Construction AC State 1904 State 921 Mark	n: 2,367	0	0	0	0	
Fund Cat: Taking Care Of System AC-State: 1,894 State: 821 Local: 0 FFC	S: 2,367	0	0	0	0	
Sec Cat: Rehab And Reconst Award Date: Winter 10 Anticipated Fed Cat: Bridge Federal F E & Oversight N D Paymen	ts: 0	0	0	0	0	
County: Atchison Widen lanes, resurface pavement, and improve shoulders from Rte. M to Rte. 71 near Engineerin	g: 75	247	0	0	0	
Route: US 136 Burlington Junction.	V: 0	0	0	0	0	
Job No.: 1P0980		2 212	0	0	0	
Length: 12.29 MPO: N Fund Cat: Major Projects & Emerging Needs AC-State: 2,570 State: 964 Local: 0	n: 0	3,212		0	U	
August	S: 0	0	0	0	0	
Sec Cat: Rehab And Reconst Award Date: Fall 10 Anticipated Fed Cat: S.T.P. Paymen	ts: 0	0	0	0	0	
County: Atchison Replace bridge over Little Tarkio Creek, 0.4 mile east of Rte. M near Tarkio. Project Engineerin	g: 40	100	150	0	0	
Route: US 136 involves bridge J0838.	V: 0	27	0	0	n	
Job No.: 1P1047			•			
Length: 0.10 MPO: N Construction	n: 0	0	1,558	0	0	
Fund Cat: Major Projects & Emerging Needs Fed: 1,246 State: 629 Local: 0	S: 0	0	0	0	0	
Sec Cat: Rehab And Reconst Award Date: Anticipated Fed Cat: Bridge Paymen	ts: 0	0	0	0	0	

^{*} Subject to the approval of the Transportation Improvement Plan by the governing Metropolitan Planning Organization.





2217 St. Marys Blvd. P.O. Box 270

Jefferson City, MO 65102

Phone (573) 526-8058 Fax (573) 526-8052 Construction contigency applied to construction cost in the year the project is awarded. STATE FISCAL YEAR PROJECT BUDGETING Three percent inflation compounded annually is applied to right-of-way and construction costs in program years 2, 3, 4, and 5. 7/2009-7/2010-7/2011-7/2012-7/2013-No inflation is applied to the Funding From Other Sources (FFOS) or Payments. 6/2010 6/2011 6/2012 6/2013 6/2014 Engineering includes PE costs, CE costs and R/W incidentals. Painting, redeck and bridge repairs of Missouri River bridge at Brownville, NE. (ARRA County: Atchison Engineering: 1.041 Funds providing \$9 million, \$5,654 million funded by other sources) *Economic Recovery Route: US 136 Project* R/W: Job No.: 1P2161 Construction: 14,654 0 Length: **0.60** MPO: N Fund Cat: Statewide Interstate And Major Bridge 0 0 FFOS: 14,654 Award Sec Cat: Rehab And Reconst Summer 09 Anticipated Fed Cat: S.T.P. Payments: 0 Date: Grading, drainage, paving and structure work for Welcome Center along southbound lane County: Atchison Engineering: 5 581 0 0 0.9 mile south of Rte. 136, near Rockport. Funding by statewide enhancement and Route: IS 29 operations funds. R/W: 0 Job No.: 1I2155 Length: 0.43 MPO: N Construction: 0 4,572 Fund Cat: Major Projects & Emerging Needs AC-State: 3,658 State: 1,500 Local: 0 FFOS: 0 0 4,439 Federal Award Sec Cat: Systems Operations 2011 Anticipated Fed Cat: S.T.P. 0 0 Oversight Payments: Date: On-call preventive maintenance and pavement repair from the Iowa state line to Rte. K in County: Atchison 28 0 0 0 Engineering: Andrew County. Route: IS 29 R/W: Job No.: 2I2162B Length: 62.92 Construction: 395 MPO: N Fund Cat: Statewide Interstate And Major Bridge Fed: 0 State: 423 Local: 0 O FFOS: 0 Award Sec Cat: Preventative Maint Anticipated Fed Cat: State Spring 10 Date: Payments: Resurface pavement and improve shoulders from I-29 north exit to Loop 29 (Belt Hwy.) in County: Buchanan 0 Engineering: 86 0 St. Joseph. US 169 Route: R/W: Job No.: 1P1021 Construction: 1,206 0 0 Length: 1.10 MPO: Y Fund Cat: Taking Care Of System AC-State: **965** State: **327** Local: FFOS: 0 0 0 Award Sec Cat: Preventative Maint Winter 10 Anticipated Fed Cat: N.H.S. 0 0 Payments: 0 0 Date: Resurface driving lanes and shoulders from Loop 29 (Pear St.) to Rte. FF in St. Joseph. County: Buchanan 0 0 Engineering: 50 Route: **US 169** R/W: 0 Job No.: 1S0977 Construction: Length: 1.12 MPO: Y 651 180 Local: Fund Cat: Taking Care Of System AC-State: **521** State: FFOS: 0 0 0 Award Sec Cat: Thin Lift Overlay Winter 10 Anticipated Fed Cat: N.H.S. Payments: Date:

^{*} Subject to the approval of the Transportation Improvement Plan by the governing Metropolitan Planning Organization.





2217 St. Marys Blvd.

P.O. Box 270

Construction contigency applied to c	onstruction c	ost in the year t	the project is awarded.			OTATE E	SCAL VE	D DDOJE	CT DUDG	ETING		
Three percent inflation compounded	•			in program	1 years 2, 3,	4, and 5.		7/2009-	7/2010-	7/2011-	7/2012-	7/2013-
No inflation is applied to the Funding Engineering includes PE costs, CE co	9	,	s) or Payments.					6/2010	6/2011	6/2012	6/2013	6/2014
County: Buchanan			xtend pavement life 1.5 miles so	uth of Rte.	. O, near Fa	ucett, to	Engineering:	1	1	194	0	0
Route: IS 29	Platte Co.						R/W:	0	0	0	0	0
Job No.: 1I2181							K/W:	U		U	•	U
Length: 8.86	MPO: Y						Construction:	0	0	2,447	0	0
Fund Cat: Statewide Interstate And		e	AC-State:	2,202		Local: 0	FFOS:	0	0	0	0	0
Sec Cat: Preventative Maint	Award Date:	2012	Anticipated Fed Cat: I/M		Feder Overs		Payments:	0	0	0	0	0
County: Buchanan		U	and place a new surface on brid	0		miles east	Engineering:	12	0	0	0	0
Route: US 36	of the Mis	souri River, in S	St. Joseph. Project involves bri	dge L0320.	•		R/W:	0	0	0	0	0
Job No.: 1P2183							N/W.	U	U		U	U
Length: 0.07	MPO: Y						Construction:	150	0	0	0	0
Fund Cat: Taking Care Of System			AC-State:	120 S	State: 42	Local: 0	FFOS:	0	0	0	0	0
Sec Cat: Preventative Maint	Award Date:	Winter 10	Anticipated Fed Cat: N.H.S.				Payments:	0	0	0	0	0
County: Buchanan	Resurface	driving lanes a	nd shoulders from Rte. 59, nea	r Rushville	e, to Platte C	County.	Engineering:	1	10	41	0	0
Route: MO 45							R/W:	0	0	0	0	0
Job No.: 1P2171	MDO N						Constructions	0	0	551	0	0
Length: 1.73 Fund Cat: Taking Care Of System	MPO: N		AC-State:	441 St	tata: 162	Local: 0	Construction:	U		551		
rund Cat. Taking Care Of System	Award		AC-State.	441 30	iaic. 102	Local. U	FFOS:	0	0	0	0	0
Sec Cat: Thin Lift Overlay	Date:	2012	Anticipated Fed Cat: S.T.P.				Payments:	0	0	0	0	0
County: Buchanan		pavement and i Atchison, Kansa	improve shoulders from Rte. 4	5 to 0.3 mil	le east of Ka	nsas State	Engineering:	6	28	137	0	0
Route: US 59	illie lieat F	Atchison, Kansa	15.		R	OADS	R/W:	0	0	0	0	0
Job No.: 1P1013 Length: 3.42	MPO: N					4	Construction:	0	0	1,805	0	0
Fund Cat: Taking Care Of System	MPO: N		AC-State:	1,444	State: 532	Local: 0						
	Award				State. 252	RIGHTER	FFOS:	0	0	0	0	0
Sec Cat: Preventative Maint	Date:	2012	Anticipated Fed Cat: N.H.S.		-	UTURE	Payments:	0	0	0	0	0
County: Buchanan	Thin lift o	verlay on roadv	way and shoulders from Rte. K	to Karnes	Road, in St.	Joseph.	Engineering:	53	0	0	0	0
Route: US 59					R	OADS	R/W:	0	0	0	0	0
Job No.: 1P2188	1 mo 1:				1	4		v		v		-
Length: 1.31	MPO: Y		100:	424 0	1/4	T. 1	Construction:	542	0	0	0	0
Fund Cat: Taking Care Of System	Award		AC-State:	434 St	iaie: 161	Local: 0	FFOS:	0	0	0	0	0
		Spring 10	Anticipated Fed Cat: S.T.P.									,

^{*} Subject to the approval of the Transportation Improvement Plan by the governing Metropolitan Planning Organization.





2217 St. Marys Blvd.

P.O. Box 270

Construction contigency applied to construct	n gost in the year the project is awarded					
0 	s applied to right-of-way and construction costs in program years 2, 3, 4, and 5.	STATE	FISCAL YE	AR PROJE	CT BUDG	ETING
No inflation is applied to the Funding From (7/2009-	7/2010-	7/2011-	7/2012-	7/2013-
Engineering includes PE costs, CE costs and	W incidentals.	6/2010	6/2011	6/2012	6/2013	6/2014
County: Buchanan Result	nce roadway and shoulders w/ pavement repair. *Economic Recovery Project*	ing: 178	0	0	0	0
Route: MO 759		/W· 0	0	0	0	0
Job No.: 1P2186		/W: 0	U	U	U	U
Length: 2.12 MPO:	Fed: 1,800 State: 178 Local: 0 Construc	ion: 1,800	0	0	0	0
Fund Cat: Taking Care Of System	Fed: 1,800 State: 178 Local: 0	OS: 1,800	0	0	0	0
Sec Cat: Thin Lift Overlay Aware Date:	Fall 09 Anticipated Fed Cat: S.T.P. Paym	ents: 0	0	0	0	0
County: Buchanan Result	ce roadway and shoulders (3 3/4") *Major Route* *Economic Recovery Project*	ing: 186	0	0	0	0
Route: RT AC	REI I EK	/W: 0	0	0	0	0
Job No.: 1S2154	KOADS	/ W: U	U	U	U	U
Length: 2.41 MPO:	Readyto Go! Construc	ion: 2,000	0	0	0	0
Fund Cat: Taking Care Of System	Fed: 2 000 State: 186 I ocal: 0-1	OS: 2,000	0	0	0	0
Sec Cat: Thin Lift Overlay Aware Date:	Summer 09 Anticipated Fed Cat: S.T.P. Paym	ents: 0	0	0	0	0
county. During	taging area along stockyard expressway, intersection improvements. *Economic Enginee	ing: 208	0	0	0	0
Route: St. Joseph Regional Port Reco	ry Project*	/W: 0	0	0	0	0
Job No.: 1W0001		, w.	U	U	U	U
Length: 0.00 MPO:		ion: 1,092	0	0	0	0
Fund Cat: Major Projects & Emerging Need	Fed: 1,092 State: 208 Local: 0	OS: 1,092	0	0	0	0
Sec Cat: System Expansion Award Date:	Let by Others Anticipated Fed Cat: S.T.P. Paym	ents: 0	0	0	0	0
County: Caldwell Repla	e bridge deck over Rte. 36 in Hamilton. Project involves bridge A0010. Enginee	ing: 11	54	0	0	0
Route: MO 13		/W: 0	0	0	0	0
Job No.: 1S2149			•	v	-	U
Length: 0.08 MPO:		ion: 0	694	0	0	0
Fund Cat: Taking Care Of System	Fed: 555 State: 204 Local: 0	OS: 0	0	0	0	0
Sec Cat: Rehab And Reconst Date:	Fall 10 Anticipated Fed Cat: Bridge Paym	ents: 0	0	0	0	0
county. Cura ver	ce eastbound driving lanes and shoulders from east of Dekalb County to west of Enginee	ing: 132	0	0	0	0
Route: US 36 Rte. I	near Hamilton.	/W: 0	0	0	0	0
Job No.: 1P1034	ROADS	, w.	U	U	U	U
Length: 10.74 MPO:		ion: 1,845	0	0	0	0
Fund Cat: Taking Care Of System	AC-State: 1,476 State: 501 Local: 0	OS: 0	0	0	0	0
Sec Cat: Thin Lift Overlay Aware Date:	Winter 10 Anticipated Fed Cat: N.H.S. Paym	ents: 0	0	0	0	0

^{*} Subject to the approval of the Transportation Improvement Plan by the governing Metropolitan Planning Organization.





2217 St. Marys Blvd.

P.O. Box 270

Construction contigency applied to construction cost in the year the project is awarded.	STATE FISCAL YEAR PROJECT BUDGETING					
Three percent inflation compounded annually is applied to right-of-way and construction costs in program years 2, 3, 4, and 5. No inflation is applied to the Funding From Other Sources (FFOS) or Payments. Engineering includes PE costs, CE costs and R/W incidentals.		7/2009- 6/2010	7/2010- 6/2011	7/2011- 6/2012	7/2012- 6/2013	7/2013- 6/2014
County: Caldwell Bridge rehabilitation on Rte. A over Dead Oak Creek, Rte. 116 over North Mud Creek and	Engineering:	188	0	0	0	0
Route: RT A Real Results Results Rte. Nover Mud Creek. Funded by GARVEE. Project involves bridges A1785, A1468, N0536. Part of the Safe and Sound program.	R/W:	0	0	0	0	0
Job No.: 1B0801H		· ·	•	ŭ	-	0
Length: 0.09 MPO: N	Construction:	810	0	0	0	0
Fund Cat: Taking Care Of System AC-State: 648 State: 350 Local: 0	FFOS:	810	0	0	0	0
Sec Cat: Rehab And Reconst Award Date: Summer 09 Anticipated Fed Cat: Bridge SOUND	Payments:	0	0	0	0	0
County: Caldwell Replace bridge deck over Shoal Creek 4.1 miles north of Rte. F near Braymer. Project involves bridge A1784.	Engineering:	27	63	0	0	0
Koute: KI A	R/W:	0	0	0	0	0
Job No.: 182147	Construction:	0	675	0	0	0
Length: 0.10 MPO: N Fund Cat: Taking Care Of System Fed: 540 State: 225 Local: 0						
Award	FFOS:	0	0	0	0	0
Sec Cat: Rehab And Reconst Date: Fall 10 Anticipated Fed Cat: Bridge	Payments:	0	0	0	0	0
County: Caldwell Bridge rehab on Rte. U over Otter Creek, Rte. HH over Plum Creek in Caldwell County, on Rte. V over I-35 and Rte. K over Castile Creek in Clinton County, Funded by GARVEE.	Engineering:	1	224	0	0	0
Route: RT U Project involves bridges N0735, R0526, R0226, and N0736. Part of the Safe and Sound	R/W:	0	0	0	0	0
Job No.: 1B0801Q program.		0	1 500	0	0	0
Length: 0.14 MPO: N	Construction:		1,580	0		
Fund Cat: Taking Care Of System AC-State: 1,264 State: 541 Local: 0 Award Award Award Award	FFOS:	0	1,534	0	0	0
Sec Cat: Rehab And Reconst Date: 2011 Anticipated Fed Cat: Bridge Oversight ND	Payments:	0	0	0	0	0
County: Clinton Geometric improvements at Rte. T near Turney.	Engineering:	5	17	0	0	0
Route: RT A	R/W:	0	0	0	0	0
Job No.: 1S1007 Length: 0.10 MPO: N	Construction:	0	191	0	0	0
Length: 0.10 MPO: N Fund Cat: Safety Fed: 172 State: 41 Local: 0						
Arrand	FFOS:	0	0	0	0	0
Sec Cat: Safety Award Date: Summer 10 Anticipated Fed Cat: Safety	Payments:	0	0	0	0	0
County: Daviess On-call preventive maintenance and pavement repair from Rte. 6 in Daviess County to Rte. 92 in Clay County.	Engineering:	28	0	0	0	0
Route: 18 35	R/W:	0	0	0	0	0
Job No.: 212162E Length: 38.75 MPO: N	Construction:	395	0	0	0	0
Length: 38.75 MPO: N Fund Cat: Statewide Interstate And Major Bridge Fed: 0 State: 423 Local: 0						
Award	FFOS:	0	0	0	0	0
Sec Cat: Preventative Maint Date: Spring 10 Anticipated Fed Cat: State	Payments:	0	0	0	0	0

^{*} Subject to the approval of the Transportation Improvement Plan by the governing Metropolitan Planning Organization.





2217 St. Marys Blvd.

P.O. Box 270

0	nstruction cost in the year the project is awarded.	STATE FISCAL YEAR PROJECT BUDGETING					
•	nnually is applied to right-of-way and construction costs in program years 2, 3, 4, and 5. From Other Sources (FFOS) or Payments. its and R/W incidentals.	7/200 6/201	7/2010-	7/2011- 6/2012	7/2012- 6/2013	7/2013- 6/2014	
County: Daviess	Resurface pavement and improve shoulders from Rte. 69 near Winston to east of Rte. CC Engin	eering: 20	6 0	0	0	0	
Route: MO 6	near Gallatin.	R/W:	0 0	0	0	0	
Job No.: 1P1037			· ·	v	•	U	
Length: 7.77	MPO: N Constr	ruction: 2,32	6 0	0	0	0	
Fund Cat: Taking Care Of System	AC-State: 1,861 State: 671 Local: 0	FFOS:	0 0	0	0	0	
Sec Cat: Rehab And Reconst	Award Date: Winter 10 Anticipated Fed Cat: S.T.P. Pay	ments:	0 0	0	0	0	
County: Daviess	Install centerline rumble stripes from I-35 in Daviess County to Trenton in Grundy Engin	eering:	2 0	0	0	0	
Route: MO 6	County.	R/W:	0 0	0	0	0	
Job No.: 1S2164		K/W.	U U	v	U	U	
Length: 26.06	1	ruction: 15	0 0	0	0	0	
Fund Cat: Safety	Fed: 135 State: 27 Local: 0	FFOS:	0 0	0	0	0	
Sec Cat: Safety	Award Date: Winter 10 Anticipated Fed Cat: Safety Pay	ments:	0 0	0	0	0	
County: Daviess	Resurface pavement and improve shoulders from I-35 to Rte. 6 near Winston. Engin	eering:	0 0	0	0	0	
Route: US 69	ROADS	R/W:	0 0	0	0	0	
Job No.: 1S1038			0	v	•		
Length: 4.31	MPO: N Constr	ruction: 90	0 0	0	0	0	
Fund Cat: Taking Care Of System	AC-State: 720 State: 260 Local: 0	FFOS:	0 0	0	0	0	
Sec Cat: Thin Lift Overlay	Award Date: Winter 10 Anticipated Fed Cat: S.T.P. Pay	ments:	0 0	0	0	0	
County: Daviess	Thin lift overlay from Rte. 69 to Rte. 6, near Gallatin. Engin	eering:	3 0	0	0	0	
Route: RT DD		R/W:	0 0	0	0	0	
Job No.: 1L1000E	NEC V		1 0	•	0		
Length: 9.80	MPO: N Constr	ruction: 45	1 0	0	0		
Fund Cat: Taking Care Of System	Fed: 0 State: 484 Local: 0	FFOS:	0 0	0	0	0	
Sec Cat: Low Type Resurfacing	Award Date: Summer 09 Anticipated Fed Cat: State Pay	ments:	0 0	0	0	0	
County: Daviess	Bridge rehabilitation on Rte. HH over Marrowbone Creek, on Rte. V over Muddy Creek,	eering:	1 329	0	0	0	
Route: RT HH	on Rte. T over Sampson Creek, and on Rte. Z over drainage ditch. Funded by GARVEE. Project involves bridges R0378, P0830, N0262 and R0073. Part of the Safe and Sound	R/W:	0 0	0	0	0	
Job No.: 1B0801N	program.			v			
Length: 0.12	MPO: N	ruction:	0 2,258	0	0	0	
Fund Cat: Taking Care Of System	AC-State: 1,806 State: 782 Local: 0	FFOS:	0 2,192	0	0	0	
Sec Cat: Rehab And Reconst	Award Date: Anticipated Fed Cat: Bridge S A F E & S O U N D Pay	ments:	0 0	0	0	0	

^{*} Subject to the approval of the Transportation Improvement Plan by the governing Metropolitan Planning Organization.





2217 St. Marys Blvd.

P.O. Box 270

Jefferson City, MO 65102

Phone (573) 526-8058 Fax (573) 526-8052

Construction contigency applied to construction cost in the year the project is awarded. Three percent inflation compounded annually is applied to right-of-way and construction costs in program years 2, 3, 4, and 5.	STATE	STATE FISCAL YEAR PROJECT BUDGETING					
No inflation is applied to the Funding From Other Sources (FFOS) or Payments. Engineering includes PE costs, CE costs and R/W incidentals.	7/2009- 6/2010	7/2010- 6/2011	7/2011- 6/2012	7/2012- 6/2013	7/2013- 6/2014		
County: Dekalb Bridge rehabilitation on Rte. 33 over West Fork Lost Creek and Branch of Lost Creek. Engin	eering: 519	0	0	0	0		
Route: MO 33 Funded by GARVEE. Project involves bridges A0286 and A0284. Part of the Safe and Sound program.	R/W: 0	0	0	0	0		
Job No.: 1B0801L		ŭ	· ·	v			
Length: 0.05 MPO: N Constr	action: 3,460	0	0	0			
	FFOS: 3,460	0	0	0	0		
Sec Cat: Rehab And Reconst Award Date: Auticipated Fed Cat: Bridge S A F E & S O U N D Pay	ments: 0	0	0	0	0		
County: Dekalb Bridge improvements on Rte. 36 over Castile Creek and Grindstone Creek. Funded by Engin	eering: 5	353	0	0	0		
Route: US 36 GARVEE. Project involves bridges A1591 and A1594. Part of the Safe and Sound program.	R/W: 0	0	0	0	0		
Job No.: 1B0801S							
Length: 0.07 MPO: N Constr	action: 0	1,236	0	0			
	FFOS: 0	1,200	0	0	0		
	ments: 0	0	0	0	0		
County: Dekalb Bridge rehabilitation on Rte. F over Crooked Creek in Dekalb County and Rte. 169 over Old Channel Island Creek in Gentry County. Funded by GARVEE. Project involves	eering: 1	157	0	0	0		
bridges N0870 and F0327. Part of the Safe and Sound program.	R/W: 0	0	0	0	0		
Job No.: 1B0801P Length: 0.04 MPO: N Constr	action: 0	1,062	0	0	0		
Fund Cat. Taking Care Of System		, , ,					
Ayund	FFOS: 0	1,031	0	0	0		
	ments: 0	0	0	0	0		
	eering: 48	0	0	0	0		
Route: R1 J	R/W: 0	0	0	0	0		
Job No.: 1B0801M Length: 0.03 MPO: N Constr	action: 408	0	0	0	0		
Fund Cat: Taking Care Of System							
Award	FFOS: 408	0	0	0	0		
Date: Spring 10 Anticipated Fed Cat: Bridge SOUND Pay	ments: 0	0	0	0	0		
County: Gentry Resurface pavement and improve shoulders from north city limits of Stanberry to east of Rte. 169 near Albany.	eering: 137	0	0	0	0		
Route: US 136	R/W: 0	0	0	0	0		
Job No.: 1P1015		0	0	0	n		
Length: 7.54 MPO: N Fund Cat: Taking Care Of System AC-State: 1,482 State: 508 Local: 0							
Award	FFOS: 0	0	0	0	0		
	ments: 0	0	0	0	0		

^{*} Subject to the approval of the Transportation Improvement Plan by the governing Metropolitan Planning Organization.





County: Harrison

Job No.: 1P0640

County: Harrison

Route: MO 146

Job No.: 1L1000D

Length: 18.00

Length: **0.10**

Route:

US 136

Fund Cat: Taking Care Of System

Fund Cat: Taking Care Of System

Sec Cat: Low Type Resurfacing

Sec Cat: Rehab And Reconst

2010-2014 Highway and Bridge Construction Schedule

2217 St. Marys Blvd. P.O. Box 270

0

0

0

0

0

0

0

Dollars in Thousands

0

0

0

0

0

0

Jefferson City, MO 65102 Phone (573) 526-8058 Fax (573) 526-8052

Construction contigency applied to construction cost in the year the project is awarded. STATE FISCAL YEAR PROJECT BUDGETING Three percent inflation compounded annually is applied to right-of-way and construction costs in program years 2, 3, 4, and 5. 7/2009-7/2010-7/2011-7/2012-7/2013-No inflation is applied to the Funding From Other Sources (FFOS) or Payments. 6/2010 6/2011 6/2012 6/2013 6/2014 Engineering includes PE costs, CE costs and R/W incidentals. Resurface pavement and improve shoulders from west of Rte. C near Albany to Harrison County: Gentry Engineering: 57 132 Route: US 136 R/W: 0 Job No.: 1P1016 Construction: 1,849 Length: 8.00 MPO: N Fund Cat: Taking Care Of System AC-State: **559** Local: State: 0 0 FFOS: 0 Award Sec Cat: Preventative Maint 2011 Anticipated Fed Cat: S.T.P. Payments: 0 Date: Bridge rehabilitation on Rte. 85 at Thompson bridge. Funded by GARVEE. Project County: Gentry Engineering: 1 29 0 0 involves bridge H0223. Part of the Safe and Sound program. Route: MO 85 R/W: Job No.: 1B0801O Length: 0.01 MPO: N Construction: 0 202 Fund Cat: Taking Care Of System AC-State: 162 State: FFOS: 0 0 0 196 Award Sec Cat: Rehab And Reconst 2011 Anticipated Fed Cat: Bridge 0 0 0 U N D Payments: 0 0 Date: Replace bridge deck over I-35, 3.3 miles south of Rte. 136 near Bethany, Project involves County: Harrison 72 0 0 0 Engineering: bridge A1918. MO 13 Route: R/W: Job No.: 1S1027 Construction: 543 Length: **0.10** MPO: N Fund Cat: Taking Care Of System AC-State: **181** Local: **434** State: 0 O FFOS: 0 Award Sec Cat: Rehab And Reconst Winter 10 Anticipated Fed Cat: S.T.P.

Payments:

R/W:

FFOS:

R/W:

FFOS:

Payments:

Payments:

Engineering:

Construction:

55

0

423

0

0

60

849

0

0

O

Engineering:

Construction:

* Subject to the approval of the Transportation Improvement Plan by the governing Metropolitan Planning Organization.

Summer 09

Thin lift overlay from Rte. 136 to Grundy County.

Date:

MPO: N

Award

MPO: N

Award

Date:

Date:

Project involves bridge F157R.

Winter 10

0 State:

Replace bridge deck over White Oak Creek 1 mile east of Rte. D near New Hampton.

Fed:

Fed:

Anticipated Fed Cat: State

Anticipated Fed Cat: Bridge

338

State:

140

909

Local:

Local:





2217 St. Marys Blvd.

P.O. Box 270 Jefferson City, MO 65102

Phone (573) 526-8058 Fax (573) 526-8052 Construction contigency applied to construction cost in the year the project is awarded. STATE FISCAL YEAR PROJECT BUDGETING Three percent inflation compounded annually is applied to right-of-way and construction costs in program years 2, 3, 4, and 5. 7/2009-7/2010-7/2011-7/2012-7/2013-No inflation is applied to the Funding From Other Sources (FFOS) or Payments. 6/2010 6/2011 6/2012 6/2013 6/2014 Engineering includes PE costs, CE costs and R/W incidentals. On-call preventive maintenance and pavement repair from the Iowa state line to Rte. 6 in County: Harrison Engineering: 28 **Daviess County.** Route: IS 35 R/W: 0 Job No.: 2I2162D Construction: 395 Length: 49.20 MPO: N Fund Cat: Statewide Interstate And Major Bridge 0 State: 423 Local: 0 0 FFOS: 0 Award Sec Cat: Preventative Maint Spring 10 Anticipated Fed Cat: State Payments: 0 Date: Bridge rehabilitation on Rte. MM over Sugar Creek and Fox Creek and Rte. AA over Big County: Harrison Engineering: 152 0 0 0 Creek, Funded by GARVEE. Project involves bridges N0925, N0270 and R0009. Part of Route: RT MM the Safe and Sound program. R/W: Job No.: 1B0801I Length: 0.10 MPO: N Construction: 1,035 0 Fund Cat: Taking Care Of System AC-State: **828** State: 359 0 FFOS: 1.035 AFE & Award S Sec Cat: Rehab And Reconst Fall 09 Anticipated Fed Cat: Bridge 0 0 SOUND Payments: 0 0 Date: Replace bridge deck over North Fork Highly Creek and South Fork Highly Creek, 2 miles County: Holt 64 0 0 0 Engineering: south of Rte. C near Maitland. 1S0610 incorporated into this project. Project involves Route: MO 113 bridges S0430 and S0431. R/W: Job No.: 1S0609 Construction: 418 Length: 0.54 MPO: N Fund Cat: Taking Care Of System 334 State: 148 0 Fed: Local: 0 O FFOS: 0 Award Sec Cat: Rehab And Reconst Winter 10 Anticipated Fed Cat: Bridge Date: Payments: Replace bridge deck over Rolling Branch 0.5 mile south of Nodaway County near County: Holt 0 Engineering: 49 0 Maitland. Project involves bridge S0433. MO 113 Route: R/W: Job No.: 1S0611 Construction: 204 0 0 Length: **0.50** MPO: N Fund Cat: Taking Care Of System Fed: 163 State: 90 Local: 0 FFOS: 0 0 0 Award Sec Cat: Rehab And Reconst Winter 10 Anticipated Fed Cat: Bridge 0 0 Payments: 0 Date: Replace bridge over the Missouri River at Rulo, Nebraska, Nebraska is lead state, and will County: Holt 1.036 0 Engineering: 605 be awarded by the Nebraska Department of Roads. Cost reflects MoDOT share of the Route: US 159 project. Project involves bridge L0097. Project funded by FHWA FY 2009 Highway R/W: 19 Bridge Program. Job No.: 1P0777 Construction: 14,978 Length: 2.00 MPO: N Fund Cat: Major Projects & Emerging Needs 13,295 3,343 0 Fed: State: Local: FFOS: 0 0 14,542

Let by Others Anticipated Fed Cat: Bridge

Award

Date:

Sec Cat: System Expansion

Payments:

^{*} Subject to the approval of the Transportation Improvement Plan by the governing Metropolitan Planning Organization.





2217 St. Marys Blvd.

P.O. Box 270 Jefferson City, MO 65102

Phone (573) 526-8058 Fax (573) 526-8052

Construction contigency applied to o	onstruction of	ast in the year	the project is awarded							(0.00,000		
Three percent inflation compounded		•		in progra	ım vears	2, 3, 4, and 5,			ISCAL YEA			
No inflation is applied to the Fundin	g From Other	Sources (FFO		r	, , , ,	, , , ,		7/2009- 6/2010	7/2010- 6/2011	7/2011- 6/2012	7/2012- 6/2013	7/2013- 6/2014
Engineering includes PE costs, CE c								0/2010	0/2011	0/2012	0/2013	0/2014
County: Holt	Pavement	treatment fror	n Rte. W to Rte. 59 intersection	ı at Craig		DETTED	Engineering:	10	153	0	0	0
Route: IS 29						ROADS	R/W:	0	0	0	0	0
Job No.: 112162						KOADS				v	ŭ	U
Length: 6.95	MPO: N					1.	Construction:	0	2,150	0	0	0
Fund Cat: Statewide Interstate And	Major Bridge	2	AC-State:	1,935	State:	378 Local: 0	FFOS:	0	0	0	0	0
Sec Cat: Preventative Maint	Award Date:	2011	Anticipated Fed Cat: I/M			Federal Oversight	Payments:	0	0	0	0	0
County: Holt	Pavement	treatment fror	n Rte. 59 interchange to Rte. 1	18 at Mou	ınd City.	DETTED	Engineering:	10	176	0	0	0
Route: IS 29						RELIER					0	0
Job No.: 112163						ROADS	R/W:	0	0	0	0	U
Length: 8.28	MPO: N						Construction:	0	2,492	0	0	0
Fund Cat: Statewide Interstate And	Major Bridge)	AC-State:	2,243	State:	435 Local: 0	FFOS:	0	0	0	0	0
Sec Cat: Preventative Maint	Award Date:	2011	Anticipated Fed Cat: I/M			Federal Oversight	Payments:	0	0	0	0	0
County: Nodaway			avement, and improve shoulde	rs from R	kte. J in N	Nodaway County	Engineering:	264	0	0	0	0
Route: US 136	to Rte. 169	in Stanberry.				ROADS		0	0	0	0	0
Job No.: 1P0979						KUADS	R/W:	U	U	U	U	U
Length: 8.06	MPO: N						Construction:	2,946	0	0	0	0
Fund Cat: Major Projects & Emerg	ing Needs		AC-State:	2,357	State:	853 Local: 0	FFOS:	0	0	0	0	0
Sec Cat: Rehab And Reconst	Award Date:	Fall 09	Anticipated Fed Cat: S.T.P.			FUTURE	Payments:	0	0	0	0	0
County: Nodaway			lriving lanes from the Rte. 46 i	ntersectio	n to the	102 River bridge	Engineering:	13	0	0	0	0
Route: US 136	in Maryvil	le.				ROADS	R/W:	0	0	0	0	0
Job No.: 1P2187B						KUADS	K/W:	U	U	U	U	U
Length: 1.04	MPO: N						Construction:	145	0	0	0	0
Fund Cat: Taking Care Of System			AC-State:	116	State:	42 Local: 0	FFOS:	0	0	0	0	0
Sec Cat: Preventative Maint	Award Date:	Spring 10	Anticipated Fed Cat: S.T.P.			FUTURE	Payments:	0	0	0	0	0
County: Nodaway			orthbound driving lanes from	Business	Rte. 71 ((south) to north of	Engineering:	32	0	0	0	0
Route: US 71	Rte. A, nea	ır Maryville.				ROADS		0	0	0	0	0
Job No.: 1P2187						KUADS	R/W:	"	U	U	U	U
Length: 7.48	MPO: N						Construction:	415	0	0	0	0
Fund Cat: Taking Care Of System			Fed: 0	State:	447	Local: 0	FFOS:	0	0	0	0	0
Sec Cat: Preventative Maint	Award Date:	Spring 10	Anticipated Fed Cat: State			FUTURE	Payments:	0	0	0	0	0

^{*} Subject to the approval of the Transportation Improvement Plan by the governing Metropolitan Planning Organization.





Job No.: 1L1100 Length: **0.00**

County: Various

Job No.: 1L1200

County: Various

Route: Various

Job No.: 1P1053

Length: 0.00

Fund Cat: Safety

Sec Cat: Safety

Length: **0.00**

Route:

Fund Cat: Taking Care Of System

Sec Cat: Low Type Resurfacing

Fund Cat: Taking Care Of System

Various

Sec Cat: Thin Lift Overlay

2010-2014 Highway and Bridge Construction Schedule

2217 St. Marys Blvd.

P.O. Box 270

Jefferson City, MO 65102 Phone (573) 526-8058 Fax (573) 526-8052

STATE FISCAL YEAR PROJECT BUDGETING Three percent inflation compounded annually is applied to right-of-way and construction costs in program years 2, 3, 4, and 5. 7/2009-7/2010-7/2011-7/2012-7/2013-No inflation is applied to the Funding From Other Sources (FFOS) or Payments. 6/2010 6/2011 6/2012 6/2013 6/2014 Engineering includes PE costs, CE costs and R/W incidentals. Bridge rehabilitation on Rte. A over Elkhorn Creek and on Rte. VV over Long Branch. County: Nodaway Engineering: 1 153 Funded by GARVEE. Project involves bridge L0196 and N0039. Part of the Safe and Route: RT A Sound program. R/W: Job No.: 1B0801K Construction: 1,045 Length: 0.06 MPO: N Fund Cat: Taking Care Of System AC-State: **836** State: 0 0 FFOS: 0 1,015 Award S 2011 Sec Cat: Rehab And Reconst Anticipated Fed Cat: Bridge Payments: 0 Date: SOUND Bridge rehabilitation on the Maupin bridge and over Huff Creek on Rte. PP. Funded by County: Nodaway Engineering: 123 0 0 0 GARVEE. Project involves bridges R0082 and R0081. Part of the Safe and Sound Route: RT PP program. R/W: Job No.: 1B0801J Length: **0.03** MPO: N Construction: 839 0 Fund Cat: Taking Care Of System AC-State: **671** State: 291 FFOS: 839 0 AFE & Award S Sec Cat: Rehab And Reconst Fall 09 Anticipated Fed Cat: Bridge 0 SOUND Payments: 0 0 Date: Thin lift overlay on rural roadways in Northwest Missouri. County: Various 15 75 0 0 Engineering: Route: Various

Fed:

Fed:

Fed:

Anticipated Fed Cat: State

Anticipated Fed Cat: State

Anticipated Fed Cat: State

On-call workzone enforcement on various routes in northwest Missouri.

Thin lift overlay on various routes in Northwest Missouri.

0 State:

0 State:

0 State:

1,141

1,172

R/W:

FFOS:

R/W:

FFOS:

R/W:

FFOS:

Payments:

Payments:

Engineering:

Construction:

Payments:

Engineering:

Construction:

1,051

10

0

0

78

1,082

0

0

0

O

0

0

0

0

0

0

0

0

2

0

0

0

11

0

0

Construction:

0

0

Local:

Local:

12 Local:

* Subject to the approval of the Transportation Improvement Plan by the governing Metropolitan Planning Organization.

Jun-26-2009 Section 4 - 11 District 1

MPO: N

Award

MPO: N

Award

MPO: Y

Award

Date:

Date:

Date:

2011

2012

N/A





2217 St. Marys Blvd. P.O. Box 270

Jefferson City, MO 65102 Phone (573) 526-8058 Fax (573) 526-8052

Construction contigency applied to construction cost in the year the project is awarded. STATE FISCAL YEAR PROJECT BUDGETING Three percent inflation compounded annually is applied to right-of-way and construction costs in program years 2, 3, 4, and 5. 7/2009-7/2010-7/2011-7/2012-7/2013-No inflation is applied to the Funding From Other Sources (FFOS) or Payments. 6/2010 6/2011 6/2012 6/2013 6/2014 Engineering includes PE costs, CE costs and R/W incidentals. Milling rumble strips in the edgelines on various major routes in District 1. Funded by County: Various Engineering: MoDOT operations. Route: Various R/W: Job No.: 1P1979 Construction: 48 0 Length: **0.00** MPO: Y Fund Cat: Safety Fed: 0 State: Local: 0 0 FFOS: 48 Award Sec Cat: Safety Spring 10 Anticipated Fed Cat: State Payments: 0 Date: On-call guardcable and guardrail repair contract on various major routes in District 1. County: Various Engineering: 23 0 0 0 Route: Various R/W: Job No.: 1P2184 Length: **0.00** MPO: Y Construction: 300 0 0 0 270 Fund Cat: Safety Fed: State: 53 Local: 0 FFOS: 0 0 0 Award Sec Cat: Safety Spring 10 Anticipated Fed Cat: Safety 0 Payments: 0 0 0 Date: Pavement treatment to extend pavement life on various major routes in Northwest County: Various 3 12 0 0 Engineering: Missouri. Route: Various R/W: Job No.: 1P2189 Construction: 515 Length: **0.00** MPO: N Fund Cat: Taking Care Of System Fed: 0 State: 530 0 Local: 0 0 O FFOS: Award Sec Cat: Preventative Maint Anticipated Fed Cat: State Summer 10 Date: Payments: Pavement treatment to extend pavement life on various major routes in Northwest County: Various 0 Engineering: 3 12 Missouri. Various Route: R/W: 0 Job No.: 1P2196 Construction: 0 530 0 Length: **0.00** MPO: N Fund Cat: Taking Care Of System Fed: 0 State: Local: 0 FFOS: 0 0 0 Award Sec Cat: Preventative Maint 2012 Anticipated Fed Cat: State 0 0 Payments: 0 0 Date: Resurface pavement and improve shoulders from Iowa state line to Rte. 46, at Grant City. County: Worth 0 0 Engineering: 122 Route: **US 169** R/W: 0 0 Job No.: 1P2170 Construction: 1,340 Length: 5.86 MPO: N Fund Cat: Taking Care Of System AC-State: **1,072** State: **390** Local: FFOS: 0 0 0 Award Sec Cat: Thin Lift Overlay Spring 10 Anticipated Fed Cat: S.T.P. 0 Payments: Date:

Jun-26-2009 Section 4 - 12 District 1 **Dollars in Thousands**

^{*} Subject to the approval of the Transportation Improvement Plan by the governing Metropolitan Planning Organization.



Transportation Planning

2217 St. Marys Blvd.

P.O. Box 270

Construction contigency applied to construction cost in the year the project is awarded. Three percent inflation compounded annually is applied to right-of-way and construction costs in program years 2, 3, 4, and 5. No inflation is applied to the Funding From Other Sources (FFOS) or Payments. Engineering includes PE costs, CE costs and R/W incidentals.						STATE F. 7/2009- 6/2010	7/2010- 6/2011	AR PROJE 7/2011- 6/2012	CT BUDGI 7/2012- 6/2013	7/2013- 6/2014
					FFOS:	28,513	26,149	0	0	0
					Total R/W:	19	27	0	0	0
					Total Construction:	53,496	39,762	7,973	0	0
					Paybacks:	0	0	0	0	0
					Sub-Total:	53,515	39,789	7,973	0	0
AC-State	Fed	State	Local		Total Engineering:	5,953	3,943	612	0	0
45,733	30,940	29,458	5,654		Grand Total:	59,468	43,732	8,585	0	0

^{*} Subject to the approval of the Transportation Improvement Plan by the governing Metropolitan Planning Organization.

Jun-26-2009 Section 4 - 13 District 1





2217 St. Marys Blvd. P.O. Box 270

Jefferson City, MO 65102 Phone (573) 526-8058 Fax (573) 526-8052

Construction contigency applied to construction cost in the year the project is awarded. STATE FISCAL YEAR PROJECT BUDGETING Three percent inflation compounded annually is applied to right-of-way and construction costs in program years 2, 3, 4, and 5. 7/2009-7/2010-7/2011-7/2012-7/2013-No inflation is applied to the Funding From Other Sources (FFOS) or Payments. 6/2010 6/2011 6/2012 6/2013 6/2014 Engineering includes PE costs, CE costs and R/W incidentals. Payment to KDOT for bridge repairs over the Missouri River at Atchison, Kansas. KDOT County: Buchanan Engineering: 0 performed bridge repairs in 2007. Estimate represents MoDOT share of costs, Route: US 59 reimbursement in 2012. Project involves bridge K0697. R/W: Job No.: 1P1056 Construction: Length: **0.26** MPO: N Fund Cat: Statewide Interstate And Major Bridge Fed: 0 State: 300 Local: 0 0 0 FFOS: Award Anticipated Fed Cat: State Sec Cat: Preventative Maint N/A Payments: 300 0 Date: Reimbursement to KDOT for bridge repairs on bridge over the Missouri River at Atchison, County: Buchanan Engineering: 0 0 0 0 Kansas. KDOT performed bridge repairs in 2008. Estimate represents MoDOT share of Route: US 59 costs and reimbursement in 2012. Project involves bridge K0697. R/W: Job No.: 1P2174 Length: **0.25** MPO: N Construction: 0 0 0 17 Local: Fund Cat: Statewide Interstate And Major Bridge Fed: State: 0 FFOS: 0 0 0 Award Sec Cat: Rehab And Reconst N/A Anticipated Fed Cat: Bridge 0 0 Payments: 85 Date: Reimbursement to the Nebraska Dept of Roads (NDOR) for bridge repairs on the bridge County: Holt 9 0 0 0 Engineering: over the Missouri River at Rulo, Nebraska. The NDOR will perform the repairs in 2009. Route: US 159 Estimate represents MoDOT's cost, with reimbursement in 2010. Project involves bridge R/W: L0097. Job No.: 1P2175 Construction: MPO: N Length: 0.21 Fund Cat: Statewide Interstate And Major Bridge Fed: 103 State: 35 Local: 0 0 O FFOS: 0 Award Sec Cat: Rehab And Reconst N/A Anticipated Fed Cat: Bridge 129 Payments: Date: Payback for Safe and Sound bridges for District 1. Funding for right of way in 2009 from County: Various 0 Engineering: 0 contractor. Route: Various R/W: Job No.: 5B08000 Construction: 0 Length: **0.00** MPO: Y Fund Cat: Taking Care Of System Fed: 27,018 State: 6,754 Local: FFOS: 0 0 0 Award Sec Cat: Rehab And Reconst N/A Anticipated Fed Cat: Bridge Payments: 0 8,443 8,443 8,443 8,443 Date: FFOS: 0 Total R/W: 0 **Total Construction:** 0 129 Paybacks: 8,443 8,828 8,443 8,443 Sub-Total: 129 8,443 8,828 8,443 8,443 AC-State Total Engineering: 9 0 Fed State Local 27,189 7.106 Grand Total: 138 8,443 8,828 8,443 8,443

Jun-26-2009 Section 4 - 14 District 1 **Dollars in Thousands**

^{*} Subject to the approval of the Transportation Improvement Plan by the governing Metropolitan Planning Organization.



Transportation Planning

2217 St. Marys Blvd.

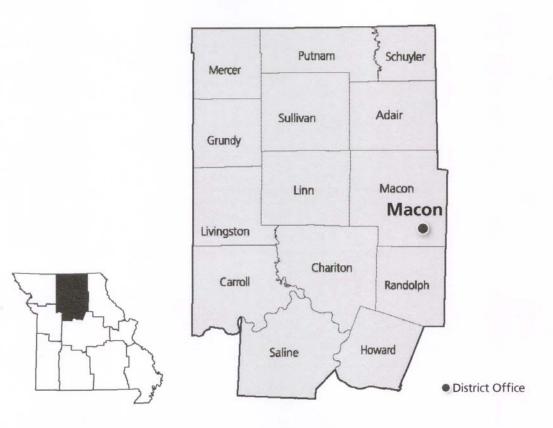
P.O. Box 270

Jefferson City, MO 65102 Phone (573) 526-8058 Fax (573) 526-8052

Construction contigency applied to construction cost in the year the project is awarded. Three percent inflation compounded annually is applied to right-of-way and construction costs in program years 2, 3, 4, and 5. No inflation is applied to the Funding From Other Sources (FFOS) or Paybacks or projects in the Amendment 3 Funding Category. Incidentals include PE costs, CE costs and R/W incidentals.						STATE F 7/2009- 6/2010	7/2010- 6/2011	AR PROJE 7/2011- 6/2012	CT BUDGE 7/2012- 6/2013	7/2013- 6/2014	
						FFOS:	28,513	26,149	0	0	0
						Total R/W:	19	27	0	0	0
						Total Construction:	53,496	39,762	7,973	0	0
						Paybacks:	129	8,443	8,828	8,443	8,443
St	tatewide Totals					Sub-Total:	53,644	48,232	16,801	8,443	8,443
	AC-State	Fed	State	Local		Total Engineering:	5,962	3,943	612	0	0
	45,733	58,129	36,564	5,654		Grand Total:	59,606	52,175	17,413	8,443	8,443

Project Count: 64

^{*} Subject to the approval of the Transportation Improvement Plan by the governing Metropolitan Planning Organization.







2217 St. Marys Blvd. P.O. Box 270

Jefferson City, MO 65102 Phone (573) 526-8058 Fax (573) 526-8052

Construction contigency applied to construction cost in the year the project is awarded. STATE FISCAL YEAR PROJECT BUDGETING Three percent inflation compounded annually is applied to right-of-way and construction costs in program years 2, 3, 4, and 5. 7/2009-7/2010-7/2011-7/2012-7/2013-No inflation is applied to the Funding From Other Sources (FFOS) or Payments. 6/2010 6/2011 6/2012 6/2013 6/2014 Engineering includes PE costs, CE costs and R/W incidentals. Relieve congestion and improve safety east of Kirksville from .25 miles south of Rte. 6 to 2 County: Adair Engineering: 235 660 miles south of Rte. 6. Major project made possible by Amendment 3 and City of Kirksville. Route: US 63 Amendment 3 new major project. R/W: 1,720 Job No.: 2P0483I Construction: 9,751 0 Length: **0.00** MPO: N Fund Cat: Amendment 3 AC-State: 7,801 State: 2,805 Local: 1,760 0 1,260 FFOS: 0 500 Sec Cat: System Expansion Summer 10 Anticipated Fed Cat: N.H.S. Payments: 0 Date: Resurface pavement and improve shoulders from Carrollton to De Witt. County: Carroll Engineering: 45 232 0 0 Route: US 24 R/W: 0 Job No.: 2P0779 Length: 30.71 MPO: N Construction: 0 3,180 Fund Cat: Taking Care Of System AC-State: 2,544 State: **913** Local: FFOS: 0 0 Award Sec Cat: Thin Lift Overlay Fall 10 Anticipated Fed Cat: S.T.P. 0 0 Payments: 0 Date: Intersection improvements at Show Me Ethanol 1.0 mile east of Carrollton. Cost share County: Carroll 47 0 0 0 Engineering: project. Initial funding by Show Me Ethanol. Payback with 2P2167B. Route: US 24 R/W: Job No.: 2P2167 Construction: 363 Length: **0.20** MPO: N Fund Cat: Taking Care Of System AC-State: 47 Local: 0 State: 363 0 O FFOS: 363 Award Sec Cat: Systems Operations Spring 10 Anticipated Fed Cat: S.T.P. Date: Payments: Resurface pavement to provide smoother pavement from the Harrison county line to Rte. 6. County: Grundy 0 Engineering: 51 0 MO 146 Route: R/W: 0 Job No.: 2L1000B Construction: 604 0 0 Length: 9.74 MPO: N Fund Cat: Taking Care Of System Fed: 0 State: 655 Local: FFOS: 0 0 0 Award Sec Cat: Low Type Resurfacing Summer 09 Anticipated Fed Cat: State 0 Payments: 0 0 0 Date: Resurface pavement and improve shoulders from Rte. 6 to Rte. 190. County: Grundy 483 0 0 Engineering: Route: US 65 R/W: 0 Job No.: 2P0777 Construction: 5,784 Length: 14.51 MPO: N Fund Cat: Taking Care Of System AC-State: **4,627** State: **1,640** Local: FFOS: 0 0 0 Award Sec Cat: Thin Lift Overlay Winter 10 Anticipated Fed Cat: N.H.S. Payments: Date:

^{*} Subject to the approval of the Transportation Improvement Plan by the governing Metropolitan Planning Organization.





2217 St. Marys Blvd.

P.O. Box 270 Jefferson City, MO 65102

Phone (573) 526-8058 Fax (573) 526-8052 Construction contigency applied to construction cost in the year the project is awarded. STATE FISCAL YEAR PROJECT BUDGETING Three percent inflation compounded annually is applied to right-of-way and construction costs in program years 2, 3, 4, and 5. 7/2009-7/2010-7/2011-7/2012-7/2013-No inflation is applied to the Funding From Other Sources (FFOS) or Payments. 6/2010 6/2011 6/2012 6/2013 6/2014 Engineering includes PE costs, CE costs and R/W incidentals. Replace bridges over Bonne Femme Creek and construct left-turn lane at Rte. 124/240 County: Howard Engineering: 40 182 intersection near Fayette. Project involves bridges J0950 and J0902. Route: MO 240 R/W: 0 Job No.: 2P0724 Construction: 2,534 Length: **0.46** MPO: N Fund Cat: Taking Care Of System 2,027 729 Local: State: 0 0 FFOS: 0 Award Anticipated Fed Cat: Bridge Sec Cat: Rehab And Reconst 2011 Payments: 0 Date: Remove bridge K0744 over KATY Trail 0.6 mile north of Rte. 40 in New Franklin. Project County: Howard Engineering: 113 0 0 0 funded by FHWA FY 2009 Highway Bridge Program. Route: MO 5 R/W: Job No.: 2P0428 Length: **0.26** MPO: N Construction: 1,153 0 State: Fund Cat: Taking Care Of System Fed: 922 0 344 Local: FFOS: 0 1.153 Award Sec Cat: Rehab And Reconst Fall 09 Anticipated Fed Cat: Bridge 0 0 Payments: 0 0 Date: Rehabilitate bridges on Rte, 124 over Hungry Mother Creek, Rte, P over Salt Creek, and County: Howard 94 0 0 0 Engineering: Rte. DD over Bonne Femme Creek in Howard County. Project involves bridges A1254, Route: RT P N0965, and R0354. R/W: Job No.: 2P2165 Length: **0.20** Construction: 1,000 MPO: N 1,094 Fund Cat: Taking Care Of System Fed: 0 State: 0 Local: 0 O FFOS: 0 Award Sec Cat: Rehab And Reconst Fall 09 Anticipated Fed Cat: State Date: Payments: Resurface pavement to provide smoother pavement from Rte. 36 to Rte. E. County: Linn 0 Engineering: 35 0 MO 5 Route: R/W: 0 Job No.: 2L1000C Construction: 396 0 0 Length: **7.52** MPO: N Fund Cat: Taking Care Of System AC-State: **317** State: **114** Local: FFOS: 0 0 0 Award Sec Cat: Low Type Resurfacing Fall 09 Anticipated Fed Cat: S.T.P. 0 0 Payments: 0 0 Date: Bridge rehabilitation on Rte, 156 over Bear Creek, Funded by GARVEE, Project involves County: Macon 0 0 Engineering: 104 bridge R0408. Part of the Safe and Sound program. Route: MO 156 R/W: 0 Job No.: 2B0801E Construction: 718 Length: **0.06** MPO: N Fund Cat: Taking Care Of System AC-State: **574** State: FFOS: 0 0 718 AFE & Award S Sec Cat: Rehab And Reconst Fall 09 Anticipated Fed Cat: Bridge Payments: Date: SOUND

^{*} Subject to the approval of the Transportation Improvement Plan by the governing Metropolitan Planning Organization.





2217 St. Marys Blvd.

P.O. Box 270

Construction contiguous annied to a	(510) 520 0000 124 (510) 520 0052					
0 . 11	nstruction cost in the year the project is awarded. nnually is applied to right-of-way and construction costs in program years 2, 3, 4, and 5.		ISCAL YE			
No inflation is applied to the Funding Engineering includes PE costs, CE co	From Other Sources (FFOS) or Payments. ts and R/W incidentals.	7/2009- 6/2010	7/2010- 6/2011	7/2011- 6/2012	7/2012- 6/2013	7/2013- 6/2014
County: Macon	Resurface pavement and improve shoulders on westbound lanes from Kellogg Street in Engineering	: 202	0	0	0	0
Route: US 36	Macon to Shelby County line.			•		
Job No.: 2P0772	ROADS R/W	: 0	0	0	0	U
Length: 8.49	MPO: N Construction	: 2,298	0	0	0	0
Fund Cat: Taking Care Of System	AC-State: 1,838 State: 662 Local: 0 FFOS	: 0	0	0	0	0
Sec Cat: Rehab And Reconst	Award Date: Winter 10 Anticipated Fed Cat: N.H.S. Payments	: 0	0	0	0	0
County: Mercer	Resurface pavement and improve shoulders from Iowa State line to Rte. 6. Engineering	: 646	0	0	0	0
Route: US 65	ROADS R/W	. 0	0	0	0	0
Job No.: 2P0780						٠
Length: 32.95	MPO: N Construction	7,653	0	0	0	0
Fund Cat: Taking Care Of System	AC-State: 6,122 State: 2,177 Local: 0 FFOS	: 0	0	0	0	0
Sec Cat: Thin Lift Overlay	Award Date: Fall 09 Anticipated Fed Cat: S.T.P. Payments	: 0	0	0	0	0
County: Putnam	Bridge rehabilitation on Rte. EE over West Locust Creek. Funded by GARVEE. Project Engineering	: 49	0	0	0	0
Route: RT EE	involves bridge N0860. Part of the Safe and Sound program. R/W	: 0	0	0	0	0
Job No.: 2B0801H			0	0	0	
Length: 0.03	MPO: N Construction AC-State: 268 State: 116 Local: 0	: 335	0	0	0	0
Fund Cat: Taking Care Of System	FFOS	: 335	0	0	0	0
Sec Cat: Rehab And Reconst	Award Date: Fall 09 Anticipated Fed Cat: Bridge SOUND Payments	: 0	0	0	0	0
County: Randolph	Pavement treatment and improve shoulders from 2.1 miles east of Huntsville to Rte. JJ. Engineering	: 87	0	0	0	0
Route: US 24	ROADS R/W	: 0	0	0	0	0
Job No.: 2P0779B		971	0	0	0	0
Length: 9.67 Fund Cat: Taking Care Of System	MPO: N Construction AC-State: 777 State: 281 Local: 0	9/1	U		U	U
rund Cat. Taking Care Of System	BRIGHTER	: 0	0	0	0	0
Sec Cat: Preventative Maint	Award Date: Winter 10 Anticipated Fed Cat: S.T.P. Payments	: 0	0	0	0	0
County: Randolph	Resurface pavement and improve shoulders from just east of Rte. JJ to 1.0 mile east of Rte. Engineering	: 72	0	0	0	0
Route: US 24 Job No.: 2P0779C	ROADS R/W	: 0	0	0	0	0
Length: 2.99	MPO: N Construction	: 775	0	0	0	0
Fund Cat: Taking Care Of System	AC-State: 620 State: 227 Local: 0 FFOS	: 0	0	0	0	0
Sec Cat: Thin Lift Overlay	Award Date: Winter 10 Anticipated Fed Cat: S.T.P. Payments		0	0	0	0

^{*} Subject to the approval of the Transportation Improvement Plan by the governing Metropolitan Planning Organization.





2217 St. Marys Blvd.

P.O. Box 270

Construction contigency applied to co	STATE E	ISCAL YE	AD DDOIF	CT RUDCI	TINC	
Three percent inflation compounded No inflation is applied to the Funding	7/2009-	7/2010-	7/2011-	7/2012-	7/2013-	
Engineering includes PE costs, CE co		6/2010	6/2011	6/2012	6/2013	6/2014
County: Randolph	Construct left turn lane and provide signal improvements from 0.3 miles east of Rte. JJ to Engineering	: 89	0	0	0	0
Route: US 24	Business Rte. 63. Cost Share project with the City of Moberly. R/W		0	0	0	0
Job No.: 2P0779D			-		· ·	U
Length: 1.38	MPO: N Construction	844	0	0	0	0
Fund Cat: Major Projects & Emergin	Tros	844	0	0	0	0
Sec Cat: System Expansion	Award Date: Winter 10 Anticipated Fed Cat: S.T.P. Payment:	. 0	0	0	0	0
County: Saline	Bridge rehabilitation on Rte. 127 over KCS railroad. Funded by GARVEE. Project Engineering	: 1	157	0	0	0
Route: MO 127	involves bridge L0392. Part of the Safe and Sound program.	. 0	0	0	0	0
Job No.: 2B0801F				v	•	U
Length: 0.02	MPO: N Construction	: 0	1,059	0	0	0
Fund Cat: Taking Care Of System	AC-State: 847 State: 370 Local: 0 FFOS	: 0	1,028	0	0	0
Sec Cat: Rehab And Reconst	Award Date: Anticipated Fed Cat: Bridge S A F E & S O U N D Payments	: 0	0	0	0	0
County: Saline	Replace pavement under overpasses at Rtes. YY, K/EE, and 127. Resurface eastbound and westbound lanes including shoulders from Lafayette County line to the Blackwater River.	: 1	204	795	0	0
Route: IS 70 Job No.: 212152	R/W	: 0	0	0	0	0
Length: 14.51	MPO: N Construction	. 0	0	10,746	0	0
Fund Cat: Statewide Interstate And I	Jaior Bridge AC-State: 10.571 State: 1.175 Local: 0			*		
Sec Cat: Rehab And Reconst	Award 2012 Anticipated Fed Cat: I/M		0	0	0	0
	- Land	. 0	-			•
County: Saline	Bridge rehabilitation on Rte. AC over Pierre Fleche Creek. Funded by GARVEE. Project involves bridge N0662. Part of the Safe and Sound program.	: 49	0	0	0	0
Route: RT AC Job No.: 2B0801I	R/W	: 0	0	0	0	0
Length: 0.03	MPO: N Construction	: 335	0	0	0	0
Fund Cat: Taking Care Of System	AC-State: 268 State: 116 Local: 0	: 335	0	0	0	0
Sec Cat: Rehab And Reconst	Award Date: Fall 09 Anticipated Fed Cat: Bridge S A F E & S O U N D Payment:	. 0	0	0	0	0
County: Saline	Bridge rehabilitation on Rte. VV over Brushy Creek. Funded by GARVEE. Project Engineering	: 1	65	0	0	0
Route: RT VV	involves bridge N0432. Part of the Safe and Sound program.			0		
Job No.: 2B0801G	R/W	. 0	0	U	0	U
Length: 0.02	MPO: N Construction	: 0	469	0	0	0
Fund Cat: Taking Care Of System	AC-State: 375 State: 160 Local: 0	: 0	455	0	0	0
Sec Cat: Rehab And Reconst	Award Date: Fall 10 Anticipated Fed Cat: Bridge S A F E & S O U N D Payment:	. 0	0	0	0	0

^{*} Subject to the approval of the Transportation Improvement Plan by the governing Metropolitan Planning Organization.





2217 St. Marys Blvd.

P.O. Box 270 Jefferson City, MO 65102

Phone (573) 526-8058 Fax (573) 526-8052

Construction contigency applied to construction cost in the year the project is awarded.

STATE FISCAL YEAR PROJECT BUDGETING Three percent inflation compounded annually is applied to right-of-way and construction costs in program years 2, 3, 4, and 5. 7/2009-7/2010-7/2011-7/2012-7/2013-No inflation is applied to the Funding From Other Sources (FFOS) or Payments. 6/2010 6/2011 6/2012 6/2013 6/2014 Engineering includes PE costs, CE costs and R/W incidentals. Bridge improvements over Medicine Creek drainage ditch 0.5 mile east of Rte. 139. Project County: Sullivan Engineering: 5 46 involves bridge T0485. Route: RT E R/W: Job No.: 2S0792 Construction: 661 Length: **0.20** MPO: N Fund Cat: Taking Care Of System 529 State: 183 Local: 0 0 FFOS: 0 Award Sec Cat: Rehab And Reconst 2011 Anticipated Fed Cat: Bridge Payments: 0 Date: On-call preventive maintenance and pavement repair on various statewide interstate routes County: Various Engineering: 1 516 0 0 for SFY 2011. Route: Various R/W: Job No.: 2I2163 Length: 0.00 MPO: N Construction: 7,725 0 Fund Cat: Statewide Interstate And Major Bridge Fed: **0** State: 8,242 Local: FFOS: 0 0 Award Sec Cat: Preventative Maint 2011 Anticipated Fed Cat: State 0 0 Payments: 0 Date: On-call preventive maintenance and pavement repair on various statewide interstate routes County: Various 1 1 516 0 Engineering: for SFY 2012. Various Route: R/W: Job No.: 2I2164 Construction: 7,957 Length: **0.00** MPO: N Fund Cat: Statewide Interstate And Major Bridge Fed: 0 State: 8,475 0 Local: 0 O FFOS: Award Sec Cat: Preventative Maint 2012 Anticipated Fed Cat: State Date: Payments: Resurface pavement in the north central Missouri area. County: Various 0 Engineering: 75 0 Various Route: R/W: Job No.: 2L1100 Construction: 0 1,030 0 0 Length: **0.00** MPO: N Fund Cat: Taking Care Of System Fed: 0 State: 1,109 Local: 0 FFOS: 0 0 0 Award Sec Cat: Low Type Resurfacing Fall 10 Anticipated Fed Cat: State 0 0 Payments: 0 0 Date: On-call workzone enforcement at various locations in District 2. County: Various 3 0 Engineering: Route: Various R/W: 0 0 Job No.: 2P0789 Length: **0.00** Construction: 30 MPO: N Fund Cat: Safety Fed: 0 State: 33 0 Local: FFOS: 0 0 0 Award Sec Cat: Safety 2010 Anticipated Fed Cat: State Payments: Date:

^{*} Subject to the approval of the Transportation Improvement Plan by the governing Metropolitan Planning Organization.





2217 St. Marys Blvd. P.O. Box 270

Jefferson City, MO 65102

Phone (573) 526-8058 Fax (573) 526-8052 Construction contigency applied to construction cost in the year the project is awarded. STATE FISCAL YEAR PROJECT BUDGETING Three percent inflation compounded annually is applied to right-of-way and construction costs in program years 2, 3, 4, and 5. 7/2009-7/2010-7/2011-7/2012-7/2013-No inflation is applied to the Funding From Other Sources (FFOS) or Payments. 6/2010 6/2011 6/2012 6/2013 6/2014 Engineering includes PE costs, CE costs and R/W incidentals. Milling rumble strips in the edgelines of various major routes in various counties in District County: Various Engineering: 34 0 2. Funded by Open Container Funds. Route: Various R/W: 0 Job No.: 2P1979 Construction: 428 Length: **0.00** MPO: N Fund Cat: Safety Fed: 385 State: 77 Local: FFOS: 0 0 428 Award Anticipated Fed Cat: Safety Sec Cat: Safety Summer 09 Payments: 0 Date: On-call guardrail repair at various locations throughout District 2. County: Various Engineering: 4 0 0 0 Various R/W: Job No.: 2P2170 Length: 0.00 MPO: N Construction: 50 0 0 Fund Cat: Taking Care Of System Fed: 0 0 State: 54 Local: FFOS: 0 0 Award Sec Cat: Routine Maintenance Fall 09 Anticipated Fed Cat: State 0 0 Date: Payments: FFOS: 4,176 1,483 500 1,260 Total R/W: 1,720 23,737 18,703 **Total Construction:** 26,409 Paybacks: Sub-Total: 25,457 26,409 18,703 AC-State Fed Total Engineering: 2,496 2.138 1.311 State Local 37,931 3,863 32,135 2,585 Grand Total: 27,953 28,547 20,014

^{*} Subject to the approval of the Transportation Improvement Plan by the governing Metropolitan Planning Organization. District 2





2217 St. Marys Blvd. P.O. Box 270

Jefferson City, MO 65102 Phone (573) 526-8058 Fax (573) 526-8052

Construction contigency applied to construction cost in the year the project is awarded. STATE FISCAL YEAR PROJECT BUDGETING Three percent inflation compounded annually is applied to right-of-way and construction costs in program years 2, 3, 4, and 5. 7/2009-7/2010-7/2011-7/2012-7/2013-No inflation is applied to the Funding From Other Sources (FFOS) or Payments. 6/2010 6/2011 6/2012 6/2013 6/2014 Engineering includes PE costs, CE costs and R/W incidentals. This project represents the payback for 2P0485, adding lanes for a dual divided highway County: Adair Engineering: 0 from 1.0 mile south of Rte. KK in Adair County to Rte. DD in Macon. Route: US 63 R/W: Job No.: 2P0485Z Construction: Length: **0.00** MPO: N Fund Cat: Major Projects & Emerging Needs (Statewide) 0 State: 172 Local: 0 0 0 FFOS: Award Anticipated Fed Cat: State Sec Cat: System Expansion N/A Payments: 172 0 Date: Payback to Show Me Ethanol for the acceleration of cost share project 2P2167 to FY10 to County: Carroll Engineering: 0 0 0 0 add turn lanes at ethanol plant entrance. Cost Share program to payback in SFY12. Route: US 24 R/W: Job No.: 2P2167B Length: **0.20** MPO: N Construction: 0 0 Fund Cat: Taking Care Of System Fed: 178 0 **0** State: Local: FFOS: 0 178 0 Award Sec Cat: Systems Operations N/A Anticipated Fed Cat: State 0 0 Payments: 0 178 Date: MoDOT Econ Dev/Cost Share project with the City of Chillicothe. This project represents County: Livingston 0 0 0 0 Engineering: a payback for 2P2146 for signals and geometric revisions at County Rd 228. This project Route: US 65 was awarded in SFY 08 and the Cost Share program to payback in SFY 11. R/W: Job No.: 2P2146B Length: **0.10** Construction: MPO: N Fund Cat: Safety State: 19 Local: 0 0 193 0 O FFOS: Award Sec Cat: Safety N/A Anticipated Fed Cat: Safety 193 Date: Payments: Payment from the Cost Share program for the advancement of 2P0779D to the City of County: Randolph 0 0 Engineering: 0 Moberly. US 24 Route: R/W: Job No.: 2P0779Z Construction: 0 0 0 Length: 1.38 MPO: N Fund Cat: Major Projects & Emerging Needs Fed: 0 State: 428 Local: FFOS: 0 428 0 Award Sec Cat: System Expansion N/A Anticipated Fed Cat: State 0 0 Payments: 0 428 Date: Payback from the Cost Share program for the acceleration of 2P2169 to Saline County. County: Saline 0 0 0 Engineering: Route: US 65 R/W: 0 Job No.: 2P2169Z Construction: Length: **0.20** MPO: N Fund Cat: Safety Fed: 0 State: 140 Local: FFOS: 0 O 140 0 Award Sec Cat: Safety N/A Anticipated Fed Cat: State 140 Payments: Date:

^{*} Subject to the approval of the Transportation Improvement Plan by the governing Metropolitan Planning Organization.





2217 St. Marys Blvd.

P.O. Box 270

Jefferson City, MO 65102 Phone (573) 526-8058 Fax (573) 526-8052

Construction contigency applied to construction cost in the year the project is awarded. STATE FISCAL YEAR PROJECT BUDGETING Three percent inflation compounded annually is applied to right-of-way and construction costs in program years 2, 3, 4, and 5. 7/2009-7/2010-7/2011-7/2012-7/2013-No inflation is applied to the Funding From Other Sources (FFOS) or Payments. 6/2010 6/2011 6/2012 6/2013 6/2014 Engineering includes PE costs, CE costs and R/W incidentals. Payback for Safe and Sound bridges for District 2. County: Various 0 0 Engineering: Route: Various R/W: Job No.: 5B0800P MPO: N Construction: Length: **0.00** Fund Cat: Taking Care Of System Fed: 12,528 State: 3,132 Local: 0 0 FFOS: 0 0 Award Sec Cat: Rehab And Reconst Anticipated Fed Cat: Bridge N/A Payments: 3,915 3.915 3,915 3,915 Date: FFOS: 193 746 Total R/W: **Total Construction:** Paybacks: 172 4,108 4,661 3,915 3,915 172 3,915 Sub-Total: 4,108 4,661 3,915 Total Engineering: 0 0 0 0 AC-State Local Fed State Grand Total: 172 3,915 12,702 4.069 4,108 4,661 3,915

^{*} Subject to the approval of the Transportation Improvement Plan by the governing Metropolitan Planning Organization.



Transportation Planning

2217 St. Marys Blvd.

P.O. Box 270

Jefferson City, MO 65102 Phone (573) 526-8058 Fax (573) 526-8052

Construction contigency applied to construction cost in the year the project is awarded. Three percent inflation compounded annually is applied to right-of-way and construction costs in program years 2, 3, 4, and 5.					STATE F	ISCAL YE	AR PROJE	CT BUDGI	ETING	
No inflation is applied to the Funding From Other Sources (FFOS) or Paybacks or projects in the Amendment 3 Funding Category.					7/2009- 6/2010	7/2010- 6/2011	7/2011- 6/2012	7/2012- 6/2013	7/2013- 6/2014	
Incidentals include PE costs, CE costs and R/W incidentals.						0/2010	0/2011	0/2012	0/2013	0/2014
					FFOS:	4,176	1,676	746	500	1,260
					Total R/W:	1,720	0	0	0	0
					Total Construction:	23,737	26,409	18,703	0	0
					Paybacks:	172	4,108	4,661	3,915	3,915
Statewide Totals					Sub-Total:	25,629	30,517	23,364	3,915	3,915
AC-State	Fed	State	Local		Total Engineering:	2,496	2,138	1,311	0	0
37,931	16,565	36,204	2,585		Grand Total:	28,125	32,655	24,675	3,915	3,915

Project Count: 33

 $^{{}^*\} Subject\ to\ the\ approval\ of\ the\ Transportation\ Improvement\ Plan\ by\ the\ governing\ Metropolitan\ Planning\ Organization.$



District 3 *MoDOT's Northeast District*





Job No.: 3P0460

Fund Cat: Taking Care Of System

Sec Cat: Rehab And Reconst

Length: **0.16**

2010-2014 Highway and Bridge Construction Schedule

2217 St. Marys Blvd. P.O. Box 270

0

O

0

Jefferson City, MO 65102

Phone (573) 526-8058 Fax (573) 526-8052 Construction contigency applied to construction cost in the year the project is awarded. STATE FISCAL YEAR PROJECT BUDGETING Three percent inflation compounded annually is applied to right-of-way and construction costs in program years 2, 3, 4, and 5. 7/2009-7/2010-7/2011-7/2012-7/2013-No inflation is applied to the Funding From Other Sources (FFOS) or Payments. 6/2010 6/2011 6/2012 6/2013 6/2014 Engineering includes PE costs, CE costs and R/W incidentals. Bridge rehabilitation on Rte. C over BNSF railroad and Rte. NN over Fox River. Funded County: Clark Engineering: 157 by GARVEE. Project involves bridges R0232 and P0548. Part of the Safe and Sound Route: RT C program. R/W: Job No.: 3B0801I Construction: 1,064 Length: **0.03** MPO: N Fund Cat: Taking Care Of System AC-State: **851** State: 0 0 FFOS: 1,064 Award Sec Cat: Rehab And Reconst Spring 10 Anticipated Fed Cat: Bridge Payments: 0 Date: 0 U N Construct interchange at South Lincoln Dr. in Troy. Amendment 3 new major project. County: Lincoln Engineering: 133 103 130 450 Route: US 61 R/W: 4,961 Job No.: 3P0749 Length: **0.65** Construction: 0 0 7,078 Fund Cat: Amendment 3 AC-State: **5,662** State: **7,193** Local: **0** FFOS: 0 0 0 Sec Cat: System Expansion 2013 Anticipated Fed Cat: N.H.S. 0 0 Payments: Date: Pavement treatment on northbound lanes from 1.5 miles north of Rte. Z south to 0.2 mile County: Lincoln 3 3 10 161 Engineering: south of Rte. K and Rte. V. Route: US 61 R/W: Job No.: 3P2147 Construction: 2,416 Length: **9.52** MPO: N Fund Cat: Taking Care Of System AC-State: 1.933 State: **660** Local: 0 0 O FFOS: Award Sec Cat: Rehab And Reconst 2013 Anticipated Fed Cat: N.H.S. Date: Payments: Replace bridge over Lost Creek at south city limits of Elsberry. Project involves bridge County: Lincoln 0 Engineering: 31 90 K0334. MO 79 Route: R/W: 4 Job No.: 3P0459 Construction: 0 900 0 0 Length: **0.13** MPO: N Fund Cat: Taking Care Of System Fed: 720 State: 305 Local: FFOS: 0 0 Award Sec Cat: Rehab And Reconst 2011 Anticipated Fed Cat: Bridge 0 0 Payments: 0 Date: Replace bridge over Sandy Creek 1.0 mile north of Rte. Y. Project involves bridge K0340. County: Lincoln 0 0 Engineering: 76 216 Route: MO 79

2011

MPO: N

Award

Date:

712 Local:

1,682

Anticipated Fed Cat: Bridge

R/W:

FFOS:

Payments:

2,102

0

Construction:

^{*} Subject to the approval of the Transportation Improvement Plan by the governing Metropolitan Planning Organization.





2217 St. Marys Blvd.

P.O. Box 270

Jefferson City, MO 65102 Phone (573) 526-8058 Fax (573) 526-8052

Construction contigency applied to construction cost in the year the project is awarded. STATE FISCAL YEAR PROJECT BUDGETING Three percent inflation compounded annually is applied to right-of-way and construction costs in program years 2, 3, 4, and 5. 7/2009-7/2010-7/2011-7/2012-7/2013-No inflation is applied to the Funding From Other Sources (FFOS) or Payments. 6/2010 6/2011 6/2012 6/2013 6/2014 Engineering includes PE costs, CE costs and R/W incidentals. Rehab, bridge on Rte. W over Bryants Cr. in Lincoln Co., Rte. WW over Mud Cr. in Pike County: Lincoln Engineering: 1 224 Co.. Rte. J over Ely Cr. and Rte. E over Malaruni Cr. in Ralls Co. Funded by GARVEE. Route: RT W Project involves bridges R0437, A0502, R0503, and K0443. Part of the Safe and Sound R/W: Job No.: 3B0801K Construction: 1,512 MPO: N Length: **0.11** Fund Cat: Taking Care Of System AC-State: 1.210 State: 0 0 FFOS: 0 1,468 S AFE Award 2011 Sec Cat: Rehab And Reconst Anticipated Fed Cat: Bridge Payments: 0 0 U N Date: Replace bridge over North River 1.4 miles west of Rte. C. Project involves bridge K0073. County: Marion Engineering: 40 47 244 0 Route: MO 168 R/W: 12 Job No.: 3S0781 Length: 0.28 MPO: N Construction: 0 2,245 0 Fund Cat: Taking Care Of System 1,796 **792** Local: 0 Fed: State: FFOS: 0 0 0 Award Sec Cat: Rehab And Reconst 2012 Anticipated Fed Cat: Bridge 0 0 Payments: 0 Date: Rehabilitate bridge on Rte. 24 over North River and Bus. Rte. 61 over Rte. 24. Funded by County: Marion 414 0 0 0 Engineering: GARVEE. Project involves bridges A1444 and A0555. Part of the Safe and Sound Route: US 24 program. R/W: Job No.: 3B0801M Construction: 2,819 Length: **0.05** MPO: N Fund Cat: Taking Care Of System AC-State: 2,255 State: 0 O FFOS: 2.819 A F Award Sec Cat: Rehab And Reconst Winter 10 Anticipated Fed Cat: Bridge Date: SOUND Payments: Rehabilitate bridges over North Fabius River 0.9 mile north of Rte. 6 (near Taylor). County: Marion 0 Engineering: 300 0 *Economic Recovery Project* US 24 Route: R/W: Job No.: 3P2158 Construction: 2,550 0 0 Length: 0.20 MPO: N Fund Cat: Taking Care Of System Fed: FFOS: 2,550 0 0 Award Sec Cat: Rehab And Reconst Winter 10 Anticipated Fed Cat: S.T.P. 0 0 Payments: 0 0 Date: Pavement treatment and rehabilitate shoulders on eastbound lanes from 0.4 mile west of County: Marion 54 0 0 Engineering: 10 Bus. 36 West junction to Old Hwy. 36. Route: US 36 R/W: 0 Job No.: 3P0791 Construction: 766 Length: 4.44 MPO: N Fund Cat: Taking Care Of System AC-State: **217** Local: **613** State: FFOS: 0 O 0 0 Award Sec Cat: Preventative Maint Fall 10 Anticipated Fed Cat: N.H.S. Payments: Date:

^{*} Subject to the approval of the Transportation Improvement Plan by the governing Metropolitan Planning Organization.





2217 St. Marys Blvd.

P.O. Box 270

Jefferson City, MO 65102

Phone (573) 526-8058 Fax (573) 526-8052 Construction contigency applied to construction cost in the year the project is awarded. STATE FISCAL YEAR PROJECT BUDGETING Three percent inflation compounded annually is applied to right-of-way and construction costs in program years 2, 3, 4, and 5. 7/2009-7/2010-7/2011-7/2012-7/2013-No inflation is applied to the Funding From Other Sources (FFOS) or Payments. 6/2010 6/2011 6/2012 6/2013 6/2014 Engineering includes PE costs, CE costs and R/W incidentals. Rehabilitate bridge on Rte. CC over South Fork North River in Marion County and Rte. T County: Marion Engineering: 1 223 over Salt River in Shelby County. Funded by GARVEE. Project involves bridges N0752 Route: RT CC and R0464. Part of the Safe and Sound program. R/W: Job No.: 3B0801L Construction: 1,519 Length: **0.04** MPO: N Fund Cat: Taking Care Of System AC-State: **1.215** State: 0 0 FFOS: 0 1,475 Award S AFE Sec Cat: Rehab And Reconst 2011 Anticipated Fed Cat: Bridge Payments: 0 Date: 0 U N Payement treatments from 0.2 mile west of Rte. 154 east to 0.5 mile east of Rte. HH (3 County: Monroe Engineering: 15 194 0 0 disconnected sections). Route: US 24 ROADS R/W: 0 Job No.: 3P0784 Length: 11.49 MPO: N Construction: 0 2,683 Fund Cat: Taking Care Of System AC-State: **746** Local: 2,146 State: FFOS: 0 0 Award Sec Cat: Rehab And Reconst Fall 10 Anticipated Fed Cat: S.T.P. 0 0 Payments: Date: Rehabilitate bridge on Rte. A over Mid Fork Salt River, Rte. D over Long Branch Creek in County: Monroe 1 344 0 0 Engineering: Monroe County and Rte. E over Youngs Creek in Aurdrain County. Funded by GARVEE. Route: RT A Project involves bridges R0468, T0916, and R0478. Part of the Safe and Sound program. R/W: Job No.: 3B0801G Construction: 2,349 Length: **0.15** MPO: N Fund Cat: Taking Care Of System AC-State: 1,879 State: 0 O FFOS: 0 2,281 S AFE Award Sec Cat: Rehab And Reconst 2011 Anticipated Fed Cat: Bridge Date: SOUND Payments: Resurfacing from near Rte. B (just north of Montgomery City) to 1.7 miles south of Rte. I-County: Montgomery 0 0 Engineering: 215 70. *Economic Recovery Project* MO 19 Route: R/W: Job No.: 3P2192 Construction: 2,775 0 0 Length: 8.79 MPO: N Fund Cat: Taking Care Of System FFOS: 2,775 0 0 Award Sec Cat: Rehab And Reconst Winter 10 Anticipated Fed Cat: S.T.P. 0 0 Payments: 0 0 Date: Pavement treatments from 0.8 mile south of Rte. UU south to 0.2 mile north of Rte. OO (5 County: Pike 0 0 Engineering: 274 disconnected sections). Route: US 61 R/W: 0 Job No.: 3P0771 Construction: 3,670 Length: 13.14 MPO: N Fund Cat: Taking Care Of System AC-State: 2,936 State: 1,008 Local: FFOS: 0 0 0 Award Sec Cat: Rehab And Reconst Fall 09 Anticipated Fed Cat: N.H.S. Payments: Date:

^{*} Subject to the approval of the Transportation Improvement Plan by the governing Metropolitan Planning Organization.





2217 St. Marys Blvd.

P.O. Box 270

Jefferson City, MO 65102

Phone (573) 526-8058 Fax (573) 526-8052 Construction contigency applied to construction cost in the year the project is awarded. STATE FISCAL YEAR PROJECT BUDGETING Three percent inflation compounded annually is applied to right-of-way and construction costs in program years 2, 3, 4, and 5. 7/2009-7/2010-7/2011-7/2012-7/2013-No inflation is applied to the Funding From Other Sources (FFOS) or Payments. 6/2010 6/2011 6/2012 6/2013 6/2014 Engineering includes PE costs, CE costs and R/W incidentals. Pavement surface treatment and rehabilitate shoulders on northbound and southbound County: Pike Engineering: 78 lanes from 0.7 mile south of Rte. 161 south to 0.6 mile north of Rte. OO (3 disconnected Route: US 61 sections). R/W: Job No.: 3P0776 Construction: 1,140 Length: 7.81 MPO: N Fund Cat: Taking Care Of System AC-State: **912** State: **306** Local: 0 0 FFOS: 0 Award Anticipated Fed Cat: N.H.S. Sec Cat: Preventative Maint Summer 09 Payments: 0 Date: Pavement treatments on NB and SB lanes from 0.5 mile south of Rte. 19 in Ralls County County: Pike Engineering: 2 114 south to 0.7 mile south of Rte. UU in Pike County (3 disconnected sections). Route: US 61 R/W: 0 Job No.: 3P0777 Length: 11.92 MPO: N Construction: 0 1,682 Fund Cat: Taking Care Of System AC-State: State: 462 Local: 1,346 FFOS: 0 0 0 Award Sec Cat: Preventative Maint 2013 Anticipated Fed Cat: N.H.S. 0 0 Payments: 0 Date: Rehabilitate bridge on Rte. 79 over Sugar Creek 0.1 mile south of Rte. B in Pike County County: Pike 21 0 0 0 Engineering: and on Rte. 151 over Elk Fork Salt River 1.7 miles south of Rte. 24 in Monroe County. Route: MO 79 Project involves bridges A4057 and A3252. R/W: Job No.: 3P2171C Construction: 157 Length: **0.07** MPO: N Fund Cat: Taking Care Of System Fed: 0 State: 178 0 Local: 0 O FFOS: 0 Award Sec Cat: Preventative Maint Winter 10 Anticipated Fed Cat: State Date: Payments: Pavement treatment on various sections of Rte. 61 in Ralls and Pike counties and Rte. 54 in County: Ralls 2 Engineering: 2 2 6 164 Audrain County (6 disconnected sections). US 61 Route: R/W: 0 Job No.: 3P0778B Construction: 0 0 0 2,559 Length: 29.38 MPO: N State: 688 Local: Fund Cat: Taking Care Of System AC-State: 2,047 FFOS: 0 0 0 Award Sec Cat: Preventative Maint 2014 Anticipated Fed Cat: N.H.S. 0 0 Payments: 0 0 Date: Rehabilitate bridge on Bus, Rte, 136 over abandoned KCS railroad, Funded by GARVEE. County: Scotland 42 0 Engineering: Project involves bridge L0130. Part of the Safe and Sound program. Route: BU 136 R/W: 0 0 Job No.: 3B0801H Construction: 240 Length: 0.02 MPO: N Fund Cat: Taking Care Of System AC-State: 192 State: FFOS: 0 0 226 O AFE & Award Sec Cat: Rehab And Reconst 2012 Anticipated Fed Cat: Bridge O 0 Payments:

Date:

SOUND

^{*} Subject to the approval of the Transportation Improvement Plan by the governing Metropolitan Planning Organization.





2217 St. Marys Blvd.

P.O. Box 270 Jefferson City, MO 65102

Phone (573) 526-8058 Fax (573) 526-8052 Construction contigency applied to construction cost in the year the project is awarded. STATE FISCAL YEAR PROJECT BUDGETING Three percent inflation compounded annually is applied to right-of-way and construction costs in program years 2, 3, 4, and 5. 7/2009-7/2010-7/2011-7/2012-7/2013-No inflation is applied to the Funding From Other Sources (FFOS) or Payments. 6/2010 6/2011 6/2012 6/2013 6/2014 Engineering includes PE costs, CE costs and R/W incidentals. Rehabilitate bridge on Rte. D over North Fork Mid Fabius River. Funded by GARVEE. County: Scotland Engineering: 43 Project involves bridge N0465. Part of the Safe and Sound program. Route: RT D R/W: 0 Job No.: 3B0801J Construction: 292 Length: **0.03** MPO: N Fund Cat: Taking Care Of System AC-State: **234** State: 0 0 FFOS: 292 Award S Sec Cat: Rehab And Reconst Spring 10 Anticipated Fed Cat: Bridge Payments: 0 Date: 0 U N Pavement treatments on eastbound lanes from 0.3 mile east of Macon Co. line east to 0.7 County: Shelbv Engineering: 577 0 0 0 mile west of Bus. 36 West junction at Monroe City (4 disconnected sections). Project Route: US 36 includes 0.3 mile section of westbound lanes near Salt River. Project also includes bridge R/W: A3742 Job No.: 3P0792 Construction: 8,269 0 Length: 27.36 MPO: N Fund Cat: Taking Care Of System AC-State: 6,615 State: 2,231 Local: 0 FFOS: 0 Award Fall 09 Anticipated Fed Cat: N.H.S. Sec Cat: Rehab And Reconst 0 Payments: 0 0 0 Date: Milling rumble strips in the edgelines of various major routes in various counties in District County: Various 38 0 0 0 Engineering: 3. Funded by Open Container Funds. Route: Various R/W: Job No.: 3P1979 Construction: 479 Length: **0.00** MPO: N Fund Cat: Safety Fed: 431 State: 0 86 Local: 0 O FFOS: 479 Award Summer 09 Anticipated Fed Cat: Safety Sec Cat: Safety Date: Payments: On-call work zone law enforcement at various locations in northeast Missouri. County: Various 0 Engineering: 0 Route: Various R/W: Job No.: 3P2179 Construction: 10 0 0 Length: **0.00** MPO: N Fund Cat: Safety Fed: 0 State: 11 Local: FFOS: 0 0 0 Award Anticipated Fed Cat: State Sec Cat: Safety 2010 0 0 Payments: 0 0 Date: Preventive maintenance of various bridges in northeast Missouri. County: Various 84 0 0 Engineering: 15 Route: Various R/W: 0 0 Job No.: 3P2180 Construction: 1,030 Length: 0.00 MPO: N Fund Cat: Taking Care Of System 1,129 0 Fed: 0 State: Local: FFOS: 0 O 0 0 Award Sec Cat: Preventative Maint 2011 Anticipated Fed Cat: State Payments: Date:

^{*} Subject to the approval of the Transportation Improvement Plan by the governing Metropolitan Planning Organization.





2217 St. Marys Blvd. P.O. Box 270

Jefferson City, MO 65102 Phone (573) 526-8058 Fax (573) 526-8052

Construction contigency applied to construction cost in the year the project is awarded. STATE FISCAL YEAR PROJECT BUDGETING Three percent inflation compounded annually is applied to right-of-way and construction costs in program years 2, 3, 4, and 5. 7/2009-7/2010-7/2011-7/2012-7/2013-No inflation is applied to the Funding From Other Sources (FFOS) or Payments. 6/2010 6/2011 6/2012 6/2013 6/2014 Engineering includes PE costs, CE costs and R/W incidentals. Replace bridge over Tuque Creek 1.3 miles south of Rte. 94 north junction. This project County: Warren Engineering: 35 126 involves bridge K0093. Route: MO 47 R/W: 0 Job No.: 3P0513 Construction: 1,369 Length: 0.18 MPO: N Fund Cat: Taking Care Of System Fed: 1.095 State: 435 Local: 0 0 FFOS: 0 Award Anticipated Fed Cat: Bridge Sec Cat: Rehab And Reconst 2011 Payments: 0 Date: Bridge replacement over Lake Creek 0.1 mile south of Rte. 94 south junction. Project County: Warren Engineering: 5 5 5 87 153 involves bridge K0094. Route: MO 47 R/W: 0 0 Job No.: 3P2167 Length: **0.16** MPO: N Construction: 0 0 0 0 1,532 Fund Cat: Taking Care Of System 1,226 0 Fed: State: 561 Local: FFOS: 0 0 0 Award Sec Cat: Rehab And Reconst 2014 Anticipated Fed Cat: Bridge 0 0 Payments: 0 Date: Pavement treatments on westbound lanes from the St. Charles County line to 1.0 mile east County: Warren 20 330 0 0 Engineering: of Rte. F. (3 disconnected sections) IS 70 Route: R/W: Job No.: 3I2149 Length: 15.20 MPO: N Construction: 4,803 Fund Cat: Statewide Interstate And Major Bridge AC-State: 4,323 State: **830** Local: 0 0 O FFOS: **Federal** Award Sec Cat: Rehab And Reconst Fall 10 Anticipated Fed Cat: I/M Date: Oversight Payments: Pavement treatments on eastbound lanes from 0.5 mile west of Rte. 47 to the St. Charles County: Warren 0 Engineering: 331 County line. IS 70 Route: R/W: Job No.: 3I2175 Length: 10.36 MPO: N Construction: 0 3,959 0 Fund Cat: Statewide Interstate And Major Bridge AC-State: State: 729 Local: 3,563 FFOS: 0 0 Federal Award 2012 Sec Cat: Rehab And Reconst Anticipated Fed Cat: I/M 0 0 Payments: 0 0 Oversight Date: Rehabilitate bridge over Koch's Creek 0.4 mile west of Rte. N and over Charrette Creek 0.4 County: Warren 0 0 Engineering: 55 mile west of Rte. 47. Project involves bridges A3206 and A3123. Route: MO 94 R/W: 0 0 Job No.: 3P2171 Construction: 493 Length: 0.12 MPO: N Fund Cat: Taking Care Of System Fed: 0 State: 548 Local: FFOS: 0 O 0 0 Award Sec Cat: Preventative Maint Winter 10 Anticipated Fed Cat: State 0 Payments: Date:

^{*} Subject to the approval of the Transportation Improvement Plan by the governing Metropolitan Planning Organization.





2217 St. Marys Blvd.

P.O. Box 270 Jefferson City, MO 65102

Phone (573) 526-8058 Fax (573) 526-8052

Construction contigency applied to con Three percent inflation compounded No inflation is applied to the Funding Engineering includes PE costs, CE co	annually is applic g From Other Sou	ed to right-of-way a irces (FFOS) or Pay	nd construction	ı costs in pro	ogram years 2, 3, 4, and 5.		STATE FI 7/2009- 6/2010	ISCAL YEA 7/2010- 6/2011	AR PROJE 7/2011- 6/2012	CT BUDGI 7/2012- 6/2013	7/2013- 6/2014
County: Warren		id outer road impro	vements 0.2 mi	le south of I	-70. *Economic Recovery	Engineering:	68	0	0	0	0
Route: RT B	Project*										
Job No.: 3S2172						R/W:	0	0	0	0	0
Length: 0.63	MPO: N				Readyto Go!	Construction:	554	0	0	0	0
Fund Cat: Taking Care Of System			Fed:		State: 68 Local: 0	FFOS:	554	0	0	0	0
Sec Cat: Rehab And Reconst	Award Date: W	Vinter 10 Antici	ipated Fed Cat:	S.T.P.		Payments:	0	0	0	0	0
						FFOS:	10,533	5,224	226	0	0
						Total R/W:	4	12	4,961	0	0
						Total Construction:	24,272	19,033	6,444	11,176	4,091
						Paybacks:	0	0	0	0	0
						Sub-Total:	24,276	19,045	11,405	11,176	4,091
	AC-State	Fed	State	Local		Total Engineering:	2,633	2,049	772	818	317
	39,932	12,829	23,821	0		Grand Total:	26,909	21,094	12,177	11,994	4,408

^{*} Subject to the approval of the Transportation Improvement Plan by the governing Metropolitan Planning Organization.

Jun-24-2009 Section 4 - 7 District 3





2217 St. Marys Blvd. P.O. Box 270

Jefferson City, MO 65102

Phone (573) 526-8058 Fax (573) 526-8052 Construction contigency applied to construction cost in the year the project is awarded. STATE FISCAL YEAR PROJECT BUDGETING Three percent inflation compounded annually is applied to right-of-way and construction costs in program years 2, 3, 4, and 5. 7/2009-7/2010-7/2011-7/2012-7/2013-No inflation is applied to the Funding From Other Sources (FFOS) or Payments. 6/2010 6/2011 6/2012 6/2013 6/2014 Engineering includes PE costs, CE costs and R/W incidentals. Payment for historic lighting from Elm Tree Rd in Moscow Mills to west ramps of Rte. 61 County: Lincoln Engineering: interchange. Total ARRA funds are \$79,900. City of Moscow Mills is project sponsor. Route: RT C *Economic Recovery Project* R/W: Job No.: 3S2195 Readyto Go! Construction: 0 Length: **0.37** MPO: N Fund Cat: Major Projects & Emerging Needs 0 0 FFOS: 80 Award Anticipated Fed Cat: S.T.P. Sec Cat: System Expansion N/A Payments: 80 0 Date: Rehabilitate bridge on Quincy Bayview Bridge. Cost represents Missouri's share. Illinois County: Marion Engineering: 1 0 0 0 will award in SFY 2009. Payback in SFY 2010. Project involves bridge A4274. Route: US 24 R/W: Job No.: 3P0752 Length: **0.85** MPO: N Construction: 0 0 0 Fund Cat: Statewide Interstate And Major Bridge Fed: 0 State: 1,779 Local: FFOS: 0 0 Award Sec Cat: Preventative Maint N/A Anticipated Fed Cat: State 0 Payments: 1,778 0 0 Date: Payback for on-call contract for guardrail and guardcable repair at various locations in County: Various 23 0 0 0 Engineering: northeast Missouri, transferring funds to operating budget. Route: Various R/W: Job No.: 3P2191 Length: **0.00** Construction: MPO: N Fund Cat: Safety 297 State: 0 Fed: 56 Local: 0 0 O FFOS: Award N/A Anticipated Fed Cat: Safety Sec Cat: Safety 330 Date: Payments: Payback for Safe and Sound bridges for District 3. County: Various 0 Engineering: 0 0 Various Route: R/W: Job No.: 5B0800Q Construction: 0 0 Length: **0.00** MPO: N Fund Cat: Taking Care Of System Fed: 15,411 State: 3,853 Local: FFOS: 0 0 0 0 Award Sec Cat: Rehab And Reconst N/A Anticipated Fed Cat: Bridge 0 Payments: 4.816 4.816 4.816 4,816 Date: This project represents a payback to the City of Warrenton for 3P0748 to occur in SFY County: Warren 0 0 Engineering: 2011. Cost share project with the city of Warrenton. Route: MO 47 R/W: 0 Job No.: 3P0748Z Construction: Length: **0.35** MPO: N Fund Cat: Major Projects & Emerging Needs Fed: 0 State: 104 Local: FFOS: 0 104 0 0 Award Sec Cat: System Expansion N/A Anticipated Fed Cat: State 104 Payments: Date:

^{*} Subject to the approval of the Transportation Improvement Plan by the governing Metropolitan Planning Organization.



Transportation Planning

2217 St. Marys Blvd.

P.O. Box 270

Three percent inflation compounded annually is appli	ntigency applied to construction cost in the year the project is awarded. Inflation compounded annually is applied to right-of-way and construction costs in program years 2, 3, 4, and 5. Inplied to the Funding From Other Sources (FFOS) or Payments. Indees PE costs, CE costs and R/W incidentals. STATE FISCAL YEAR PROJECT BUDGET of 1/2009- 1/2010- 1/2011- 1/2012- 1/2009- 1/2009- 1/2010- 1/2011- 1/2012- 1/2019-										
					FFOS:	80	104	0	0	0	
					Total R/W:	0	0	0	0	0	
					Total Construction:	0	0	0	0	0	
					Paybacks:	2,188	4,920	4,816	4,816	4,816	
					Sub-Total:	2,188	4,920	4,816	4,816	4,816	
AC-State	Fed	State	Local		Total Engineering:	24	0	0	0	0	
0	15,788	5,792	0		Grand Total:	2,212	4,920	4,816	4.816	4.816	

^{*} Subject to the approval of the Transportation Improvement Plan by the governing Metropolitan Planning Organization.



Transportation Planning

2217 St. Marys Blvd.

P.O. Box 270

Jefferson City, MO 65102 Phone (573) 526-8058 Fax (573) 526-8052

Construction contigency applied to const Three percent inflation compounded and No inflation is applied to the Funding Fr Incidentals include PE costs, CE costs an	nually is applied to right om Other Sources (FFO	-of-way and	construction c	1 0	• / / /		STATE FI 7/2009- 6/2010	7/2010- 6/2011	AR PROJE 7/2011- 6/2012	CT BUDGE 7/2012- 6/2013	7/2013- 6/2014
						FFOS:	10,613	5,328	226	0	0
						Total R/W:	4	12	4,961	0	0
						Total Construction:	24,272	19,033	6,444	11,176	4,091
						Paybacks:	2,188	4,920	4,816	4,816	4,816
	Statewide Totals					Sub-Total:	26,464	23,965	16,221	15,992	8,907
	AC-State	Fed	State	Local		Total Engineering:	2,657	2,049	772	818	317
	39,932	28,617	29,613	0		Grand Total:	29,121	26,014	16,993	16,810	9,224

Project Count: 36

^{*} Subject to the approval of the Transportation Improvement Plan by the governing Metropolitan Planning Organization.



District 4 MoDOT's Kansas City Area

(Note: The Following MoDOT projects are located outside of the Kansas City metropolitan planning area boundary)





2217 St. Marys Blvd. P.O. Box 270

Jefferson City, MO 65102 Phone (573) 526-8058 Fax (573) 526-8052

Construction contigency applied to construction cost in the year the project is awarded. STATE FISCAL YEAR PROJECT BUDGETING Three percent inflation compounded annually is applied to right-of-way and construction costs in program years 2, 3, 4, and 5. 7/2009-7/2010-7/2011-7/2012-7/2013-No inflation is applied to the Funding From Other Sources (FFOS) or Payments. 6/2010 6/2011 6/2012 6/2013 6/2014 Engineering includes PE costs, CE costs and R/W incidentals. Bridge rehabilitation on Rte. 10 over Rte. 69 in Clay County and over Fishing River in Ray County: Clay Engineering: 174 County, Funded by GARVEE. Project involves bridges L0535 and G0950. Part of the Safe Route: MO 10 and Sound program. R/W: Job No.: 4B0801J Construction: 1,187 Length: **0.03** MPO: N Fund Cat: Taking Care Of System AC-State: **950** State: 0 0 FFOS: 1,187 Award S AFE Winter 10 Sec Cat: Rehab And Reconst Anticipated Fed Cat: Bridge Payments: 0 Date: 0 U N D ADA Sidewalk improvements from Rte. 92 to Rte. KK. *Economic Recovery Project* County: Clay Engineering: 228 0 0 Route: **US 169** R/W: Job No.: 4P2265 Length: 2.02 MPO: N Construction: 1,500 0 Fund Cat: Taking Care Of System FFOS: 0 1,500 Award Sec Cat: Rehab And Reconst Summer 09 Anticipated Fed Cat: S.T.P. 0 Payments: 0 Date: Pavement treatments and bridge rehabilitation from Clinton County line to Fishing River. County: Clay 1,723 0 0 0 Engineering: (Alternate pavement treatment project.) Project involves bridges A1329, A1331, A1367, Route: IS 35 A1332, A1333. R/W: Job No.: 4I1382 Length: 8.08 MPO: N Construction: 21,794 Fund Cat: Statewide Interstate And Major Bridge AC-State: 21,166 State: 2,351 Local: 0 O FFOS: 0 Federal Award Sec Cat: Rehab And Reconst Fall 09 Anticipated Fed Cat: I/M Date: Oversight Payments: Bridge rehabilitation on Rte. 92 over First Creek in Clay County and Rte. B over Platte County: Clay 0 0 Engineering: 1 266 River in Platte County. Funded by GARVEE. Project involves bridges J0923 and X0401. MO 92 Route: Part of the Safe and Sound program. R/W: Job No.: 4B0801M Construction: 0 1,806 0 Length: **0.07** MPO: N Fund Cat: Taking Care Of System AC-State: **1,445** State: FFOS: 0 1,753 0 0 SAFE Award Sec Cat: Rehab And Reconst 2011 Anticipated Fed Cat: Bridge 0 0 Payments: 0 0 SOUND Date: Bridge rehabilitation on Rte. 7 over Deer Creek, Fields Creek overflow, Fields Creek, Big County: Henry 0 0 Engineering: 944 Creek overflow, and Big River. Funded by GARVEE. Project involves bridges A1663, Route: MO 7 A3698, A3699, A3832 and A3702. Part of the Safe and Sound program. R/W: 0 Job No.: 4B0801H Construction: 6,412 Length: **0.30** MPO: N Fund Cat: Taking Care Of System AC-State: 5,130 State: 2,226 FFOS: 0 0 6,412 SAFE& Award Sec Cat: Rehab And Reconst Summer 09 Anticipated Fed Cat: Bridge Payments: Date: SOUND

^{*} Subject to the approval of the Transportation Improvement Plan by the governing Metropolitan Planning Organization.





2217 St. Marys Blvd.

P.O. Box 270

Jefferson City, MO 65102

Phone (573) 526-8058 Fax (573) 526-8052 Construction contigency applied to construction cost in the year the project is awarded. STATE FISCAL YEAR PROJECT BUDGETING Three percent inflation compounded annually is applied to right-of-way and construction costs in program years 2, 3, 4, and 5. 7/2009-7/2010-7/2011-7/2012-7/2013-No inflation is applied to the Funding From Other Sources (FFOS) or Payments. 6/2010 6/2011 6/2012 6/2013 6/2014 Engineering includes PE costs, CE costs and R/W incidentals. Bridge rehabilitation on Rte. C over Barker Creek and Rte. Z over Big Otter Creek. County: Henry Engineering: 1 289 Funded by GARVEE. Project involves bridges A3881 and A3695. Part of the Safe and Route: RT C Sound program. R/W: Job No.: 4B0801K Construction: 1,979 Length: **0.10** MPO: N AC-State: Fund Cat: Taking Care Of System 1.583 State: 0 0 FFOS: 0 1,921 Award S AFE Sec Cat: Rehab And Reconst 2011 Anticipated Fed Cat: Bridge Payments: 0 Date: SOUND Bridge rehabilitation on Rte. K over South Grand River, Rte. N over Big Cr., Rte. O over County: Henry Engineering: 1 613 0 0 Honey Cr. in Henry County and Rte. B over Big Cr. in Johnson County, Funded by RT K Route: GARVEE. Project involves bridges K0792, P0795, A0287 and N0963. Part of the Safe and R/W: Sound program. Job No.: 4B0801L Construction: 0 4,136 Length: **0.22** MPO: N Fund Cat: Taking Care Of System AC-State: 3,309 State: 1.44 FFOS: 0 0 4.016 AFE & Award 2011 Anticipated Fed Cat: Bridge Sec Cat: Rehab And Reconst 0 0 SOUND Payments: Date: Construction of drainage structures for connection of Route 50 interchange to Veteran's County: Johnson 64 0 0 0 Engineering: Road. Amendment 3 new major project. Route: 13 R/W: Job No.: 4P1138E Construction: 445 Length: 0.10 Fund Cat: Amendment 3 AC-State: State: **153** Local: 0 O FFOS: 0 Award Anticipated Fed Cat: N.H.S. Sec Cat: System Expansion Summer 09 Date: Payments: Grading and paving for connection from Rte. 50 interchange to Veteran's Road. County: Johnson 0 Engineering: 98 0 Amendment 3 new major project. 13 Route: R/W: Job No.: 4P1138F Construction: 669 0 0 Length: **0.00** MPO: N **535** State: Fund Cat: Amendment 3 AC-State: **232** Local: FFOS: 0 0 Sec Cat: System Expansion Fall 09 Anticipated Fed Cat: N.H.S. 0 Payments: 0 0 Date: Pavement improvements from Bus. 50 to Rte. DD in the City of Warrensburg. County: Johnson 5 38 0 0 Engineering: Route: MO 13 R/W: 0 Job No.: 4P2184 Construction: 561 Length: 1.78 MPO: N Fund Cat: Taking Care Of System AC-State: **449** State: **155** Local: FFOS: 0 0 O O Award Sec Cat: Preventative Maint 2011 Anticipated Fed Cat: N.H.S.

Date:

Payments:

^{*} Subject to the approval of the Transportation Improvement Plan by the governing Metropolitan Planning Organization.





2217 St. Marys Blvd.

P.O. Box 270

Jefferson City, MO 65102 Phone (573) 526-8058 Fax (573) 526-8052

Construction contigency applied to construction cost in the year the project is awarded. STATE FISCAL YEAR PROJECT BUDGETING Three percent inflation compounded annually is applied to right-of-way and construction costs in program years 2, 3, 4, and 5. 7/2009-7/2010-7/2011-7/2012-7/2013-No inflation is applied to the Funding From Other Sources (FFOS) or Payments. 6/2010 6/2011 6/2012 6/2013 6/2014 Engineering includes PE costs, CE costs and R/W incidentals. Intersection improvements at the intersections of Rtes. W and Z, Rte. 131, and County County: Johnson Engineering: 20 106 Road 1601. Route: US 50 R/W: 0 Job No.: 4P1969 Construction: 877 Length: **0.10** MPO: N Fund Cat: Safety State: Local: 0 0 FFOS: 0 Award Sec Cat: Safety 2011 Anticipated Fed Cat: Safety Payments: 0 Date: Resurfacing and shoulder treatments on the westbound lanes from Jackson County line to County: Johnson Engineering: 435 0 0 0 Rte. HH. Route: US 50 R/W: Job No.: 4P1973 Length: 24.18 MPO: N Construction: 4,441 0 Fund Cat: Taking Care Of System AC-State: 3,553 State: 1,323 Local: FFOS: 0 Award Sec Cat: Preventative Maint Spring 10 Anticipated Fed Cat: N.H.S. 0 Payments: 0 Date: Two-lane roadway relocation east of Warrensburg from north of Rte. V/OO intersections County: Johnson 50 50 50 809 Engineering: to north of Rte. 50 and Rte. HH intersections. Amendment 3 new major project. Route: MO 13 R/W: 1,742 Job No.: 4P1138 Length: **0.00** Construction: 17,145 MPO: N Fund Cat: Amendment 3 AC-State: 13,716 State: 6,130 Local: 0 0 FFOS: 0 O Award Anticipated Fed Cat: N.H.S. Sec Cat: System Expansion Date: Payments: Bridge rehabilitation on Rte. 13 over Davis Creek, on Rte. 24 over Big Sni-A-Bar Creek County: Lafayette 0 Engineering: 553 0 and Little Sni-A-Bar Creek, and Rte. O over KCS Railroad. Funded by GARVEE. Project Route: MO 13 involves bridges G0818, L0597, L0610, and A0660. Part of the Safe and Sound program. R/W: Job No.: 4B0801N Construction: 3,757 0 0 Length: **0.21** MPO: N Fund Cat: Taking Care Of System AC-State: 3,006 State: 1,304 FFOS: 3,757 0 0 SAFE & Award Sec Cat: Rehab And Reconst Spring 10 Anticipated Fed Cat: Bridge 0 0 Payments: 0 Date: SOUND Pavement improvements from Rte. 24 to the limits of the City of Lexington. County: Lafayette 11 0 0 Engineering: Route: MO 13 R/W: 0 Job No.: 4P2172 Construction: 156 Length: **5.43** MPO: N Fund Cat: Taking Care Of System AC-State: **125** State: 43 Local: FFOS: 0 O 0 0 Award Sec Cat: Preventative Maint 2011 Anticipated Fed Cat: N.H.S. Payments: Date:

^{*} Subject to the approval of the Transportation Improvement Plan by the governing Metropolitan Planning Organization.





2217 St. Marys Blvd.

P.O. Box 270 Jefferson City, MO 65102

Phone (573) 526-8058 Fax (573) 526-8052 Construction contigency applied to construction cost in the year the project is awarded. STATE FISCAL YEAR PROJECT BUDGETING Three percent inflation compounded annually is applied to right-of-way and construction costs in program years 2, 3, 4, and 5. 7/2009-7/2010-7/2011-7/2012-7/2013-No inflation is applied to the Funding From Other Sources (FFOS) or Payments. 6/2010 6/2011 6/2012 6/2013 6/2014 Engineering includes PE costs, CE costs and R/W incidentals. Pavement improvements from the limits of the City of Lexington to 1.3 miles east of Rte. E. County: Lafayette Engineering: 19 Route: MO 13 R/W: Job No.: 4P2172B Construction: 267 0 Length: **5.43** MPO: N Fund Cat: Taking Care Of System Fed: 0 State: Local: 0 0 FFOS: 0 Award Sec Cat: Preventative Maint 2011 Anticipated Fed Cat: State Payments: 0 Date: Bridge Repair over I-70. Project involves bridge A4599. County: Lafayette Engineering: 36 0 0 0 Route: MO 13 R/W: Job No.: 4P2258 Length: 0.00 MPO: N Construction: 217 0 0 Fund Cat: Taking Care Of System 253 0 Fed: **0** State: Local: FFOS: 0 0 Award Sec Cat: Rehab And Reconst Winter 10 Anticipated Fed Cat: State 0 0 Payments: 0 0 Date: Replace bridge and approach over the BNSF Railroad near Iatan. Project involves bridge County: Platte 697 0 0 0 Engineering: K0698. Cost share project with Kansas City Power & Light. MoDOT's portion of the MO 45 Route: project is a total of \$2,281,862 for 4P2148 and 4P2148B. R/W: 25 Job No.: 4P2148 Construction: 3,957 Length: **0.65** MPO: N Fund Cat: Major Projects & Emerging Needs 0 State: 697 3,982 Fed: Local: 0 O FFOS: 3,982 Award Sec Cat: Rehab And Reconst Fall 09 Anticipated Fed Cat: Bridge Date: Payments: Pavement improvements from just east of Route C to Route 13. County: Ray 0 Engineering: 5 75 0 MO 10 Route: R/W: Job No.: 4P2173 Construction: 0 906 0 0 Length: **7.50** MPO: N Fund Cat: Taking Care Of System AC-State: **725** State: **261** Local: FFOS: 0 0 0 0 Award Sec Cat: Preventative Maint 2011 Anticipated Fed Cat: N.H.S. 0 0 Payments: 0 0 Date: Pavement improvements from Rte. O near Orrick to Rte. 10 just west of Richmond. County: Ray 10 147 0 Engineering: 10 Route: MO 210 R/W: 0 0 0 Job No.: 4P2284 Construction: 1,699 Length: **7.00** MPO: N Fund Cat: Taking Care Of System AC-State: State: 507 Local: FFOS: 0 O 0 0 Award Sec Cat: Low Type Resurfacing 2012 Anticipated Fed Cat: S.T.P. O Payments: Date:

^{*} Subject to the approval of the Transportation Improvement Plan by the governing Metropolitan Planning Organization.





2217 St. Marys Blvd.

P.O. Box 270

Jefferson City, MO 65102

Phone (573) 526-8058 Fax (573) 526-8052 Construction contigency applied to construction cost in the year the project is awarded. STATE FISCAL YEAR PROJECT BUDGETING Three percent inflation compounded annually is applied to right-of-way and construction costs in program years 2, 3, 4, and 5. 7/2009-7/2010-7/2011-7/2012-7/2013-No inflation is applied to the Funding From Other Sources (FFOS) or Payments. 6/2010 6/2011 6/2012 6/2013 6/2014 Engineering includes PE costs, CE costs and R/W incidentals. Guardcable and guardrail repair at various locations in rural District 4. County: Various Engineering: 39 Route: Various R/W: 0 Job No.: 4P1909 Construction: 449 0 Length: **0.00** MPO: N Fund Cat: Taking Care Of System State: 84 Local: 0 0 FFOS: 0 Award Sec Cat: Routine Maintenance Winter 10 Anticipated Fed Cat: Safety Payments: 0 0 Date: Guardcable and guardrail repair at various locations in rural District 4. County: Various Engineering: 1 40 0 0 Route: Various R/W: Job No.: 4P1910 Length: 0.00 MPO: N Construction: 0 484 Fund Cat: Taking Care Of System 0 Fed: 436 State: 89 Local: FFOS: 0 0 Award Sec Cat: Routine Maintenance 2011 Anticipated Fed Cat: Safety 0 0 Payments: 0 0 Date: Milling rumble strips in the edgelines on various major routes in rural District 4. Funded County: Various 14 0 0 0 Engineering: by MoDOT operations. Route: Various R/W: Job No.: 4P1979 Construction: 185 Length: **0.00** MPO: N Fund Cat: Safety Fed: 0 State: 199 Local: 0 O FFOS: 185 Award Spring 10 Anticipated Fed Cat: State Sec Cat: Safety Date: Payments: Guardcable and guardrail repair in rural District 4. County: Various 0 Engineering: 2 40 Various Route: R/W: Job No.: 4P1994 Construction: 0 522 0 Length: **0.00** MPO: N Fund Cat: Taking Care Of System Fed: State: 95 Local: 0 FFOS: 0 0 0 Award Sec Cat: Routine Maintenance 2012 Anticipated Fed Cat: Safety 0 0 Payments: 0 0 Date: Guardcable and guardrail repair in rural District 4. County: Various 41 Engineering: Route: Various R/W: 0 Job No.: 4P2238 Length: **0.00** Construction: 561 MPO: N Fund Cat: Taking Care Of System State: 100 Fed: Local: FFOS: 0 O 0 0 Award Sec Cat: Routine Maintenance 2013 Anticipated Fed Cat: Safety Payments: Date:

^{*} Subject to the approval of the Transportation Improvement Plan by the governing Metropolitan Planning Organization.





2217 St. Marys Blvd.

P.O. Box 270 Jefferson City, MO 65102

Phone (573) 526-8058 Fax (573) 526-8052 Construction contigency applied to construction cost in the year the project is awarded. STATE FISCAL YEAR PROJECT BUDGETING Three percent inflation compounded annually is applied to right-of-way and construction costs in program years 2, 3, 4, and 5. 7/2009-7/2010-7/2011-7/2012-7/2013-No inflation is applied to the Funding From Other Sources (FFOS) or Payments. 6/2010 6/2011 6/2012 6/2013 6/2014 Engineering includes PE costs, CE costs and R/W incidentals. On-call workzone enforcement in the rural District 4 area. County: Various 0 0 Engineering: Route: Various R/W: Job No.: 4P2270 MPO: N Construction: Length: **0.00** Fund Cat: Safety 0 State: 7 Local: Fed: FFOS: 0 0 0 0 Award N/A Sec Cat: Safety Anticipated Fed Cat: State Payments: Date: FFOS: 17,023 7,690 Total R/W: 25 1,742 Total Construction: 45,019 11,172 2,221 17,706 Paybacks: 45,044 3,963 0 Sub-Total: 11,172 17,706 Total Engineering: 5,104 1,520 238 850 0 AC-State Fed State Local 20,104 3,982 Grand Total: 50,148 12,692 4,201 18,556 57,407 4,104

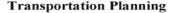
^{*} Subject to the approval of the Transportation Improvement Plan by the governing Metropolitan Planning Organization.

PAYMENT PROJECTS



District 4 MoDOT's Kansas City Area

(Note: The Following MoDOT projects are located outside of the Kansas City metropolitan planning area boundary)





2217 St. Marys Blvd. P.O. Box 270

Jefferson City, MO 65102 Phone (573) 526-8058 Fax (573) 526-8052

Construction contigency applied to construction cost in the year the project is awarded. STATE FISCAL YEAR PROJECT BUDGETING Three percent inflation compounded annually is applied to right-of-way and construction costs in program years 2, 3, 4, and 5. 7/2009-7/2010-7/2011-7/2012-7/2013-No inflation is applied to the Funding From Other Sources (FFOS) or Payments. 6/2010 6/2011 6/2012 6/2013 6/2014 Engineering includes PE costs, CE costs and R/W incidentals. Payback from the Cost Share program to KCPL for acceleration of 4P2148 and 4P2148B. County: Platte Engineering: 0 Route: MO 45 R/W: Job No.: 4P2148Z Construction: Length: 36.92 MPO: N Fund Cat: Major Projects & Emerging Needs 0 State: 2,221 Local: 0 0 FFOS: 0 2,221 Award Sec Cat: Rehab And Reconst N/A Anticipated Fed Cat: State Payments: 2,221 0 Date: Payment to the City of Platte City for geometric improvements at the intersections of County: Platte Engineering: 81 0 0 0 Marshall and Hampton Roads, Cost share project with Platte City. MoDOT will pay 50% Route: MO 92 up to a maximum of \$385,100. R/W: Job No.: 4P1972 Length: 0.18 MPO: N Construction: 0 0 0 Fed: Fund Cat: Major Projects & Emerging Needs **0** State: 419 Local: 0 FFOS: 0 328 Award Sec Cat: System Expansion N/A Anticipated Fed Cat: State 0 Payments: 330 0 0 Date: Payment to KDOT for bridge repairs. Project involves bridge K0941. County: Platte 0 0 0 0 Engineering: MO 92 Route: R/W: Job No.: 4P2015 Construction: Length: **0.60** MPO: N Fund Cat: Statewide Interstate And Major Bridge Fed: 0 State: 814 Local: 0 0 0 O FFOS: Award Sec Cat: Preventative Maint N/A Anticipated Fed Cat: State 814 Date: Payments: Payment to the City of Platte City for roadway improvements from Rte. 92 to the southern County: Platte 0 Engineering: 123 0 city limits of Platte City. Cost share project with Platte City. MoDOT will pay 50% up to a RT N Route: maximum of \$775,000. R/W: 25 Job No.: 4S1951 Construction: 0 0 0 Length: 1.19 MPO: N Fund Cat: Major Projects & Emerging Needs Fed: 0 State: 773 Local: 0 FFOS: 650 0 0 Award Sec Cat: System Expansion N/A Anticipated Fed Cat: State 0 Payments: 625 0 0 Date: Payback for Safe and Sound bridges for rural District 4. Funding for right of way in 2009 County: Various 0 Engineering: 0 from contractor. Route: Various R/W: 0 Job No.: 5B0800R Construction: Length: 0.00 MPO: N 24,058 Fund Cat: Taking Care Of System 6,014 Local: FFOS: 0 0 0 Award Sec Cat: Rehab And Reconst N/A Anticipated Fed Cat: Bridge 7,518 7,518 7,518 7,518 Payments: Date:

^{*} Subject to the approval of the Transportation Improvement Plan by the governing Metropolitan Planning Organization.



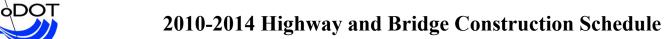
Transportation Planning

2217 St. Marys Blvd.

P.O. Box 270

Construction contigency applied to of Three percent inflation compounded No inflation is applied to the Fundin Engineering includes PE costs, CE of	d annually is applied ng From Other Sourc	to right-of-way : ces (FFOS) or Pa	ram years 2, 3, 4, and 5.		STATE F. 7/2009- 6/2010	7/2010- 6/2011	AR PROJE 7/2011- 6/2012	CT BUDGI 7/2012- 6/2013	7/2013- 6/2014		
						FFOS:	978	2,221	0	0	0
						Total R/W:	33	0	0	0	0
						Total Construction:	0	0	0	0	0
						Paybacks:	955	9,739	8,332	7,518	7,518
						Sub-Total:	988	9,739	8,332	7,518	7,518
	AC-State	Fed	State	Local		Total Engineering:	204	0	0	0	0
	0	24,058	10,241	0		Grand Total:	1,192	9,739	8,332	7,518	7,518

^{*} Subject to the approval of the Transportation Improvement Plan by the governing Metropolitan Planning Organization.



Transportation Planning

2217 St. Marys Blvd.

P.O. Box 270

Jefferson City, MO 65102

Phone (573) 526-8058 Fay (573) 526-805

							Pl	none (573) 526-8	058 Fax (573) 52	26-8052
Construction contigency applied to construction cost in the year				2.2.4.15		STATE F	ISCAL YE	AR PROJE	CT BUDGI	ETING
Three percent inflation compounded annually is applied to righ No inflation is applied to the Funding From Other Sources (FF)			ın program y	years 2, 3, 4, and 5.		7/2009-	7/2010-	7/2011-	7/2012-	7/2013-
Engineering includes PE costs, CE costs and R/W incidentals.	Os) of Tayments.					6/2010	6/2011	6/2012	6/2013	6/2014
District 4					FFOS:	18,001	9,911	0	0	0
					Total R/W:	58	0	1,742	0	0
					Total Construction:	45,019	11,172	2,221	17,706	0
					Paybacks:	955	9,739	8,332	7,518	7,518
					Sub-Total:	46,032	20,911	12,295	25,224	7,518
	Fed	State	Local		Total Engineering:	5,308	1,520	238	850	0
	85,569	30,345	3,982		Grand Total:	51,340	22,431	12,533	26,074	7,518

Dollars in Thousands

^{*} Subject to the approval of the Transportation Improvement Plan by the governing Metropolitan Planning Organization.

Jun-24-2009 Section 4 - 1 District 4



District 4 MoDOT's Kansas City Area

Mid-America Regional Council

(Note: The Following MoDOT projects are located inside of the Kansas City metropolitan planning area boundary)





2217 St. Marys Blvd.

P.O. Box 270

Construction contigency applied to c	nstruction cost in the year the project is awarded.			ione (5/3) 526-80		
Three percent inflation compounded	innually is applied to right-of-way and construction costs in program years 2, 3, 4, and 5.	7/2009-	1SCAL YEA 7/2010-	AR PROJE 7/2011-	CT BUDGI 7/2012-	7/2013-
No inflation is applied to the Funding Engineering includes PE costs, CE co	From Other Sources (FFOS) or Payments. ts and R/W incidentals.	6/2010	6/2011	6/2012	6/2013	6/2014
County: Cass	Bridge rehabilitation on Rte. 7 north of 227th Street in Cass County, Rte. 69 over Branch Engineering:	1	1	1	224	0
Route: MO 7	Williams Creek in Clay County, and Rte. M over Honey Creek in Henry County. Funded by GARVEE. Project involves bridges, G0986, J0331, S0880. Part of the Safe and Sound R/W:		0	0	0	0
Job No.: 4B0801I	program.		· ·	-	v	0
Length: 0.01	MPO: Y	0	0	0	1,603	
Fund Cat: Taking Care Of System	AC-State: 1,282 State: 548 Local: 0 FFOS: Award 2012 A C. LE C. P. S A F E &	0	0	0	1,467	0
Sec Cat: Rehab And Reconst	Date: 2013 Anticipated Fed Cat: Bridge SOUND Payments:	0	0	0	0	0
County: Cass	Pavement and shoulder treatments from north of 283rd Street to Rte. A and B. Engineering:	595	0	0	0	0
Route: US 71	ROADS R/W:	0	0	0	0	0
Job No.: 4P1958				•	-	
Length: 9.43	MPO: Y Construction:	7,213	0	0	0	
Fund Cat: Taking Care Of System	AC-State: 5,770 State: 2,038 Local: 0 FFOS:	0	0	0	0	0
Sec Cat: Preventative Maint	Award Date: Fall 09 Anticipated Fed Cat: N.H.S. Payments:	0	0	0	0	0
County: Cass	Conversion to Interstate standards at various locations in Cass County. Engineering:	30	30	150	1,028	0
Route: US 71	R/W:	0	0	0	0	0
Job No.: 4P1989			0	0	11 000	0
Length: 0.30 Fund Cat: Major Projects & Emergi	MPO: Y g Needs AC-State: 10,436 State: 2,610 Local: 0 EEOS.	0	0	0	11,808	
	Award Fadaral	0	0	0	0	0
Sec Cat: System Expansion	Date: 2013 Anticipated Fed Cat: N.H.S. Oversight Payments:	0	0	0	0	0
County: Cass	Bridge rehabilitation on Rte. W over Grand River, on Rte. Z over Clear Creek and Rte. O Engineering: Engineering:	1	1	143	0	0
Route: RT W	over Owens Creek. Funded by GARVEE. Project involves bridges N0837, N0485, and Y0875.	0	0	0	0	0
Job No.: 4B0802E		0	0	1,041	0	0
Length: 0.04 Fund Cat: Taking Care Of System	MPO: Y AC-State: 833 State: 353 Local: 0 Construction:					
	Award	0	0	981	0	0
Sec Cat: Rehab And Reconst	Date: 2012 Anticipated Fed Cat: Bridge SOUND Payments:	0	0	0	0	0
County: Clay	ADA Sidewalk improvements from Vivion Road to 72nd Street. *Economic Recovery Project* Engineering:	228	0	0	0	0
Route: MO 1	R/W:	0	0	0	0	0
Job No.: 4P2266 Length: 2.62	MPO: Y Construction:	1,500	0	0	0	0
Fund Cat: Taking Care Of System	End. 1500 State: 229 Local: 0	,				
Sec Cat: Rehab And Reconst	Award Summer 00 Anticipated Fed Cat. S.T.B.	1,500	0	0	0	0
See Cat. Renau And Reconst	Date: Summer 09 Anticipated Fed Cat: S.1.P. Payments:	0	0	0	0	0

^{*} Subject to the approval of the Transportation Improvement Plan by the governing Metropolitan Planning Organization.





Sec Cat: Rehab And Reconst

2010-2014 Highway and Bridge Construction Schedule

2217 St. Marys Blvd.

P.O. Box 270 Jefferson City, MO 65102 Phone (573) 526-8058 Fax (573) 526-8052

7/2012-

6/2013

7/2013-

6/2014

7/2011-

6/2012

0

0

Payments:

0

STATE FISCAL YEAR PROJECT BUDGETING Three percent inflation compounded annually is applied to right-of-way and construction costs in program years 2, 3, 4, and 5. 7/2009-7/2010-No inflation is applied to the Funding From Other Sources (FFOS) or Payments. 6/2010 6/2011 Engineering includes PE costs, CE costs and R/W incidentals. Median protection from I-29 to the City of Smithville. County: Clay Engineering: 50 193 Route: US 169 R/W: Job No.: 4P2026

Construction: 2,152 Length: 12.26 MPO: Y Fund Cat: Safety 1,937 State: 458 Local: 0 0 FFOS: 0 Award Anticipated Fed Cat: Safety Sec Cat: Safety 2011 Payments: 0 Date: Roadway improvements from I-29 to Englewood Road in the city of Kansas City. County: Clay Engineering: 63 0 0 0 Route: US 169 R/W: Job No.: 4P2253 Length: **0.62** MPO: Y Construction: 767 0 0 Fund Cat: Taking Care Of System AC-State: **614** State: **216** Local: FFOS: 0 0 Award Sec Cat: Systems Operations Summer 09 Anticipated Fed Cat: N.H.S. 0 0 Payments: Date: Paying, median drainage, and metal wall rehabilitation along northbound lanes from north County: Clav 163 1,300 0 Engineering: 304 of Downtown Airport to south of Rte. 9 interchange in the City of North Kansas City. Route: US 169 R/W: 14 Job No.: 4U1314B Construction: 17,719 Length: 1.00 MPO: Y Fund Cat: Taking Care Of System AC-State: 15,589 State: 3,911 Local: 0 0 O FFOS: Award Sec Cat: Rehab And Reconst 2012 Anticipated Fed Cat: S.T.P. Date: Payments: Test project to determine the feasibility of a proposed grouting solution to rehabilitate County: Clay Engineering: 10 10 34 0 metal bin wall along northbound lanes from north of downtown airport to south of Rte. 9 US 169 Route: interchange. R/W: 0 0 Job No.: 4U1314C

Length: 0.99	MPO: Y	Construction:	0	0	364	0	0
Fund Cat: Taking Care Of System	Fed: 0 State: 418 Local: 0	FFOS:	0	0	0	0	0
Sec Cat: Rehab And Reconst	Award Date: Anticipated Fed Cat: State	Payments:	0	0	0	0	0
County: Clay	Bridge repairs on the Chouteau Bridge. Funding from unobligated Federal Earmark	Engineering:	138	0	0	0	0
Route: MO 269	balance.	R/W:	0	0	0	0	0
Job No.: 4U1303E		K/W:	U	U	U	U	U U
Length: 0.08	MPO: Y	Construction:	1,938	0	0	0	0
Fund Cat: Taking Care Of System	AC-State: 1,550 State: 526 Local: 0	FFOS:	1,938	0	0	0	0

^{*} Subject to the approval of the Transportation Improvement Plan by the governing Metropolitan Planning Organization.

Anticipated Fed Cat: Earmark

Winter 10

Award

Date:





2217 St. Marys Blvd.

P.O. Box 270

	1928 9 MPO: Y king Care Of System			Phone (5/3) 526-8058 Fax (5/3) 526-8052								
0 111		•	1 0	n nrogra	m vears	2. 3. 4. and 5.		STATE F	ISCAL YEA	AR PROJE	CT BUDGI	ETING
				n progra	in years	2, 3, 1, 4114 31		7/2009-	7/2010-	7/2011-	7/2012-	7/2013-
Engineering includes PE costs, CE co								6/2010	6/2011	6/2012	6/2013	6/2014
County: Clay	Pavement	t treatments fro	om Rte. 69 to Rte. 9 in the City o	f Kansas	City.		Engineering:	1	1	1	59	0
Route: MO 283							R/W:	0	0	0	0	0
Job No.: 4S1928								•	· ·	•		U
Length: 2.19	MPO: Y						Construction:	0	0	0	742	0
Fund Cat: Taking Care Of System			Fed: 0 S	State:	804	Local: 0	FFOS:	0	0	0	0	0
Sec Cat: Thin Lift Overlay		2013	Anticipated Fed Cat: State				Payments:	0	0	0	0	0
County: Clay	Pavement	t treatments fro	om Rte. 33 to Rte. 210 in the City	y of Liber	rty.	DETTE	Engineering:	97	0	0	0	0
Route: MO 291						BELLE	R/W:	0	0	0	0	0
Job No.: 4P1953						KOAD.				· ·	•	U
Length: 3.50	MPO: Y					4.4	Construction:	997	0	0	0	0
Fund Cat: Taking Care Of System	Award		AC-State:	798	State:	BRIGHTE	FFOS:	0	0	0	0	0
Sec Cat: Preventative Maint		Fall 09	Anticipated Fed Cat: N.H.S.			FUTURI	Payments:	0	0	0	0	0
County: Clay	Pavement	t improvements	s from I-435 to Orchard Avenue	in the Ci	ity of Ka	ansas City.	Engineering:	256	0	0	0	0
Route: MO 291						ROAD	R/W:	0	0	0	0	0
Job No.: 4P1954	\ mo **					44		2 001				
Length: 6.46 Event Cote Tolving Core Of System	MPO: Y		A.C. States	2 401	Statas	956 Lagal.	Construction:	3,001	0	0	0	0
rund Cat: Taking Care Of System	Assemd		AC-state:	2,401	State:	BRIGHTE	FFOS:	0	0	0	0	0
Sec Cat: Preventative Maint		Fall 09	Anticipated Fed Cat: N.H.S.			FUTURI	Payments:	0	0	0	0	0
County: Clay	Repair sli	ides at two locat	tions between southbound Pleas	ant Valle	y Road	and I-435.	Engineering:	60	0	0	0	0
Route: IS 35							R/W:	0	0	0	0	0
Job No.: 4I2270									•	•		
Length: 1.10	MPO: Y		4 0 0	400	~	100 7 1	Construction:	476	0	0	0	0
Fund Cat: Taking Care Of System			AC-State:	428	State:	108 Local:	FFOS:	0	0	0	0	0
Sec Cat: Rehab And Reconst		Winter 10	Anticipated Fed Cat: I/M				Payments:	0	0	0	0	0
County: Clay	Pavement	t treatments fro	om I-35 to the Fishing River.			DETTER	Engineering:	181	0	0	0	0
Route: US 69						BOVD	R/W:	0	0	0	0	n
Job No.: 4P1963						NOAD.						U
Length: 6.60	MPO: Y						Construction:	1,841	0	0	0	0
Fund Cat: Taking Care Of System			AC-State:	1,473	State:	549 Local:	FFOS:	0	0	0	0	0
Sec Cat: Preventative Maint	Award Date:	Fall 09	Anticipated Fed Cat: S.T.P.			FUTURI	Payments:	0	0	0	0	0
							_					

^{*} Subject to the approval of the Transportation Improvement Plan by the governing Metropolitan Planning Organization.





2217 St. Marys Blvd.

P.O. Box 270

Jefferson City, MO 65102

Phone (573) 526-8058 Fax (573) 526-8052 Construction contigency applied to construction cost in the year the project is awarded. STATE FISCAL YEAR PROJECT BUDGETING Three percent inflation compounded annually is applied to right-of-way and construction costs in program years 2, 3, 4, and 5. 7/2009-7/2010-7/2011-7/2012-7/2013-No inflation is applied to the Funding From Other Sources (FFOS) or Payments. 6/2010 6/2011 6/2012 6/2013 6/2014 Engineering includes PE costs, CE costs and R/W incidentals. Rehabilitate Heart of America bridge structure over the Missouri River, including addition County: Clay Engineering: 497 of a bicycle & pedestrian facility. (Balance of project being funded by other sources; total Route: MO 9 project costs are \$7.1 million) *Economic Recovery Project* R/W: Job No.: 4S1921 Construction: 7,148 Length: **0.40** MPO: Y Fund Cat: Major Projects & Emerging Needs 0 0 FFOS: 6,607 Award Sec Cat: Rehab And Reconst Winter 10 Anticipated Fed Cat: S.T.P. Payments: 0 Date: Bridge rehabilitation on Rte. 150 over East Branch Big Creek and Rte. 7 over Big Rock County: Jackson Engineering: 1 162 0 0 Creek, Funded by GARVEE. Project involves bridges A2262 and A2447. Part of the Safe Route: MO 150 and Sound program. R/W: Job No.: 4B0802G Length: 0.04 MPO: Y Construction: 0 1,136 Fund Cat: Taking Care Of System AC-State: **909** State: FFOS: 0 0 1.103 Award Sec Cat: Rehab And Reconst 2011 Anticipated Fed Cat: Bridge 0 0 0 U N D Payments: Date: Widen from two lanes to four lanes from Horridge Road to Rte. 291. *Economic Recovery County: Jackson 1,206 0 0 0 Engineering: Project* Route: MO 150 R/W: Job No.: 4U1130D Construction: 17,226 Length: **3.43** Fund Cat: Amendment 3 17,226 0 O FFOS: 17,226 Award Anticipated Fed Cat: S.T.P. Sec Cat: System Expansion Summer 09 Date: Payments: Pavement improvements from Rte. 210 to south of Rte. 78 in the cities of Sugar Creek and County: Jackson 0 0 Engineering: 155 Independence. MO 291 Route: R/W: Job No.: 4P1956 Construction: 1,879 0 0 Length: 4.81 MPO: Y Fund Cat: Taking Care Of System AC-State: 1,503 State: **531** Local: FFOS: 0 0 0 Award Sec Cat: Preventative Maint Winter 10 Anticipated Fed Cat: N.H.S. 0 0 Payments: 0 Date: Bridge maintenance and rehabilitation over 23rd Street Trafficway. Project involves bridge County: Jackson 0 0 Engineering: 575 1.205 L0232. Route: IS 35 R/W: 0 0 Job No.: 4I2012 Length: 0.12 MPO: Y Construction: 16,658 Fund Cat: Statewide Interstate And Major Bridge AC-State: 16.594 State: 1.844 Local: 0 FFOS: 0 0 0 Federal Award 2011 Anticipated Fed Cat: I/M Sec Cat: Preventative Maint Date: Oversight Payments:

^{*} Subject to the approval of the Transportation Improvement Plan by the governing Metropolitan Planning Organization.





2217 St. Marys Blvd.

P.O. Box 270 Jefferson City, MO 65102

Phone (573) 526-8058 Fax (573) 526-8052 Construction contigency applied to construction cost in the year the project is awarded. STATE FISCAL YEAR PROJECT BUDGETING Three percent inflation compounded annually is applied to right-of-way and construction costs in program years 2, 3, 4, and 5. 7/2009-7/2010-7/2011-7/2012-7/2013-No inflation is applied to the Funding From Other Sources (FFOS) or Payments. 6/2010 6/2011 6/2012 6/2013 6/2014 Engineering includes PE costs, CE costs and R/W incidentals. Median protection from I-470 to approximately 1.5 miles west near the cities of Raytown County: Jackson Engineering: 15 36 and Lee's Summit. Route: MO 350 R/W: 0 Job No.: 4S2195 Construction: 319 Length: 1.50 MPO: Y Fund Cat: Safety Fed: State: 83 Local: 0 0 FFOS: 0 Award Sec Cat: Urban Safety 2011 Anticipated Fed Cat: Safety Payments: 0 Date: Pavement and shoulder treatments from 31st Street to Harvard Avenue in the City of County: Jackson Engineering: 120 0 0 0 Kansas City. Route: US 40 R/W: Job No.: 4S1965 Length: 4.21 MPO: Y Construction: 1,281 0 0 Fund Cat: Taking Care Of System AC-State: 1,025 **376** Local: State: FFOS: 0 0 0 Award Sec Cat: Preventative Maint Winter 10 Anticipated Fed Cat: S.T.P. 0 Payments: 0 0 Date: Intersection and roadway improvements to Rte. 40 and Rtes. AA/BB in the City of Grain County: Jackson 77 886 0 0 Engineering: Valley. MoDOT's maximum cost share contribution is \$8,209,174. The City of Grain Valley Route: US 40 is responsible for 50% of the total project costs and all costs in excess of \$16,418,348. R/W: 1.319 Job No.: 4S2029 Length: **0.10** MPO: Y Construction: 0 13,365 Fund Cat: Major Projects & Emerging Needs AC-State: 8,598 State: 2,282 Local: 4,767 0 O FFOS: 4,000 8,976 Federal Award Sec Cat: System Expansion Summer 10 Anticipated Fed Cat: S.T.P. 0 Date: Oversight Payments: Interchange revisions at Front Street in the City of Kansas City. \$1.2 million funded by the County: Jackson 0 Engineering: 5 554 0 City of Kansas City Route: IS 435 R/W: 0 Job No.: 4I1121B Length: 0.94 MPO: Y Construction: 0 8,210 0 Fund Cat: Major Projects & Emerging Needs AC-State: 7,010 State: 559 Local: 1,200 FFOS: 667 533 0 0 Federal Award Sec Cat: System Expansion 2011 Anticipated Fed Cat: I/M 0 Payments: 0 0 0 Oversight Date: Utility relocation at Rte. 40/I-435. Let in combination with 4I1597. County: Jackson 0 0 Engineering: 125 Route: IS 435 R/W: 0 Job No.: 4I1597B Construction: 600 Length: 3.40 MPO: Y Fund Cat: Major Projects & Emerging Needs AC-State: **480** State: **245** Local: FFOS: 0 O 0 0 Award Sec Cat: System Expansion Winter 10 Anticipated Fed Cat: N.H.S. 0 Payments: Date:

^{*} Subject to the approval of the Transportation Improvement Plan by the governing Metropolitan Planning Organization.





Route: IS 435

Length: 19.62

County: Jackson

Job No.: 4Q1769C

Route: IS 470

Length: 12.11

Job No.: 4Q1769B

Sec Cat: Systems Operations

Sec Cat: Systems Operations

Fund Cat: Major Projects & Emerging Needs

Fund Cat: Major Projects & Emerging Needs

2010-2014 Highway and Bridge Construction Schedule

2217 St. Marys Blvd.

P.O. Box 270 Jefferson City, MO 65102 Phone (573) 526-8058 Fax (573) 526-8052

Construction contigency applied to construction cost in the year the project is awarded. STATE FISCAL YEAR PROJECT BUDGETING Three percent inflation compounded annually is applied to right-of-way and construction costs in program years 2, 3, 4, and 5. 7/2009-7/2010-7/2011-7/2012-7/2013-No inflation is applied to the Funding From Other Sources (FFOS) or Payments. 6/2010 6/2011 6/2012 6/2013 6/2014 Engineering includes PE costs, CE costs and R/W incidentals. Resurfacing from Rte. 78 to Rte. 24 in the City of Kansas City. County: Jackson Engineering: 224 0 Route: IS 435 R/W: 0 Job No.: 4I1964 MPO: Y Construction: 2,562 0 Length: 1.74 AC-State: **480** Local: Fund Cat: Taking Care Of System 2,306 State: 0 0 FFOS: 0 Award Federal Sec Cat: Preventative Maint Winter 10 Anticipated Fed Cat: I/M Payments: 0 Oversight Date: Guardcable upgrades at various locations in or near the City of Kansas City. County: Jackson Engineering: 5 101 0 0 Route: IS 435 R/W: Job No.: 4I2189 Length: 84.00 MPO: Y Construction: 0 1,146 Fund Cat: Taking Care Of System Fed: 1,031 State: 221 Local: 0 FFOS: 0 0 0 Federal Award Sec Cat: Routine Maintenance 2011 Anticipated Fed Cat: Safety 0 0 Date: Oversight Payments: 0 Intelligent Transportation System (ITS) expansion on I-435 in Jackson and Clay counties. County: Jackson 131 0 0 0 Engineering: Route: IS 435 R/W: Job No.: 4Q1768B Length: 35.59 MPO: Y Construction: 1,892 Fund Cat: Major Projects & Emerging Needs AC-State: **1,514** State: **509** Local: 0 O FFOS: 0 Federal Award Sec Cat: Systems Operations Fall 09 Anticipated Fed Cat: N.H.S. Date: Oversight Payments: Intelligent Transportation System (ITS) expansion of ramp meters along I-435 from State County: Jackson 0 Engineering: 17 0

Line Road to Manchester/103rd Street.

Summer 09

Winter 10

MPO: Y

Award

Street.

MPO: Y

Award

Date:

Date:

775 State: 262 Local:

188 State:

64 Local:

AC-State:

AC-State:

Anticipated Fed Cat: N.H.S.

Anticipated Fed Cat: N.H.S.

Intelligent Transportation System (ITS) expansion of dynamic message sign boards and

cameras along I-470 from Raytown Road to Rte. 40 and along Rte. 50 from I-470 to 3rd

R/W:

FFOS:

R/W:

FFOS:

Payments:

Payments:

Engineering:

Construction:

Construction:

0

0

0

68

969

0

0

0

O

0

0

0

0

0

0

0

0

0

0

0

235

^{*} Subject to the approval of the Transportation Improvement Plan by the governing Metropolitan Planning Organization.





2217 St. Marys Blvd.

P.O. Box 270

Construction contigency applied to construction cost in the year the project is awarded. Three percent inflation compounded annually is applied to right-of-way and construction costs in program years 2, 3, 4, and 5. No inflation is applied to the Funding From Other Sources (FFOS) or Payments. Engineering includes PE costs, CE costs and R/W incidentals.						Phone (573) 526-8058 Fax (573) 526-8052						
						STATE FI 7/2009- 6/2010	7/2010- 6/2011	AR PROJEC 7/2011- 6/2012	CT BUDGI 7/2012- 6/2013	7/2013- 6/2014		
County: Jackson		treatment for t	the south outer roads on eastbou	Engineering:	29	0	0	0	0			
Route: OR 50	Summit.				R/W:	0	0	0	0	0		
Job No.: 4P1855	MDO W					222	ŭ	0	ŭ	0		
Length: 2.33 Fund Cat: Taking Care Of System	MPO: Y		AC-State:	258 State: 93 Local: 0	Construction:	322	0		0			
	Award			236 State. 93 Local. 0	FFOS:	0	0	0	0	0		
Sec Cat: Low Type Resurfacing	Date:	Fall 09	Anticipated Fed Cat: S.T.P.		Payments:	0	0	0	0	0		
County: Jackson			,	sney Road, Hutt/Lone Jack, Lee's	Engineering:	10	170	0	0	0		
Route: US 50	Summit R	load, Rte. F, and	d Sam Moore Road near Lee's S	ummit.	R/W:	0	0	0	0	0		
Job No.: 4P1959							-	ŭ	ŭ	-		
Length: 1.93	MPO: Y		F 1 1201	C	Construction:	0	1,434	0	0	0		
Fund Cat: Safety	٨ 1		Fed: 1,291	State: 323 Local: 0	FFOS:	0	0	0	0	0		
Sec Cat: Safety	Award Date:	2011	Anticipated Fed Cat: Safety		Payments:	0	0	0	0	0		
County: Jackson	Median pı	rotection from 2	2nd Street to Chipman Road in t	the City of Lee's Summit.	Engineering:	15	46	0	0	0		
Route: US 50					R/W:	0	0	0	0	0		
Job No.: 4P2025								-				
Length: 0.50	MPO: Y		F 1 245	G	Construction:	0	383	0	0	0		
Fund Cat: Safety	A 1		Fed: 345	State: 99 Local: 0	FFOS:	0	0	0	0	0		
Sec Cat: Safety	Award Date:	2011	Anticipated Fed Cat: Safety		Payments:	0	0	0	0	0		
County: Jackson			change at Bynum Rd. (Balance o ts are \$7.4 million) *Economic F		Engineering:	510	0	0	0	0		
Route: US 50	sources; to	otai project cost	is are \$7.4 minion) "Economic F	Recovery Project	R/W:	0	0	0	0	0		
Job No.: 4P2211	MDO W			-Danda Cal		7.410	0	0	0	0		
Length: 0.10 Fund Cat: Major Projects & Emerg	MPO: Y		Fed: 7,419	Ready to Go!	Construction:	7,419	0	0	0	0		
rund Cat. Wajor Frojects & Emerg	Award		red. 7,419	State. S10 Local. 0	FFOS:	7,420	0	0	0	0		
Sec Cat: System Expansion	Date:	Winter 10	Anticipated Fed Cat: S.T.P.		Payments:	0	0	0	0	0		
County: Jackson		0	r treatments from Rte. 24 to Pinl	k Hill Road in the City of	Engineering:	187	0	0	0	0		
Route: MO 7	Independe	ence.		ROADS	R/W:	0	0	0	0	0		
Job No.: 4S1842				KOAD3			-	-		-		
Length: 6.19	MPO: Y		. ~ ~		Construction:	3,183	0	0	0	0		
Fund Cat: Taking Care Of System	A 1		AC-State:	2,546 State: 824 Local: 0	FFOS:	0	0	0	0	0		
	Award	Winter 10	Anticipated Fed Cat: S.T.P.	FUTURE	I							

^{*} Subject to the approval of the Transportation Improvement Plan by the governing Metropolitan Planning Organization.





2217 St. Marys Blvd.

P.O. Box 270

		<u>-</u>		Pf	none (573) 526-80	58 Fax (573) 52	26-8052
Construction contigency applied to co Three percent inflation compounded No inflation is applied to the Funding	7/2009-	7/2010-	7/2011-	7/2012-	7/2013-		
Engineering includes PE costs, CE co	sts and R/W incidentals.		6/2010	6/2011	6/2012	6/2013	6/2014
County: Jackson	Construction of shoulders and turn lanes from Colbern Road to Rte. 50 near the City of Lake Lotowana.	Engineering:	424	0	0	0	0
Route: MO 7 Job No.: 4S1962		R/W:	0	0	0	0	0
Length: 3.74	MPO: Y	Construction:	3,295	0	0	0	0
Fund Cat: Taking Care Of System	AC-State: 2,636 State: 1,083 Local: 0	FFOS:	0	0	0	0	0
Sec Cat: Preventative Maint	Award Winter 10 Anticipated Fed Cat: S.T.P.	Payments:	0	0	0	0	0
County: Jackson	Construct new half diamond interchange at Route 40/I-435, replace Blue Ridge Cut-off bridge over I-70, add lanes to I-70 and modify some ramps. (Balance of project being	Engineering:	5,449	0	0	0	0
Route: IS 70 Job No.: 411597	funded by other sources; total project costs are \$32 million) *Economic Recovery Project*	R/W:	3,260	0	0	0	0
Length: 5.44	MPO: Y Readyto Go!	Construction:	28,955	0	0	0	0
Fund Cat: Amendment 3	Fed: 31,925 State: 5,739 Local: 0	FFOS:	27,316	0	0	0	0
Sec Cat: System Expansion	Award Winter 10 Anticipated Fed Cat: S.T.P. Date: Federal Oversight	Payments:	0	0	0	0	0
County: Jackson	Rehabilitate eastbound bridges from Troost to Rte. 40. *Economic Recovery Project*	Engineering:	1,234	0	0	0	0
Route: IS 70		R/W:	0	0	0	0	0
Job No.: 4I1790 Length: 0.82	MPO: Y Readyto Go!	Construction:	10,483	0	0	0	0
Fund Cat: Taking Care Of System	Fed: 10,169 State: 1,548 Local: 0	FFOS:	10,483	0	0	0	0
Sec Cat: Rehab And Reconst	Award Date: Winter 10 Anticipated Fed Cat: S.T.P. Federal Oversight	Payments:	0	0	0	0	0
County: Jackson	Rehabilitate westbound bridges from Troost to eastern junction of Rte. 40 in cities of	Engineering:	425	1,009	0	0	0
Route: IS 70 Job No.: 411790B	Kansas City and Independence.	R/W:	0	0	0	0	0
Length: 7.92	MPO: Y	Construction:	0	8,765	0	0	0
Fund Cat: Taking Care Of System	AC-State: 9,179 State: 1,020 Local: 0	FFOS:	0	0	0	0	0
Sec Cat: Rehab And Reconst	Award Date: Anticipated Fed Cat: I/M Pederal Oversight	Payments:	0	0	0	0	0
County: Jackson	North outer road relocation 590' to north from Jefferson Court to west of Sunny Lane Drive in Grain Valley. Amendment 3 new major project.	Engineering:	10	199	0	0	0
Route: IS 70 Job No.: 412228	Drive in Grain vaney. Amendment 3 new major project.	R/W:	0	917	0	0	0
Job No.: 412228 Length: 0.77	MPO: Y	Construction:	0	2,688	0	0	0
Fund Cat: Amendment 3	AC-State: 2,150 State: 1,664 Local: 0	FFOS:	0	0	0	0	0
Sec Cat: System Expansion	Award Date: Anticipated Fed Cat: N.H.S. Federal Oversight	Payments:	0	0	0	0	0

^{*} Subject to the approval of the Transportation Improvement Plan by the governing Metropolitan Planning Organization.





2217 St. Marys Blvd.

P.O. Box 270

Construction contigency applied to construction cost in the year the project is awarded.						(,						
Three percent inflation compounded annually is applied to right-of-way and construction costs in program years 2, 3, 4, and 5.						STATE F	7/2013-					
No inflation is applied to the Funding Engineering includes PE costs, CE co			S) or Payments.				7/2009- 6/2010	7/2010- 6/2011	7/2011- 6/2012	7/2012- 6/2013	6/2014	
County: Jackson	Pavement and sh	houlder t	reatments from I-670 to I-435 w	ithin the limi	ts of Kansas City.	Engineering:	10	127	743	0	0	
Route: IS 70										0	0	
Job No.: 412259						R/W:	0	0	0	0	U	
Length: 29.17	MPO: Y					Construction:	0	0	9,531	0	0	
Fund Cat: Statewide Interstate And Major Bridge AC-State: 8,578 State: 1,833 Local: 0						FFOS:	0	0	0	0	0	
Sec Cat: Rehab And Reconst	Award Date: 2012	2	Anticipated Fed Cat: I/M		Federal Oversight	Payments:	0	0	0	0	0	
County: Jackson	0		Rte. 71 in Grandview City. Fund	led by GARV	EE. Project involves	Engineering:	1	1	1	80	0	
Route: OR 71	bridge H0595. P	Part of the	e Safe and Sound program.			R/W:	0	0	0	0	0	
Job No.: 4B0802D						N/W.	U	U	U	U	U	
Length: 0.01	MPO: Y					Construction:	0	0	0	586	0	
Fund Cat: Taking Care Of System			AC-State:	469 State:		FFOS:	0	0	0	536	0	
Sec Cat: Rehab And Reconst	Award Date: 201	3	Anticipated Fed Cat: Bridge		S A F E & S O U N D	Payments:	0	0	0	0	0	
County: Jackson	Median protection	on at var	ious locations from 63rd Street	in Kansas Cit	y to Rte. 7 in	Engineering:	40	260	0	0	0	
Route: US 71	narrisonvine.					R/W:	0	0	0	0	0	
Job No.: 4P2027									· ·	•	_	
Length: 31.47	MPO: Y		T 1 • • • • • • • • • • • • • • • • • •	a	· · · · · ·	Construction:	0	3,557	0	0	0	
Fund Cat: Safety			Fed: 3,201	State:	656 Local: 0	FFOS:	0	0	0	0	0	
Sec Cat: Safety	Award Date: 201	1	Anticipated Fed Cat: Safety			Payments:	0	0	0	0	0	
County: Jackson	Intelligent Trans	sportatio	n System (ITS) expansion from	I-70 to Rte. 7.	•	Engineering:	82	0	0	0	0	
Route: US 71						R/W:	0	0	0	0	0	
Job No.: 4Q1769D							1.150					
Length: 18.83	MPO: Y		4.0.0.	020 G	215 1 1 0	Construction:	1,173	0	0	0	0	
Fund Cat: Major Projects & Emergi			AC-State:	938 State:	317 Local: 0	FFOS:	0	0	0	0	0	
Sec Cat: Systems Operations	Award Date: Spr	ring 10	Anticipated Fed Cat: N.H.S.			Payments:	0	0	0	0	0	
County: Jackson Pavement treatments from Swope Parkway to 75th Street in the City of Kansas City.					Engineering:	67	0	0	0	0		
Route: US 71					ROADS	R/W:	0	0	0	0	0	
Job No.: 481936	MDO W						725		•		_	
Length: 3.61 Fund Cat: Taking Care Of System	MPO: Y		AC State	EQQ Ctat	214 Lassis 0	Construction:	735	0	0	0	0	
Fund Cat: Taking Care Of System	Award		AC-State:	588 State:	214 Local: 0	FFOS:	0	0	0	0	0	
Sec Cat: Thin Lift Overlay	Date: Wir	nter 10	Anticipated Fed Cat: N.H.S.		FUTURE	Payments:	0	0	0	0	0	

^{*} Subject to the approval of the Transportation Improvement Plan by the governing Metropolitan Planning Organization.





2217 St. Marys Blvd.

P.O. Box 270 Jefferson City, MO 65102

Phone (573) 526-8058 Fax (573) 526-8052 Construction contigency applied to construction cost in the year the project is awarded. STATE FISCAL YEAR PROJECT BUDGETING Three percent inflation compounded annually is applied to right-of-way and construction costs in program years 2, 3, 4, and 5. 7/2009-7/2010-7/2011-7/2012-7/2013-No inflation is applied to the Funding From Other Sources (FFOS) or Payments. 6/2010 6/2011 6/2012 6/2013 6/2014 Engineering includes PE costs, CE costs and R/W incidentals. Bridge rehabilitation on Blue Ridge Blvd. over Rte. 350. Funded by GARVEE. Project County: Jackson Engineering: 223 involves bridge L0126. Part of the Safe and Sound program. Route: CST BLUE RIDGE BLVD R/W: 0 Job No.: 4B0802H Construction: 1,625 Length: **0.03** MPO: Y Fund Cat: Taking Care Of System AC-State: 1.300 State: 0 FFOS: 0 1,532 Award S AFE Sec Cat: Rehab And Reconst 2012 Anticipated Fed Cat: Bridge Payments: 0 Date: 0 U N D Thin pavement treatment from Rte. 7 near Independence to the Lafayette County line. County: Jackson Engineering: 53 0 0 0 Route: RT FF R/W: Job No.: 4S1868 Length: 9.88 MPO: Y Construction: 606 0 Fund Cat: Taking Care Of System AC-State: **485** State: **174** Local: FFOS: 0 0 Award Sec Cat: Low Type Resurfacing Winter 10 Anticipated Fed Cat: S.T.P. 0 Date: Payments: 0 0 0 Thin pavement treatment from Rte. 24 to I-70 between the cities of Levasy and Oak Grove. County: Jackson 108 0 0 0 Engineering: RT H Route: R/W: Job No.: 4S1870 Construction: 1,106 Length: **8.61** MPO: Y Fund Cat: Taking Care Of System Fed: 0 State: 1.214 0 Local: 0 O FFOS: 0 Award Sec Cat: Low Type Resurfacing Winter 10 Anticipated Fed Cat: State Date: Payments: Bridge rehabilitation on Rte. W over Union Pacific railroad. Funded by GARVEE. Project County: Jackson 0 Engineering: 198 0 involves twin bridges A2350. Part of the Safe and Sound program. RT W Route: R/W: Job No.: 4B0802F Construction: 1,343 0 0 Length: **0.03** MPO: Y Fund Cat: Taking Care Of System AC-State: 1,074 State: FFOS: 1,343 0 0 SAFE & Award Sec Cat: Rehab And Reconst Winter 10 Anticipated Fed Cat: Bridge 0 0 0 0 SOUND Payments: Date: Bridge improvements over Blue river. Project involves bridge A0235. County: Jackson 0 0 Engineering: 374 Route: RT W R/W: 0 Job No.: 4P2272 Construction: 2,000 Length: **0.09** MPO: Y Fund Cat: Taking Care Of System AC-State: State: 774 Local: FFOS: 0 0 0 Award Sec Cat: Preventative Maint Winter 10 Anticipated Fed Cat: S.T.P. Payments: Date:

^{*} Subject to the approval of the Transportation Improvement Plan by the governing Metropolitan Planning Organization.





2217 St. Marys Blvd. P.O. Box 270

Jefferson City, MO 65102 Phone (573) 526-8058 Fax (573) 526-8052

Construction contigency applied to construction cost in the year the project is awarded. STATE FISCAL YEAR PROJECT BUDGETING Three percent inflation compounded annually is applied to right-of-way and construction costs in program years 2, 3, 4, and 5. 7/2009-7/2010-7/2011-7/2012-7/2013-No inflation is applied to the Funding From Other Sources (FFOS) or Payments. 6/2010 6/2011 6/2012 6/2013 6/2014 Engineering includes PE costs, CE costs and R/W incidentals. ITS expansion at various locations on I-29 and I-35 and I-435 in Kansas City. County: Platte Engineering: 159 0 Route: IS 29 R/W: Job No.: 4Q1767B Length: 26.60 MPO: Y Construction: 2,100 AC-State: State: 579 Local: Fund Cat: Major Projects & Emerging Needs 1,680 0 0 FFOS: 0 Federal Award Sec Cat: Systems Operations Anticipated Fed Cat: N.H.S. Summer 09 Payments: 0 Oversight Date: Pavement and shoulder treatments from Rte. K to I-435 near the City of Parkville. County: Platte Engineering: 52 0 0 0 Route: MO 45 R/W: Job No.: 4P1927 Length: 1.63 MPO: Y Construction: 623 0 0 Fund Cat: Taking Care Of System Fed: **0** State: 675 Local: FFOS: 0 0 Award Sec Cat: Thin Lift Overlay Winter 10 Anticipated Fed Cat: State 0 0 Payments: 0 Date: Safety and capacity improvements from Rte. K to Rte. 9 in the City of Parkville and Platte County: Platte 2,337 0 0 0 Engineering: County. MARC Suballocated FY 2011-2012 funds. Amendment 3 new major project. MO 45 Route: R/W: Job No.: 4U1108B Length: 2.68 Construction: 27,684 MPO: Y Fund Cat: Amendment 3 AC-State: 24,017 State: 6,004 Local: 0 0 O FFOS: 2,910 Award Anticipated Fed Cat: Earmark Sec Cat: System Expansion Spring 10 Date: Payments: Paint and rehabilitate bridge over Union Pacific Railroad and Missouri River. KDOT to County: Platte 0 Engineering: 98 154 409 reimburse 50% of costs. Project involves bridge A1800. IS 635 Route: R/W: Job No.: 4I2014 Length: 0.00 MPO: Y Construction: 0 3,942 0 Fund Cat: Statewide Interstate And Major Bridge AC-State: 2,333 State: 661 Local: 1,609 FFOS: 0 1,609 0 Federal Award 2012 Sec Cat: Preventative Maint Anticipated Fed Cat: I/M 0 0 Payments: 0 0 Oversight Date: Rehabilitate bridge over Union Pacific Railroad and Missouri River. KDOT to reimburse County: Platte 5 197 0 Engineering: 5 50% of costs. Involves bridge A1800. Project relates to 4I2014. Route: IS 635 R/W: 0 0 Job No.: 4I2271 Length: **0.30** MPO: Y Construction: 2,269 Fund Cat: Statewide Interstate And Major Bridge AC-State: 1.391 State: 207 Local: 878 FFOS: 0 878 0 Federal Award 2012 Anticipated Fed Cat: I/M Sec Cat: Preventative Maint O 0 Date: Oversight Payments:

^{*} Subject to the approval of the Transportation Improvement Plan by the governing Metropolitan Planning Organization.





2217 St. Marys Blvd.

Jefferson City, MO 65102 Phone (573) 526-8058 Fax (573) 526-8052

Construction contigency applied to construction cost in the year the project is awarded.

	annually is applied to right-of-way and construction costs in program years 2, 3, 4, and 5.		STATE F	ISCAL YEA	AR PROJE	CT BUDGI	ETING
	From Other Sources (FFOS) or Payments.		7/2009- 6/2010	7/2010- 6/2011	7/2011- 6/2012	7/2012- 6/2013	7/2013- 6/2014
County: Platte	Interchange improvements, build ramps and roundabout from SB Rte. 9 to Briarcliff.	Engineering:	2,202	0	0	0	0
Route: MO 9	Briarcliff TDD's portion is \$3,518,000. MARC Suballocated ARRA funding is capped at \$2,500,000. *Economic Recovery Project*	R/W:	0	0	0	0	0
Job No.: 4S1780			_	-		-	Ĭ.
Length: 0.90	MPO: Y ng Needs Fed: 7,780 State: 440 Local: 3,518	Construction:	9,536	0	0	0	
Fund Cat: Major Projects & Emergi		FFOS:	9,536	0	0	0	0
Sec Cat: System Expansion	Award Date: Summer 09 Anticipated Fed Cat: S.T.P. Federal Oversight	Payments:	0	0	0	0	0
County: Platte	Replace bridge over White Aloe Branch 0.2 mile south of Rte. FF. Suballocated MARC ARRA providing \$105,000 and \$599,000 provided by other sources. Project is a cost	Engineering:	83	0	0	0	0
Route: MO 9	participation with the city of Parkville. Project involves bridge F0151. *Economic Recovery	R/W:	0	0	0	0	0
Job No.: 4U1192	Project*		-0.4		•		
Length: 0.11	MPO: Y Fed: 563 State: 198 Local: 26!	Construction:	704	0	0	0	0
Fund Cat: Taking Care Of System		FFOS:	504	0	0	0	0
Sec Cat: Rehab And Reconst	Award Date: Winter 10 Anticipated Fed Cat: S.T.P.	Payments:	0	0	0	0	0
County: Various	On-call interstate asphalt repair at various locations in District 4.	Engineering:	32	0	0	0	0
Route: Various		R/W:	0	0	0	0	0
Job No.: 2I2161F		IV/ VV .	v	U	v	Ü	ď
Length: 0.00	MPO: Y	Construction:	395	0	0	0	0
Fund Cat: Statewide Interstate And	Major Bridge Fed: 0 State: 427 Local: 0	FFOS:	0	0	0	0	0
Sec Cat: Preventative Maint	Award Date: Spring 10 Anticipated Fed Cat: State	Payments:	0	0	0	0	0
County: Various	On-call interstate asphalt repair at various locations in District 4.	Engineering:	28	0	0	0	0
Route: Various		R/W:	0	0	0	0	0
Job No.: 2I2162F			•	-	v	•	Ů
Length: 0.00	MPO: Y	Construction:	395	0	0	0	0
Fund Cat: Statewide Interstate And	Major Bridge Fed: 0 State: 423 Local: 0	FFOS:	0	0	0	0	0
Sec Cat: Preventative Maint	Award Date: Spring 10 Anticipated Fed Cat: State	Payments:	0	0	0	0	0
County: Various	On-call interstate concrete pavement repair at various locations in District 4.	Engineering:	28	0	0	0	0
Route: Various		R/W:	0	0	0	0	0
Job No.: 2I2162G		IX/ W :	_	-	-		U
Length: 0.00	MPO: Y	Construction:	395	0	0	0	0
Fund Cat: Statewide Interstate And	Major Bridge Fed: 0 State: 423 Local: 0	FFOS:	0	0	0	0	0
Sec Cat: Preventative Maint	Award Date: Spring 10 Anticipated Fed Cat: State	Payments:	0	0	0	0	0

^{*} Subject to the approval of the Transportation Improvement Plan by the governing Metropolitan Planning Organization.





2217 St. Marys Blvd. P.O. Box 270

7/2012-

7/2013-

Jefferson City, MO 65102 Phone (573) 526-8058 Fax (573) 526-8052

STATE FISCAL YEAR PROJECT BUDGETING Three percent inflation compounded annually is applied to right-of-way and construction costs in program years 2, 3, 4, and 5. 7/2009-7/2010-7/2011-No inflation is applied to the Funding From Other Sources (FFOS) or Payments. 6/2010 6/2012

Engineering includes PE costs, CE c	osts and R/W incidentals.		6/2010	6/2011	6/2012	6/2013	6/201
County: Various	Pavement repair on major routes at various locations in the urban area.	Engineering:	35	0	0	0	
Route: Various		R/W:	0	0	0	0	
Job No.: 4I1854			_				
Length: 0.00	MPO: Y	Construction:	500	0	0	0	
Fund Cat: Taking Care Of System	AC-State: 400 State: 135 Local: 0	FFOS:	0	0	0	0	
Sec Cat: Preventative Maint	Award Spring 10 Anticipated Fed Cat: S.T.P.	Payments:	0	0	0	0	
County: Various	Guardcable and guardrail repair at various locations in the urban District 4 area.	Engineering:	115	0	0	0	
Route: Various		R/W:	0	0	0	0	
Job No.: 4P1913		IV W.	U	U	U	U	
Length: 0.00	MPO: Y	Construction:	1,298	0	0	0	
Fund Cat: Taking Care Of System	Fed: 1,168 State: 245 Local: 0	FFOS:	0	0	0	0	
Sec Cat: Routine Maintenance	Award Winter 10 Anticipated Fed Cat: Safety Date:	Payments:	0	0	0	0	
County: Various	Guardcable and guardrail repair at various locations in the urban District 4 area.	Engineering:	1	123	0	0	
Route: Various		R/W:	0	0	0	0	
Job No.: 4P1914				-		•	
Length: 0.00	MPO: Y	Construction:	0	1,458	0	0	
Fund Cat: Taking Care Of System	Fed: 1,312 State: 270 Local: 0	FFOS:	0	0	0	0	
Sec Cat: Routine Maintenance	Award 2011 Anticipated Fed Cat: Safety Date:	Payments:	0	0	0	0	
County: Various	Milling rumble strips in the edgelines on various major routes in urban District 4. Funded	Engineering:	29	0	0	0	
Route: Various	by MoDOT operations.	R/W:	0	0	0	0	
Job No.: 4P1979B							
Length: 0.00	MPO: Y	Construction:	412	0	0	0	
Fund Cat: Safety	Fed: 0 State: 441 Local: 0	FFOS:	412	0	0	0	
Sec Cat: Safety	Award Spring 10 Anticipated Fed Cat: State Date:	Payments:	0	0	0	0	
County: Various	Guardcable and guardrail repair at various locations in the urban District 4 area.	Engineering:	1	1	133	0	
Route: Various		R/W:	0	0	0	0	
Job No.: 4P1995		K/W:				U	
Length: 0.00	MPO: Y	Construction:	0	0	1,627	0	
Fund Cat: Taking Care Of System	Fed: 1,464 State: 298 Local: 0	FFOS:	0	0	0	0	
Sec Cat: Routine Maintenance	Award Date: Anticipated Fed Cat: Safety	Payments:	0	0	0	0	

^{*} Subject to the approval of the Transportation Improvement Plan by the governing Metropolitan Planning Organization.





2217 St. Marys Blvd. P.O. Box 270

Jefferson City, MO 65102 Phone (573) 526-8058 Fax (573) 526-8052

Construction contigency applied to construction cost in the year the project is awarded. STATE FISCAL YEAR PROJECT BUDGETING Three percent inflation compounded annually is applied to right-of-way and construction costs in program years 2, 3, 4, and 5. 7/2009-7/2010-7/2011-7/2012-7/2013-No inflation is applied to the Funding From Other Sources (FFOS) or Payments. 6/2010 6/2011 6/2012 6/2013 6/2014 Engineering includes PE costs, CE costs and R/W incidentals. Guardcable and guardrail repair at various locations in the urban District 4 area. County: Various Engineering: 10 133 Route: Various R/W: 0 0 Job No.: 4P2240 Construction: 1,805 Length: **0.00** MPO: Y Fund Cat: Taking Care Of System State: 326 Local: 0 0 FFOS: 0 Award Sec Cat: Routine Maintenance 2013 Anticipated Fed Cat: Safety Payments: 0 Date: Pavement repair at various locations in the urban District 4 area. County: Various Engineering: 1 44 0 0 Route: Various R/W: Job No.: 4P2241 Length: 0.00 MPO: Y Construction: 0 515 0 Fund Cat: Taking Care Of System AC-State: **412** State: **148** Local: FFOS: 0 0 0 Award Sec Cat: Routine Maintenance 2011 Anticipated Fed Cat: S.T.P. 0 0 Payments: 0 0 Date: On-call workzone enforcement in the District 4 urban area. County: Various 1 0 0 0 Engineering: Route: Various R/W: Job No.: 4P2271 Construction: 180 Length: **0.00** MPO: Y Fund Cat: Safety AC-State: **144** State: 37 Local: 0 0 O FFOS: 0 Award N/A Anticipated Fed Cat: S.T.P. Sec Cat: Safety Date: Payments: Pavement repair on major routes at various locations in the urban District 4 area. County: Various 0 Engineering: 69 0 Various Route: R/W: Job No.: 4P2273 Construction: 500 0 0 Length: **0.00** MPO: Y Fund Cat: Taking Care Of System AC-State: **400** State: **169** Local: FFOS: 0 0 0 Award Sec Cat: Preventative Maint Spring 10 Anticipated Fed Cat: S.T.P. 0 Payments: 0 0 0 Date: Pavement treatments on various routes in the urban area. County: Various 0 0 Engineering: 216 Route: Various R/W: 0 Job No.: 4P2283 Length: **0.00** Construction: 3,000 MPO: Y Fund Cat: Taking Care Of System AC-State: State: 816 Local: FFOS: 0 0 0 Award Sec Cat: Low Type Resurfacing Winter 10 Anticipated Fed Cat: S.T.P. Payments: Date:

^{*} Subject to the approval of the Transportation Improvement Plan by the governing Metropolitan Planning Organization.





2217 St. Marys Blvd.

P.O. Box 270

Jefferson City, MO 65102 Phone (573) 526-8058 Fax (573) 526-8052

Construction contigency app	ied to construction cost in the y								
Three percent inflation comp	ounded annually is applied to r	ight-of-way and construction costs in progran	years 2, 3, 4, and 5.		7/2009-	SCAL YEA 7/2010-	AR PROJE 7/2011-	CT BUDGI 7/2012-	ETING 7/2013-
	Funding From Other Sources (s, CE costs and R/W incidental				6/2010	6/2011	6/2012	6/2013	6/2014
County: Various	-	tions at various locations in Jackson, Cass, Cla	y, and Platte counties.	Engineering:	321	0	0	0	0
Route: Various	\$2.248 million funde	d by KDOT.			0		0	0	0
Job No.: 4Q1769				R/W:	0	0	0	0	U
Length: 0.00	MPO: Y			Construction:	4,659	0	0	0	0
Fund Cat: Major Projects &	Emerging Needs	AC-State: 2,411 Sta	ite: 321 Local: 2,248	FFOS:	2,248	0	0	0	0
Sec Cat: Systems Operatio	Award N/A Date:	Anticipated Fed Cat: S.T.P.	Federal Oversight	Payments:	0	0	0	0	0
County: Various		ations and staff in District 4. These funds will	be transferred to the	Engineering:	0	0	0	0	0
Route: Various	District Operations I	oudget.			0	0	0	0	0
Job No.: 4Q1946				R/W:	U	U	U	U	0
Length: 0.00	MPO: Y			Construction:	1,448	0	0	0	0
Fund Cat: Major Projects &	0 0	Fed: 0 State:	1,448 Local: 0	FFOS:	0	0	0	0	0
Sec Cat: Systems Operatio	Award Date: 2010	Anticipated Fed Cat: State		Payments:	0	0	0	0	0
County: Various	Motorist Assist oper District Operations l	ations and staff in District 4. These funds will	be transferred to the	Engineering:	0	0	0	0	0
Route: Various	District Operations i	Juaget.		R/W:	0	0	0	0	0
Job No.: 4Q1947						1 = 46			
Length: 0.00	MPO: Y	F 1 A C	1.746 1 1 0	Construction:	0	1,746	0	0	
Fund Cat: Major Projects &	0 0	Fed: 0 State: 1	1,746 Local: 0	FFOS:	0	0	0	0	0
Sec Cat: Systems Operatio	Award 2011 Date:	Anticipated Fed Cat: State		Payments:	0	0	0	0	0
County: Various		tions at various locations in Jackson, Clay, and	d Platte counties. \$2.361	Engineering:	0	1	0	0	0
Route: Various	million funded by K	001.		R/W:	0	0	0	0	0
Job No.: 4Q1948	MDO W					7.220	•	•	
Length: 0.00	MPO: Y	AC-State: 4,868 S	tota: 1 Local: 2 261	Construction:	0	7,229	0	0	0
Fund Cat: Major Projects &	0 0	AC-State: 4,868 S	tate: 1 Local: 2,361 Federal	FFOS:	0	2,361	0	0	0
Sec Cat: Systems Operatio	Award 2011 Date:	Anticipated Fed Cat: S.T.P.	Oversight Oversight	Payments:	0	0	0	0	0
County: Various	Motorist Assist oper District Operations l	ations and staff in District 4. These funds will	be transferred to the	Engineering:	0	0	0	0	0
Route: Various	District Operations i	ruuget.		R/W:	0	0	0	0	0
Job No.: 4Q1992	MDO N				v			-	0
Length: 0.00	MPO: Y	End. 0 State.	1026 Lagal. A	Construction:	0	0	2,026	0	U
Fund Cat: Major Projects &	Award	Fed: 0 State: 2	2,026 Local: 0	FFOS:	0	0	0	0	0
Sec Cat: Systems Operatio	Date: 2012	Anticipated Fed Cat: State		Payments:	0	0	0	0	0

^{*} Subject to the approval of the Transportation Improvement Plan by the governing Metropolitan Planning Organization.





2217 St. Marys Blvd. P.O. Box 270

Jefferson City, MO 65102 Phone (573) 526-8058 Fax (573) 526-8052

Construction contigency applied to construction cost in the year the project is awarded. STATE FISCAL YEAR PROJECT BUDGETING Three percent inflation compounded annually is applied to right-of-way and construction costs in program years 2, 3, 4, and 5. 7/2009-7/2010-7/2011-7/2012-7/2013-No inflation is applied to the Funding From Other Sources (FFOS) or Payments. 6/2010 6/2011 6/2012 6/2013 6/2014 Engineering includes PE costs, CE costs and R/W incidentals. SFY 2012 ITS operations at various locations in Jackson, Clay, and Platte Counties. \$1.554 County: Various Engineering: 0 0 n million funded by KDOT. Route: Various R/W: 0 Job No.: 4Q1993 Length: **0.00** MPO: Y Construction: 3,931 AC-State: Fund Cat: Major Projects & Emerging Needs 2,377 State: 1 Local: 1,554 0 0 FFOS: 1,554 Federal Award Sec Cat: Systems Operations 2012 Anticipated Fed Cat: S.T.P. Payments: 0 Oversight Date: Motorist Assist operations and staff in District 4. These funds will be transferred to the County: Various Engineering: 0 0 0 0 **District Operations budget.** Route: Various R/W: 0 Job No.: 4Q2239 Length: 0.00 MPO: Y Construction: 0 0 0 1,737 Fund Cat: Major Projects & Emerging Needs 1,737 O Fed: **0** State: Local: FFOS: 0 0 0 Award Sec Cat: Systems Operations 2013 Anticipated Fed Cat: State 0 0 Payments: 0 Date: SFY 2013 ITS operations at various locations in Jackson, Platte, and Clay Counties, \$1,659 County: Various 0 0 0 1 Engineering: million funded by KDOT. Route: Various R/W: 0 Job No.: 4O2242 Length: **0.00** MPO: Y Construction: 4,316 Fund Cat: Major Projects & Emerging Needs AC-State: 2,657 State: 1 Local: 1,659 0 0 FFOS: 1,659 Federal Award Sec Cat: Systems Operations 2013 Anticipated Fed Cat: S.T.P. 0 Date: Oversight Payments: Motorist assist operations and staff in District 4 for SFY 2014. These funds will be County: Various 0 112 Engineering: 0 0 transferred to the District Operations budget. Various Route: R/W: 0 Job No.: 4Q2268 Construction: 0 0 0 1,844 Length: **0.00** MPO: Y Fund Cat: Major Projects & Emerging Needs Fed: 0 State: 1,956 Local: 0 FFOS: 0 0 0 Award Sec Cat: Systems Operations N/A Anticipated Fed Cat: State 0 0 Payments: 0 0 Date: SFY 2014 ITS operations at various locations in Jackson, Platte, Clay and Cass Counties, County: Various 278 0 0 Engineering: \$1.710 million funded from KDOT. Route: Various R/W: 0 Job No.: 4Q2269 Length: **0.00** MPO: Y Construction: 4,558 Fund Cat: Major Projects & Emerging Needs AC-State: 2.848 State: 278 Local: 1.710 FFOS: 0 O 0 0 1,710 Federal Award Sec Cat: Systems Operations 2014 Anticipated Fed Cat: S.T.P. O Date: Oversight Payments:

^{*} Subject to the approval of the Transportation Improvement Plan by the governing Metropolitan Planning Organization.



Transportation Planning

2217 St. Marys Blvd.

P.O. Box 270

Jefferson City, MO 65102 Phone (573) 526-8058 Fax (573) 526-8052

					_		**	ione (575) 520-0	350 Tax (575) 52	30-0052
Construction contigency applied to construction cost		•				STATE F	ISCAL YE	AR PROJE	CT BUDGI	ETING
Three percent inflation compounded annually is app No inflation is applied to the Funding From Other So			on costs in prog	ram years 2, 5, 4, and 5.		7/2009-	7/2010-	7/2011-	7/2012-	7/2013-
Engineering includes PE costs, CE costs and R/W inc	` ,	aymenes.				6/2010	6/2011	6/2012	6/2013	6/2014
					FFOS:	94,110	12,973	6,554	3,662	1,710
					Total R/W:	4,593	917	0	0	0
					Total Construction:	165,974	70,761	44,075	22,597	6,402
					Paybacks:	0	0	0	0_	0
					Sub-Total:	170,567	71,678	44,075	22,597	6,402
AC-State	Fed	State	Local	•	Total Engineering:	20,277	5,485	3,346	1,525	390
162,215	96,961	65,636	21,530		Grand Total:	190,844	77,163	47,421	24,122	6,792

Jun-26-2009 Section 4 - 25 District 4 TMA Dollars in Thousands

^{*} Subject to the approval of the Transportation Improvement Plan by the governing Metropolitan Planning Organization.

PAYMENT PROJECTS



District 4 MoDOT's Kansas City Area

Mid-America Regional Council

(Note: The Following MoDOT projects are located inside of the Kansas City metropolitan planning area boundary)





2217 St. Marys Blvd. P.O. Box 270

Jefferson City, MO 65102

Phone (573) 526-8058 Fax (573) 526-8052 Construction contigency applied to construction cost in the year the project is awarded. STATE FISCAL YEAR PROJECT BUDGETING Three percent inflation compounded annually is applied to right-of-way and construction costs in program years 2, 3, 4, and 5. 7/2009-7/2010-7/2011-7/2012-7/2013-No inflation is applied to the Funding From Other Sources (FFOS) or Payments. 6/2010 6/2011 6/2012 6/2013 6/2014 Engineering includes PE costs, CE costs and R/W incidentals. Improvement of the existing corridor from I-35 to Rte. 210. This project represents County: Clay Engineering: 0 payment to the City of Kansas City to assume ownership and to make improvements to this Route: MO 269 route. Amendment 3 new major project. R/W: Job No.: 4P1601 Construction: Length: 1.76 Fund Cat: Amendment 3 0 State: 20,000 Local: 0 0 0 FFOS: Anticipated Fed Cat: State Sec Cat: System Expansion Payments: 20,000 0 Date: Payment to the City of Kansas City for improvements to the North Oak Corridor. County: Clay Engineering: 0 0 0 0 SAFETEA-LU earmark \$400,000. Route: MO 283 R/W: Job No.: 4P2282 Length: 2.23 MPO: Y Construction: 0 0 0 Fund Cat: Taking Care Of System AC-State: 80 Local: 0 **320** State: FFOS: 400 0 Award Sec Cat: Systems Operations N/A Anticipated Fed Cat: Earmark 0 Payments: 400 0 0 Date: Payment to the City of Liberty to construct Flintlock Rd. Connection over I-35 at Hughes County: Clay 25 0 0 0 Engineering: Rd. and Liberty Dr. to 76th Street. Non-state project with funds for plan completion, RW IS 35 Route: acquisition & CN cost. Two SAFETEA-LU earmarks up to \$19.2 million. R/W: Job No.: 4I1690 Length: 1.09 MPO: Y Construction: Fund Cat: Major Projects & Emerging Needs AC-State: 13,824 State: 3,481 Local: 0 0 0 O FFOS: Federal Award Sec Cat: System Expansion N/A Anticipated Fed Cat: Earmark 17,280 Date: Oversight Payments: Payment to City of Raytown for access management study from I-435 to I-470. County: Jackson 0 Engineering: 61 0 MO 350 Route: R/W: Job No.: 4P2250 Construction: 0 0 0 Length: 2.54 MPO: Y Fund Cat: Major Projects & Emerging Needs AC-State: **640** State: **221** Local: FFOS: 0 0 0 Award Sec Cat: System Expansion N/A Anticipated Fed Cat: Earmark 0 Payments: 800 0 0 Date: Improve intersection at Colbern Road, Let by the City of Blue Springs, These funds County: Jackson 0 0 Engineering: 48 represent MoDOT's share of the project and is the remainder of funds not expended in Route: MO 7 project 4P1479. R/W: 0 Job No.: 4S1752 Construction: Length: 0.51 MPO: Y Fund Cat: Major Projects & Emerging Needs Fed: 0 State: Local: FFOS: O 0 0 Award Sec Cat: System Expansion N/A Anticipated Fed Cat: State 621 Payments:

Date:

^{*} Subject to the approval of the Transportation Improvement Plan by the governing Metropolitan Planning Organization.





2217 St. Marys Blvd. P.O. Box 270

Jefferson City, MO 65102

Phone (573) 526-8058 Fax (573) 526-8052 Construction contigency applied to construction cost in the year the project is awarded. STATE FISCAL YEAR PROJECT BUDGETING Three percent inflation compounded annually is applied to right-of-way and construction costs in program years 2, 3, 4, and 5. 7/2009-7/2010-7/2011-7/2012-7/2013-No inflation is applied to the Funding From Other Sources (FFOS) or Payments. 6/2010 6/2011 6/2012 6/2013 6/2014 Engineering includes PE costs, CE costs and R/W incidentals. Replace bridge over Brush Creek. To be awarded by Kansas City. State ARRA funds-County: Jackson Engineering: 0 \$5M, MARC ARRA funds-\$8M, Kansas City funds-\$12,206M. Total cost-\$25,206M, cost CST TROOST AVE show reflects MoDOT and MARC's share. *Economic Recovery Project* R/W: Job No.: 400048 Length: 0.14 MPO: Y Construction: Fund Cat: Taking Care Of System Fed: 0 0 FFOS: 13,000 Award Federal Sec Cat: Rehab And Reconst N/A Anticipated Fed Cat: S.T.P. Payments: 13,000 0 Oversight Date: Payment to the Mid-America Regional Council (MARC) for SmartPort ITS in Jackson County: Jackson Engineering: 0 0 0 County. SAFETEA-LU federal project authorized at \$4 million. MoDOT's contribution Route: Various toward this project is capped at the obligation limitation of the federal funds. R/W: Job No.: 401941 Length: 0.00 MPO: Y Construction: 0 0 Fund Cat: Major Projects & Emerging Needs Fed: **0** State: 2,100 Local: 0 FFOS: 0 0 Award Sec Cat: Systems Operations N/A Anticipated Fed Cat: State 0 Payments: 2,100 0 Date: Payback for Safe and Sound bridges for urban District 4. Funding for right of way in 2009 County: Various 0 0 0 0 Engineering: from contractor. Route: Various R/W: Job No.: 5B0800S Length: **0.00** Construction: MPO: Y Fund Cat: Taking Care Of System 9.738 2,434 0 Fed: State: Local: 0 FFOS: Award Sec Cat: Rehab And Reconst N/A Anticipated Fed Cat: Bridge 3,043 3,043 3.043 3.043 Date: Payments: FFOS: 13,400 Total R/W: Total Construction: 0 0 0 Paybacks: 34,201 23,043 3,043 3.043 3,043 34,201 23,043 3,043 Sub-Total: 3,043 3,043 134 AC-State Total Engineering: Fed State Local 28,985 Grand Total: 34,335 23,043 3,043 3,043 3,043

22,738

14,784

^{*} Subject to the approval of the Transportation Improvement Plan by the governing Metropolitan Planning Organization.





2217 St. Marys Blvd.

P.O. Box 270

Jefferson City, MO 65102

Phone (573) 526-8058 Fax (573) 526-8052

Construction contigency applied to construction cost in the year the project is awarded. Three percent inflation compounded annually is applied to right-of-way and construction costs in program years 2, 3, 4, and 5.	STATE FI	ISCAL YE		ETING	
No inflation is applied to the Funding From Other Sources (FFOS) or Payments.	7/2009-	7/2010-			7/2013-
Engineering includes PE costs, CE costs and R/W incidentals.	6/2010	6/2011	6/2012	6/2013	6/2014

District 4				FFOS:	107,510	12,973	6,554	3,662	1,710
TMA				Total R/W:	4,593	917	0	0	0
1				Total Construction:	165,974	70,761	44,075	22,597	6,402
			_	Paybacks:	34,201	23,043	3,043	3,043	3,043
				Sub-Total:	204,768	94,721	47,118	25,640	9,445
	Fed	State	Local	Total Engineering:	20,411	5,485	3,346	1,525	390
	296,698	94,621	21,530	Grand Total:	225,179	100,206	50,464	27,165	9,835

Dollars in Thousands

^{*} Subject to the approval of the Transportation Improvement Plan by the governing Metropolitan Planning Organization. Jun-26-2009 District 4



District 5 *MoDOT's Central District*





2217 St. Marys Blvd.

P.O. Box 270

7/2012-

Jefferson City, MO 65102 Phone (573) 526-8058 Fax (573) 526-8052

7/2011-

7/2010-

Construction contigency applied to construction cost in the year the project is awarded. STATE FISCAL YEAR PROJECT BUDGETING Three percent inflation compounded annually is applied to right-of-way and construction costs in program years 2, 3, 4, and 5. No inflation is applied to the Funding From Other Sources (FFOS) or Payments.

Engineering includes PE costs, CE co	g From Other Sources (FFOS) or Payments. osts and R/W incidentals.		6/2010	6/2011	6/2012	6/2013	6/2014
County: Benton	Pavement and shoulder improvements from Rte. 65 to Rte. W.	Engineering:	191	0	0	0	0
Route: MO 52		R/W:	10	0	0	0	0
Job No.: 5P0922				· ·	U	v	Ů
Length: 11.20	MPO: N	Construction:	2,742	0	0	0	0
Fund Cat: Taking Care Of System	AC-State: 2,194 State: 749 Local: 0	FFOS:	0	0	0	0	0
Sec Cat: Rehab And Reconst	Award Fall 09 Anticipated Fed Cat: S.T.P.	Payments:	0	0	0	0	0
County: Benton	Grading, drainage, paving and right of way acquisition from south of Rte. 52 (Cole Camp Junction) to 0.3 mile north of Lincoln. Amendment 3 new major project.	Engineering:	395	0	0	0	0
Route: US 65 Job No.: 5P0892	Smoother Safer Sooner	R/W:	185	0	0	0	0
Length: 3.90	MPO: N	Construction:	5,714	0	0	0	0
Fund Cat: Amendment 3	AC-State: 4,571 State: 1,723 Local: 0	FFOS:	0	0	0	0	0
Sec Cat: System Expansion	Award Spring 10 Anticipated Fed Cat: N.H.S.	Payments:	0	0	0	0	0
County: Benton	Grading, bridge, drainage, paving and right of way acquisition from 0.6 mile south of Lincoln near Rte. H to Warsaw. Amendment 3 new major project.	Engineering:	1,213	0	0	0	0
Route: US 65 Job No.: 5P0892B	Smoother Safer Sooner	R/W:	0	0	0	0	0
Length: 9.40	MPO: N	Construction:	18,654	0	0	0	0
Fund Cat: Amendment 3	AC-State: 15,893 State: 3,974 Local: 0	FFOS:	0	0	0	0	0
Sec Cat: System Expansion	Award Spring 10 Anticipated Fed Cat: N.H.S. Date:	Payments:	0	0	0	0	0
County: Benton	Grading, drainage, paving and right of way acquisition from 0.3 mile north of Lincoln to 0.6 mile south of Lincoln near Rte. H. Amendment 3 new major project.	Engineering:	377	0	0	0	0
Route: US 65 Job No.: 5P0892C	Smoother Safer Sooner	R/W:	0	0	0	0	0
Length: 1.94	MPO: N	Construction:	5,248	0	0	0	0
Fund Cat: Amendment 3	AC-State: 4,198 State: 1,427 Local: 0	FFOS:	0	0	0	0	0
Sec Cat: System Expansion	Award Date: Summer 09 Anticipated Fed Cat: N.H.S.	Payments:	0	0	0	0	0
County: Benton	Demolition of various structures from south of the Rte. 52 (Cole Camp Jct.) to Warsaw. Project does not include demolition within the City of Lincoln. Amendment 3 new major	Engineering:	13	0	0	0	0
Route: US 65 Job No.: 5P0892D	project.	R/W:	0	0	0	0	0
Length: 14.00	MPO: N	Construction:	122	0	0	0	0
Fund Cat: Amendment 3	AC-State: 98 State: 37 Local: 0	FFOS:	0	0	0	0	0
Sec Cat: System Expansion	Award Fall 09 Anticipated Fed Cat: N.H.S.	Payments:	0	0	0	0	0

^{*} Subject to the approval of the Transportation Improvement Plan by the governing Metropolitan Planning Organization.





2217 St. Marys Blvd. P.O. Box 270

Jefferson City, MO 65102 Phone (573) 526-8058 Fax (573) 526-8052

Construction contigency applied to construction cost in the year the project is awarded. Three percent inflation compounded annually is applied to right-of-way and construction costs in program years 2, 3, 4, and 5.		STATE FI	ISCAL YEA	AR PROJE	CT BUDGI	ETING
No inflation is applied to the Funding From Other Sources (FFOS) or Payments.		7/2009-	7/2010-	7/2011-	7/2012-	7/2013-
Engineering includes PE costs, CE costs and R/W incidentals.		6/2010	6/2011	6/2012	6/2013	6/2014
County: Benton Bridge painting over Osage River south of Warsaw. Project involves bridge A3021.	Engineering:	1	1	61	0	0
Route: US 65	R/W:	0	0	0	0	0
Job No.: 5P0904		Ů	-	ŭ	ŭ	
Length: 0.20 MPO: N	Construction:	0	0	825	0	0
Fund Cat: Statewide Interstate And Major Bridge AC-State: 660 State: 228 Local: 0	FFOS:	0	0	0	0	0
Sec Cat: Preventative Maint Award Date: Anticipated Fed Cat: N.H.S.	Payments:	0	0	0	0	(
County: Benton Pavement improvements from 0.25 mile south of Rte. MM to the Hickory County line.	Engineering:	40	249	0	0	0
Route: US 65	R/W:	0	0	0	0	0
Job No.: 5P0960				Ü	ŭ	U
Length: 9.38 MPO: N	Construction:	0	3,693	0	0	0
Fund Cat: Taking Care Of System AC-State: 2,954 State: 1,028 Local: 0	FFOS:	0	0	0	0	0
Sec Cat: Rehab And Reconst Award Date: Fall 10 Anticipated Fed Cat: N.H.S.	Payments:	0	0	0	0	0
County: Benton Bridge painting over Truman Lake. Project involves bridge A3464.	Engineering:	2	2	150	0	0
Route: MO 7	R/W:	0	0	0	0	0
Job No.: 5P0903	Construction:	0	0	2 242	0	0
Length: 1.00 MPO: N Fund Cat: Statewide Interstate And Major Bridge AC-State: 1,794 State: 603 Local: 0		U	U	2,243		U
Award	FFOS:	0	0	0	0	0
Sec Cat: Preventative Maint Date: Anticipated Fed Cat: S.T.P.	Payments:	0	0	0	0	0
County: Benton Bridge painting over Truman Lake. Project involves bridge A3465.	Engineering:	1	1	87	0	0
Route: MO 7	R/W:	0	0	0	0	C
Job No.: 5P0918				1 222		
Length: 0.40 MPO: N	Construction:	0	0	1,233	0	0
Fund Cat: Statewide Interstate And Major Bridge AC-State: 986 State: 336 Local: 0	FFOS:	0	0	0	0	0
Sec Cat: Preventative Maint Award Date: Anticipated Fed Cat: S.T.P.	Payments:	0	0	0	0	0
County: Boone Bridge rehabilitation on Rte. 124 over Perche Creek and Rte. NN over Perche Creek.	Engineering:	154	0	0	0	0
Route: MO 124 Funded by GARVEE. Project involves bridges L0200 and R0023. Part of the Safe and Sound program.	R/W:	0	0	0	0	n
Job No.: 5B0801J		Ü	-	ŭ		U
Length: 0.08 MPO: N	Construction:	1,046	0	0	0	(
Fund Cat: Taking Care Of System AC-State: 837 State: 363 Local: 0	FFOS:	1,046	0	0	0	0
Sec Cat: Rehab And Reconst Award Date: Winter 10 Anticipated Fed Cat: Bridge S A F E & S O U N D	Payments:	0	0	0	0	0

^{*} Subject to the approval of the Transportation Improvement Plan by the governing Metropolitan Planning Organization.





2217 St. Marys Blvd.

P.O. Box 270

Jefferson City, MO 65102

Phone (573) 526-8058 Fax (573) 526-8052 Construction contigency applied to construction cost in the year the project is awarded. STATE FISCAL YEAR PROJECT BUDGETING Three percent inflation compounded annually is applied to right-of-way and construction costs in program years 2, 3, 4, and 5. 7/2009-7/2010-7/2011-7/2012-7/2013-No inflation is applied to the Funding From Other Sources (FFOS) or Payments. 6/2010 6/2011 6/2012 6/2013 6/2014 Engineering includes PE costs, CE costs and R/W incidentals. Bridge rehabilitation on Rte. 40 over I-70. Funded by GARVEE. Project involves bridge County: Boone Engineering: 139 A0172. Part of the Safe and Sound program. Route: US 40 R/W: 0 Job No.: 5B0801I MPO: Y Construction: 945 0 Length: **0.06** AC-State: Fund Cat: Taking Care Of System **756** State: 328 0 0 FFOS: 945 Federal F Award Sec Cat: Rehab And Reconst Anticipated Fed Cat: Bridge Winter 10 Payments: 0 Oversight | | | | | Date: Build a railroad bridge over Rte. 63 north of Rte. B in Columbia. *Economic Recovery County: Boone Engineering: 467 0 0 Project* Route: US 63 R/W: Job No.: 5P0806 Length: **0.20** MPO: Y Construction: 8,000 0 Fund Cat: Safety FFOS: 0 8,000 Award Sec Cat: Safety Let by Others Anticipated Fed Cat: S.T.P. 0 Payments: Date: Install cable median barrier on two disconnected sections from I-70 in Boone County to County: Boone 232 0 0 0 Engineering: Rte. 54 in Callaway County. To be paid for with Section 154 (Open Container Transfer) Route: US 63 funding. R/W: Job No.: 5P2149 Length: 24.60 Construction: 3,231 MPO: Y Fund Cat: Safety 2,908 555 0 Fed: State: Local: 0 O FFOS: 3,231 Award Winter 10 Anticipated Fed Cat: Safety Sec Cat: Safety Date: Payments: Pavement treatment on the westbound lanes from the Callaway County line to 1.0 mile east County: Boone 0 Engineering: 64 of Lake of the Woods interchange. IS 70 Route: R/W: Job No.: 5I2164B Construction: 0 658 0 Length: 4.74 MPO: Y Fund Cat: Statewide Interstate And Major Bridge AC-State: **592** State: **132** Local: FFOS: 0 0 0 Award Sec Cat: Rehab And Reconst 2012 Anticipated Fed Cat: I/M 0 0 Payments: 0 0 Date: Pavement improvements on westbound and eastbound lanes from Broadway to Rte. 63. County: Boone 99 0 0 Engineering: *Economic Recovery Project* Route: MO 740 R/W: 0 Job No.: 5P2170 Construction: 3,821 Length: **5.30** MPO: Y Fund Cat: Taking Care Of System FFOS: 0 0 3,821 Award Sec Cat: Thin Lift Overlay Summer 09 Anticipated Fed Cat: S.T.P. 0 Payments: Date:

^{*} Subject to the approval of the Transportation Improvement Plan by the governing Metropolitan Planning Organization.





2217 St. Marys Blvd. P.O. Box 270

Jefferson City, MO 65102

Phone (573) 526-8058 Fax (573) 526-8052 Construction contigency applied to construction cost in the year the project is awarded. STATE FISCAL YEAR PROJECT BUDGETING Three percent inflation compounded annually is applied to right-of-way and construction costs in program years 2, 3, 4, and 5. 7/2009-7/2010-7/2011-7/2012-7/2013-No inflation is applied to the Funding From Other Sources (FFOS) or Payments. 6/2010 6/2011 6/2012 6/2013 6/2014 Engineering includes PE costs, CE costs and R/W incidentals. Bridge rehabilitation on Sorrels Overpass Drive over I-70. Funded by GARVEE. Project County: Boone Engineering: 57 involves bridge A0491. Part of the Safe and Sound program. CRD SORRELS Route: OVERPASS DR R/W: 0 Job No.: 5B0801H Construction: 439 Length: **0.03** MPO: Y Fund Cat: Taking Care Of System AC-State: **351** State: 0 0 FFOS: 402 S Award 2013 Sec Cat: Rehab And Reconst Anticipated Fed Cat: Bridge Payments: 0 0 U N Date: On-call preventive maintenance and pavement repair from Rte. YY (Williamsburg exit) to County: Callaway Engineering: 28 0 0 0 Rte. T in Foristell. Route: IS 70 R/W: Job No.: 2I2162J Length: 42.44 MPO: Y Construction: 395 0 423 Fund Cat: Statewide Interstate And Major Bridge Fed: **0** State: Local: 0 FFOS: 0 0 Award Sec Cat: Preventative Maint Spring 10 Anticipated Fed Cat: State 0 Payments: 0 Date: Pavement improvements on westbound lanes from 0.3 miles east of Rte. 54 to Boone County: Callaway 1 1 150 0 Engineering: County line. Route: IS 70 R/W: 0 Job No.: 5I2168B Length: 11.70 MPO: N Construction: 1,537 Fund Cat: Statewide Interstate And Major Bridge AC-State: 1.383 State: 306 Local: 0 O FFOS: 0 Federal Award Sec Cat: Rehab And Reconst 2012 Anticipated Fed Cat: I/M Date: Oversight Payments: Bridge rehabilitation on Rte. 94 over Auxvasse Creek. Funded by GARVEE. Project County: Callaway 0 Engineering: 122 0 involves Bridge A0989. Part of the Safe and Sound program. MO 94 Route: R/W: Job No.: 5B0801M Construction: 0 860 0 Length: **0.05** MPO: N **688** State: Fund Cat: Taking Care Of System AC-State: FFOS: 0 835 0 0 Award Sec Cat: Rehab And Reconst 2011 Anticipated Fed Cat: Bridge 0 0 Payments: 0 0 Date: SOUND Bridge rehabilitation on Rte. Z over I-70. Funded by GARVEE. Project involves bridge County: Callaway 0 0 Engineering: 90 A0025. Part of the Safe and Sound program. Route: RT A R/W: 0 Job No.: 5B0801L Construction: Length: 0.04 MPO: N 617 Fund Cat: Taking Care Of System AC-State: **494** State: 213 FFOS: 0 0 617 AFE & Award S Sec Cat: Rehab And Reconst Winter 10 Anticipated Fed Cat: Bridge 0 Payments:

Date:

SOUND

^{*} Subject to the approval of the Transportation Improvement Plan by the governing Metropolitan Planning Organization.





2217 St. Marys Blvd.

P.O. Box 270

Jefferson City, MO 65102 Phone (573) 526-8058 Fax (573) 526-8052

Construction contigency applied to construction cost in the year the project is awarded.	STATE FISCAL YEAR PROJECT BUDGETING						
Three percent inflation compounded annually is applied to right-of-way and construction costs in program years 2, 3, 4, and 5. No inflation is applied to the Funding From Other Sources (FFOS) or Payments. Engineering includes PE costs, CE costs and R/W incidentals.		7/2009- 6/2010	7/2010- 6/2011	7/2011- 6/2012	7/2012- 6/2013	7/2013- 6/2014	
County: Callaway Widen to 3-lane to add capacity and improve safety in Holts Summit. *Economic Recovery	Б	02				0	
Route: RT OO Project*	Engineering:	92	0	0	0	U	
Job No.: 582171	R/W:	67	0	0	0	0	
Length: 0.84 MPO: Y	Construction:	826	0	0	0	0	
Length: 0.84 MPO: Y Fund Cat: Major Projects & Emerging Needs MPO: Y Fed: 826 State: 159 Local: 0	FFOS:	893	0	0	0	0	
Sec Cat: System Expansion Award Date: Winter 10 Anticipated Fed Cat: S.T.P.	Payments:	0	0	0	0	0	
County: Camden Paving for shared-four lane pavement on relocation from 1.1 miles south of new Rte. 54 /	Engineering:	955	0	0	0	0	
Route: MO 5 Ref. 5 interchange to 0.8 mile south of Laclede County line. Relates to 8P0902 and 5P0592A. Amendment 3 new major project.	R/W:	0	0	0	0	0	
Job No.: 5P0592F			•	· ·	•		
Length: 9.24 MPO: N	Construction:	13,774	0	0	0		
Fund Cat: Amendment 3 AC-State: 11,019 State: 3,710 Local: 0	FFOS:	0	0	0	0	0	
Sec Cat: System Expansion Award Date: Summer 09 Anticipated Fed Cat: N.H.S.	Payments:	0	0	0	0	0	
County: Camden Rehabilitate bridge for structural repairs, railing repair and painting of bridge over Lake of the Ozarks (Hurricane Deck). Project involves bridge K0961.	Engineering:	1	30	155	0	0	
Route: MOS	R/W:	0	0	0	0	0	
Job No.: 5P0905 Length: 0.43 MPO: N	Construction:	0	0	2,237	0	0	
Fund Cat: Statewide Interstate And Major Bridge AC-State: 1,790 State: 633 Local: 0							
Award	FFOS:	0	0	0	0	0	
See Cat: Preventative Maint Date: 2012 Anticipated Fed Cat: N.H.S. Oversight	Payments:	0	0	0	0	0	
County: Camden Pavement treatment from Rte.7, just south of Camdenton, to 0.7 mile south of Laclede Co.	Engineering:	2	55	0	0	0	
Route: MO 5 including Rte. P. Project to be completed for relinquishment of existing routes to Camden County.	R/W:	0	0	0	0	0	
Job No.: 5P0914	Construction:	0	806	0	0	0	
Length: 8.80 MPO: N Fund Cat: Taking Care Of System AC-State: 645 State: 218 Local: 0							
Award	FFOS:	0	0	0	0	0	
Sec Cat: Thin Lift Overlay Date: Fall 10 Anticipated Fed Cat: N.H.S.	Payments:	0	0	0	0	0	
County: Camden Widen to three lanes through Sunrise Beach. *Economic Recovery Project*	Engineering:	66	0	0	0	0	
Route: MO 5	R/W:	0	0	0	0	0	
Job No.: 5P2159		020	Δ.	0		0	
Length: 0.90 MPO: N Fund Cat: Major Projects & Emerging Needs Fed: 838 State: 66 Local: 0	Construction:	838	0	0	0		
Award	FFOS:	838	0	0	0	0	
Sec Cat: System Expansion Summer 09 Anticipated Fed Cat: S.T.P.	Payments:	0	0	0	0	0	

^{*} Subject to the approval of the Transportation Improvement Plan by the governing Metropolitan Planning Organization.





2217 St. Marys Blvd.

P.O. Box 270

Jefferson City, MO 65102 Phone (573) 526-8058 Fax (573) 526-8052

Construction contigency applied to construction cost in the year the project is awarded. STATE FISCAL YEAR PROJECT BUDGETING Three percent inflation compounded annually is applied to right-of-way and construction costs in program years 2, 3, 4, and 5. 7/2009-7/2010-7/2011-7/2012-7/2013-No inflation is applied to the Funding From Other Sources (FFOS) or Payments. 6/2010 6/2011 6/2012 6/2013 6/2014 Engineering includes PE costs, CE costs and R/W incidentals. Grading, bridges and drainage for four-lane pavement and interchanges on relocation from County: Camden Engineering: 1.340 Nichols Road to Rte. KK and paying from Grand Glaize to 1.3 miles west of Rte. KK. Route: US 54 Relates to 5P0347A. Amendment 3 new major project. R/W: Job No.: 5P0347G Construction: 22,028 Length: **0.58** MPO: N Fund Cat: Amendment 3 AC-State: 18.694 State: 4.674 Local: 0 0 0 FFOS: 0 Sec Cat: System Expansion Anticipated Fed Cat: N.H.S. Payments: 0 Date: Intersection improvements at Rte. V and Lake Road 54-68. County: Camden Engineering: 46 80 0 0 Route: **US 54** R/W: 125 Job No.: 5P0932 Length: 0.34 MPO: N Construction: 0 1,057 951 Fund Cat: Safety Fed: State: 357 Local: 0 0 FFOS: Award Sec Cat: Safety Summer 10 Anticipated Fed Cat: Safety Payments: 0 0 Date: Shoreline stabilization 0.2 miles north of Rte. D at the Lake of the Ozarks in Ha Ha Tonka County: Camden 7 0 0 0 Engineering: State Park. This project provides compensation for shoreline impacts at the Lake of the RT D Route: Ozarks and jurisdictional pond impacts associated with 5P0347A, B, E and G. R/W: Job No.: 5P0347H Construction: 71 Length: **0.50** MPO: N Fund Cat: Amendment 3 AC-State: 57 State: 21 Local: 0 O FFOS: 0 Award Anticipated Fed Cat: S.T.P. Sec Cat: System Expansion Date: Payments: Modify low water crossing over the Little Niangua River at Bannister Ford, northwest of County: Camden Engineering: 28 0 0 Route N, near Macks Creek. For stream mitigation of Rte. 67 corridor in Madison, Wayne, CRD KNOB HOLLOW RI Route: and Butler Counties. Funded by District 10. Amendment 3 new major project. R/W: Job No.: 0P0931G MPO: N Construction: 332 0 0 Length: 2.00 **266** State: Fund Cat: Amendment 3 AC-State: 94 Local: FFOS: 0 0 0 Award Sec Cat: System Expansion Summer 09 Anticipated Fed Cat: S.T.P. Payments: 0 0 0 0 Date: Geometric improvements at Rte. 179 interchange in Jefferson City. *Economic Recovery County: Cole 0 0 Engineering: 456 Project* Route: US 50 R/W: 0 Job No.: 5P0819 6,500 Length: **0.30** MPO: Y Construction: Fund Cat: Major Projects & Emerging Needs FFOS: 0 O 6,500 Award Sec Cat: System Expansion Winter 10 Anticipated Fed Cat: S.T.P. Payments: Date:

^{*} Subject to the approval of the Transportation Improvement Plan by the governing Metropolitan Planning Organization.





2217 St. Marys Blvd. P.O. Box 270

Jefferson City, MO 65102 Phone (573) 526-8058 Fax (573) 526-8052

Construction contigency applied to construction cost in the year the project is awarded. STATE FISCAL YEAR PROJECT BUDGETING Three percent inflation compounded annually is applied to right-of-way and construction costs in program years 2, 3, 4, and 5. 7/2009-7/2010-7/2011-7/2012-7/2013-No inflation is applied to the Funding From Other Sources (FFOS) or Payments. 6/2010 6/2011 6/2012 6/2013 6/2014 Engineering includes PE costs, CE costs and R/W incidentals. Structural repairs, deck repairs and painting for bridge over Osage River. Project involves County: Cole Engineering: 59 bridge K0656. Route: RT B R/W: 0 Job No.: 5S0902 Construction: 556 Length: 0.21 MPO: N Fund Cat: Statewide Interstate And Major Bridge State: 172 Local: 0 0 FFOS: 0 Award 2012 Sec Cat: Preventative Maint Anticipated Fed Cat: Bridge Payments: 0 Date: Bridge rehabilitation on Rte. T over Grays Creek in Cole County, Rte. M over Burris County: Cole Engineering: 1 1 203 Bridge in Miller County, and Rte. J over Brushy Creek in Morgan County. Funded by RT T Route: GARVEE. Project involves bridges A0774, N0799, and R0364. Part of the Safe and Sound R/W: Job No.: 5B0801K Construction: 0 0 1,449 Length: 0.01 MPO: Y Fund Cat: Taking Care Of System AC-State: 1.159 State: FFOS: 0 0 1,326 AFE S Award 2013 Anticipated Fed Cat: Bridge Sec Cat: Rehab And Reconst 0 0 0 U N Payments: 0 0 Date: On-call preventive maintenance and pavement repair from Rte. F near Oak Grove to Rte. County: Cooper 28 0 0 0 Engineering: K in Cooper County. Route: IS 70 R/W: Job No.: 2I2162H Construction: 395 Length: **61.75** MPO: Y Fund Cat: Statewide Interstate And Major Bridge Fed: 0 State: 423 Local: 0 O FFOS: 0 Award Sec Cat: Preventative Maint Anticipated Fed Cat: State Spring 10 Date: Payments: On-call preventive maintenance and pavement repair from Rte. K to Rte. YY County: Cooper 0 Engineering: 28 0 (Williamsburg exit) in Callaway County. Route: IS 70 R/W: Job No.: 2I2162I Construction: 395 0 0 Length: 71.41 MPO: Y Fund Cat: Statewide Interstate And Major Bridge Fed: 0 State: 423 Local: FFOS: 0 0 0 Award Sec Cat: Preventative Maint Spring 10 Anticipated Fed Cat: State 0 Payments: 0 0 0 Date: Capacity improvements to add bridges and pave four lanes on Osage Beach Expressway County: Miller 0 0 Engineering: 379 from the Osage River Bridge to just east of Bus. 54. Relates to 5P0648C. Amendment 3 Route: US 54 new major project. R/W: 0 Job No.: 5P0648D Construction: 5,372 Length: 1.05 Fund Cat: Amendment 3 AC-State: **4,298** State: **1,453** Local: **0** FFOS: 0 0 O Sec Cat: System Expansion Fall 09 Anticipated Fed Cat: N.H.S. Payments: Date:

^{*} Subject to the approval of the Transportation Improvement Plan by the governing Metropolitan Planning Organization.





2217 St. Marys Blvd.

P.O. Box 270

Jefferson City, MO 65102 Phone (573) 526-8058 Fax (573) 526-8052

Construction contigency applied to construction cost in the year the project is awarded.	STATE	FISCAL YE	AR PROJE	CT RUDGI	ETING
Three percent inflation compounded annually is applied to right-of-way and construction costs in program years 2, 3, 4, and 5. No inflation is applied to the Funding From Other Sources (FFOS) or Payments.	7/2009- 6/2010	7/2010- 6/2011	7/2011- 6/2012	7/2012- 6/2013	7/2013- 6/2014
Engineering includes PE costs, CE costs and R/W incidentals. County: Miller Pavement improvements on the eastbound lanes from Bus. 54 near Eldon east to the Cole					0/2011
County: Miller Pavement improvements on the eastbound lanes from Bus. 54 near Eldon east to the Cole Enginee Route: US 54 County line. Enginee	ing: 40	245	0	0	0
Job No.: 5P0962	/W: 0	0	0	0	0
Length: 8.05 MPO: N Construc	ion: 0	3,574	0	0	0
Fund Cot: Talking Care Of System	OS: 0	0	0	0	
See Cat: Rehab And Reconst Award Date: Fall 10 Anticipated Fed Cat: N.H.S. Paym		0	0	0	0
County: Moniteau Pavement improvements from Rte. 87 in California to Kaylor Bridge Road at St. Martins Enginee	ing: 10	121	0	0	0
Route: US 50 including Rte. PP. Project to be completed for relinquishment of existing route to City of California, Moniteau and Cole counties.	/W: 0	0	0	0	ا
Job No.: 5P0912			-		Ů
Length: 12.84 MPO: Y	ion: 0	1,792	0	0	0
DRIGHTEN	OS: 0	0	0	0	0
See Cat: Thin Lift Overlay Award Date: Summer 10 Anticipated Fed Cat: N.H.S. Paym	ents: 0	0	0	0	0
County: Moniteau Pavement improvements from the east city limit of Tipton to the concrete pavement section Enginee 1.0 mile west of Syracuse.	ing: 51	268	0	0	0
Route. US 30	/W: 0	0	0	0	0
Job No.: 570961	ion: 0	3,953	0	0	0
Fund Cat: Taking Care Of System AC State: 3.162 State: 1.110 Local: 0					
Award	OS: 0	0	0	0	0
Sec Cat: Rehab And Reconst Date: Fall 10 Anticipated Fed Cat: N.H.S. Paym	ents: 0	0	0	0	0
County: Morgan Pavement improvements from 1.0 mile west of Syracuse to 0.8 mile east of Rte. TT. Enginee	ing: 78	485	0	0	0
Route: US 50 Includes pavement improvements to the concrete section west of Syracuse.	/W: 0	0	0	0	0
Job No.: 570916			0	•	
Length: 15.30 MPO: N Construct AC State: 5.7(A State: 2.004 Leads 0)	ion: 0	7,205	0	0	0
DINGHIEN	OS: 0	0	0	0	0
See Cat: Thin Lift Overlay Award Date: Anticipated Fed Cat: N.H.S. Paym	ents: 0	0	0	0	0
County: Morgan Pavement and shoulder improvements from Rte. W in Benton County to Rte. C junction, Enginee 2.0 mile east of Versailles.	ing: 297	0	0	0	0
Route: MO 52	/W: 0	0	0	0	0
Job No.: 5P0925		0	0	0	0
AC State: 2.422 State: 1.152 Level: 0					
Award	OS: 0	0	0	0	0
Sec Cat: Rehab And Reconst Date: Fall 09 Anticipated Fed Cat: S.T.P.	ents: 0	0	0	0	0

^{*} Subject to the approval of the Transportation Improvement Plan by the governing Metropolitan Planning Organization.

Jun-26-2009 Section 4 - 8 District 5 Dollars in Thousands





2217 St. Marys Blvd. P.O. Box 270

Jefferson City, MO 65102

Phone (573) 526-8058 Fax (573) 526-8052 Construction contigency applied to construction cost in the year the project is awarded. STATE FISCAL YEAR PROJECT BUDGETING Three percent inflation compounded annually is applied to right-of-way and construction costs in program years 2, 3, 4, and 5. 7/2009-7/2010-7/2011-7/2012-7/2013-No inflation is applied to the Funding From Other Sources (FFOS) or Payments. 6/2010 6/2011 6/2012 6/2013 6/2014 Engineering includes PE costs, CE costs and R/W incidentals. Bridge rehabilitation on Rte. D over Richland Creek. Funded by GARVEE. Project County: Morgan Engineering: 68 involves bridge A1866. Part of the Safe and Sound program. Route: RT D R/W: 0 Job No.: 5B0801N Construction: 459 Length: **0.03** MPO: N Fund Cat: Taking Care Of System AC-State: **367** State: 0 0 FFOS: 459 Award S Sec Cat: Rehab And Reconst Spring 10 Anticipated Fed Cat: Bridge Payments: 0 Date: SOUN Grading, bridges, paving and right of way acquisition for four-lane roadway from Rte. 63 County: Osage Engineering: 650 650 469 2,175 junction to County Road 604 west of Linn. Amendment 3 new major project. Route: US 50 R/W: 0 4,996 Job No.: 5P0951B Length: **6.63** MPO: N Construction: 0 34,709 AC-State: Fund Cat: Amendment 3 **30,922** State: **12,727** Local: **0** FFOS: 0 0 0 Sec Cat: System Expansion 2013 Anticipated Fed Cat: N.H.S. 0 0 Payments: 0 Date: Bridge rehabilitation, on Rte, 65 over Heaths Creek and Cedar Creek, Project funded by County: Pettis 397 0 0 0 Engineering: GARVEE. Project involves bridges A2294 & A0812 (twin bridges) and A0811. Part of the Route: US 65 Safe and Sound program. R/W: Job No.: 5B0801O Construction: 2,695 Length: 0.04 MPO: N Fund Cat: Taking Care Of System AC-State: State: 2,156 0 O FFOS: 2,695 A F Award Sec Cat: Rehab And Reconst Fall 09 Anticipated Fed Cat: Bridge Date: SOUN Payments: Pavement improvements on southbound lanes from Rte. B in Sedalia to Rte. 52 north County: Pettis 0 Engineering: 25 162 junction. US 65 Route: R/W: 0 Job No.: 5P0967 Construction: 0 2,362 0 0 Length: 10.40 MPO: N Fund Cat: Taking Care Of System AC-State: 1,890 State: **659** Local: FFOS: 0 0 0 Award Sec Cat: Rehab And Reconst Fall 10 Anticipated Fed Cat: N.H.S. 0 0 Payments: 0 0 Date: Pavement improvements on the northbound lanes from the Rte. 52 north junction at the County: Pettis 7 98 0 0 Engineering: Benton County line to Rte. B in Sedalia. Route: US 65 R/W: 0 Job No.: 5P0968 Construction: 1,395 Length: 8.86 MPO: N Fund Cat: Taking Care Of System AC-State: **1,116** State: **384** Local: FFOS: 0 O 0 0 Award Sec Cat: Rehab And Reconst Fall 10 Anticipated Fed Cat: N.H.S.

Date:

Payments:

^{*} Subject to the approval of the Transportation Improvement Plan by the governing Metropolitan Planning Organization.





2217 St. Marys Blvd.

P.O. Box 270 Jefferson City, MO 65102 Phone (573) 526-8058 Fax (573) 526-8052

Construction contigency applied to construction cost in the year the project is awarded. Three percent inflation compounded annually is applied to right-of-way and construction costs in program years 2, 3, 4, and 5.			STATE FISCAL YEAR PROJECT BUDGETING							
No inflation is applied to the Funding From Other Sources (FFOS) or Payments. Engineering includes PE costs, CE costs and R/W incidentals.					7/2009- 6/2010	7/2010- 6/2011	7/2011- 6/2012	7/2012- 6/2013	7/2013- 6/2014	
County: Pettis	Intersection	Intersection improvements at Winchester Road in Sedalia. *Economic Recovery Project* Engineering:				32	0	0	0	0
Route: RT Y					R/W:	0	0	0	0	0
Job No.: 5S2178			_			-	-			ď
Length: 0.30	MPO: N		===Rea	dyto Go!	Construction:	400	0	0	0	0
Fund Cat: Safety			Fed: 400 State:	32 Local: 0	FFOS:	400	0	0	0	0
Sec Cat: Safety	Award Date:	Fall 09	Anticipated Fed Cat: S.T.P.		Payments:	0	0	0	0	0
County: Various	Annual re Area.	surfacing of v	arious minor routes across the district in the Co	entral Missouri	Engineering:	1	1	43	0	0
Route: Various	Aica.				R/W:	0	0	0	0	0
Job No.: 5L1200	MDO N				Construction:	0	0	5,305	0	١
Length: 0.00	MPO: N		Fed: 0 State: 5,350	Local: 0	-	U		5,305		
Fund Cat: Taking Care Of System	Assord		red. 0 State. 5,530	Local. 0	FFOS:	0	0	0	0	0
Sec Cat: Low Type Resurfacing	Award Date:	2012	Anticipated Fed Cat: State		Payments:	0	0	0	0	0
County: Various	Annual re	surfacing of v	arious minor routes across the district in the Co	entral Missouri area	Engineering:	1	1	1	43	0
Route: Various					R/W:	0	0	0	0	0
Job No.: 5L1300	100 N								5 464	
Length: 0.00	MPO: N		F.J. 0 C. 5510) I 1. 0.	Construction:	0	0	0	5,464	
Fund Cat: Taking Care Of System	A d		Fed: 0 State: 5,510	Local: 0	FFOS:	0	0	0	0	0
Sec Cat: Low Type Resurfacing	Award Date:	2013	Anticipated Fed Cat: State		Payments:	0	0	0	0	0
County: Various	Annual re	surfacing of v	arious minor routes across the district in the Co	entral Missouri area	Engineering:	1	1	1	1	43
Route: Various					R/W:	0	0	0	0	0
Job No.: 5L1400	MDO N				G	0	0	0	0	5 (29
Length: 0.00	MPO: N		Fed: 0 State: 5.675	5 Local: 0	Construction:	0	0	0	U	5,628
Fund Cat: Taking Care Of System	Assemd		Fed: 0 State: 5,675	5 Local: 0	FFOS:	0	0	0	0	0
Sec Cat: Low Type Resurfacing	Award Date:	2014	Anticipated Fed Cat: State		Payments:	0	0	0	0	0
County: Various	On-call we	ork zone e <mark>nf</mark> oi	cement at various locations in District 5.		Engineering:	0	0	0	0	0
Route: Various					R/W:	0	0	0	0	0
Job No.: 500010						Ü	v	· ·		ا ا
Length: 0.00	MPO: N		T. 1		Construction:	10	0	0	0	
Fund Cat: Safety			Fed: 0 State: 10	D Local: 0	FFOS:	0	0	0	0	0
Sec Cat: Safety	Award Date:	2010	Anticipated Fed Cat: State		Payments:	0	0	0	0	0

^{*} Subject to the approval of the Transportation Improvement Plan by the governing Metropolitan Planning Organization.

Jun-26-2009 Section 4 - 10 District 5 **Dollars in Thousands**





2217 St. Marys Blvd.

P.O. Box 270

Jefferson City, MO 65102 Phone (573) 526-8058 Fax (573) 526-8052

Construction contigency applied to construction cost in the year the project is awarded. STATE FISCAL YEAR PROJECT BUDGETING Three percent inflation compounded annually is applied to right-of-way and construction costs in program years 2, 3, 4, and 5. 7/2009-7/2010-7/2011-7/2012-7/2013-No inflation is applied to the Funding From Other Sources (FFOS) or Payments. 6/2010 6/2011 6/2012 6/2013 6/2014 Engineering includes PE costs, CE costs and R/W incidentals. Milling and rumble strips in the edgelines of various major routes in various counties in County: Various Engineering: 30 0 District 5. Funded by Open Container Funds. Route: Various R/W: 0 Job No.: 5P1979 Construction: 365 Length: **0.00** MPO: N Fund Cat: Safety Fed: State: Local: FFOS: 0 0 365 Award Anticipated Fed Cat: Safety Sec Cat: Safety Summer 09 Payments: 0 Date: Milling and rumble strips in the edgelines of various major routes within the urban County: Various Engineering: 17 0 0 0 boundaries of the metropolitan planning organizations in District 5. Includes portions of Route: Various Cole, Callaway and Boone Counties. Funded by Open Container Funds. R/W: Job No.: 5P1979B Length: 93.64 MPO: Y Construction: 104 0 0 Fund Cat: Safety Fed: 94 27 Local: 0 State: FFOS: 104 0 Award Sec Cat: Safety Winter 10 Anticipated Fed Cat: Safety 0 0 Payments: 0 Date: Installation of Closed Circuit TV along I-70, I-29 and I-35, Funded by MoDOT Central County: Various 60 0 0 0 Engineering: Office Traffic Operations. Route: Various R/W: Job No.: 500974 Construction: 1,257 Length: 0.00 MPO: Y Fund Cat: Safety AC-State: 1,006 State: 311 Local: O FFOS: 1,257 Award Summer 09 Anticipated Fed Cat: S.T.P. Sec Cat: Safety Date: Payments: 31,171 FFOS: 835 1,728 Total R/W: 387 4,996 Total Construction: 110,634 26,697 14,594 42,061 5,628 Paybacks: 0 14,594 5,628 Sub-Total: 111,021 31,693 42,061 43 AC-State Local Total Engineering: 8,641 2,577 1,242 2,479 Fed State 130,475 Grand Total: 119,662 34,270 15,836 44,540 25,111 64,393 0 5,671

^{*} Subject to the approval of the Transportation Improvement Plan by the governing Metropolitan Planning Organization. District 5

PAYMENT PROJECTS



District 5 *MoDOT's Central District*





2217 St. Marys Blvd. P.O. Box 270

Jefferson City, MO 65102 Phone (573) 526-8058 Fax (573) 526-8052

Construction contigency applied to construction cost in the year the project is awarded. STATE FISCAL YEAR PROJECT BUDGETING Three percent inflation compounded annually is applied to right-of-way and construction costs in program years 2, 3, 4, and 5. 7/2009-7/2010-7/2011-7/2012-7/2013-No inflation is applied to the Funding From Other Sources (FFOS) or Payments. 6/2010 6/2011 6/2012 6/2013 6/2014 Engineering includes PE costs, CE costs and R/W incidentals. Payment to City of Columbia for construction of the interchange at Gans Road from the County: Boone Engineering: 0 Cost Share Program. Refund to City of Columbia for advancement of 5P0907. Route: US 63 R/W: Job No.: 5P0907Z Construction: Length: **0.58** MPO: Y Fund Cat: Major Projects & Emerging Needs 0 State: 971 Local: 971 0 0 FFOS: Award Anticipated Fed Cat: State Sec Cat: System Expansion N/A Payments: 971 0 Date: Payment to City of Columbia for capacity improvements from Big Bear Boulevard to north County: Boone Engineering: 0 0 0 0 of Brown School Road in Columbia. Refund to City of Columbia for advancement of Route: MO 763 5U0675. R/W: Job No.: 5U0675D Length: 3.49 MPO: Y Construction: 0 0 1,252 Fund Cat: Major Projects & Emerging Needs Fed: **0** State: Local: 0 FFOS: 0 0 Award Sec Cat: System Expansion N/A Anticipated Fed Cat: State 0 Payments: 0 1,252 Date: Payment to the City of Columbia for capacity improvements from Rollins Road to County: Boone 0 0 0 0 Engineering: Brookview Terrace. Project to be let by the City of Columbia. SAFETEA-LU earmark of Route: RT TT \$3.5 million. R/W: Job No.: 5S0917 Construction: Length: **1.16** MPO: Y Fund Cat: Major Projects & Emerging Needs AC-State: 3,200 **800** Local: State: 0 0 O FFOS: Award N/A Anticipated Fed Cat: Earmark Sec Cat: Regional 4,000 Date: Payments: Payment for construction of sidewalks on Rte. 54 in City of Osage Beach. Total ARRA County: Camden 0 Engineering: 0 0 funds are \$260,900. City of Osage Beach is project sponsor. *Economic Recovery Project -US 54 Route: Enhancement* R/W: Job No.: 5P2184 Construction: 0 0 Length: **7.70** MPO: N Fund Cat: Major Projects & Emerging Needs Fed: FFOS: 261 0 Award Sec Cat: System Expansion N/A Anticipated Fed Cat: S.T.P. 0 Payments: 261 0 0 Date: Payback for Safe and Sound bridges for District 5. County: Various 0 Engineering: 0 Route: Various R/W: 0 Job No.: 5B0800T Construction: Length: 0.00 MPO: Y Fund Cat: Taking Care Of System Fed: 17,158 4,290 Local: FFOS: 0 0 0 Award Sec Cat: Rehab And Reconst N/A Anticipated Fed Cat: Bridge 5,362 5,362 5,362 5,362 Payments: Date:

Jun-26-2009 Section 4 - 12 District 5 **Dollars in Thousands**

^{*} Subject to the approval of the Transportation Improvement Plan by the governing Metropolitan Planning Organization.



5,362

5,362

5,362



2010-2014 Highway and Bridge Construction Schedule

P.O. Box 270

Jefferson City, MO 65102 Phone (573) 526-8058 Fax (573) 526-8052

Construction contigency applied to construction cost in the year the project is awarded. STATE FISCAL YEAR PROJECT BUDGETING Three percent inflation compounded annually is applied to right-of-way and construction costs in program years 2, 3, 4, and 5. 7/2009-7/2010-7/2011-7/2012-7/2013-No inflation is applied to the Funding From Other Sources (FFOS) or Payments. 6/2010 6/2011 6/2012 6/2013 6/2014 Engineering includes PE costs, CE costs and R/W incidentals. FFOS: 261 971 Total R/W: 0 Total Construction: 0 Paybacks: 4,261 7,585 5,362 5,362 5,362 Sub-Total: 4,261 7,585 5,362 5,362 5,362 Total Engineering: 0 0 AC-State Fed State Local

Grand Total:

4,261

7,585

3,200

17,419

7,313

Dollars in Thousands

^{*} Subject to the approval of the Transportation Improvement Plan by the governing Metropolitan Planning Organization.

Jun-26-2009 Section 4 - 13 District 5



Transportation Planning

2217 St. Marys Blvd.

P.O. Box 270

Jefferson City, MO 65102 Phone (573) 526-8058 Fax (573) 526-8052

Construction contigency applied to construction cost in the year the project is awarded. Three percent inflation compounded annually is applied to right-of-way and construction costs in program years 2, 3, 4, and 5. No inflation is applied to the Funding From Other Sources (FFOS) or Paybacks or projects in the Amendment 3 Funding Category. Incidentals include PE costs, CE costs and R/W incidentals.					STATE F 7/2009- 6/2010	7/2010- 6/2011	AR PROJE 7/2011- 6/2012	CT BUDGI 7/2012- 6/2013	7/2013- 6/2014	
					FFOS:	31,432	1,806	0	1,728	0
					Total R/W:	387	4,996	0	0	0
					Total Construction:	110,634	26,697	14,594	42,061	5,628
					 Paybacks:	4,261	7,585	5,362	5,362	5,362
	Statewide Totals				Sub-Total:	115,282	39,278	19,956	47,423	10,990
	AC-State	Fed	State	Local	 Total Engineering:	8,641	2,577	1,242	2,479	43
	133,675	42,530	71,706	0	Grand Total:	123,923	41,855	21,198	49,902	11,033

Project Count: 58

 $^{{}^*\} Subject\ to\ the\ approval\ of\ the\ Transportation\ Improvement\ Plan\ by\ the\ governing\ Metropolitan\ Planning\ Organization.$



East-West Gateway Council of Governments

(Note: The projects listed in District 6 are the MoDOT projects that are part of the East-West Gateway Council of Governments Transportation Improvement Program.)





2217 St. Marys Blvd.

P.O. Box 270

Jefferson City, MO 65102 Phone (573) 526-8058 Fax (573) 526-8052

Construction contigency applied to construction cost in the year the project is	Γ	STATE FI	SCAL YEA	R PROJE	CT RUDGI	TING			
nree percent inflation compounded annually is applied to right-of-way and construction costs in program years 2, 3, 4, and 5. o inflation is applied to the Funding From Other Sources (FFOS) or Payments. ngineering includes PE costs, CE costs and R/W incidentals.						7/2010- 6/2011	7/2011- 6/2012	7/2012- 6/2013	7/2013- 6/2014
County: Franklin Pavement treatment from west of Rte.	KK to west of West 5	5th Street and east	of Rte. A to	Engineering:	5	47	0	0	0
Route: MO 100 Washington Heights Drive.		5	OADS	R/W:	0	0	0	0	0
Job No.: 6P2140			UAUS		· ·		· ·	v	U
Length: 2.06 MPO: Y				Construction:	0	637	0	0	0
Fund Cat: Taking Care Of System	AC-State:	510 State: 179	Local: 0	FFOS:	0	0	0	0	0
Sec Cat: Preventative Maint Award Date: Fall 10 Anticipate	ed Fed Cat: S.T.P.	F	UTURE	Payments:	0	0	0	0	0
County: Franklin Relocate South Outer Road, construct				Engineering:	20	81	0	0	0
Route: MO 185 Road. Cost Share project with the Vill \$1,256,406.	age of Oak Grove. W	Taximum cost snar	e iunus	R/W:	0	0	0	0	0
Job No.: 6S2118					0			0	
Length: 0.19 MPO: Y	A.C. States	(22 C4-4-) 101 I	506	Construction:	0	1,208	0	0	0
Fund Cat: Major Projects & Emerging Needs	AC-State: 62	522 State: 101 I	Local: 586	FFOS:	0	1,173	0	0	0
Sec Cat: Safety Award Date: Summer 10 Anticipate	ed Fed Cat: S.T.P.			Payments:	0	0	0	0	0
County: Franklin Bridge rehabilitation on I-44 over Rte involves bridges L0866 (East) and L08		•		Engineering:	210	0	0	0	0
Route: 18 44 Sound program.	(West) Twin Bir	ages. Ture or the s		R/W:	0	0	0	0	0
Job No.: 6B0801E Length: 0.05 MPO: Y				Construction:	1,430	0	0	0	0
Fund Cat: Taking Care Of System	AC-State: 1	1,144 State: 490	Local: 0	-					
Award	•		ral\ F E &	FFOS:	1,430	0	0	0	0
See Cat: Rehab And Reconst Date: Winter 10 Anticipate	d Fed Cat: Bridge		sightUND	Payments:	0	0	0	0	0
County: Franklin Replace westbound bridge and rehabi Winsel Creek. Project involves bridge		ge 2 miles east of R	te. 185 at	Engineering:	230	0	0	0	0
Route: 18 44	3 F314 and L347.			R/W:	0	0	0	0	0
Job No.: 611690					2.7(2	0	0	0	0
Length: 0.60 MPO: Y Fund Cat: Taking Care Of System	Fed: 2,210	State: 783	Local: 0	Construction:	2,763			0	
Award	1 cd. 2,210	Fede		FFOS:	0	0	0	0	0
Sec Cat: Rehab And Reconst Date: Fall 09 Anticipate	d Fed Cat: Bridge		rsight	Payments:	0	0	0	0	0
County: Franklin Rebuild pavement from Viaduct Street	t to Route 100 West.	*Economic Recove	ry Project*	Engineering:	1,811	0	0	0	0
Route: IS 44		D R	OADS	R/W:	0	0	0	0	0
Job No.: 612011		—Da = =			· ·	· ·	•		2
Length: 5.07 MPO: Y Fund Cat: Statewide Interstate And Major Bridge	Fed: 25,500	Ready	to GO!	Construction:	25,500	0	0	0	
Award	,	Fede	RIGHTER	FFOS:	25,500	0	0	0	0
Sec Cat: Rehab And Reconst Date: Summer 09 Anticipate	ed Fed Cat: S.T.P.		rsight	Payments:	0	0	0	0	0

^{*} Subject to the approval of the Transportation Improvement Plan by the governing Metropolitan Planning Organization.





2217 St. Marys Blvd.

P.O. Box 270 Jefferson City, MO 65102

Phone (573) 526-8058 Fax (573) 526-8052

		-4 ! 4b 41				ŗ			,	(0.0)	
Construction contigency applied to construction cost in the year the project is awarded. Three percent inflation compounded annually is applied to right-of-way and construction costs in program years 2, 3, 4, and 5. No inflation is applied to the Funding From Other Sources (FFOS) or Payments.							STATE FI 7/2009-	SCAL YEA 7/2010-	AR PROJE 7/2011-	CT BUDGI 7/2012-	ETING 7/2013-
No inflation is applied to the Funding Engineering includes PE costs, CE co) or Payments.				6/2010	6/2011	6/2012	6/2013	6/2014
County: Franklin		oise abatement associated with the full-depth pavement replacement on e/w bound lanes Engineering					39	0	0	0	0
Route: IS 44	Project*	from west of Viaduct Street in Pacific to Rte. O/Pin Oak Creek. *Economic Recovery Project*			R/W:	0	0	0	0	0	
Job No.: 6I2011C	•						v	v	v	· ·	
Length: 7.78	MPO: Y			==Rea¢	dytoGo!	Construction:	500	0	0	0	0
Fund Cat: Major Projects & Emergi			Fed: 500	State: 39	Local: 0	FFOS:	500	0	0	0	0
Sec Cat: System Expansion	Award Date:	Fall 09	Anticipated Fed Cat: S.T.P.			Payments:	0	0	0	0	(
County: Franklin	Improve roa	adway surface	from Rte. 50 to Rte. O/Pin Oa	k Creek.	DETTED	Engineering:	5	39	0	0	(
Route: IS 44					ROADS	R/W:	0	0	0	0	0
Job No.: 6I2017B					NO.ADD					•	
Length: 1.83	MPO: Y		100	201 (0)		Construction:	0	434	0	0	0
Fund Cat: Statewide Interstate And	Major Bridge Award		AC-State:	391 State:	87 Local: 0	FFOS:	0	0	0	0	0
Sec Cat: Preventative Maint	Date:	Fall 10	Anticipated Fed Cat: I/M		FUTURE	Payments:	0	0	0	0	0
County: Franklin	Widen and r	redeck bridge a	at Rte. 185 in Sullivan. Project	t involves bridge	A2048R.	Engineering:	125	251	0	0	C
Route: IS 44						R/W:	0	0	0	0	0
Job No.: 612084	MDO: W					Ctti	0	2 (10	0	0	
Length: 0.80 Fund Cat: Taking Care Of System	MPO: Y		AC-State:	2,895 State:	1,100 Local: 0	Construction:		3,619		0	0
	Award			· ·	Federal	FFOS:	0	0	0	0	(
Sec Cat: Rehab And Reconst	Date:	Summer 10	Anticipated Fed Cat: N.H.S.		Oversight	Payments:	0	0	0	0	(
County: Franklin			0.2 mile east of Rte. AF to 0.2 i		Mine Road. Cost	Engineering:	75	75	206	0	(
Route: OR 44	share with th	ne City of Sum	ivan. Maximum cost share fu	nus \$2,470,000.		R/W:	2,500	0	0	0	(
Job No.: 6S2000	100 T						,		2.107		
Length: 0.70	MPO: Y		A.C. St-t	150 Ct-t 2.95	(I1, 2.027	Construction:	0	0	3,196	0	(
Fund Cat: Major Projects & Emergi	O		AC-State:	159 State: 2,850	5 Local: 3,037	FFOS:	2,500	0	3,013	0	(
Sec Cat: System Expansion	Award Date:	2012	Anticipated Fed Cat: S.T.P.			Payments:	0	0	0	0	(
County: Franklin			rnished video equipment along al Office Traffic Operations.	g I-44 in St. Louis	TMA area.	Engineering:	23	0	0	0	(
Route: IS 44	runded by N	MODO I Centra	at Office Traine Operations.			R/W:	0	0	0	0	(
Job No.: 9Q2165B							Ŭ	-	-	•	`
Length: 66.33	MPO: Y		100	204 St	- 4	Construction:	255	0	0	0	
Fund Cat: Safety	Assemd		AC-State:	204 State:	74 Local: 0	FFOS:	255	0	0	0	0
Sec Cat: Safety	Award	Summer 09	Anticipated Fed Cat: S.T.P.		,	Payments:	0	0			

^{*} Subject to the approval of the Transportation Improvement Plan by the governing Metropolitan Planning Organization.

Jun-26-2009 Section 4 - 2 District 6 TMA Dollars in Thousands





2217 St. Marys Blvd.

P.O. Box 270

Jefferson City, MO 65102

Phone (573) 526-8058 Fax (573) 526-8052 Construction contigency applied to construction cost in the year the project is awarded. STATE FISCAL YEAR PROJECT BUDGETING Three percent inflation compounded annually is applied to right-of-way and construction costs in program years 2, 3, 4, and 5. 7/2009-7/2010-7/2011-7/2012-7/2013-No inflation is applied to the Funding From Other Sources (FFOS) or Payments. 6/2010 6/2011 6/2012 6/2013 6/2014 Engineering includes PE costs, CE costs and R/W incidentals. Pavement treatment from south of Rte. 100 to the Missouri River Bridge. County: Franklin Engineering: 5 93 Route: MO 47 R/W: Job No.: 6P2138 Construction: 1,323 Length: 1.45 MPO: Y Fund Cat: Taking Care Of System AC-State: State: **363** Local: 0 0 FFOS: 0 Award Sec Cat: Preventative Maint Fall 10 Anticipated Fed Cat: S.T.P. Payments: 0 Date: Pavement treatment from Rte. 50 to south of Steutermann Road. County: Franklin Engineering: 201 0 0 0 Route: MO 47 R/W: Job No.: 6P2139 Length: **6.73** MPO: Y Construction: 2,787 0 0 Fund Cat: Taking Care Of System AC-State: **758** Local: 2,230 State: FFOS: 0 0 Award Sec Cat: Preventative Maint Winter 10 Anticipated Fed Cat: S.T.P. 0 Payments: 0 0 0 Date: Pavement treatment from 0.5 mile east of Rte. UU to Rte. 47 South in Union. County: Franklin 40 98 0 0 Engineering: Route: US 50 R/W: Job No.: 6P1948 Construction: 1,319 Length: **2.35** MPO: Y Fund Cat: Taking Care Of System AC-State: 1,055 State: **402** Local: 0 0 O FFOS: Award Sec Cat: Rehab And Reconst 2011 Anticipated Fed Cat: N.H.S. Date: Payments: Pavement treatment from Denmark Road to I-44. County: Franklin 0 Engineering: 5 28 0 US 50 Route: R/W: Job No.: 6P2141 Construction: 0 345 0 0 Length: 3.09 MPO: Y Fund Cat: Taking Care Of System AC-State: **276** State: 102 Local: FFOS: 0 0 0 Award Sec Cat: Preventative Maint Fall 10 Anticipated Fed Cat: N.H.S. 0 0 Payments: 0 0 Date: Bridge rehabilitation on Rte. AT over Pin Oak Creek. Funded by GARVEE. Project County: Franklin 1 82 Engineering: involves bridge H0205. Part of the Safe and Sound program. Route: RT AT R/W: 0 Job No.: 6B0801F Construction: 586 Length: 0.00 MPO: Y Fund Cat: Taking Care Of System AC-State: **469** State: 202 FFOS: 0 0 536 A F E & Award S Sec Cat: Rehab And Reconst 2013 Anticipated Fed Cat: Bridge Payments: Date: SOUN

^{*} Subject to the approval of the Transportation Improvement Plan by the governing Metropolitan Planning Organization.





2217 St. Marys Blvd.

P.O. Box 270

Jefferson City, MO 65102 Phone (573) 526-8058 Fax (573) 526-8052

Construction contigency applied to construction cost in the year the project is awarded. STATE FISCAL YEAR PROJECT BUDGETING Three percent inflation compounded annually is applied to right-of-way and construction costs in program years 2, 3, 4, and 5. 7/2009-7/2010-7/2011-7/2012-7/2013-No inflation is applied to the Funding From Other Sources (FFOS) or Payments. 6/2010 6/2011 6/2012 6/2013 6/2014 Engineering includes PE costs, CE costs and R/W incidentals. Resurface from Rte. O to Rte. 30. County: Franklin Engineering: 45 Route: RT N R/W: 0 Job No.: 6L1000 Construction: 589 Length: 8.08 MPO: Y Fund Cat: Taking Care Of System Fed: 0 State: Local: 0 0 FFOS: 0 Award Winter 10 Anticipated Fed Cat: State Sec Cat: Low Type Resurfacing Payments: 0 Date: Rehabilitate 3 bridges on Rte. 110 at Rte. 67, Rte. E at Joachim Creek and Rte. W at Big County: Jefferson Engineering: 271 0 0 0 River. Project includes bridges A2401, A2593, and A2895. Route: MO 110 R/W: Job No.: 6S1905 Length: 0.32 MPO: Y Construction: 3,441 0 Fund Cat: Taking Care Of System AC-State: **959** Local: 2,753 State: FFOS: 0 0 Award Sec Cat: Rehab And Reconst Fall 09 Anticipated Fed Cat: S.T.P. 0 Payments: 0 0 Date: Bridge rehabilitation on Rte. 141 over Rte. 21. Funded by GARVEE. Project involves County: Jefferson 1 112 0 0 Engineering: bridge A2672. Part of the Safe and Sound program. MO 141 Route: R/W: Job No.: 6B0801I Construction: 791 Length: 0.04 MPO: Y Fund Cat: Taking Care Of System AC-State: **633** State: 271 0 O FFOS: 0 768 Award Sec Cat: Rehab And Reconst Fall 10 Anticipated Fed Cat: Bridge Date: SOUND Payments: Replace bridge deck and resurface on eastbound and westbound lanes over Saline Creek. County: Jefferson Engineering: 10 10 10 96 Project involves bridge A2380. MO 30 Route: R/W: 0 0 Job No.: 6S1908 Construction: 0 0 1,364 Length: **0.10** MPO: Y Fund Cat: Taking Care Of System AC-State: 1,091 State: 399 Local: FFOS: 0 0 0 Award Sec Cat: Rehab And Reconst 2013 Anticipated Fed Cat: S.T.P. 0 0 Payments: 0 0 Date: Bridge rehabilitation (westbound lanes) over Heads Creek. Project involves bridge A3045. County: Jefferson 0 Engineering: 84 Route: MO 30 R/W: 0 Job No.: 6S1910 Construction: 1,071 Length: 0.10 MPO: Y Fund Cat: Taking Care Of System AC-State: **857** State: **298** Local: FFOS: 0 0 0 Award Sec Cat: Rehab And Reconst Fall 09 Anticipated Fed Cat: S.T.P. Payments: Date:

Jun-26-2009 Section 4 - 4 District 6 TMA Dollars in Thousands

^{*} Subject to the approval of the Transportation Improvement Plan by the governing Metropolitan Planning Organization.





2217 St. Marys Blvd.

P.O. Box 270

Jefferson City, MO 65102 Phone (573) 526-8058 Fax (573) 526-8052

Construction contigency applied to construction cost in the year the project is awarded. Three percent inflation compounded annually is applied to right-of-way and construction costs in program years 2, 3, 4, and 5.	STATE FISCAL YEAR PROJECT BUDGETING					
No inflation is applied to the Funding From Other Sources (FFOS) or Payments. Engineering includes PE costs, CE costs and R/W incidentals.	7/2009- 6/2010	7/2010- 6/2011	7/2011- 6/2012	7/2012- 6/2013	7/2013- 6/2014	
County: Jefferson Bridge rehabilitation on I-55 over Sunshine Drive. Funded by GARVEE. Project involves	Engineering:	343	0	0	0	0
Route: IS 55 bridge A0504. Part of the Safe and Sound program.	R/W:	0	0	0	0	0
Job No.: 6B0801H	K/W:	U	0	U	U	U
Length: 0.06 MPO: Y	Construction:	2,325	0	0	0	0
Fund Cat: Taking Care Of System AC-State: 1,860 State: 808 Local: 0	FFOS:	2,325	0	0	0	0
Sec Cat: Rehab And Reconst Award Date: Winter 10 Anticipated Fed Cat: Bridge Oversight N D	Payments:	0	0	0	0	0
County: Jefferson Add lanes and widen/replace two bridges between north of Rte. M and north of Rte. Z.	Engineering:	1,404	0	0	0	0
Route: IS 55 *Economic Recovery Project*	R/W:	0	0	0	0	0
Job No.: 611010B		•		ŭ		٥
Length: 4.51 MPO: Y Fund Cat: Major Projects & Emerging Needs Fed: 17.040 State: 1.404 Local: 0	Construction:	17,040	0	0	0	0
	FFOS:	16,631	0	0	0	0
Sec Cat: System Expansion Award Date: Winter 10 Anticipated Fed Cat: S.T.P. Federal Oversight	Payments:	0	0	0	0	0
County: Jefferson Interchange improvements at Rte. M. Project will be funded with earmark MO006 of \$4,479,646.02 and Motor Carrier Grant with MoDOT's portion being 50% of \$590,000 or	Engineering:	414	0	0	0	0
Route: 1S 55 \$43,473,040.02 and Motor Carrier Grant with MoDOT's portion being 30 % 01 3390,000 of Job No.: 611010D	R/W:	0	0	0	0	0
Length: 0.68 MPO: Y	Construction:	3,856	0	0	0	0
Fund Cat: Major Projects & Emerging Needs AC-State: 3,470 State: 800 Local: 0				0	0	0
Sec Cat: System Expansion Award Date: Fall 09 Anticipated Fed Cat: I/M Oversight	FFOS: Payments:	3,144	0	0	0	0
	T dy monts.					
County: Jefferson Construct loop ramp from Rte. M to NB I-55 and off ramp from I-55 to EB Rte. M and construct new weigh station. from Rte. M to NB I-55 and off ramp at Rte. M interchange.	Engineering:	200	200	682	0	0
Job No.: 611010H Major project made possible by Amendment 3.	R/W:	0	3,114	0	0	0
Length: 0.66 MPO: Y	Construction:	0	0	7,539	0	0
Fund Cat: Amendment 3 AC-State: 7,759 State: 3,976 Local: 0	FFOS:	0	0	0	0	0
Sec Cat: System Expansion Award 2012 Anticipated Fed Cat: I/M						
Date: Coversignt	Payments:	0	0	0	0	0
County: Jefferson ITS device installations I-55 from Rte. M to Rte. 67 and add DMS on I-44, I-70 and I-64 at various locations.	Engineering:	150	150	276	0	0
Route: 18 55	R/W:	0	0	0	0	0
Job No.: 6Q2038		0		2 501	0	م
Length: 7.18 MPO: Y Fund Cat: Taking Care Of System AC-State: 2,801 State: 1,276 Local: 0	Construction:	0	0	3,501	0	
Award	FFOS:	0	0	0	0	0
Sec Cat: Systems Operations Award 2012 Anticipated Fed Cat: S.T.P. Oversight	Payments:	0	0	0	0	0

^{*} Subject to the approval of the Transportation Improvement Plan by the governing Metropolitan Planning Organization.





Route: RT A

Length: **0.20**

Fund Cat: Safety

Sec Cat: Urban Safety

RT A

County: Jefferson

Job No.: 6S2121

Length: 11.24

Fund Cat: Taking Care Of System

Sec Cat: Low Type Resurfacing

Route:

Job No.: 6S2095

2010-2014 Highway and Bridge Construction Schedule

2217 St. Marys Blvd.

STATE FISCAL YEAR PROJECT BUDGETING

0

0

0

O

0

0

R/W:

FFOS:

R/W:

Payments:

Engineering:

Construction:

FFOS:

Payments:

357

320

632

0

0

Construction:

P.O. Box 270 Jefferson City, MO 65102 Phone (573) 526-8058 Fax (573) 526-8052

Three percent inflation compounded annually is applied to right-of-way and construction costs in program years 2, 3, 4, and 5. 7/2009-7/2010-7/2011-7/2012-7/2013-No inflation is applied to the Funding From Other Sources (FFOS) or Payments. 6/2010 6/2011 6/2012 6/2013 6/2014 Engineering includes PE costs, CE costs and R/W incidentals. Pavement treatment from Rte. Z to Rte. A. County: Jefferson Engineering: 122 Route: US 61 R/W: Job No.: 6S2166 Construction: 1,154 Length: **6.12** MPO: Y Fund Cat: Taking Care Of System AC-State: **923** State: **353** Local: 0 0 FFOS: 0 Award Winter 10 Anticipated Fed Cat: S.T.P. Sec Cat: Preventative Maint Payments: 0 Date: Relocate Scenic Drive to provide two lanes in each direction and widen McNutt Street (Rte. County: Jefferson Engineering: 200 200 546 0 61 Spur) between Rte. 61/67 and I-55. Cost share project with the City of Herculaneum. SP 61 Route: Maximum cost share funds \$4 million. R/W: 2,000 Job No.: 6S2262 Length: **0.55** MPO: Y Construction: 6,710 AC-State: 2,385 State: 2,946 Local: 4,325 Fund Cat: Major Projects & Emerging Needs FFOS: 0 2,000 6.325 Award Sec Cat: System Expansion 2012 Anticipated Fed Cat: S.T.P. 0 0 Payments: 0 Date: Add left-turn lanes at Pioneer/Highland Baptist Church Road. County: Jefferson 42 0 0 0 Engineering:

MPO: Y Construction: 4,375 0 0 Length: 9.19 Fund Cat: Taking Care Of System AC-State: 3,500 State: 1,195 Local: 0 FFOS: 0 0 0 Award Sec Cat: Preventative Maint Fall 09 Anticipated Fed Cat: S.T.P. 0 Payments: 0 0 0 Date: Resurface from Rte. 30 to Rte. 21. County: Jefferson 0 0 Engineering: 58 Route: RT B R/W: 0 0 Job No.: 6L1100B

0 State:

State:

78 Local:

0

Fed:

Fed:

Anticipated Fed Cat: State

Anticipated Fed Cat: Safety

Resurfacing and upgrade shoulders from Rte. 21 to Collins Avenue and turn lane

321

Winter 10

MPO: Y

Award

MPO: Y

Award

Date:

Date:

Fall 09

improvements at Frontier Road.

Jun-26-2009 Section 4 - 6 District 6 TMA Dollars in Thousands

690

Local:

^{*} Subject to the approval of the Transportation Improvement Plan by the governing Metropolitan Planning Organization.





Fund Cat: Taking Care Of System

Sec Cat: Rehab And Reconst

2010-2014 Highway and Bridge Construction Schedule

2217 St. Marys Blvd.

P.O. Box 270 Jefferson City, MO 65102

Phone (573) 526-8058 Fax (573) 526-8052 Construction contigency applied to construction cost in the year the project is awarded. STATE FISCAL YEAR PROJECT BUDGETING Three percent inflation compounded annually is applied to right-of-way and construction costs in program years 2, 3, 4, and 5. 7/2009-7/2010-7/2011-7/2012-7/2013-No inflation is applied to the Funding From Other Sources (FFOS) or Payments. 6/2010 6/2011 6/2012 6/2013 6/2014 Engineering includes PE costs, CE costs and R/W incidentals. Resurface from Rte. B to the end of state maintenance. County: Jefferson Engineering: 15 Route: RT EE R/W: 0 Job No.: 6L1000B Construction: 146 Length: 1.88 MPO: Y Fund Cat: Taking Care Of System 0 State: Local: 0 0 FFOS: 0 Award Winter 10 Anticipated Fed Cat: State Sec Cat: Low Type Resurfacing Payments: 0 Date: Intersection improvements at Rte. M and Caitlin Drive, Rte. 141 at Old Missouri State County: Jefferson Engineering: 18 0 0 0 Road and Rte. 30 at Main Drive/Redwood Drive. Route: RT M R/W: Job No.: 6S2249 Length: **0.32** MPO: Y Construction: 205 0 0 184 0 Fund Cat: Safety Fed: State: 39 Local: FFOS: 0 0 Award Sec Cat: Urban Safety Fall 09 Anticipated Fed Cat: Safety 0 0 Payments: 0 0 Date: Pavement treatment on Rte. MM from Geerdes Road to Rte. 30 and Rte. W from Rte. 30 to County: Jefferson 10 29 0 0 Engineering: 0.4 mile north of Rte. 30. RT MM Route: R/W: Job No.: 6S2167 Construction: 364 Length: 1.23 MPO: Y Fund Cat: Taking Care Of System AC-State: **291** State: 112 Local: 0 0 O FFOS: Award Sec Cat: Preventative Maint Fall 10 Anticipated Fed Cat: S.T.P. Date: Payments: Resurface from Rte. A to Rte. 110. County: Jefferson 0 Engineering: 5 48 0 RT P Route: R/W: Job No.: 6L1000C Construction: 0 650 0 0 Length: 8.66 MPO: Y Fund Cat: Taking Care Of System Fed: 0 State: 703 Local: FFOS: 0 0 0 Award Sec Cat: Low Type Resurfacing 2011 Anticipated Fed Cat: State 0 0 Payments: 0 0 Date: Replace box culverts and pipes at various locations from north of Rte. 110 to south of Rte. County: Jefferson 0 0 Engineering: 76 A. Route: RT P R/W: 0 Job No.: 6S1904 Construction: 1,043 Length: **8.63** MPO: Y

Winter 10

Award

Date:

834 State: **285** Local:

FFOS:

Payments:

0

0

0

AC-State:

Anticipated Fed Cat: S.T.P.

^{*} Subject to the approval of the Transportation Improvement Plan by the governing Metropolitan Planning Organization.





2217 St. Marys Blvd.

P.O. Box 270

Jefferson City, MO 65102

Phone (573) 526-8058 Fax (573) 526-8052 Construction contigency applied to construction cost in the year the project is awarded. STATE FISCAL YEAR PROJECT BUDGETING Three percent inflation compounded annually is applied to right-of-way and construction costs in program years 2, 3, 4, and 5. 7/2009-7/2010-7/2011-7/2012-7/2013-No inflation is applied to the Funding From Other Sources (FFOS) or Payments. 6/2010 6/2011 6/2012 6/2013 6/2014 Engineering includes PE costs, CE costs and R/W incidentals. Replace culverts from south of Rte. 61 intersection to 5.4 miles south of Rte. AA, and County: Jefferson Engineering: 11 5 47 culvert replacement on Rte. AA. Route: RT TT R/W: 7 0 Job No.: 6S2086 Construction: 608 Length: **6.68** MPO: Y Fund Cat: Taking Care Of System State: 192 Local: 0 0 FFOS: 0 Award Sec Cat: Rehab And Reconst 2012 Anticipated Fed Cat: Bridge Payments: 0 Date: Resurface from Rte. JJ to Rte. E. County: Jefferson Engineering: 45 0 0 0 Route: RT V R/W: Job No.: 6L1000D Length: 8.04 MPO: Y Construction: 585 0 0 Fund Cat: Taking Care Of System Fed: **0** State: 630 Local: 0 FFOS: 0 0 Award Sec Cat: Low Type Resurfacing Winter 10 Anticipated Fed Cat: State 0 Date: Payments: 0 0 0 Provide traffic signal interconnect and networking system on Rte, 21 at Rte, B and Rte, A. County: Jefferson 80 0 0 0 Engineering: Rte. 61/67 from Rte. 61 to Meyer Road and Rte. Z from I-55 to Rte. 61/67. Maximum Route: Various CMAO funds - \$858,200. R/W: Job No.: 6P2261 Length: **0.00** Construction: 875 MPO: Y Fund Cat: Major Projects & Emerging Needs 700 State: 255 Fed: Local: 0 O FFOS: 700 Award Fall 09 Anticipated Fed Cat: C.M.A.Q. Sec Cat: Systems Operations Date: Payments: Right of way acquisition for resurfacing and shoulder upgrades on Rte. W from 0.4 mile County: Jefferson 0 Engineering: 150 57 0 north of Rte. 30 to Rte. FF/109 and on Rte. 109 from Rte. W and Rte. FF to north of RT W Route: Legends Parkway, realign curve at LaFarge Rd and add a southbound left turn-lane at R/W: 725 Twin Rivers Rd. Job No.: 6S2207 Construction: 0 0 0 Length: **7.65** MPO: Y Fund Cat: Taking Care Of System AC-State: 0 State: 932 Local: FFOS: 0 0 Award Sec Cat: Rehab And Reconst Future Anticipated Fed Cat: S.T.P. 0 0 Payments: 0 0 Date: Replace bridges over Ditch Creek and Maupin Creek (two disconnected sections). Project County: Jefferson 0 0 Engineering: 158 involves bridges R0415 and R0416. Route: RT WW R/W: 0 Job No.: 6S1964 Construction: 1,434 Length: 1.21 MPO: Y Fund Cat: Taking Care Of System 0 Fed: 1,147 State **445** Local: FFOS: 0 0 0 Award Sec Cat: Rehab And Reconst Winter 10 Anticipated Fed Cat: Bridge Payments: Date:

Jun-26-2009 Section 4 - 8 District 6 TMA **Dollars in Thousands**

^{*} Subject to the approval of the Transportation Improvement Plan by the governing Metropolitan Planning Organization.





2217 St. Marys Blvd.

P.O. Box 270

Jefferson City, MO 65102 Phone (573) 526-8058 Fax (573) 526-8052

Construction contigency applied to construction cost in the year the project is awarded. STATE FISCAL YEAR PROJECT BUDGETING Three percent inflation compounded annually is applied to right-of-way and construction costs in program years 2, 3, 4, and 5. 7/2009-7/2010-7/2011-7/2012-7/2013-No inflation is applied to the Funding From Other Sources (FFOS) or Payments. 6/2010 6/2011 6/2012 6/2013 6/2014 Engineering includes PE costs, CE costs and R/W incidentals. Bridge rehabilitation on Rte. Y over Dry Creek and Rte. V over Joachim Creek. Funded by County: Jefferson Engineering: 144 GARVEE. Project involves bridges A2569 and A2274. Part of the Safe and Sound Route: RT Y program. R/W: Job No.: 6B0801G Construction: 983 Length: 0.04 MPO: Y AC-State: Fund Cat: Taking Care Of System **786** State: 0 0 FFOS: 983 Award S Sec Cat: Rehab And Reconst Spring 10 Anticipated Fed Cat: Bridge Payments: 0 Date: 0 U N Right of way acquisition for grading, drainage, paving, bridges and interchange for Page County: St. Charles Engineering: 20 0 0 Avenue extension from McCluer Road to 0.4 mile west of Rte. 94 at Rte. N. Project involves Route: 364 new bridges. R/W: 500 Job No.: 6U1028C Length: 3.90 MPO: Y Construction: 0 AC-State: 0 Fund Cat: Major Projects & Emerging Needs 0 State: **520** Local: FFOS: 0 0 Award Sec Cat: System Expansion **Future** Anticipated Fed Cat: N.H.S. 0 0 Payments: 0 Date: Extend Page Ave, from Rte, 94 (0.3 mile west of Harvester) to 0.6 mile east of Central County: St. Charles 0 0 0 Engineering: 1.545 School Rd. at Woodstream. \$245,000 '08 Appropriation. *Economic Recovery project* Route: 364 R/W: Job No.: 6U1028P Ready to Go State: 1,545 Local: Length: **0.30** Construction: 19,000 MPO: Y Fund Cat: Amendment 3 0 O FFOS: 19,000 Award Anticipated Fed Cat: S.T.P. Sec Cat: System Expansion Summer 09 Date: Payments: Extend Page Ave. from 0.6 mile east of Central School Road at Woodstream to 0.3 mile County: St. Charles 0 Engineering: 1,713 0 west of Central School Road. *Economic Recovery Project* 364 Route: R/W: Job No.: 6U1028O Construction: 24,000 0 0 Length: **0.90** MPO: Y Fund Cat: Major Projects & Emerging Needs FFOS: 24,000 0 Award Sec Cat: System Expansion Summer 09 Anticipated Fed Cat: S.T.P. 0 0 0 Payments: Date: Rehabilitate bridges 0.3 mile east of I-70 over the Norfolk and Western Railroad, Project County: St. Charles 104 0 0 Engineering: 40 involves bridges A5095, A5096, and A5097. Route: MO 370 R/W: 0 Job No.: 6P1943 Construction: 1,490 Length: 0.44 MPO: Y Fund Cat: Taking Care Of System AC-State: **1,192** State: **442** Local: FFOS: 0 0 0 n Award Sec Cat: Rehab And Reconst Summer 10 Anticipated Fed Cat: S.T.P. Payments: Date:

Jun-26-2009 Section 4 - 9 District 6 TMA Dollars in Thousands

^{*} Subject to the approval of the Transportation Improvement Plan by the governing Metropolitan Planning Organization.





2217 St. Marys Blvd.

P.O. Box 270

Jefferson City, MO 65102 Phone (573) 526-8058 Fax (573) 526-8052

Construction contigency applied to construction cost in the year the project is awarded. STATE FISCAL YEAR PROJECT BUDGETING Three percent inflation compounded annually is applied to right-of-way and construction costs in program years 2, 3, 4, and 5. 7/2009-7/2010-7/2011-7/2012-7/2013-No inflation is applied to the Funding From Other Sources (FFOS) or Payments. 6/2010 6/2011 6/2012 6/2013 6/2014 Engineering includes PE costs, CE costs and R/W incidentals. Rehabilitate eastbound and westbound bridges over the Missouri River. Project involves County: St. Charles Engineering: 20 45 0 eastbound and westbound bridge A4557. Route: MO 370 R/W: 0 Job No.: 6P1944 Length: 0.13 MPO: Y Construction: 595 Fund Cat: Taking Care Of System AC-State: **476** State: 184 Local: 0 0 FFOS: 0 Federal Award Sec Cat: Rehab And Reconst Anticipated Fed Cat: S.T.P. Summer 10 Payments: 0 Oversight Date: Pavement treatment from Cinder Road to south of the Missouri River Bridge and Rte. 370 County: St. Charles Engineering: 10 172 0 0 from I-70 to Elm Point Industrial Drive. Route: US 67 R/W: Job No.: 6P2126 Length: **7.17** MPO: Y Construction: 0 1,825 Fund Cat: Taking Care Of System AC-State: **547** Local: 1,460 State: FFOS: 0 0 Award Sec Cat: Preventative Maint 2011 Anticipated Fed Cat: S.T.P. 0 0 Payments: 0 Date: Rehabilitate 4 bridge decks from Rte. K to 0.3 mile east of Rte. 79. Project involves bridges County: St. Charles 202 0 0 0 Engineering: L0710, L0481, A4294 and L0711. Route: IS 70 R/W: Job No.: 6I1886 Length: **3.15** MPO: Y Construction: 2,646 Fund Cat: Taking Care Of System Fed: 2,117 State: **731** Local: 0 O FFOS: 0 Federal Award Sec Cat: Rehab And Reconst Winter 10 Anticipated Fed Cat: Bridge Date: Oversight Payments: Rehabilitate bridges at the Rte. 370 interchange. Project involves bridges A5091, A5092 County: St. Charles 0 Engineering: 173 0 and A5093. IS 70 Route: R/W: Job No.: 6I1945 Length: **0.58** MPO: Y Construction: 1,932 0 0 Fund Cat: Taking Care Of System AC-State: State: 366 Local: 1,739 FFOS: 0 0 0 Federal Award Sec Cat: Rehab And Reconst Winter 10 Anticipated Fed Cat: I/M 0 Payments: 0 0 0 Oversight Date: Resurfacing ramps and outer roads at Fifth St., Zumbehl Rd., Cave Springs Blvd., and Mid County: St. Charles 0 0 Engineering: 583 Rivers Mall Drive interchanges. IS 70 Route: R/W: 0 Job No.: 6I2083 Length: **0.85** MPO: Y Construction: 6,309 Fund Cat: Taking Care Of System AC-State: **5,047** State: **1,845** Local: FFOS: O 0 0 0 Federal Award Fall 09 Anticipated Fed Cat: S.T.P. Sec Cat: Rehab And Reconst Date: Oversight Payments:

Jun-26-2009 Section 4 - 10 District 6 TMA Dollars in Thousands

^{*} Subject to the approval of the Transportation Improvement Plan by the governing Metropolitan Planning Organization.





2217 St. Marys Blvd.

P.O. Box 270

Jefferson City, MO 65102

Phone (573) 526-8058 Fax (573) 526-8052 Construction contigency applied to construction cost in the year the project is awarded. STATE FISCAL YEAR PROJECT BUDGETING Three percent inflation compounded annually is applied to right-of-way and construction costs in program years 2, 3, 4, and 5. 7/2009-7/2010-7/2011-7/2012-7/2013-No inflation is applied to the Funding From Other Sources (FFOS) or Payments. 6/2010 6/2011 6/2012 6/2013 6/2014 Engineering includes PE costs, CE costs and R/W incidentals. Pavement treatment from west of Rte. C to west of Rte. 94. County: St. Charles Engineering: 136 Route: IS 70 R/W: Job No.: 6I2120 MPO: Y Construction: 1,913 Length: **6.14** AC-State: **327** Local: Fund Cat: Statewide Interstate And Major Bridge **1,722** State: 0 0 FFOS: 0 Award **Federal** Sec Cat: Preventative Maint Anticipated Fed Cat: I/M Spring 10 Payments: 0 Date: Oversight Bridge rehabilitation from Rte. C to Zumbehl Road. Bridges are at Rte. C, Cave Springs, County: St. Charles Engineering: 48 0 0 0 and Zumbehl Road. Project involves bridges A3852, A4040, and A4266. Route: IS 70 R/W: Job No.: 6I2159 Length: 4.85 MPO: Y Construction: 558 0 State: Fund Cat: Taking Care Of System Fed: 446 160 Local: 0 FFOS: 0 Award Sec Cat: Rehab And Reconst Winter 10 Anticipated Fed Cat: Bridge 0 0 Payments: 0 0 Date: Provide traffic signal interconnect and networking system Rte. 94 from 5th Street to County: St. Charles 163 0 0 0 Engineering: Kingshighway, I-70 to Rte. 364 and Jungs Station Road to Rte. D. Maximum CMAO funds Route: MO 94 - \$1,514,000. R/W: Job No.: 6P2260 Construction: 1,941 Length: **4.40** MPO: Y Fund Cat: Major Projects & Emerging Needs 1.514 590 0 Fed: State: Local: 0 O FFOS: 1.514 Award Sec Cat: Systems Operations Fall 09 Anticipated Fed Cat: C.M.A.Q. Date: Payments: Provide ITS devices from I-64 to north of I-70. County: St. Charles 0 0 Engineering: 90 MO 94 Route: R/W: Job No.: 6Q2036 Construction: 581 0 0 Length: 11.33 MPO: Y Fund Cat: Taking Care Of System AC-State: **465** State: **206** Local: FFOS: 0 Award Sec Cat: Systems Operations Fall 09 Anticipated Fed Cat: S.T.P. 0 0 Payments: 0 Date: Bridge rehabilitation on Rte. B over Dardenne Creek. Funded by GARVEE. Project County: St. Charles 110 0 0 Engineering: 1 involves bridge A0873. Part of the Safe and Sound program. Route: RT B R/W: 0 Job No.: 6B0801J Construction: 779 Length: 0.04 MPO: Y Fund Cat: Taking Care Of System AC-State: **623** State: 267 FFOS: 0 756 0 0 A F E & Award S Sec Cat: Rehab And Reconst 2011 Anticipated Fed Cat: Bridge n Payments: Date: SOUN

Jun-26-2009 Section 4 - 11 District 6 TMA **Dollars in Thousands**

^{*} Subject to the approval of the Transportation Improvement Plan by the governing Metropolitan Planning Organization.





2217 St. Marys Blvd.

P.O. Box 270

Jefferson City, MO 65102 Phone (573) 526-8058 Fax (573) 526-8052

Construction contigency applied to co Fhree percent inflation compounded		STATE FISCAL YEAR PROJECT BUDGETING 7/2009- 7/2010- 7/2011- 7/2012- 7/2013-				
No inflation is applied to the Funding Engineering includes PE costs, CE co	6/2010	6/2011	6/2012	6/2013	6/2014	
County: St. Charles	Widen and realign Rte. N to raise out of the flood plain from 0.15 mile west of Eagle Hill Engineering:	5	138	0	0	0
Route: RT N	Lane to 0.15 mile east of Eagle Hill Lane. Cost share project with City of Cottleville.		0	0	0	0
Job No.: 6S1952	R/W:	0	0	0	0	U
Length: 0.30	MPO: Y Construction:	0	1,998	0	0	0
Fund Cat: Major Projects & Emergin	Needs AC-State: 1,508 State: 143 Local: 490 FFOS:	0	1,940	0	0	0
Sec Cat: Safety	Award 2011 Anticipated Fed Cat: S.T.P. Payments:	0	0	0	0	0
County: St. Charles	Widen and realign Rte. N from Meadowlake Drive to Dardenne Farms Drive. Engineering:	25	69	0	0	0
Route: RT N		200	0	0	0	0
Job No.: 6S1988	R/W:	200	U	U	U	U
Length: 0.40	MPO: Y Construction:	0	885	0	0	0
Fund Cat: Safety	Fed: 796 State: 383 Local: 0 FFOS:	0	0	0	0	0
Sec Cat: Safety	Award 2011 Anticipated Fed Cat: Safety Payments:	0	0	0	0	0
County: St. Louis	ITS operation and expansion on Rte. 100 from Rte. 109 to McKnight Road and Rte. M to Engineering:	1	20	150	100	268
Route: MO 100	South Point Road and Rte. 50 from Rte. 44 to Rte. 47 East. R/W:	0	0	0	0	0
Job No.: 6Q2246	K/W.		U	U	U	U
Length: 26.98	MPO: Y Construction:	0	0	0	0	3,568
Fund Cat: Taking Care Of System	AC-State: 2,854 State: 1,253 Local: 0 FFOS:	0	0	0	0	0
Sec Cat: Systems Operations	Award 2014 Anticipated Fed Cat: S.T.P. Payments:	0	0	0	0	0
County: St. Louis	Right of way for resurfacing and pavement improvements from Rte. 61 (Lindbergh Blvd.) Engineering:	50	0	0	0	0
Route: MO 100	to Big Bend Blvd.	735	0	0	0	0
Job No.: 6S1718					_	U
Length: 4.86	MPO: Y Construction:	0	0	0	0	0
Fund Cat: Taking Care Of System	AC-State: 0 State: 785 Local: 0 FFOS:	0	0	0	0	0
Sec Cat: Rehab And Reconst	Award Future Anticipated Fed Cat: N.H.S. Payments:	0	0	0	0	0
County: St. Louis	Resurfacing and pavement improvements from Rte. 141 to Westglen Farms Drive. Engineering:	50	20	711	0	0
Route: MO 100	REI I EK	500	0	0		0
Job No.: 6S2085	R/W:	500	0	0	0	0
Length: 5.91	MPO: Y Construction:	0	0	10,766	0	0
Fund Cat: Taking Care Of System	AC-State: 8,613 State: 3,434 Local: 0 FFOS:	0	0	0	0	0
Sec Cat: Rehab And Reconst	Award 2012 Anticipated Fed Cat: N.H.S. Payments:	0	0	0	0	0

^{*} Subject to the approval of the Transportation Improvement Plan by the governing Metropolitan Planning Organization.

Jun-26-2009 Section 4 - 12 District 6 TMA Dollars in Thousands





2217 St. Marys Blvd.

P.O. Box 270

Jefferson City, MO 65102 Phone (573) 526-8058 Fax (573) 526-8052

Construction contigency applied to construction cost in the year the project is awarded. Three percent inflation compounded annually is applied to right-of-way and construction costs in program in inflation is applied to the Funding From Other Sources (FFOS) or Payments. Engineering includes PE costs, CE costs and R/W incidentals. County: St. Louis Payment treatment from west of Mason Road to Rte. JJ.	gram years 2,	3, 4, and 5.			STATE FI	COLT TIE			
Engineering includes PE costs, CE costs and R/W incidentals.				r				CT BUDGI	
County: St. Louis Pavement treatment from west of Mason Road to Rte. J.I.					7/2009- 6/2010	7/2010- 6/2011	7/2011- 6/2012	7/2012- 6/2013	7/2013- 6/2014
County. De Louis		DETTE	D	Engineering:	165	0	0	0	(
Route: MO 100		BOAD	5	R/W:	0	0	0	0	(
Job No.: 682154					v	· ·	Ů	v	Ì
Length: 2.12 MPO: Y Fund Cat: Taking Care Of System AC-State: 1,396	6 State: 5	14 Local:	0	Construction:	1,745	0	0	0	
Award	o state. s	RKIGHTI	EK	FFOS:	0	0	0	0	(
See Cat: Rehab And Reconst Date: Winter 10 Anticipated Fed Cat: S.T.P.		FUTUR	ΚE	Payments:	0	0	0	0	(
County: St. Louis Improve signal and lighting at New Ballwin Road.				Engineering:	22	0	0	0	(
Route: MO 100				R/W:	0	0	0	0	(
Job No.: 6S2183 Length: 0.10 MPO: Y				Construction:	219	0	0	0	(
	5 State: 6	66 Local:	0	FFOS:	215	0	0	0	
Sec Cat: Systems Operations Award Date: Spring 10 Anticipated Fed Cat: S.T.P.				Payments:	0	0	0	0	·
County: St. Louis Replace bridge south of Woods Road. Project involves bridge Z	Z0773.		\top	Engineering:	65	0	0	0	
Route: MO 109				R/W:	0	0	0	0	
Job No.: 6S1975					v		-		
Length: 0.12 MPO: Y Fund Cat: Taking Care Of System Fed: 519 State	te: 195	Locals	0	Construction:	649	0	0	0	
Award	ic. 193	Local:	"	FFOS:	0	0	0	0	
See Cat: Rehab And Reconst Date: Winter 10 Anticipated Fed Cat: Bridge				Payments:	0	0	0	0	
County: St. Louis Provide traffic signal interconnect and networking system from Arnold Church Road. Maximum CMAO funds - \$452,000.	n Gravois Blu	iffs Road to		Engineering:	49	0	0	0	(
Route: MO 141				R/W:	0	0	0	0	(
Job No.: 6P2259 Length: 5.85 MPO: Y				Construction:	658	0	0	0	
Fund Cat: Taking Care Of System Fed: 452 State	te: 255	Local:	0	-		0	0		
Sec Cat: Systems Operations Award Date: Fall 09 Anticipated Fed Cat: C.M.A.Q.				FFOS: Payments:	452 0	0	0	0	
County: St. Louis Provide ITS devices from north of I-64 to Rte. 61/67. CMAQ fu	unds - \$35,000).		Engineering:	72	0	0	0	
Route: MO 141					0	0	0	0	
Job No.: 6Q2037				R/W:	v	•	ŭ		
Length: 18.85 MPO: Y				Construction:	977	0	0	0	-
g	State: 26	67 Local:	0	FFOS:	35	0	0	0	(
See Cat: Systems Operations Award Date: Fall 09 Anticipated Fed Cat: S.T.P.				Payments:	0	0	0	0	(

^{*} Subject to the approval of the Transportation Improvement Plan by the governing Metropolitan Planning Organization.

Jun-26-2009 Section 4 - 13 District 6 TMA Dollars in Thousands





2217 St. Marys Blvd.

P.O. Box 270

Jefferson City, MO 65102

Phone (573) 526-8058 Fax (573) 526-8052 Construction contigency applied to construction cost in the year the project is awarded. STATE FISCAL YEAR PROJECT BUDGETING Three percent inflation compounded annually is applied to right-of-way and construction costs in program years 2, 3, 4, and 5. 7/2009-7/2010-7/2011-7/2012-7/2013-No inflation is applied to the Funding From Other Sources (FFOS) or Payments. 6/2010 6/2011 6/2012 6/2013 6/2014 Engineering includes PE costs, CE costs and R/W incidentals. Relocate/construct Rte. 141 from Rte. 40 to Rte. 340, (Olive Blvd). In cooperation with St. County: St. Louis Engineering: 7,417 Louis County, construct Rte. 141 from Rte. 340 (Olive Blvd) to Rte. 364 (Page Ave.) \$3M Route: MO 141 County, \$2.88M SAFETEA-LU and \$245K '08 earmarks. *Economic Recovery Project* R/W: Job No.: 6U0807 Length: 2.71 Construction: 53,791 Fed: 53,791 Fund Cat: Amendment 3 0 0 FFOS: 52,517 Federal Sec Cat: System Expansion Anticipated Fed Cat: S.T.P. Winter 10 Payments: 0 Oversight Date: Grading for utility relocations at Rte. 340. *Economic Recovery Project* County: St. Louis Engineering: 28 0 0 Route: MO 141 R/W: Job No.: 6U0807E Length: **0.50** MPO: Y Ready to Go! Construction: 412 0 Fund Cat: Major Projects & Emerging Needs FFOS: 412 0 Award Sec Cat: System Expansion Summer 09 Anticipated Fed Cat: S.T.P. 0 Payments: 0 0 Date: Sandblasting, repainting steel girders and 8 bridges from Nyflot to Scudder Road. Project County: St. Louis 35 247 0 0 Engineering: involves bridges A2908, A2926, A2927, A2984, A2985, A2991, A2992, A2994. Route: **IS 170** R/W: Job No.: 6I1924 Length: 2.36 MPO: Y Construction: 2,579 Fund Cat: Taking Care Of System AC-State: State: 798 Local: 0 O FFOS: 0 Federal Award Sec Cat: Preventative Maint 2011 Anticipated Fed Cat: S.T.P. Date: Oversight Payments: Rehabilitate 10 bridges from Nyflot to Scudder Road. Project involves bridges A2908, County: St. Louis 0 Engineering: 66 327 0 A2926, A2927, A2984, A2985, A2986, A2987, A2991, A2992, and A2994. Route: **IS 170** R/W: 0 Job No.: 6I1954 Length: 2.35 MPO: Y Construction: 0 3,164 0 Fund Cat: Taking Care Of System 2,531 1.026 Local: Fed: State: FFOS: 0 0 0 Federal Award 2011 Sec Cat: Rehab And Reconst Anticipated Fed Cat: **Bridge** 0 0 Payments: 0 Oversight Date: Bridge improvements at the Delmar Boulevard overpass. County: St. Louis 0 0 Engineering: 160 230 Route: IS 170 R/W: 0 Job No.: 6I2251 Length: **0.30** MPO: Y Construction: 2,774 Fund Cat: Taking Care Of System AC-State: 2,219 State: 945 Local: FFOS: 0 0 0 n Federal Award 2011 Anticipated Fed Cat: S.T.P. Sec Cat: Rehab And Reconst

Date:

Jun-26-2009 Section 4 - 14 District 6 TMA **Dollars in Thousands**

Oversight

Payments:

^{*} Subject to the approval of the Transportation Improvement Plan by the governing Metropolitan Planning Organization.





2217 St. Marys Blvd.

P.O. Box 270 Jefferson City, MO 65102 Phone (573) 526-8058 Fax (573) 526-8052

Construction contigency applied to construction cost in the year the project is awarded. STATE FISCAL YEAR PROJECT BUDGETING Three percent inflation compounded annually is applied to right-of-way and construction costs in program years 2, 3, 4, and 5. 7/2009-7/2010-7/2011-7/2012-7/2013-No inflation is applied to the Funding From Other Sources (FFOS) or Payments. 6/2010 6/2011 6/2012 6/2013 6/2014 Engineering includes PE costs, CE costs and R/W incidentals. Signal and lighting reconstruction at Pennridge Drive, Hanley Road, McKibbon Road. County: St. Louis Engineering: 59 Route: MO 180 R/W: 0 Job No.: 6S2214 Construction: 543 Length: **0.30** MPO: Y AC-State: Fund Cat: Taking Care Of System **434** State: **168** Local: 0 0 FFOS: 532 Award Sec Cat: Systems Operations Spring 10 Anticipated Fed Cat: S.T.P. Payments: 0 Date: Provide traffic signal interconnect and networking system on Rte. 21 from Baptist Church County: St. Louis Engineering: 78 0 0 0 Road to Rte. 141, Rte. 61 from I-55 to Mehl Avenue and Rte. 50 from Rte. 61/67 to Route: MO 21 Barracksview Road. Maximum CMAO funds - \$972,000. R/W: Job No.: 6P2257 Length: 10.29 MPO: Y Construction: 934 0 Fund Cat: Major Projects & Emerging Needs Fed: 747 State: 265 Local: 0 FFOS: 0 747 Award Sec Cat: Systems Operations Fall 09 Anticipated Fed Cat: C.M.A.Q. 0 Payments: 0 0 0 Date: Pavement treatment from St. Louis City limits to Bayless Avenue. County: St. Louis 68 0 0 0 Engineering: Route: MO 267 R/W: Job No.: 6S2105 Construction: 693 Length: **0.53** MPO: Y Fund Cat: Taking Care Of System AC-State: **554** State: **207** Local: 0 O FFOS: 0 Award Sec Cat: Rehab And Reconst Winter 10 Anticipated Fed Cat: S.T.P. Date: Payments: Bridge rehabilitation on south outer road I-270 over Coldwater Creek, Funded by County: St. Louis 0 Engineering: 60 GARVEE. Project involves bridge A0210. Part of the Safe and Sound program. OR 270 Route: R/W: Job No.: 6B0801K Construction: 441 0 Length: **0.02** MPO: Y **353** State: Fund Cat: Taking Care Of System AC-State: FFOS: 0 416 0 AFE Award Sec Cat: Rehab And Reconst 2012 Anticipated Fed Cat: Bridge 0 0 0 0 SOUND Payments: Date: Replace bridge and rebuild interchange at Dorsett Road, Cost-share project: St. Louis Co.-County: St. Louis 0 0 Engineering: 961 \$5.1 million, Dept. of Econ. Dev.- \$7 million, City of Maryland Heights- \$6.1 million, Route: **IS 270** MoDOT Econ. Dev.- \$7.88 million and SAFETEA-LU below the line earmark- \$1.44 R/W: 0 million MO093. Job No.: 6I1830B Construction: 14,255 Length: **0.40** MPO: Y Fund Cat: Major Projects & Emerging Needs AC-State: 7,127 State: 961 Local: 7,128 FFOS: 2,127 0 0 12,128 Federal Award Sec Cat: System Expansion Summer 09 Anticipated Fed Cat: Earmark 0 Payments: Oversight Date:

^{*} Subject to the approval of the Transportation Improvement Plan by the governing Metropolitan Planning Organization.





2217 St. Marys Blvd.

P.O. Box 270 Jefferson City, MO 65102 Phone (573) 526-8058 Fax (573) 526-8052

Construction contigency applied to construction cost in the year the project is awarded. STATE FISCAL YEAR PROJECT BUDGETING Three percent inflation compounded annually is applied to right-of-way and construction costs in program years 2, 3, 4, and 5. 7/2009-7/2010-7/2011-7/2012-7/2013-No inflation is applied to the Funding From Other Sources (FFOS) or Payments. 6/2010 6/2011 6/2012 6/2013 6/2014 Engineering includes PE costs, CE costs and R/W incidentals. Rehabilitate bridges at the I-64 directional interchange. Project involves bridges A4581, County: St. Louis Engineering: 342 0 A4580, A4650, A4651, A4652, A4653, A4654, and A4657. Route: **IS 270** R/W: Job No.: 6I1885 Length: **0.39** MPO: Y Construction: 4,377 Fund Cat: Taking Care Of System Fed: 3,502 State: **1,217** Local: 0 0 FFOS: 0 Federal Award Sec Cat: Rehab And Reconst Winter 10 Anticipated Fed Cat: Bridge Payments: 0 Oversight Date: Replace bridge at I-270 and Rte. N interchange. Project involves bridge L0745. County: St. Louis Engineering: 20 100 150 971 Route: IS 270 R/W: 0 Job No.: 6I1896 Length: 0.11 MPO: Y Construction: 0 0 0 12,606 Fund Cat: Taking Care Of System Fed: 11.078 State: 2,769 Local: FFOS: 0 0 0 Award Federal Sec Cat: Rehab And Reconst 2013 Anticipated Fed Cat: Bridge 0 0 Date: Oversight Payments: 0 Rehabilitate bridge decks over Rott Road and I-44. Project involves bridges A1026 and County: St. Louis 292 0 0 0 Engineering: A1006. Route: **IS 270** R/W: Job No.: 6I1965 Length: **0.48** MPO: Y Construction: 3,377 Fund Cat: Taking Care Of System AC-State: 2.702 State: 967 Local: 0 O FFOS: 0 Federal Award Sec Cat: Rehab And Reconst Winter 10 Anticipated Fed Cat: S.T.P. Date: Oversight Payments: Rehabilitate bridge over Marine Avenue. Project involves bridge A1487. County: St. Louis 0 Engineering: 85 0 Route: **IS 270** R/W: Job No.: 6I1978 Length: **0.10** MPO: Y Construction: 1,167 0 0 Fund Cat: Taking Care Of System AC-State: **934** State: **318** Local: FFOS: 0 0 0 Federal Award Sec Cat: Rehab And Reconst Summer 09 Anticipated Fed Cat: S.T.P. 0 Payments: 0 0 0 Date: Oversight Pavement treatment from north of I-44 to Clayton Road. County: St. Louis 0 0 Engineering: 145 Route: IS 270 R/W: 0 Job No.: 6I2010 Length: 4.60 MPO: Y Construction: 1,746 Fund Cat: Statewide Interstate And Major Bridge AC-State: **1,571** State: **320** Local: FFOS: 0 O 0 0 Federal Award Sec Cat: Preventative Maint Winter 10 Anticipated Fed Cat: I/M 0 Date: Oversight Payments:

^{*} Subject to the approval of the Transportation Improvement Plan by the governing Metropolitan Planning Organization.





2217 St. Marys Blvd.

P.O. Box 270 Jefferson City, MO 65102

Construction contigency applied to construction cost in the year the project is awarded. Three percent inflation compounded annually is applied to right-of-way and construction costs in program years 2, 3, 4, and 5. No inflation is applied to the Funding From Other Sources (FFOS) or Payments.

Phone (573) 526-8058 Fax (573) 526-8052 STATE FISCAL YEAR PROJECT BUDGETING 7/2010-7/2011-7/2012-

No inflation is applied to the Funding Engineering includes PE costs, CE cos			or rayments.					6/2010	6/2011	6/2012	6/2013	6/2014
County: St. Louis	Pavement t	treatment from	Clayton Road to I-70.			DETTE	Engineering:	75	488	0	0	0
Route: IS 270						ROAD	R/W:	0	0	0	0	0
Job No.: 6I2010B						7			-	· ·	· ·	
Length: 8.41	MPO: Y					1 1	Construction:	0	5,068	0	0	0
Fund Cat: Statewide Interstate And N	•		AC-State:	4,561	_	,070 Local:	FFOS:	0	0	0	0	0
Sec Cat: Preventative Maint	Award Date:	2011	Anticipated Fed Cat: I/M			ederal Oversight	Payments:	0	0	0	0	0
County: St. Louis	Pavement t	treatment at I-2	70 and I-70 ramps.				Engineering:	5	37	0	0	0
Route: IS 270							R/W:	0	0	0	0	0
Job No.: 6I2082												·
Length: 0.49	MPO: Y						Construction:	0	410	0	0	0
Fund Cat: Taking Care Of System			AC-State:	369	State:	83 Local:	o FFOS:	0	0	0	0	0
Sec Cat: Rehab And Reconst	Award Date:	2011	Anticipated Fed Cat: I/M				Payments:	0	0	0	0	0
County: St. Louis			on-ramp intersections on noi				Engineering:	63	0	0	0	0
Route: OR 270	Road, New	Halls Ferry Ro	ad, Florissant Road, Grahan	i Road and	a Belletor	itaine Road.	R/W:	0	0	0	0	0
Job No.: 6I2096										_		v
Length: 0.44	MPO: Y						Construction:	646	0	0	0	0
Fund Cat: Safety			Fed: 58 1	State:	128	Local:	o FFOS:	0	0	0	0	0
Sec Cat: Urban Safety	Award Date:	Spring 10	Anticipated Fed Cat: Safety	7			Payments:	0	0	0	0	0
County: St. Louis			70 from east of I-170 to west			f Lilac to east	Engineering:	5	77	0	0	0
Route: IS 270	Венетоптан	ne Koad and 1-/	0 from west of Union to east	oi Kingsn	ignway.	ROAD	R/W:	0	0	0	0	0
Job No.: 6I2130	MDO W					44	Construction:	0	710	0	0	0
Length: 1.87	MPO: Y		A.C. St-t	(20.	C4-4 1	153 Local:		U	/10	U	U	
Fund Cat: Statewide Interstate And M	•		AC-State:	639	State:	RRIGHTE	FFOS:	0	0	0	0	0
Sec Cat: Preventative Maint	Award Date:	2011	Anticipated Fed Cat: I/M			FUTUR	Payments:	0	0	0	0	0
County: St. Louis		t turn lane at th CMAQ funding	e intersection of northbound	I-270 and	eastbour	d Rte. 180.	Engineering:	36	0	0	0	0
Route: IS 270	MANIMUM	CMAQ rununing	; - \$255,000.				R/W:	0	0	0	0	n
Job No.: 612252												-
Length: 0.50	MPO: Y		n				Construction:	385	0	0	0	0
Fund Cat: Major Projects & Emergin	Ü		Fed: 25 4	State:	167	Local:	o FFOS:	254	0	0	0	0
Sec Cat: Systems Operations	Award Date:	Summer 09	Anticipated Fed Cat: C.M.A	A.Q.			Payments:	0	0	0	0	0

^{*} Subject to the approval of the Transportation Improvement Plan by the governing Metropolitan Planning Organization.

Jun-26-2009 **Section 4 - 17** District 6 TMA **Dollars in Thousands**





2217 St. Marys Blvd. P.O. Box 270

Jefferson City, MO 65102 Phone (573) 526-8058 Fax (573) 526-8052

Construction contigency applied to construction cost in the year the project is awarded. STATE FISCAL YEAR PROJECT BUDGETING Three percent inflation compounded annually is applied to right-of-way and construction costs in program years 2, 3, 4, and 5. 7/2009-7/2010-7/2011-7/2012-7/2013-No inflation is applied to the Funding From Other Sources (FFOS) or Payments. 6/2010 6/2011 6/2012 6/2013 6/2014 Engineering includes PE costs, CE costs and R/W incidentals. Safety improvement at Clayton Road. County: St. Louis Engineering: 19 Route: OR 270 R/W: Job No.: 6S2182 Construction: 61 Length: **0.10** MPO: Y Fund Cat: Taking Care Of System AC-State: **49** State: 31 Local: 0 0 FFOS: 60 Award Sec Cat: Systems Operations Spring 10 Anticipated Fed Cat: S.T.P. Payments: 0 Date: Add left turn lane for dual westbound lanes on Rte. 30, add left turn lane for dual County: St. Louis Engineering: 132 0 0 0 northbound lanes on Rte. 21, and add right turn lane on eastbound Rte. 30. Maximum Route: MO 30 CMAO funds - \$2.52 million. R/W: Job No.: 6S2054 Length: **0.22** MPO: Y Construction: 1,637 0 0 Fund Cat: Major Projects & Emerging Needs Fed: 1,310 State: 459 Local: FFOS: 0 1.310 Award Sec Cat: Systems Operations Fall 09 Anticipated Fed Cat: C.M.A.Q. 0 0 Payments: 0 0 Date: Resurfacing between Rte. 340 and Lindbergh Boulevard on Old Olive Street Road. County: St. Louis 168 0 0 0 Engineering: OR 340 Route: R/W: 10 Job No.: 6S1983 Construction: 1,390 Length: 0.09 MPO: Y Fund Cat: Taking Care Of System AC-State: **1,112** State: **456** Local: 0 O FFOS: 0 Award Sec Cat: Rehab And Reconst Winter 10 Anticipated Fed Cat: S.T.P. Date: Payments: Replace lighting facilities at Rte. 67. County: St. Louis 0 Engineering: 27 0 MO 340 Route: R/W: Job No.: 6S2176 Construction: 390 0 0 Length: **0.00** MPO: Y Fund Cat: Taking Care Of System AC-State: **312** State: **105** Local: FFOS: 0 0 0 Award Sec Cat: Systems Operations Winter 10 Anticipated Fed Cat: S.T.P. 0 Payments: 0 0 0 Date: Grading, paving and bridges from Bennington Road to I-270. Add lanes and reconstruct County: St. Louis 0 0 Engineering: 1,501 westbound Rte. D ramps at I-270. Project involves new bridges. Amendment 3 new major MO 364 Route: project. R/W: 0 Job No.: 6U1045B Length: **0.48** Construction: 22,644 Fund Cat: Amendment 3 AC-State: 19,316 State: 4,829 Local: 0 FFOS: 0 0 0 Federal Sec Cat: System Expansion Anticipated Fed Cat: S.T.P. Summer 09 Date: Oversight Payments:

Jun-26-2009 Section 4 - 18 District 6 TMA Dollars in Thousands

^{*} Subject to the approval of the Transportation Improvement Plan by the governing Metropolitan Planning Organization.





2217 St. Marys Blvd.

P.O. Box 270

Jefferson City, MO 65102 Phone (573) 526-8058 Fax (573) 526-8052

Construction contigency applied to c						
	annually is applied to right-of-way and construction costs in program years 2, 3, 4, and 5.		ISCAL YEA			
No inflation is applied to the Funding	7/2009- 6/2010	7/2010- 6/2011	7/2011- 6/2012	7/2012- 6/2013	7/2013- 6/2014	
Engineering includes PE costs, CE co County: St. Louis	Payament treatment from 0.25 mile south of 1.270 to the St. Louis City limits					
Route: MO 367	Engineerii	g: 117	0	0	0	0
Job No.: 6P2164	ROADS	7: 0	0	0	0	0
Length: 3.05	MPO: Y Construction	n: 1,079	0	0	0	0
Fund Cat: Taking Care Of System	AC States 962 States 222 Legals 0		0	0	0	
	BRIGHTER	S: U	U	U	U	0
Sec Cat: Preventative Maint	Award Date: Winter 10 Anticipated Fed Cat: S.T.P. Paymen	s: 0	0	0	0	0
County: St. Louis	Replace bridge at Rte. 40 westbound on-ramp from Chesterfield Airport Road. Project Engineerin	g: 136	0	0	0	0
Route: US 40	involves bridge A2168.	/· 0	0	0	0	0
Job No.: 6P1884						
Length: 0.12	MPO: Y Construction	n: 620	0	0	0	0
Fund Cat: Taking Care Of System	Fed: 496 State: 260 Local: 0 FFO	S: 0	0	0	0	0
Sec Cat: Rehab And Reconst	Award Winter 10 Anticipated Fed Cat: Bridge Paymen	s: 0	0	0	0	0
County: St. Louis	Rehabilitate bridge at Rte. 340. Project involves bridge A1681. Engineerin	g: 52	0	0	0	0
Route: US 40	R/V	<i>i</i> .	0	0	0	0
Job No.: 6P1900			-			
Length: 0.09	MPO: Y Construction	n: 681	0	0	0	0
Fund Cat: Taking Care Of System	AC-State: 545 State: 188 Local: 0 FFO	S: 0	0	0	0	0
Sec Cat: Rehab And Reconst	Award Date: Winter 10 Anticipated Fed Cat: S.T.P. Paymen	s: 0	0	0	0	0
County: St. Louis	Rehabilitate bridge at the Spirit of St. Louis Boulevard overpass. Project involves bridge Engineerin	g: 82	0	0	0	0
Route: US 40	A2169.	7. 0	0	0	0	0
Job No.: 6P1901			-	•		U
Length: 0.10	MPO: Y Construction	n: 917	0	0	0	0
Fund Cat: Taking Care Of System	AC-State: 734 State: 265 Local: 0 FFO	S: 0	0	0	0	0
Sec Cat: Rehab And Reconst	Award Date: Winter 10 Anticipated Fed Cat: S.T.P. Paymen	s: 0	0	0	0	0
County: St. Louis	Rehabilitate westbound bridge over Missouri River. Project involves bridge J1000R. Engineerin	g: 169	0	0	0	0
Route: US 40	R/V		0	0	0	0
Job No.: 6P1977				•		U U
Length: 0.22	MPO: Y Construction	n: 1,662	0	0	0	0
Fund Cat: Taking Care Of System	Fed: 1,330 State: 501 Local: 0	S: 0	0	0	0	0
Sec Cat: Rehab And Reconst	Award Date: Spring 10 Anticipated Fed Cat: Bridge Oversight Paymen	s: 0	0	0	0	0

^{*} Subject to the approval of the Transportation Improvement Plan by the governing Metropolitan Planning Organization.

Jun-26-2009 Section 4 - 19 District 6 TMA Dollars in Thousands





2217 St. Marys Blvd.

P.O. Box 270 Jefferson City, MO 65102

Phone (573) 526-8058 Fax (573) 526-8052 Construction contigency applied to construction cost in the year the project is awarded. STATE FISCAL YEAR PROJECT BUDGETING Three percent inflation compounded annually is applied to right-of-way and construction costs in program years 2, 3, 4, and 5. 7/2009-7/2010-7/2011-7/2012-7/2013-No inflation is applied to the Funding From Other Sources (FFOS) or Payments. 6/2010 6/2011 6/2012 6/2013 6/2014 Engineering includes PE costs, CE costs and R/W incidentals. ITS operations, staff and equipment at the Transportation Management Center (TMC) County: St. Louis Engineering: Route: US 40 R/W: 0 Job No.: 6Q2038C Construction: 850 0 Length: **0.21** MPO: Y Fund Cat: Taking Care Of System 0 State: Local: 0 0 FFOS: 0 Award Anticipated Fed Cat: State Sec Cat: Systems Operations N/A Payments: 0 0 Date: ITS operations at the Transportation Management Center (TMC) building. County: St. Louis Engineering: 1 0 0 0 Route: US 40 R/W: Job No.: 6Q2038D Length: 0.21 MPO: Y Construction: 1,400 0 0 Fund Cat: Taking Care Of System AC-State: State: 281 Local: 1,120 FFOS: 0 Award Sec Cat: Systems Operations N/A Anticipated Fed Cat: S.T.P. 0 0 Payments: 0 0 Date: Purchase of ITS equipment for 6Q2036, 6Q2037 and 6Q2037H. County: St. Louis 1 0 0 0 Engineering: Route: US 40 R/W: Job No.: 6Q2038F Construction: 750 Length: **0.21** MPO: Y Fund Cat: Taking Care Of System AC-State: **151** Local: **600** State: 0 O FFOS: 0 Award Sec Cat: Systems Operations 2010 Anticipated Fed Cat: S.T.P. Date: Payments: ITS operations, staff and equipment at the Transportation Management Center (TMC) County: St. Louis 0 Engineering: 0 0 building US 40 Route: R/W: Job No.: 6Q2039C Construction: 0 901 0 0 Length: **0.21** MPO: Y Fund Cat: Taking Care Of System Fed: 0 State: 902 Local: FFOS: 0 0 0 Award Anticipated Fed Cat: State Sec Cat: Systems Operations N/A 0 0 Payments: 0 0 Date: ITS operations at the Transportation Management Center (TMC) building. County: St. Louis 0 0 0 Engineering: Route: US 40 R/W: 0 Job No.: 6Q2039D Length: **0.21** Construction: 1,473 MPO: Y Fund Cat: Taking Care Of System AC-State: State: 296 Local: 1,178 FFOS: 0 0 0 Award Sec Cat: Systems Operations 2011 Anticipated Fed Cat: S.T.P. Payments:

Date:

Jun-26-2009 Section 4 - 20 District 6 TMA **Dollars in Thousands**

^{*} Subject to the approval of the Transportation Improvement Plan by the governing Metropolitan Planning Organization.





2217 St. Marys Blvd. P.O. Box 270

Jefferson City, MO 65102 Phone (573) 526-8058 Fax (573) 526-8052

Construction contigency applied to construction cost in the year the project is awarded. STATE FISCAL YEAR PROJECT BUDGETING Three percent inflation compounded annually is applied to right-of-way and construction costs in program years 2, 3, 4, and 5. 7/2009-7/2010-7/2011-7/2012-7/2013-No inflation is applied to the Funding From Other Sources (FFOS) or Payments. 6/2010 6/2011 6/2012 6/2013 6/2014 Engineering includes PE costs, CE costs and R/W incidentals. ITS system upgrades at the Transportation Management Center (TMC) building. County: St. Louis Engineering: Route: US 40 R/W: Job No.: 6Q2039F Construction: 788 0 Length: **0.21** MPO: Y Fund Cat: Taking Care Of System AC-State: **630** State: **159** Local: 0 0 FFOS: 0 Award Sec Cat: Systems Operations 2011 Anticipated Fed Cat: S.T.P. Payments: 0 Date: ITS operations, staff and equipment at the Transportation Management Center (TMC) County: St. Louis Engineering: 0 0 1 0 building. Route: US 40 R/W: 0 Job No.: 6Q2246C Length: 0.21 MPO: Y Construction: 0 0 928 0 Fund Cat: Taking Care Of System Fed: **0** State: 929 Local: 0 FFOS: 0 0 Award Sec Cat: Systems Operations 2012 Anticipated Fed Cat: State 0 0 Payments: 0 Date: ITS operations at the Transportation Management Center (TMC) building. County: St. Louis 0 0 1 0 Engineering: Route: US 40 R/W: Job No.: 6Q2246D Construction: 1,517 Length: **0.21** MPO: Y Fund Cat: Taking Care Of System AC-State: State: 304 Local: 1,214 0 O FFOS: 0 Award Sec Cat: Systems Operations 2012 Anticipated Fed Cat: S.T.P. Date: Payments: ITS system upgrades at the Transportation Management Center (TMC) building. County: St. Louis 0 Engineering: 0 US 40 Route: R/W: Job No.: 6Q2246F Construction: 0 812 0 Length: 0.21 MPO: Y Fund Cat: Taking Care Of System AC-State: **650** State: **163** Local: FFOS: 0 0 0 Award Sec Cat: Systems Operations 2012 Anticipated Fed Cat: S.T.P. 0 0 Payments: 0 0 Date: Pavement treatment from east of Williams Creek to the commuter parking lot entrance. County: St. Louis 0 0 Engineering: 68 Route: OR 44 R/W: 0 0 Job No.: 6I1967 Construction: 553 Length: **0.85** MPO: Y Fund Cat: Taking Care Of System AC-State: **442** State: **179** Local: FFOS: 0 0 0 Award Sec Cat: Rehab And Reconst Winter 10 Anticipated Fed Cat: S.T.P. Payments: Date:

^{*} Subject to the approval of the Transportation Improvement Plan by the governing Metropolitan Planning Organization.





2217 St. Marys Blvd.

P.O. Box 270 Jefferson City, MO 65102

Phone (573) 526-8058 Fax (573) 526-8052 Construction contigency applied to construction cost in the year the project is awarded. STATE FISCAL YEAR PROJECT BUDGETING Three percent inflation compounded annually is applied to right-of-way and construction costs in program years 2, 3, 4, and 5. 7/2009-7/2010-7/2011-7/2012-7/2013-No inflation is applied to the Funding From Other Sources (FFOS) or Payments. 6/2010 6/2011 6/2012 6/2013 6/2014 Engineering includes PE costs, CE costs and R/W incidentals. Restripe existing roadway back to 4 lanes in each direction and resurface pavement from County: St. Louis Engineering: 583 the Meramec River to I-55. Route: IS 44 R/W: Job No.: 6I2009 MPO: Y Construction: 7,689 Length: 13.62 AC-State: Fund Cat: Statewide Interstate And Major Bridge **6,920** State: **1,352** Local: 0 0 FFOS: 0 Award **Federal** Sec Cat: Rehab And Reconst Fall 09 Anticipated Fed Cat: I/M Payments: 0 Date: Oversight Bridge rehabilitation from Mraz overpass to Rte. 141. Project included bridges A3638, County: St. Louis Engineering: 199 0 0 0 A3856, A0775, and A3998. IS 44 Route: R/W: Job No.: 6I2168 Length: 2.42 MPO: Y Construction: 1,734 0 0 Fund Cat: Taking Care Of System Fed: 1,387 **546** Local: State: FFOS: 0 Federal Award Sec Cat: Preventative Maint Winter 10 Anticipated Fed Cat: Bridge 0 Date: Oversight Payments: 0 0 0 Expand existing park and ride facility at Rte. 141. Maximum CMAO funds \$160,000. County: St. Louis 18 0 0 0 Engineering: OR 44 Route: R/W: Job No.: 6I2253 Length: **0.09** Construction: 227 MPO: Y Fund Cat: Major Projects & Emerging Needs Fed: State: 85 Local: 0 160 0 O FFOS: 160 Award Sec Cat: Systems Operations Summer 09 Anticipated Fed Cat: C.M.A.Q. Date: Payments: ITS operation and expansion from Allenton Road/Six Flags exit to Rte. 50. County: St. Louis Engineering: 20 150 100 268 Route: IS 44 R/W: 0 Job No.: 6Q2039 Length: 14.43 MPO: Y Construction: 0 3,464 Fund Cat: Taking Care Of System AC-State: 2,771 State: 1,231 Local: 0 FFOS: 0 0 0 Federal Award 2013 Sec Cat: Systems Operations Anticipated Fed Cat: S.T.P. 0 0 0 0 Oversight Payments: Date: Pavement treatment from Rte. 21 to Mehl. County: St. Louis 0 Engineering: 121 Route: US 61 R/W: 0 Job No.: 6S2165 Construction: 1,134 Length: 2.78 MPO: Y **348** Local: Fund Cat: Taking Care Of System AC-State: **907** State: FFOS: 0 O 0 0 Award Sec Cat: Preventative Maint Winter 10 Anticipated Fed Cat: S.T.P. Payments: Date:

Jun-26-2009 Section 4 - 22 District 6 TMA Dollars in Thousands

^{*} Subject to the approval of the Transportation Improvement Plan by the governing Metropolitan Planning Organization.





2217 St. Marys Blvd.

P.O. Box 270 Jefferson City, MO 65102 Phone (573) 526-8058 Fax (573) 526-8052

Construction contigency applied to construction cost in the year the project is awarded. STATE FISCAL YEAR PROJECT BUDGETING Three percent inflation compounded annually is applied to right-of-way and construction costs in program years 2, 3, 4, and 5. 7/2009-7/2010-7/2011-7/2012-7/2013-No inflation is applied to the Funding From Other Sources (FFOS) or Payments. 6/2010 6/2011 6/2012 6/2013 6/2014 Engineering includes PE costs, CE costs and R/W incidentals. Replace lighting facilities at Clayton Road. Funding from District Operating budget. County: St. Louis Engineering: 35 Route: US 61 R/W: 0 Job No.: 6S2216 Construction: 265 0 Length: **0.10** MPO: Y Fund Cat: Taking Care Of System AC-State: **212** State: 88 Local: 0 0 FFOS: 260 Award Sec Cat: Systems Operations Anticipated Fed Cat: S.T.P. Spring 10 Payments: 0 Date: ADA Sidewalk improvements on Rte. 67 from I-270 to Old St. Charles Rd.; and on Rte. AC County: St. Louis Engineering: 229 0 0 from Rte. 67 (Lindbergh) to I-270. *Economic Recovery Project* Route: US 67 R/W: Job No.: 6P2283 Length: 7.54 MPO: Y Construction: 2,000 0 Fund Cat: Major Projects & Emerging Needs FFOS: 0 2,000 Award Sec Cat: System Expansion Summer 09 Anticipated Fed Cat: S.T.P. 0 Payments: 0 0 0 Date: Signal and lighting facilities at the intersection with Schuetz and Baur Rd. Funding from County: St. Louis 30 0 0 0 Engineering: District Operating budget. Route: US 67 R/W: Job No.: 6P2300 Construction: 214 Length: **0.04** MPO: Y Fund Cat: Taking Care Of System AC-State: **171** State: 73 Local: 0 O FFOS: 210 Award Sec Cat: Systems Operations Winter 10 Anticipated Fed Cat: S.T.P. Date: Payments: Provide ITS devices from Rte. 267 to the Missouri River. County: St. Louis 0 0 Engineering: 110 US 67 Route: R/W: Job No.: 6Q2037H Length: 37.01 Construction: 1,234 0 0 MPO: Y Fund Cat: Taking Care Of System AC-State: **987** State: **357** Local: FFOS: 0 0 0 Award Sec Cat: Systems Operations Fall 09 Anticipated Fed Cat: S.T.P. 0 0 Payments: 0 Date: Rehabilitate bridge at Earth City Expressway. Project involves bridge A3207. County: St. Louis 76 0 Engineering: 30 65 IS 70 Route: R/W: 0 0 Job No.: 6I2004 Length: **0.10** MPO: Y Construction: 1,099 Fund Cat: Statewide Interstate And Major Bridge Fed: State: 391 Local: FFOS: 0 O 0 0 Federal Award 2012 Anticipated Fed Cat: Bridge Sec Cat: Rehab And Reconst O Date: Oversight Payments:

^{*} Subject to the approval of the Transportation Improvement Plan by the governing Metropolitan Planning Organization.





2217 St. Marys Blvd.

P.O. Box 270 Jefferson City, MO 65102 Phone (573) 526-8058 Fax (573) 526-8052

Construction contigency applied to construction cost in the year the project is awarded. STATE FISCAL YEAR PROJECT BUDGETING Three percent inflation compounded annually is applied to right-of-way and construction costs in program years 2, 3, 4, and 5. 7/2009-7/2010-7/2011-7/2012-7/2013-No inflation is applied to the Funding From Other Sources (FFOS) or Payments. 6/2010 6/2011 6/2012 6/2013 6/2014 Engineering includes PE costs, CE costs and R/W incidentals. Rehabilitate bridge on the westbound Blanchette bridge over the Missouri River. Project County: St. Louis Engineering: 400 400 4,628 involves bridge L0561. Route: IS 70 R/W: 0 0 Job No.: 6I2005 Length: 0.34 MPO: Y Construction: 65,358 0 State: Fund Cat: Statewide Interstate And Major Bridge Fed: **56,628 14,158** Local: 0 0 FFOS: 0 Federal Award Sec Cat: Rehab And Reconst 2012 Anticipated Fed Cat: Bridge Payments: 0 Date: Oversight Pavement treatment from I-270 to Fee Fee Road. County: St. Louis Engineering: 167 0 0 0 Route: IS 70 R/W: Job No.: 6I2024 Length: 2.61 MPO: Y Construction: 1,706 0 0 Fund Cat: Statewide Interstate And Major Bridge AC-State: 1,535 State: **338** Local: FFOS: 0 Federal Award Sec Cat: Rehab And Reconst Winter 10 Anticipated Fed Cat: I/M 0 0 Oversight Payments: 0 0 Date: Restripe roadway to provide 3 lanes each direction from I-270 to I-170. Project is to County: St. Louis 213 0 0 0 Engineering: restripe back to the 3 lanes after I-64 construction is complete. Route: IS 70 R/W: Job No.: 6I2106B Length: **6.22** MPO: Y Construction: 1,645 Fund Cat: Taking Care Of System AC-State: 1,480 State: 378 Local: 0 O FFOS: 0 Federal Award Sec Cat: Routine Maintenance Winter 10 Anticipated Fed Cat: I/M Date: Oversight Payments: Resurfacing and roadway improvements from I-270 to Rte. 141. County: St. Louis 0 Engineering: 212 0 RT AB Route: R/W: 10 Job No.: 6S2081 1,774 Construction: 0 0 Length: **3.22** MPO: Y Fund Cat: Taking Care Of System AC-State: 1,419 State: 577 Local: FFOS: 0 0 0 Award Sec Cat: Rehab And Reconst Winter 10 Anticipated Fed Cat: S.T.P. 0 0 Payments: 0 0 Date: Bridge improvements over Caulks Creek. Project involves bridge Z0787. County: St. Louis 86 0 0 Engineering: 40 Route: RT CC R/W: 0 Job No.: 6S1980 Construction: 956 Length: 0.10 MPO: Y Fund Cat: Taking Care Of System AC-State: **765** State: **317** Local: FFOS: 0 O 0 0 Award Sec Cat: Rehab And Reconst 2011 Anticipated Fed Cat: S.T.P. 0 Payments: Date:

Jun-26-2009 Section 4 - 24 District 6 TMA Dollars in Thousands

^{*} Subject to the approval of the Transportation Improvement Plan by the governing Metropolitan Planning Organization.





2217 St. Marys Blvd.

P.O. Box 270

Jefferson City, MO 65102 Phone (573) 526-8058 Fax (573) 526-8052

Construction contigency applied to construction cost in the year the project is awarded. STATE FISCAL YEAR PROJECT BUDGETING Three percent inflation compounded annually is applied to right-of-way and construction costs in program years 2, 3, 4, and 5. 7/2009-7/2010-7/2011-7/2012-7/2013-No inflation is applied to the Funding From Other Sources (FFOS) or Payments. 6/2010 6/2011 6/2012 6/2013 6/2014 Engineering includes PE costs, CE costs and R/W incidentals. Resurfacing from Rte. 115 (Natural Bridge Road) to Rte. 180 (St. Charles Rock Road). County: St. Louis Engineering: 99 Route: RT EE R/W: 0 Job No.: 6S1973 Construction: 1,083 0 Length: 1.37 MPO: Y Fund Cat: Taking Care Of System AC-State: **866** State: **316** Local: 0 0 FFOS: 0 Award Anticipated Fed Cat: S.T.P. Sec Cat: Rehab And Reconst Winter 10 Payments: 0 Date: Pavement treatment and curb repair from Conway Road to Rte. 100. County: St. Louis Engineering: 15 189 0 0 Route: RT JJ R/W: 0 Job No.: 6S1859 Length: 2.26 MPO: Y Construction: 0 2,688 Fund Cat: Taking Care Of System AC-State: State: 742 Local: 2,150 FFOS: 0 0 0 Award Sec Cat: Rehab And Reconst 2011 Anticipated Fed Cat: S.T.P. 0 0 Payments: 0 Date: Complete signal and lighting facility reconstruction with new ADA facilities at Nebraska County: St. Louis City 31 0 0 0 Engineering: Avenue. Route: MO 30 R/W: Job No.: 6P2282 Construction: 300 Length: 0.10 MPO: Y Fund Cat: Safety 270 State: 0 Fed: 61 Local: 0 O FFOS: 0 Award Sec Cat: Urban Safety Spring 10 Anticipated Fed Cat: Safety Date: Payments: Replace bridge over Arsenal Street. Project involves bridge A2304. County: St. Louis City 0 Engineering: 276 0 IS 44 Route: R/W: Job No.: 6I1968 Length: 0.12 MPO: Y Construction: 2,624 0 0 Fund Cat: Taking Care Of System **801** Local: Fed: 2.099 State: FFOS: 0 0 0 Federal Award Fall 09 Sec Cat: Rehab And Reconst Anticipated Fed Cat: **Bridge** 0 Payments: 0 0 0 Oversight Date: Replace bridges at Delor Street and Holly Hills Road over I-55. Project involves bridges County: St. Louis City 0 0 Engineering: 390 A1081R and A1078R. Route: IS 55 R/W: 0 Job No.: 6I1541C Length: **0.20** MPO: Y Construction: 3,053 Fund Cat: Taking Care Of System AC-State: **2,442** State: **1,001** Local: FFOS: 0 0 0 Federal Award Sec Cat: Rehab And Reconst Anticipated Fed Cat: S.T.P. Spring 10 0 Date: Oversight Payments:

^{*} Subject to the approval of the Transportation Improvement Plan by the governing Metropolitan Planning Organization.





2217 St. Marys Blvd.

P.O. Box 270 Jefferson City, MO 65102 Phone (573) 526-8058 Fax (573) 526-8052

Construction contigency applied to co Three percent inflation compounded		ISCAL YE				
No inflation is applied to the Funding Engineering includes PE costs, CE co	7/2009- 6/2010	7/2010- 6/2011	7/2011- 6/2012	7/2012- 6/2013	7/2013- 6/2014	
County: St. Louis City	Roadway improvements from south of the Poplar Street Bridge to the I-44/I-55 Engineering	: 129	0	0	0	0
Route: IS 55	interchange.	. 0	0	0	0	0
Job No.: 612080			•	v		· ·
Length: 1.63	MPO: Y Construction	1,147	0	0	0	0
Fund Cat: Taking Care Of System	AC-State: 1,032 State: 244 Local: 0 FFOS	: 0	0	0	0	0
Sec Cat: Rehab And Reconst	Award Date: Winter 10 Anticipated Fed Cat: I/M Description Federal Oversight Payments	: 0	0	0	0	0
County: St. Louis City	Replace lighting on double deck structure and Poplar Street Bridge from east of Kingshighway to Poplar Street Bridge. Project involves bridges A15017, A15172 and	50	50	686	0	0
Route: IS 64	A15231.	. 0	0	0	0	0
Job No.: 610985	NDO V		0	10 (22	0	
Length: 3.52 Fund Cat: Taking Care Of System	MPO: Y AC-State: 9,560 State: 1,848 Local: 0 Construction	: 0	0	10,622	0	
rund Cat. Taking Care Of System	FFOS	: 0	0	0	0	0
Sec Cat: Rehab And Reconst	Award Date: Anticipated Fed Cat: I/M Descript Federal Oversight Payments	: 0	0	0	0	0
County: St. Louis City	Seismic retrofit and replace drainage system from west of 11th Street to west of 7th Street. Project involves bridge A15017. Engineering	: 888	0	0	0	0
Route: IS 64	R/W	. 0	0	0	0	0
Job No.: 6I0985J Length: 0.22	MPO: Y Construction	11,583	0	0	0	0
Fund Cat: Taking Care Of System	AC-State: 10.425 State: 2.046 Local: 0	,				
Tund Cat. Taking Care of System	Award	: 0	0	0	0	0
Sec Cat: Rehab And Reconst	Date: Fall by Anticipated Fed Cat: 1/M Oversight Payments	: 0	0	0	0	0
County: St. Louis City	Seismic retrofit work next to General Services Administration federal building between 11th Street and 14th Street. Project involves bridge A15017.	381	0	0	0	0
Route: IS 64	R/W	. 0	0	0	0	0
Job No.: 610985M					•	•
Length: 0.16	MPO: Y Construction	4,825	0	0	0	0
Fund Cat: Taking Care Of System	AC-State: 4,342 State: 864 Local: 0 FFOS	: 0	0	0	0	0
Sec Cat: Rehab And Reconst	Award Date: Fall 09 Anticipated Fed Cat: I/M Oversight Payments	: 0	0	0	0	0
County: St. Louis City	Seismic retrofit, replace drainage system and bridge maintenance from 20th Street to 21st Street Includes retrofit at Romp O. Project involves bridges A15017 and A15021 Engineering	50	523	0	0	0
Route: IS 64	Street. Includes retrofit at Ramp O. Project involves bridges A15017 and A15231. R/W	. 0	0	0	0	0
Job No.: 610985O			•	v	•	Ů
Length: 0.23	MPO: Y Construction	: 0	7,152	0	0	0
Fund Cat: Taking Care Of System	AC-State: 6,437 State: 1,288 Local: 0 FFOS	: 0	0	0	0	0
Sec Cat: Rehab And Reconst	Award Date: Summer 10 Anticipated Fed Cat: I/M Description Federal Oversight Payments	: 0	0	0	0	0

^{*} Subject to the approval of the Transportation Improvement Plan by the governing Metropolitan Planning Organization.

Jun-26-2009 **Section 4 - 26** District 6 TMA **Dollars in Thousands**





2217 St. Marys Blvd. P.O. Box 270

Jefferson City, MO 65102 Phone (573) 526-8058 Fax (573) 526-8052

Construction contigency applied to construction cost in the year the project is awarded. STATE FISCAL YEAR PROJECT BUDGETING Three percent inflation compounded annually is applied to right-of-way and construction costs in program years 2, 3, 4, and 5. 7/2009-7/2010-7/2011-7/2012-7/2013-No inflation is applied to the Funding From Other Sources (FFOS) or Payments. 6/2010 6/2011 6/2012 6/2013 6/2014 Engineering includes PE costs, CE costs and R/W incidentals. Bridge maintenance from 7th Street to 21st Street. 3 disconnected sections - 7th Street to County: St. Louis City Engineering: 618 0 14th Street, 16th Street to 18th Street and 20th Street to 21st Street. Route: IS 64 R/W: Job No.: 610985P Length: 1.22 MPO: Y Construction: 8,568 AC-State: Fund Cat: Taking Care Of System 7,711 State: 1,475 Local: 0 0 0 FFOS: 0 Federal Award Sec Cat: Rehab And Reconst Winter 10 Anticipated Fed Cat: I/M Payments: 0 Oversight Date: Add ramps and auxiliary lanes at Tower Grove Ave and replace Newstead Ave, Tower County: St. Louis City Engineering: 50 50 50 982 Grove Ave and Taylor Ave bridges from Kingshighway Blvd to Boyle Ave. Cost share Route: IS 64 project with Washington University Medical Center. \$4 million in 2012 and 2013. R/W: 21 Job No.: 6I1248 Length: 0.10 MPO: Y Construction: 0 0 0 16,213 Fund Cat: Major Projects & Emerging Needs AC-State: 9,691 State: 247 Local: 7,428 FFOS: 0 14,837 20 Federal Award Sec Cat: System Expansion 2013 Anticipated Fed Cat: S.T.P. 0 Oversight Payments: 0 0 Date: Replace bridge at Jefferson Avenue. Project involves bridge A0839R. County: St. Louis City 50 521 0 0 Engineering: Route: IS 64 R/W: Job No.: 6I1897 Length: **0.47** MPO: Y Construction: 7,687 Fund Cat: Taking Care Of System Fed: 6,150 State: 2,108 Local: 0 O FFOS: 0 Federal Award Sec Cat: Rehab And Reconst Fall 10 Anticipated Fed Cat: Bridge Date: Oversight Payments: Bridge deck repair and resurface the westbound I-64 off-ramp at 9th Street. Project County: St. Louis City 0 0 Engineering: 209 involves bridge A1516. IS 64 Route: R/W: Job No.: 6I2022 Length: **0.75** MPO: Y Construction: 2,676 0 0 Fund Cat: Taking Care Of System **744** Local: Fed: 2,141 State: FFOS: 0 0 0 Federal Award Fall 09 Sec Cat: Preventative Maint Anticipated Fed Cat: **Bridge** 0 Payments: 0 0 Oversight Date: Construct new Mississippi River Bridge over Mississippi River. Project let by MoDOT with County: St. Louis City 0 0 Engineering: 16,946 \$213 million in funding from IDOT, a SAFETEA-LU earmark of \$75 million for Missouri Route: IS 70 and a GARVEE loan. R/W: 0 Job No.: 610984 Length: **0.10** MPO: Y Construction: 190,563 Fund Cat: Major Projects & Emerging Needs AC-State: 13,557 State: 3,389 Local: 190,563 FFOS: 190,563 0 0 Federal Award Sec Cat: System Expansion Fall 09 Anticipated Fed Cat: Earmark 0 Date: Oversight Payments:

Jun-26-2009 Section 4 - 27 District 6 TMA Dollars in Thousands

^{*} Subject to the approval of the Transportation Improvement Plan by the governing Metropolitan Planning Organization.





2217 St. Marys Blvd.

P.O. Box 270

Jefferson City, MO 65102 Phone (573) 526-8058 Fax (573) 526-8052

Construction contigoney applied to co	struction cost in the year the project is awarded.				one (573) 526-80		0 0002
Three percent inflation compounded	nnually is applied to right-of-way and construction costs in program years 2, 3, 4, and 5.	\vdash	7/2009-	SCAL YEA 7/2010-	R PROJE 7/2011-	CT BUDGE 7/2012-	7/2013-
No inflation is applied to the Funding Engineering includes PE costs, CE costs	From Other Sources (FFOS) or Payments. is and R/W incidentals.		6/2010	6/2011	6/2012	6/2013	6/2014
County: St. Louis City	Construct new Mississippi River Bridge from North Broadway to the Missouri approach of Fn	gineering:	1,374	0	0	0	0
Route: IS 70	the Mississippi River. Project let by MoDOT with \$213 million in funding from IDOT, a SAFETEA-LU earmark of \$75 million for Missouri and a GARVEE loan.		0	0	0	•	
Job No.: 6I0984B	SATE LEVE COMMARK OF \$13 minion for Anssoure and a GARAGE IVan.	R/W:	U	U	U	0	U
Length: 1.44		nstruction:	17,435	0	0	0	0
Fund Cat: Major Projects & Emergin		FFOS:	17,435	0	0	0	0
Sec Cat: System Expansion	Award Date: Fall 09 Anticipated Fed Cat: Earmark Federal Oversight	Payments:	0	0	0	0	0
County: St. Louis City	Construct new Mississippi River Bridge from the Mississippi River to Rte. 3 in Illinois (Illinois approach). Project let by MoDOT with \$213 million in funding from IDOT, a	gineering:	4,580	0	0	0	0
Route: IS 70	SAFETEA-LU earmark of \$75 million for Missouri and a GARVEE loan.	R/W:	0	0	0	0	0
Job No.: 610984C	NO V		50.003	0	0	•	
Length: 0.10 Fund Cat: Major Projects & Emergin		nstruction:	59,902	0	0	0	U
rund Cat. Major Frojects & Emergi		FFOS:	59,902	0	0	0	0
Sec Cat: System Expansion		Payments:	0	0	0	0	0
County: St. Louis City	Bridge improvements on Poplar Street Bridge. Project involves bridge A15007. Cost participation project with IDOT.	gineering:	50	276	0	0	0
Route: IS 70	parateparate project man 12 o 11	R/W:	0	0	0	0	0
Job No.: 6I1996 Length: 0.77	MPO: Y	nstruction:	0	3,390	0	0	0
Fund Cat: Taking Care Of System	AC-State: 1,744 State: 326 Local: 1,646						
•	Award	FFOS:	0	1,646	0	0	0
Sec Cat: Rehab And Reconst		Payments:	0	0	0	0	0
County: St. Louis City	Pavement improvements from I-44/I-55 to Washington Avenue. *Economic Recovery Project*	gineering:	481	0	0	0	0
Route: OR 70	Troject	R/W:	0	0	0	0	0
Job No.: 612092	NOO V		5 000	0	0	0	0
Length: 0.57 Fund Cat: Taking Care Of System	MPO: Y Fed: 5,000 State: 481 Local: 0	nstruction:	5,000	U	U	U	
Fund Cat: Taking Care Of System		FFOS:	5,000	0	0	0	0
Sec Cat: Rehab And Reconst	Award Date: Summer 09 Anticipated Fed Cat: S.T.P.	Payments:	0	0	0	0	0
County: St. Louis City	Construction of connections from the new Mississippi River Bridge to I-70 west and to St. Louis City at Cass Avenue. Project funded with a GARVEE loan.	gineering:	800	2,940	0	0	0
Route: IS 70 Job No.: 6U1086		R/W:	0	0	0	0	0
Length: 0.52	MPO: Y	nstruction:	0	46,158	0	0	0
Fund Cat: Major Projects & Emergin	g Needs AC-State: 44,908 State: 4,990 Local: 0	FFOS:	0	44,814	0	0	0
Sec Cat: System Expansion	Award Date: Anticipated Fed Cat: I/M Oversight Federal Oversight	Payments:	0	0	0	0	0

^{*} Subject to the approval of the Transportation Improvement Plan by the governing Metropolitan Planning Organization.

Jun-26-2009 Section 4 - 28 District 6 TMA **Dollars in Thousands**





2217 St. Marys Blvd.

P.O. Box 270 Jefferson City, MO 65102 Phone (573) 526-8058 Fax (573) 526-8052

Construction contigency applied to construction cost in the year the project is awarded. STATE FISCAL YEAR PROJECT BUDGETING Three percent inflation compounded annually is applied to right-of-way and construction costs in program years 2, 3, 4, and 5. 7/2009-7/2010-7/2011-7/2012-7/2013-No inflation is applied to the Funding From Other Sources (FFOS) or Payments. 6/2010 6/2011 6/2012 6/2013 6/2014 Engineering includes PE costs, CE costs and R/W incidentals. New bridge over I-70 at Cass Avenue and pavement, drainage, signals, and lighting at County: St. Louis City Engineering: 75 469 Broadway and Cass Avenue intersection. Involves bridge A6426. Project funded with a Route: IS 70 GARVEE loan. R/W: 0 Job No.: 6U1086C Length: **0.52** MPO: Y Construction: 6,979 AC-State: 6,281 State: 1,242 Local: 0 Fund Cat: Major Projects & Emerging Needs 0 0 FFOS: 0 6,776 Federal Award Sec Cat: System Expansion Fall 10 Anticipated Fed Cat: I/M Payments: 0 Oversight Date: Demolition contract for the Mississippi River Bridge projects from the new MRB to I-70 County: St. Louis City Engineering: 168 0 0 0 west and to St. Louis City at Cass Avenue. Funding from a GARVEE loan. Route: IS 70 R/W: Job No.: 6U1086D Construction: Length: 0.52 MPO: Y 1,726 0 Fund Cat: Major Projects & Emerging Needs AC-State: 1,553 State: 341 Local: FFOS: 0 1,726 Federal Award Sec Cat: System Expansion Spring 10 Anticipated Fed Cat: I/M 0 0 Date: Oversight Payments: 0 0 Rehabilitate bridge at Adelaide Avenue. Project involves bridge A7165. County: St. Louis City 761 0 0 0 Engineering: Route: RT H R/W: Job No.: 6S1972 Construction: 10,813 Length: **0.10** MPO: Y Fund Cat: Taking Care Of System 8,650 2,924 0 Fed: State: Local: 0 O FFOS: 0 Award Sec Cat: Rehab And Reconst Summer 09 Anticipated Fed Cat: Bridge Date: Payments: Municipal dock improvements. *Economic Recovery Project* County: St. Louis City 0 Engineering: 57 0 St. Louis Regional Port R/W: Job No.: 6W0001 Construction: 343 0 0 Length: **0.00** MPO: Y Fund Cat: Major Projects & Emerging Needs Fed: FFOS: 343 0 0 Award Anticipated Fed Cat: S.T.P. Sec Cat: System Expansion Winter 10 0 Payments: 0 0 0 Date: On-call interstate concrete pavement repair at various locations in St. Louis metro area. County: Various 0 0 Engineering: 28 Route: Various R/W: 0 Job No.: 2I2162K Construction: 395 Length: 0.00 MPO: Y Fund Cat: Statewide Interstate And Major Bridge 0 State: 423 Fed: Local: FFOS: 0 0 0 Award Sec Cat: Preventative Maint Spring 10 Anticipated Fed Cat: State Payments: Date:

Jun-26-2009 Section 4 - 29 District 6 TMA Dollars in Thousands

^{*} Subject to the approval of the Transportation Improvement Plan by the governing Metropolitan Planning Organization.





2217 St. Marys Blvd.

P.O. Box 270

Jefferson City, MO 65102 Phone (573) 526-8058 Fax (573) 526-8052

Construction contigency applied to co		STATE FISCAL YEAR PROJECT BUDGETING					
Three percent inflation compounded	nnually is applied to right-of-way and construction costs in program years 2, 3, 4, and 5.	7/2009-	1SCAL YEA 7/2010-	AR PROJE 7/2011-	CT BUDGE 7/2012-	7/2013-	
No inflation is applied to the Funding Engineering includes PE costs, CE co	6/2010	6/2011	6/2011	6/2013	6/2014		
County: Various	On-call interstate asphalt pavement repair at various locations in Franklin and Jefferson Engineering	: 28	0	0	0	0	
Route: Various	Counties.		•	•	•	Ü	
Job No.: 2I2162L	R/W	: 0	0	0	0	0	
Length: 0.00	MPO: Y Construction	: 395	0	0	0	0	
$Fund\ Cat: \textbf{Statewide\ Interstate\ And}$	ajor Bridge Fed: 0 State: 423 Local: 0 FFOS	: 0	0	0	0	0	
Sec Cat: Preventative Maint	Award Date: Spring 10 Anticipated Fed Cat: State Payments	: 0	0	0	0	0	
County: Various	On-call interstate asphalt pavement repair at various locations in St. Charles and St. Louis Engineering	: 28	0	0	0	0	
Route: Various	Counties and St. Louis City.	. 0	0	0	0	0	
Job No.: 2I2162M	IV W					U	
Length: 0.00	MPO: Y Construction	: 395	0	0	0	0	
Fund Cat: Statewide Interstate And	FFOS	: 0	0	0	0	0	
Sec Cat: Preventative Maint	Award Date: Spring 10 Anticipated Fed Cat: State Payments	: 0	0	0	0	0	
County: Various	Asphalt shoulder repair on various major routes in District 6. Engineering	: 31	0	0	0	0	
Route: Various	R/W	: 0	0	0	0	0	
Job No.: 6I2123B	MPO: Y Construction	304	0	0	0	0	
Length: 0.00 Fund Cat: Taking Care Of System	AC State: 242 State: 92 Level: 0						
rund Cat. Taking Care Of System	Award	: 0	0	0	0	0	
Sec Cat: Preventative Maint	Date: Spring 10 Anticipated Fed Cat: S.T.P. Payments	: 0	0	0	0	0	
County: Various	Bridge maintenance at various locations in St. Louis County, St. Louis City and Jefferson Engineering County.	: 115	0	0	0	0	
Route: Various	R/W	: 0	0	0	0	0	
Job No.: 6I2171			0	0	0	0	
Length: 0.00	MPO: Y Construction AC States 916 States 210 Leads 0	: 1,020	0	U	0	0	
Fund Cat: Taking Care Of System	AC-State: 816 State: 319 Local: 0 FFOS	: 0	0	0	0	0	
Sec Cat: Preventative Maint	Date: Winter 10 Anticipated Fed Cat: S.T.P. Payments	: 0	0	0	0	0	
County: Various	Roadway improvements on various routes in District 6. Engineering	: 50	72	0	0	0	
Route: Various	R/W	: 0	0	0	0	0	
Job No.: 6L1100	MPO: Y Construction	: 0	925	0	0	0	
Length: 0.00 Fund Cat: Taking Care Of System	Fod: 0 State: 1 047 Lead: 0						
·	Award	: 0	0	0	0	0	
Sec Cat: Low Type Resurfacing	Date: 2011 Anticipated Fed Cat: State Payments	: 0	0	0	0	0	

^{*} Subject to the approval of the Transportation Improvement Plan by the governing Metropolitan Planning Organization.

Jun-26-2009 Section 4 - 30 District 6 TMA Dollars in Thousands





2217 St. Marys Blvd.

P.O. Box 270 Jefferson City, MO 65102

Phone (573) 526-8058 Fax (573) 526-8052 Construction contigency applied to construction cost in the year the project is awarded. STATE FISCAL YEAR PROJECT BUDGETING Three percent inflation compounded annually is applied to right-of-way and construction costs in program years 2, 3, 4, and 5. 7/2009-7/2010-7/2011-7/2012-7/2013-No inflation is applied to the Funding From Other Sources (FFOS) or Payments. 6/2010 6/2011 6/2012 6/2013 6/2014 Engineering includes PE costs, CE costs and R/W incidentals. Milling rumble strips in the edgeline on various major routes in District 6. Funded by County: Various Engineering: 29 **MoDOT Operations.** Route: Various R/W: 0 Job No.: 6P1979 Construction: 410 0 Length: **0.00** MPO: Y Fund Cat: Safety 0 State: 439 Local: 0 0 FFOS: 410 Award Anticipated Fed Cat: State Sec Cat: Safety Spring 10 Payments: 0 Date: Bridge improvements on various routes in the St. Louis area. County: Various Engineering: 1 1.892 0 Route: Various R/W: Job No.: 6P2040 Length: 0.00 MPO: Y Construction: 28,387 Fund Cat: Taking Care Of System AC-State: 24,224 State: 6,056 Local: 0 FFOS: 0 0 Award Sec Cat: Rehab And Reconst 2011 Anticipated Fed Cat: S.T.P. 0 Payments: 0 0 Date: Pavement treatments on various routes in the St. Louis area. County: Various 1 351 0 0 Engineering: Various Route: R/W: Job No.: 6P2041 Construction: 5,253 Length: **0.00** MPO: Y Fund Cat: Taking Care Of System AC-State: **4,202** State: **1,403** Local: 0 0 O FFOS: Award Sec Cat: Rehab And Reconst 2011 Anticipated Fed Cat: S.T.P. Date: Payments: Bridge, pavement and traffic systems preservation and operational improvements on County: Various 0 Engineering: 0 189 various routes in the St. Louis area. Various Route: R/W: Job No.: 6P2044 Construction: 0 2,820 0 0 Length: **0.00** MPO: Y Fund Cat: Taking Care Of System AC-State: 2,256 State: 753 Local: FFOS: 0 0 0 Award Sec Cat: Preventative Maint N/A Anticipated Fed Cat: S.T.P. 0 0 Payments: 0 0 Date: Signal optimizations in St. Louis, St. Charles and Jefferson Counties. County: Various 0 0 Engineering: Maximum CMAQ funds - \$279,000. Route: Various R/W: 0 Job No.: 6P2256 Construction: 14 Length: 0.00 MPO: Y Fund Cat: Taking Care Of System Fed: State: 3 Local: 0 11 FFOS: 0 0 11 Award Sec Cat: Systems Operations N/A Anticipated Fed Cat: C.M.A.Q. 0 Payments: Date:

^{*} Subject to the approval of the Transportation Improvement Plan by the governing Metropolitan Planning Organization.





2217 St. Marys Blvd.

P.O. Box 270 Jefferson City, MO 65102

Phone (573) 526-8058 Fax (573) 526-8052 Construction contigency applied to construction cost in the year the project is awarded. STATE FISCAL YEAR PROJECT BUDGETING Three percent inflation compounded annually is applied to right-of-way and construction costs in program years 2, 3, 4, and 5. 7/2009-7/2010-7/2011-7/2012-7/2013-No inflation is applied to the Funding From Other Sources (FFOS) or Payments. 6/2010 6/2011 6/2012 6/2013 6/2014 Engineering includes PE costs, CE costs and R/W incidentals. Provide traffic signal interconnect and networking system Rte. 67 from Rte. 94 to Rte. 367, County: Various Engineering: 157 Rte. AC from Hazelwood Central to Rte. 67 and Rte. 367 from I-270 to Jennings Station Route: Various Road. Maximum CMAO funds - \$1.7 million. R/W: Job No.: 6P2258 Construction: 2,139 0 Length: **0.00** MPO: Y Fund Cat: Major Projects & Emerging Needs State: **617** Local: 0 0 FFOS: 1,680 Award Sec Cat: Systems Operations Fall 09 Anticipated Fed Cat: C.M.A.Q. Payments: 0 Date: On call work zone enforcement on various routes. County: Various Engineering: 1 0 0 0 Route: Various R/W: Job No.: 6P2293 Length: **0.00** MPO: Y Construction: 20 0 0 0 Fund Cat: Safety Fed: 18 State: 3 Local: FFOS: 0 0 Award Sec Cat: Urban Safety 2010 Anticipated Fed Cat: Safety 0 0 Payments: 0 0 Date: ITS maintenance and operations at various locations. County: Various 0 0 0 1 Engineering: Route: Various R/W: 0 Job No.: 6Q2037E Construction: 983 Length: **0.00** MPO: Y Fund Cat: Taking Care Of System AC-State: **198** Local: **786** State: 0 0 0 FFOS: Award Sec Cat: Systems Operations N/A Anticipated Fed Cat: S.T.P. Date: Payments: Motorists Assist operations and staff in District 6. These funds will be transferred to the County: Various 0 Engineering: 0 0 District Operations budget. Route: Various R/W: Job No.: 6Q2038B MPO: Y Construction: 2,000 0 0 Length: **0.00** Fund Cat: Taking Care Of System Fed: 0 State: 2,000 Local: 0 FFOS: 0 0 0 Award Sec Cat: Systems Operations N/A Anticipated Fed Cat: State 0 0 Payments: 0 0 Date: ITS maintenance and operations at various locations in District 6. County: Various 0 0 Engineering: Route: Various R/W: 0 Job No.: 6Q2038E Length: **0.00** Construction: 900 MPO: Y Fund Cat: Taking Care Of System AC-State: **720** State: **181** Local: FFOS: 0 0 0 Award Sec Cat: Systems Operations N/A Anticipated Fed Cat: S.T.P. Payments: Date:

Jun-26-2009 Section 4 - 32 District 6 TMA Dollars in Thousands

^{*} Subject to the approval of the Transportation Improvement Plan by the governing Metropolitan Planning Organization.





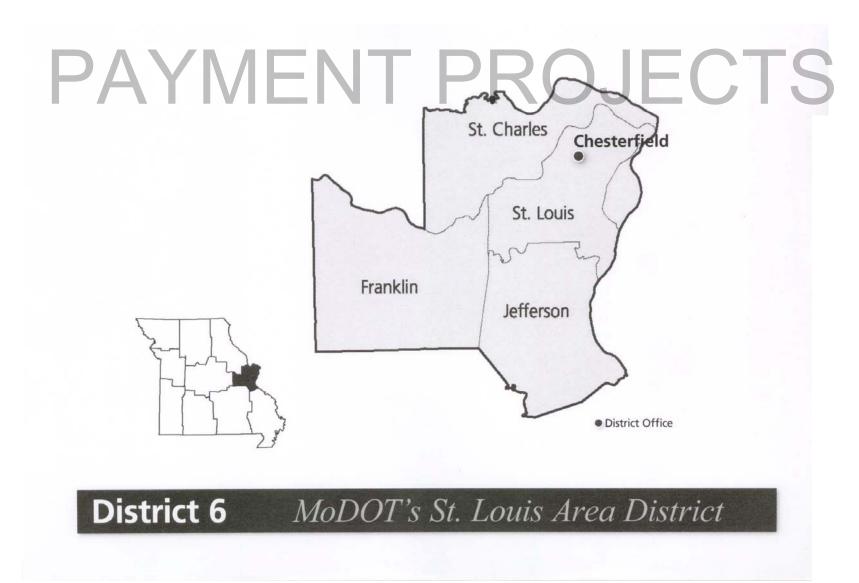
2217 St. Marys Blvd. P.O. Box 270

Jefferson City, MO 65102 Phone (573) 526-8058 Fax (573) 526-8052

Construction contigency applied to construction cost in the year the project is awarded. STATE FISCAL YEAR PROJECT BUDGETING Three percent inflation compounded annually is applied to right-of-way and construction costs in program years 2, 3, 4, and 5. 7/2009-7/2010-7/2011-7/2012-7/2013-No inflation is applied to the Funding From Other Sources (FFOS) or Payments. 6/2010 6/2011 6/2012 6/2013 6/2014 Engineering includes PE costs, CE costs and R/W incidentals. Motorist Assist operations and staff in District 6. These funds will be transferred to the County: Various Engineering: 0 **District Operations budget.** Route: Various R/W: Job No.: 6Q2039B Construction: 2,101 Length: **0.00** MPO: Y Fund Cat: Taking Care Of System Fed: 0 State: 2,101 Local: 0 0 FFOS: 0 Award Sec Cat: Systems Operations N/A Anticipated Fed Cat: State Payments: 0 Date: ITS maintenance and operations at various locations. County: Various Engineering: 0 0 0 Route: Various R/W: Job No.: 6Q2039E Length: **0.00** MPO: Y Construction: 0 948 Fund Cat: Taking Care Of System AC-State: **191** Local: **758** State: FFOS: 0 0 Award Sec Cat: Systems Operations 2011 Anticipated Fed Cat: S.T.P. 0 0 Payments: 0 Date: Motorists Assist operations and staff in District 6. These funds will be transferred to the County: Various 0 0 0 0 Engineering: **District Operations budget.** Route: Various R/W: Job No.: 6Q2246B Construction: 2,164 Length: **0.00** MPO: Y Fund Cat: Taking Care Of System Fed: 0 State: 2,164 0 Local: 0 O FFOS: 0 Award Sec Cat: Systems Operations N/A Anticipated Fed Cat: State Date: Payments: ITS maintenance and operations at various locations. County: Various 0 Engineering: 0 Various Route: R/W: Job No.: 6Q2246E 976 Construction: 0 Length: **0.00** MPO: Y Fund Cat: Taking Care Of System AC-State: **781** State: **196** Local: FFOS: 0 0 0 Award Sec Cat: Systems Operations N/A Anticipated Fed Cat: S.T.P. 0 Payments: 0 Date: 448,844 60,000 9,774 15,373 FFOS: Total R/W: 7,187 3,114 21 602,689 151,573 116,237 3,568 **Total Construction:** 35,216 Paybacks: 0 Sub-Total: 609,876 154,687 116,258 35,216 3,568 AC-State Fed State Total Engineering: 56,239 11,936 8,383 2,500 268 Local 344,765 260,297 148,867 Grand Total: 666,115 166,623 124,641 37,716 3,836 245,002

Jun-26-2009 Section 4 - 33 District 6 TMA Dollars in Thousands

^{*} Subject to the approval of the Transportation Improvement Plan by the governing Metropolitan Planning Organization.



East-West Gateway Council of Governments

(Note: The projects listed in District 6 are the MoDOT projects that are part of the East-West Gateway Council of Governments Transportation Improvement Program.)





2217 St. Marys Blvd.

P.O. Box 270

Jefferson City, MO 65102 Phone (573) 526-8058 Fax (573) 526-8052

Construction contigency applied to construction cost in the year the project is awarded. STATE FISCAL YEAR PROJECT BUDGETING Three percent inflation compounded annually is applied to right-of-way and construction costs in program years 2, 3, 4, and 5. 7/2009-7/2010-7/2011-7/2012-7/2013-No inflation is applied to the Funding From Other Sources (FFOS) or Payments. 6/2010 6/2011 6/2012 6/2013 6/2014 Engineering includes PE costs, CE costs and R/W incidentals. Payment to the City of Pacific from the Cost Share program for the acceleration of County: Franklin Engineering: 0 610735D interchange improvements and Osage Street capacity improvements. Route: IS 44 R/W: Job No.: 6I0735Z Construction: Length: 2.18 Fund Cat: Amendment 3 Local: 0 0 FFOS: 552 Anticipated Fed Cat: State Sec Cat: System Expansion Payments: 552 0 Date: Add restrooms to the Shaw Nature Reserve in Gray Summit. Non-state SAFETEA-LU County: Franklin Engineering: 0 0 0 0 earmark - \$360,000 for preliminary engineering and construction. MoDOT funding the Route: OR 44 federal portion of the earmark per agreement with East-West Gateway. R/W: Job No.: 6I2066 Length: 0.00 MPO: Y Construction: 0 0 0 AC-State: 0 Fund Cat: Major Projects & Emerging Needs **308** State: **0** Local: FFOS: 0 0 Award Sec Cat: System Expansion N/A Anticipated Fed Cat: Earmark 0 Payments: 308 0 0 Date: Replace traffic signal, lighting, turn lanes and sidewalks at Astra Way, Project will be let County: Jefferson 0 0 0 0 Engineering: by City of Arnold (STP-5403(614) STP funds of \$743,037). MoDOT maximum Route: MO 141 contribution is \$150,000. Payback is in SFY 2010. R/W: Job No.: 6P2209 Construction: Length: **0.10** MPO: Y Fund Cat: Safety State: 0 Local: 0 O FFOS: 743 Award N/A Anticipated Fed Cat: Safety Sec Cat: Safety 893 Date: Payments: Payback for the right of way revolving fund loan for Page Avenue Phase 2 and 3 (Rte. 40 @) County: St. Charles 0 Engineering: 0 0 Rte. N to Rte. 94 to Jungs Station Road). Total amount of the payback is \$15 million. The 364 Route: last payback is in 2012. R/W: Job No.: 6U1028O Construction: 0 0 Length: 12.60 MPO: Y Fund Cat: Major Projects & Emerging Needs Fed: 0 State: 9,412 Local: 0 FFOS: 0 0 Award Sec Cat: System Expansion N/A Anticipated Fed Cat: State Payments: 3.137 3.137 3.138 0 Date: Payback in amount of \$8.835 million in July 2015 or when project is awarded. Right of County: St. Charles 0 Engineering: 0 Way forward funded by the City of O'Fallon. 100% construction cost paid by the City of Route: 364 O'Fallon. R/W: 0 Job No.: 6U1028Z Length: 2.60 MPO: Y Construction: Fund Cat: Major Projects & Emerging Needs Fed: 0 State: 0 Local: FFOS: 0 O 0 0 Federal Award Anticipated Fed Cat: State Sec Cat: System Expansion N/A Date: Oversight Payments:

Jun-26-2009 Section 4 - 34 District 6 TMA Dollars in Thousands

^{*} Subject to the approval of the Transportation Improvement Plan by the governing Metropolitan Planning Organization.





2217 St. Marys Blvd. P.O. Box 270

Jefferson City, MO 65102 Phone (573) 526-8058 Fax (573) 526-8052

Construction contigency applied to construction cost in the year the project is awarded. STATE FISCAL YEAR PROJECT BUDGETING Three percent inflation compounded annually is applied to right-of-way and construction costs in program years 2, 3, 4, and 5. 7/2009-7/2010-7/2011-7/2012-7/2013-No inflation is applied to the Funding From Other Sources (FFOS) or Payments. 6/2010 6/2011 6/2012 6/2013 6/2014 Engineering includes PE costs, CE costs and R/W incidentals. Capacity improvements at Fifth Street. MoDOT Economic Development/Cost Share County: St. Charles Engineering: 21 project. MoDOT's share is \$300,000. Project will be administered by the City of St. Route: IS 70 Charles. R/W: Job No.: 6I1734 Construction: Length: **0.10** MPO: Y AC-State: Fund Cat: Major Projects & Emerging Needs **240** State: 81 Local: 0 0 FFOS: 300 Award Anticipated Fed Cat: S.T.P. Sec Cat: System Expansion N/A Payments: 300 0 Date: Interchange improvements and sidewalks at Scudder Road. Non-state SAFETEA-LU County: St. Louis Engineering: 0 0 0 0 earmark - \$1.44 million for preliminary engineering. Route: IS 170 R/W: Job No.: 6I2068 Length: 0.28 MPO: Y Construction: 0 0 0 AC-State: 34 Local: 0 Fund Cat: Major Projects & Emerging Needs **134** State: FFOS: 0 0 Award Sec Cat: System Expansion N/A Anticipated Fed Cat: Earmark 0 Payments: 168 0 0 Date: Payback for the acceleration of 6P2147. From cost share program to county for MTFC County: St. Louis 0 0 0 0 Engineering: loan. Up to a maximum of \$1,392,659 in 2011. Route: US 40 R/W: Job No.: 6P2147Z Construction: Length: **0.10** MPO: Y Fund Cat: Major Projects & Emerging Needs Fed: 0 State: 1,393 0 Local: 1.393 0 O FFOS: 0 Award N/A Anticipated Fed Cat: State Sec Cat: System Expansion 1,393 Date: Payments: Payback for project 610978 (e/o I-270 to w/o Sarah). District 6 will be paying \$13.5 million County: St. Louis 0 Engineering: 0 per year from 2011 to 2025. 64 Route: R/W: Job No.: 610978Z Construction: 0 Length: **0.00** MPO: Y Fund Cat: Major Projects & Emerging Needs Fed: 0 State: 54,000 Local: 0 FFOS: 0 Award Anticipated Fed Cat: State Sec Cat: System Expansion N/A 13,500 Payments: 13,500 13,500 13,500 Date: Replace bridge over Bonhomme Creek at Long Road. Project involves bridge Z0786R. County: St. Louis 0 0 Engineering: \$1.4 million for payment to St. Louis County. Route: RT CC R/W: 0 Job No.: 6S1806 Construction: 0 Length: **0.13** MPO: Y 1,400 Fund Cat: Taking Care Of System Fed: 0 State: Local: 0 FFOS: A 0 0 Award Sec Cat: Rehab And Reconst N/A Anticipated Fed Cat: State 1,400 Payments: Date:

Jun-26-2009 Section 4 - 35 District 6 TMA Dollars in Thousands

^{*} Subject to the approval of the Transportation Improvement Plan by the governing Metropolitan Planning Organization.





2217 St. Marys Blvd.

P.O. Box 270 Jefferson City, MO 65102

Phone (573) 526-8058 Fax (573) 526-8052 Construction contigency applied to construction cost in the year the project is awarded. STATE FISCAL YEAR PROJECT BUDGETING Three percent inflation compounded annually is applied to right-of-way and construction costs in program years 2, 3, 4, and 5. 7/2009-7/2010-7/2011-7/2012-7/2013-No inflation is applied to the Funding From Other Sources (FFOS) or Payments. 6/2010 6/2011 6/2012 6/2013 6/2014 Engineering includes PE costs, CE costs and R/W incidentals. Widen and replace ramp and sidewalks from I-64 to Laclede Station Road. Non-state County: St. Louis Engineering: 0 SAFETEA-LU earmark - \$7.2 million for preliminary engineering in 2007 and right of way Route: CST HANLEY RD in 2008. St. Louis County is project sponsor. R/W: Job No.: 600009 Construction: Length: 1.94 MPO: Y Fund Cat: Major Projects & Emerging Needs AC-State: State: 0 Local: 0 0 0 FFOS: Award Sec Cat: System Expansion N/A Anticipated Fed Cat: Earmark Payments: 4,800 0 Date: Bridge improvements on the Chain of Rocks Bridge. Cost shown is MoDOT's share. Let by County: St. Louis City Engineering: 125 273 0 0 IDOT. Project involves bridge A0890. Route: IS 270 R/W: Job No.: 6I2014 Length: 0.53 MPO: Y Construction: 0 0 Fund Cat: Taking Care Of System Fed: 0 State: 4,376 Local: FFOS: 0 0 Award Federal Sec Cat: Preventative Maint N/A Anticipated Fed Cat: State 0 Date: Oversight Payments: 0 3,978 Add left-turn lane, improve intersection and replace ramps at Kingshighway and Shaw County: St. Louis City 0 0 0 0 Engineering: Avenue. Non-state SAFETEA-LU earmark - \$860,000 for engineering and construction. Route: IS 44 MoDOT funding the federal portion of the earmark per agreement with East-West R/W: Gateway. Job No.: 6I2069B Construction: Length: **0.22** MPO: Y Fund Cat: Major Projects & Emerging Needs AC-State: 0 **702** State: 0 Local: 0 0 O FFOS: Award Sec Cat: System Expansion N/A Anticipated Fed Cat: Earmark 702 Payments: Date: GARVEE Payback for 6I0984 and 6U1086 to construct new Mississippi River Bridge. County: St. Louis City 0 Engineering: 0 0 Route: IS 70 R/W: Job No.: 610984Z Length: **0.52** MPO: Y Construction: 0 0 State: Fund Cat: Major Projects & Emerging Needs Fed: 35,200 Local: FFOS: 0 0 0 0 Federal Award Sec Cat: System Expansion N/A Anticipated Fed Cat: State 0 8.800 8,800 Payments: 8.800 8,800 Oversight Date: Payment to IDOT for deck seal on the Martin Luther King Bridge, Cost shown is County: St. Louis City 0 0 0 Engineering: MoDOT's 50% share. Let by IDOT. Project involves bridge A4856. Route: MO 799 R/W: 0 Job No.: 6I2019 Construction: Length: **0.35** MPO: Y Fund Cat: Taking Care Of System 306 Fed: 0 State: Local: FFOS: 0 0 0 Award Sec Cat: Preventative Maint N/A Anticipated Fed Cat: State 306 Payments: Date:

^{*} Subject to the approval of the Transportation Improvement Plan by the governing Metropolitan Planning Organization.





2217 St. Marys Blvd. P.O. Box 270

Jefferson City, MO 65102

18,840

Payments:

Phone (573) 526-8058 Fax (573) 526-8052 Construction contigency applied to construction cost in the year the project is awarded. STATE FISCAL YEAR PROJECT BUDGETING Three percent inflation compounded annually is applied to right-of-way and construction costs in program years 2, 3, 4, and 5. 7/2009-7/2010-7/2011-7/2012-7/2013-No inflation is applied to the Funding From Other Sources (FFOS) or Payments. 6/2010 6/2011 6/2012 6/2013 6/2014 Engineering includes PE costs, CE costs and R/W incidentals. Widen bridge from Loughborough Drive to I-55 interchange. Initial payment of \$136,000 County: St. Louis City Engineering: 0 CST LOUGHBOROUGH to occur in SFY 2007 and final payment in SFY 2010. MoDOT's total contribution is Route: \$714,000. St. Louis City is the project sponsor. AVE R/W: Job No.: 600014 Construction: 0 Length: 0.04 MPO: Y Fund Cat: Taking Care Of System AC-State: 578 State: 0 Local: 0 0 0 FFOS: Award N/A Sec Cat: Rehab And Reconst Anticipated Fed Cat: S.T.P. Payments: 578 0 Date: Rehabilitate bridge, pedestrian facility and transit improvements over Mill Creek from County: St. Louis City Engineering: 0 0 0 0 Chouteau Avenue to I-64. Non-state SAFETEA-LU earmark, \$2.52 million in 2008. CST S GRAND AVE MoDOT funding federal portion of earmark per agreement with East-West Gateway. Let R/W: by St. Louis City. Job No.: 600012 Construction: 0 0 0 Length: 0.41 MPO: Y Fund Cat: Taking Care Of System AC-State: 2,520 State: 0 Local: FFOS: 0 0 Award N/A Anticipated Fed Cat: Earmark Sec Cat: Rehab And Reconst 0 Payments: 2,520 0 0 Date: Rehabilitate bridge, pedestrian facility and transit improvements over Mill Creek from County: St. Louis City 0 0 0 0 Engineering: Chouteau Avenue to I-64. Non-state SAFETEA-LU, \$13.5 million above the line in 2008. CST S GRAND AVE MoDOT funding federal portion of earmark per East-West Gateway agreement. Let by St. R/W: Louis City. Job No.: 600012B Construction: Length: 0.41 MPO: Y Fund Cat: Taking Care Of System AC-State: 13,500 State: **0** Local: 13,500 0 O FFOS: Award Sec Cat: Rehab And Reconst N/A Anticipated Fed Cat: Earmark 13,500 Payments: Date: Sidewalks, streetscape improvements, and lighting on Shaw Boulevard from Kingshighway County: St. Louis City 0 0 Engineering: 0 to Tower Grove and south to Magnolia. Non-state SAFETEA-LU earmark - \$2,610,400. Route: CST SHAW BLVD MoDOT is funding the federal portion of the earmark per agreement with East-West R/W: **Gateway Coordinating** Job No.: 6I2069 Construction: 0 0 0 Length: **0.57** MPO: Y Fund Cat: Major Projects & Emerging Needs AC-State: 0 Local: 1,656 State: FFOS: 0 0 0 Award N/A Anticipated Fed Cat: Earmark Sec Cat: System Expansion 0 Payments: 1.656 0 0 Date: New structures, payement and roadway improvements between O'Fallon St. and County: St. Louis City 0 0 Engineering: 0 Washington Ave. (In cooperation with St. Louis City and the Mississippi River Bridge CST TUCKER BLVD Route: Team). To be awarded by St. Louis City. \$2.6M for RW SAFETEA-LU earmark. R/W: 0 *Economic Recovery Project* Job No.: 600013 Construction: Length: **0.48** MPO: Y Ready+oGO 18,463 State: 977 Local: Fund Cat: Taking Care Of System FFOS: 17,000 0 0 Award Federal Sec Cat: Rehab And Reconst N/A Anticipated Fed Cat: Earmark

Date:

Jun-26-2009 Section 4 - 37 District 6 TMA **Dollars in Thousands**

Oversight

^{*} Subject to the approval of the Transportation Improvement Plan by the governing Metropolitan Planning Organization.





2217 St. Marys Blvd.

P.O. Box 270

Jefferson City, MO 65102

Phone (573) 526-8058 Fax (573) 526-8052

Construction contigency applied to c Three percent inflation compounded No inflation is applied to the Funding Engineering includes PE costs, CE co	annually is apg From Other	oplied to right-o Sources (FFOS	f-way and construction		orogram	years 2,	3, 4, and 5	•		STATE F 7/2009- 6/2010	7/2010- 6/2011	AR PROJE 7/2011- 6/2012	7/2012- 6/2013	7/2013- 6/2014
County: Various	Payback fo	or Safe and Sour	nd bridges for Distric	t 6.					Engineering:	0	0	0	0	0
Route: Various Job No.: 5B0800U									R/W:	0	0	0	0	0
Length: 0.00	MPO: Y								Construction:	0	0	0	0	0
Fund Cat: Taking Care Of System			Fed:	4,784	State:	1,196	Local:	0	FFOS:	0	0	0	0	0
Sec Cat: Rehab And Reconst	Award Date:	N/A	Anticipated Fed Cat:	Bridge					Payments:	0	1,495	1,495	1,495	1,495
									FFOS:	31,543	1,393	552	0	0
									Total R/W:	0	0	0	0	0
									Total Construction:	0	0	0	0	0
									Paybacks:	48,802	32,303	27,791	23,795	23,795
									Sub-Total:	48,802	32,303	27,791	23,795	23,795
	AC-State	Fed	State	Local	<u> </u>		•	,	Total Engineering:	146	273	0	0	0
	42,901	5,588	108,416	0					Grand Total:	48,948	32,576	27,791	23,795	23,795

Jun-26-2009 Section 4 - 38 District 6 TMA **Dollars in Thousands**

^{*} Subject to the approval of the Transportation Improvement Plan by the governing Metropolitan Planning Organization.



Transportation Planning

2217 St. Marys Blvd.

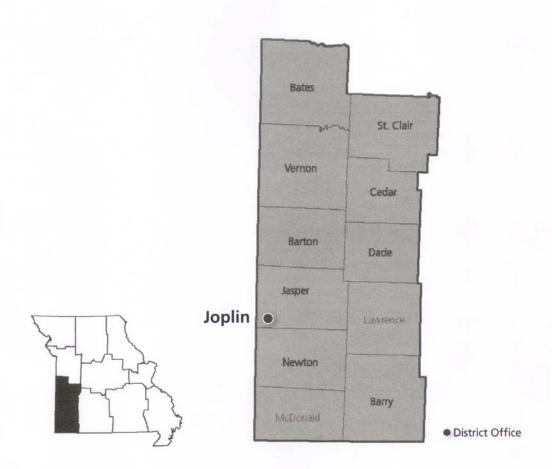
P.O. Box 270

Jefferson City, MO 65102 Phone (573) 526-8058 Fax (573) 526-8052

Construction contigency applied to construction cost in the year the project is awarded. Three percent inflation compounded annually is applied to right-of-way and construction costs in program yea No inflation is applied to the Funding From Other Sources (FFOS) or Paybacks or projects in the Amendment Incidentals include PE costs, CE costs and R/W incidentals.	* * *	STATE FI 7/2009- 6/2010	6/2010 6/2011 6/2012 6/2013 6 480,387 61,393 10,326 15,373 7,187 3,114 21 0 602,689 151,573 116,237 35,216 48,802 32,303 27,791 23,795 2 658,678 186,990 144,049 59,011 2			
	FFOS:	480,387	61,393	10,326	15,373	0
	Total R/W:	7,187	3,114	21	0	0
	Total Construction:	602,689	151,573	116,237	35,216	3,568
	Paybacks:	48,802	32,303	27,791	23,795	23,795
Statewide Totals	Sub-Total:	658,678	186,990	144,049	59,011	27,363
AC-State Fed State Local	Total Engineering:	56,385	12,209	8,383	2,500	268
387,666 265,885 257,283 245,002	Grand Total:	715,063	199,199	152,432	61,511	27,631

Project Count: 185

 $^{{}^*\} Subject\ to\ the\ approval\ of\ the\ Transportation\ Improvement\ Plan\ by\ the\ governing\ Metropolitan\ Planning\ Organization.$







2217 St. Marys Blvd.

P.O. Box 270

Construction contigency applied to construction cost in the year the project is awarded. Three percent inflation compounded annually is applied to right-of-way and construction costs in program years 2, 3, 4, and 5.		STATE FISCAL YEAR PROJECT BUDG 7/2009- 7/2010- 7/2011- 7/2012-				
No inflation is applied to the Funding From Other Sources (FFOS) or Payments. Engineering includes PE costs, CE costs and R/W incidentals.		7/2009- 6/2010	7/2010- 6/2011	7/2011- 6/2012	7/2012- 6/2013	7/2013- 6/2014
County: Barry Resurface from south of Rte. 60 to the Arkansas state line.	Engineering:	20	81	545	0	0
Route: MO 37	R/W:	0	0	0	0	0
Job No.: 7P0859B		v		7.25 0		
Length: 32.54 MPO: N	Construction:	0	0	7,359	0	0
Fund Cat: Taking Care Of System AC-State: 5,887 State: 2,118 Local: 0	FFOS:	0	0	0	0	0
See Cat: Thin Lift Overlay Award Date: Anticipated Fed Cat: N.H.S.	Payments:	0	0	0	0	0
County: Barry Rehabilitate bridge over Table Rock Lake 0.4 mile south of Rte. YY. Project involves bridge A0260.	Engineering:	1	1	161	0	0
Route: MO 39	R/W:	0	0	0	0	0
Job No.: 780808 Length: 0.20 MPO: N	Construction:	0	0	2,478	0	0
Fund Cat: Statewide Interstate And Major Bridge Fed: 1,982 State: 659 Local: 0			0		0	
Award	FFOS:	0		0		0
Sec Cat: Rehab And Reconst Date: 2012 Anticipated Fed Cat: Bridge	Payments:	0	0	0	0	0
County: Barton Bridge rehabilitation on Rte. 126 over north Fork Spring River. Funded by GARVEE. Project involves bridge A0730. Part of the Safe and Sound program.	Engineering:	1	76	0	0	0
Route: MO 120	R/W:	0	0	0	0	0
Job No.: 7B0801S Length: 0.04 MPO: N	Construction:	0	542	0	0	0
Length: 0.04 MPO: N Fund Cat: Taking Care Of System AC-State: 434 State: 185 Local: 0						
Award	FFOS:	0	526	0	0	0
Sec Cat: Rehab And Reconst Date: 2011 Anticipated Fed Cat: Bridge	Payments:	0	0	0	0	0
County: Barton Bridge rehabilitation on Rte. 71 over BNSF and MNA Railroads. Funded by GARVEE. Project involves bridges A2701 & A0685. Part of the Safe and Sound program.	Engineering:	1	419	0	0	0
Route: US/I	R/W:	0	0	0	0	0
Job No.: 7B0801K Length: 0.07 MPO: N	Construction:	0	2,934	0	0	0
Length: 0.07 MPO: N Fund Cat: Taking Care Of System AC-State: 2,347 State: 1,007 Local: 0						
Award	FFOS:	0	2,849	0	0	0
Sec Cat: Rehab And Reconst Date: Summer 10 Anticipated Fed Cat: Bridge	Payments:	0	0	0	0	0
County: Barton Resurface disconnected sections of southbound lanes from 2.7 miles south of Rte. 126 to	Engineering:	465	0	0	0	0
Route: US 71 Rte. 96.	R/W:	0	0	0	0	0
Job No.: /P0824H		v	-			_
Length: 14.20 MPO: N	Construction:	5,275	0	0	0	0
Fund Cat: Taking Care Of System AC-State: 4,220 State: 1,520 Local: 0	FFOS:	0	0	0	0	0
Sec Cat: Thin Lift Overlay Pall 09 Anticipated Fed Cat: N.H.S.	Payments:	0	0	0	0	0

^{*} Subject to the approval of the Transportation Improvement Plan by the governing Metropolitan Planning Organization.





2217 St. Marys Blvd. P.O. Box 270

Jefferson City, MO 65102 Phone (573) 526-8058 Fax (573) 526-8052

Construction contigency applied to construction cost in the year the project is awarded. STATE FISCAL YEAR PROJECT BUDGETING Three percent inflation compounded annually is applied to right-of-way and construction costs in program years 2, 3, 4, and 5. 7/2009-7/2010-7/2011-7/2012-7/2013-No inflation is applied to the Funding From Other Sources (FFOS) or Payments. 6/2010 6/2011 6/2012 6/2013 6/2014 Engineering includes PE costs, CE costs and R/W incidentals. Bridge rehabilitation on Rte. 71 over Miami Creek and over Rte. 52 Funded by GARVEE. County: Bates Engineering: 1 653 Project involves bridges A1106 and A1995. Part of the Safe and Sound program. Route: US 71 R/W: 0 Job No.: 7B0801H Construction: 4,581 Length: **0.13** MPO: N Fund Cat: Taking Care Of System AC-State: 3.665 State: 1.570 0 0 FFOS: 0 4,448 Award AFE Anticipated Fed Cat: Bridge Sec Cat: Rehab And Reconst Summer 10 Payments: 0 Date: SOUN Resurface disconnected sections of southbound and northbound lanes from Rtes. A and B County: Bates Engineering: 956 0 0 0 in Bates County to 2 miles north of Rtes. V and C in Barton County. Route: US 71 R/W: Job No.: 7P0824C Construction: Length: 31.64 MPO: N 11,794 0 9,435 State: 3,315 Local: AC-State: Fund Cat: Taking Care Of System FFOS: 0 Award Sec Cat: Thin Lift Overlay Fall 09 Anticipated Fed Cat: N.H.S. 0 Payments: 0 0 Date: Bridge rehabilitation on Rte. N over Double Branch Creek. Project funded by GARVEE. County: Bates 1 65 0 0 Engineering: Project involves bridge R0205. Part of the Safe and Sound program. Route: RT N R/W: Job No.: 7B0801R Construction: 464 Length: **0.02** MPO: N Fund Cat: Taking Care Of System AC-State: **371** State: 159 0 0 O FFOS: 450 AFE Award Sec Cat: Rehab And Reconst 2011 Anticipated Fed Cat: Bridge Date: SOUND Payments: Rehabilitate bridge over Stockton Lake 0.1 mile south of Cedar County line. Project County: Dade 0 Engineering: 927 0 involves bridge A2084. Project funded by FHWA FY 2009 Highway Bridge Program. MO 245 Route: R/W: Job No.: 7S0789 Construction: 5,300 0 0 Length: **0.60** MPO: N Fund Cat: Taking Care Of System 4,240 State: 1,987 Local: FFOS: 5,300 0 0 Award Sec Cat: Rehab And Reconst Winter 10 Anticipated Fed Cat: Bridge 0 0 Payments: 0 0 Date: Bridge rehabilitation on Rte U over Big Sac River. Project funded by GARVEE. Project County: Dade 97 0 0 Engineering: involves bridge R0491. Part of the Safe and Sound program. Route: RT U R/W: 0 Job No.: 7B0801M Construction: Length: **0.05** MPO: N Fund Cat: Taking Care Of System AC-State: **526** State: FFOS: 0 0 657 AFE & Award S Sec Cat: Rehab And Reconst Winter 10 Anticipated Fed Cat: Bridge Payments: Date: SOUND

^{*} Subject to the approval of the Transportation Improvement Plan by the governing Metropolitan Planning Organization.





2217 St. Marys Blvd.

P.O. Box 270

Jefferson City, MO 65102

Phone (573) 526-8058 Fax (573) 526-8052 Construction contigency applied to construction cost in the year the project is awarded. STATE FISCAL YEAR PROJECT BUDGETING Three percent inflation compounded annually is applied to right-of-way and construction costs in program years 2, 3, 4, and 5. 7/2009-7/2010-7/2011-7/2012-7/2013-No inflation is applied to the Funding From Other Sources (FFOS) or Payments. 6/2010 6/2011 6/2012 6/2013 6/2014 Engineering includes PE costs, CE costs and R/W incidentals. Bridge rehabilitation on Rte 171 over MNA Railroad. Project funded by GARVEE. County: Jasper Engineering: 1 275 Project involves bridge L0290. Part of the Safe and Sound program. Route: MO 171 R/W: Job No.: 7B0801N Construction: 1,839 Length: **0.04** MPO: Y Fund Cat: Taking Care Of System AC-State: **1.471** State: 0 0 FFOS: 0 1,785 Award S AFE Sec Cat: Rehab And Reconst 2011 Anticipated Fed Cat: Bridge Payments: 0 Date: SOUN Resurface disconnected sections from Geneva Avenue to Duquesne Road in Joplin. County: Jasper Engineering: 10 40 0 0 Route: MO 66 R/W: Job No.: 7P0842C Length: **0.89** MPO: Y Construction: 0 513 Fund Cat: Taking Care Of System AC-State: 153 Local: **410** State: FFOS: 0 0 0 Award Sec Cat: Thin Lift Overlay Fall 10 Anticipated Fed Cat: S.T.P. 0 0 Payments: 0 Date: County: Jasper Capacity improvements from Duquesne Road to Rte. 249. Project involves bridge J0427. \$8 980 0 0 0 Engineering: million in funds from Section 1702 and 1934 of SAFETEA-LU. Route: MO 66 R/W: Job No.: 7S0594 Construction: 9,049 Length: 1.58 MPO: Y Fund Cat: Major Projects & Emerging Needs AC-State: 7,239 State: **2,790** Local: **0** 0 O FFOS: 8,000 Award Fall 09 Anticipated Fed Cat: Earmark Sec Cat: System Expansion Date: Payments: Resurface disconnected sections of northbound lanes from 1.8 miles north of Rte. 160 to 0.6 County: Jasper 0 Engineering: 413 0 mile south of Rte. K in Jasper County. Route: US 71 R/W: Job No.: 7P0824G Construction: 4,674 0 0 Length: 13.07 MPO: N Fund Cat: Taking Care Of System AC-State: 3,739 State: 1,348 Local: FFOS: 0 0 0 Award Sec Cat: Thin Lift Overlay Fall 09 Anticipated Fed Cat: N.H.S. 0 0 Payments: 0 0 Date: Resurface disconnected sections of southbound and northbound lanes from Rte. 96 to 0.3 County: Jasper 0 0 Engineering: 279 mile south of I-44. Route: US 71 R/W: 0 Job No.: 7P0824I Construction: 3,164 Length: **7.58** MPO: N **2,531** State: Fund Cat: Taking Care Of System AC-State: **912** Local: FFOS: 0 0 0 Award Sec Cat: Thin Lift Overlay Fall 09 Anticipated Fed Cat: N.H.S. Payments: Date:

^{*} Subject to the approval of the Transportation Improvement Plan by the governing Metropolitan Planning Organization.





2217 St. Marys Blvd.

P.O. Box 270 Jefferson City, MO 65102

Phone (573) 526-8058 Fax (573) 526-8052 Construction contigency applied to construction cost in the year the project is awarded. STATE FISCAL YEAR PROJECT BUDGETING Three percent inflation compounded annually is applied to right-of-way and construction costs in program years 2, 3, 4, and 5. 7/2009-7/2010-7/2011-7/2012-7/2013-No inflation is applied to the Funding From Other Sources (FFOS) or Payments. 6/2010 6/2011 6/2012 6/2013 6/2014 Engineering includes PE costs, CE costs and R/W incidentals. Resurface disconnected sections of northbound lanes from 0.3 mile south of Rte. H and Rte. County: Jasper Engineering: 90 538 K to 0.2 mile north of I-44. Route: US 71 R/W: 0 Job No.: 7P0842F Construction: 6,992 Length: 19.43 MPO: N Fund Cat: Taking Care Of System AC-State: **5.594** State: **2.026** Local: 0 0 FFOS: 0 Award Sec Cat: Thin Lift Overlay Fall 10 Anticipated Fed Cat: N.H.S. Payments: 0 Date: Bridge rehabilitation on Rte. BB over Deer Creek. Project funded by GARVEE. Project County: Jasper Engineering: 46 0 0 0 involves bridge A1885. Part of the Safe and Sound program. Route: RT BB R/W: Job No.: 7B0801O Length: 0.02 MPO: N Construction: 312 0 Fund Cat: Taking Care Of System AC-State: **250** State: FFOS: 0 312 Award Sec Cat: Rehab And Reconst Spring 10 Anticipated Fed Cat: Bridge 0 0 0 U N D Payments: 0 Date: Bridge rehabilitation on Rte, 60 over Spring River, Funded by GARVEE. Project involves County: Lawrence 1 154 0 0 Engineering: bridge A0871. Part of the Safe and Sound program. US 60 Route: R/W: Job No.: 7B0801P Construction: 1,086 Length: **0.06** MPO: N Fund Cat: Taking Care Of System AC-State: **869** State: 372 0 O FFOS: 0 1.054 Award Sec Cat: Rehab And Reconst Fall 10 Anticipated Fed Cat: Bridge Date: SOUND Payments: Bridge rehabilitation on Rte. B over Buffalo Creek. Funded by GARVEE. Project involves County: McDonald 0 Engineering: 70 bridge X0567. Part of the Safe and Sound program. RT B Route: R/W: Job No.: 7B0801Q Construction: 0 519 0 Length: 0.04 MPO: N **415** State: Fund Cat: Taking Care Of System AC-State: FFOS: 0 489 0 Award Sec Cat: Rehab And Reconst 2012 Anticipated Fed Cat: Bridge 0 0 Payments: 0 0 Date: SOUND Resurface disconnected sections from Rte. FF (32nd Street) to 0.5 mile south of I-44 in County: Newton 79 0 0 Engineering: Joplin. Route: MO 43 R/W: 0 Job No.: 7S0858 Construction: 953 Length: 1.67 MPO: Y **270** Local: Fund Cat: Taking Care Of System AC-State: **762** State: FFOS: 0 0 0 Award Sec Cat: Thin Lift Overlay Fall 09 Anticipated Fed Cat: S.T.P. Payments: Date:

^{*} Subject to the approval of the Transportation Improvement Plan by the governing Metropolitan Planning Organization.





2217 St. Marys Blvd.

P.O. Box 270

Construction contigency applied to construction cost in the year the project is awarded.	[STATE F	ISCAL VE	AR PROJE	CT BUDGI	ETING
Three percent inflation compounded annually is applied to right-of-way and construction costs in program years 2, 3, 4, and 5. No inflation is applied to the Funding From Other Sources (FFOS) or Payments.		7/2009- 6/2010	7/2010- 6/2011	7/2011- 6/2012	7/2012- 6/2013	7/2013- 6/2014
Engineering includes PE costs, CE costs and R/W incidentals. County: Newton On-call preventive maintenance and pavement repair from the Oklahoma state line to						0/2014
County: Newton On-call preventive maintenance and pavement repair from the Oklahoma state line to Route: IS 44 Greene County.	Engineering:	28	0	0	0	0
Job No.: 212162N	R/W:	0	0	0	0	0
Length: 59.88 MPO: Y	Construction:	395	0	0	0	0
Fund Cat: Statewide Interstate And Major Bridge Fed: 0 State: 423 Local: 0	FFOS:	0	0	0	0	0
Sec Cat: Preventative Maint Award Date: Spring 10 Anticipated Fed Cat: State	Payments:	0	0	0	0	0
County: Newton Resurface from Bus. 71 (Range Line Road) to 0.9 mile east of Rte. 71/Rte. 249 interchange.	Enginearing	219	0	0	0	0
Route: IS 44	Engineering:	219	U	U	U	U
Job No.: 710873	R/W:	0	0	0	0	0
Length: 3.95 MPO: Y	Construction:	2,579	0	0	0	0
Fund Cat: Statewide Interstate And Major Bridge AC-State: 2,321 State: 477 Local: 0	FFOS:	0	0	0	0	0
See Cat: Preventative Maint Award Date: Auticipated Fed Cat: I/M Federal Oversight	Payments:	0	0	0	0	0
County: Newton Installation of MoDOT furnished video equipment along I-44 in Newton County. Funded	Engineering:	34	0	0	0	0
Route: IS 44 by MoDOT Central Office and District 7 Traffic Operations.	R/W:	0	0	0	0	0
Job No.: 9Q2165D		v	•			_
Length: 9.80 MPO: Y	Construction:	463	0	0	0	0
Fund Cat: Safety AC-State: 370 State: 127 Local: 0	FFOS:	463	0	0	0	0
Sec Cat: Safety Award Date: Summer 09 Anticipated Fed Cat: S.T.P.	Payments:	0	0	0	0	0
County: Newton Resurface disconnected sections from east of Rte. E to 0.7 mile west of Rtes. M and W.	Engineering:	42	0	0	0	0
Route: US 60	R/W:	0	0	0	0	0
Job No.: 7P0866 Length: 2.93 MPO: N	Construction:	456	0	0	0	0
Fund Cat: Taking Care Of System AC-State: 365 State: 133 Local: 0						
Award	FFOS:	0	0	0	0	0
Sec Cat: Thin Lift Overlay Award Date: Fall 09 Anticipated Fed Cat: S.T.P.	Payments:	0	0	0	0	0
County: Newton Pavement treatment on disconnected sections from Rte. 60 to Rte. 59.	Engineering:	16	64	0	0	0
Route: US 71	R/W:	0	0	0	0	0
Job No.: 7P0842D		0	732	0	0	0
Length: 8.22 MPO: N Fund Cat: Taking Care Of System AC-State: 586 State: 226 Local: 0	Construction:					
Award	FFOS:	0	0	0	0	0
Sec Cat: Preventative Maint Fall 10 Anticipated Fed Cat: N.H.S.	Payments:	0	0	0	0	0

^{*} Subject to the approval of the Transportation Improvement Plan by the governing Metropolitan Planning Organization.





2217 St. Marys Blvd. P.O. Box 270

Jefferson City, MO 65102 Phone (573) 526-8058 Fax (573) 526-8052

STATE FISCAL YEAR PROJECT BUDGETING

Construction contigency applied to construction cost in the year the project is awarded. Three percent inflation compounded annually is applied to right-of-way and construction costs in program years 2, 3, 4, and 5.

Three percent inflation compounded	annually is applied to right-of-way and construction costs in program years 2, 3, 4, and 5.		ISCAL IEZ			
No inflation is applied to the Funding Engineering includes PE costs, CE co	From Other Sources (FFOS) or Payments.	7/2009- 6/2010	7/2010- 6/2011	7/2011- 6/2012	7/2012- 6/2013	7/2013- 6/2014
County: St. Clair	Resurface disconnected sections of southbound and northbound lanes from 4.4 miles north Engineering:	173	0	0	0	
Route: MO 13	of Rtes. A and C to 0.4 mile south of Rte. 82.		•	Ū	ŭ	
Job No.: 7P0824D	R/W:	0	0	0	0	(
Length: 12.64	MPO: N Construction:	2,183	0	0	0	(
Fund Cat: Taking Care Of System	AC-State: 1,746 State: 610 Local: 0 FFOS:	0	0	0	0	(
Sec Cat: Thin Lift Overlay	Award Date: Fall 09 Anticipated Fed Cat: N.H.S. Payments:	0	0	0	0	
County: St. Clair	Resurface disconnected sections of northbound lanes from 0.4 mile south of Rte. 82 to 2 Engineering:	192	0	0	0	
Route: MO 13	miles south of Rte. UU.	0	0	0	0	
Job No.: 7P0824F				0		
Length: 12.45 Fund Cat: Taking Care Of System	MPO: N Construction: AC-State: 1,736 State: 626 Local: 0	2,170	0	0	0	
rund Cat: Taking Care Of System	BRIGHTER	0	0	0	0	
Sec Cat: Thin Lift Overlay	Award Fall 09 Anticipated Fed Cat: N.H.S. Payments:	0	0	0	0	
County: St. Clair	Pavement treatment on disconnected sections of northbound and southbound lanes from Engineering:	7	74	0	0	
Route: MO 13	4.3 miles north of Rte. A and Rte. C to 4.4 miles south of Rte. V. R/W:	0	0	0	0	
Job No.: 7P0842E					-	
Length: 20.92 Fund Cat: Taking Care Of System	MPO: N AC-State: 681 State: 251 Local: 0 Construction:	0	851	0	0	
rund Cat. Taking Care Of System	Avoid BRIGHER FFUS.	0	0	0	0	
Sec Cat: Preventative Maint	Award Fall 10 Anticipated Fed Cat: N.H.S. Payments:	0	0	0	0	
County: St. Clair	Rehabilitate bridge over Osage River/Truman Lake 0.2 mile south of Rte. B. Project involves bridge A3648. Project funded by FHWA FY 2009 Highway Bridge Program.	1,022	0	0	0	
Route: MO 13 Job No.: 7P2163	R/W:	0	0	0	0	
Length: 0.50	MPO: N Construction:	5,800	0	0	0	
Fund Cat: Taking Care Of System	Fed: 5,458 State: 1,364 Local: 0 FFOS:	5,800	0	0	0	
Sec Cat: Rehab And Reconst	Award Date: Fall 09 Anticipated Fed Cat: Bridge Payments:	0	0	0	0	
County: St. Clair	Bridge rehabilitation over Monegaw Creek and Little Monegaw Creek. Funded by Engineering:	263	0	0	0	
Route: RT B	GARVEE. Project involves bridges A3643 and A3642. Part of the Safe and Sound program. R/W:	0	0	0	0	
Job No.: 7B0801G		1,787	0	0	0	
Length: 0.13 Fund Cat: Taking Care Of System	AC States 1420 States 620 Hards 0					
	Award SAFE	1,787	0	0	0	
Sec Cat: Rehab And Reconst	Date: Summer 09 Anticipated Fed Cat: Bridge Payments:	0	0	0	0	(

^{*} Subject to the approval of the Transportation Improvement Plan by the governing Metropolitan Planning Organization.





2217 St. Marys Blvd.

P.O. Box 270

0 1 11	ruction contigency applied to construction cost in the year the project is awarded. percent inflation compounded annually is applied to right-of-way and construction costs in program years 2, 3, 4, and 5.								SCAL YE			
No inflation is applied to the Funding Engineering includes PE costs, CE cos	From Öther	r Sources (FFOS	•	r	, , . ,	,		7/2009- 6/2010	7/2010- 6/2011	7/2011- 6/2012	7/2012- 6/2013	7/2013- 6/2014
County: Various	Begin con	version of Rte. 7	1 to I-49 at various location	s in the Sout	thwest Missou	ıri area.	Engineering:	3,512	4,557	0	0	0
Route: US 71	ma	otho	u Cofor (CAAL	SOF		R/W:	0	0	0	0	0
Job No.: 7P2157 Length: 0.00	MPO: Y	ARIC	ı, Jaici, J	IUUI	ICI		Construction:	0	68,385	0	0	0
Fund Cat: Amendment 3	MIO. I	alman m	AC-State:	61,163	State: 15,291	Local: 0						
	Award	Summer 10	(3		Federa		FFOS:	0	0	0	0	0
Sec Cat: System Expansion	Date:	Summer 10	Anticipated Fed Cat: N.H	.5.	Overs	ight	Payments:	0	0	0	0	0
County: Various	Milling ru MoDOT o		ne edgelines on various maj	jor routes in	District 7. Fu	nded by	Engineering:	33	0	0	0	0
Route: Various	MODOTO	perations.					R/W:	0	0	0	0	0
Job No.: 7P1979 Length: 0.00	MPO: Y						Construction:	235	0	0	0	0
Fund Cat: Safety	MI O. I		Fed:	0 State:	268 Loc	al: 0						
Sec Cat: Safety	Award	Spring 10	Anticipated Fed Cat: Stat	to.			FFOS:	235	0	0	0	0
Sec Cat. Salety	Date:	Spring 10	•				Payments:	0	0	0	0	0
County: Various		pair for guardca 5 and 7M0016.	able and guardrail in the So	outhwest Mis	ssouri area. Pr	oject relates	Engineering:	1	0	0	0	0
Route: Various	10 /1410012	, and /1410010.					R/W:	0	0	0	0	0
Job No.: 7P2169 Length: 0.00	MPO: Y						Construction:	400	0	0	0	0
Fund Cat: Taking Care Of System	WI O. I		Fed:	0 State:	401 Loc	al: 0		0	0	0	0	
Sec Cat: Routine Maintenance	Award Date:	2010	Anticipated Fed Cat: Stat	te			FFOS: Payments:	0	0	0	0	0
County: Various	On-call wo	orkzone enforce	ment in the Southwest Miss	ouri area.			Engineering:	1	0	0	0	0
Route: Various							R/W:	0	0	0	0	0
Job No.: 7P2170								v	-	Ü		U
Length: 0.00	MPO: Y		Б. 1	0 0 .	44 7	1 0	Construction:	10	0	0	0	0
Fund Cat: Safety	A 1		Fed:	0 State:	11 Loca	ıl: 0	FFOS:	0	0	0	0	0
Sec Cat: Safety	Award Date:	2010	Anticipated Fed Cat: Stat	te			Payments:	0	0	0	0	0
County: Vernon	Resurface	disconnected se	ctions from the Kansas stat	e line to Rte.	. 71.	ETTED	Engineering:	64	409	0	0	0
Route: US 54					R	OADS	R/W:	0	0	0	0	0
Job No.: 7P0842B	MDO: N					4	Construction:	0	5,279	0	0	0
Length: 16.05 Fund Cat: Taking Care Of System	MPO: N		AC-State:	4,223	State: 1,529	Local: 0						
	Award	T 11 4 0			Suic. 1,527	RIGHTER	FFOS:	0	0	0	0	0
Sec Cat: Thin Lift Overlay	Date:	Fall 10	Anticipated Fed Cat: N.H	l.S.	FU	DIUKE	Payments:	0	0	0	0	0

^{*} Subject to the approval of the Transportation Improvement Plan by the governing Metropolitan Planning Organization.





2217 St. Marys Blvd.

Jefferson City, MO 65102

Phone (573) 526-8058 Fax (573) 526-8052 Construction contigency applied to construction cost in the year the project is awarded.

	annually is applied to right-of-way and construction costs in program years 2, 3, 4, and 5.	ST	ATE FI	SCAL YEA	AR PROJEC	CT BUDGE	ETING
No inflation is applied to the Funding	From Other Sources (FFOS) or Payments.		2009- /2010	7/2010- 6/2011	7/2011- 6/2012	7/2012- 6/2013	7/2013- 6/2014
Engineering includes PE costs, CE co		- 0	/2010	0/2011	0/2012	0/2013	0/2014
County: Vernon	Bridge rehabilitation on Rte. 71 over MNA Railroad. Funded by GARVEE. Project involves bridge A1342. Part of the Safe and Sound program.	eering:	1	308	0	0	0
Route: US 71	involves stringe 113 121 Fart of the Sale and Sound programs	R/W:	0	0	0	0	0
Job No.: 7B0801I	MPO: N Constr	notion.	0	2 150	0	0	0
Length: 0.05 Fund Cat: Taking Care Of System		iction:	<u> </u>	2,158	U	U	- 0
rund Cat. Taking Care Of System	Award	FFOS:	0	2,095	0	0	0
Sec Cat: Rehab And Reconst		ments:	0	0	0	0	(
County: Vernon	Bridge rehabilitation on Rte. 71 over Little Osage River. Funded by GARVEE. Project	eering:	1	360	0	0	(
Route: US 71	involves bridges F0285, F0284, and F0283. Part of the Safe and Sound program.	R/W:	0	0	0	0	0
Job No.: 7B0801J				-			
Length: 0.12	MPO: N Constr	action:	0	2,528	0	0	0
Fund Cat: Taking Care Of System		FFOS:	0	2,454	0	0	0
Sec Cat: Rehab And Reconst	Award Date: Summer 10 Anticipated Fed Cat: Bridge S A F E & S O U N D Pay	ments:	0	0	0	0	0
County: Vernon	Resurface disconnected sections of southbound lanes from 4.2 miles north of Rte. V in Engine	eering:	417	0	0	0	0
Route: US 71	Barton County to 2.8 miles north of Rte. 126.	R/W:	0	0	0	0	0
Job No.: 7P0824E	KOADS		_	U	•	U	U
Length: 14.55	MPO: N Constr	action:	5,180	0	0	0	0
Fund Cat: Taking Care Of System	AC-State: 4,144 State: 1,453 Local: 0	FFOS:	0	0	0	0	0
Sec Cat: Thin Lift Overlay	Award Fall 09 Anticipated Fed Cat: N.H.S. Pay	ments:	0	0	0	0	0
County: Vernon	Replace barriers south of Highland Avenue in Nevada. Engine	eering:	114	0	0	0	0
Route: US 71		R/W:	0	0	0	0	0
Job No.: 7P0863			563		0	•	
Length: 0.55	MPO: N Constru	iction:	562	0	0	0	0
Fund Cat: Taking Care Of System		FFOS:	0	0	0	0	0
Sec Cat: Routine Maintenance	Award Date: Fall 09 Anticipated Fed Cat: S.T.P. Pay	ments:	0	0	0	0	0
County: Vernon	Bridge rehabilitation on Rte. DD over Clear Creek, Rte. F over Little Drywood Creek, and Engine	eering:	283	0	0	0	0
Route: RT DD	Rte. H over Marmaton River. Funded by GARVEE. Project involves bridges P0949, R0229, and A1829. Part of the Safe and Sound program.	R/W:	0	0	0	0	0
Job No.: 7B0801L			_	-			Ų
Length: 0.16	MPO: N Constru	action:	1,920	0	0	0	0
Fund Cat: Taking Care Of System		FFOS:	1,920	0	0	0	0
Sec Cat: Rehab And Reconst	Award Fall 09 Anticipated Fed Cat: Bridge SOUND Pay	ments:	0	0	0	0	0

^{*} Subject to the approval of the Transportation Improvement Plan by the governing Metropolitan Planning Organization.



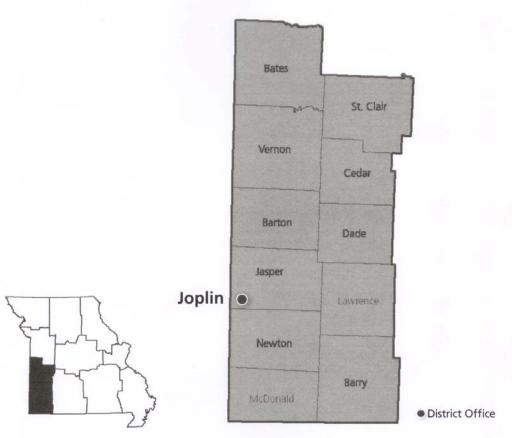
Transportation Planning

2217 St. Marys Blvd. P.O. Box 270

Three percent inflation compounded annu No inflation is applied to the Funding Fro	Total F Total F Total Construct Payba Sub-T AC-State Fed State Local Total Enginee						STATE F 7/2009- 6/2010	7/2010- 6/2011	AR PROJE 7/2011- 6/2012	CT BUDGI 7/2012- 6/2013	7/2013- 6/2014
						FFOS:	24,474	15,661	489	0	0
						Total R/W:	0	0	0	0	0
						Total Construction:	65,318	98,884	10,356	0	0
						Paybacks:	0	0	0	0	0
						Sub-Total:	65,318	98,884	10,356	0	0
	AC-State	Fed	State	Local		Total Engineering:	10,793	8,075	776	0	0
	134,664	11,680	47,858	0		Grand Total:	76,111	106,959	11,132	0	0

^{*} Subject to the approval of the Transportation Improvement Plan by the governing Metropolitan Planning Organization. Jun-24-2009 District 7

PAYMENT PROJECTS



District 7 *MoDOT's Southwest District*





2217 St. Marys Blvd.

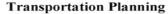
P.O. Box 270

Jefferson City, MO 65102 Phone (573) 526-8058 Fax (573) 526-8052

Construction of	ntigonov annlied to son	stunction o	aat in tha waan	the nucleatic arrend			1			0110 (575) 525 0	144 (575) 51	.0.0022		
	ontigency applied to con nflation compounded a					gram years	2, 3, 4, and 5	5.			ISCAL YEA			
	pplied to the Funding I cludes PE costs, CE cost		,	OS) or Payments.						7/2009- 6/2010	7/2010- 6/2011	7/2011- 6/2012	7/2012- 6/2013	7/2013- 6/2014
County: Barr				21 million in FY10 to t	the City of Monet	t for previo	usly awarde	ed	Engineering:	0	0	0	0	0
Route: US 6	60	project 7P	20588.											
Job No.: 7P05	588B								R/W:	0	0	0	0	0
Length: 0.55		MPO: N							Construction:	0	0	0	0	0
Fund Cat: Majo	or Projects & Emerging	g Needs		Fe	ed: 0 State:	1,121	Local:	0	FFOS:	0	0	0	0	0
Sec Cat: Regi	ional	Award Date:	N/A	Anticipated Fed C	Cat: State				Payments:	1,121	0	0	0	(
County: Barr	ry			million in SFY 2011	to the City of Mo	nett for pre	eviously awa	rded	Engineering:	0	0	0	0	0
Route: US 6	50	cost-share	project.						R/W:	0	0	0	0	0
Job No.: 7P07										Ů				•
Length: 2.00		MPO: N							Construction:	0	0	0	0	0
Fund Cat: Majo	or Projects & Emerging			Fe	ed: 0 State:	4,650	Local:	0	FFOS:	0	4,650	0	0	0
Sec Cat: Syste	em Expansion	Award Date:	N/A	Anticipated Fed C	Cat: State				Payments:	0	4,650	0	0	0
County: Jasp								0770.	Engineering:	0	0	0	0	0
Route: RT I									R/W:	0	0	0	0	0
Job No.: 7S07														
Length: 0.08		MPO: Y		F	1 0 0	005	T 1		Construction:	0	0	0	0	0
rund Cat: Majo	or Projects & Emerging			F	ed: 0 State:	995	Local:	0	FFOS:	995	0	0	0	(
Sec Cat: Syste	em Expansion	Award Date:	N/A	Anticipated Fed C	Cat: State				Payments:	995	0	0	0	(
County: Law				hare program to the Cation of 7P0852.	City of Aurora (\$	82,510) and	District 7		Engineering:	0	0	0	0	0
Route: MO		(\$30,490) 1	ior the acceler	ation of /F0832.					R/W:	0	0	0	0	0
Job No.: 7P08		MDO N									0	0	0	
Length: 0.22		MPO: N		E	ed: 0 State:	110	Locale	0	Construction:	0	0	0	0	0
rund Cat: Majo	or Projects & Emerging			F	ed: 0 State:	119	Local:	0	FFOS:	0	0	119	0	0
Sec Cat: Syste	em Expansion	Award Date:	N/A	Anticipated Fed C	Cat: State				Payments:	0	0	119	0	(
County: New				improvements at Do trict (JSRD). JSRD fo	0			ООТ	Engineering:	0	0	0	0	0
Route: MO				rcent of project costs	0		*		R/W:	0	0	0	0	(
Job No.: 7S21 Length: 0.20		мро: у							Construction:	0	0	0	0	
	or Projects & Emerging			Fe	ed: 0 State:	297	Local:	0						
ū	•	Award				271	Local.	· ·	FFOS:	0	0	297	0	(
Sec Cat: Safet	ty	Date:	N/A	Anticipated Fed C	Cat: State				Payments:	0	0	297	0	0

^{*} Subject to the approval of the Transportation Improvement Plan by the governing Metropolitan Planning Organization.

Jun-24-2009 Section 4 - 10 District 7 Dollars in Thousands





2217 St. Marys Blvd. P.O. Box 270

Jefferson City, MO 65102 Phone (573) 526-8058 Fax (573) 526-8052

Construction contigency applied to construction cost in the year the project is awarded. STATE FISCAL YEAR PROJECT BUDGETING Three percent inflation compounded annually is applied to right-of-way and construction costs in program years 2, 3, 4, and 5. 7/2009-7/2010-7/2011-7/2012-7/2013-No inflation is applied to the Funding From Other Sources (FFOS) or Payments. 6/2010 6/2011 6/2012 6/2013 6/2014 Engineering includes PE costs, CE costs and R/W incidentals. Payback for Safe and Sound bridges for District 7. County: Various 0 0 Engineering: Route: Various R/W: Job No.: 5B0800V MPO: Y Construction: Length: **0.00** Fund Cat: Taking Care Of System 16,266 State: 4.066 Local: 0 0 FFOS: 0 0 Award Sec Cat: Rehab And Reconst N/A Anticipated Fed Cat: Bridge Payments: 5,083 5,083 5.083 5,083 Date: FFOS: 995 4,650 416 Total R/W: **Total Construction:** Paybacks: 2,116 9,733 5,499 5,083 5,083 2,116 5,083 Sub-Total: 9,733 5,499 5,083 Total Engineering: 0 0 0 AC-State Local Fed State Grand Total: 5,499 5,083 16,266 11,248 2,116 9,733 5,083

Jun-24-2009 Section 4 - 11 District 7 Dollars in Thousands

^{*} Subject to the approval of the Transportation Improvement Plan by the governing Metropolitan Planning Organization.



Transportation Planning

2217 St. Marys Blvd.

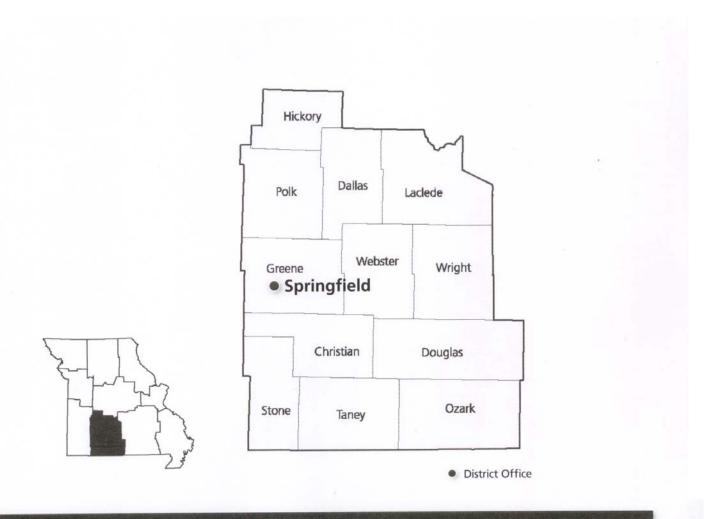
P.O. Box 270

Jefferson City, MO 65102 Phone (573) 526-8058 Fax (573) 526-8052

Construction contigency applied to construction cost in the year the project is awarded. Three percent inflation compounded annually is applied to right-of-way and construction costs in program years 2, 3, 4, and 5. No inflation is applied to the Funding From Other Sources (FFOS) or Paybacks or projects in the Amendment 3 Funding Category. Incidentals include PE costs, CE costs and R/W incidentals.								ISCAL YE 7/2010- 6/2011	AR PROJE 7/2011- 6/2012	CT BUDGI 7/2012- 6/2013	7/2013- 6/2014
						FFOS:	25,469	20,311	905	0	0
						Total R/W:	0	0	0	0	0
						Total Construction:	65,318	98,884	10,356	0	0
						Paybacks:	2,116	9,733	5,499	5,083	5,083
	Statewide Totals					Sub-Total:	67,434	108,617	15,855	5,083	5,083
	AC-State	Fed	State	Local		Total Engineering:	10,793	8,075	776	0	0
	134,664	27,946	59,106	0		Grand Total:	78,227	116,692	16,631	5,083	5,083

Project Count: 46

^{*} Subject to the approval of the Transportation Improvement Plan by the governing Metropolitan Planning Organization.



District 8 MoDOT's Springfield Area District

(Note: The following MoDOT projects are located outside of the Springfield metropolitan planning area boundary.)





2217 St. Marys Blvd. P.O. Box 270

Jefferson City, MO 65102

Phone (573) 526-8058 Fax (573) 526-8052 Construction contigency applied to construction cost in the year the project is awarded. STATE FISCAL YEAR PROJECT BUDGETING Three percent inflation compounded annually is applied to right-of-way and construction costs in program years 2, 3, 4, and 5. 7/2009-7/2010-7/2011-7/2012-7/2013-No inflation is applied to the Funding From Other Sources (FFOS) or Payments. 6/2010 6/2011 6/2012 6/2013 6/2014 Engineering includes PE costs, CE costs and R/W incidentals. Pavement improvement from Ozarks Transportation Organization boundary to Rte. EE. County: Christian Engineering: 116 To be let in combination with project 8P0880 from Rte. 60 to Rte. EE. Route: US 65 R/W: Job No.: 8P0893 Construction: 1,670 Length: 2.82 MPO: N Fund Cat: Taking Care Of System 450 Local: AC-State: 1.336 State: 0 0 FFOS: 0 Award Sec Cat: Thin Lift Overlay Spring 10 Anticipated Fed Cat: N.H.S. Payments: 0 Date: Thin pavement treatment from Rte. 32 to end of three-lane pavement in Buffalo. County: Dallas Engineering: 1 14 0 0 Route: US 65 R/W: Job No.: 8P0894B Length: **0.93** MPO: N Construction: 0 194 AC-State: 54 Local: Fund Cat: Taking Care Of System **155** State: FFOS: 0 0 Award Sec Cat: Thin Lift Overlay 2011 Anticipated Fed Cat: N.H.S. 0 0 Payments: 0 Date: Add center turn lane for 1.0 mile north of Route 32. *Economic Recovery Project* County: Dallas 93 0 0 0 Engineering: Route: US 65 R/W: 1 Job No.: 8P2215 Construction: 1.199 Length: 1.00 MPO: N Fund Cat: Major Projects & Emerging Needs Fed: 0 O FFOS: 1,200 Award Winter 10 Anticipated Fed Cat: S.T.P. Sec Cat: System Expansion Date: Payments: Pavement treatment from Lawrence County to the Ozarks Transportation Organization County: Greene 0 Engineering: 398 boundary near Rte. 60. IS 44 Route: R/W: Job No.: 8I2198 Length: 9.60 MPO: N Construction: 0 4,597 0 Fund Cat: Statewide Interstate And Major Bridge AC-State: **4,137** State: **860** Local: FFOS: 0 0 Federal Award 2012 Sec Cat: Rehab And Reconst Anticipated Fed Cat: I/M 0 0 Payments: 0 0 Oversight Date: Bridge rehabilitation on Rte. UU over Clear Creek. Funded by GARVEE. Project involves County: Greene 52 0 0 Engineering: bridge N0471. Part of the Safe and Sound program. Route: RT UU R/W: 0 0 Job No.: 8B0801D Construction: 353 Length: **0.03** MPO: N Fund Cat: Taking Care Of System AC-State: **282** State: 123 FFOS: 0 0 353 AFE & Award S Sec Cat: Rehab And Reconst Fall 09 Anticipated Fed Cat: Bridge 0 Payments: Date: SOUND

^{*} Subject to the approval of the Transportation Improvement Plan by the governing Metropolitan Planning Organization.





2217 St. Marys Blvd. P.O. Box 270

Jefferson City, MO 65102

Phone (573) 526-8058 Fax (573) 526-8052 Construction contigency applied to construction cost in the year the project is awarded. STATE FISCAL YEAR PROJECT BUDGETING Three percent inflation compounded annually is applied to right-of-way and construction costs in program years 2, 3, 4, and 5. 7/2009-7/2010-7/2011-7/2012-7/2013-No inflation is applied to the Funding From Other Sources (FFOS) or Payments. 6/2010 6/2011 6/2012 6/2013 6/2014 Engineering includes PE costs, CE costs and R/W incidentals. Resurface eastbound and westbound lanes from east of Conway to 4.0 miles east of County: Laclede Engineering: 510 Phillipsburg. To be let in combination with project 8P0894D. Route: IS 44 R/W: 0 Job No.: 810905 MPO: N Construction: 7,355 Length: 11.25 Fund Cat: Statewide Interstate And Major Bridge AC-State: **6,619** State: **1,246** Local: 0 0 FFOS: 0 Award Federal Sec Cat: Rehab And Reconst Winter 10 Anticipated Fed Cat: I/M Oversight Payments: 0 Date: Pavement treatment through the urban limits of Lebanon. County: Laclede Engineering: 1 198 0 Route: IS 44 R/W: 0 Job No.: 812200 Length: 4.60 MPO: N Construction: 0 2,293 Fund Cat: Statewide Interstate And Major Bridge AC-State: 2.064 State: **429** Local: FFOS: 0 0 Federal Award Sec Cat: Rehab And Reconst 2012 Anticipated Fed Cat: I/M 0 0 Oversight Payments: Date: Rehabilitate payement on the westbound lanes between the Gasconade River and Bear County: Laclede 1 82 0 Engineering: Creek. Route: IS 44 R/W: Job No.: 8I2202 Construction: 947 Length: **3.69** MPO: N Fund Cat: Statewide Interstate And Major Bridge AC-State: **852** State: **179** Local: 0 0 O FFOS: Award Sec Cat: Rehab And Reconst 2012 Anticipated Fed Cat: I/M Date: Payments: Construct five lanes in Lebanon. *Economic Recovery Project* County: Laclede 0 Engineering: 290 0 Route: MO 5 R/W: Job No.: 8P0854C Construction: 4,360 0 0 Length: 2.26 MPO: N Fund Cat: Safety Fed: FFOS: 4,360 0 0 Award Sec Cat: Safety Winter 10 Anticipated Fed Cat: S.T.P. 0 0 0 0 Payments: Date: Grading and paving for shared four-lane roadway, turn lanes between Camden County County: Laclede 0 0 Engineering: 698 line and Lebanon. To be let in combination with project 5P0592F. Route: MO 5 R/W: 0 Job No.: 8P0902 Construction: 10,101 Length: 13.92 MPO: N Fund Cat: Taking Care Of System AC-State: **8,081** State: **2,718** Local: **0** FFOS: 0 0 0 Award Sec Cat: Rehab And Reconst Summer 09 Anticipated Fed Cat: N.H.S. Payments: Date:

^{*} Subject to the approval of the Transportation Improvement Plan by the governing Metropolitan Planning Organization.





2217 St. Marys Blvd. P.O. Box 270

Jefferson City, MO 65102

Phone (573) 526-8058 Fax (573) 526-8052 Construction contigency applied to construction cost in the year the project is awarded. STATE FISCAL YEAR PROJECT BUDGETING Three percent inflation compounded annually is applied to right-of-way and construction costs in program years 2, 3, 4, and 5. 7/2009-7/2010-7/2011-7/2012-7/2013-No inflation is applied to the Funding From Other Sources (FFOS) or Payments. 6/2010 6/2011 6/2012 6/2013 6/2014 Engineering includes PE costs, CE costs and R/W incidentals. Bridge rehabilitation on Rte. A over I-44. Funded by GARVEE. Project involves bridge County: Laclede Engineering: 71 A0599. Part of the Safe and Sound program. Route: RT A R/W: 0 Job No.: 8B0801E Construction: 485 Length: 0.04 MPO: N AC-State: Fund Cat: Taking Care Of System **388** State: 0 0 FFOS: 485 Award Sec Cat: Rehab And Reconst Fall 09 Anticipated Fed Cat: Bridge Payments: 0 Date: 0 U N Thin pavement treatment on the ramps at the interchanges with Rtes. Y/J, A/C and Dove County: Laclede Engineering: 103 0 0 0 Road. To be let in combination with project 810905. Route: RP IS44E TO RTJ R/W: Job No.: 8P0894D Length: 4.80 MPO: N Construction: 581 0 Fund Cat: Taking Care Of System AC-State: **465** State: **219** Local: FFOS: 0 0 Award Sec Cat: Thin Lift Overlay Winter 10 Anticipated Fed Cat: S.T.P. 0 Payments: 0 Date: Bridge rehabilitation on Rte. T over Bear Creek and Rte. 123 over Little Sac River. Funded County: Polk 1 334 0 0 Engineering: by GARVEE. Project involves bridges A2009 and A2081. Part of the Safe and Sound Route: RT T program. R/W: Job No.: 8B0801C Construction: 2,318 Length: **0.13** MPO: N Fund Cat: Taking Care Of System AC-State: 1,854 State: 0 O FFOS: 0 2,250 A F Award Sec Cat: Rehab And Reconst Fall 10 Anticipated Fed Cat: Bridge Date: SOUND Payments: Capacity and safety improvements from 1.0 mile south of Rte. 76 near Branson West to County: Stone 0 Engineering: 709 1,991 Kimberling Blvd. in Kimberling City. Amendment 3 new major project. MO 13 Route: R/W: 2,203 Job No.: 8P2188 MPO: N Construction: 0 17,872 0 0 Length: **5.92** Fund Cat: Amendment 3 AC-State: 16,458 State: 6,317 Local: 0 FFOS: 0 0 0 Sec Cat: System Expansion Anticipated Fed Cat: S.T.P. 0 Payments: 0 0 Date: Replace interchange ramps at Rte. 248 (Shepherd of the Hills Expressway/Branson County: Taney 385 0 0 Engineering: Landing Boulevard). Cost share project with the City of Branson. Route: US 65 R/W: Job No.: 8P0798 Construction: 5,767 Length: 0.10 MPO: N Fund Cat: Major Projects & Emerging Needs 5,288 **479** State: **386** Local: FFOS: 0 5,599 0 0 Award Sec Cat: Safety Summer 10 Anticipated Fed Cat: Safety Payments: Date:

^{*} Subject to the approval of the Transportation Improvement Plan by the governing Metropolitan Planning Organization.





2217 St. Marys Blvd. P.O. Box 270

Jefferson City, MO 65102 Phone (573) 526-8058 Fax (573) 526-8052

Construction contigency applied to construction cost in the year the project is awarded. STATE FISCAL YEAR PROJECT BUDGETING Three percent inflation compounded annually is applied to right-of-way and construction costs in program years 2, 3, 4, and 5. 7/2009-7/2010-7/2011-7/2012-7/2013-No inflation is applied to the Funding From Other Sources (FFOS) or Payments. 6/2010 6/2011 6/2012 6/2013 6/2014 Engineering includes PE costs, CE costs and R/W incidentals. Pavement treatment at the 65/160 interchange and on the ramps at the interchanges with County: Taney Engineering: 1 185 Rtes. 160, F, Bee Creek, 248 and 76. Route: US 65 R/W: Job No.: 8P0894C Construction: 1,626 0 Length: 5.90 MPO: N Fund Cat: Taking Care Of System AC-State: State: 511 Local: 0 0 FFOS: 0 Award Sec Cat: Thin Lift Overlay 2011 Anticipated Fed Cat: S.T.P. Payments: 0 Date: Rehabilitate bridge over the White River and Missouri and North Arkansas Railroad at County: Taney Engineering: 337 0 0 Lake Taneycomo. Project involves bridge number J0705. To be let in combination with Route: MO 76 8P0799. R/W: Job No.: 8P0764 Length: **0.40** MPO: N Construction: 4,841 0 Fund Cat: Taking Care Of System 3,873 1,305 0 Fed: State: Local: FFOS: 0 Award Sec Cat: Rehab And Reconst Fall 09 Anticipated Fed Cat: Bridge 0 Payments: 0 0 Date: Construct roundabout and new bridge over Lake Taneycomo. To be let in combination County: Taney 1.372 0 0 0 Engineering: with 8P0764. *Economic Recovery Project*. MO 76 Route: R/W: Job No.: 8P0799 FReady to Go! State: 1,372 Local: 0 Construction: 10,289 Length: **0.21** MPO: N 10,289 Fund Cat: Major Projects & Emerging Needs Fed: 0 O FFOS: 10,289 Award Fall 09 Anticipated Fed Cat: S.T.P. Sec Cat: System Expansion Date: Payments: Pedestrian accommodations on Rte. 76 in Branson. Funded by District 8 non-metropolitan County: Taney 0 Engineering: 20 0 Transportation Enhancement funds. Route: MO 76 R/W: Job No.: 8P2216 Construction: 225 0 0 Length: 5.53 MPO: N Fund Cat: Major Projects & Emerging Needs AC-State: 180 State: 65 Local: FFOS: 175 0 Award Sec Cat: System Expansion Winter 10 Anticipated Fed Cat: S.T.P. 0 Payments: 0 0 0 Date: Sidewalk improvements from Roark Valley Road to Gretna. *Economic Recovery Project* County: Taney 0 0 Engineering: 194 Route: MO 76 R/W: 0 Job No.: 8S2149 Construction: 1,000 Length: 2.86 MPO: N Fund Cat: Major Projects & Emerging Needs FFOS: 0 0 1,000 Award Sec Cat: System Expansion Summer 09 Anticipated Fed Cat: S.T.P. 0 Payments: Date:

^{*} Subject to the approval of the Transportation Improvement Plan by the governing Metropolitan Planning Organization.





2217 St. Marys Blvd. P.O. Box 270

Jefferson City, MO 65102 Phone (573) 526-8058 Fax (573) 526-8052

Construction contigency applied to construction cost in the year the project is awarded. STATE FISCAL YEAR PROJECT BUDGETING Three percent inflation compounded annually is applied to right-of-way and construction costs in program years 2, 3, 4, and 5. 7/2009-7/2010-7/2011-7/2012-7/2013-No inflation is applied to the Funding From Other Sources (FFOS) or Payments. 6/2010 6/2011 6/2012 6/2013 6/2014 Engineering includes PE costs, CE costs and R/W incidentals. Thin pavement treatment from Bus. 65 in Hollister to end of route. County: Taney Engineering: 22 Route: RT BB R/W: 0 Job No.: 8L1000B Construction: 242 0 Length: 3.60 MPO: N Fund Cat: Taking Care Of System 0 State: Local: 0 0 FFOS: 0 Award Anticipated Fed Cat: State Sec Cat: Low Type Resurfacing Winter 10 Payments: 0 Date: Thin pavement treatment from east of Rte. 65 to Rte. 160 near Walnut Shade. County: Taney Engineering: 27 0 0 0 Route: RT F R/W: Job No.: 8L1000C Length: 3.22 MPO: N Construction: 325 0 0 0 352 0 Fund Cat: Taking Care Of System Fed: **0** State: Local: FFOS: 0 0 Award Sec Cat: Low Type Resurfacing Winter 10 Anticipated Fed Cat: State 0 0 Date: Payments: 0 0 SFY 2011 on-call guardrail and guard cable repair throughout non-metropolitan District 8. County: Various 26 0 0 0 Engineering: To be let in combination with 8P0858. Various Route: R/W: Job No.: 8P0859 Construction: 325 Length: **0.00** MPO: N Fund Cat: Taking Care Of System Fed: 0 State: 351 Local: 0 O FFOS: 0 Award Sec Cat: Routine Maintenance Spring 10 Anticipated Fed Cat: State 0 Date: Payments: SFY 2010 on-call work zone enforcement in non-metropolitan District 8. County: Various 0 Engineering: 0 Various Route: R/W: Job No.: 8P0910 Construction: 90 0 0 Length: **0.00** MPO: N Fund Cat: Safety Fed: 0 State: 91 Local: 0 FFOS: 0 0 0 Award Sec Cat: Safety Summer 09 Anticipated Fed Cat: State 0 0 Payments: 0 0 Date: Milling rumble strips in the edgeline on various major routes in rural District 8. Funded by County: Various 44 0 0 Engineering: **MoDOT Operations.** Route: Various R/W: 0 0 Job No.: 8P1979 Length: 0.00 Construction: 632 MPO: N Fund Cat: Safety Fed: **0** State: 676 Local: FFOS: 632 0 0 Award Sec Cat: Safety Spring 10 Anticipated Fed Cat: State 0 Payments: Date:

^{*} Subject to the approval of the Transportation Improvement Plan by the governing Metropolitan Planning Organization.





2217 St. Marys Blvd.

P.O. Box 270

			I	hone (573) 526-8	058 Fax (573) 526-	-8052
Construction contigency applied t Fhree percent inflation compound No inflation is applied to the Fund	7/2009-	7/2010-	7/2011-		7/2013-	
Engineering includes PE costs, CI		6/2010	6/2011	6/2012	6/2013	6/2014
County: Various	SFY 2012 on-call work zone enforcement in non-metropolitan District 8. Engineerin	g: 1	1	1	0	0
Route: Various Job No.: 8P2166	R/V	/: 0	0	0	0	0
Length: 0.00	MPO: N Construction	n: 0	0	11	0	0
Fund Cat: Safety	Fod. A State. 14 Legal. A		0	0		
Sec Cat: Safety	Award N/A Anticipated Fed Cat: State Paymen		0	0	0	0
County: Various	SFY 2011 on-call work zone enforcement in non-metropolitan District 8. Engineerin	2: 1	1	0	0	0
Route: Various			_			
Job No.: 8P2173	R/V	/: 0	0	0	0	0
Length: 0.00	MPO: N Construction	n: 0	46	0	0	0
Fund Cat: Safety	Fed: 0 State: 48 Local: 0 FFC	S: 0	0	0	0	0
Sec Cat: Safety	Award Date: Anticipated Fed Cat: State Paymen	s: 0	0	0	0	0
County: Various	SFY 2010 installation of guardrail and replacement of nonstandard guardrail throughout Engineerin	g: 26	0	0	0	0
Route: Various	non-metropolitan District 8.	<i>I</i> . 0	0	0	0	0
Job No.: 8P2177						
Length: 0.00	MPO: N Construction	n: 306	0	0	0	0
Fund Cat: Safety	Fed: 275 State: 57 Local: 0 FFO	S: 0	0	0	0	0
Sec Cat: Safety	Award Date: Winter 10 Anticipated Fed Cat: Safety Paymen	s: 0	0	0	0	0
County: Various	SFY 2011 installation of guardrail and replacement of nonstandard guardrail throughout Engineerin	g: 1	26	0	0	0
Route: Various	non-metropolitan District 8.	/: 0	0	0	0	0
Job No.: 8P2178	MPO: N Construction	n: 0	315	0	0	0
Length: 0.00 Fund Cat: Safety	End. 292 State: 50 Legal: 0					
•	Award	S: 0	0	0	0	0
Sec Cat: Safety	Date: Anticipated Fed Cat: Safety Paymen	s: 0	0	0	0	0
County: Various	SFY 2012 installation of guardrail and replacement of nonstandard guardrail throughout Engineerin	g: 1	1	26	0	0
Route: Various	non-metropolitan District 8.	/: 0	0	0	0	0
Job No.: 8P2179				v		
Length: 0.00	MPO: N Construction Fed: 292 State: 61 Local: 0		0	325	0	0
Fund Cat: Safety	Award	S: 0	0	0	0	0
Sec Cat: Safety	Date: Anticipated Fed Cat: Safety Paymen	s: 0	0	0	0	0

^{*} Subject to the approval of the Transportation Improvement Plan by the governing Metropolitan Planning Organization.





2217 St. Marys Blvd.

P.O. Box 270

Construction contigency applied to construction cost in the year the project is awarded.													
Three percent inflation compounded annually is applied to right-of-way and construction costs in program years 2, 3, 4, and 5.								SCAL YEA 7/2010-	AR PROJE 7/2011-	CT BUDGI 7/2012-	7/2013-		
No inflation is applied to the Funding From Other Sources (FFOS) or Payments. Engineering includes PE costs, CE costs and R/W incidentals.								7/2009- 6/2010	6/2011	6/2012	6/2013	6/2014	
County:	<u>, </u>			ail and guard cable repair throughout	non-metropolitan Distr	ict 8.	Engineering:	1	26	0	0	0	
Route:	Various								•				
Job No.:	8P2187						R/W:	0	0	0	0	0	
Length:	0.00	MPO: N					Construction:	0	335	0	0	0	
Fund Cat:	Taking Care Of System			Fed: 0 State:	362 Local:	0	FFOS:	0	0	0	0	0	
Sec Cat:	Routine Maintenance	Award Date:	2011	Anticipated Fed Cat: State			Payments:	0	0	0	0	0	
County:	Various		on-call asphal	t pavement repair on major routes thro	oughout non-metropolit	an	Engineering:	6	0	0	0	0	
Route:	Various	District 8.					R/W:	0	0	0	0	0	
Job No.:								Ů					
Length:		MPO: N					Construction:	77	0	0	0	0	
Fund Cat:	Taking Care Of System	A 1	Fed: 0 State: 83 Local: 0						0	0	0	0	
Sec Cat:	Routine Maintenance	Award Date:	Fall 09	Anticipated Fed Cat: State			Payments:	0	0	0	0	0	
County:	Various	SFY 2013 on-call work zone enforcement in non-metropolitan District 8.					Engineering:	1	1	1	1	0	
	Various						R/W:	0	0	0	0	0	
Job No.:									•				
Length:		MPO: N		F 1 14 C	6 7 1		Construction:	0	0	0	16	0	
Fund Cat:	Salety	A 1		Fed: 14 State	e: 6 Local:	0	FFOS:	0	0	0	0	0	
Sec Cat:	Safety	Award Date:	2013	Anticipated Fed Cat: Safety			Payments:	0	0	0	0	0	
County:	Various	SFY 2014	on-call work z	one enforcement in non-metropolitan I	District 8.		Engineering:	1	1	1	1	1	
	Various						R/W:	0	0	0	0	0	
Job No.:									•				
Length:		MPO: N		F. 1 15 . G	- 1		Construction:	0	0	0	0	17	
Fund Cat:	Safety	. 1		Fed: 15 State	e: 7 Local:	0	FFOS:	0	0	0	0	0	
Sec Cat:	Safety	Award Date:	2014	Anticipated Fed Cat: Safety			Payments:	0	0	0	0	0	
County:	County: Various SFY 2013 operation and management of Branson TRIP and Ozarks Traffic Intelligent Transportation System throughout non-metropolitan District 8. Engineer						Engineering:	0	0	0	1	0	
Route:	Various	1 I ansport	auon System t	m oughout non-men oponian District 8	•		R/W:	0	0	0	0	0	
Job No.:		1 (DO 1)					Construction:						
Length:		MPO: N						0	0	0	87		
Fund Cat:	Major Projects & Emergin	Award		AC-State: 70	State: 18 Local:	0	FFOS:	0	0	0	0	0	
Sec Cat:	Systems Operations	Date:	N/A	Anticipated Fed Cat: S.T.P.			Payments:	0	0	0	0	0	

^{*} Subject to the approval of the Transportation Improvement Plan by the governing Metropolitan Planning Organization.





2217 St. Marys Blvd. P.O. Box 270

Jefferson City, MO 65102 Phone (573) 526-8058 Fax (573) 526-8052

Construction contigency applied to construction cost in the year the project is awarded. STATE FISCAL YEAR PROJECT BUDGETING Three percent inflation compounded annually is applied to right-of-way and construction costs in program years 2, 3, 4, and 5. 7/2009-7/2010-7/2011-7/2012-7/2013-No inflation is applied to the Funding From Other Sources (FFOS) or Payments. 6/2010 6/2011 6/2012 6/2013 6/2014 Engineering includes PE costs, CE costs and R/W incidentals. SFY 2010 operation and management of Branson TRIP and Ozarks Traffic Intelligent County: Various Engineering: Transportation System throughout non-metropolitan District 8. Route: Various R/W: Job No.: 8Q2181 Construction: 5 0 Length: **0.00** MPO: N AC-State: Fund Cat: Major Projects & Emerging Needs 4 State: 2 Local: 0 0 0 FFOS: Award Sec Cat: Systems Operations N/A Anticipated Fed Cat: S.T.P. Payments: 0 Date: SFY 2011 operation and management of Branson TRIP and Ozarks Traffic Intelligent County: Various Engineering: 0 0 0 Transportation System throughout non-metropolitan District 8. Route: Various R/W: Job No.: 8Q2182 Length: 0.00 MPO: N Construction: 0 5 0 AC-State: 0 Fund Cat: Major Projects & Emerging Needs 4 State: 2 Local: FFOS: 0 0 0 Award Sec Cat: Systems Operations N/A Anticipated Fed Cat: S.T.P. 0 0 Payments: 0 0 Date: SFY 2012 operation and management of Branson TRIP and Ozarks Traffic Intelligent County: Various 0 0 1 0 Engineering: Transportation System throughout non-metropolitan District 8. Route: Various R/W: Job No.: 802183 Construction: 85 Length: **0.00** MPO: N Fund Cat: Major Projects & Emerging Needs AC-State: 68 State: 18 Local: 0 0 O FFOS: Award Sec Cat: Systems Operations N/A Anticipated Fed Cat: S.T.P. Date: Payments: On-call preventive maintenance and pavement repair in Webster and Laclede Counties. County: Webster 0 Engineering: 18 0 IS 44 Route: R/W: 0 Job No.: 2I2162P Construction: 253 0 0 Length: 54.46 MPO: N Fund Cat: Statewide Interstate And Major Bridge Fed: 0 State: 271 Local: FFOS: 0 0 0 Award Sec Cat: Preventative Maint Spring 10 Anticipated Fed Cat: State 0 0 Payments: 0 0 Date: Thin pavement treatment on Rte. 60 outer roads, Burlington and Blue Bird Lane, 3 miles County: Webster 0 0 Engineering: 10 east of Fordland. Route: OR 60 R/W: 0 0 Job No.: 8P2206 Construction: 97 Length: 2.22 MPO: N Fund Cat: Taking Care Of System 0 State: Fed: 107 Local: FFOS: 0 O 0 0 Award Sec Cat: Low Type Resurfacing Summer 09 Anticipated Fed Cat: State Payments: Date:

Jun-26-2009 Section 4 - 8 District 8 **Dollars in Thousands**

^{*} Subject to the approval of the Transportation Improvement Plan by the governing Metropolitan Planning Organization.





2217 St. Marys Blvd.

P.O. Box 270

										none (575) 520-0	050 Tax (575) 5	20 0052			
Construction contigency applied to construction cost in the year the project is awarded. Three percent inflation compounded annually is applied to right-of-way and construction costs in program years 2, 3, 4, and 5. No inflation is applied to the Funding From Other Sources (FFOS) or Payments. Engineering includes PE costs, CE costs and R/W incidentals.								STATE F	ISCAL YE	AR PROJE	R PROJECT BUDGETING				
								7/2009- 6/2010	7/2010- 6/2011	7/2011- 6/2012	7/2012- 6/2013	7/2013- 6/2014			
County: Webster	Thin pavement tr	eatment from sou	ith of Rte. 38 ii	n Marshfield	to Rte. FF		Engineering:	37	0	0	0	0			
Route: RT A Job No.: 8L1000D							R/W:	0	0	0	0	0			
Length: 8.00	MPO: N						Construction:	461	0	0	0	0			
Fund Cat: Taking Care Of System			Fed:	0 State:	498	Local:	FFOS:	0	0	0	0	0			
Sec Cat: Low Type Resurfacing	Award Date: Wint	er 10 Antici	pated Fed Cat: S	State			Payments:	0	0	0	0	0			
							FFOS:	18,494	7,849	0	0	0			
							Total R/W:	2,204	0	0	0	0			
							Total Construction:	45,272	28,478	8,258	103	17			
							Paybacks:	0	0	0	0	0			
							Sub-Total:	47,476	28,478	8,258	103	17			
	AC-State	Fed	State	Local		-	Total Engineering:	4,797	2,970	708	3	1			
	44,318	22,079	21,126	5,288			Grand Total:	52,273	31,448	8,966	106	18			

^{*} Subject to the approval of the Transportation Improvement Plan by the governing Metropolitan Planning Organization.

Jun-26-2009 Section 4 - 9 District 8

PAYMENT PROJECTS





District 8 *MoDOT's Springfield Area District*

(Note: The following MoDOT projects are located outside of the Springfield metropolitan planning area boundary.)





2217 St. Marys Blvd.

P.O. Box 270

Construction contigency applied to c Three percent inflation compounded No inflation is applied to the Funding Engineering includes PE costs, CE co	annually is ap	plied to rig Sources (F	ght-of-way FOS) or Pa	and constructio	n costs in p	orogram	years 2, 3	, 4, and 5.			STATE FI 7/2009- 6/2010	7/2010- 6/2011	AR PROJE 7/2011- 6/2012	CT BUDGI 7/2012- 6/2013	7/2013- 6/2014
County: Various	Payback for	r Safe and	Sound brid	lges in non-meti	ropolitan D	istrict 8.				Engineering:	0	0	0	0	0
Route: Various Job No.: 5B0800W										R/W:	0	0	0	0	0
Length: 0.00	MPO: N									Construction:	0	0	0	0	0
Fund Cat: Taking Care Of System				Fed:	9,430	State:	2,358	Local:	0	FFOS:	0	0	0	0	0
Sec Cat: Rehab And Reconst	Award Date:	N/A	Antio	cipated Fed Cat:	Bridge					Payments:	0	2,947	2,947	2,947	2,947
										FFOS:	0	0	0	0	0
										Total R/W:	0	0	0	0	0
										Total Construction:	0	0	0	0	0
										Paybacks:	0	2,947	2,947	2,947	2,947
										Sub-Total:	0	2,947	2,947	2,947	2,947
	AC-State	;	Fed	State	Loc	al				Total Engineering:	0	0	0	0	0
	0		9,430	2,358	0					Grand Total:	0	2,947	2,947	2,947	2,947

^{*} Subject to the approval of the Transportation Improvement Plan by the governing Metropolitan Planning Organization.

Jun-26-2009 Section 4 - 10 District 8



Transportation Planning

2217 St. Marys Blvd. P.O. Box 270

Jefferson City, MO 65102

Phone (573) 526-8058 Fax (573) 526-8052

Construction contigency applied to construction cost in the year the project is awarded.

Three percent inflation compounded annually is applied to right-of-way and construction costs in program years 2, 3, 4, and 5.

No inflation is applied to the Funding From Other Sources (FFOS) or Payments.

Engineering includes PE costs, CE costs and R/W incidentals.

STATE FISCAL YEAR PROJECT BUDGETING

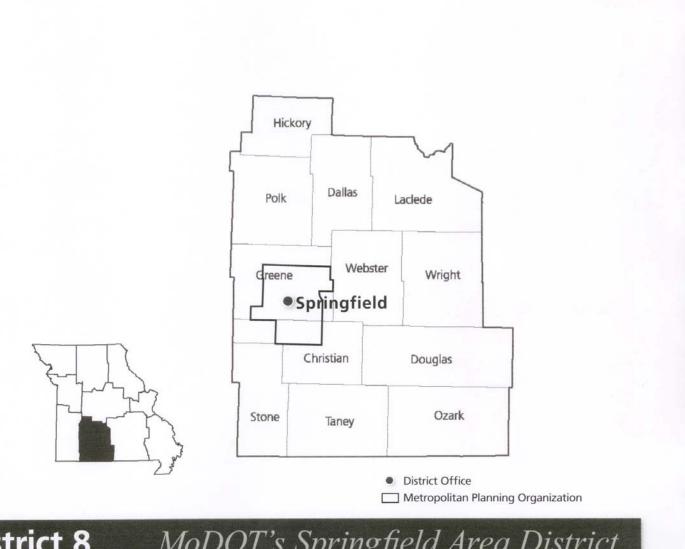
7/2009- 7/2010- 7/2011- 7/2012- 7/20136/2010 6/2011 6/2012 6/2013 6/2014

District 8			_	FFOS:	37,522	1,824	0	0	0
TMA			_	Total R/W:	0	0	0	0	0
				Total Construction:	64,675	8,323	700	715	726
			_	Paybacks:	1,734	3,320	334	334	334
				Sub-Total:	66,409	11,643	1,034	1,049	1,060
	Fed	State	Local	Total Engineering:	4,924	815	4	46	45
	67,473	17,556	2,000	Grand Total:	71,333	12,458	1,038	1,095	1,105

Dollars in Thousands

^{*} Subject to the approval of the Transportation Improvement Plan by the governing Metropolitan Planning Organization.

Jun-26-2009 Section 4 - 1 District 8



District 8 MoDOT's Springfield Area District

Ozarks Transportation Organization

(Note: The following MoDOT projects are located inside of the Springfield metropolitan planning area boundary.)





2217 St. Marys Blvd.

P.O. Box 270

Jefferson City, MO 65102 Phone (573) 526-8058 Fax (573) 526-8052

Construction contigency applied to construction cost in the year the project is awarded. STATE FISCAL YEAR PROJECT BUDGETING Three percent inflation compounded annually is applied to right-of-way and construction costs in program years 2, 3, 4, and 5. 7/2009-7/2010-7/2011-7/2012-7/2013-No inflation is applied to the Funding From Other Sources (FFOS) or Payments. 6/2010 6/2011 6/2012 6/2013 6/2014 Engineering includes PE costs, CE costs and R/W incidentals. Replace bridge on Rte. 125 over James River. Funded by GARVEE. Project involves County: Greene Engineering: 364 bridge X0710. Part of the Safe and Sound program. Route: MO 125 R/W: Job No.: 8B0802B Construction: 2,361 Length: 0.08 MPO: Y Fund Cat: Taking Care Of System AC-State: 1.889 State: 0 0 FFOS: 2,361 Award S Sec Cat: Rehab And Reconst Winter 10 Anticipated Fed Cat: Bridge Payments: 0 Date: 0 U N Pavement treatment on Kansas Expressway from Chestnut to Mt. Vernon in Springfield. County: Greene Engineering: 1 28 0 0 Route: MO 13 R/W: Job No.: 8P0881B Length: **0.60** MPO: Y Construction: 0 241 AC-State: 0 Fund Cat: Taking Care Of System **193** State: 77 Local: FFOS: 0 0 0 Award Sec Cat: Rehab And Reconst 2011 Anticipated Fed Cat: S.T.P. 0 0 Payments: 0 Date: Bridge improvement over the BNSF Railway Kansas Avenue Yards in Springfield. Project County: Greene 89 462 0 0 Engineering: involves bridge A2126. MO 13 Route: R/W: Job No.: 8S2157 Construction: 5,598 Length: **0.46** MPO: Y Fund Cat: Taking Care Of System AC-State: **4,478** State: **1,671** Local: 0 0 O FFOS: Award Sec Cat: Rehab And Reconst 2011 Anticipated Fed Cat: N.H.S. Date: Payments: Thin pavement treatment from Chestnut Expressway to Sunshine St. in Springfield. County: Greene 0 Engineering: 68 0 US 160 Route: R/W: Job No.: 8P0881D Construction: 0 594 0 0 Length: 2.02 MPO: Y Fund Cat: Taking Care Of System AC-State: **475** State: **188** Local: FFOS: 0 0 0 Award Sec Cat: Rehab And Reconst 2011 Anticipated Fed Cat: S.T.P. 0 0 Payments: 0 0 Date: Relocate west outer road and Weaver Rd. intersection 1.0 mile south of Rte. 60 (James County: Greene 142 0 0 Engineering: River Freeway) at Weaver Road. Cost-share with Greene County and City of Springfield. Route: US 160 Let by City of Springfield. Right of way acquired by Greene County and City of R/W: 0 Springfield. Job No.: 8S0758 Construction: 2,045 MPO: Y Length: 1.01 Fund Cat: Safety 1,840 347 0 State: Local: FFOS: 0 0 2,045 Award Sec Cat: Safety Let by Others Anticipated Fed Cat: Safety 0 Payments: Date:

^{*} Subject to the approval of the Transportation Improvement Plan by the governing Metropolitan Planning Organization.





2217 St. Marys Blvd.

P.O. Box 270 Jefferson City, MO 65102 Phone (573) 526-8058 Fax (573) 526-8052

Construction contigency applied to construction cost in the year the project is awarded.

e v 11	nstruction cost in the year the project is awarded. nnually is applied to right-of-way and construction costs in program years 2, 3, 4, and 5.	STATE	FISCAL YE	AR PROJE	CT BUDGI	ETING
	From Other Sources (FFOS) or Payments.	7/2009- 6/2010		7/2011- 6/2012	7/2012- 6/2013	7/2013- 6/2014
County: Greene	On-call preventive maintenance and pavement repair in Greene County. Enginee	ring: 10	0	0	0	0
Route: IS 44		e/W: 0	0	0	0	0
Job No.: 212162O			· ·	Ů		Ĭ
Length: 31.08	MPO: Y Construct	tion: 142	0	0	0	0
Fund Cat: Statewide Interstate And I	Iajor BridgeFed:0 State:152 Local:0Fig. 1Fig. 2Fig. 2Fig. 2	OS: 0	0	0	0	0
Sec Cat: Preventative Maint	Award Date: Spring 10 Anticipated Fed Cat: State Paym	ents: 0	0	0	0	0
County: Greene	Resurface all lanes from west of Rte. 13 (Kansas Expressway) to Rte. H (Glenstone Ave.) in Engineer	ring: 133	0	0	0	0
Route: IS 44	Springfield. To be let in combination with projects 8P0881F and 8I2172.	2/W: 0	0	0	0	0
Job No.: 810754	ROADS		U	U	U	· ·
Length: 3.30	MPO: Y	tion: 1,860	0	0	0	0
Fund Cat: Statewide Interstate And I	RRIGHTER	OS: 0	0	0	0	0
Sec Cat: Rehab And Reconst	Award Date: Winter 10 Anticipated Fed Cat: I/M Payment Payme	ents: 0	0	0	0	0
County: Greene	Resurface eastbound and westbound lanes from Rte H (Glenstone Ave.) to east of Rte. 65 in Engineer	ring: 93	0	0	0	0
Route: IS 44	Springfield. To be let in combination with project 8P0881E.	2/W: 0	0	0	0	0
Job No.: 810755	ROADS		U	U	U	U
Length: 2.80	MPO: Y	tion: 1,260	0	0	0	0
Fund Cat: Statewide Interstate And I	RRIGHTER	OS: 0	0	0	0	0
Sec Cat: Rehab And Reconst	Award Date: Winter 10 Anticipated Fed Cat: N.H.S. Payments Payments Payments	ents: 0	0	0	0	0
County: Greene	Bridge improvements on interstate bridges over Broadway, Grant and National streets in Engineer	ring: 133	0	0	0	0
Route: IS 44	Springfield. Involves bridges A0444, A0445, A0447. To be let in combination with projects 810754 and 8P0881F.	e/W: 0	0	0	0	0
Job No.: 812172	320767 4414 07 000127		U	U	U	U U
Length: 0.20	MPO: Y	tion: 1,210	0	0	0	0
Fund Cat: Taking Care Of System		OS: 0	0	0	0	0
Sec Cat: Rehab And Reconst	Award Date: Winter 10 Anticipated Fed Cat: N.H.S. Federal Oversight Paym	ents: 0	0	0	0	0
County: Greene	Pavement treatment on Chestnut Expressway from Kansas to Glenstone in Springfield. Engineer	ring: 1	83	0	0	0
Route: LP 44		e/W: 0	0	0	0	
Job No.: 8P0881C	· ·	V VV .	U	U	U	ď
Length: 5.30	MPO: Y Construct	tion: 0	726	0	0	0
Fund Cat: Taking Care Of System	AC-State: 581 State: 229 Local: 0	OS: 0	0	0	0	0
Sec Cat: Rehab And Reconst	Award Date: Anticipated Fed Cat: S.T.P. Paym	ents: 0	0	0	0	0

^{*} Subject to the approval of the Transportation Improvement Plan by the governing Metropolitan Planning Organization.

Jun-26-2009 **Section 4 - 12** District 8 TMA **Dollars in Thousands**





2217 St. Marys Blvd.

P.O. Box 270

\cup		-			(0.0) 020 0		
	construction cost in the year the project is awarded. d annually is applied to right-of-way and construction costs in program years 2, 3, 4, and 5.	L		ISCAL YE			
	ng From Other Sources (FFOS) or Payments.		7/2009- 6/2010	7/2010- 6/2011	7/2011- 6/2012	7/2012- 6/2013	7/2013 6/2014
County: Greene	Pedestrian accommodations on Bus. 65/Loop 44 (Glenstone Avenue). Funded by	ngineering:	10	19	0	0	(
Route: LP 44	Transportation Enhancement funds allocated by the Ozarks Transportation Organization.	R/W:	0	0	0	0	
Job No.: 8S2150		K/W:	0	U	ŭ	U	,
Length: 1.76	MPO: Y	nstruction:	0	211	0	0	(
Fund Cat: Major Projects & Emer		FFOS:	0	164	0	0	(
Sec Cat: Regional	Award Date: Anticipated Fed Cat: S.T.P.	Payments:	0	0	0	0	
County: Greene	Installation of MoDOT furnished video equipment along I-44 in Greene County. This	ngineering:	25	0	0	0	(
Route: IS 44	project is fully funded by the MoDOT Central Office Traffic Operations.	R/W:	0	0	0	0	
ob No.: 9Q2165C					-	•	
Length: 21.76		nstruction:	298	0	0	0	
Fund Cat: Safety	AC-State: 238 State: 85 Local: 0	FFOS:	298	0	0	0	
Sec Cat: Safety	Award Date: Summer 09 Anticipated Fed Cat: S.T.P.	Payments:	0	0	0	0	
County: Greene	Interchange improvements at James River Freeway and National Avenue in Springfield. *Economic Recovery Project*	ngineering:	624	0	0	0	
Coute: US 60	Debitomic Recovery 110 gee	R/W:	0	0	0	0	
ob No.: 8P0791 ength: 0.47	MPO: Y	nstruction:	9,964	0	0	0	
fund Cat: Safety	MPO: Y	-					
ec Cat: Safety	Award Summer 09 Anticipated Fed Cat: S.T.P.	FFOS:	4,994	0	0	0	
	Date:	Payments:	0	0	0	0	
County: Greene	Grading, paving to add lanes for divided six-lanes from Rte. D (Sunshine Street) to Rte. 60 (James River Freeway). *Economic Recovery Project*	ngineering:	733	0	0	0	
Route: US 65	(a	R/W:	0	0	0	0	
ob No.: 8P0605B Length: 3.47	MPO: Y Ready to Gol Co	nstruction:	10,600	0	0	0	
Fund Cat: Major Projects & Emer		-					
, ,	Award	FFOS:	4,600	0	0	0	
Sec Cat: System Expansion		Payments:	0	0	0	0	
County: Greene	Grading and paving to add lanes for divided six-lanes from Bus. 65 (Chestnut Expressway) to Rte. D (Sunshine Street) in Springfield. Amendment 3 will fund 4.6 million and ARRA	ngineering:	905	0	0	0	
Route: US 65 Tob No.: 8P0605D	will fund 6.2 million. *Economic Recovery Project*	R/W:	0	0	0	0	
ob No.: 8P0605D Length: 2.03	MPO: Y Ready to Go!	nstruction:	11,736	0	0	0	
Fund Cat: Amendment 3	Fed: 10,680 State: 1,961 Local: 0	FFOS:	6,232	0	0	0	
Sec Cat: System Expansion	Award Date: Summer 09 Anticipated Fed Cat: S.T.P.	Payments:	0	0	0	0	
	Duc.	,					

^{*} Subject to the approval of the Transportation Improvement Plan by the governing Metropolitan Planning Organization.





2217 St. Marys Blvd.

P.O. Box 270

Jefferson City, MO 65102 Phone (573) 526-8058 Fax (573) 526-8052

Construction contigency applied to construction cost in the year the project is awarded. STATE FISCAL YEAR PROJECT BUDGETING Three percent inflation compounded annually is applied to right-of-way and construction costs in program years 2, 3, 4, and 5. 7/2009-7/2010-7/2011-7/2012-7/2013-No inflation is applied to the Funding From Other Sources (FFOS) or Payments. 6/2010 6/2011 6/2012 6/2013 6/2014 Engineering includes PE costs, CE costs and R/W incidentals. Grading, paving to add lanes for divided six-lanes from I-44 to Bus. Rte. 65 (Chestnut County: Greene Engineering: 838 Expressway) in Springfield. *Economic Recovery Project* Route: US 65 R/W: Job No.: 8P0605E Construction: 12,140 0 Length: 2.79 MPO: Y Fund Cat: Major Projects & Emerging Needs 0 0 FFOS: 13,768 Award Sec Cat: System Expansion Summer 09 Anticipated Fed Cat: S.T.P. Payments: 0 Date: Pavement improvement from Rte. 60 to the Ozarks Transportation Organization County: Greene Engineering: 406 0 0 boundary. Let in combination with project 8P0893 to provide smooth pavement south to Route: US 65 Rte. EE. R/W: Job No.: 8P0880 Length: 9.54 MPO: Y Construction: 5,897 0 Fund Cat: Taking Care Of System AC-State: **4,718** State: **1,585** Local: FFOS: 0 Award Sec Cat: Thin Lift Overlay Spring 10 Anticipated Fed Cat: N.H.S. 0 Payments: 0 0 0 Date: Install median guard cable from south of Rte. 60 (James River Freeway) in Springfield to County: Greene 52 0 0 0 Engineering: the Finley River bridge in Ozark. To be paid with Section 154 (Open Container Transfer) Route: US 65 funding. R/W: Job No.: 8P2218 Construction: 612 Length: **2.33** MPO: Y Fund Cat: Safety 551 State: 113 Fed: Local: 0 O FFOS: 612 Award Sec Cat: Safety Winter 10 Anticipated Fed Cat: Safety Date: Payments: Hydrodemolition and low slump overlay on bridges over the BNSF railway and Pearson County: Greene 0 Engineering: 117 0 Creek east of Springfield. RT D Route: R/W: 0 Job No.: 8S2195 Construction: 937 0 0 Length: **0.07** MPO: Y **750** State: Fund Cat: Taking Care Of System AC-State: **304** Local: FFOS: 0 0 0 Award Sec Cat: Rehab And Reconst Winter 10 Anticipated Fed Cat: S.T.P. 0 Payments: 0 0 0 Date: Pavement treatment on I-44 exit ramps to southbound Rte. 65 in Springfield. To be let in County: Greene 0 0 Engineering: 34 combination with project 8I0755. Route: RP IS44E TO US65S R/W: 0 Job No.: 8P0881E Construction: 297 Length: **0.60** MPO: Y Fund Cat: Taking Care Of System AC-State: 238 State: 93 Local: 0 FFOS: 0 O 0 0 Award Sec Cat: Rehab And Reconst Winter 10 Anticipated Fed Cat: S.T.P. Payments: Date:

^{*} Subject to the approval of the Transportation Improvement Plan by the governing Metropolitan Planning Organization.





2217 St. Marys Blvd.

P.O. Box 270

Jefferson City, MO 65102

Phone (573) 526-8058 Fax (573) 526-8052 Construction contigency applied to construction cost in the year the project is awarded. STATE FISCAL YEAR PROJECT BUDGETING Three percent inflation compounded annually is applied to right-of-way and construction costs in program years 2, 3, 4, and 5. 7/2009-7/2010-7/2011-7/2012-7/2013-No inflation is applied to the Funding From Other Sources (FFOS) or Payments. 6/2010 6/2011 6/2012 6/2013 6/2014 Engineering includes PE costs, CE costs and R/W incidentals. Pavement treatment on outer ramps at I-44/Rte. H interchange in Springfield. To be let in County: Greene Engineering: 26 combination with projects 8I0754 and 8I2172. Route: RP IS44W TO RTHN R/W: 0 Job No.: 8P0881F Construction: 222 0 Length: 1.10 MPO: Y Fund Cat: Taking Care Of System AC-State: 178 State: 70 Local: 0 0 FFOS: 0 Award Sec Cat: Rehab And Reconst Winter 10 Anticipated Fed Cat: S.T.P. Payments: 0 Date: SFY 2011 on-call work zone enforcement in the Ozarks Transportation Organization area. County: Greene Engineering: 1 0 0 Route: Various R/W: Job No.: 8P2164 Length: 0.00 MPO: Y Construction: 0 160 0 Fund Cat: Safety Fed: **0** State: 162 Local: 0 FFOS: 0 0 0 Award Sec Cat: Safety N/A Anticipated Fed Cat: State 0 0 Payments: 0 0 Date: SFY 2012 on-call work zone enforcement in the Ozarks Transportation Organization area. County: Greene 1 1 0 Engineering: Various Route: R/W: Job No.: 8P2165 Length: **0.00** Construction: 42 MPO: Y Fund Cat: Safety Fed: 0 State: 45 Local: 0 0 O FFOS: Award N/A Anticipated Fed Cat: State Sec Cat: Safety Date: Payments: SFY 2011 on-call guardrail and guard cable repair in the Ozarks Transportation County: Various 0 Engineering: 17 0 Organization area. To be let in SFY 2010 in combination with 8P0859. Various Route: R/W: 0 Job No.: 8P0858 MPO: Y Construction: 200 0 0 Length: **0.00** Fund Cat: Taking Care Of System Fed: 0 State: 217 Local: 0 FFOS: 0 0 0 Award Sec Cat: Routine Maintenance Spring 10 Anticipated Fed Cat: State 0 0 Payments: 0 0 Date: SFY 2010 on-call work zone enforcement in the Ozarks Transportation Organization area. County: Various 0 0 Engineering: Route: Various R/W: 0 Job No.: 8P0909 Length: 0.00 Construction: 185 MPO: Y Fund Cat: Safety Fed: 0 State: 186 Local: FFOS: 0 0 0 Award Sec Cat: Safety Summer 09 Anticipated Fed Cat: State Payments: Date:

^{*} Subject to the approval of the Transportation Improvement Plan by the governing Metropolitan Planning Organization.





2217 St. Marys Blvd.

P.O. Box 270

Jefferson City, MO 65102 Phone (573) 526-8058 Fax (573) 526-8052

Construction contigency applied to construction cost in the year the project is awarded. STATE FISCAL YEAR PROJECT BUDGETING Three percent inflation compounded annually is applied to right-of-way and construction costs in program years 2, 3, 4, and 5. 7/2009-7/2010-7/2011-7/2012-7/2013-No inflation is applied to the Funding From Other Sources (FFOS) or Payments. 6/2010 6/2011 6/2012 6/2013 6/2014 Engineering includes PE costs, CE costs and R/W incidentals. Milling rumble strips in the edgelines on various major routes in urban District 8. Funded County: Various Engineering: 16 by MoDOT Operations. Route: Various R/W: 0 Job No.: 8P1979B Construction: 218 0 Length: **0.00** MPO: Y Fund Cat: Safety Fed: 0 State: 234 Local: 0 0 FFOS: 218 Award Anticipated Fed Cat: State Sec Cat: Safety Spring 10 Payments: 0 Date: SFY 2012 on-call guardrail repair in the Ozarks Transportation Organization area. County: Various Engineering: 1 17 0 0 Route: Various R/W: Job No.: 8P2186 Length: 0.00 MPO: Y Construction: 0 206 0 0 Fund Cat: Taking Care Of System 0 Fed: **0** State: 224 Local: FFOS: 0 0 0 Award Sec Cat: Routine Maintenance 2011 Anticipated Fed Cat: State 0 0 Payments: 0 0 Date: SFY 2010 on-call asphalt pavement repair on major routes in the Ozarks Transportation County: Various 15 0 0 0 Engineering: Organization area. Route: Various R/W: Job No.: 8P2192 Construction: 204 Length: **0.00** MPO: Y Fund Cat: Taking Care Of System Fed: 0 State: 219 Local: 0 O FFOS: 0 Award Sec Cat: Routine Maintenance Fall 09 Anticipated Fed Cat: State Date: Payments: Deck repairs on various bridges on various bridges throughout the Ozarks Transportation County: Various 0 Engineering: 74 0 Organization area. Route: Various R/W: 0 Job No.: 8P2205 MPO: Y Construction: 939 0 0 Length: **0.00** Fund Cat: Taking Care Of System Fed: 751 State: 262 Local: FFOS: 0 0 0 Award Sec Cat: Rehab And Reconst Winter 10 Anticipated Fed Cat: Bridge 0 0 Payments: 0 0 Date: SFY 2013 on-call work zone enforcement in the Ozarks Transportation Organization area. County: Various 1 Engineering: Route: Various R/W: 0 Job No.: 8P2208 Length: **0.00** Construction: 38 MPO: Y Fund Cat: Safety State: 0 Fed: 8 Local: FFOS: 0 O 0 0 Award Sec Cat: Safety 2013 Anticipated Fed Cat: Safety Payments: Date:

^{*} Subject to the approval of the Transportation Improvement Plan by the governing Metropolitan Planning Organization.





2217 St. Marys Blvd. P.O. Box 270

Jefferson City, MO 65102

Phone (573) 526-8058 Fax (573) 526-8052 Construction contigency applied to construction cost in the year the project is awarded. STATE FISCAL YEAR PROJECT BUDGETING Three percent inflation compounded annually is applied to right-of-way and construction costs in program years 2, 3, 4, and 5. 7/2009-7/2010-7/2011-7/2012-7/2013-No inflation is applied to the Funding From Other Sources (FFOS) or Payments. 6/2010 6/2011 6/2012 6/2013 6/2014 Engineering includes PE costs, CE costs and R/W incidentals. SFY 2014 on-call work zone enforcement in the Ozarks Transportation Organization area. County: Various Engineering: Route: Various R/W: Job No.: 8P2210 Construction: 28 Length: **0.00** MPO: Y Fund Cat: Safety Fed: 0 State: 33 Local: 0 0 0 FFOS: Award Sec Cat: Safety 2014 Anticipated Fed Cat: State Payments: 0 Date: Installation of Phase I Intelligent Transportation System on various Rtes. in the Springfield County: Various Engineering: 57 0 0 0 Area. To be let by City of Springfield. Project involves Federal ITS projects ITS-0329(801) Route: Various and ITS-0429(801). R/W: Job No.: 8Q0830D Length: 0.00 MPO: Y Construction: 831 0 Fund Cat: Taking Care Of System AC-State: 223 Local: **665** State: FFOS: 0 692 Award Sec Cat: Systems Operations Let by Others Anticipated Fed Cat: Earmark 0 Payments: 0 0 0 Date: SFY 2010 operation and management of OzarksTraffic intelligent transportation system County: Various 1 0 0 0 Engineering: throughout the Ozarks Transportation Organization area. Route: Various R/W: Job No.: 8Q0882 Construction: 517 Length: **0.00** MPO: Y Fund Cat: Major Projects & Emerging Needs AC-State: 104 Local: **414** State: 0 O FFOS: 0 Award Anticipated Fed Cat: S.T.P. Sec Cat: Systems Operations N/A Date: Payments: SFY 2011 operation and management of OzarksTraffic intelligent transportation system County: Various 0 Engineering: 0 41 0 throughout the Ozarks Transportation Organization area. Route: Various R/W: Job No.: 800883 Construction: 0 587 0 0 Length: **0.00** MPO: Y Fund Cat: Major Projects & Emerging Needs AC-State: **470** State: **158** Local: FFOS: 0 0 0 Award Sec Cat: Systems Operations N/A Anticipated Fed Cat: S.T.P. 0 0 Payments: 0 0 Date: SFY 2012 operations and management of OzarksTraffic intelligent transportation system County: Various 0 0 Engineering: throughout the Ozarks Transportation Organization area. Route: Various R/W: 0 0 Job No.: 8Q0913 Construction: 658 Length: 0.00 MPO: Y Fund Cat: Major Projects & Emerging Needs AC-State: **526** State: **133** Local: FFOS: 0 O 0 0 Award Sec Cat: Systems Operations N/A Anticipated Fed Cat: S.T.P. Payments: Date:

^{*} Subject to the approval of the Transportation Improvement Plan by the governing Metropolitan Planning Organization.





2217 St. Marys Blvd.

P.O. Box 270

Jefferson City, MO 65102 Phone (573) 526-8058 Fax (573) 526-8052

Construction contigency applied to construction cost in the year the project is awarded. STATE FISCAL YEAR PROJECT BUDGETING Three percent inflation compounded annually is applied to right-of-way and construction costs in program years 2, 3, 4, and 5. 7/2009-7/2010-7/2011-7/2012-7/2013-No inflation is applied to the Funding From Other Sources (FFOS) or Payments. 6/2010 6/2011 6/2012 6/2013 6/2014 Engineering includes PE costs, CE costs and R/W incidentals. SFY 2013 operation and management of Ozarks Traffic Intelligent Transportation System County: Various Engineering: 0 44 throughout the Ozarks Transportation Organization area. Route: Various R/W: 0 Job No.: 8Q2185 MPO: Y Construction: 677 Length: **0.00** Fund Cat: Major Projects & Emerging Needs AC-State: **542** State: **179** Local: FFOS: 0 0 0 Award Sec Cat: Systems Operations N/A Anticipated Fed Cat: S.T.P. Payments: 0 Date: SFY 2014 operations and maintenance of OzarksTraffic intelligent transportation system County: Various Engineering: 0 0 0 0 throughout the Ozarks Transportation Organization Area. Route: Various R/W: Job No.: 8Q2212 Length: 0.00 MPO: Y Construction: 0 0 0 698 Fund Cat: Major Projects & Emerging Needs 558 State: Fed: 184 Local: FFOS: 0 0 Award Sec Cat: Systems Operations N/A Anticipated Fed Cat: S.T.P. 0 0 Date: Payments: FFOS: 35,820 164 Total R/W: 64,675 8,323 700 715 726 **Total Construction:** Paybacks: 0 0 Sub-Total: 64,675 8,323 700 715 726 45 722 46 AC-State Fed Total Engineering: 4,923 4 State Local 20,174 44,022 14,683 2,000 Grand Total: 69,598 9.045 704 761 771

^{*} Subject to the approval of the Transportation Improvement Plan by the governing Metropolitan Planning Organization.

PAYMENT PROJECTS



District 8 *MoDOT's Springfield Area District*

Ozarks Transportation Organization

(Note: The following MoDOT projects are located inside of the Springfield metropolitan planning area boundary.)





2217 St. Marys Blvd.

P.O. Box 270

Jefferson City, MO 65102 Phone (573) 526-8058 Fax (573) 526-8052

Construction contigency applied to construction cost in the year the project is awarded. STATE FISCAL YEAR PROJECT BUDGETING Three percent inflation compounded annually is applied to right-of-way and construction costs in program years 2, 3, 4, and 5. 7/2009-7/2010-7/2011-7/2012-7/2013-No inflation is applied to the Funding From Other Sources (FFOS) or Payments. 6/2010 6/2011 6/2012 6/2013 6/2014 Engineering includes PE costs, CE costs and R/W incidentals. Payback to the City of Springfield for project 8P0841C at Rte. 13/Kansas Expressway and County: Greene Engineering: 0 Evergreen Street. Relates to project 8P0841C. MoDOT Cost Share Program. Route: MO 13 R/W: Job No.: 8P0841D Construction: 0 Length: **0.24** MPO: Y Fund Cat: Major Projects & Emerging Needs 0 State: 300 Local: 0 0 FFOS: 300 Award Sec Cat: Regional N/A Anticipated Fed Cat: State Payments: 300 0 Date: Payback to Springfield Underground, Inc. for project 8S0919 from the Economic County: Greene Engineering: 0 0 0 Development program for Rte. 744/East Kearney Street widening. Route: MO 744 R/W: Job No.: 8S0919B Length: **0.56** MPO: Y Construction: 0 0 0 Fund Cat: Major Projects & Emerging Needs Fed: 0 State: 1,660 Local: FFOS: 0 0 1,660 Award Sec Cat: System Expansion N/A Anticipated Fed Cat: State 0 Payments: 0 1,660 Date: Design and construct a traffic management center for the Springfield area. To be let by the County: Greene 1 0 0 0 Engineering: City of Springfield. Fed. No. ITS-0329(801) 100% fed. Fed. No. ITS-0429(801) 50% Fed. Various Route: 10% Springfield, 10% MoDOT Operations, 30% soft match from previous work. R/W: Job No.: 8P0761 Length: **0.00** MPO: Y Construction: Fund Cat: Taking Care Of System AC-State: **1,147** State: **288** Local: 0 O FFOS: 1,402 Federal Award Sec Cat: Systems Operations N/A Anticipated Fed Cat: S.T.P. 1,434 Date: Oversight Payments: Phase II of field device deployment of the Intelligent Transportation System on various County: Greene 0 0 Engineering: 0 93 routes in the Springfield Area. To be let by the City of Springfield. Route: Various R/W: Job No.: 8Q0830B Construction: 0 0 0 Length: **0.00** MPO: Y State: 358 Local: Fund Cat: Taking Care Of System AC-State: 1,061 FFOS: 0 0 Award Sec Cat: Systems Operations N/A Anticipated Fed Cat: S.T.P. 0 Payments: 0 1.326 0 Date: Payback for Safe and Sound bridges in the Ozarks Transportation Organization area County: Various 0 0 0 Engineering: (District 8). Route: Various R/W: 0 Job No.: 5B0800X Construction: Length: 0.00 MPO: Y Fund Cat: Taking Care Of System 1,069 0 Fed: State: **267** Local: FFOS: 0 O 0 0 Award Sec Cat: Rehab And Reconst N/A Anticipated Fed Cat: Bridge 334 334 334 334 Payments: Date:

^{*} Subject to the approval of the Transportation Improvement Plan by the governing Metropolitan Planning Organization.





2217 St. Marys Blvd.

P.O. Box 270

Jefferson City, MO 65102 Phone (573) 526-8058 Fax (573) 526-8052

Construction contigency applied to constru Three percent inflation compounded annua No inflation is applied to the Funding Fron Engineering includes PE costs, CE costs an	ally is applied to n Other Sources	right-of-way ar (FFOS) or Pay	nd construction	costs in prog	ram years 2, 3, 4, and 5.		STATE F 7/2009- 6/2010	7/2010- 6/2011	AR PROJE 7/2011- 6/2012	CT BUDGI 7/2012- 6/2013	7/2013- 6/2014
						FFOS:	1,702	1,660	0	0	0
						Total R/W:	0	0	0	0	0
						Total Construction:	0	0	0	0	0
						Paybacks:	1,734	3,320	334	334	334
						Sub-Total:	1,734	3,320	334	334	334
	AC-State	Fed	State	Local		Total Engineering:	1	93	0	0	0
	2,208	1,069	2,873	0		Grand Total:	1,735	3,413	334	334	334

Jun-26-2009 Section 4 - 20 District 8 TMA Dollars in Thousands

 $^{{\}bf *Subject\ to\ the\ approval\ of\ the\ Transportation\ Improvement\ Plan\ by\ the\ governing\ Metropolitan\ Planning\ Organization.}$





2217 St. Marys Blvd.

P.O. Box 270 Jefferson City, MO 65102

Phone (573) 526-8058 Fax (573) 526-8052

7/2012-

6/2013

7/2013-

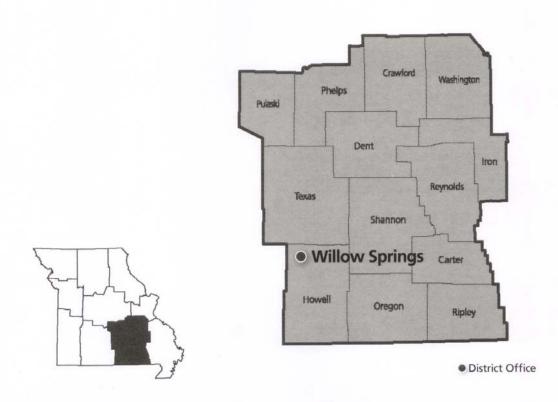
6/2014

Construction contigency applied to construction cost in the year the project is awarded. STATE FISCAL YEAR PROJECT BUDGETING Three percent inflation compounded annually is applied to right-of-way and construction costs in program years 2, 3, 4, and 5. 7/2009-7/2010-7/2011-No inflation is applied to the Funding From Other Sources (FFOS) or Payments. 6/2010 6/2011 6/2012 Engineering includes PE costs, CE costs and R/W incidentals.

District 8				FFOS:	37,522	1,824	0	0	0
TMA			- -	Total R/W:	0	0	0	0	0
				Total Construction:	64,675	8,323	700	715	726
			_	Paybacks:	1,734	3,320	334	334	334
				Sub-Total:	66,409	11,643	1,034	1,049	1,060
	Fed	State	Local	Total Engineering:	4,924	815	4	46	45
	67,473	17,556	2,000	Grand Total:	71,333	12,458	1,038	1,095	1,105

Dollars in Thousands

^{*} Subject to the approval of the Transportation Improvement Plan by the governing Metropolitan Planning Organization. Jun-26-2009 Section 4 - 1 **District 8**



District 9 MoDOT's South Central District





2217 St. Marys Blvd.

P.O. Box 270

			PI	none (5/3) 526-80	358 Fax (573) 526	5-8052
Construction contigency applied to construction cost in the year the project is awarded. Three percent inflation compounded annually is applied to right-of-way and construction costs in program years 2, 3, 4, and 5.		STATE FI	ISCAL YE	AR PROJE	CT BUDGE	TING
No inflation is applied to the Funding From Other Sources (FFOS) or Payments.		7/2009-	7/2010-	7/2011-	7/2012-	7/2013-
Engineering includes PE costs, CE costs and R/W incidentals.		6/2010	6/2011	6/2012	6/2013	6/2014
County: Carter ADA sidewalk improvements on Bus. 60 from Oliver Street to Alexander Street in Van	Engineering:	11	0	0	0	0
Route: BU 60 Buren, MO. *Economic Recovery Project-Enhancement*	R/W:	0	0	0	0	0
Job No.: 982194		U	U	U	U	U
Length: 0.10 MPO: N Readyto Go! Fund Cat: Major Projects & Emerging Needs Fed: 87 State: 11 Local: 0	Construction:	87	0	0	0	0
Fund Cat: Major Projects & Emerging Needs Fed: 87 State: 11 Local: 0	FFOS:	87	0	0	0	0
Sec Cat: System Expansion Award Date: Auticipated Fed Cat: S.T.P.	Payments:	0	0	0	0	0
County: Crawford Provide safety improvements from Rte. PP to 2.5 miles south of Cuba.	Engineering:	20	59	0	0	0
Route: MO 19	R/W:	0	0	0	0	0
Job No.: 9P0515		•		•	•	
Length: 1.35 MPO: N	Construction:	0	590	0	0	0
Fund Cat: Safety Fed: 531 State: 138 Local: 0	FFOS:	0	0	0	0	0
Sec Cat: Safety Award Date: Anticipated Fed Cat: Safety	Payments:	0	0	0	0	0
County: Crawford Resurface from I-44 to Rte. PP.	Engineering:	0	0	60	0	0
Route: MO 19	R/W:	0	0	0	0	0
Job No.: 9P2189		v		· ·		
Length: 1.25 MPO: N	Construction:	0	0	613	0	0
Fund Cat: Taking Care Of System Fed: 0 State: 673 Local: 0	FFOS:	0	0	0	0	0
Sec Cat: Low Type Resurfacing Award Date: Anticipated Fed Cat: State	Payments:	0	0	0	0	0
County: Crawford Resurface eastbound lanes from 0.6 mile west of Rte. H to the Franklin County line.	Engineering:	35	104	0	0	0
Route: IS 44	R/W:	0	0	0	0	0
J00 No.: 912153				•		
Length: 10.28 MPO: N	Construction:	0	1,260	0	0	0
Fund Cat: Statewide Interstate And Major Bridge AC-State: 1,134 State: 265 Local: 0	FFOS:	0	0	0	0	0
Sec Cat: Preventative Maint Award Date: Fall 10 Anticipated Fed Cat: I/M Oversight	Payments:	0	0	0	0	0
County: Howell Resurface from Rte. 63 South to the Arkansas State line.	Engineering:	1	108	0	0	0
Route: MO 17	R/W:	0	0	0	0	Λ
Job No.: 9P2158B				•		U
Length: 17.61 MPO: N	Construction:	0	1,025	0	0	0
Fund Cat: Taking Care Of System AC-State: 820 State: 314 Local: 0	FFOS:	0	0	0	0	0
Sec Cat: Low Type Resurfacing Award Date: Anticipated Fed Cat: S.T.P.	Payments:	0	0	0	0	0

^{*} Subject to the approval of the Transportation Improvement Plan by the governing Metropolitan Planning Organization.





2217 St. Marys Blvd.

P.O. Box 270 Jefferson City, MO 65102 Phone (573) 526-8058 Fax (573) 526-8052

Construction contigency applied to construction cost in the year the project is awarded.

Construction contigency applied to construction cost in the year the project is awarded. Three percent inflation compounded annually is applied to right-of-way and construction costs in program years 2, 3, 4, and 5.	STATE F	STATE FISCAL YEAR PROJECT BUDGE				
No inflation is applied to the Funding From Other Sources (FFOS) or Payments. Engineering includes PE costs, CE costs and R/W incidentals.	7/2009- 6/2010	7/2010- 6/2011	7/2011- 6/2012	7/2012- 6/2013	7/2013- 6/2014	
County: Howell Resurface from 0.1 mile east of CRD 1550 to Rte. NN. Engineering:	87	0	0	0	0	
Route: US 60	0	0	0	0	0	
Job No.: 9P2185		· ·	v	•		
Length: 5.72 MPO: N Construction:	836	0	0	0		
Fund Cat: Taking Care Of System Fed: 0 State: 923 Local: 0 FFOS:	0	0	0	0	0	
Sec Cat: Thin Lift Overlay Award Date: Summer 09 Anticipated Fed Cat: State Payments:	0	0	0	0	0	
County: Howell Resurface westbound lanes from the Rte. 60/Bus. 60 Ramp to the Texas County line. Engineering:	0	0	0	261	0	
Route: US 60 R/W:	0	0	0	0	0	
Job No.: 9P2192		0	0	2564		
Length: 8.92 MPO: N Fund Cat: Taking Care Of System AC-State: 2,051 State: 774 Local: 0	0	0	0	2,564		
Avord	0	0	0	0	0	
Sec Cat: Thin Lift Overlay Award Date: Anticipated Fed Cat: N.H.S. Payments:	0	0	0	0	0	
County: Howell Resurface southbound and northbound lanes from Rte. N to Rte. 14. Engineering:	20	170	0	0	0	
Route: US 63 R/W:	0	0	0	0	0	
Job No.: 9P0577C		2.255	0	0	0	
Length: 5.21 MPO: N Construction: Fund Cat: Taking Care Of System AC-State: 1,804 State: 641 Local: 0	0	2,255	0	0		
BRIGHTER PPOS:	0	0	0	0	0	
Payments:	0	0	0	0	0	
County: Howell Capacity improvements to complete four-lane undivided roadway from Rte. 160 to Bus. 63 Engineering: South.	1	50	406	0	0	
Route: US 63 Job No.: 9P2177 R/W:	0	1,030	0	0	0	
Length: 2.32 MPO: N Construction:	0	0	6,272	0	0	
Fund Cat: Major Projects & Emerging Needs AC-State: 5,018 State: 2,741 Local: 0 FFOS:	0	0	0	0	0	
Sec Cat: System Expansion Award Date: Anticipated Fed Cat: N.H.S. Payments:	0	0	0	0	0	
County: Iron Resurface from Rte. N to Rte. E. Engineering:	1	268	0	0	0	
Route: MO 21 R/W:	0	0	0	0	0	
Job No.: 9P2158D		•	· ·		ď	
Length: 28.59 MPO: N Construction:	0	2,521	0	0	0	
Fund Cat: Taking Care Of System Fed: 0 State: 2,790 Local: 0 FFOS:	0	0	0	0	0	
Sec Cat: Thin Lift Overlay Award Date: Anticipated Fed Cat: State Payments:	0	0	0	0	0	

^{*} Subject to the approval of the Transportation Improvement Plan by the governing Metropolitan Planning Organization.





2217 St. Marys Blvd. P.O. Box 270

Jefferson City, MO 65102

Phone (573) 526-8058 Fax (573) 526-8052 Construction contigency applied to construction cost in the year the project is awarded. STATE FISCAL YEAR PROJECT BUDGETING Three percent inflation compounded annually is applied to right-of-way and construction costs in program years 2, 3, 4, and 5. 7/2009-7/2010-7/2011-7/2012-7/2013-No inflation is applied to the Funding From Other Sources (FFOS) or Payments. 6/2010 6/2011 6/2012 6/2013 6/2014 Engineering includes PE costs, CE costs and R/W incidentals. Bridge rehabilitation over Branch Knob Creek. Funded by GARVEE. Project involves County: Iron Engineering: 80 bridge P0457. Part of the Safe and Sound program. Route: **MO 221** R/W: 0 Job No.: 9B0801G Construction: 586 Length: **0.00** MPO: N Fund Cat: Taking Care Of System AC-State: **469** State: 0 0 FFOS: 536 Award S Sec Cat: Rehab And Reconst 2013 Anticipated Fed Cat: Bridge Payments: 0 Date: SOUN Resurface from Rte. KK to Rte. 21. County: Iron Engineering: 1 165 0 0 Route: MO 32 R/W: Job No.: 9P2158C Length: 27.36 MPO: N Construction: 0 1,576 Fund Cat: Taking Care Of System AC-State: State: 481 Local: 1,261 FFOS: 0 0 Award Sec Cat: Low Type Resurfacing 2011 Anticipated Fed Cat: S.T.P. 0 Date: Payments: 0 0 ADA sidewalk improvements on Rte. M from Shepherd Mountain Road to Burnett Street County: Iron 12 0 0 0 Engineering: in Ironton, MO. *Economic Recovery Project-Local Enhancement* Route: RT M R/W: Job No.: 9S2193 Readyto Go! Construction: 101 Length: **0.28** MPO: N Fund Cat: Major Projects & Emerging Needs Fed: 0 O FFOS: 101 Award Winter 10 Anticipated Fed Cat: S.T.P. Sec Cat: System Expansion Date: Payments: Installation of MoDOT furnished video equipment along I-44 from Oklahoma State Line to County: Jasper 0 Engineering: 55 0 Franklin Co., excluding Greene Co. Funded by MoDOT Central Office Traffic Operations. Route: IS 44 R/W: Job No.: 902165 Length: 183.29 MPO: N Construction: 1,172 0 0 Fund Cat: Safety AC-State: **938** State: 289 Local: FFOS: 1,172 0 0 Federal Award Sec Cat: Safety Summer 09 Anticipated Fed Cat: S.T.P. 0 0 0 Oversight Payments: Date: Resurface from Rte. 19 South to the Arkansas state line (southbound and northbound County: Oregon 1 155 0 Engineering: lanes). Route: US 63 R/W: 0 0 Job No.: 9P2180 1,623 Length: 3.12 MPO: N Construction: 1,298 Fund Cat: Taking Care Of System AC-State: State: 482 Local: FFOS: 0 O 0 0 Award Sec Cat: Thin Lift Overlay 2012 Anticipated Fed Cat: N.H.S. Payments: Date:

^{*} Subject to the approval of the Transportation Improvement Plan by the governing Metropolitan Planning Organization.





2217 St. Marys Blvd.

P.O. Box 270

										Ph	one (573) 526-80	058 Fax (573) 52	6-8052
Construction contigency applied to construction cost in the year the project is awarded. Three percent inflation compounded annually is applied to right-of-way and construction costs in program years 2, 3, 4, and 5.									ISCAL YEA				
No inflation is applied to the Funding Engineering includes PE costs, CE co	,	,	S) or Payments.						7/2009- 6/2010	7/2010- 6/2011	7/2011- 6/2012	7/2012- 6/2013	7/2013- 6/2014
County: Ozark			(Dora) to Rte. 63 (West Plains)	. Pavemo	ent Trea	tment utilizi	ng	Engineering:	103	0	0	0	(
Route: RT CC	Forest Hig	ghway Funds.						R/W:	0	0	0	0	(
Job No.: 980610	MDO N								1 120	v	0	· ·	Ì
Length: 21.15 Fund Cat: Taking Care Of System	MPO: N		Fed: 0 S	State:	1,233	Local:	0	Construction:	1,130	0		0	
•	Award			state.	1,233	Local.	U	FFOS:	1,130	0	0	0	(
Sec Cat: Low Type Resurfacing	Date:	Fall 09	Anticipated Fed Cat: State					Payments:	0	0	0	0	(
County: Phelps	On-call pa	vement repair	from Rte. 63 in Phelps County	to Rte. 3	0 in Fra	nklin County	у.	Engineering:	28	0	0	0	-
Route: IS 44								R/W:	0	0	0	0	(
Job No.: 2I2162R Length: 52.18	мро: Y							Construction:	395	0	0	0	
Fund Cat: Statewide Interstate And		e	Fed: 0	State:	423	Local:	0	FFOS:	0	0	0	0	
Sec Cat: Preventative Maint	Award Date:	Spring 10	Anticipated Fed Cat: State					Payments:	0	0	0	0	(
County: Phelps	Resurface	from Cedar St	reet to south of Rte. CC in Rol	la.		DETT	-EB	Engineering:	92	0	0	0	
Route: US 63						RELI	FK	R/W:	0	0	0	0	(
Job No.: 9P0597						KOA	23				-		
Length: 3.05	MPO: N		A.C. States	710	C4-4	272 1 1		Construction:	899	0	0	0	
Fund Cat: Taking Care Of System	Award		AC-State:	719	State:	272 Local	HEK	FFOS:	0	0	0	0	(
Sec Cat: Thin Lift Overlay	Date:	Winter 10	Anticipated Fed Cat: N.H.S.			FUTU	JRE	Payments:	0	0	0	0	(
County: Phelps	Resurface	from Maries C	County line to north of I-44.					Engineering:	0	0	275	0	(
Route: US 63								R/W:	0	0	0	0	(
Job No.: 9P2190 Length: 5.89	MPO: N							Construction:	0	0	2,713	0	(
Fund Cat: Taking Care Of System	WII O. IN		AC-State:	2,170	State:	818 Loca	1: 0		-		*		
Sec Cat: Thin Lift Overlay	Award Date:	2012	Anticipated Fed Cat: N.H.S.	,				FFOS: Payments:	0	0	0	0	(
County: Phelps		from County I	Road 5220 to County Road 209.					Engineering:	20	99	0	0	
Route: MO 72													,
Job No.: 9P0577B								R/W:	0	0	0	0	(
Length: 9.45	MPO: N				_			Construction:	0	1,183	0	0	
Fund Cat: Taking Care Of System	٨١		AC-State:	946	State:	356 Local	: 0	FFOS:	0	0	0	0	(
Sec Cat: Preventative Maint	Award Date:	2011	Anticipated Fed Cat: S.T.P.					Payments:	0	0	0	0	0

^{*} Subject to the approval of the Transportation Improvement Plan by the governing Metropolitan Planning Organization.





2217 St. Marys Blvd.

P.O. Box 270 Jefferson City, MO 65102

Phone (573) 526-8058 Fax (573) 526-8052 Construction contigency applied to construction cost in the year the project is awarded. STATE FISCAL YEAR PROJECT BUDGETING Three percent inflation compounded annually is applied to right-of-way and construction costs in program years 2, 3, 4, and 5. 7/2009-7/2010-7/2011-7/2012-7/2013-No inflation is applied to the Funding From Other Sources (FFOS) or Payments. 6/2010 6/2011 6/2012 6/2013 6/2014 Engineering includes PE costs, CE costs and R/W incidentals. Resurface from I-44 to Rte. 68 in St. James. County: Phelps Engineering: 103 Route: MO 8 R/W: 0 Job No.: 9P2182 Construction: 969 Length: 4.74 MPO: N Fund Cat: Taking Care Of System AC-State: 775 State: **299** Local: 0 0 FFOS: 0 Award Sec Cat: Thin Lift Overlay 2012 Anticipated Fed Cat: N.H.S. Payments: 0 Date: Resurface from Rte. 8 to Rte. ZZ. County: Phelps Engineering: 28 0 0 0 Route: RT KK R/W: Job No.: 9S2191 Length: 5.58 MPO: N Construction: 258 0 0 Fund Cat: Taking Care Of System Fed: **0** State: 286 Local: 0 FFOS: 0 0 Award Sec Cat: Low Type Resurfacing Winter 10 Anticipated Fed Cat: State 0 0 Date: Payments: 0 0 On-call pavement repair from Laclede County to Rte. 63 in Phelps County. County: Pulaski 28 0 0 0 Engineering: Route: IS 44 R/W: Job No.: 2I2162Q Construction: 395 Length: 41.20 MPO: N Fund Cat: Statewide Interstate And Major Bridge Fed: 0 State: 423 Local: 0 O FFOS: 0 Award Sec Cat: Preventative Maint Anticipated Fed Cat: State Spring 10 Date: Payments: Rehabilitate pavement on westbound lanes from 1.4 miles west of Rte. 28 to 0.8 mile east of County: Pulaski 0 0 Engineering: 100 910 Rte 17. (Alternate pavement treatment project.) Route: IS 44 R/W: 0 Job No.: 9I2149 Length: 8.20 MPO: N Construction: 12,910 0 0 Fund Cat: Statewide Interstate And Major Bridge AC-State: 12,528 State: 1,392 Local: FFOS: 0 0 0 **Federal** Award Sec Cat: Rehab And Reconst Fall 10 Anticipated Fed Cat: I/M 0 0 Payments: 0 0 Oversight Date: Resurfacing and safety improvements from Rte. 21 north to Rte. 60. County: Reynolds 95 0 0 Engineering: 25 Route: MO 34 R/W: 62 0 Job No.: 9P2147 Construction: 1,056 Length: 2.62 MPO: N **393** Local: Fund Cat: Taking Care Of System AC-State: **845** State: FFOS: 0 O 0 0 Award Sec Cat: Thin Lift Overlay Fall 10 Anticipated Fed Cat: S.T.P.

Date:

Payments:

^{*} Subject to the approval of the Transportation Improvement Plan by the governing Metropolitan Planning Organization.





2217 St. Marys Blvd.

P.O. Box 270

Construction contigency applied to co		STATE FISCAL YEAR PROJECT BUDGETING					
Three percent inflation compounded No inflation is applied to the Funding		7/2009-	7/2010-	7/2011-	7/2012-	7/2013-	
Engineering includes PE costs, CE co			6/2010	6/2011	6/2012	6/2013	6/2014
County: Shannon	Partial resurfacing and construct paved shoulders from Rte. M in Shannon County to Rte.	ingineering:	219	0	0	0	0
Route: US 60	C in Carter County.	R/W:	0	0	0	0	0
Job No.: 9P0596			v	•	· ·	•	0
Length: 17.48		onstruction:	2,243	0	0	0	0
Fund Cat: Taking Care Of System	AC-State: 1,794 State: 668 Local: 0	FFOS:	0	0	0	0	0
Sec Cat: Preventative Maint	Award Winter 10 Anticipated Fed Cat: N.H.S. Date:	Payments:	0	0	0	0	0
County: Shannon	Resurface from Rte. M in Shannon County to Rte. C in Carter County.	Engineering:	240	0	0	0	0
Route: US 60	ROADS	R/W:	0	0	0	0	0
Job No.: 9P2197			v		•		0
Length: 29.02		onstruction:	3,418	0	0	0	0
Fund Cat: Taking Care Of System	AC-State: 2,734 State: 924 Local: 0	FFOS:	0	0	0	0	0
Sec Cat: Thin Lift Overlay	Award Winter 10 Anticipated Fed Cat: N.H.S. Date:	Payments:	0	0	0	0	0
County: Texas	Resurface from Rte. 63 to Rte. 72.	Engineering:	5	134	0	0	0
Route: MO 32		R/W:	0	0	0	0	0
Job No.: 9P2158E	MDO, N	onstruction:	0	1,261	0	0	0
Length: 20.60 Fund Cat: Taking Care Of System	MPO: N						
	Award	FFOS:	0	0	0	0	0
Sec Cat: Low Type Resurfacing	Date: Anticipated Fed Cat: State	Payments:	0	0	0	0	0
County: Texas	Bridge rehabilitation over Beeler Creek. Funded by GARVEE. Project involves bridge	Engineering:	73	0	0	0	0
Route: US 60	A2536. Part of the Safe and Sound program.	R/W:	0	0	0	0	0
Job No.: 9B0801I	MDO, N	onstruction:	498	0	0	0	0
Length: 0.02 Fund Cat: Taking Care Of System	MPO: N AC-State: 398 State: 173 Local: 0						
	Arroad C A E E 2	FFOS:	498	0	0	0	0
Sec Cat: Rehab And Reconst	Date: Fall 09 Anticipated Fed Cat: Bridge SOUND	Payments:	0	0	0	0	0
County: Texas	Bridge rehabilitation over Bender Creek and Arthur Creek. Funded by GARVEE. Project	ingineering:	313	0	0	0	0
Route: US 63	involves bridges A0671 and A0672. Part of the Safe and Sound program.	R/W:	0	0	0	0	0
Job No.: 9B0801H	Amo N		v		· ·		ŭ
Length: 0.11 Fund Cat: Taking Care Of System		onstruction:	2,124	0	0	0	0
Fund Cat: Taking Care Of System	Award	FFOS:	2,124	0	0	0	0
Sec Cat: Rehab And Reconst	Winter 10 Anticipated Fed Cat: Bridge	1					

^{*} Subject to the approval of the Transportation Improvement Plan by the governing Metropolitan Planning Organization.





2217 St. Marys Blvd.

P.O. Box 270

Construction contigency applied to co	STATE F	STATE FISCAL YEAR PROJECT BUDGETING					
•	nnually is applied to right-of-way and construction costs in program years 2, 3, 4, and 5. From Other Sources (FFOS) or Payments. s and R/W incidentals.	7/2009- 6/2010	7/2010- 6/2011	7/2011- 6/2012	7/2012- 6/2013	7/2013- 6/2014	
County: Texas	Resurface from north of Houston from Rte. E to Rte. B. Engineering	10	35	0	0	0	
Route: US 63	R/W		0	0	0	0	
Job No.: 9P0577D	K/W			•	•	U	
Length: 2.73	MPO: N Construction	0	374	0	0	0	
Fund Cat: Taking Care Of System	AC-State: 299 State: 120 Local: 0 FFOS	0	0	0	0	0	
Sec Cat: Preventative Maint	Award Date: 2011 Anticipated Fed Cat: N.H.S. Payments	0	0	0	0	0	
County: Texas	Resurface from 3.2 miles north of Rte. RA to Rte. U. Engineering	20	128	0	0	0	
Route: US 63	R/W	0	0	0	0	0	
Job No.: 9P0577E							
Length: 12.15	MPO: N Construction	0	1,623	0	0	0	
Fund Cat: Taking Care Of System	AC-State: 1,298 State: 473 Local: 0 FFOS	0	0	0	0	0	
Sec Cat: Preventative Maint	Award Date: 2011 Anticipated Fed Cat: N.H.S. Payments	0	0	0	0	0	
County: Various	Guardrail protection of Dynamic Message Signs on I-44 from Oklahoma state line to St. Louis metro area. This is a statewide project utilizing Open Container Penalty Funds. Engineering	36	0	0	0	0	
Route: I-44	R/W	0	0	0	0	0	
Job No.: 9I2179	NDO N	300	0	0	0	0	
Length: 258.22 Fund Cat: Safety	MPO: N Construction Fed: 270 State: 66 Local: 0						
rund Cat. Safety	Award	300	0	0	0	0	
Sec Cat: Safety	Date: Fall 09 Anticipated Fed Cat: Safety Payments	0	0	0	0	0	
County: Various	Milling rumble strips in the edgelines on various major routes in District 9. Funded by MoDOT Operations.	5	0	0	0	0	
Route: Various	R/W	0	0	0	0	0	
Job No.: 9P1979	MPO: N Construction	58	0	0	0	0	
Length: 0.00 Fund Cat: Safety	Ead: 0 State: 63 Local: 0						
·	Award	58	0	0	0	0	
Sec Cat: Safety	Date: Spring 10 Anticipated Fed Cat: State Payments	0	0	0	0	0	
County: Various	On call guard cable and guard rail repair on various routes and counties in the South Central District. Engineering	1	38	0	0	0	
Route: Various	R/W	0	0	0	0	0	
Job No.: 9P2160				· ·			
Length: 0.00	MPO: N Construction	0	420	0	0	0	
Fund Cat: Taking Care Of System	AC-State: 336 State: 123 Local: 0 FFOS	0	0	0	0	0	
Sec Cat: Preventative Maint	Award Date: Anticipated Fed Cat: S.T.P. Payments	0	0	0	0	0	

^{*} Subject to the approval of the Transportation Improvement Plan by the governing Metropolitan Planning Organization.



Transportation Planning

2217 St. Marys Blvd.

P.O. Box 270

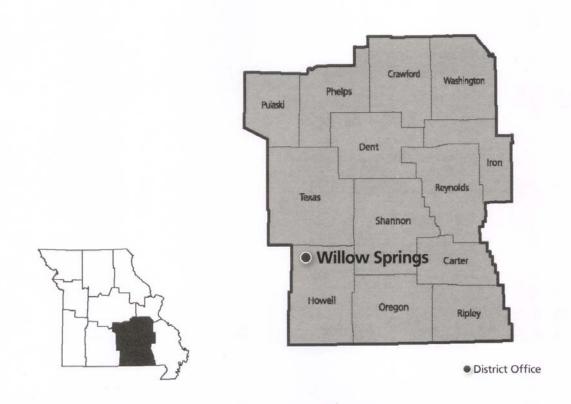
Jefferson City, MO 65102 Phone (573) 526-8058 Fax (573) 526-8052

											Hone (575) 520-0	050 182 (575) 5	20 0052
Construction contigency applied to construction cost in the year the project is awarded. Three percent inflation compounded annually is applied to right-of-way and construction costs in program years 2, 3, 4, and 5.									STATE FISCAL YEAR PROJECT BUDGETING				
o inflation is applied to the Fundin Engineering includes PE costs, CE c	g From Othe	r Sources (FFOS) or Pa		i costs in prog	gram year	15 2, 5, 4, and 5.		7/2009- 7/2010- 7/2011- 6/2010 6/2011 6/2012				7/2013- 6/2014
County: Washington	Shoulder	Shoulder construction from Rte. AA to Potosi City limits. Engineering							5	72	0	0	0
Route: MO 8 Job No.: 9P0577F							ROADS	R/W:	0	0	0	0	0
Length: 5.71	MPO: N						A C	Construction:	0	554	0	0	0
Fund Cat: Taking Care Of System				AC-S	tate: 443	State:	188 Local: 0	FFOS:	0	0	0	0	0
Sec Cat: Preventative Maint	Award Date:	2011	Anti	cipated Fed Cat:	N.H.S.		FUTURE	Payments:	0	0	0	0	0
								FFOS:	5,470	0	0	536	0
								Total R/W:	0	1,092	0	0	0
								Total Construction:	13,914	28,608	12,190	3,150	0
								Paybacks:	0	0	0	0	0
								Sub-Total:	13,914	29,700	12,190	3,150	0
	AC-Sta	ate	Fed	State	Local		-	Total Engineering:	1,598	2,438	1,000	341	0
	41,77	7	989	21,565	0			Grand Total:	15,512	32,138	13,190	3,491	0

Jun-24-2009 Section 4 - 8 District 9 Dollars in Thousands

 $^{{\}bf *Subject\ to\ the\ approval\ of\ the\ Transportation\ Improvement\ Plan\ by\ the\ governing\ Metropolitan\ Planning\ Organization.}$

PAYMENT PROJECTS



District 9 *MoDOT's South Central District*





2217 St. Marys Blvd.

P.O. Box 270

Three percent inflation compounded No inflation is applied to the Funding	nstruction contigency applied to construction cost in the year the project is awarded. ree percent inflation compounded annually is applied to right-of-way and construction costs in program years 2, 3, 4, and 5. inflation is applied to the Funding From Other Sources (FFOS) or Payments. gineering includes PE costs, CE costs and R/W incidentals.									STATE FI 7/2009- 6/2010	ISCAL YE. 7/2010- 6/2011	AR PROJE 7/2011- 6/2012	CT BUDGI 7/2012- 6/2013	ETING 7/2013- 6/2014
County: Various	Payback for Safe	and Sound bri	dges for District	9.					Engineering:	0	0	0	0	0
Route: Various Job No.: 5B0800Y									R/W:	0	0	0	0	0
Length: 0.00	MPO: N								Construction:	0	0	0	0	0
Fund Cat: Taking Care Of System			Fed:	6,701	State:	1,675	Local:	0	FFOS:	0	0	0	0	0
Sec Cat: Rehab And Reconst	Award N/A Date:	Ant	icipated Fed Cat:	Bridge					Payments:	0	2,094	2,094	2,094	2,094
									FFOS:	0	0	0	0	0
									Total R/W:	0	0	0	0	0
									Total Construction:	0	0	0	0	0
									Paybacks:	0	2,094	2,094	2,094	2,094
									Sub-Total:	0	2,094	2,094	2,094	2,094
	AC-State	Fed	State	Loc	al				Total Engineering:	0	0	0	0	0
	0	6,701	1,675	0					Grand Total:	0	2,094	2,094	2,094	2,094

^{*} Subject to the approval of the Transportation Improvement Plan by the governing Metropolitan Planning Organization. District 9



Transportation Planning

2217 St. Marys Blvd.

P.O. Box 270

Jefferson City, MO 65102 Phone (573) 526-8058 Fax (573) 526-8052

Construction contigency applied to construction cost in the year the project is awarded. Three percent inflation compounded annually is applied to right-of-way and construction costs in program years 2, 3, 4, and 5. No inflation is applied to the Funding From Other Sources (FFOS) or Paybacks or projects in the Amendment 3 Funding Category. Incidentals include PE costs, CE costs and R/W incidentals.							7/2010- 6/2011	AR PROJE 7/2011- 6/2012	CT BUDGE 7/2012- 6/2013	7/2013- 6/2014
					FFOS:	5,470	0	0	536	0
					Total R/W:	0	1,092	0	0	0
					Total Construction:	13,914	28,608	12,190	3,150	0
					Paybacks:	0	2,094	2,094	2,094	2,094
Statewide Totals					Sub-Total:	13,914	31,794	14,284	5,244	2,094
AC-State	Fed	State	Local		Total Engineering:	1,598	2,438	1,000	341	0
41.777	7.690	23.240	0		Grand Total:	15.512	34.232	15.284	5.585	2.094

Project Count: 37

 $^{{}^{*}\} Subject\ to\ the\ approval\ of\ the\ Transportation\ Improvement\ Plan\ by\ the\ governing\ Metropolitan\ Planning\ Organization.$



District 10 *MoDOT's Southeast District*





2217 St. Marys Blvd. P.O. Box 270

Jefferson City, MO 65102

Phone (573) 526-8058 Fax (573) 526-8052

0	nstruction cost in the year the project is awarded.	STAT	E FISCAL YI	FAR PROTE	CT RUDGI	TING
	unnually is applied to right-of-way and construction costs in program years 2, 3, 4, and 5. From Other Sources (FFOS) or Payments. ts and R/W incidentals.	7/200 6/20	9- 7/2010-	7/2011- 6/2012	7/2012- 6/2013	7/2013- 6/2014
County: Bollinger	Grading, paving, drainage and build bridge 0.6 mile west of Rte. ZZ at Glen Allen to 1 mile Engine	eering:	75 75	208	0	0
Route: MO 34	east of Rte. ZZ.	R/W:	0 946	0	0	0
Job No.: 0P0922			,,,	ŭ	v	U
Length: 1.63	MPO: N Constru	iction:	0 0	2,923	0	0
Fund Cat: Major Projects & Emergi		FFOS:	0 0	0	0	0
Sec Cat: System Expansion	Award Date: Anticipated Fed Cat: S.T.P. Pay	ments:	0 0	0	0	0
County: Butler	Resurface existing pavement and stabilize shoulders from Poplar Bluff to Qulin and Engine	eering: 2	B5 0	0	0	0
Route: MO 53	Campbell to Holcomb.	R/W:	0 0	0	0	0
Job No.: 0P0826				•		
Length: 19.81	MPO: N Constru	action: 3,9	10 0	0	0	0
Fund Cat: Taking Care Of System	DNIGHTEN	FFOS:	0 0	0	0	0
Sec Cat: Rehab And Reconst	Award Date: Fall 09 Anticipated Fed Cat: S.T.P. Pay	ments:	0 0	0	0	0
County: Butler	Signal installation and geometric improvements. 0.1 mile east of Rtes. 60/67 at Rte. W intersection.	eering: 1	01 0	0	0	0
Route: BU 60	intersection.	R/W:	0 0	0	0	0
Job No.: 0S0980 Length: 0.20	MPO: N Constru	action: 8	34 0	0	0	0
Fund Cat: Safety	Fed: 706 State: 180 Local: 0					
·	Award	FFOS:	0 0	0	0	0
Sec Cat: Safety		ments:	0 0	0	0	0
County: Butler	Capacity improvements 1.5 miles south of Rte. M to 1 mile south of Rte. 160. Delta Regional Authority is providing funds of \$676,000 in FY 2012. Amendment 3 new major	eering: 5	00 668	1,918	0	0
Route: US 67 Job No.: 0P0959	project.	R/W:	0 3,035	0	0	0
Length: 5.65	MPO: N Constru	iction:	0 0	22,438	0	0
Fund Cat: Amendment 3	AC-State: 20,419 State: 8,140 Local: 0	FFOS:	0 0	676	0	0
Sec Cat: System Expansion	Award Date: Anticipated Fed Cat: N.H.S. Pay	ments:	0 0	0	0	0
County: Cape Girardeau	Intersection improvements at Rte. 77 at Blomeyer. To be awarded in combination with 0S0860, an extension of Rte. AB.	eering:	72 0	0	0	0
Route: MO 25	050000, an Catchsion of Rtt. AD.	R/W:	0 0	0	0	0
Job No.: 0P0904	MDO N			Δ.		•
Length: 0.26 Fund Cat: Taking Care Of System	MPO: N Constru Fed: 814 State: 162 Local: 0		04 0	0	0	0
Fund Cat: Taking Care Of System	Fed: 814 State: 162 Local: 0	FFOS:	0 0	0	0	0
Sec Cat: Rehab And Reconst		ments:	0 0	0	0	0

^{*} Subject to the approval of the Transportation Improvement Plan by the governing Metropolitan Planning Organization.





2217 St. Marys Blvd.

P.O. Box 270

Construction contigency applied to co	nstruction cost in the year the project is awarded.			(0.0,020	, , , , , , , , , , , , , , , , , , , ,	
Three percent inflation compounded	nnually is applied to right-of-way and construction costs in program years 2, 3, 4, and 5. From Other Sources (FFOS) or Payments.	7/2009-	7/2010-	7/2011-	7/2012-	7/2013-
Engineering includes PE costs, CE co	• • •	6/2010	6/2011	6/2012	6/2013	6/2014
County: Cape Girardeau	Grading and paving from the Rte. 25 & 77 intersection east to Rte. AB Nash Road. Project in conjunction with Cape Girardeau County Commission. Right of way acquisition by	244	0	0	0	0
Route: AB Job No.: 0S0860	County and constructing embankment as a county road. R/W:	0	0	0	0	0
Length: 3.64	MPO: N Construction:	3,627	0	0	0	0
Fund Cat: Major Projects & Emergin	g Needs AC-State: 2,902 State: 969 Local: 0 FFOS:	784	0	0	0	0
Sec Cat: System Expansion	Award Date: Fall 09 Anticipated Fed Cat: S.T.P. Payments:	0	0	0	0	0
County: Cape Girardeau	Construction of high water rail line that will allow port rail to operate during high water events. *Economic Recovery Project*	85	0	0	0	0
Route: SEMO Regional Port	events. ^Economic Recovery Project^	0	0	0	0	0
Job No.: 0W0001 Length: 0.00	MPO: N Construction:	1,015	0	0	0	0
Fund Cat: Major Projects & Emergin		1,015	0	0	0	0
Sec Cat: System Expansion	Award Date: Let by Others Anticipated Fed Cat: S.T.P. Payments:	0	0	0	0	0
County: Cape Girardeau	Resurface and improve shoulders from LaSalle Ave. to Lexington Ave. *Economic Engineering:	210	0	0	0	0
Route: RT W	Recovery Project* R/W:	0	0	0	0	0
Job No.: 0P2183 Length: 4.20	MPO: N Construction:	2,200	0	0	0	0
Fund Cat: Taking Care Of System	MPO: N Fed: 2,200 State: 210 Local: Construction:	2,200	0	0	0	
Sec Cat: Rehab And Reconst	Award Date: Summer 09 Anticipated Fed Cat: S.T.P. Payments:	0	0	0	0	0
County: Madison	Resurface existing lanes from 1.4 miles south of Rte. C to Wayne County line. This project Engineering:	15	160	0	0	0
Route: US 67	is part of an overall plan to improve the Rte. 67 corridor to a divided four-lane from Fredericktown to Poplar Bluff. R/W:	0	0	0	0	0
Job No.: 0P0828 Length: 12.49	MPO: N Construction:	0	2,250	0	0	0
Fund Cat: Taking Care Of System	AC-State: 1,800 State: 625 Local: 0 FFOS:	0	0	0	0	0
Sec Cat: Rehab And Reconst	Award Date: Auticipated Fed Cat: N.H.S. Payments:	0	0	0	0	0
C · M·	Payament treatments from Dto 72 to St. Evangeis County line					
County: Madison Route: US 67	Engineering:	170	0	0	0	0
Job No.: 0P0986	ROADS R/W:	0	0	0	0	0
Length: 6.24	MPO: N Construction:	2,182	0	0	0	0
Fund Cat: Taking Care Of System	AC-State: 1,746 State: 606 Local: 0 FFOS:	0	0	0	0	0
Sec Cat: Thin Lift Overlay	Award Date: Fall 09 Anticipated Fed Cat: S.T.P. Payments:	0	0	0	0	0

^{*} Subject to the approval of the Transportation Improvement Plan by the governing Metropolitan Planning Organization.





Job No.: 010981 Length: **8.57**

Sec Cat: Rehab And Reconst

Sec Cat: Rehab And Reconst

County: Mississippi

Fund Cat: Statewide Interstate And Major Bridge

2010-2014 Highway and Bridge Construction Schedule

2217 St. Marys Blvd.

P.O. Box 270

Jefferson City, MO 65102 Phone (573) 526-8058 Fax (573) 526-8052

STATE FISCAL YEAR PROJECT BUDGETING

0

0

O

0

R/W:

FFOS:

Payments:

Engineering:

Payments:

3,217

0

20

0

105

Construction:

Three percent inflation compounded annually is applied to right-of-way and construction costs in program years 2, 3, 4, and 5. 7/2009-7/2010-7/2011-7/2012-7/2013-No inflation is applied to the Funding From Other Sources (FFOS) or Payments. 6/2010 6/2011 6/2012 6/2013 6/2014 Engineering includes PE costs, CE costs and R/W incidentals. Pavement replacement to improve vertical clearance under Rte. 67/72 bridge. County: Madison Engineering: 70 Route: US 67 R/W: 0 Job No.: 0P2186 Construction: 714 Length: **0.20** MPO: N Fund Cat: Taking Care Of System AC-State: **571** State: **213** Local: 0 0 FFOS: 0 Award Sec Cat: Rehab And Reconst Fall 09 Anticipated Fed Cat: N.H.S. Payments: 0 Date: Replace bridge, grading and paving 7.5 miles west of Rte. 67. Project involves bridge County: Madison Engineering: 30 152 187 0 T0071. Route: RT E R/W: 0 0 Job No.: 0S2165 Length: **0.50** MPO: N Construction: 0 2,737 0 Fund Cat: Taking Care Of System 2,190 **922** Local: 0 Fed: State: FFOS: 0 0 0 Award Sec Cat: Rehab And Reconst 2012 Anticipated Fed Cat: Bridge 0 0 Payments: 0 Date: Pavement treatment of southbound lanes from Rte. NN overpass to Rte. AA overpass. County: Mississippi 231 0 0 0 Engineering: Route: IS 57

US 62 Route: R/W: 0 Job No.: 0S2189 Construction: 0 1,308 0 0 Length: 2.55 MPO: N State: 387 Local: Fund Cat: Taking Care Of System AC-State: 1,046 FFOS: 0 0 0 Award Sec Cat: Rehab And Reconst Fall 10 Anticipated Fed Cat: S.T.P. 0 0 Payments: 0 0 Date: Bridge rehabilitation on Rte. UU over I-57. Funded by GARVEE. Project involves bridge County: Mississippi 0 0 Engineering: 80 A0465. Part of the Safe and Sound program. Route: RT UU R/W: 0 Job No.: 0B0801I Construction: 546 Length: 0.04 MPO: N Fund Cat: Taking Care Of System AC-State: **437** State: FFOS: 0 0 546

2,895

State:

553 Local:

AFE &

SOUND

S

Federal

Oversight

AC-State:

Anticipated Fed Cat: I/M

Anticipated Fed Cat: Bridge

Rehabilitate existing pavement from Marshall Street to I-57 in Charleston.

Fall 09

MPO: N

Award

Award

Date:

Date:

Fall 09

^{*} Subject to the approval of the Transportation Improvement Plan by the governing Metropolitan Planning Organization.





2217 St. Marys Blvd.

P.O. Box 270 Jefferson City, MO 65102 Phone (573) 526-8058 Fax (573) 526-8052

Construction contigency applied to construction cost in the year the project is awarded. STATE FISCAL YEAR PROJECT BUDGETING Three percent inflation compounded annually is applied to right-of-way and construction costs in program years 2, 3, 4, and 5. 7/2009-7/2010-7/2011-7/2012-7/2013-No inflation is applied to the Funding From Other Sources (FFOS) or Payments. 6/2010 6/2011 6/2012 6/2013 6/2014 Engineering includes PE costs, CE costs and R/W incidentals. Construction of new Welcome Center on I-55 at Marston. *Economic Recovery Project* County: New Madrid Engineering: 422 Route: IS 55 R/W: Job No.: 0I2147 Length: 0.30 MPO: N Construction: 6,614 0 Fund Cat: Major Projects & Emerging Needs 0 0 FFOS: 6,614 Award Federal Sec Cat: System Expansion Summer 09 Anticipated Fed Cat: S.T.P. Payments: 0 Oversight Date: Remove guardrail and shape shoulders at Marston. County: New Madrid Engineering: 45 0 0 Route: RT EE R/W: Job No.: 0S2190 Length: 0.21 MPO: N Construction: 299 Fund Cat: Taking Care Of System AC-State: 105 Local: **239** State: FFOS: 0 Award Sec Cat: Systems Operations Summer 09 Anticipated Fed Cat: S.T.P. 0 Payments: 0 0 Date: Rail extension, switch, crossings and siding for new tenant. *Economic Recovery Project* County: New Madrid 68 0 0 0 Engineering: New Madrid Regional Port R/W: Job No.: **0W0002** Readyto Go! Construction: 660 Length: **0.00** MPO: N Fund Cat: Major Projects & Emerging Needs Fed: 0 O FFOS: 660 Award Let by Others Anticipated Fed Cat: S.T.P. Sec Cat: System Expansion Date: Payments: Grading and paving from Rte. I-155 to Rte. 84. Paving of County Road 337 to provide a County: Pemiscot 0 Engineering: 128 0 more direct access to the Pemiscot County Port Authority. Funding from Delta Regional **CRD 337** Route: Authority. CRD 337 will become a MoDOT route. R/W: Job No.: 0S0742 Construction: 1,797 0 0 Length: 3.00 MPO: N State: 487 Local: Fund Cat: Major Projects & Emerging Needs AC-State: 1,438 FFOS: 1,302 0 0 Award Sec Cat: System Expansion Summer 09 Anticipated Fed Cat: S.T.P. 0 Payments: 0 0 0 Date: Grading, drainage, paving and structure(s) for rest area/welcome center adjacent to County: Pemiscot 0 0 Engineering: 476 northbound lane, north of the Arkansas State line at Hayti. Funded by statewide Route: IS 55 enhancement funds and MoDOT General Services Facilities Management funds. R/W: 0 Job No.: 010972 Length: **0.10** MPO: N Construction: 7,047 Fund Cat: Major Projects & Emerging Needs AC-State: **5,638** State: **1,885** Local: FFOS: 0 0 6.375 Federal Award Sec Cat: Systems Operations Anticipated Fed Cat: S.T.P. Summer 09 Date: Payments: Oversight

^{*} Subject to the approval of the Transportation Improvement Plan by the governing Metropolitan Planning Organization.



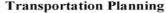


2217 St. Marys Blvd.

P.O. Box 270 Jefferson City, MO 65102 Phone (573) 526-8058 Fax (573) 526-8052

Construction contigency applied to construction cost in the year the project is awarded. STATE FISCAL YEAR PROJECT BUDGETING Three percent inflation compounded annually is applied to right-of-way and construction costs in program years 2, 3, 4, and 5. 7/2009-7/2010-7/2011-7/2012-7/2013-No inflation is applied to the Funding From Other Sources (FFOS) or Payments. 6/2010 6/2011 6/2012 6/2013 6/2014 Engineering includes PE costs, CE costs and R/W incidentals. Interchange lighting at Routes O, E, U and A. County: Pemiscot Engineering: 67 Route: IS 55 R/W: Job No.: 0I2188 Construction: 536 Length: **0.20** MPO: N Fund Cat: Safety AC-State: **482** State: **122** Local: 0 0 FFOS: 0 Award Sec Cat: Safety Fall 10 Anticipated Fed Cat: I/M Payments: 0 Date: Bridge rehabilitation over Bois Brule Creek. Funded by GARVEE. Project involves bridge County: Perry Engineering: 118 0 0 0 G0823. Part of the Safe and Sound program. Route: MO 51 R/W: Job No.: 0B0801H Length: 0.04 MPO: N Construction: 798 0 Fund Cat: Taking Care Of System AC-State: **638** State: FFOS: 798 0 AFE & Award Sec Cat: Rehab And Reconst Winter 10 Anticipated Fed Cat: Bridge 0 SOUND Payments: 0 0 0 Date: Bridge rehabilitation over the Mississippi River at Chester in Perry County. Project County: Perry 139 0 0 0 Engineering: involves bridge L0135. Additional funding provided by State of Illinois in the amount of Route: MO 51 \$500,000. R/W: Job No.: 0P2154 Construction: 1,000 Length: **0.48** MPO: N Fund Cat: Statewide Interstate And Major Bridge 500 State: 139 500 Fed: Local: 0 O FFOS: 500 Award Sec Cat: Preventative Maint Winter 10 Anticipated Fed Cat: Bridge Date: Payments: Pavement improvements from Rte. 61 interchange in Cape Girardeau County to Rte. B County: Perry 0 Engineering: 125 593 0 interchange in Perry County. Route: IS 55 R/W: 0 Job No.: 0I2158 Length: 18.08 MPO: N Construction: 0 7,324 0 0 Fund Cat: Statewide Interstate And Major Bridge AC-State: **6,592** State: 1,450 Local: FFOS: 0 0 Award Federal 2011 Sec Cat: Rehab And Reconst Anticipated Fed Cat: I/M 0 0 Payments: 0 Oversight Date: Pavement rehabilitation of north and south bound lanes of Route I-55 from Perryville to County: Perry 1,212 0 Engineering: 1 Benton. Route: IS 55 R/W: 0 0 Job No.: 0I2176 Length: 36.60 MPO: N Construction: 17,963 Fund Cat: Statewide Interstate And Major Bridge AC-State: 17.260 State: 1.917 Local: 0 FFOS: 0 O 0 0 Federal Award 2012 Anticipated Fed Cat: I/M Sec Cat: Rehab And Reconst 0 Date: Oversight Payments:

^{*} Subject to the approval of the Transportation Improvement Plan by the governing Metropolitan Planning Organization.





2217 St. Marys Blvd. P.O. Box 270

Jefferson City, MO 65102 Phone (573) 526-8058 Fax (573) 526-8052

Construction contigency applied to construction cost in the year the project is awarded. STATE FISCAL YEAR PROJECT BUDGETING Three percent inflation compounded annually is applied to right-of-way and construction costs in program years 2, 3, 4, and 5. 7/2009-7/2010-7/2011-7/2012-7/2013-No inflation is applied to the Funding From Other Sources (FFOS) or Payments. 6/2010 6/2011 6/2012 6/2013 6/2014 Engineering includes PE costs, CE costs and R/W incidentals. Construct outer road connection from Rte. K in Scott City north to existing outer road County: Scott Engineering: 459 0 south of Rte. AB. SAFTEA-LU earmark MO170 for \$5 million. Route: OR 55 R/W: 1,281 Job No.: 010943 Construction: 3,974 Length: 0.81 MPO: N Fund Cat: Major Projects & Emerging Needs AC-State: **3.179** State: **2.535** Local: **0** 0 0 FFOS: 5,000 Award Winter 10 Sec Cat: System Expansion Anticipated Fed Cat: Earmark Payments: 0 Date: On-call preventive maintenance and pavement repair (concrete only) from Rte. 60 in Scott County: Scott Engineering: 21 0 0 0 County to the Arkansas state line and all of I-155. Route: IS 55 R/W: Job No.: 2I2162U Length: 76.41 MPO: N Construction: 295 0 0 Fund Cat: Statewide Interstate And Major Bridge Fed: **0** State: 316 Local: 0 FFOS: 0 0 Award Sec Cat: Preventative Maint Spring 10 Anticipated Fed Cat: State 0 0 Payments: 0 0 Date: On-call preventive maintenance and pavement repair (asphalt only) from Rte. 60 in Scott County: Scott 21 0 0 0 Engineering: County to the Arkansas State line and all of I-155. Route: IS 55 R/W: Job No.: 2I2162V Length: 76.93 Construction: 295 MPO: N Fund Cat: Statewide Interstate And Major Bridge Fed: 0 State: 316 Local: 0 O FFOS: 0 Award Sec Cat: Preventative Maint Spring 10 Anticipated Fed Cat: State Date: Payments: Resurface of northbound lanes from Rte. AA overpass to 4.3 miles south of Rte. 105. County: Scott 0 Engineering: 234 0 IS 57 Route: R/W: Job No.: 010982 Length: **6.50** MPO: N Construction: 2,381 0 0 Fund Cat: Statewide Interstate And Major Bridge AC-State: 2,143 State: **472** Local: FFOS: 0 0 0 Award Federal Sec Cat: Rehab And Reconst Fall 09 Anticipated Fed Cat: I/M 0 0 Payments: 0 0 Oversight Date: Replace bridge over Blue Ditch 1.3 miles south of Rte. 77. Project involves bridge X0381. County: Scott 0 0 Engineering: 32 Route: RT H R/W: 0 0 Job No.: 0S0818 Construction: 316 Length: **0.15** MPO: N Fund Cat: Taking Care Of System AC-State: **253** State: 95 Local: 0 FFOS: 0 0 0 Award Sec Cat: Rehab And Reconst Summer 09 Anticipated Fed Cat: S.T.P. Payments: Date:

^{*} Subject to the approval of the Transportation Improvement Plan by the governing Metropolitan Planning Organization.





2217 St. Marys Blvd.

P.O. Box 270 Jefferson City, MO 65102

Phone (573) 526-8058 Fax (573) 526-8052 Construction contigency applied to construction cost in the year the project is awarded. STATE FISCAL YEAR PROJECT BUDGETING Three percent inflation compounded annually is applied to right-of-way and construction costs in program years 2, 3, 4, and 5. 7/2009-7/2010-7/2011-7/2012-7/2013-No inflation is applied to the Funding From Other Sources (FFOS) or Payments. 6/2010 6/2011 6/2012 6/2013 6/2014 Engineering includes PE costs, CE costs and R/W incidentals. Bridge deck replacement over Rte. 67 1.7 miles south of Rte. 32. Project involves bridge County: St. Francois Engineering: 70 143 A0281. Route: MO 221 R/W: Job No.: 0S0880 Construction: 1,476 Length: 1.00 MPO: N Fund Cat: Taking Care Of System AC-State: State: 508 Local: 0 0 FFOS: 0 Award Sec Cat: Rehab And Reconst Fall 10 Anticipated Fed Cat: S.T.P. Payments: 0 Date: Roundabout installations at interchange of Rtes. 67, 221 and W in Farmington. County: St. Francois Engineering: 118 206 0 0 Route: **US 67** R/W: 739 Job No.: 0P2159 Length: 0.10 MPO: N Construction: 0 1,817 1,635 0 Fund Cat: Safety Fed: State: 1,245 Local: FFOS: 0 0 Award Sec Cat: Safety Fall 10 Anticipated Fed Cat: Safety 0 0 Payments: 0 Date: Construct east outer road from Northwood Drive in Bonne Terre to Hedgeapple Road. County: St. François 0 0 0 Engineering: 186 Remove median crossing and at-grade access at Hedgeapple Road to improve safety. Route: US 67 R/W: 128 Job No.: 0S2185 Length: **0.20** Construction: 1,303 MPO: N Fund Cat: Safety 1,173 0 Fed: **444** Local: 0 O FFOS: n Award Sec Cat: Safety Winter 10 Anticipated Fed Cat: Safety Date: Payments: Bridge rehabilitation on Rte. 8 over Big River. Funded by GARVEE. Project involves County: St. Francois 0 Engineering: 200 0 bridge L0216. Part of the Safe and Sound program. MO8 Route: R/W: Job No.: 0B0801C Construction: 1,359 0 0 Length: 0.08 MPO: N Fund Cat: Taking Care Of System AC-State: 1,087 State: FFOS: 1,359 0 AFE Award Sec Cat: Rehab And Reconst Summer 09 Anticipated Fed Cat: Bridge 0 Payments: 0 0 0 Date: SOUND Pavement treatment and construct new traffic signals at Route W and Black Knight Drive. County: St. Francois 1 30 122 Engineering: and from Westmount Dr. to Rte. 32 in City of Farmington. City of Farmington is providing Route: RT W \$250,000. R/W: 0 Job No.: 0S2182 Construction: 1,733 Length: 2.31 MPO: N Fund Cat: Taking Care Of System 0 State: 250 Fed: 1,638 Local: FFOS: 0 0 0 250 Award Sec Cat: Routine Maintenance 2014 Anticipated Fed Cat: State Payments: Date:

^{*} Subject to the approval of the Transportation Improvement Plan by the governing Metropolitan Planning Organization.





2217 St. Marys Blvd.

P.O. Box 270

0 1 11	onstruction cost in the year the project is awarded.		STATE F	ISCAL YE	AR PROJE	CT BUDGI	ETING
•	annually is applied to right-of-way and construction costs in program years 2, 3, 4, and 5. g From Other Sources (FFOS) or Payments. osts and R/W incidentals.		7/2009- 6/2010	7/2010- 6/2011	7/2011- 6/2012	7/2012- 6/2013	7/2013- 6/2014
County: Ste. Genevieve	Interchange lighting at Routes N, O, Y and OO.	Engineering:	67	0	0	0	0
Route: IS 55		R/W:	0	0	0	0	۵
Job No.: 0I2187		K/W:	U	U	ŭ	-	ď
Length: 0.20	MPO: N	Construction:	520	0	0	0	0
Fund Cat: Safety	AC-State: 468 State: 119 Local: 0	FFOS:	0	0	0	0	0
Sec Cat: Safety	Award Fall 09 Anticipated Fed Cat: I/M Date:	Payments:	0	0	0	0	0
County: Ste. Genevieve	On-call preventive maintenance and pavement repair (concrete only) from Rte. 32 in Ste. Genevieve County to Rte. 60 in Scott County also all of I-57 in Mississippi County.	Engineering:	21	0	0	0	0
Route: IS 55	Genevieve County to Ric. 60 in Scott County also an of 1-57 in Mississippi County.	R/W:	0	0	0	0	0
Job No.: 2I2162S				•			
Length: 106.61	MPO: N	Construction:	295	0	0	0	0
Fund Cat: Statewide Interstate And		FFOS:	0	0	0	0	0
Sec Cat: Preventative Maint	Award Date: Spring 10 Anticipated Fed Cat: State	Payments:	0	0	0	0	0
County: Ste. Genevieve	On-call preventive maintenance and pavement repair (asphalt only) from Rte. 32 in Ste. Genevieve county to Rte. 60 in Scott County also all of I-57 in Mississippi County.	Engineering:	21	0	0	0	0
Route: IS 55	continue to and, to read to in store county also an or 1 to minimum per county.	R/W:	0	0	0	0	0
Job No.: 2I2162T Length: 106.41	MPO: N	Construction:	295	0	0	0	0
Fund Cat: Statewide Interstate And							
	Award	FFOS:	0	0	0	0	0
Sec Cat: Preventative Maint	Date: Spring 10 Anticipated Fed Cat: State	Payments:	0	0	0	0	0
County: Ste. Genevieve	Bridge replacement, asphalt overlay, widening and shoulders from Rte. 32 to Coffman.	Engineering:	285	0	0	0	0
Route: RT B	*Economic Recovery Project*	R/W:	0	0	0	0	0
Job No.: 0S2198	Nmo N		4.000				
Length: 13.76	MPO: N Fed: 4,000 State: 285 Local: 0	Construction:	4,000	0	0	0	0
Fund Cat: Taking Care Of System		FFOS:	4,000	0	0	0	0
Sec Cat: Rehab And Reconst	Award Date: Winter 10 Anticipated Fed Cat: S.T.P. Federal Oversight	Payments:	0	0	0	0	0
County: Ste. Genevieve	Dock and dolphin construction, site development. *Economic Recovery Project*	Engineering:	148	0	0	0	0
Route: New Bourbon Regional Port		R/W:	0	0	0	0	0
Job No.: 0W0003		Construction:	1,285	0	0	0	0
Length: 0.00 Fund Cat: Major Projects & Emerg	MPO: N ing Needs Fed: 1,285 State: 148 Local: 0	FFOS:	,	0	0	0	
Sec Cat: System Expansion	Award Let by Others Anticipated Fed Cat: S.T.P.		1,285	0	0	0	0
эм. эдона паринон	Date:	Payments:	U	U	U	U	U

^{*} Subject to the approval of the Transportation Improvement Plan by the governing Metropolitan Planning Organization.





2217 St. Marys Blvd.

P.O. Box 270

Jefferson City, MO 65102 Phone (573) 526-8058 Fax (573) 526-8052

Construction contigency applied to construction cost in the year the project is awarded. STATE FISCAL YEAR PROJECT BUDGETING Three percent inflation compounded annually is applied to right-of-way and construction costs in program years 2, 3, 4, and 5. 7/2009-7/2010-7/2011-7/2012-7/2013-No inflation is applied to the Funding From Other Sources (FFOS) or Payments. 6/2010 6/2011 6/2012 6/2013 6/2014 Engineering includes PE costs, CE costs and R/W incidentals. Bridge rehabilitation on Rte. N over Castor River. Funded by GARVEE. Project involves County: Stoddard Engineering: 51 bridge N0382. Part of the Safe and Sound program. Route: RT N R/W: 0 Job No.: 0B0801J Construction: 349 Length: **0.03** MPO: N Fund Cat: Taking Care Of System AC-State: **279** State: 0 0 FFOS: 349 Award S Sec Cat: Rehab And Reconst Fall 09 Anticipated Fed Cat: Bridge Payments: 0 Date: 0 U N Milling and rumble strips in the edgelines of various major routes in various counties in County: Various Engineering: 78 0 0 District 10. Funded by Open Container Funds. Route: Various R/W: Job No.: 0P1979 Length: 0.00 MPO: N Construction: 1,057 0 951 Fund Cat: Safety Fed: State: 184 Local: 0 FFOS: 0 1.057 Award Sec Cat: Safety Summer 09 Anticipated Fed Cat: Safety 0 Payments: 0 0 0 Date: SAFETEA-LU High Risk Rural Road Program for safety improvements at various County: Various 18 0 0 0 Engineering: locations throughout the state. Route: Various R/W: Job No.: 0P2149 Length: **0.00** Construction: 184 MPO: N Fund Cat: Safety Fed: State: 0 166 36 Local: 0 O FFOS: 184 Award Summer 09 Anticipated Fed Cat: Safety Sec Cat: Safety Date: Payments: Installation of MoDOT furnished dynamic message signs and Closed Circuit TV along County: Various 0 Engineering: 69 0 Rtes. 60, I-55 and I-57 in District 10. Funded by MoDOT Central Office Traffic Operations Various Route: \$200,000 and \$800,000 from DRA. R/W: Job No.: 002168 Length: **0.00** MPO: N Construction: 1,000 0 0 Fund Cat: Safety AC-State: **800** State: 269 Local: FFOS: 1,000 0 0 Federal Award Sec Cat: Safety Summer 09 Anticipated Fed Cat: S.T.P. 0 Payments: 0 0 Oversight Date: Widen, build shoulders and straighten two locations between Rte. 67 and Piedmont. County: Wayne 0 0 Engineering: 1,494 *Economic Recovery Project* Route: MO 34 R/W: 0 Job No.: 0P0876 Construction: 11,136 Length: 13.35 MPO: N Fed: 11,136 Fund Cat: Taking Care Of System FFOS: 10,751 0 0 Award Sec Cat: Rehab And Reconst Summer 09 Anticipated Fed Cat: S.T.P. 0 Payments: Date:

^{*} Subject to the approval of the Transportation Improvement Plan by the governing Metropolitan Planning Organization.





2217 St. Marys Blvd.

P.O. Box 270

Jefferson City, MO 65102 Phone (573) 526-8058 Fax (573) 526-8052

	onstruction cost in the year the project is awarded. annually is applied to right-of-way and construction costs in program years 2, 3, 4, and 5.	STATE	FISCAL YE	AR PROJE	CT BUDGI	ETING
	From Other Sources (FFOS) or Payments.	7/2009- 6/2010	7/2010- 6/2011	7/2011- 6/2012	7/2012- 6/2013	7/2013 6/201
County: Wayne	Resurface existing lanes from Madison County line to 4.1 miles south of Butler County line. Engineeri	ng: 15	340	0	0	
Route: US 67	This project is part of an overall plan to improve the Rte. 67 corridor to a divided four-lane		•			
Job No.: 0P0877	from Fredericktown to Poplar Bluff.	W: 0	0	0	0	
Length: 34.64	MPO: N Construction	on: 0	4,955	0	0	
Fund Cat: Taking Care Of System	AC-State: 3,964 State: 1,346 Local: 0	S: 0	0	0	0	
Sec Cat: Rehab And Reconst	Award Date: Fall 10 Anticipated Fed Cat: N.H.S. Payment	ts: 0	0	0	0	
County: Wayne	Demolish existing bridge over Wappapello Lake 1 mile south of Rte. D at Old Greenville. Engineeri	ng: 5	41	0	0	
Route: US 67	Project involves bridge J0021. Amendment 3 new major project.	N· 0	0	0	0	
Job No.: 0P0931F	Hiluvulci, Jaici, Juvici		-	-	_	
Length: 0.17	MPO: N Constructi	on: 0	390	0	0	
Fund Cat: Amendment 3	AC-State: 312 State: 124 Local: 0	S: 0	0	0	0	
Sec Cat: System Expansion	Award Date: Fall 10 Anticipated Fed Cat: N.H.S. Paymet	ts: 0	0	0	0	
County: Wayne	Construct wetlands mitigation area on USACE maintained property at Holliday Landing 4.2 miles east of Rte. 67 on Rte. F. USACE participation in construction of mitigation area	ng: 28	0	0	0	
Route: RT F Job No.: 0P0931D	on USACE property. Amendment 3 new major project.	W: 0	0	0	0	
Length: 0.00	MPO: N Constructi	on: 415	0	0	0	
Fund Cat: Amendment 3	AC-State: 332 State: 111 Local: 0	S: 0	0	0	0	
Sec Cat: System Expansion	Award Date: Winter 10 Anticipated Fed Cat: S.T.P. Paymen	ts: 0	0	0	0	
	FF	S: 45,779	0	676	0	25
	Total R	,	3,987	0	0	
	Total Construct	,	20,056	46,061	0	1,7
	Paybac		0	0	0	
	Sub-To		24,043	46,061	0	1,7
	AC-State Fed State Local Total Engineer 83,567 35,135 35,989 750 Grand To		2,552 26,595	3,526 49,587	30 30	1 1,8
	05,007 55,105 55,707 150 Orana re	//90/4	20,070	17,507		,0

Jun-29-2009 Section 4 - 10 District 10 Dollars in Thousands

PAYMENT PROJECTS



District 10

MoDOT's Southeast District





2217 St. Marys Blvd.

P.O. Box 270

				ı		Ph	one (573) 526-80	058 Fax (573) 52	:6-8052
Construction contigency applied to c Fhree percent inflation compounded		ear the project is awarded. ght-of-way and construction costs in program <code>;</code>	years 2, 3, 4, and 5.			ISCAL YEA			
No inflation is applied to the Fundin Engineering includes PE costs, CE o	•	, ,			7/2009- 6/2010	7/2010- 6/2011	7/2011- 6/2012	7/2012- 6/2013	7/2013- 6/2014
County: Cape Girardeau	Construction of outer	road system from East Main Street Interchan	,	Engineering:	104	0	0	0	0
Route: IS 55	project is let by the ci	es. 61&34 interchange. Payback to the City of C ty.	Cape Girardeau. The	R/W:	0	0	0	0	0
Job No.: 010767A Length: 2.40	MPO: N			Construction:	0	0	0	0	0
Fund Cat: Major Projects & Emerg		AC-State: 960 Sta	te: 344 Local: 0						
	Award		Federal	FFOS:	0	0	0	0	0
Sec Cat: System Expansion	Date: N/A	Anticipated Fed Cat: S.T.P.	Oversight	Payments:	1,200	0	0	0	0
County: Cape Girardeau		road along SB lane from East Main Street Intering with City of Jackson. City will design, let		Engineering:	104	0	0	0	0
Route: IS 55 Job No.: 010767B		ticipation limited to review & payback.	R/W:	0	0	0	0	0	
Length: 1.00	MPO: N			Construction:	0	0	0	0	0
Fund Cat: Major Projects & Emerg		FFOS:	0	0	0	0	0		
Sec Cat: System Expansion	Award						0	0	0
County: Mississippi		and joint repair on Mississippi River Bridge A2	Engineering:	0	51	0	0	0	
Route: IS 57	awarded and adminis fiscal year 2011.	stered this project in 2006. MoDOT will repay 5	50% of project costs in				0		·
Job No.: 010945	iiscai yeai 2011.			R/W:	0	0	-	0	0
Length: 2.12	MPO: N			Construction:	0	0	0	0	0
Fund Cat: Statewide Interstate And	•	Fed: 0 State:	801 Local: 0	FFOS:	0	0	0	0	0
Sec Cat: Preventative Maint	Award N/A Date:	Anticipated Fed Cat: State		Payments:	0	750	0	0	0
County: Mississippi		on bridge K0950 at Rte. 60/62 over the Mississi 50% of bridge rehabilitation cost to Illinois De		Engineering:	0	0	0	0	0
Route: US 60	Transportation.	30 /0 of bridge renabilitation cost to fillions be	partment of	R/W:	0	0	0	0	0
Job No.: 0P0948 Length: 0.19	MPO: N			Construction:	0	0	0	0	0
Fund Cat: Statewide Interstate And		Fed: 0 State:	141 Local: 0	FFOS:	0	0	0	0	0
Sec Cat: Preventative Maint	Award N/A Date:	Anticipated Fed Cat: State		Payments:	141	0	0	0	0
County: Scott		t share program to the City of Sikeston/Scott C	County. Initial funding	Engineering:	0	0	0	0	-
Route: US 61	from Dolta Dagianal Authority STP and Silvecton								
Job No.: 0P2170Z							0	0	(
Length: 0.47							0	0	(
Fund Cat: Major Projects & Emerg	, 0	Fed: 0 State:	151 Local: 0	FFOS:	0	0	151	0	0
Sec Cat: System Expansion	Award N/A Date:	Anticipated Fed Cat: State		Payments:	0	0	151	0	0

^{*} Subject to the approval of the Transportation Improvement Plan by the governing Metropolitan Planning Organization.





2217 St. Marys Blvd.

P.O. Box 270

Construction contigency Three percent inflation of						ogram v	00ms 2 2 4	1 and 5		STATE F	ISCAL YE	AR PROJE	CT BUDG	ETING
To inflation is applied to Engineering includes PE	the Funding From Ot	her Sources	(FFOS) or Pay		on costs in pro	ogi ami y	ears 2, 3, 4	+, anu 3.		7/2009- 6/2010	7/2010- 6/2011	7/2011- 6/2012	7/2012- 6/2013	7/2013 6/201
County: St. Francois Route: OR 67			er road for Rte. e program to the						Engineering:	85	0	0	0	
Route: OR 67 Job No.: 0S0966	earman	k and MoD	OT cost share p	roject STP-9	900 (021).				R/W:	0	0	0	0	
Length: 1.60	MPO: I	N							Construction:	0	0	0	0	
Fund Cat: Major Projec	ts & Emerging Needs			AC-	State: 2,87	9 State	: 85 Loc	eal: 1,147	FFOS:	4,026	0	0	0	
Sec Cat: Systems Open	rations Award Date:	N/A	Antici	pated Fed Cat	: Earmark				Payments:	4,026	0	0	0	
County: Stoddard	Paybac	k from the	Cost Share prog	ram to Stodd	lard County f	or the ac	cceleration	ı of 0S0963	Engineering:	0	0	0	0	
Route: RT Y Job No.: 0S0963Z									R/W:	0	0	0	0	
Length: 2.38	MPO: I	N							Construction:	0	0	0	0	
Fund Cat: Major Projec	ts & Emerging Needs			Fed	0 State:	: 89	90 Loc	eal: (FFOS:	0	0	890	0	
Sec Cat: Rehab And R	Award Date:	N/A	Antici	pated Fed Cat	: State				Payments:	0	0	890	0	
County: Various	Paybac	k for Safe a	nd Sound bridg	es for Distric	t 10.				Engineering:	0	0	0	0	
Route: Various Job No.: 5B0800Z									R/W:	0	0	0	0	
Length: 0.00	MPO: I	N							Construction:	0	0	0	0	
Fund Cat: Taking Care	Of System			Fed	15,843	State:	3,961	Local:	o FFOS:	0	0	0	0	
Sec Cat: Rehab And R	Award Date:	N/A	Antici	pated Fed Cat	Bridge				Payments:	0	4,951	4,951	4,951	4,95
									FFOS:	4,026	0	1,041	0	
									Total R/W:	0	0	0	0	
									Total Construction:	0 6 567	0 5 701	0 5,992	0 4,951	4,9
									Paybacks: Sub-Total:	6,567	5,701 5,701	5,992	4,951	4,9
	AC-	State	Fed	State	Local	-			Total Engineering:	293	51	0	0	4,7
	4,7		15,843	6,717	1,147				Grand Total:	6,860	5,752	5,992	4,951	4,9



Transportation Planning

2217 St. Marys Blvd.

P.O. Box 270

Jefferson City, MO 65102 Phone (573) 526-8058 Fax (573) 526-8052

Construction contigency applied to constru Three percent inflation compounded annu No inflation is applied to the Funding Fron Incidentals include PE costs, CE costs and	ally is applied to right- m Other Sources (FFO)	of-way and	construction co			STATE F 7/2009- 6/2010	7/2013- 6/2014			
					 FFOS:	49,805	0	1,717	0	250
					Total R/W:	2,148	3,987	0	0	0
					Total Construction:	67,873	20,056	46,061	0	1,733
					 Paybacks:	6,567	5,701	5,992	4,951	4,951
	Statewide Totals				Sub-Total:	76,588	29,744	52,053	4,951	6,684
	AC-State	Fed	State	Local	Total Engineering:	7,646	2,603	3,526	30	122
	88,366	50,978	42,706	1,897	Grand Total:	84,234	32,347	55,579	4,981	6,806

Project Count: 56

 $^{{}^*\} Subject\ to\ the\ approval\ of\ the\ Transportation\ Improvement\ Plan\ by\ the\ governing\ Metropolitan\ Planning\ Organization.$



Safe & Sound Bridge Improvement Program

The intent of the Safe & Sound Bridge Improvement Program is to provide for the rehabilitation/replacement of 802 bridges in poor condition throughout the state. Each county in Missouri will have at least one bridge improved as a result of this project. The list of bridges includes a majority of condition 3 and 4 structures, many of which are located on supplemental routes. Condition 3 and 4 bridges are structures that are still safe for the traveling public, but warrant rehabilitation or replacement work. The budget estimate for replacing or rehabilitating these 802 bridges is \$700 million.

There are 554 bridge replacements included in a single design-build package. The request for qualifications for this project was issued in October 2008, and a short-listing of the most highly qualified submitters occurred in December 2008. This project was awarded in late spring 2009. This contract requires the awarded team to perform the project management, design and construction of these structures. The remaining 248 bridges will be rehabilitated using a modified design-bid-build approach, where projects will be grouped by type, size or location to accelerate construction schedules. 109 of these structures plus one project advanced into 2009 were awarded in SFY 2009 (quick-start bridges). The remaining 138 structures will be awarded between state fiscal years 2010 and 2013. These projects are included in the 2010-2014 STIP. The modified design-bid-build projects have been grouped together by MoDOT districts and job number. For example job 6B0801B is identified as 6 = MoDOT district, B = Safe & Sound Bridge, 0801 = rural bridge/0802 = urban bridge, B, C, D etc. to the various number of jobs per district.

Existing cash balances allowed the Missouri Highways and Transportation Commission to begin awarding the 110 quick-start bridges immediately using advanced construction and MoDOT anticipates utilizing advance construction on all 802 bridges. The earliest date for conversion of advance construction will be in 2011. Grant Anticipation Revenue Vehicle or GARVEE bonds are necessary to finance the Safe & Sound Program. MoDOT will issue multiple series of bonds totaling \$700 million and these issuances are anticipated to begin in SFY 2011. The projects are programmed with \$50 million in annual payments on these bonds, beginning in SFY 2011 and continuing for approximately 25 years. Federal Highway Bridge Program (HBP) and Surface Transportation (STP) funds will be obligated on these bridges based on their eligibility.

A budget for the three components of the revised Safe & Sound Bridge Improvement Program was established by applying a cost per square foot of bridge deck area to the bridge deck area of each component. They include various elements such as engineering, utility relocations, right-of-way, bridge rehabilitation or construction and roadway construction in order to identify programmatic level budgets for these elements.

Table 4-1 lists the 554 bridge replacements included in the design-build package of the Safe & Sound Bridge Improvement Program. Duplicate bridge numbers represent two independent structures on the same route for both directions of traffic. Using an assumed cost of \$225 per square foot of bridge deck area applied to 2,200,000 square feet, the resulting budget for replacement of these 554 bridges is \$495 million. This project was awarded to KTU Constructors in a special meeting of the Missouri Highways and Transportation Commission on May 21, 2009. The project was awarded at a cost of \$487 million with a completion date by the end of 2013.

Table 4-2 lists the awarded 110 quick-start bridges to be delivered through the modified design-bid-build delivery method. This table also identifies award dates and job numbers for each bridge. Locations of each bridge are shown on a statewide map following the table.

Table 4-3 lists the programmed 138 bridges to be delivered through the modified design-bid-build delivery method over the next five years. Locations of each bridge are shown on a statewide map following the table. Specific projects for these bridge improvements are included in the appropriate district project listing in Section 4.

Updated information may be found at www.modot.org/safeandsound.

Table 4-1

	De	sign-Build Pro	oject List (5	54 Bridges)	
District	County	Route	Bridge #	Feature_Intersected	MPO
01	ANDREW	MO 48 E	K0131	PLATTE RVR OVRFL	N
01	ANDREW	RT DD S	N0317	DILLON CR	Y
01	ANDREW	RT Y S	P0569	OWL CR	N
01	ANDREW	US 169 S	J0003	NIAGARA RVR	N
01	ANDREW	RTHS	P0570	ARAPAHOE CR	N
01	ANDREW	RT A E	S0190	STR	N
01	ATCHISON	MO 111 S	X0168	TURKEY CR	N
01	ATCHISON	US 136 E	G0674	COW CR	N
01	ATCHISON	RTCE	K0812	MID TARKIO CR	N
01	ATCHISON	RTCE	K0827	TARKIO RVR	N
01	ATCHISON	RT B E	S0106	HALLS BR	N
01	ATCHISON	US 59 S	G0355	TARKIO RVR	N
01	ATCHISON	MO 46 E	T0814	E FK HICKORY CR	N
01	ATCHISON	RT V E	P0561	MAIN DRAIN DTCH #6	N
01	ATCHISON	MO 111 S	X0171	DRAIN DTCH	N
01	ATCHISON	RT B E	X0576	ROCK CR	N
01	ATCHISON	MO 46 E	T0813	HICKORY CR	N
01	ATCHISON	MO 46 E	T0047	LIT TARKIO DRAIN D	N
01	BUCHANAN	MO 116 E	L0351	LOST CR	N
01	BUCHANAN	RT H E	X0599	WOLFPEN CR	N
01	BUCHANAN	RT KK E	T0861	PUCKETT SLU	N
01	BUCHANAN	RT P E	T0233	3RD FK OF PLATTE R	N
01	BUCHANAN	MO 116 E	S0786	LIT BEE CR	N
01	BUCHANAN	MO 116 E	S0785	BEE CR	N
01	BUCHANAN	RT M S	N0108	SUGAR CR	N
01	BUCHANAN	US 59 S	F0171	CLOVERDALE DTCH	N
01	BUCHANAN	US 59 S	F0172	GAY BR	N
01	BUCHANAN	RT DD E	P0420	MALDEN CR	N
01	CALDWELL	RT A S	T0863	PANTHER CR	N
01	CALDWELL	RT D S	P0429	GOOSE CR	N
01	CALDWELL	RT W S	G0400	E SHEEP CR	N
01	CALDWELL	US 36 W	A0012	UP RR	N
01	CLINTON	RT NN E	X0565	MCGUIRE CR BR	N
01	CLINTON	MO 121 S	T0128	DEER CR	N

Table 4-1

	De	sign-Build Pro	oject List (55	4 Bridges)	
District	County	Route	Bridge #	Feature_Intersected	MPO
01	CLINTON	RT PP E	A0190	NEW HOPE CR	N
01	DAVIESS	RTEE	P0645	GRINDSTONE CR	N
01	DAVIESS	RT P E	P0510	BIG MUDDY CR	N
01	DAVIESS	RT P E	P0470	PILOT GROVE CR	N
01	DAVIESS	RT CC S	P0318	DOG CR	N
01	DAVIESS	MO 13 S	K0169	LITTLE CYPRESS CR	N
01	DAVIESS	RT M E	X0733	LICK FK CR	N
01	DAVIESS	RTJS	X0117	MARROWBONE CR	N
01	DAVIESS	RT K S	S0791	EAST CR	N
01	DAVIESS	RTJS	S0182	DOG CR	N
01	DAVIESS	RT K S	S0793	PILOT GROVE CR	N
01	DEKALB	US 36 W	G0538	CASTILE CR	N
01	DEKALB	RT A S	L0165	E FK LOST CR	N
01	DEKALB	RTHS	P0373	DRY BR	N
01	DEKALB	RT E E	X0140	EAST FK LOST CR	N
01	DEKALB	RT E E	X0139	LOST CR	N
01	DEKALB	RT E E	X0138	LIT 3RD FK PLATTE	N
01	GENTRY	RT O E	R0012	W FK GRAND RVR	N
01	GENTRY	RT A S	S0095	EVONA CR	N
01	GENTRY	RT UU S	N0515	TURKEY CR	N
01	GENTRY	US 136 E	J0204	MOCCASIN CR	N
01	GENTRY	RT M E	X0848	ISLAND CR	N
01	GENTRY	MO 85 S	H0248	TOWN BR	N
01	GENTRY	US 136 E	J0203	TOWN BR	N
01	GENTRY	RTHS	T0332	W FK GRAND RVR	N
01	HARRISON	RTOS	P0076	INDIAN CR	N
01	HARRISON	RTOS	P0078	DONABY CR	N
01	HARRISON	RTFE	P0176	PANTHER CR	N
01	HARRISON	RT CC S	P0372	CAT CR	N
01	HARRISON	RT Z E	P0459	SHAIN CR	N
01	HARRISON	RTME	P0705	W FK BIG CR	N
01	HARRISON	RTBS	S0294	BR	N
01	HARRISON	RT N E	P0074	BRUSH CR	N
01	HARRISON	US 69 S	H0789	BIG CR OVRFL	N

Table 4-1

	Design-Build Project List (554 Bridges)								
District	County	Route	Bridge #	Feature_Intersected	MPO				
01	HARRISON	RTBS	S0295	PANTHER CR	N				
01	HARRISON	RTBS	S0298	DTCH	N				
01	HARRISON	MO 46 E	X0132	W FK BIG CR	N				
01	HARRISON	MO 46 E	X0133	E FK BIG CR	N				
01	HARRISON	MO 46 E	X0134	SHAIN CR	N				
01	HARRISON	RTYE	P0977	TRAIL CR	N				
01	HARRISON	RT A E	X0901	BIG PANTHER CR	N				
01	HARRISON	US 136 E	K0164	SUGAR CR	N				
01	HARRISON	US 69 S	H0753	BIG CR	N				
01	HARRISON	RT KK E	N0738	SHAIN CR	N				
01	HARRISON	RT UU E	N0609	INDIAN CR	N				
01	HOLT	MO 111 S	N0109	CANNON CR	N				
01	HOLT	RT C E	X0266	MINNESOTA VALLEY C	N				
01	HOLT	RT C E	X0265	WILDCAT CR	N				
01	HOLT	MO 111 S	X0165	CORN CR	N				
01	HOLT	RTNS	T0588	MID BR SQUAW CR	N				
01	HOLT	RTNS	T0587	E BR SQUAW CR	N				
01	HOLT	RT C E	P0729	MID BR SQUAW CR	N				
01	HOLT	RTBS	L0197	NICHOLS CR	N				
01	HOLT	US 59 S	H0457	LITTLE TARKIO CR	N				
01	HOLT	RT C E	P0730	SQUAW CR	N				
01	HOLT	RTBS	S0183	NICHOLS CR	N				
01	HOLT	RT B S	S0720	LINCOLN CR	N				
01	HOLT	MO 111 S	L0841	OLD CHNL BIG TARKI	N				
01	NODAWAY	RTFS	T0579	MOZINGO BR	N				
01	NODAWAY	MO 113 S	T0048	CAYHOGA CR	N				
01	NODAWAY	MO 113 S	S0513	NODAWAY RVR OVRFL	N				
01	NODAWAY	MO 113 S	S0512	NODAWAY RVR OVRFL	N				
01	NODAWAY	MO 113 S	S0511	NODAWAY RVR	N				
01	NODAWAY	RT A E	S0186	JENKINS CR	N				
01	NODAWAY	MO 246 E	P0243	NORVEY CR	N				
01	NODAWAY	MO 246 E	L0186	BRUSHY BR	N				
01	NODAWAY	MO 246 E	L0168	HONEY CR	N				
01	NODAWAY	RTJS	K0888	SLEEK CR	N				

Table 4-1

	Design-Build Project List (554 Bridges)								
District	County	Route	Bridge #	Feature_Intersected	MPO				
01	NODAWAY	US 71 S	K0258	WHITE CLOUD BR	N				
01	NODAWAY	MO 113 S	T0050	SAND CR	N				
01	NODAWAY	MO 113 S	T0049	BOWMAN BR	N				
01	NODAWAY	US 136 E	J0794	WILDCAT CR	N				
01	WORTH	RTTS	X0112	LOTTS CR	N				
01	WORTH	RT W E	X0141	OXCART CR	N				
01	WORTH	RT W E	T0898	BEAR CR	N				
01	WORTH	RTCS	P0060	LIT ROCK CR	N				
01	WORTH	RT PP E	N0516	MID FK GRAND RVR	N				
02	ADAIR	MO 11 S	K0301	WALNUT CR	N				
02	ADAIR	RT V S	X0120	TIMBER CR	N				
02	ADAIR	RT A S	T0883	N FK SALT RVR	N				
02	ADAIR	MO 11 S	K0298	LINN CR	N				
02	ADAIR	MO 11 S	K0302	LIT WALNUT CR	N				
02	ADAIR	MO 11 S	K0300	GOOSE CR	N				
02	ADAIR	RT D E	S0620	BRUSH CR	N				
02	CARROLL	MO 139 S	S0549	BIG CR OVRFL	N				
02	CARROLL	MO 139 S	S0485	BIG CR	N				
02	CARROLL	RTBE	S0010	CAMP CR	N				
02	CARROLL	RT W E	P0659	BURR OAK CR	N				
02	CARROLL	RT M E	N0632	WOLF CR	N				
02	CARROLL	RT OO S	N0025	MCCROSKIE CR	N				
02	CARROLL	RT B E	L0426	CAMP CR	N				
02	CARROLL	RTEE	L0183	MCCROSKIE CR	N				
02	CARROLL	RTEE	L0182	FISH POND CR	N				
02	CARROLL	RT M E	N0630	BIG CR	N				
02	CARROLL	MO 139 S	S0605	BIG CR DRAIN DTCH	N				
02	CARROLL	RTJE	S0868	MOUND CR	N				
02	CHARITON	MO 11 S	K0664	BNSF RR	N				
02	CHARITON	RTPS	X0808	PUZZLE CR	N				
02	GRUNDY	RT WW E	P0463	HICKORY CR	N				
02	GRUNDY	RTEE	S0402	CROOKED CR	N				
02	HOWARD	MO 124 E	X0127	MONITEAU CR	N				
02	LINN	RT DD E	P0147	PARSONS CR	N				

Table 4-1

Design-Build Project List (554 Bridges)							
District	County	Route	Bridge #	Feature_Intersected	MPO		
02	LINN	RT E E	P0320	BIG MUDDY CR	N		
02	LIVINGSTON	RT K S	X0148	OLD MEDICINE CR CH	N		
02	LIVINGSTON	RT D S	L0549	OLD CHNL SHOAL CR	N		
02	MACON	RTJE	X0943	CHARITON RVR	N		
02	MACON	RTJE	X0104	LONG BR	N		
02	MACON	RT C S	T0989	S FK CLAYBANK CR	N		
02	MACON	MO 156 E	R0165	WALNUT CR	N		
02	MACON	RT OO S	P0882	MID FK CHARITON RV	N		
02	MERCER	RTPS	P0180	BIG BR	N		
02	PUTNAM	RT M E	P0375	SHANKTON BR	N		
02	PUTNAM	US 136 E	J0410	E LOCUST CR	N		
02	PUTNAM	MO 139 S	S0584	BARBER CR	N		
02	PUTNAM	MO 5 S	J0954	S BLACKBIRD CR	N		
02	RANDOLPH	RT M E	L0590	COON CR	N		
02	SALINE	RT P E	P0082	FISH CR	N		
02	SALINE	RT D S	X0426	FISH CR	N		
02	SALINE	RT M S	T0975	BUCK CR	N		
02	SALINE	MO 127 S	T0708	ELMWOOD BR	N		
02	SALINE	MO 127 S	T0070	SALT PD CR	N		
02	SALINE	MO 127 S	T0069	ROBERTSON CR	N		
02	SALINE	RT C E	S0803	EDMONDSON CR	N		
02	SALINE	OR 70 E	G0525	LONG BR	N		
02	SALINE	OR 70 E	G0524	COPPERAS CR	N		
02	SCHUYLER	RTEE	T0892	BRUSH CR	N		
02	SCHUYLER	RTJE	P0883	SALT RVR	N		
02	SCHUYLER	RT A S	S0023	BRUSHY CR	N		
02	SULLIVAN	MO 139 S	S0582	STREAM	N		
02	SULLIVAN	RT O E	P0434	BR OF LONG BR	N		
02	SULLIVAN	MO 5 S	H0805	ELMWOOD CR	N		
02	SULLIVAN	MO 129 S	S0199	LIT YELLOW CR	N		
02	SULLIVAN	RTCE	P0205	LIT YELLOW CR	N		
02	SULLIVAN	MO 6 E	J0691	MUDDY CR	N		
02	SULLIVAN	RTHE	P0711	MUSSEL CR	N		
02	SULLIVAN	RT N E	G0587	YELLOW CR	N		

Table 4-1

	Design-Build Project List (554 Bridges)								
District	County	Route	Bridge #	Feature_Intersected	MPO				
03	AUDRAIN	US 54 E	H0682	CUIVRE RVR	N				
03	AUDRAIN	RTBS	T0205	BR LICK CR	N				
03	AUDRAIN	RT D E	S0728	SCATTERING FK	N				
03	AUDRAIN	RT FF E	P0994	DAVIS CR	N				
03	AUDRAIN	MO 15 S	H0133	LONG BR	N				
03	AUDRAIN	RTYS	N0475	REESE FK	N				
03	CLARK	RTKS	X0796	LIT FOX RVR	N				
03	CLARK	306 S	T0848	SIDE DTCH	N				
03	CLARK	RT D E	L0166	WYACONDA RVR	N				
03	CLARK	MO 81 S	J0161	FOX RVR	N				
03	CLARK	RT AA S	N0486	LIT FOX RVR	N				
03	CLARK	RT D E	P0266	LIT WYACONDA RVR	N				
03	KNOX	RTES	N0456	S FABIUS RVR	N				
03	KNOX	RTJS	P0038	S FK FABIUS RVR	N				
03	KNOX	MO 156 E	S0952	S FABIUS RVR	N				
03	KNOX	RTES	X0824	TROUBLESOME CR	N				
03	KNOX	RTMS	P0507	MID FABIUS RVR	N				
03	LEWIS	MO 156 E	X0348	BIG GRASSY CR	N				
03	LEWIS	MO 16 E	H0028	SUGAR CR	N				
03	LINCOLN	MO 147 S	P0842	BIG SUGAR CR	N				
03	LINCOLN	RT D S	T0291	TURKEY CR	N				
03	LINCOLN	RT KK E	N0829	SUGAR CR	N				
03	LINCOLN	RT V E	N0778	SUGAR CR	N				
03	LINCOLN	RTEE	X0040	LIT LEAD CR	N				
03	MARION	MO 168 E	K0237	NORTH RVR	N				
03	MARION	RT MM E	G0974	BEAR CR	N				
03	MARION	RTZS	T0994	S FK NORTH RVR	N				
03	MARION	RT D S	X0046	S FABIUS RVR	N				
03	MONROE	RT CC E	N0075	CLEAR CR	N				
03	MONROE	MO 151 S	T0570	REESE FK OF SALT R	N				
03	MONTGOMERY	RT AA S	P0072	COON CR	N				
03	MONTGOMERY	MO 161 S	X0108	ELKHORN CR	N				
03	PIKE	RT W S	R0230	GUINS CR	N				
03	PIKE	RTMS	P0757	S BR INDIAN CR	N				

Table 4-1

Design-Build Project List (554 Bridges)							
District	County	Route	Bridge #	Feature_Intersected	MPO		
03	PIKE	RT H E	R0331	LIT RAMSEY CR	N		
03	PIKE	RT AC S	N0753	SANDY CR	N		
03	PIKE	RT D S	S0775	LIT CALUMET CR	N		
03	PIKE	RT V E	P0910	INDIAN CR	N		
03	PIKE	US 54 E	J0127	NOIX CR	N		
03	PIKE	US 54 E	H0517	N FK NOIX CR	N		
03	PIKE	MO 79 S	K0321	SMALL CR	N		
03	PIKE	RT W S	P0364	RAMSEY CR	N		
03	RALLS	RTPS	P0118	SPENCER CR	N		
03	RALLS	MO 154 E	X0378	SPENCER CR	N		
03	RALLS	RTFS	N0184	SPENCER CR	N		
03	RALLS	MO 19 S	J0430	E LICK CR	N		
03	SCOTLAND	RTZS	P0551	LIT FOX RVR	N		
03	SHELBY	RTHS	P0680	HILTON BR	N		
03	SHELBY	RT BB S	P0990	GARNETT BR	N		
03	SHELBY	MO 151 S	X0211	OTTER CR	N		
03	SHELBY	RT DD E	X0496	OTTER CR	N		
03	WARREN	RT D E	W0113	BR OF TUQUE CR	N		
03	WARREN	RT A S	X0166	CAMP CR	N		
04	CASS	RT K S	P0574	CAMP CR	Y		
04	CASS	RT Y S	W0122	MASSEY CR	Y		
04	CASS	MO 58 E	G0311	DUNCAN BR	Y		
04	CASS	RT D S	X0464	MASSEY CR	Y		
04	CASS	RT N E	Y0947	WALNUT CR	Y		
04	CASS	RT E S	P0550	CRAWFORD CR	Y		
04	CASS	RT VV E	N0783	CRAWFORD CR	Y		
04	CASS	MO 58 E	H0564	CRAWFORD FK	Y		
		PVT OUTER RD					
04	CASS	S	H0453	S GRAND RVR	Υ		
04	CASS	RT B E	T0502	GRAND RVR	Y		
04	CASS	MO 58 E	H0565	CRAWFORD CR	Y		
04	CLAY	US 69 N	K0140	BNSF RR	Y		
04	CLAY	RT KK E	W0388	OWENS BR	N		
04	CLAY	US 69 S	L0502	BNSF RR	Y		

Table 4-1

Design-Build Project List (554 Bridges)							
District	County	Route	Bridge #	Feature_Intersected	MPO		
04	CLAY	RTNS	K0648	FISHING RVR	Y		
04	CLAY	MO 92 E	A0511	WILLIAMS CR	N		
04	CLAY	RT A S	L0404	FISHING RVR	Y		
04	HENRY	RTKS	T0571	WHITE OAK CR	N		
04	HENRY	RTKS	T0817	DEEPWATER CR	N		
04	HENRY	RTKS	T0816	BRUSHY CR	N		
04	HENRY	MO 52 E	J0819	BEAR CR	N		
04	HENRY	RTYS	T0412	E TEBO CR	N		
04	HENRY	RTNE	S0998	NORRIS BR	N		
04	HENRY	MO 52 E	K0604	KATY TRAIL	N		
04	HENRY	RTNE	X0425	NORRIS CR	N		
04	HENRY	MO 52 E	J0818	BEAR CR	N		
04	HENRY	MO 2 E	J0696	E TEBO CR	N		
04	HENRY	MO 2 E	J0533	TEBO CR	N		
04	HENRY	MO 2 E	K0230	MID TEBO CR	N		
04	HENRY	MO 2 E	K0231	MID TEBO CR	N		
		BLUE RIDGE					
04	JACKSON	BLVD S	H0153	MO 350	Y		
04	JACKSON	RTHS	Y0148	SNI-A-BAR CR	Y		
04	JACKSON	RTHS	Y0146	TUCKERS BR	Y		
04	JACKSON	OR 70 E	G0383	SMALL CR	Y		
04	JACKSON	US 24 E	J0933	WAHOO BR	Y		
04	JACKSON	US 24 E	K0653	ROCK CR	Y		
04	JACKSON	RTHS	Y0147	SNI-A-BAR CR	Y		
04	JOHNSON	MO 2 E	L0142	BIG CR	N		
04	JOHNSON	RTEE	X0855	WALNUT CR	N		
04	JOHNSON	MO 2 E	T0852	BEAR CR	N		
04	JOHNSON	RT E E	T0818	BLACK JACK CR	N		
04	JOHNSON	RT CC S	P0509	MULKEY CR	N		
04	JOHNSON	RTBS	N0964	WALNUT CR	N		
04	JOHNSON	RT PP E	N0361	CLEAR CR	N		
04	JOHNSON	RT CC S	R0472	PEAVINE CR	N		
04	JOHNSON	MO 58 E	K0429	UP RR	N		
04	JOHNSON	US 50 W	G0953	BUTCHERS CR	N		

Table 4-1

Design-Build Project List (554 Bridges)							
District	County	Route	Bridge #	Feature_Intersected	MPO		
04	JOHNSON	RT CC S	A1890	FLAGSTAFF CR	N		
04	JOHNSON	RT DD E	A0750	CLEAR CR	N		
04	JOHNSON	RT DD E	A0749	MC ADOO CR	N		
04	JOHNSON	RT ZZ S	N0550	WALNUT CR	N		
04	JOHNSON	RT BB N	N0111	POST OAK CR	N		
04	JOHNSON	RTTS	N0296	COON CR	N		
04	LAFAYETTE	MO 224 E	H0100	DRY WASH	N		
04	LAFAYETTE	MO 213 S	N0178	LIT TABO CR	N		
04	LAFAYETTE	MO 224 E	L0090	GRAHAM BRG	N		
04	LAFAYETTE	MO 23 S	K0346	DAVIS CR	N		
04	LAFAYETTE	MO 23 S	K0345	CROW CR	N		
04	LAFAYETTE	MO 224 E	J0025	SNI-A-BAR CR	N		
04	LAFAYETTE	MO 224 E	H0106	DRY RUN CR	N		
04	LAFAYETTE	MO 224 E	G0988	LIT SNI-A-BAR CR	N		
04	LAFAYETTE	RT WW S	N0827	OWL CR	N		
04	LAFAYETTE	RT FF E	X0823	SNI-A-BAR CR	N		
04	LAFAYETTE	RT FF E	P0899	SNI-A-BAR CR	N		
04	LAFAYETTE	RTDS	T0352	SNI-A-BAR CR	N		
04	LAFAYETTE	RTFS	T0563	LIT TABO CR	N		
04	LAFAYETTE	RT OO S	W0312	SNI-A-BAR CR	N		
04	LAFAYETTE	RTMS	X0563	DAVIS CR	N		
04	LAFAYETTE	RTMS	X0564	DAVIS CR	N		
04	LAFAYETTE	RTES	X0740	GARRISON CR	N		
04	LAFAYETTE	RT FF E	P0095	TABO CR	N		
04	PLATTE	MO 45 S	K0705	MISSION CR	N		
04	PLATTE	RTBS	X0400	DICKS CR	N		
04	PLATTE	RTHS	S0829	JORDAN CR	N		
04	PLATTE	RTEE	S0726	JOWLER CR	N		
04	PLATTE	RTNS	P0536	PRAIRIE BR	N		
04	PLATTE	MO 45 S	K0704	SHORT CR	N		
04	PLATTE	MO 45 S	K0703	SUGAR CR	N		
04	PLATTE	MO 45 S	K0491	BEAR CR	N		
04	PLATTE	DRY LAKE RD E	K0343	DTCH	N		
04	PLATTE	RTHS	H0918	BUZZARD BR	N		

Table 4-1

	Design-Build Project List (554 Bridges)							
District	County	Route	Bridge #	Feature_Intersected	MPO			
04	PLATTE	RTHS	S0229	BEE CR	N			
04	RAY	RTCS	X0618	ROCKY FK CR	N			
04	RAY	RTDE	P0608	CROOKED RVR	N			
04	RAY	RTBS	X0858	CROOKED RVR	N			
04	RAY	RT A S	X0804	WAKENDA CR	N			
04	RAY	RTCS	X0619	SWAFFORD BR	N			
04	RAY	RTTE	S0699	ROLLINS CR	N			
04	RAY	RTAS	S0487	CRABAPPLE CR	N			
04	RAY	RTAS	S0005	DRAIN DTCH	N			
04	RAY	RT K E	P0793	CROOKED RVR	N			
04	RAY	MO 10 E	J0323	CROOKED RVR OVRFL	N			
04	RAY	RT BB S	N0525	CROOKED RVR	N			
04	RAY	RT AA E	N0387	WAKENDA CR	N			
04	RAY	RTES	N0298	S MUD CR	N			
04	RAY	RTCS	L0903	CROOKED RVR	N			
04	RAY	MO 13 S	J0744	BR	N			
04	RAY	MO 10 E	G0948	CROOKED RVR	N			
04	RAY	MO 10 E	J0325	CROOKED RVR OVRFL	N			
04	RAY	RT FF E	N0839	MCDONALD BR	N			
04	RAY	MO 10 E	J0324	CROOKED RVR OVRFL	N			
04	RAY	RTBS	X0771	COTTONWOOD CR	N			
05	BENTON	RT AA E	N0370	BIG DEER CR	N			
05	BOONE	OR 70 E	G0588	CR	Y			
05	BOONE	OR 70 E	G0589	CR	Y			
05	BOONE	US 63 S	G0741	TURKEY CR	N			
05	BOONE	OR 70 E	H0197	GRINDSTONE CR	Y			
05	BOONE	OR 70 E	H0198	LIT CEDAR CR	N			
05	BOONE	OR 70 E	H0199	CEDAR CR	N			
05	BOONE	RT NN S	R0002	LICK FK CR	N			
05	BOONE	RT WW E	A0113	N FK CR	Y			
05	CALLAWAY	OR 70 E	H0211	MADDOX CR	N			
05	CALLAWAY	MO 94 E	T0593	EAGLE CR	N			
05	CALLAWAY	RT PP E	N0908	MIDDLE RVR	N			
05	CALLAWAY	MO 94 E	L0546	E WING CR	N			

Table 4-1

Design-Build Project List (554 Bridges)							
District	County	Route	Bridge #	Feature_Intersected	MPO		
	·	U S HWY 54 OLD					
05	CALLAWAY	S	H0559	SMITH BR	N		
05	CAMDEN	RT A E	X0490	BARNETT BR	N		
05	CAMDEN	RT W E	G0807	MACKS CR	N		
05	CAMDEN	RT D S	N0610	SPENCER CR	N		
05	CAMDEN	RT W E	N0978	WATSON BR	N		
05	CAMDEN	RTZS	R0362	MORRIS CR	N		
05	CAMDEN	RTTS	S0503	WET GLAIZE CR	N		
05	CAMDEN	RTJS	T0345	PRAIRIE HOLOW	N		
05	COLE	RT W S	N0976	SPRING CR	N		
05	COLE	RT D S	S0823	LOGAN CR	N		
05	COOPER	RTBS	A0090	IS 70	N		
05	COOPER	RT A S	G0702	LAMINE RVR OVRFL	N		
05	COOPER	RT V S	W0304	PETITE SALINE CR	N		
05	GASCONADE	RT W S	N0153	PUNCHEON CR	N		
05	GASCONADE	RT W S	W0176	SECOND CR	N		
05	MARIES	MO 42 E	W0093	MILLS SPR	N		
05	MARIES	RT BB E	W0275	LIT MARIES RVR	N		
05	MARIES	MO 42 E	W0094	MILLS SPR	N		
05	MARIES	MO 28 E	H0981	DRY FK CR	N		
05	MARIES	RT A S	P0188	SPRING CR	N		
05	MARIES	RT V S	R0076	LIT FLY CR	N		
05	MILLER	MO 17 S	G0962	CATAIL CR	N		
05	MILLER	RT MM S	P0954	J BUSTER CR	N		
05	MILLER	MO 52 E	S0536	HUMPHREYS CR	N		
05	MONITEAU	RT E S	S0927	DRY FK	N		
05	MORGAN	RT BB S	P0666	RICHLAND CR	N		
05	MORGAN	MO 5 S	K0062	SOAP CR	N		
05	MORGAN	RT JJ S	N0402	RICHLAND CR	N		
05	OSAGE	RTKS	X0484	DOOLINGS CR	N		
05	OSAGE	MO 133 S	S0825	SUGAR CR	N		
05	OSAGE	RT HH S	W0466	FK OF BAILEY'S CR	N		
05	PETTIS	MO 127 S	S0057	MUDDY CR	N		
05	PETTIS	RT V E	X0962	SPRING FK BR	N		

Table 4-1

Design-Build Project List (554 Bridges)								
District	County	Route	Bridge #	Feature_Intersected	MPO			
05	PETTIS	RT M S	X0404	FLAT CR OVRFL	N			
05	PETTIS	MO 127 S	S0871	S FK BLACKWATER RV	N			
05	PETTIS	MO 127 S	S0870	BEAR BR BLACKWATER	N			
05	PETTIS	RT B E	L0217	CAMP BR CR	N			
05	PETTIS	MO 127 S	S0869	BEE BR	N			
05	PETTIS	MO 127 S	S0505	FLAT CR	N			
05	PETTIS	MO 127 S	S0041	MUDDY CR	N			
05	PETTIS	RTTS	P0887	MUDDY CR	N			
05	PETTIS	RT W S	P0284	FLAT CR	N			
05	PETTIS	RTOS	N0331	LIT SHAVER CR	N			
05	PETTIS	MO 52 E	H0878	PERSIMMON CR	N			
05	PETTIS	RT HH E	A0738	CEDAR CR	N			
05	PETTIS	RTUS	N0828	SPRING FK CR	N			
06	JEFFERSON	US 61 S	G0439	KOCHS CR	Y			
06	JEFFERSON	RT AA E	T0261	MUDDY CR	Y			
06	ST. LOUIS	OR 44 E	N0201	WILLIAMS CR	Y			
06	ST. LOUIS	RT D E	Z0557	BR RVR DES PERES	Y			
06	ST. LOUIS	MO 109 S	Z0785	BONHOMME CR	Y			
06	ST. LOUIS	MO 180 E	F0131	COLDWATER CR	Y			
07	BARRY	RT E E	Y0116	SCOTTS BR	N			
07	BARTON	US 160 E	G0664	BR OF LIT N FORK	N			
07	BARTON	OR 71 S	H0412	BNSF RR	N			
07	BARTON	RTTS	N0192	PETTIS CR	N			
07	BARTON	MO 126 E	X0668	N FK SPRING RVR	N			
07	BARTON	RT C E	Y0188	PATTONS BR	N			
07	BATES	MO 18 E	T0449	MIAMI CR	N			
07	BATES	MO 18 E	T0451	WILLOW BR	N			
07	BATES	RTHE	X0233	S DEEPWATER CR	N			
07	CEDAR	MO 97 S	S0978	HICKLIN CR	N			
07	CEDAR	RT Z E	W0531	SNAG CR	N			
07	CEDAR	RT CC E	N0504	HORSE CR	N			
07	CEDAR	MO 32 E	H0622	HORSE CR	N			
07	CEDAR	MO 82 E	G0324	WALNUT CR	N			
07	CEDAR	MO 39 S	H0853	SNAG CR	N			

Table 4-1

Design-Build Project List (554 Bridges)							
District	County	Route	Bridge #	Feature_Intersected	MPO		
07	CEDAR	RT N E	X0849	TURKEY CR	N		
07	DADE	MO 39 S	G0771	HONEY CR	N		
07	DADE	RT K E	N0279	TURNBACK CR	N		
07	DADE	MO 245 S	S0037	CARLOCK BR	N		
07	DADE	MO 97 S	S0193	SONS CR	N		
07	JASPER	RT P E	A0827	TURKEY CR	Y		
07	JASPER	RT D E	Y0594	BR OF SPRING RVR	N		
07	JASPER	RT D E	Y0593	SPRING RVR	N		
07	JASPER	RT D E	Y0409	CR	N		
07	JASPER	RTYS	P0748	LIT SPRING RVR	N		
07	JASPER	RT M E	X0435	N FK SPRING RVR	N		
07	LAWRENCE	MO 97 S	T0619	CLEAR CR	N		
07	LAWRENCE	BU 60 E	H0633	SPRING RVR	N		
07	LAWRENCE	RT DD E	P0701	TURNBACK CR	N		
07	LAWRENCE	MO 97 S	T0319	CENTER CR OVRFL	N		
07	MCDONALD	MO 43 S	S0366	PATTERSON CR	N		
07	NEWTON	MO 37 S	A1369	WENTWORTH HOLLOW	N		
07	NEWTON	MO 43 S	J0454	BIG LOST CR	N		
07	NEWTON	MO 43 S	K0991	BOILING SPRINGS BR	N		
07	NEWTON	RT DD E	N0856	MASON SPR BR	N		
07	NEWTON	MO 86 E	Z0210	SPRING BR	N		
07	ST. CLAIR	RTJS	P0211	TURKEY CR	N		
07	ST. CLAIR	MO 13 N	H0007	PANTHER CR	N		
07	ST. CLAIR	MO 82 E	J0306	COON CR	N		
07	VERNON	RT N E	R0286	LIT DRYWOOD CR	N		
08	CHRISTIAN	MO 125 S	R0249	FINLEY CR	Υ		
08	DALLAS	RT JJ S	N0615	DOUSINBRY CR	N		
08	DALLAS	RT K E	X0195	NIANGUA RVR	N		
08	DOUGLAS	MO 76 E	X0852	BRYANT CR	N		
08	DOUGLAS	MO 14 E	G0369	COWSKIN CR	N		
08	DOUGLAS	MO 14 E	J0663	FOX CR	N		
08	DOUGLAS	RTBS	N0267	BRYANT CR	N		
08	DOUGLAS	MO 76 E	T0610	RED BANK CR	N		
08	DOUGLAS	MO 76 E	X0027	BEAVER CR	N		

Table 4-1

	Design-Build Project List (554 Bridges)								
District	County	Route	Bridge #	Feature_Intersected	MPO				
08	GREENE	RT N S	K0901	POND CR	N				
08	GREENE	RT YY E	L0630	PEARSON CR	Y				
08	GREENE	RT BB E	X0144	ASHER CR	N				
08	HICKORY	RT PP E	N0472	HOGLES CR	N				
08	HICKORY	RTHE	T0858	COOK BR	N				
08	HICKORY	RT BB S	W0188	CHANCE CR	N				
08	HICKORY	RT D S	X0713	CRANE CR	N				
08	LACLEDE	RT PP S	W0521	BRUSH CR	N				
08	LACLEDE	RT N S	N0340	MILL CR	N				
08	LACLEDE	RT Z S	N0088	WALKER CR	N				
08	LACLEDE	MO 32 E	T0671	MILL CR	N				
08	OZARK	OO- 648 N	N0547	LICK CR	N				
08	OZARK	MO 95 S	S0475	LIT N FK WHITE RVR	N				
08	POLK	MO 123 S	J0809	BRUSH CR	N				
08	POLK	MO 215 S	N0585	COATES BR	N				
08	POLK	MO 215 S	N0586	LIT SAC RVR	N				
08	POLK	RT AC E	R0158	INGALLS CR	N				
08	STONE	MO 248 E	J0620	DRY CR	N				
08	TANEY	MO 76 E	S0598	SPRING BR	N				
08	TANEY	MO 76 E	S0848	BEAVER CR	N				
08	TANEY	MO 125 S	T0606	BRUSH CR	N				
08	WEBSTER	RT KK S	N0343	PANTHER CR	N				
08	WRIGHT	MO 38 E	T0358	LITTLE CR	N				
08	WRIGHT	RTFS	P0201	WOODS FK	N				
09	CARTER	MO 21 S	H0546	LIT BLACK RVR	N				
09	CRAWFORD	RTOS	N0774	PINE BR	N				
09	CRAWFORD	RT BB S	P0999	CHERRY VALLEY CR	N				
09	CRAWFORD	RT N E	S0604	BOURBON RVR	N				
09	DENT	MO 32 E	J0223	SPRING CR	N				
09	DENT	RT NN E	R0045	DRY FK	N				
09	DENT	RTHE	S0269	DRY FK	N				
09	HOWELL	US 60 E	G0645	SIMMS VALLEY	N				
09	IRON	MO 21 S	H0147	REEDS CR	N				
09	OREGON	RT Y S	W0488	FREDERICK CR	N				

Table 4-1

Design-Build Project List (554 Bridges)								
District	County	Route	Bridge #	Feature_Intersected	MPO			
09	PHELPS	RTBS	R0157	ROBINSON CR	N			
09	PHELPS	RT JJ E	N0130	NORMAN CR	N			
09	PULASKI	RT U S	Y0298	BRANCH	N			
09	REYNOLDS	MO 49 S	T0153	OTTERY CR	N			
09	REYNOLDS	MO 49 S	T0259	OTTERY CR OVRFL	N			
09	RIPLEY	RT A S	T0008	HURRICANE CR	N			
09	RIPLEY	RTBS	N0009	BUZZARD CR	N			
09	RIPLEY	RT K S	P0488	LIT BLACK RVR, GREENVILL	N			
09	SHANNON	US 60 E	A0242	JAM UP CR	N			
09	SHANNON	RTES	T0789	PINE HOLLOW	N			
09	TEXAS	MO 137 S	S0606	N FK JACKS FK RVR	N			
09	WASHINGTON	RTME	T0399	WALLEN CR	N			
09	WASHINGTON	RTME	T0400	MILL CR	N			
10	BOLLINGER	RT V S	X0054	DRAIN DTCH NO 101	N			
10	BOLLINGER	RT BB S	N0404	LIT RVR DTCH #11	N			
10	BOLLINGER	RT BB S	N0403	LIT RVR DTCH #11	N			
10	BUTLER	RT OO E	N0390	INTER RVR DRAIN DT	N			
10	BUTLER	RT AA S	X0791	DRAIN DTCH NO 10	N			
10	CAPE GIRARDEAU	RT U S	Y0302	ALLEN CR	N			
10	CAPE GIRARDEAU	US 61 S	A0708	RAMSEY CR	N			
10	CAPE GIRARDEAU	US 61 S	G0029	BUCKEYE CR	N			
10	CAPE GIRARDEAU	MO 34 E	J0886	BYRD CR	N			
10	CAPE GIRARDEAU	RT V S	P0231	INDIAN CR	N			
10	CAPE GIRARDEAU	RT A E	S0844	BEAM BR	N			
10	CAPE GIRARDEAU	MO 34 E	J0885	WHITEWATER RVR	N			
10	CAPE GIRARDEAU	RT EE E	P0786	DRAIN DTCH NO 1	N			
10	CAPE GIRARDEAU	MO 34 E	J0884	WHITEWATER RVR	N			
10	DUNKLIN	RTFS	S0233	DRAIN DTCH NO 25	N			
10	DUNKLIN	RT P E	T0849	HONEY CYPRESS DTCH	N			
10	DUNKLIN	RT P E	T0851	KINNAMORE DTCH	N			
10	MADISON	MO 72 E	A0694	US 67	N			
10	MADISON	RTEE	T0625	MATTHES CR	N			
10	MADISON	RTEE	T0627	CEDAR CR	N			
10	MISSISSIPPI	RT K E	S0664	STEVENSONS BYU	N			

Table 4-1

Design-Build Project List (554 Bridges)									
District	County	Route	Bridge #	Feature_Intersected	MPO				
10	MISSISSIPPI	RT JJ S	Y0619	GOV DIVERSION DTCH	N				
10	MISSISSIPPI	RT AA E	X0358	DRAIN DTCH #29	N				
10	MISSISSIPPI	RT OO E	P0589	DRAIN DTCH #29	N				
10	MISSISSIPPI	RTJS	H0282	DREDGE DTCH #23	N				
10	MISSISSIPPI	RT CC S	X0364	ASH SLU DTCH	N				
10	NEW MADRID	US 60 W	A0237	BNSF RR	N				
10	NEW MADRID	MO 153 S	X0036	DRAIN DTCH #7	N				
10	NEW MADRID	RTFS	F0268	DRAIN DTCH #18	N				
10	NEW MADRID	US 62 E	J0977	DRAIN DTCH #41	N				
10	PEMISCOT	MO 153 S	T0911	DRAIN DTCH NO 85	N				
10	PEMISCOT	RTPS	L0239	LATERAL DTCH NO 26	N				
10	PERRY	US 61 S	H0519	APPLE CR	N				
10	SCOTT	RT ZZ E	X0504	DRAIN DTCH 2, DIST	N				
10	SCOTT	MO 91 S	S0745	DRAIN DTCH NO 1	N				
10	SCOTT	RT Z S	S0970	DRAIN DTCH 4, DIST	N				
10	SCOTT	RT EE E	P0788	LIT RVR DTCH NO 1	N				
10	SCOTT	RT EE E	P0787	LIT RVR DTCH NO 11	N				
10	SCOTT	RT W E	P0519	MAIN DTCH, DIST 3	N				
10	SCOTT	RTHS	A0926	IS 55	N				
10	SCOTT	MO 77 S	J0662	CANEY CR	N				
10	SCOTT	RT DD E	L0532	LIT RVR DTCH NO 36	N				
10	SCOTT	RT Z S	S0972	DRAIN DTCH 2, DIST	N				
10	SCOTT	RTPS	S0673	WHITEWATER RVR	N				
10	SCOTT	RT W E	P0101	DRAIN DTCH NO 291	N				
10	SCOTT	RT W E	P0100	DRAIN DTCH NO 1	N				
10	STE. GENEVIEVE	RTDS	T0121	SALEM CR	N				
10	STODDARD	RT Y E	X0839	LIT RVR	N				
10	STODDARD	RT E E	S0846	BUCK BR	N				
10	STODDARD	RT E E	T0393	DRAIN DTCH DIST #4	N				
		PVT BRIDGE							
10	STODDARD	T1027 S	T1027	ROAD SIDE DTCH	N				
10	STODDARD	RTPS	S0771	DRAIN DTCH #33	N				
10	STODDARD	RTYE	X0837	DRAIN DTCH #1	N				
10	STODDARD	RTKE	P0388	WOLF CR	N				

Table 4-1

	Design-Build Project List (554 Bridges)									
District	County	Route	Bridge #	Feature_Intersected	MPO					
10	STODDARD	RTYE	X0831	DRAIN DTCH #33	N					
10	STODDARD	MO 91 S	S0743	LITTLE RVR	N					
10	STODDARD	RT PP E	P0944	GOOSE POND DTCH	N					
10	STODDARD	RT HH E	P0465	DRAIN DTCH #41	N					
10	STODDARD	RT BB S	N0882	CASTOR RVR	N					
10	STODDARD	US 60 E	L0783	DRAIN DTCH	N					
10	STODDARD	US 60 E	L0778	LICK CR DRAIN DTCH	N					
10	STODDARD	US 60 W	L0917	LATERAL DTCH #2	N					
10	STODDARD	US 60 W	L0916	DRAIN DTCH #37	N					
10	STODDARD	MO 114 E	F1135	DRAIN DTCH	N					
10	STODDARD	MO 114 E	F0973	DRAIN DTCH	N					
10	STODDARD	US 60 W	A0030	UP RR	N					
10	STODDARD	RT HH E	P0667	LIT RVR DRAIN DTCH	N					
10	WAYNE	RTPE	S0906	GRIBLER CR	N					

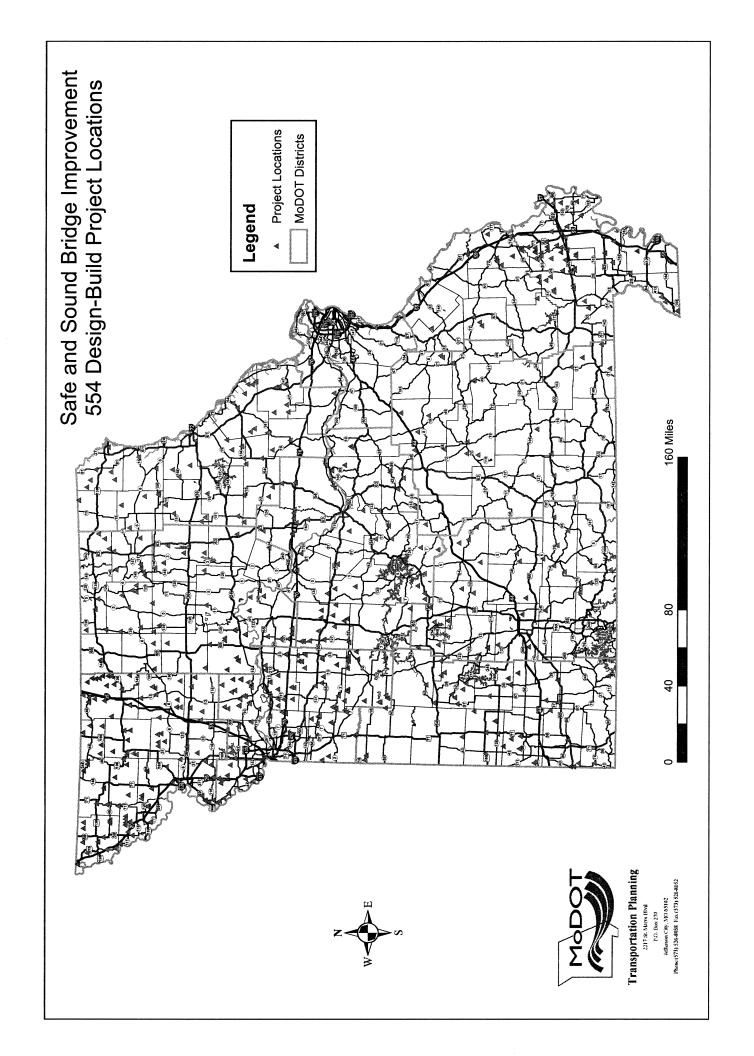


Table 4-2

Job Number	District	County	Route	Bridge #	Award Month	Award Year
1B0801B	1	Andrew	Н	L0633	December	2008
1B0801F	1	Buchanan	0	A0699	April	2009
1B0801F	1	Buchanan	0	A0024	April	2009
1B0801F	1	Buchanan	0	A2565	April	2009
1B0801E	1	Dekalb	С	P0216	January	2009
1B0801E	1	Dekalb	С	N0036	January	2009
1B0801E	1	Dekalb	С	N0215	January	2009
1B0801G	1	Gentry	BB	A3015	January	2009
1B0801G	1	Gentry	BB	N1000	January	2009
1B0801D	1	Harrison	М	N0874	January	2009
1B0801D	1	Harrison	М	P0979	January	2009
1B0801D	1	Harrison	М	P0980	January	2009
1B0801D	1	Harrison	М	N0353	January	2009
1B0801C	1	Nodaway	JJ	N0274	March	2009
1B0801C	1	Nodaway	JJ	L0736	March	2009
1B0801C	1	Nodaway	JJ	H0973	March	2009
2B0801D	2	Carroll	М	N0631	May	2009
2B0801D	2	Carroll	М	N0919	May	2009
2B0801D	2	Carroll	М	N0595	May	2009
2B0801D	2	Carroll	М	R0474	May	2009
2B0801C	2	Saline	127	L0890	March	2009
2B0801C	2	Saline	127	X0916	March	2009
2B0801C	2	Saline	127	A1066	March	2009
2B0801B	2	Schuyler	С	N0706	December	2008
2B0801B	2	Schuyler	С	N0239	December	2008
2B0801B	2	Schuyler	С	A0117	December	2008
2B0801B	2	Schuyler	С	N0228	December	2008
3B0801F	3	Audrain	K	N0244	January	2009
3B0801F	3	Audrain	K	N0385	January	2009
3B0801B	3	Knox	С	N0457	December	2008
3B0801B	3	Knox	С	L0295	December	2008

Table 4-2

Job Number	District	County	Route	Bridge #	Award Month	Award Year
3B0801D	3	Lincoln	DD	N0862	February	2009
3B0801D	3	Lincoln	DD	A2050	February	2009
3B0801D	3	Lincoln	DD	R0550	February	2009
3B0801D	3	Lincoln	DD	R0495	February	2009
3B0801E	3	Monroe	С	A2298	March	2009
3B0801E	3	Monroe	С	R0322	March	2009
3B0801C	3	Pike	С	T0880	December	2008
4B0802B	4	Cass	2	A0627	April	2009
4B0802B	4	Cass	2	A1391	April	2009
4B0802B	4	Cass	2	N0777	April	2009
4B0802C	4	Cass	В	T0649	May	2009
4B0801G	4	Henry	N	R0506	May	2009
4B0801F	4	Johnson	00	N0552	January	2009
4B0801F	4	Johnson	00	N0865	January	2009
4B0801C	4	Platte	Н	A0103	November	2008
4B0801B	4	Platte	V	N0711	January	2009
4B0801B	4	Platte	V	N0713	January	2009
4B0801E	4	Ray	Н	T0575	April	2009
4B0801E	4	Ray	Н	A0525	April	2009
5B0801B	5	Callaway	D	A0028	January	2009
5B0801B	5	Callaway	D	L1000	January	2009
5B0801B	5	Callaway	D	L0911	January	2009
5B0801B	5	Callaway	D	L0943	January	2009
5B0801E	5	Callaway	E	N0447	March	2009
5B0801E	5	Callaway	Е	A1833	March	2009
5B0801E	5	Callaway	Е	A1868	March	2009
5B0801C	5	Cooper	179	A0008	January	2009
5B0801C	5	Cooper	179	L0944	January	2009
5B0801C	5	Cooper	179	A0124	January	2009
5B0801F	5	Cooper	BB	R0256	February	2009
5B0801F	5	Cooper	BB	N0982	February	2009

Table 4-2

Job Number	District	County	Route	Bridge #	Award Month	Award Year
5B0801G	5	Cooper	M	R0590	March	2009
5B0801D	5	Pettis	Н	A3691	April	2009
5B0801D	5	Pettis	Н	P0611	April	2009
5B0801D	5	Pettis	Н	N0724	April	2009
5B0801D	5	Pettis	Н	N0723	April	2009
5B0801D	5	Pettis	Н	A0732	April	2009
6B0801L	6	Franklin	С	A0273	June	2009
6B0801C	6	Franklin	PP	R0262	May	2009
6B0801D	6	Jefferson	30	A3046	November	2008
6B0801B	6	Jefferson	55	A1991	November	2008
6B0801B	6	Jefferson	55	A2223	November	2008
6B0801B	6	Jefferson	55	A2223	November	2008
6B0801B	6	Jefferson	55	A1991	November	2008
7B0801B	7	Bates	D	A3814	January	2009
7B0801B	7	Bates	D	P0682	January	2009
7B0801E	7	Dade	N	T0775	May	2009
7B0801E	7	Dade	N	R0325	May	2009
7B0801D	7	Dade	Z	R0395	February	2009
7B0801D	7	Dade	Z	R0285	February	2009
7B0801D	7	Dade	Z	R0284	February	2009
7B0801C	7	Newton	W	R0163	January	2009
7B0801C	7	Newton	W	L0348	January	2009
7B0801F	7	Vernon	WW	A0185	May	2009
8B0801B	8	Polk	AA	L0339	January	2009
8B0801B	8	Polk	AA	A2008	January	2009
9B0801B	9	Crawford	M	X0758	January	2009
9B0801B	9	Crawford	M	A0763	January	2009
9B0801C	9	Howell	17	A0509	January	2009
9B0801C	9	Howell	17	R0244	January	2009
9B0801F	9	Oregon	E	T0497	February	2009
9B0801F	9	Oregon	E	R0444	February	2009

Table 4-2

Tel Mi est es	District	0	D. 1.	D:1#	A I N.A	A 1 . /
Job Number	District	County	Route	Bridge #	Award Month	Award Year
9B0801D	9	Phelps	K	A0524	February	2009
9B0801D	9	Phelps	K	A1879	February	2009
9B0801E	9	Washington	U	A0460	April	2009
0B0801B	10	Butler	TT	N0762	December	2008
0B0801G	10	New Madrid	W	T0663	May	2009
0B0801G	10	New Madrid	W	A0160	May	2009
0B0801G	10	New Madrid	W	N0372	May	2009
0B0801G	10	New Madrid	W	N0413	May	2009
0B0801F	10	Perry	N	N0579	January	2009
0B0801F	10	Perry	N	N0405	January	2009
0B0801F	10	Perry	N	R0087	January	2009
0B0801D	10	St. Francois	67	L0645	February	2009
0B0801D	10	St. Francois	67	A2276	February	2009
0B0801D	10	St. Francois	67	A0841	February	2009
0B0801D	10	St. Francois	67	A0258	February	2009
0B0801E	10	Ste. Genevieve	N	N0849	March	2009
0B0801E	10	Ste. Genevieve	N	A0764	March	2009

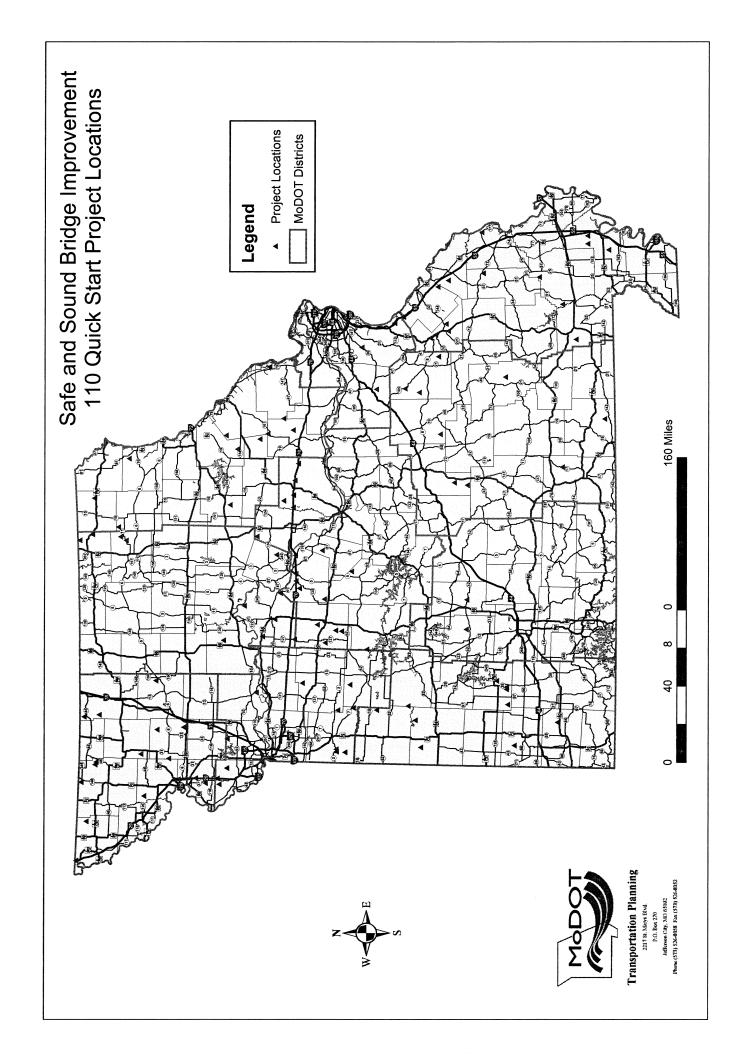


Table 4-3

Remaining Modified Design-Bid-Build (138 Bridge Rehabilitations)								
District	County	Route	Bridge #	Feature Intersected	I MPO			
1	ANDREW	BU 71 S	A0726	IS 29	Y			
1	ANDREW	US 59 N	A0726	IS 29	Y			
1	CALDWELL	MO 116 E	A1468	N MUD CR	N			
1	CALDWELL	RTAS	A1785	DEAD OAK CR	N			
1	CALDWELL	RT HH E	R0526	PLUM CR	N			
1	CALDWELL	RTNE	N0536	MUD CR	N			
1	CALDWELL	RTUE	N0735	OTTER CR	N			
1	CLINTON	RTKS	N0736	CASTILE CR	N			
1	CLINTON	RT V E	R0226	IS 35	N			
1	DAVIESS	RT HH E	R0378	MARROWBONE CR	N			
1	DAVIESS	RTTE	N0262	SAMPSON CR	N			
1	DAVIESS	RT V E	P0830	MUDDY CR	N			
1	DAVIESS	RTZE	R0073	DTCH	N			
1	DEKALB	MO 33 S	A0284	BR LOST CR	N			
1	DEKALB	MO 33 S	A0286	W FK LOST CR	N			
1	DEKALB	RTFS	N0870	CROOKED CR	N			
1	DEKALB	RTJS	T0659	ABANDONED RR	N			
1	DEKALB	US 36 E	A1591	CASTILE CR	N			
1	DEKALB	US 36 W	A1594	GRINDSTONE CR	N			
1	GENTRY	MO 85 S	H0223	THOMPSON BR	N			
1	GENTRY	US 169 S	F0327	OLD CHNL ISLAND CR	N			
1	HARRISON	RT AA E	R0009	BIG CR	N			
1	HARRISON	RT MM E	N0270	FOX CR	N			
1	HARRISON	RT MM E	N0925	SUGAR CR	N			
1	NODAWAY	RTAE	L0196	ELKHORN CR	N			
1	NODAWAY	RT PP S	R0081	HUFF CR	N			
1	NODAWAY	RT PP S	R0082	MAUPIN BR	N			
1	NODAWAY	RT VV E	N0039	LONG BR	N			
2	MACON	MO 156 E	R0408	BEAR CR	N			
2	PUTNAM	RT EE S	N0860	W LOCUST CR	N			
2	SALINE	MO 127 S	L0392	KCS RR	N			
2	SALINE	RT AC S	N0662	PIERRE FLECHE CR	N			
2	SALINE	RT VV S	N0423	BRUSHY CR	N			

Table 4-3

	Remaining Modified Design-Bid-Build							
	(13	38 Bridg	e Rehat	oilitations)				
District	County	Route	Bridge #	Feature_Intersected	MPO			
3	AUDRAIN	RTES	R0478	YOUNGS CR	N			
3	CLARK	RTCE	R0232	BNSF RR	N			
3	CLARK	RT NN E	P0548	FOX RVR	N			
3	LINCOLN	RT W S	R0437	BRYANTS CR	N			
3	MARION	BU 61 N	A0555	US 24	N			
3	MARION	RT CC E	N0752	S FK NORTH RVR	N			
3	MARION	US 24 E	A1444	NORTH RVR	N			
3	MONROE	RTAS	R0468	MID FK SALT RVR	N			
3	MONROE	RTDE	T0916	LONG BR CR	N			
3	PIKE	RT WW E	A0502	MUD CR	N			
3	RALLS	RTEE	K0443	MALARUNI CR	N			
3	RALLS	RTJS	R0503	ELY CR	N			
3	SCOTLAND	MO 15 S	L0130	ABANDONED RR	N			
3	SCOTLAND	RTDE	N0465	N FK MID FABIUS RV	N			
3	SHELBY	RTTS	R0464	SALT RVR	N			
4	CASS	MO7S	G0986	BR	Y			
4	CASS	RTOS	Y0875	OWENS CR	Y			
4	CASS	RT W E	N0837	GRAND RVR	Y			
4	CASS	RTZS	N0485	CLEAR CR	Y			
4	CLAY	MO 10 W	L0535	US 69	N			
4	CLAY	MO 92 E	J0923	FIRST CR	N			
4	CLAY	US 69 S	J0331	BR WILLIAMS CR	N			
4	HENRY	MO 7 N	A3698	FIELDS CR OVRFL	N			
4	HENRY	MO 7 N	A3699	FIELDS CR	N			
4	HENRY	MO7S	A1663	DEER CR	N			
4	HENRY	MO7S	A3702	BIG RVR	N			
4	HENRY	MO7S	A3832	BIG CR OVRFL	N			
4	HENRY	RTCE	A3881	BARKER CR	N			
4	HENRY	RTKS	K0792	S GRAND RVR	N			
4	HENRY	RTME	S0880	HONEY CR	N			
4	HENRY	RTNE	P0795	BIG CR	N			
4	HENRY	RTOS	A0287	HONEY CR	N			
4	HENRY	RTZE	A3695	BIG OTTER CR	N			

Table 4-3

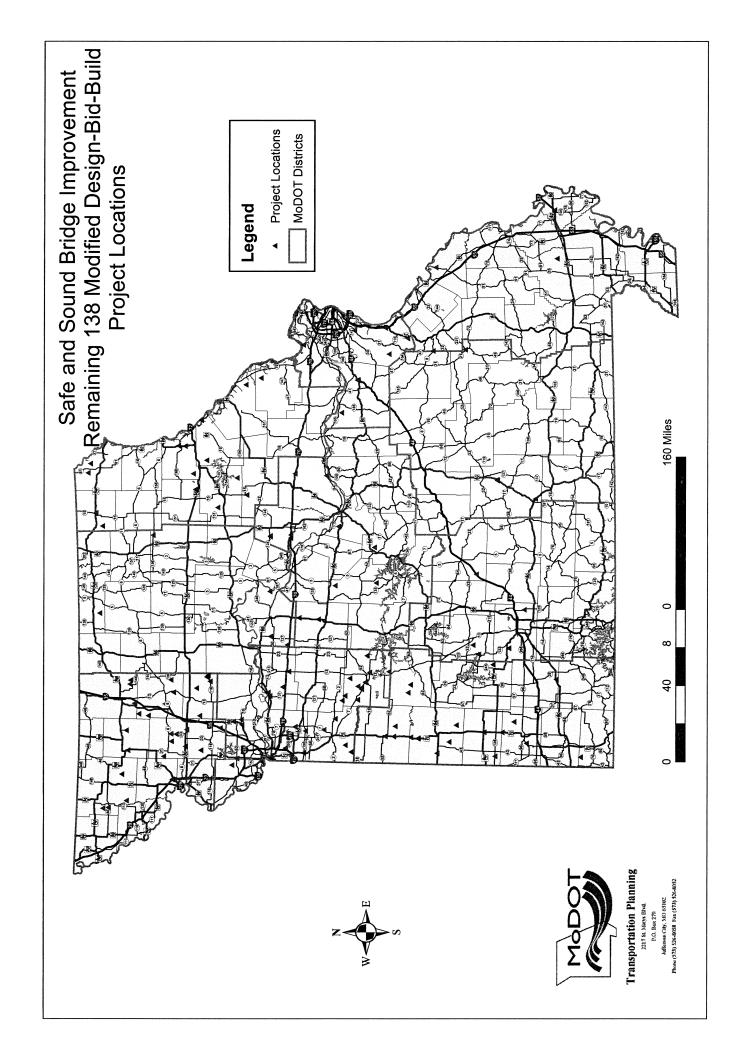
	Remaining Modified Design-Bid-Build							
	(1	38 Bridg	e Rehal	oilitations)				
District	County	Route	Bridge #	Feature_Intersected	MPO			
4	JACKSON	BLUE	L0126	MO 350	Υ			
4	JACKSON	MO 150 E	A2262	E BR BIG CR	Υ			
4	JACKSON	MO7S	A2447	BIG ROCK CR	Υ			
4	JACKSON	OR 71 S	H0595	BR	Υ			
4	JACKSON	RT W E	A2350	UP RR	Υ			
4	JACKSON	RT W W	A2350	UP RR	Υ			
4	JOHNSON	RTBS	N0963	BIG CR	N			
4	LAFAYETTE	MO 13 S	G0818	DAVIS CR	N			
4	LAFAYETTE	RTOS	A0660	KCS RR	N			
4	LAFAYETTE	US 24 E	L0597	BIG SNI-A-BAR CR	N			
4	LAFAYETTE	US 24 E	L0610	LIT SNI-A-BAR CR	N			
4	PLATTE	RTBS	X0401	PLATTE RVR	N			
4	RAY	MO 10 E	G0950	FISHING RVR	N			
5	BOONE	MO 124 E	L0200	PERCHE CR	N			
5	BOONE	RT NN S	R0023	PERCHE CR	N			
5	BOONE	SORRELS	A0491	IS 70	Υ			
5	BOONE	US 40 E	A0172	IS 70	Υ			
5	CALLAWAY	MO 94 E	A0989	AUXVASSE CR	N			
5	CALLAWAY	RTZS	A0025	IS 70	N			
5	COLE	RTTS	A0774	GRAYS CR	Υ			
5	MILLER	RTME	N0799	BURRIS BR	N			
5	MORGAN	RTDS	A1866	RICHLAND CR	N			
5	MORGAN	RTJS	R0364	BRUSHY CR	N			
5	PETTIS	US 65 N	A2294	HEATHS CR	N			
5	PETTIS	US 65 S	A0811	CEDAR CR	N			
5	PETTIS	US 65 S	A0812	HEATHS CR	N			
6	FRANKLIN	IS 44 E	L0866	RT O, PIN OAK CR	Υ			
6	FRANKLIN	IS 44 W	L0866	RT O, PIN OAK CR	Υ			
6	FRANKLIN	RTATE	H0205	PIN OAK CR	Υ			
6	JEFFERSON	IS 55 N	A0504	CST HILLSBORO RD, BNSF R	Υ			
6	JEFFERSON	IS 55 S	A0504	CST HILLSBORO RD, BNSF R	Υ			
6	JEFFERSON	MO 141 S	A2672	MO 21	Υ			
6	JEFFERSON	RTVS	A2274	JOACHIM CR	Υ			

Table 4-3

Remaining Modified Design-Bid-Build (138 Bridge Rehabilitations)							
District	County	Route	Bridge #	Feature Intersected	MPO		
6	JEFFERSON	RTYS	A2569	DRY CR	Y		
6	ST. CHARLES	RTBE	A0873	DARDENNE CR	Y		
6	ST. LOUIS	OR 270 E	A0210	COLDWATER CR	Y		
7	BARTON	MO 126 E	A0730	N FK SPRING RVR	N		
7	BARTON	US 71 N	A2701	BNSF RR	N		
7	BARTON	US 71 S	A2701	BNSF RR	N		
7	BATES	RTNS	R0205	DOUBLE BR	N		
7	BATES	US 71 N	A1106	MIAMI CR	N		
7	BATES	US 71 N	A1995	MO 52, MO 52, OR 71	N		
7	BATES	US 71 S	A1995	MO 52, MO 52, MO 52	N		
7	DADE	RTUE	R0491	BIG SAC RVR	N		
7	JASPER	MO 171 N	L0290	MNA RR	Y		
7	JASPER	RT BB S	A1885	DEER CR	N		
7	JASPER	US 71 S	A0685	MNA RR	N		
7	LAWRENCE	US 60 E	A0871	CRD 1150, SPRING RVR	N		
7	MCDONALD	RTBE	X0567	BUFFALO CR	N		
7	ST. CLAIR	RTBE	A3642	LIT MONEGAW CR	N		
7	ST. CLAIR	RTBE	A3643	MONEGAW CR	N		
7	VERNON	RT DD E	P0949	CLEAR CR	N		
7	VERNON	RTFE	R0229	LIT DRYWOOD CR	N		
7	VERNON	RTHE	A1829	MARMATON RVR	N		
7	VERNON	US 71 N	A1342	MNA RR	N		
7	VERNON	US 71 N	F0283	LIT OSAGE RVR	N		
7	VERNON	US 71 N	F0284	LIT OSAGE RVR	N		
7	VERNON	US 71 N	F0285	LIT OSAGE RVR	N		
7	VERNON	US 71 S	A1342	MNA RR	N		
8	GREENE	MO 125 S	X0710	JAMES RVR	Υ		
8	GREENE	RT UU S	N0471	CLEAR CR	N		
8	LACLEDE	RTAS	A0599	IS 44	N		
8	POLK	MO 123 S	A2081	LIT SAC RVR	N		
8	POLK	RTTE	A2009	BEAR CR	N		
9	IRON	RTVS	P0457	BR KNOB CR	N		
9	TEXAS	US 60 E	A2536	BEELER CR	N		

Table 4-3

Remaining Modified Design-Bid-Build (138 Bridge Rehabilitations)					
District	County	Route	Bridge #	Feature_Intersected	MPO
9	TEXAS	US 63 S	A0671	BENDER CR	N
9	TEXAS	US 63 S	A0672	ARTHUR CR	N
10	MISSISSIPPI	RT UU S	A0465	IS 57	N
10	PERRY	MO 51 S	G0823	BOIS BRULE CR	N
10	ST. FRANCOIS	MO8E	L0216	BIG RVR	N
10	STODDARD	RTNS	N0382	CASTOR RVR	N





American Recovery and Reinvestment Act - ARRA

On February 17, 2009, the American Recovery and Reinvestment Act of 2009 (ARRA) was signed by President Obama, providing \$788 million for Missouri transportation projects. The Act requires that 50 percent of the highway, bridge and enhancement funds be obligated in 120 days (by June 30, 2009) and all the funds must be obligated by March 2, 2010. MoDOT is requiring that all Local Public Agency (LPA) Transportation Enhancement projects be submitted to MoDOT for obligation by January 4, 2010. Otherwise, the LPA project will be cancelled and the funds moved to another ARRA project.

Missouri was the first state in the nation to begin construction on highway projects funded by the American Recovery and Reinvestment Act. The minute President Obama signed the economic recovery bill, MoDOT went to work to replace one of the state's oldest and most rickety bridges, the Osage River bridge near Tuscumbia. Construction on three other recovery act projects also started immediately:

- New passing lanes on Route 60 in Barry, Lawrence, Christian and Greene counties
- Resurfacing on Interstate 35 in Clinton County
- Improving pavement on Interstate 55 in Pemiscot and New Madrid counties

Additional road, bridge, air, rail, transit, pedestrian and bicycle projects will be under way in the coming weeks and months. All along, MoDOT said we'd be ready to go with critical transportation projects, and we delivered. We are committed to putting your tax dollars to use as quickly as possible to create jobs, improve roads and save lives!

Previous ARRA projects were amended to the STIP in January and February 2009, contingent upon passage of the Act. Additional ARRA projects were amended in March 2009 after the passage of the Act. The remaining ARRA projects are incorporated into the 2010-2014 STIP.

This section contains the ARRA project list from March 19, 2009 along with a map of the ARRA-funded MoDOT projects. Following the map is a list of the ARRA-funded MoDOT projects included in the 2010-2014 STIP. Next is a list of the non-MPO LPA ARRA Transportation Enhancement projects. Finally, we list a project to fund the Governor's office coordination activities for Missouri ARRA transportation funding. Additional information about ARRA projects may be found at http://www.modot.org/arra/.

		Avail	able	Proposed Projects
Highways and Bridges	Urban Areas population between 5,000 and 200,000 Urban Areas population less than 5,000 Remainder ¹	\$637,121,984	\$524,593,435 \$80,625,990 \$17,095,716 \$426,871,729	\$577,326,500 \$82,600,000 \$20,045,000
	Enhancement ¹ Suballocated Kansas City St. Louis Springfield		\$19,113,660 \$93,414,889 \$27,304,447 \$58,765,745 \$7,344,697	\$19,113,660 \$93,414,889
Transit (Formula Funds		\$85,289,449		\$96,186,902
Aviation ² Capital Investment Gran	nts - FTA New Starts ²	\$33,000,000 \$22,500,000		\$33,000,000
Rail ² Forest Highway Total Project Funds		\$10,000,000 \$365,000 \$788,276,433		\$14,100,000 \$365,000 \$833,506,951
rotar roject runus		Ψ100,210,433		Ψ000,000,901

The estimated cost of the proposed projects are higher than available funds to assure eligible delivery of projects for any funds redistributed from other states.

	Number	Total Funds	Percent of Total Funds
Counties with Highway/Bridge Economic Recovery Projects (115, includes St. Louis City)	87	\$577,326,500	100%
Highway and Bridge Projects in Economically Distressed Areas	109	\$352,244,000	61%
All Projects in Economically Distressed Areas	128	\$464,960,697	64%

^{\$1.5} billion in Supplemental Discretionary Grants for National Surface Transportation System is also available on a nationwide competitive grant process.

¹Approximately \$410 Million in projects is expected to be obligated within 120 days to meet the required 50% obligation target of Remaining and Enhancement Highway and Bridge funds. (\$222,992,695)

² Estimated nationwide competitive grant award amounts.

Atchison County, Route 136 – Painting, redeck and bridge repairs of Missouri River bridge at Brownville, NE. (Balance of project being funded by
other sources; total project costs are \$14,654,000)
\$9,000,000
*Buchanan County, Route AC - Resurface roadway and shoulders (3-3/4") *Major Route*
\$2,000,000
Buchanan County, Route 759 - Resurface roadway and shoulders w/ pavement repair
\$1,800,000
*Clinton County, Route 35 - Resurface north and southbound lanes from north of Shoal Creek to north of Rte. 116 near Lathrop.
\$14,908,000
St. Joseph Regional Port - Truck staging area along stockyard expressway, intersection improvements.
\$1,300,000
Andrew County, Route C - Thin lift overlay from Rte. 48 to Rte. E.
\$364,000
*Atchison County, Route 111 - Thin lift overlay from Rte. 136 to I-29.
\$308,000
*Atchison County, Route 59 - Thin lift overlay from the Iowa State line to Rte. 136.
\$478,000
*Atchison County, Route O - Thin lift overlay from Rte. C to Rte. 136.
\$441,000
*Buchanan County, Route 31 - Thin lift overlay from Rte. 36 to Rte. 169.
\$290,000
*Buchanan County, Route DD - Thin lift overlay from Rte. 371 to Rte. MM.
\$203,000
*Clinton County, Route A - Thin lift overlay from Rte. 69 to Rte. H.
\$565,000

*Holt County, Route 113 - Thin lift overlay on Spur 113 in Holt County from Rte. 113 to Rte. A and on Rte. A in Nodaway County from Spur 113 to
Rte. 71.
\$664,000
*Nodaway County, Route 246 - Thin lift overlay from Rte. 148 to Rte. E.
\$374,000
*Dekalb County, Route 169 - Pavement and shoulder improvements from Rte. 31 to I-29.
\$2,414,000
*Various Counties, Various Routes - Cold in Place Recycling in Nodaway (Routes EE, H, W), Caldwell (Route F), Harrison (Routes MM, M, K), DeKalb (Route E), Daviess (Routes E, K), Worth (Routes W, YY), Andrew (Route H) and Gentry (Route H) Counties. Work will be completed on as many of these routes as the funds are available.
\$4,000,000
*Adair County, Route 63 - Construct 6 miles of new two-lane roadway on four-lane right of way on the east side of Kirksville from Benton Way to
southern Rte. 6 connection. (Balance of project being funded by other sources; total project costs are \$19.317 million)
\$18,000,000
*Linn County, Bus. 36 - Thin lift overlay from Rte. 36 to Rte. 11.
\$154,000
*Livingston County, Route 190 - Thin lift overlay from the Daviess County line to Rte. 65.
\$1,173,000
*Macon County, Route 156 - Thin lift overlay from Rte. 63 to Knox County line.
\$681,000
*Macon County, Route D - Thin lift overlay from Rte. 63 to Rte. 156 in LaPlata.
\$98,000
*Putnam County, Route 136 - Thin lift overlay from Rte. 63 to Rte. N in Schuyler and Putnam counties.
\$555,000
*Randolph County, Route A - Thin lift overlay from Bus. Rte. 63 to Rte. B.
\$666,000
*Saline County, Route 240 - Thin lift overlay from east of Rte. 65 to Rte. 41.

\$82,000

*Saline County, Route 41 - Thin lift overlay from Rte. 240 to Rte. TT.
\$713,000
-
*Schuyler County, Route 202 - Thin lift overlay from the Iowa State line to Rte. 63.
\$605,000
*Carroll County, Route 41 - Pavement and shoulder improvements from Rte. 24 to Rte. 240 in Saline and Carroll counties.
\$1,582,000
*Howard County, Route 240 - Pavement and shoulder improvements from Rte. 5 to Rte. 40.
\$1,375,000
*Various Counties, Various Routes - Cold in Place Recycling in Putnam (Route 129), Schuyler (Route N), Sullivan (Routes 129, C), Linn (Route
129), Saline (Route 127), Randolph (Route K), Carroll (Route UU). Work will be completed on as many of these routes as the funds are available.
\$3,000,000
*Audrain County, Route 15 - Pavement improvements from 1.1 miles north of Rte. 22 to 0.2 mile north of Rte. 54.
\$750,000
ψ130,000
*Lincoln County, Route EE - Thin lift overlay from Rte. Y to Rte. 47.
\$268,000
Ψ200,000
*Lincoln County, Route J - Thin lift overlay from Rte. 47 to the Warren County line in Lincoln County, and from the Lincoln County line to I-70 north
outer road in Warren County.
\$594,000

*Lincoln County, Route KK - Thin lift overlay from Old Rte. 61 to Rte. W.
\$480,000
*Marion County, Route W - Thin lift overlay on Rte. W from Rte. 61 north junction to Rte. 61 south junction, and Rte. 61 outer road from Rte. W to 0.3
mile south of Rte. W.
\$134,000
*Monroe County, Route W - Thin lift overlay from Rte. 24 to Rte. J.
\$195,000
*Ralls County, Route EE - Thin lift overlay from Rte. J to Rte. 19.
\$218,000
*Ralls County, Route J - Thin lift overlay from Rte. EE to Rte. 154.

\$383,000

*Shelby County, Route 151 - Thin lift overlay from	Bus. Rte. 36 to Rte. 24.
\$1,129,000	
	-
*Warren County, Route TT - Thin lift overlay from F	Rte. T to Rte. 94.
\$181,000	
*Monroe County, Route 15 - Pavement and should	ler improvements from Rte. 154 north junction to 1.1 miles north of Rte. 22.
\$2,560,000	
	-
Warren County, Route B - Intersection and outer r	oad improvements 0.2 mile south of I-70.
\$554,000	
	s over North Fabius River 0.9 mile north of Rte. 6 (near Taylor).
\$2,550,000	
	near Rte. B (just north of Montgomery City) to 1.7 miles south of Rte. I-70.
\$2,775,000	
, ,	Recycling in Shelby (Routes J, N), Clark (Route H), Marion (Routes K, U), Montgomery (Routes
	Route O). Work will be completed on as many of these routes as the funds are available.
\$3,000,000	
*I afavotto County Pouto 70 Payoment improver	ments on the eastbound and westbound lanes from the Jackson County line to
Odessa.	ments on the eastbound and westbound lanes from the sackson county line to
\$7,000,000	
Ψ1,000,000	
*Platte County Poute 20 - Resurface navement as	nd shoulders on northbound and southbound lanes at various locations from
Route 273 to Vivion Road (rural share).	ia strodicers of frontibodita and southbodita lanes at various locations from
\$3,034,500	
ψυ,ουτ,υου	」
*Clay County, Route 169 – ADA Sidewalk improver	ments from Route 92 to Route KK
\$1,500,000	Herita Horri Noute 32 to Noute KK.
ψ1,300,000	」
*Clay County, Route 69 - Thin lift overlay from the	Clinton County line to Rts 92
\$338,000	Official County fine to Ixte. 32.
ψ000,000	」
*Henry County, Route 52 - Thin lift overlay from the	St. Clair County line to Rte. 13
\$850,000	5 Ot. Orall County line to N.C. 13.
φουυ,υυυ	
*Lafayette County, Route FF - Thin lift overlay from	a Gillaspia Driva to Pto O
	I Gillespie Drive to Rte. O.
\$694,000	

District 4 (Rural)

*Platte County, Route 45 - Thin lift overlay from Rte. 273 to Spur 45 south.
\$667,000
*Ray County, Route C - Thin lift overlay from Rte. U to Rte. 10.
\$289,000
*Ray County, Route M - Thin lift overlay from Rte. C to Rte. 10.
\$323,000
\$0.20,000
*Johnson County, Route 131 - Pavement improvements from Rte. 50 to Rte. 2.
\$1,624,000
*Platte County, Route 273 - Pavement improvements on Rte. 273 from Rte. JJ to I-29 and Spur 92 from Rte. 273 to Rte. 92.
\$1,170,000
*Jackson County, Route 150 – Widen from two lanes to four lanes from Horridge Road to Route 291.
\$17,226,000
*Platte County, Route 29 – Resurface pavement and shoulders on northbound and southbound lanes at various locations from
Route 273 to Vivion Road (urban share).
\$9,103,000
Jackson County, Route 70/435 Interchange – Construct new half diamond interchange at Route 40/I-435, replace Blue Ridge Cut-off bridge over I-
70, add lanes to I-70 and modify some ramps. (Balance of project being funded by other sources; total project costs are \$32.216 million)
\$27,316,000
-
Clay County, Route 9 - Rehabilitate Heart of America Bridge bridge structure over the Missouri River, including addition of a bicycle & pedestrian
facility. (Balance of project being funded by other sources; total project costs are \$7.1 million)
\$4,545,000
Jackson County, Route 50 - Complete diamond interchange at Bynum Rd. (Balance of project being funded by other sources; total project costs are
\$7.4 million)
\$5,920,000
*Clay County, Route 1 – ADA Sidewalk improvements from Vivion Road to 72nd Street.
\$1,500,000
Jackson County, Route 70 - Rehabilitate eastbound bridges from Troost to Rte. 40.
\$10.483.000
T - T - T - T - T - T - T - T - T - T

District 4 (Urban)

otal project costs are \$25 millior
g ramps and construction of
g ramps and construction of
ling \$105,000, \$599,000 funded
(

*Benton County, Routes 83/65/7 - Rehabilitation of bridges on Route 83 over Truman Lake near Mockingbird Road; Route 65
over the Osage River near Warsaw; and Route 7 over Truman Lake (Osage Arm Bridge and Grand River Arm Bridge).
\$11,900,000
*Boone County, Route 63/COLT Railroad – Build a railroad bridge over Route 63 north of Rte. B in Columbia.
\$8,000,000
*Boone County, Route 740 – Pavement improvements on westbound and eastbound lanes from Broadway to Rte. 63.
\$3,821,000
Callaway County, Route OO - Widen to 3-lane to add capacity and improve safety in Holts Summit.
\$893,000
*Camden County, Route 5 - Widen to three lanes through Sunrise Beach. (Balance of project being funded by other sources; total project costs are
\$1.05 million)
\$848,000
Cole County, Route 50 - Geometric improvements at Rte. 179 interchange in Jefferson City.
\$6,500,000
*Cooper County, Route 70 - Pavement improvements on the westbound lanes from 0.3 mile east of Rte. B to the Lamine River.
\$7,760,000
NEW Court Port 47 Ports On Propries
*Miller County, Route 17 – Replace Osage River Bridge 1 mile east of Tuscumbia.
\$8,658,000
Partie County Dayle V. Internating improvements at Wischarter D.J. in Codelin
Pettis County, Route Y - Intersection improvements at Winchester Rd. in Sedalia.
\$400,000

*Boone County, Route 70 OR Southeast - Thin lift overlay from Rte. 63 Connector to Rte. Z.
\$289,000
*Boone County, Route Z - Thin lift overlay from Rte. 124 to I-70.
\$803,000
*Cole County, Route 17 - Thin lift overlay from Rte. 54 to Brush Creek.
\$926,000
*Maries County, Route 28 - Thin lift overlay from Rte. 63 to Dixon.
\$888,000
*Moniteau County, Route 87 - Thin lift overlay from Rte. O to Rte. C.
\$578,000
*Cole County, Route C - Pavement improvements from Rte. AA to Rte. 52.
\$2,461,000
*Franklin County, Route 44 – Rebuild pavement from Viaduct Street to Route 100 West.
\$26,000,000

Jefferson County, Route 55 - Add lanes and widen/replace two bridges between north of Rte. M and north of Rte. Z
\$15,000,000
*St. Charles, Route 364 – Extend Page Ave. from west of Harvester to Central School Road.
\$43,000,000
St. Louis County, Route 141 – Relocate/construct Route 141 from Rte. 40 to Rte. 340 (Olive Blvd). In cooperation with St. Louis County, construct
Rte. 141 from Rte. 340 (Olive Blvd) to Rte. 364 (Page Ave). (Balance of project being funded by other sources; total project cost is \$130 million.)
\$65,000,000
St. Louis City Port - Municipal dock improvements
\$400,000
*St. Louis City, Route 70 (Memorial Drive) - Pavement improvements from I-44/I-55 to Washington Ave.
\$5,000,000
\$3,000,000
St. Louis City, Tucker Boulevard/12th Street- New structures, pavement and roadway improvements between O'Fallon St. and Washington Ave. (In
cooperation with St. Louis City and the Mississippi River Bridge Team).
\$17,000,000
1
*St. Louis County, Route 67 - ADA Sidewalk improvements from I-270 to Old St. Charles Rd.
\$1,000,000
*St. Louis County, Route AC - ADA Sidewalk improvements from Rte. 67 (Lindbergh) to I-270.
\$1,000,000

MoDOT Transportation Planning March 19, 2009

*Jasper/Newton Counties, Route FF - Construct turn lanes and improved geometrics at the intersection of Route FF and
Prigmor Avenue and widen Route FF to include a center two-way left-turn lane from US 71 to Prigmor Avenue.
\$4.091,000
ψ-1,00 1,000
*Barry/Lawrence/Christian/Greene Counties, Route 60 – Construct alternating/intermittent passing lanes from east of Chapell
Dr. in Monett to Kansas Ave. in Republic.(District 7 share)
\$8,405,000
*Barton/Bates Counties, Route 71 - Convert four at-grade intersections at Route 52, Routes V/C, Route 126, and Routes DD/EE to
interchanges as part of the upgrade to I-49.
\$22,960,000
\$22,900,000
*Bates County, Route 52 - Thin lift overlay from Rte. BB to 1.6 miles east of Rte. W.
\$267,000
*Jasper County, Route JJ - Thin lift overlay from Rte. Z to Rte. P.
\$302.000
\$502,000
*Jasper County, Route P - Thin lift overlay from Rte. J to Rte. 66.
\$247,000
*Lawrence County, Route 39 - Thin lift overlay from Rte. 60 to 1.5 miles north of Rte. 248.
\$684,000
*St. Clair County, Route 52 - Thin lift overlay from 1.0 mile west of Rte. P to 1.8 miles east of Rte. A.
\$233,000
*Vernon County, Route BB - Thin lift overlay from Rte. 54 to Rte. F.
\$349,000
\$343,000
AL D. L. D. L. T. W. L. L. D. T. L. C. L. D. L. C.
*Vernon County, Route K - Thin lift overlay from Bus. 71 to County Road 507.
\$150,000
*Vernon County, Route W - Thin lift overlay from Rte. 54 to .9 mile north of Highland.
\$125,000
\$123,000
*Barry County, Route 86 - Pavement, shoulder improvements and rumble stripes from Rte. F to 2.9 miles east of Rte. H.
\$1,392,000
*Newton County, Route 86 - Pavement, shoulder improvements and rumble stripes from Rte. P to 0.2 mile west of Rte. 71.
\$1.115,000
ψ1,113,000

District 8 (Rural)

Laclede County, Route 5 - Construct Five Lanes in Lebanon.
\$4,360,000
Taney County, Route 76 – Construct roundabout and new bridge over Lake Taneycomo.
\$11,039,000
*Polk County, Route 215 - Thin lift overlay from Rte. 123 to Rte. 13. (Balance of project being funded by other sources; total project costs are
\$523,000)
\$423,000
*Stone County, Route 265 - Thin lift overlay from Rte. 76 to Rte. 165.
\$340,000
*Webster County, Route B - Thin lift overlay from Rte. AD to Bus. Rte. 60. (Balance of project being funded by other sources; total project costs are
\$284,000)
\$220,000
*Webster County, Route K - Thin lift overlay from Rte. 60 to south of railroad. (Balance of project being funded by other sources; total project costs are \$79,000)
\$47,000
*Webster County, Route PP - Thin lift overlay from Rte. 60 to 1.0 mile west of Rte. FF. (Balance of project being funded by other sources; total
project costs are \$98,000)
\$69,000
*Polk County, Route H - Pavement and shoulder improvements from Rte. 32 to Rte. WW. (Balance of project being funded by other sources; total
project costs are \$2.777 million)
\$2,057,000
Dallas County, Route 65 - Add center turn lane for 1.0 mile north of Route 32
\$1,200,000

District 8 (Urban)

*Greene County, Route 65 – Widen to six lanes from I-44 to Route 60 (James River Freeway).(Balance of project being funded by other sources. Total project cost is \$34.476 million)

\$20,972,000

*Barry/Lawrence/Christian/Greene Counties, Route 60 – Construct alternating/intermittent passing lanes from east of Chapell Dr. in Monett to Kansas Ave. in Republic. (District 8 share)

\$425,000

*Greene County, Route 266 - Thin lift overlay from Rte. AB to Farm Road 107. (Balance of project being funded by other sources; total project costs are \$116,000)

\$90,000

*Greene County, Route AB - Thin lift overlay from R	Rte. 160 to Rte. 266. (Balance of project being funded by other sources; total project costs are
\$378,000)	
\$362,000	
Г	
*Greene County, Route EE - Thin lift overlay from R	kte. AB to Rte. 160.
\$367,000	
*Greene County, Route H - Thin lift overlay from sou	uth of Rte. KK to north of Valley Water Mill Rd. (Balance of project being funded by other sources
total project costs are \$480,000)	
\$284,000	
Greene County, Route 60 - Interchange improveme	ents at James River Freeway and National Ave. (Suballocated OTO ARRA providing \$4.569
million, \$6.245 million being fudned by others).	
\$0	

*Howell County, Bus. 63 - Asphalt mill and fil	I from Rte. 63 North to Broadway in West Plains.
\$480,000	
*Crawford County, Route 44 - Pavement reh	nabilitation on westbound lanes from 0.6 mile west of Route H to the Phelps County
line.	
\$1,000,000	
	rehabilitation/reconstruction on westbound lanes from Business Loop 44 (Rolla) to
Sugartree Road Interchange.	
\$12,000,000	
*Pulaski County, Loop 44 - Asphalt mill and f	fill from SP 44 to Rte. H/I-44 in St. Robert/Waynesville.
\$1,200,000	
*Howell County, Route 17 - Thin lift overlay for	rom Rte. 60 in Mt. View to Rte. 160.
\$1,009,000	
*Ripley County, Route 142 - Thin lift overlay	from Rte. V west of Doniphan to Rte. 160 in Doniphan.
\$754,000	
*Texas County, Route 17 - Thin lift overlay fro	om Rte. 106 in Summersville to Rte. 60 in Mt. View.
\$603,000	
*Washington County, Route 21 - Pavement i	improvements from 1.7 miles south of Rte. 8 in Potosi to Rte. N in Iron County.
\$2,717,000	

*Cape Girardeau County, Route K - Rehabilitate pavement surface from I-55 to Kingshighway.
\$442,000
(* :)
*Cape Girardeau County, Route W - Resurface and improve shoulders from Lasalle Ave. to Lexington Ave.
\$2,200,000
(=-)
*Cape Girardeau County, SEMO Regional Port - Construction of high-water rail line that will allow port rail to operate during high
water events.
\$1,100,000
(4.3.0.4)
*New Madrid County Port - Rail extension, switch, crossings and siding for new tenant.
\$700,000
4.00,000
*Pemiscot County, Route 55 – Pavement rehabilitation on the northbound lanes from the Arkansas State line to I-155.
\$15,000,000
<u> </u>
*Pemiscot/New Madrid Counties, Route 55 - Pavement rehabilitation on the northbound and southbound lanes from I-155 to
Scott County.
\$18,791,000
Ste. Genevieve County, New Bourbon Regional Port - Dock and dolphin construction, site development
\$1,000,000
(4.50-4.50-4.50-4.50-4.50-4.50-4.50-4.50-
*Wayne County, Route 34 - Widen, build shoulders and straighten two locations between Route 67 and Piedmont.
\$16,000,000
*Butler County, Route 142 - Thin lift overlay from Rte. WW in Poplar Bluff to Rte. 158.
\$328,000
(40-2)
*Butler County, Route M - Thin lift overlay from County Road 462 to Rte. 67.
\$437,000
(4.5.)
*Mississippi County, Route 62 - Thin lift overlay from Rte. B in Bertrand to the City of Charleston.
\$339,000
under the state of
*Pemiscot County, Route 164 - Thin lift overlay from Rte. D to Rte. DD.
\$113,000
(*****
*Pemiscot County, Route D - Thin lift overlay from Rte. U to Rte. 164.
\$405.000
(**************************************
*Pemiscot County, Route DD - Thin lift overlay from Rte. 164 to the Arkansas State line.
\$512,000
ψ·12,000

*St. Francois County, Route 47 - Thin lift overlay fro	om the Washington County line to the City of Bonne Terre.
\$240,000	
*St. Francois County, Route 47 - Thin lift overlay from	om the City of Bonne Terre to Rte. 67.
\$157,000	
*Ste. Genevieve County, Route H - Thin lift overlay	from Rte. 51 to Rte. 61.
\$397,000	
*Perry County, Route 51 - Pavement improvements	from I-55 to Rte. 72.
\$1,734,000	
Ste. Genevieve County - Route B - Bridge replacen	nent, asphalt overlay, widening and shoulders from Rte. 32 to Coffman
\$4,000,000	

Forest Highway

Carter County, Route J - 1" level course from Rte. 60 to Rte. K. (Balance of project being funded by other sources; total project costs are \$410,000)
\$365,000

Transit

St. Louis, Bi-State Metro - Urban transit agency. Development funds directly from FTA. They do not flow through MoDOT.
\$45,792,022
Manage Of the Little of the Control
Kansas City - Urban transit agency. Development funds directly from FTA. They do not flow through MoDOT.
\$20,363,424
Springfield - Urban transit agency. Development funds directly from FTA. They do not flow through MoDOT.
\$2,878,526
Columbia - Urban transit agency. Development funds directly from FTA. They do not flow through MoDOT.
\$1,739,155
St. Joseph - Urban transit agency. Development funds directly from FTA. They do not flow through MoDOT.
\$1,369,485
Lee's Summit - Urban transit agency. Development funds directly from FTA. They do not flow through MoDOT.
\$1,092,881
Joplin - Urban transit agency. Development funds directly from FTA. They do not flow through MoDOT.
\$1,070,225
Jefferson City - Urban transit agency. Development funds directly from FTA. They do not flow through MoDOT.
\$831,184
*Statewide, Rural Transit Providers - Purchase 315 rural transit vehicles to replace existing vehicles that have exceeded useful
life.
\$13,000,000
<u> </u>
Statewide Intercity Bus Vehicles
\$3,000,000
Mississippi County, East Prairie - Construct transit facility for Mississippi County Transit
\$625,000

Missouri Department of Transportation Transportation Projects for the American Recovery and Reinvestment Act of 2009

	Webster County, Marshfield - Construct bus garage for City of Marshfield.
	\$75,000
	Shelby County, Shelbina - Construct transit administration and maintenance facility in Shelbina for OATS, Inc. \$2,650,000
	\$2,000,000
	Butler County, Poplar Bluff - Construct transit administration facility in Poplar Bluff for SMTS.
	\$1,200,000
	Stoddard County, Dexter - Construct transit administration facility in Dexter for Stoddard County Transit, Inc.
	\$500,000
Rail	(Funding is dependent upon nationwide competitive grant program)
	*Johnson County, Passenger Rail Capacity Enhancement - Construct rail passing siding near Knob Noster and Route 23. \$7,000,000
	\$7,000,000
	St. Louis County, Passenger Rail Capacity Enhancement - Construct universal crossover at Webster/Kirk rail junction.
	\$5,100,000
	Pettis/Johnson/Cass Counties, Passenger Rail Safety Improvements - Install lights and gates at highway/rail crossings.
	\$2,000,000
Aviation	
Aviation	(Funding is dependent upon nationwide competitive grant program)
	Statewide commercial service airports with greater than 10,000 annual passenger enplanements - These airports receive development funds
	directly from FAA - they do not flow through MoDOT.
	\$26,000,000
	*Johnson County, Warrensburg Skyhaven Airport - Construct aircraft parking apron.
	\$2,000,000
	Scott County, Sikeston Memorial Municipal Airport - Overlay runway 2-20.
	\$2,500,000
	*Franklin County, Washington Regional Airport - Rehabilitate aircraft parking apron.
	\$900,000
	Cape Girardeau County, Cape Girardeau Regional Airport - Pavement maintenance on airfield.
	\$1,600,000

Missouri Department of Transportation Transportation Projects for the American Recovery and Reinvestment Act of 2009

STP ENHANCEMENT PROGRAM

American Recovery & Reinvestment Act of 2009 Funding Distribution

*New Madrid County – Construction of new Welcome Center on I-55 at Marston.
\$7,113,660

*Taney County, Route 76 - ADA sidewalk improvements form Roark Valley Rd. to Gretna (Branson)
\$1,000,000

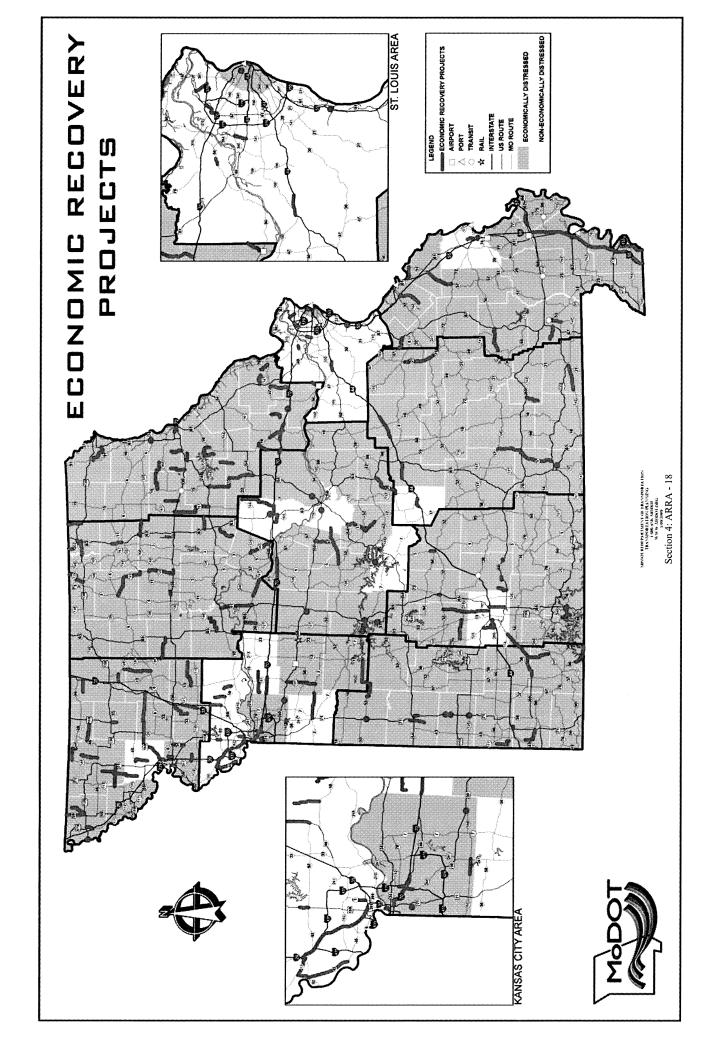
Regional Distribution - Distributed through the formula below (projects selected by region).

\$11,000,000

% Pop. Total Local District 1 3.61% \$397,100 District 2 3.17% \$348,700 District 3 3.59% \$394,900 District 4 3.68% \$404,800 Kansas City-TMA 16.36% \$1,799,600 District 5 8.09% \$889,900 St. Louis-TMA 34.68% \$3,814,800 District 7 5.88% \$646,800 District 8 4.65% \$511,500 4.62% Springfield-TMA \$508,200 District 9 4.61% \$507,100 District 10 7.06% \$776,600 Subtotal 100.00% \$11,000,000

TOTAL \$19,113,660

MoDOT Transportation Planning March 19, 2009



					ARRA Funds for	Other Funds for	ARRA Funds	Other Funds	Tiriousarius
					Construction and	Construction and	for	for	
District	Project Number	County	Route	Description	Right of Way	Right of Way		Engineering	Total Cost
<u> </u>	1 reject rumber	County	Houte	Painting, redeck and bridge repairs of Missouri River	ragin or may	ragin or may	Linginiooning	Liigiiiooiiiig	10141 0001
				bridge at Brownville, NE. (ARRA Funds providing \$9					
				million, \$5,654 million funded by other sources)					
1	1P2161	Atchison	136	*Economic Recovery Project*	\$9,000	\$5,654	\$0	\$1,041	\$15,695
				Resurface roadway and shoulders w/ pavement			·		
1	1P2186	Buchanan	759	repair. *Economic Recovery Project*	\$1,800	\$0	\$0	\$178	\$1,978
				Resurface roadway and shoulders (3 3/4") *Major					
1	1S2154	Buchanan	AC	Route* *Economic Recovery Project*	\$2,000	\$0	\$0	\$186	\$2,186
			St. Joseph	Truck staging area along stockyard expressway,					
			Regional	intersection improvements. *Economic Recovery					
1	1W0001	Buchanan	Port	Project*	\$1,092	\$0	\$208	\$0	\$1,300
				Rehabilitate bridges over North Fabius River 0.9 mile					
				north of Rte. 6 (near Taylor). *Economic Recovery	.				
3	3P2158	Marion	24	Project*	\$2,550	\$0	\$0	\$300	\$2,850
				Resurfacing from near Rte. B (just north of					
	202402	Mantaran	40	Montgomery City) to 1.7 miles south of Rte. I-70.	#0.77 5	# 0	0.0	0045	#0.000
3	3P2192	Montgomery	19	*Economic Recovery Project*	\$2,775	\$0	\$0	\$215	\$2,990
2	3S2172	Warren	В	Intersection and outer road improvements 0.2 mile south of I-70. *Economic Recovery Project*	\$554	\$0	\$0	\$68	\$622
3	332172	waiten	Ь	South of 1-70. Economic Recovery Project	\$334	Φ0	Φ0	\$00	\$022
				Construct new half diamond interchange at Route					
				40/I-435, replace Blue Ridge Cut-off bridge over I-70,					
				add lanes to I-70 and modify some ramps. (Balance					
				of project being funded by other sources; total project					
4	411597	Jackson	70/435	costs are \$32 million) *Economic Recovery Project*	\$27,316	\$4,899	\$0	\$5,354	\$37,569
				Rehabilitate eastbound bridges from Troost to Rte.			+-	+ 0,00.	401,000
4	411790	Jackson	70	40. *Economic Recovery Project*	\$10,483	\$0	\$0	\$1,234	\$11,717
				, ,			·		
				Replace bridge over Brush Creek. To be awarded by					
				Kansas City. State ARRA funds-\$5M, MARC ARRA					
			TROOST	funds-\$8M, Kansas City funds-\$12.206M. Total cost-					
4	400048	Jackson	AVE	\$25.206M, cost show *Economic Recovery Project*	\$5,000	\$8,000	\$0	\$0	\$13,000
				Complete diamond interchange at Bynum Rd.					
				(Balance of project being funded by other sources;					
				total project costs are \$7.4 million) *Economic					
4	4P2211	Jackson	50	Recovery Project*	\$5,920	\$1,499	\$0	\$510	\$7,929
	40005		100	ADA Sidewalk improvements from Rte. 92 to Rte.	***===	* =	*-		A.
4	4P2265	Clay	169	KK. *Economic Recovery Project*	\$1,500	\$0	\$0	\$228	\$1,728
	400000	01		ADA Sidewalk improvements from Vivion Road to	4.	*~	•	0000	0.4 7 65
4	4P2266	Clay	1	72nd Street. *Economic Recovery Project*	\$1,500	\$0	\$0	\$228	\$1,728

								ivote: dollars l	ii iiiousarius
					ARRA Funds for	Other Funds for	ARRA Funds	Other Funds	
					Construction and	Construction and	for	for	
District	Project Number	County	Route	Description	Right of Way	Right of Way	Engineering	Engineering	Total Cost
	-			Rehabilitate Heart of America bridge structure over					
				the Missouri River, including addition of a bicycle &					
				pedestrian facility. (Balance of project being funded					
				by other sources; total project costs are \$7.1 million)					
4	4S1921	Clay	9	*Economic Recovery Project*	\$4,545	\$2,603	\$0	\$497	\$7,645
		j		Widen from two lanes to four lanes from Horridge			·		
4	4U1130D	Jackson	150	Road to Rte. 291. *Economic Recovery Project*	\$17,226	\$0	\$0	\$1,206	\$18,432
				Build a railroad bridge over Rte. 63 north of Rte. B in			·		
5	5P0806	Boone	63	Columbia. *Economic Recovery Project*	\$8,000	\$0	\$0	\$467	\$8,467
				Geometric improvements at Rte. 179 interchange in	, ,	,		·	, ,
5	5P0819	Cole	50	Jefferson City. *Economic Recovery Project*	\$6,500	\$0	\$0	\$456	\$6,956
				Widen to three lanes through Sunrise Beach.	, ,	,		·	, ,
5	5P2159	Camden	5	*Economic Recovery Project*	\$838	\$0	\$0	\$66	\$904
				Pavement improvements on westbound and	,	* -	* -	***	,
				eastbound lanes from Broadway to Rte. 63.					
5	5P2170	Boone	740	*Economic Recovery Project*	\$3,821	\$0	\$0	\$99	\$3,920
			1		*************************************		+-	7.55	40,000
				Widen to 3-lane to add capacity and improve safety					
5	5S2171	Callaway	00	in Holts Summit. *Economic Recovery Project*	\$893	\$0	\$0	\$62	\$955
		Gunarray	100	Intersection improvements at Winchester Road in	φοσο	Ψ0	Ψ	Ψ02	φοσο
5	5S2178	Pettis	Y	Sedalia. *Economic Recovery Project*	\$400	\$0	\$0	\$32	\$432
	002170	1 01110	† ·	Add lanes and widen/replace two bridges between	ψ100	Ψ0	Ψ	ψ02	ψ10 <u>2</u>
				north of Rte. M and north of Rte. Z. *Economic					
6	6I1010B	Jefferson	55	Recovery Project*	\$15,000	\$2,040	\$0	\$1,404	\$18,444
	0110102	0011010011	00	Rebuild pavement from Viaduct Street to Route 100	ψ10,000	Ψ2,040	ΨΟ	Ψ1,404	Ψ10,444
6	6 2011	Franklin	44	West. *Economic Recovery Project*	\$25,500	\$0	\$0	\$1,811	\$27,311
	0.2011	T TOTAL	1	Noise abatement associated with the full-depth	Ψ20,000	ΨΟ	ΨΟ	Ψ1,011	Ψ27,011
				pavement replacement on e/w bound lanes from					
				west of Viaduct Street in Pacific to Rte. O/Pin Oak					
6	6I2011C	Franklin	44	Creek. *Economic Recovery Project*	\$500	\$0	\$0	\$39	\$539
- 0	0120110	Tankiii	144	Creek. Economic Necovery Froject	ψ500	ΨΟ	ΨΟ	ψυθ	ψυυθ
		St. Louis		Pavement improvements from I-44/I-55 to					
6	612092	City	70	Washington Avenue. *Economic Recovery Project*	\$5,000	\$0	\$0	\$481	\$5,481
- 0	012032	City	70	Washington Avenue. Economic Necovery i Toject	\$5,000	φυ	φυ	φ401	φ5,461
				New structures, pavement and roadway					
				improvements between O'Fallon St. and Washington					
				Ave. (In cooperation with St. Louis City and the					
		Ct Louis	TUCKER	Mississippi River Bridge Team). To be awarded by					
	600013	St. Louis	TUCKER	St. Louis City. \$2.6M for RW SAFETEA-LU earmark.	047.000	64.040	•		C40040
6	600013	City	BLVD	*Economic Recovery Project*	\$17,000	\$1,840	\$0	\$0	\$18,840

			1		45545		40045	Note: dollars li	า แบบเงลาเนง
					ARRA Funds for	Other Funds for		Other Funds	
					Construction and	Construction and	for	for	
District	Project Number	County	Route	Description	Right of Way	Right of Way	Engineering	Engineering	Total Cost
				ADA Sidewalk improvements on Rte. 67 from I-270					
				to Old St. Charles Rd.; and on Rte. AC from Rte. 67					
6	6P2283	St. Louis	67	(Lindbergh) to I-270. *Economic Recovery Project*	\$2,000	\$0	\$0	\$229	\$2,229
				Relocate/construct Rte. 141 from Rte. 40 to Rte. 340,					
				(Olive Blvd). In cooperation with St. Louis County,					
				construct Rte. 141 from Rte. 340 (Olive Blvd) to Rte.					
				364 (Page Ave.) \$3M County, \$2.88M SAFETEA-LU					
				and \$245K '08 earmarks. *Economic Recovery					
6	6U0807	St. Louis	141	Project*	\$52,517	\$1,274	\$0	\$7,417	\$61,208
				Grading for utility relocations at Rte. 340. *Economic					
6	6U0807E	St. Louis	141	Recovery Project*	\$412	\$0	\$0	\$28	\$440
				Extend Page Ave. from Rte. 94 (0.3 mile west of					
				Harvester) to 0.6 mile east of Central School Rd. at					
				Woodstream. \$245,000 '08 Appropriation.					
6	6U1028P	St. Charles	364	*Economic Recovery project*	\$19,000	\$0	\$0	\$1,545	\$20,545
				,, ,	·		·		
				Extend Page Ave. from 0.6 mile east of Central					
				School Road at Woodstream to 0.3 mile west of					
6	6U1028Q	St. Charles	364	Central School Road. *Economic Recovery Project*	\$24,000	\$0	\$0	\$1,713	\$25,713
			St. Louis	,	·		·		
		St. Louis	Regional	Municipal dock improvements. *Economic Recovery					
6	6W0001	City	Port	Project*	\$343	\$0	\$57	\$0	\$400
				Grading, paving to add lanes for divided six-lanes	·				
				from Rte. D (Sunshine Street) to Rte. 60 (James					
8	8P0605B	Greene	65	River Freeway). *Economic Recovery Project*	\$2,600	\$8,000	\$0	\$733	\$11,333
				Grading and paving to add lanes for divided six-lanes	, ,	, ,		·	, ,
				from Bus. 65 (Chestnut Expressway) to Rte. D					
				(Sunshine Street) in Springfield. Amendment 3 will					
				fund 4.6 million and ARRA will fund 6.2 million.					
8	8P0605D	Greene	65	*Economic Recovery Project*	\$6,232	\$5,504	\$0	\$905	\$12,641
				Grading, paving to add lanes for divided six-lanes		, ,	,		
				from I-44 to Bus. Rte. 65 (Chestnut Expressway) in					
8	8P0605E	Greene	65	Springfield. *Economic Recovery Project*	\$12,140	\$0	\$0	\$838	\$12,978
				Interchange improvements at James River Freeway	, ,	,		·	, ,
				and National Avenue in Springfield. *Economic					
8	8P0791	Greene	60	Recovery Project*	\$425	\$9,539	\$0	\$624	\$10,588
				Construct roundabout and new bridge over Lake	, .==	, , , , , ,	**	,	,.,.
				Taneycomo. To be let in combination with 8P0764.					
ρ	8P0799	Taney	76	*Economic Recovery Project*.	\$10,289	\$0	\$0	\$1,372	\$11,661

					ARRA Funds for	Other Funds for	ARRA Funds	Other Funds	
					Construction and	Construction and	for	for	
District	Project Number	County	Route	Description	Right of Way	Right of Way	Engineering	Engineering	Total Cost
				Construct five lanes in Lebanon. *Economic					
8	8P0854C	Laclede	5	Recovery Project*	\$4,360	\$0	\$0	\$290	\$4,650
				Add center turn lane for 1.0 mile north of Route 32.					
8	8P2215	Dallas	65	*Economic Recovery Project*	\$1,200	\$0	\$0	\$92	\$1,292
				Widen, build shoulders and straighten two locations					
				between Rte. 67 and Piedmont. *Economic Recovery					
10	0P0876	Wayne	34	Project*	\$10,751	\$385	\$0	\$1,494	\$12,630
		Cape		Resurface and improve shoulders from LaSalle Ave.					
10	0P2183	Girardeau		to Lexington Ave. *Economic Recovery Project*	\$2,200	\$0	\$0	\$210	\$2,410
				Bridge replacement, asphalt overlay, widening and					
		Ste.		shoulders from Rte. 32 to Coffman. *Economic					
10	0S2198	Genevieve		Recovery Project*	\$4,000	\$0	\$0	\$285	\$4,285
				Construction of high water rail line that will allow port					
		Cape	•	rail to operate during high water events. *Economic					
10	0W0001	Girardeau		Recovery Project*	\$1,015	\$0	\$85	\$0	\$1,100
			New Madrid						
			_	Rail extension, switch, crossings and siding for new					
10	0W0002	New Madrid		tenant. *Economic Recovery Project*	\$660	\$0	\$40	\$28	\$728
			New						
			Bourbon						
	01410000	Ste.	_	Dock and dolphin construction, site development.					
10	0W0003	Genevieve	Port	*Economic Recovery Project*	\$860	·			
					\$331,717	\$51,662	\$525	\$33,978	\$417,882

Regionally Distributed ARRA Enhancement Funds Projects in Non-MPO Areas

				ARRA funds for	Other Funds for	ARRA Funds	Other Funds	1
				Construction and	Construction and	for	for	
District	Project Number	County	Description	Right of Way	Right of Way	-	Engineering	Total Cost
	ES01(002)	Nodaway	Maryville trail project Phase A-II	\$131.900		\$70.000	\$0	
-	(/		Macon County Historical Society building renovation	V 101,000	*************************************	4:0,000		* ***********************************
2	ES02(001)	Macon	in Macon.	\$293,700	\$0	\$55,000	\$0	\$348,700
	, ,		Historic lighting from Rte. 61 interchange to Elm Tree				·	
3	ES03(001)/3S2195*	Lincoln	Rd. in Moscow Mills	\$59,925	\$13,048	\$19,975	\$4,350	\$97,298
			Construct sidewalks from South St. to 4th St. in					
3	ES03(002)	Warren	Marthasville	\$48,750	\$7,723	\$16,250	\$2,575	\$75,298
3	ES03(003)	Lewis	Historic lighting from Clark St. to Lewis St. in Canton.	\$52,500	\$0	\$17,500	\$0	\$70,000
	50 00(00.4)	D.:	Sidewalks on Main St. from Bus. Rte. 61 to S. Court	^ =4 =00	A = 400	* 40 =00	00.470	***
3	ES03(004)	Pike	St. in Bowling Green.	\$71,500	\$7,408	\$18,500	\$2,470	\$99,878
	E002/00E)		Sidewalks and lighting from Marion St. to Hickory St.	¢07.500	ф о	\$00.500	.	#00.000
	ES03(005) ES04(032)	Monroe Platte	in Paris. New sidewalks on 5th St. in Weston.	\$67,500 \$54,067	\$0 \$0	\$22,500 \$7,373	\$0 \$0	
4	E304(032)	Platte	Fairground Park/Grandview Elementary Sidewalks in	\$54,067	Φ0	\$1,313	Φ0	\$61,440
1	ES04(034)	Lafayette	Higginsville.	\$116,639	\$0	\$27,147	\$0	\$143,786
	ES04(035)	Henry	New sidewalks in Clinton.	\$86,881	\$0	\$11,847	\$0	
7	L304(033)	Tierriy	Street Lights, sidewalks, fence, handrail, landscape in	ψ00,001	ΨΟ	Ψ11,047	ΨΟ	ψ90,720
4	ES04(036)	Clay	Kearney.	\$88.744	\$0	\$12,102	\$0	\$100,846
	ES05(004)	Benton	Steamboat landing in Drake Harbour in Warsaw.	\$260,476	\$0	\$0	\$0	
	====(===:/		g =	4 =00, 0	+-	***		+ ===, =
			Sidewalks on Ricketts Rd. from Douglas Point					
5	ES05(005)	Boone	Subdivision entrance to Hallsville School in Hallsville.	\$281,250	\$0	\$0	\$0	\$281,250
5	ES05(006)	Maries	Sidewalks in the City of Belle.	\$87,274	\$0	\$0	\$0	
5	ES05(007)/5P2184*	Camden	Sidewalks on existing Rte. 54 in Osage Beach.	\$260,900	\$0	\$0	\$0	\$260,900
			Paving a portion of aggregate trail and trailhead of the					
8	ES08(010)	Polk	Frisco Highline Trail near Bolivar.	\$168,000	\$0	\$0	\$0	\$168,000
			Sidewalk improvements around the square along 4th					
8	STP-9900(832)	Stone	St., Maple St., and Main St. in Galena.	\$224,160	\$0	\$5,560	\$14,826	\$244,546
	OTD 0000(0.40)		Sidewalk rehabilitation and construction near the	***	0.01.100	** * * * * * * * * * * * * * * * * * *	***	****
	STP-9900(840)	Ozark	square and along other city streets in Gainesville.	\$98,835	\$161,100	\$14,945	\$24,390	
	9S2193* 9S2194*	Iron	Sidewalk improvements in Ironton	\$101,500		\$0		
	952194" ES09(001)	Carter	Sidewalk improvements in Van Buren Sidewalks and streetscapes in St. James	\$86,870	\$0 \$0	\$0 \$0		
	ES09(001)	Phelps Texas	Sidewalks and streetscapes in St. James Sidewalks and streetscapes in Houston	\$171,230 \$147,500	\$0 \$0	\$0 \$0		
9	E309(002)	rexas	School Campus & Maple Valley Plaza Area sidewalk	\$147,500	\$0	\$0	Φ0	\$147,500
10	ES10(004)	St. Francois	improvements in Farmington.	\$101,000	\$82,400	\$9,000	\$0	\$192,400
	ES10(004)	Dunklin	Downtown renovation - Phase II in Malden.	\$101,000		\$9,000		
	ES10(006)	New Madrid	City of New Madrid river connection	\$101,000	\$25,500	\$9,000	\$0 \$0	
	ES10(007)	Perry	Perryville sidewalk program	\$101,000	\$78,600	\$9,000	\$0	
10		. 5.11	Hendrickson to Bacon Trail & downtown	ψ101,000	ψ, 0,000	ψ0,000	ΨΟ	ψ100,000
10	ES10(008)	Butler	improvements in Poplar Bluff.	\$202,000	\$62,815	\$18,000	\$0	\$282,815
	ES10(009)	Stoddard	Downtown sidewalk improvements in Puxico.	\$101,000	\$24,000	\$9,000		
	` '			\$3,667,101	\$698,194			\$4,798,605

^{*} These projects are in the respective district section of the Highway and Bridge Construction Schedule.

Note: All projects funded by regionally distributed enhancement funds must be submitted for obligation by January 4, 2010, otherwise the project will be cancelled and funds moved to another ARRA project.

Special ARRA Project Additions

Project Number	Description	ARRA funds for Coordination
ES11(001)/5O2009	Governor's office coordination activities for Missouri ARRA transportation funding.	\$42,000

Other Transportation Modes RSMo 21.795.3(3)

Introduction

The information in this section is in accordance with the highlighted portion in the following section of the reporting statute. "(3) The proposed allocation and expenditure of moneys and the proposed work plan for the current fiscal year, at least the next four years, and for any period of time expressed in any public transportation plan approved by either the general assembly or by the voters of Missouri. This proposed allocation and expenditure of money shall include the amounts of proposed allocation and expenditure of moneys in each of the categories listed in subdivision (1) of this subsection; …" Section 21.795.3(3), RSMo 20002 (L. 2003 TAFP HB 6668) (emphasis added).

It's not just about highways and bridges anymore! The 2010-2014 Statewide Transportation Improvement Program for MoDOT incorporates data on aviation, rail, water, and transit modes. With these measures the STIP provides a complete image of transportation programs administered by MoDOT. However, unlike highways, MoDOT does not own or operate any non-highway transportation facility. This requires in-depth coordination with local officials, normally a city or county government. The STIP is included in the first part of section 3 to implement the requirements of RSMo 21.795.3(3).

During fiscal year 2009, \$96.1 million in capital, maintenance, and operating assistance was administered by MoDOT to aviation, rail, water, and transit facilities. The funding sources came from a variety of federal and state government entities. This amount is not included with local funding because it rarely passes through MoDOT. In addition, the local amount shown on the attached overview sheet reflects only that of the local match, which is required for federal/state grants. The overview does not mirror that of the total local amount expended, as it is usually significantly higher.

During FY 2009, 45 highway/rail crossings were equipped or upgraded with motorist warning systems and 14 crossings were closed. MoDOT has partnered with railroads to complete "corridor projects" whereas crossings on 50-75 mile sections of track are evaluated at one time for possible improvements. This also allows for greater financial participation from railroads.

Improvements include \$7.9 million for the state's share of Amtrak funding for operations and railroad station upgrades. Waterways funding included \$3 million for operating and capital grants to 13 public port authorities, one port commission, and assistance for two river ferry systems.

Just over \$24.9 million in state and federal aviation funding was provided to develop and preserve Missouri's system of 119 general aviation airports. The Federal Aviation Administration administers funding and works directly with commercial passenger airports such as Lambert Airport in St. Louis. MoDOT completed five airfield capital improvement projects while six airfield pavement maintenance projects were fulfilled. Additionally, funds were provided to help operate three air traffic control tower.

MoDOT procured 414 new vehicles for rural and urban public transportation providers. Over \$4 million in state transit operating assistance supported more than 77 million passenger trips statewide. State aid was made available to 189 public transportation providers and specialized organizations serving the elderly or disabled.

Multimodal Operations is the only area of MoDOT that administers programs funded with state general revenue. This funding has been uncertain and not a reliable source of funds to keep up with the pace of needs. There has been little increase in federal funding for rural transit and aviation programs. Significant improvement depends on establishing a more substantial, dependable, and consistent source of funding for the other modes.

OVERVIEW OF MULTIMODAL OPERATIONS PROGRAM EXPENDITURES FY 2009 Cash Expenditures

	FEDERAL	STATE	LOCAL	TOTAL
П	(\$)	(\$)	(\$)	(\$)
AVIATION				
FAA State Block Grant	18,872,032		2,096,892	20,968,924
State Airport Capital		6,060,531	673,392	6,733,923
Improvement/Maintenance				
RAILROADS				
Passenger Rail		7,956,346		7,956,346
High-speed Rail Corridor				
Hwy. /Railroad Safety Funds	6,138,494			6,138,494
Grade Crossing Safety		2,403,823		2,403,823
Transit				
FTA-Section 3037	792,724		792,724	1,585,448
FTA-Section 5303	5,422,246		1,355,562	6,777,808
FTA-Section 5309	4,364,635		1,091,159	5,455,794
FTA-Section 5310	4,062,549		1,015,637	5,078,186
FTA-Section 5311	12,128,644		10,895,938	23,024,582
FTA-Section 5317	71,825		0	71,825
State Operating Assistance		3,687,792		3,687,792
Missouri Elderly and Handicapped		3,186,715		3,186,715
Transportation Assistance Program				
Waterways				
Administrative Port Program		450,000		450,000
Capital Improvement Program		2,644,798		2,644,798
TOTAL	51,853,149	26,390,005	17,921,303	96,164,457

Multimodal Operations

The Multimodal Operations Division performs statewide planning; grant administration, and technical assistance, in areas of aviation, railroads, transit, freight and waterways. In addition, MoDOT does have regulatory responsibility over railroads.

This section begins with an estimated financial summary for the next five state fiscal years. Financial information for fiscal year 2010 is based on the best available information. Financial summaries beyond fiscal year 2011 are estimates. Changes in any fiscal year may occur depending on the availability of state, federal or local funds; federal or state laws and regulations; local goals and objectives; or unforeseen changes in planning variables.

Program descriptions, funding priorities and associated projects are described within the appropriate modal area of responsibility. The programs and projects identified in this section are based on the best information available at the time of printing. Projects that exceed the estimated cost by 10 percent or \$75,000 will be brought to the Missouri Highways and Transportation Commission (MHTC) for approval, except as proscribed in federally funded program guidelines. MoDOT will handle lesser amounts. The inclusion of any specific project in this section does not constitute final approval of or the commitment of any funds by the Missouri Highways Transportation Commission.

Multimodal Operations Estimated Financial Summary – FY 2010-2014

		STATE FISCAL YEAR PROJECT BUDGETING					
		7/2009- 6/2010	7/2010- 6/2011	7/2011- 6/2012	7/2012- 6/2013	7/2013- 6/2014	
STAR Fund	State Cost	500,000	500,000	500,000	500,000	500,000	
OTART dild	Total	500,000	500,000	500,000	500,000	500,000	
Audatian Duamena	Federal Cost	40,446,900	28,580,937	31,304,544	31,133,287	30,291,77	
Aviation Program	State Cost	15,883,850	14,769,150	16,888,990	15,878,443	14,798,52	
	Total	56,330,750	43,350,087	48,193,534	47,011,730	45,090,30	
Railroad Program	State Cost	8,800,000	9,200,000	9,600,000	10,000,000	10,400,00	
State Supported Passenger Rail Service	Total	8,800,000	9,200,000	9,600,000	10,000,000	10,400,00	
Railroad Program	State Cost	125,000	125,000	125,000	125,000	125,00	
Amtrak Advertising	Total	125,000	125,000	125,000	125,000	125,00	
Railroad Program	State Cost	25,000	25,000	25,000	25,000	25,00	
Station Improvements	Total	25,000	25,000	25,000	25,000	25,00	
Railroad Program	Federal Cost	14,100,000	·	·	,	,	
UP Track Improvements	Total	14,100,000					
Railroad Program	State Cost	2,854,000	2,991,000	1,363,000	650,000	290,00	
Rail Crossing Safety Program	Federal Cost	11,416,000	11,964,000	5,452,000	2,600,000	1,160,00	
3 , 3	Total	14,270,000	14,955,000	6,815,000	3,250,000	1,450,00	
Railroad Program	Federal Cost	2,000,000	2,000,000	2,000,000	2,000,000	2,000,00	
High Speed Rail Corridor Planning	Total:	2,000,000	2,000,000	2,000,000	2,000,000	2,000,00	
Transit Program – FTA	Federal Cost	1,383,378	1,383,378	1,383,378	1,383,378	1,383,37	
Section 5303 and 5305	Total	1,383,378	1,383,378	1,383,378	1,383,378	1,383,37	
Transit Program – FTA	Federal Cost	293,983	293,983	293,983	293,983	293,98	
Section 5304	Total	293,983	293,983	293,983	293,983	293,98	
Transit Drawers FTA	Federal Cost	129,363,182	54,063,182	54,063,182	54,063,182	54,063,18	
Transit Program – FTA Section 5307	State Cost	2,797,142	2,797,142	2,797,142	2,797,142	2,797,14	
Section 5507	Total	132,160,324	56,860,324	56,860,324	56,860,324	56,860,32	
Transit Program – FTA	Federal Cost	30,000,000	20,000,000	20,000,000	20,000,000	20,000,00	
Section 5309	Total	30,000,000	20,000,000	20,000,000	20,000,000	20,000,00	
Transit Program – FTA	Federal Cost	2,655,250	2,655,250	2,655,250	2,655,250	2,655,25	
Section 5310	Total	2,655,250	2,655,250	2,655,250	2,655,250	2,655,25	

	EAR PROJEC	T BUDGETIN	G			
		7/2009- 6/2010	7/2010- 6/2011	7/2011- 6/2012	7/2012- 6/2013	7/2013- 6/2014
Transit Program – FTA	Federal Cost	34,776,120	13,776,120	13,776,120	13,776,120	13,776,120
Section 5311	State Cost	1,105,407	1,105,407	1,105,407	1,105,407	1,105,407
0000011	Total	35,881,527	14,881,527	14,881,527	14,881,527	14,881,527
Transit Program – FTA	Federal Cost	192,568	192,568	192,568	192,568	192,568
Section 5311 (b)	Total	192,568	192,568	192,568	192,568	192,568
Transit Program – FTA	Federal Cost	1,318,047	1,318,047	1,318,047	1,318,047	1,318,047
Section 5316	Total	1,318,047	1,318,047	1,318,047	1,318,047	1,318,047
Transit Program – FTA	Federal Cost	713,594	713,594	713,594	713,594	713,594
Section 5317	Total	713,594	713,594	713,594	713,594	713,594
Transit Program	State Cost	3,443,732	3,443,732	3,443,732	3,443,732	3,443,732
MEHTAP	Total	3,443,732	3,443,732	3,443,732	3,443,732	3,443,732
Waterways Program	State Cost	626,000	4,981,000	5,238,000	3,800,000	22,263,000
Administrative Port	Total	626,000	4,981,000	5,238,000	3,800,000	22,263,000
	Federal Total	268,659,022	136,941,059	133,152,666	130,129,409	127,847,897
TOTAL	State Total	36,160,131	39,937,431	41,086,271	38,324,724	55,747,806
	Total	304,819,153	176,878,490	174,238,937	168,454,133	183,595,703

State Transportation Assistance Revolving Fund

In 1996, Senate Bill 780 established the State Transportation Assistance Revolving Fund, and an initial appropriation of \$2.5 million was made in 1997. Provisions are contained in state statute 226.191. The Missouri Highways and Transportation Commission administer the funds, which assists political subdivisions or not-for-profit organizations in the development of non-highway related transportation facilities. This includes aviation, rail, water, freight or mass transit facilities. Funds cannot be used for operating expenses or for the construction or maintenance of state highways. The following are the specific eligibility requirements:

- The planning, acquisition, development and construction of facilities for transportation by air, water, rail, freight or mass transit;
- The purchase of vehicles for the transportation of elderly or handicapped persons; or
- The purchase of rolling stock for transit purposes.

Applications are received at any time; however, they are reviewed twice a year on March 1 and Sept. 1. Loans are awarded based on the type of project, the benefit to the public, the financial viability and the local sponsor's willingness and ability to complete the project. Loan repayments and any interest earned go back into the fund for additional transportation projects. Since inception, this program has been primarily used to help local public airports finance improvements not eligible for federal or state grant programs. This includes the construction of approximately 150 T-hangars, two aviation-fueling facilities and a general aviation terminal building. The program also assisted in financing a multimodal facility in St. Louis to bring together passenger rail, MetroLink and public transit modes.

Aviation

Grant Program Funding - Aviation grant programs assist eligible sponsors in the planning, purchase, construction, maintenance and improvement of airports.

Federal funding is appropriated by the U.S. Congress through the Federal Airport Improvement Program and provides up to 95 percent of eligible project costs. Missouri is one of ten states currently participating in the State Block Grant Program under which MoDOT administers federal aviation funding to general aviation airports. The FAA programs and administers federal funding to the larger airports with commercial passenger service over 10,000 annual passenger enplanements.

There is a significant amount of uncertainty associated with federal aviation funding. Notification of the amount to be received and the actual transfer of funds often do not occur until several months into the federal fiscal year. Also, programs such as the non-primary airport entitlement program can significantly impact funding available for MoDOT programming, but it is only implemented if Congress appropriates funding above a threshold level. There are currently 69 airports participating in this entitlement program. Eligible airports may receive federal funding of up to \$150,000 annually. MoDOT is basically a pass-through agency for the non-primary airport entitlement program. Current federal legislation for the non-primary entitlement program expires in 2009. There are also opportunities for additional federal funding through discretionary grants. MoDOT staff will continue to aggressively pursue this additional funding whenever possible.

State funding comes from the State Aviation Trust Fund, which derives its revenue from a portion of the state sales tax on jet fuel and a 9-cent per gallon tax on aviation gasoline. On state/local projects, the state can provide up to 90 percent of eligible project costs. The state can also provide up to 50 percent of the local share on federally funded projects. Safety-related equipment and services do not require cost sharing.

<u>Project Priorities</u> - The primary sources for prioritizing airport projects are the FAA National Plan of Integrated Airport Systems, MoDOT State Airport System Plan, and coordination with East-West Gateway Council of Governments and Mid-America Regional Council. The National Plan of Integrated Airport Systems establishes basic criteria for airports to be eligible for federal aviation funds. The State Airport System Plan is a working document updated regularly to reflect current activity levels and changes to airport facilities and air navigation aids.

Project applications are reviewed and funds are distributed based on an established priority system that considers items such as the number of based aircraft, activity levels and the type of project requested. Other factors considered are the political subdivision's willingness and ability to complete the project, commitment of local matching funds, prior maintenance and support of the airport, and aviation staff knowledge of airport needs. While this part is subjective, it is based upon facts and experience.

MISSOURI STATEWIDE TRANSPORTATION PROGRAM FY 2010-2014 AVIATION PROGRAM 7/2009-7/2010-7/2011-7/2012-7/2013-**MoDOT** LOCATION PROJECT DESCRIPTION DISTRICT 6/2010 6/2011 6/2012 6/2013 6/2014 1 Pavement maintenance 120.000 Albany 8 Environmental assessment & obstruction removal 230.000 Aurora 8 Construct new terminal apron with t-hangar taxilanes 1.050.000 Aurora Ava 8 Land acquisition 100,000 Pavement maintenance 100,000 Bethany 1 8 Bolivar Pavement maintenance 200,000 **AWOS Bolivar** 8 200,000 8 **Bolivar** Acquire land for runway extension 1,000,000 5 Environmental assessment and land acquisition 250,000 Boonville Boonville 5 Construct t-hangar taxilanes 460,000 5 Boonville Construct runway extension and partial parallel taxiway 1,820,000 3 **Bowling Green** Land acquisition 1,050,000 **Bowling Green** 3 Environmental assessment 60,000 **Bowling Green** 3 Construct apron and taxiway 1,100,000 **Branson West** 8 Runway construction, airfield paving 7,700,000 Brookfield/Marceline 2 Airport layout plan 75,000 Buffalo 8 Airport layout plan 50,000 Butler 7 Land acquisition 260,000 7 **AWOS** 300,000 Butler 9 Cabool Rehabilitate and widen runway 380,000 5 700,000 Camdenton Land acquisition 5 Master Plan Update & environmental assessment Camdenton 150,000 5 Land acquisition for partial parallel taxiway 600,000 Camdenton

MISSOURI STATEWIDE TRANSPORTATION PROGRAM FY 2010-2014 **AVIATION PROGRAM** 7/2013-7/2009-7/2010-7/2011-7/2012-**MoDOT** LOCATION PROJECT DESCRIPTION DISTRICT 6/2010 6/2011 6/2012 6/2013 6/2014 Camdenton 5 Taxilane reconstruction 370.000 Camdenton 5 **AWOS** 350.000 Cape Girardeau 10 Operate air traffic control tower 167.000 167.000 167.000 167.000 167.000 Cape Girardeau 10 Pavement maintenance & drainage improvements 884,000 Cape Girardeau 10 Land acquisition 765,000 Cape Girardeau 10 Rehabilitate Taxiway A 2.300.000 Cape Girardeau 10 Reconstruct Taxiway F 700.000 Carrollton 2 Pavement maintenance 100,000 Caruthersville 10 Rehabilitate runway lighting and install PAPIs 352,000 Caruthersville 10 Pavement rehabilitation 450.000 Caruthersville 10 Construct hangar taxilanes 300.000 Cassville 7 Land acquisition 510.000 Chillicothe 2 Land acquisition and construct new runway 4.000.000 Clinton 4 Construct runway 2/20 Phase I 5,390,000 Columbia 5 Apron and taxilane rehabilitation 350.000 Creve Coeur 6 Rehabilitate taxilanes 200.000 Creve Coeur 6 RPZ land acquisition 200,000 Cuba 9 Runway extension 1,500,000 Dexter 10 **AWOS** 300,000 Doniphan 9 Pavement maintenance 300.000 Doniphan 9 Airport layout plan 50,000 El Dorado Springs 7 Pavement maintenance 90.000 Construct runway 18/36 extension & partial parallel 5 3,200,000 Eldon taxiway

MISSOURI STATEWIDE TRANSPORTATION PROGRAM FY 2010-2014 AVIATION PROGRAM 7/2013-7/2009-7/2010-7/2011-7/2012-**MoDOT** LOCATION PROJECT DESCRIPTION DISTRICT 6/2010 6/2011 6/2012 6/2013 6/2014 Farmington 10 Construct partial parallel taxiway 1.700.000 Farmington 10 Obstruction removal 260.000 Farmington 10 Acquire land for runway extension 1.300.000 Festus 6 Pavement maintenance 150,000 Fredericktown 10 Pavement maintenance & obstruction removal 100,000 Pavement maintenance and parallel taxiway 900,000 Fredericktown 10 reconstruction Feasibility study & airport site selection **Grain Valley** 4 100,000 3 Hannibal Construct access road 185,000 2 340,000 Hannibal Environmental assessment and land acquisition 3 3,100,000 Hannibal Extend runway Harrisonville 4 Rehabilitate south t-hangar taxilanes 466,000 Harrisonville 4 Pavement rehabilitation 500,000 5,300,000 Harrisonville 4 Acquire land for runway extension Pavement maintenance 825,000 Higginsville 4 9 Construct partial parallel taxiway 700,000 Houston 5 3,340,000 Jefferson City Construct taxiway B Jefferson City 5 800,000 Pavement maintenance Jefferson City 5 Acquire snow removal equipment 187,000 Jefferson City 5 Operate air traffic control tower 100,000 100,000 100,000 100,000 100,000 7 Operate air traffic control tower Joplin 40,000 40,000 40,000 40,000 40,000 10 Pavement maintenance & apron reconstruction 950,000 Kennett 10 160,000 Kennett Land acquisition Construct t-hangar taxilanes 400,000 Kennett 10

MISSOURI STATEWIDE TRANSPORTATION PROGRAM FY 2010- 2014 AVIATION PROGRAM								
LOCATION	MoDOT DISTRICT	PROJECT DESCRIPTION	7/2009- 6/2010	7/2010- 6/2011	7/2011- 6/2012	7/2012- 6/2013	7/2013- 6/2014	
Kennett	10	AWOS					300,000	
Kirksville	2	Airport perimeter fence				780,000		
Kirksville	2	Upgrade runway lights				250,000		
Kirksville	2	Acquire snow removal equipment					676,000	
Lamar	7	Construct new runway, connecting taxiways, & obstruction removal			4,000,000			
Lebanon	8	Acquire land for runway extension		1,900,000				
Lebanon	8	Construct runway extension and parallel taxiway					5,000,000	
Lee's Summit	4	Construct runway extension, parallel taxiway and apron	7,368,000					
Lee's Summit	4	Construct new Air Traffic Control Tower			3,000,000			
Lewis County	3	Update Master Plan; conduct environmental assessment				210,000		
Lewis County	3	Relocate access road				50,000		
Lewis County	3	AWOS				300,000		
Lincoln County		Airport Master Plan and environmental assessment	190,000					
Macon	2	Acquire land, extend & widen runway; grading		1,700,000				
Macon	2	Extend & widen runway-pave; light & mark			1,658,000			
Malden	10	Install runway 18/36 REILs & PAPIs, rehab edge lights	800,000					
Malden	10	Runway and taxiway pavement maintenance	670,000					
Malden	10	Pavement maintenance			2,135,000			
Mansfield	8	Rehabilitate runway lights		60,000				
Mansfield	8	Pavement maintenance; grading; obstruction removal		425,000				
Marshall	2	Apron and t-hangar pavement rehabilitation	2,200,000					
Maryville	1	Pavement maintenance				200,000		
Memphis	3	Runway rehabilitation				1,100,000		

MISSOURI STATEWIDE TRANSPORTATION PROGRAM FY 2010- 2014 AVIATION PROGRAM									
LOCATION	MoDOT DISTRICT	PROJECT DESCRIPTION	7/2009- 6/2010	7/2010- 6/2011	7/2011- 6/2012	7/2012- 6/2013	7/2013- 6/2014		
Memphis	3	Expand apron; construct taxilanes				400,000			
Mexico	3	Taxiway widening			100,000				
Mexico	3	Relocate runway 6 end		1,000,000					
Moberly	2	Apron rehabilitation				945,000			
Moberly	2	Runway 5/23 pavement rehabilitation				365,000			
Monett	7	Pavement maintenance			300,000				
Monett	7	AWOS			300,000				
Monett	7	Hangar taxilane rehabilitation				50,000			
Monroe City	3	Pavement maintenance	130,000						
Mosby	4	Construct t-hangar taxilanes	520,000						
Mosby	4	Land acquisition		2,000,000					
Mosby	4	Pavement maintenance				400,000			
Mosby	4	Construct taxilanes					900,000		
Mount Vernon	7	Pavement maintenance	350,000						
Mount Vernon	7	Airport layout plan			60,000				
Mountain Grove	8	Widen and strengthen runway		700,000					
Mountain Grove	8	Land acquisition			500,000				
Mountain View	9	Safety area grading				1,050,000			
Mountain View	9	Overlay runway, taxiway & apron					1,100,000		
Neosho	7	Land acquisition & obstruction removal			360,000				
Neosho	7	Construct taxilanes			1,500,000				
Nevada	7	Reconstruct apron - Phase 1		710,000					
Nevada	7	Reconstruct apron - Phase 2			630,000				

MISSOURI STATEWIDE TRANSPORTATION PROGRAM FY 2010- 2014 AVIATION PROGRAM								
LOCATION	MoDOT DISTRICT	PROJECT DESCRIPTION	7/2009- 6/2010	7/2010- 6/2011	7/2011- 6/2012	7/2012- 6/2013	7/2013- 6/2014	
New Madrid County	10	Acquire land and obstruction removal for runway extension				300,000		
New Madrid County	10	Extend runway and construct partial parallel taxiway					1,200,000	
Osage Beach - GrandGlaize	5	Land acquisition			1,500,000			
Osage Beach - Lee C. Fine	5	Construct hangar taxilanes			300,000			
Perryville	10	AWOS			300,000			
Piedmont	10	Terminal area improvements				350,000		
Poplar Bluff	10	T-hangar pavement maintenance; improve drainage				210,000		
Richland	9	Pavement maintenance	100,000					
Rolla	5	Construct hanger taxilanes			360,000			
Rolla	5	Pavement maintenance				800,000		
Saint Clair	6	Runway safety area grading improvements				100,000		
Saint Joseph	1	Realign taxiway Bravo West			5,250,000			
Saint Joseph	1	Rehabilitate taxiway Alpha			5,000,000			
Saint Joseph	1	Airfield pavement maintenance			900,000			
Saint Joseph	1	Safety area grading		300,000				
Saint Joseph	1	Construct air traffic control tower				5,000,000		
Saint Joseph	1	Airport perimeter fencing					880,000	
Saint Louis - Lambert	6	General aviation apron	4,800,000					
Salem	9	Land acquisition and obstruction removal				400,000		
Sedalia	5	Reconstruct runway 18/36					5,000,000	
Sikeston	10	Relocate taxiway		1,700,000				
Sikeston	10	Apron expansion				800,000		
Sikeston	10	Rehabilitate runway lighting		750,000				

MISSOURI STATEWIDE TRANSPORTATION PROGRAM FY 2010- 2014 AVIATION PROGRAM									
LOCATION	MoDOT DISTRICT	PROJECT DESCRIPTION	7/2009- 6/2010	7/2010- 6/2011	7/2011- 6/2012	7/2012- 6/2013	7/2013- 6/2014		
Spirit of St. Louis	6	Relocate localizer	500,000						
Spirit of St. Louis	6	Construct aircraft hush house	2,800,000						
Spirit of St. Louis	6	Wildlife study		50,000					
Spirit of St. Louis	6	Land acquisition	1,624,000	1,624,000	1,675,000				
Statewide		Scoping and design	1,100,000	1,250,000	1,000,000	1,000,000	1,300,000		
Statewide		ASM system	50,000						
Statewide		5010 Airport Inspections	53,000	53,000					
Statewide		Automated weather observing system; NADIN Access	50,000						
Statewide		Automated weather observing system ongoing maintenance	60,000	60,000	70,000	70,000	70,000		
Statewide		Non-primary airport entitlement program	9,576,000	9,734,000	9,576,000	9,576,000	9,892,000		
Statewide		PCI pavement study	400,000						
Statewide		Air service development	2,222,000	2,222,000	2,222,000	2,222,000	2,222,000		
Statewide		Mobile ARFF trainer	1,800,000						
Steele	10	Airport layout plan; aeronautical survey		130,000					
Sullivan	6	Acquire land for RPZ			2,500,000				
Sullivan	6	Pavement maintenance				200,000			
Taney County	8	Rehabilitate runway lights			350,000				
Tarkio	1	Pavement maintenance			200,000				
Tarkio	1	Land acquisition & obstruction removal				175,000			
Tarkio	1	Extend runway; construct partial parallel taxiway					1,600,000		
Trenton	2	Pavement maintenance & lighting improvements		500,000					
Unionville	2	Airport layout plan	65,000						
Van Buren	9	Rehabilitate runway, taxiway and apron		614,000					

MISSOURI STATEWIDE TRANSPORTATION PROGRAM FY 2010- 2014 AVIATION PROGRAM								
LOCATION	MoDOT DISTRICT	PROJECT DESCRIPTION	7/2009- 6/2010	7/2010- 6/2011	7/2011- 6/2012	7/2012- 6/2013	7/2013- 6/2014	
Warrensburg	4	Relocate apron and parallel taxiway to runway 18/36, construct access road	4,500,000					
Warrensburg	4	Acquire land for runway extension		1,500,000				
Warrensburg	4	Runway 13/31 rehabilitation			250,000			
Warrensburg	4	Extend runway 18/36				9,200,000		
Warsaw	5	Parallel taxiway, VGSIs, grading	1,600,000					
Warsaw	5	Extend runway				1,600,000		
Washington	3	Apron and taxilane rehabilitation	1,100,000					
Washington	3	Land acquisition and obstruction removal		620,000				
Washington	3	Construct taxiway, apron, and access road					1,800,000	
West Plains	9	Reconstruct hangar area pavement			350,000			
West Plains	9	Construct partial parallel taxiway			1,300,000			
West Plains	9	Pavement maintenance				663,000		
West Plains	9	Perimeter fencing				577,000		
Willow Springs	9	Pavement maintenance		130,000				
TOTAL			60,107,000	46,529,000	51,753,000	50,450,000	48,364,000	

Railroads

Missouri is located in the central corridors of the nation's railroad transportation system, with St. Louis and Kansas City being the second and third largest rail hubs in the nation, behind only Chicago, IL. Approximately 60 percent of the freight products entering Missouri, both raw materials and finished products, are moved into Missouri on the rail system. The rail system is also critical to the nation's passenger rail transportation and Missouri's passenger service between St. Louis and Kansas City.

The MoDOT Multimodal Division administers the state's railroad program. This program includes freight rail regulation, passenger rail, light rail safety regulation, highway/rail crossing safety, rail/highway construction, and railroad safety inspection and outreach.

<u>Passenger Rail</u> – Two round-trips per day are currently provided between St. Louis and Kansas City (*Missouri River Runner*), with stops in Kirkwood, Washington, Hermann, Jefferson City, Sedalia, Warrensburg, Lee's Summit and Independence. In FY 08, service was provided to more than 138,000 passengers. There is not a dedicated funding source for passenger rail. Passenger rail is subject to legislative general revenue appropriation each year.

In FY 09, Amtrak's cost of providing the service was \$8,000,000 and the Missouri General Assembly appropriated \$8,000,000 for the service. In FY 10, Amtrak's cost of providing the service will be approximately \$8,800,000. The Missouri General Assembly has been asked to appropriate that amount.

The passenger rail route is owned and maintained by the Union Pacific Railroad. During calendar year 2009, the railroad has scheduled major track work projects. The projects include cross-tie replacement, track undercutting and curve rail replacement. These projects could affect how the service operates and may require alternate schedules of trains in certain situations.

Highway/Rail Crossing Safety Program - There are approximately 3,900 public highway/rail crossings in Missouri. These crossings are evaluated and ranked annually according to a hazard exposure index that considers such items as train traffic and speed, vehicle traffic and speed, crossing accident history, and sight distance. Each year, there are approximately \$5.9 million of FHWA Surface Transportation Program Safety Funds, and approximately \$1.2 million state funds from the state Grade Crossing Safety Account available to address safety issues at these crossings. The Grade Crossing Safety Account funds are created from a state motor vehicle licensing fee. On the average, it costs \$200,000 - \$250,000 per crossing for highway/rail safety improvements, resulting in improvement to approximately 30 to 35 crossings per year. Project improvements typically include the installation of railroad crossing signal devices, and may vary in scope and completion dates depending on funding availability and programming restrictions, each fiscal year. A project may also last for a duration of more than one, two or more fiscal years due to funding restrictions and other unanticipated events. Since 1976, this program has resulted in an 81 percent decrease in crashes; a 76 percent decrease in fatalities; and an 83 percent decrease in injuries.

Railroad Acronyms

AM Arkansas and Missouri Railroad Company

BGKX Belton-Grandview Railway
BSR Branson Scenic Railway
BNSF Railway Company

CMR Central Midland Railway Company
COLT Columbia Terminal Railroad Company

DM&E Dakota, Minnesota & Eastern Railroad Corporation

KAW Kaw River Railroad

KCS Kansas City Southern Railway Company KCT Kansas City Terminal Railway Company

MRS Manufacturers' Railway Company

MNA Missouri & Northern Arkansas Railroad Company

MVP Missouri Valley Park Switching Service NS Norfolk Southern Railway Company

OVA Ozark Valley Railroad

SLIM St. Louis Iron Mountain Railroad

SE SEMO Port Railroad, Inc.

TRRA Terminal Railroad Association of St. Louis

UP Union Pacific Railroad Company

MISSOURI STATEWIDE TRANSPORTATION PROGRAM FY 2010- 2014 PASSENGER RAIL AND HIGHWAY/RAIL CROSSING SAFETY PROGRAM **MoDOT** 7/2009-7/2010-7/2011-7/2012-7/2013-LOCATION PROJECT DESCRIPTION **DISTRICT** 6/2010 6/2011 6/2012 6/2013 6/2014 St. Louis to Kansas City Continue operation and provide State Supported Passenger Rail Service equipment capital share cost of 4.5.6 9.200.000 9.600.000 10.000.000 10.400.000 8.800.000 Amtrak (National Railroad Passenger Corporation) service between St. Louis-Kansas City (Missouri River Runner) trains St. Louis to Kansas City Advertising/promotional costs for the State Supported Passenger Rail Service ΑII 125,000 125,000 125,000 125,000 125,000 St. Louis - Kansas City corridor Amtrak (National Railroad Passenger Corporation) St Louis, MO - Kansas City, MO Rail/highway crossing hazard UP track improvements from St Louis to Kansas City elimination: environmental & 4. 5. 6 14.100.000 MoDOT UP Capacity Study (subject to ARRA) preliminary engineering study; track appropriation) infrastructure improvements Missouri Amtrak passenger stations (Kansas City-Independence-Lee's Summit-Station repairs/improvements to 2.4.5.6.8 Warrensburg 25.000 25.000 25.000 25.000 25.000 Missouri Amtrak passenger stations Sedalia-Jefferson City-Hermann-Washington-Kirkwood St. Louis-La Plata-Poplar Bluff) Rail/highway crossing hazard elimination; feasibility study; St. Louis to Kansas City environmental & preliminary Planning funds for high speed rail corridor 4.5.6 engineering study; infrastructure 2,000,000 2.000.000 2.000.000 2.000.000 2.000.000 improvements; equipment acquisition for St. Louis to Kansas City route 60th Ln - in Halls. Buchanan Co - BNSF 1 Install active warning devices 200.000 DOT# 095 227F Bethel Rd - near Halls. Buchanan Co - BNSF 1 Install active warning devices 200,000 DOT# 095 228M Cotton Wood Rd- near French, Buchanan Co- BNSF 1 Install active warning devices 200.000 DOT# 095 230N Pettit St - near French. Buchanan Co - BNSF 1 Install active warning devices 200,000 DOT# 095 232C Prairie Rd - near Forbes, Holt Co - BNSF Install active warning devices, 1 325.000 DOT# 070 160E close one crossing Francis St - in St Joseph, Buchanan Co- BNSF LED's and install constant warning 1 80.000 DOT# 063 122D circuitry St Joseph. Buchanan Co - BNSF DOT# 063 121W - 4th Street Install active warning devices and 1 175,000 DOT# 063 116A - Monterey St closure of crossings DOT# 063 118VA - Mitchell St

MISSOURI STATEWIDE TRANSPORTATION PROGRAM FY 2010- 2014 PASSENGER RAIL AND HIGHWAY/RAIL CROSSING SAFETY PROGRAM 7/2009-**MoDOT** 7/2010-7/2011-7/2012-7/2013-LOCATION PROJECT DESCRIPTION **DISTRICT** 6/2010 6/2011 6/2012 6/2013 6/2014 Old Hwy 59 - near St Joseph, Buchanan Co - BNSF 1 Upgrade active warning devices 380.000 (DOT# 095 211J) US 59. Buchanan Co- BNSF 1 Various improvements 450,000 450,000 Various crossings Unity Rd - near Lock Springs, Daviess Co - UP 220.000 1 Install active warning device DOT# 605 609M NW DesMoines Rd - near Lock Springs, Caldwell Co -250.000 1 Install active warning devices UP DOT# 605 620M Banner Ln - near Gibbs, Adair Co - BNSF 2 Install active warning devices 200,000 DOT# 005 081U Lantern St - in La Plata, Adair Co - BNSF 25,000 2 Upgrade active warning devices DOT# 005 086D Owensby St -in La Plata, Macon Co - BNSF 2 Upgrade active warning devices 25,000 DOT# 005 089Y MO 156 - near La Plata. Macon Co - BNSF 2 25,000 Upgrade active warning devices DOT# 005 091A Indiana PI - near La Plata, Macon Co - BNSF 2 Install active warning devices 200.000 DOT# 005 092G Iceberg PI - near La Plata, Macon Co - BNSF 2 Upgrade active warning devices 25.000 DOT# 005 094V Hilton Ave - in La Plata. Macon Co - BNSF 2 Upgrade active warning devices 25.000 DOT# 005 095C Helium St - in La Plata, Macon Co - BNSF 2 Install active warning devices 200,000 DOT# 005 097R Hauser St - in Marceline, Chariton Co - BNSF Upgrade active warning 200,000 2 devices/grade separation feasibility DOT# 005 142H Crocker St - in Marceline. Chariton Co - BNSF Upgrade active warning 200.000 2 devices/grade separation feasibility DOT# 005 143P Santa Fe Ave - in Marceline, Chariton Co - BNSF Upgrade active warning 200.000 2 DOT# 005 144W devices/grade separation feasibility Upgrade active warning devices: Rt. B - in Higbee, Randolph Co - KCS 200,000 close Randolph St. (DOT# 293 2 DOT# 293 394A 392L): Coates St - in Moberly, Randolph Co - NS 2 Feasibility study/grade separation 190.000 DOT# 483 697J

MISSOURI STATEWIDE TRANSPORTATION PROGRAM FY 2010- 2014 PASSENGER RAIL AND HIGHWAY/RAIL CROSSING SAFETY PROGRAM MODOT 7/2009- 7/2010- 7/2

PASSENGER RAIL AND HIGHWAY/RAIL CROSSING SAFETY PROGRAM									
LOCATION	MoDOT DISTRICT	PROJECT DESCRIPTION	7/2009- 6/2010	7/2010- 6/2011	7/2011- 6/2012	7/2012- 6/2013	7/2013- 6/2014		
Bourqmond Ave - near Brunswick, Chariton Co - NS DOT# 483 767W	2	Install active warning devices	150,000						
Quincy St - in Brunswick, Chariton Co - NS DOT# 483 770E	2	Upgrade active warning devices	150,000						
Polk St - in Brunswick, Chariton Co - NS DOT# 483 774G	2	Upgrade active warning devices	150,000						
Fremont St - in Brunswick, Chariton Co - NS DOT# 483 779R	2	Upgrade active warning devices	150,000						
CR 214 - in Glasgow, Howard Co - KCS DOT# 293 421U	2	Install active warning devices		160,000					
Odell St - in Marshall, Saline Co - KCS DOT# 293 465U	2	Upgrade active warning devices		160,000					
Miami St - in Marshall, Saline Co - KCS DOT# 293 471X	2	Upgrade active warning devices		160,000					
Benton St - in Marshall, Saline Co - KCS DOT# 293 470R	2	Upgrade active warning devices		160,000					
Boyd St - in Marshall, Saline Co - KCS DOT# 293 468P	2	Upgrade active warning devices		160,000					
Marshall, Saline Co - KCS DOT# 293 467H – English St DOT 293 466B – Jefferson St – close DOT#293 469W – Lyons St	2	Upgrade active warning devices		200,000					
Route W - near Bogard, Carroll Co - BNSF DOT# 068 814K	2	Upgrade active warning devices	200,000						
County Roads - west of Carrollton, Carrol Co – BNSF/NS	2	Various closures and upgrades	1,200,000						
Route DD - near Rensselaer, Ralls Co - NS DOT# 480 644A	3	Upgrade active warning devices	200,000						
CR 963 - near Thompson, Audrain Co - KCS DOT# 293 353V	3	Install active warning devices		160,000					
Rensellear (near), Ralls Co - NS DOT# 480 636H - Spruce Trail Rd DOT# 480 637P - Rensellear Lane DOT# 480 638W - Elm Road (near)	3	Install active warning devices and close two crossings	160,000						
CR 935 - near Thompson, Audrain Co - NS DOT# 483 646Y	3	Install active warning devices	160,000						

MISSOURI STATEWIDE TRANSPORTATION PROGRAM FY 2010- 2014 PASSENGER RAIL AND HIGHWAY/RAIL CROSSING SAFETY PROGRAM **MoDOT** 7/2009-7/2010-7/2011-7/2012-7/2013-LOCATION PROJECT DESCRIPTION DISTRICT 6/2010 6/2011 6/2012 6/2013 6/2014 Main St - - near Thompson, Audrain Co - NS 3 Upgrade active warning devices 160.000 DOT# 483 648M CR 963 - near Thompson, Audrain Co - NS 3 Install active warning devices 160,000 DOT# 483 652C Main St - in Monroe City, Monroe Co - BNSF 3 200.000 Upgrade active warning devices DOT# 072 688A Powell Rd - in Rutledge, Scotland Co - BNSF 3 Upgrade warning devices 200,000 DOT# 005 045Y S Main St - in Hannibal, Marion Co - NS 3 Upgrade active warning devices 200,000 DOT# 480 609L Upgrade from private industrial to Trackside Dr - near Winfield, Lincoln Co - BNSF 3 public active. Construct active 250,000 DOT# 068 762V warning devices Upgrade active warning devices at Main St - in Madison, Monroe, Co - NS 250.000 State Rt 151 crossing; close Main St DOT# 480 712Y - close crossing 3 DOT# 480 713F - State Rt 151 - upgrade devices crossing CR 42 - near Baring, Knox Co - BNSF 3 Install active warning devices 200,000 DOT# 005 052J Route M -in Rutledge, Scotland Co - BNSF 3 Upgrade active warning devices 25,000 DOT# 005 047M Install active warning devices CR 12 - near Martinsburg, Montgomery Co - NS 3 relocated from Mexico Road closed 150.000 DOT# 483 617N crossing MO 92 - near Kearney, Clay Co - KAW Install/relocate active warning 4 100,000 DOT# 079 338G device 139th St - in Grandview, Jackson Co - KCS Install/relocate active warning 4 75,000 DOT# 672 591K device 299th St - near West Line, Cass Co - KCS 4 Install active warning devices 200.000 DOT# 329 845G Wyoming St - in Pleasant Hill, Cass Co - UP 4 Upgrade active warning devices 25,000 DOT# 441 984F Commercial St - in Pleasant Hill. Cass Co - UP 4 Upgrade active warning devices 25.000 DOT# 441 986U Walker St - in Pleasant Hill, Cass Co - UP 4 Upgrade active warning devices 25.000 DOT# 441 990J

MISSOURI STATEWIDE TRANSPORTATION PROGRAM FY 2010- 2014 PASSENGER RAIL AND HIGHWAY/RAIL CROSSING SAFETY PROGRAM **MoDOT** 7/2009-7/2010-7/2011-7/2012-7/2013-LOCATION PROJECT DESCRIPTION DISTRICT 6/2010 6/2011 6/2012 6/2013 6/2014 Karg Rd - near Pleasant Hill, Cass Co - UP 4 Install active warning devices 200.000 DOT# 441 991R Francy Rd - near Pleasant Hill, Cass Co - UP 4 Install active warning devices 200.000 DOT# 441 993F Rogers Rd - near Strasburg, Cass Co - UP 4 Install active warning devices 200.000 DOT# 441 994L Beattie Rd - near Strasburg, Cass Co - UP 4 Install active warning devices 200,000 DOT# 441 995T Rt. E - near Strasburg, Cass Co - UP 4 Upgrade active warning devices 200.000 DOT# 441 001C CR 1971 - near Strasburg, Johnson Co - UP 4 Install active warning devices 200.000 DOT# 442 005E Rt. AA - near Kingsville, Johnson Co - UP 4 Upgrade active warning devices 250.000 DOT# 442 006L Olive St - in Kingsville, Johnson Co - UP 4 Upgrade active warning devices 200.000 DOT# 442 008A CR 1601 - near Kingsville, Johnson Co - UP 4 Install active warning devices 200,000 DOT# 442 009G CR 1521 - near Kingsville, Johnson Co - UP 4 Upgrade active warning devices 200.000 DOT# 442 010B CR 1451 - near Holden, Johnson Co - UP 4 Install active warning devices 200.000 DOT# 442 012P MO 131 - near Holden, Johnson Co - UP 25,000 4 Upgrade active warning devices DOT# 442 015K Main St - in Holden, Johnson Co - UP 4 Upgrade active warning devices 25.000 DOT# 442 017Y Pine St - in Holden, Johnson Co - UP 4 Upgrade active warning devices 25.000 DOT# 442 021N Rt. U/2nd St - in Holden, Johnson Co - UP 4 Upgrade active warning devices 25.000 DOT# 442 023C Main St - in Centerview, Johnson Co - UP 4 Upgrade active warning devices 200,000 DOT# 442 034P CR 301 - near Warrensburg, Johnson Co - UP 4 200,000 Install active warning devices DOT# 442 040T

MISSOURI STATEWIDE TRANSPORTATION PROGRAM FY 2010- 2014 PASSENGER RAIL AND HIGHWAY/RAIL CROSSING SAFETY PROGRAM 7/2011-**MoDOT** 7/2009-7/2010-7/2012-7/2013-LOCATION PROJECT DESCRIPTION DISTRICT 6/2010 6/2011 6/2012 6/2013 6/2014 Washington St - in Warrensburg, Johnson Co - UP 4 Upgrade active warning devices 25,000 DOT# 442 044V Holden St - in Warrensburg, Johnson Co - UP 4 Upgrade active warning devices 25,000 DOT# 442 047R Mitchell St - in Warrensburg, Johnson Co - UP 4 25.000 Upgrade active warning devices DOT# 442 056P Ridgeview Rd - in Warrensburg, Johnson Co - UP 4 Upgrade active warning devices 25,000 DOT# 442 057W Devasher St - in Warrensburg, Johnson Co - UP 4 Upgrade active warning devices 25,000 DOT# 442 058D CR 501 - near Montserrat, Johnson Co - UP 4 Upgrade active warning devices 25,000 DOT# 442 063A CR 115 - near Montserrat, Johnson Co - UP 200.000 4 Install active warning devices DOT# 442 064G CR 651 - near Montserrat, Johnson Co - UP 200,000 4 Upgrade active warning devices DOT# 442 065N MO 58/W. Wye - in Pleasant Hill, Cass Co - MNA 4 Upgrade active warning devices 150.000 DOT# 442 989T Rt. P - near Pleasant Hill. Cass Co - MNA 4 Upgrade active warning devices 150.000 DOT# 442 998S Orr Rd - near Pleasant Hill, Cass Co - MNA 4 Install active warning devices 200,000 DOT# 443 002M 227th St - near Harrisonville, Cass Co - MNA 4 Install active warning devices 200.000 DOT# 443 006P 235th St - near Harrisonville, Cass Co - MNA 4 Install active warning devices 200,000 DOT# 443 007W Independence St - in Harrisonville, Cass Co - MNA 4 Upgrade active warning devices 150.000 DOT# 443 009K 307th St - near Archie, Cass Co - MNA 4 Install active warning devices 200,000 DOT# 443 025U Rt. A/High School Ave - in Archie, Cass Co - MNA 4 Upgrade active warning devices 150,000 DOT# 443 029W Pine St - in Archie. Cass Co - MNA 4 Upgrade active warning devices 150.000 DOT# 443 032E

MISSOURI STATEWIDE TRANSPORTATION PROGRAM FY 2010- 2014 PASSENGER RAIL AND HIGHWAY/RAIL CROSSING SAFETY PROGRAM 7/2011-**MoDOT** 7/2009-7/2010-7/2012-7/2013-LOCATION PROJECT DESCRIPTION DISTRICT 6/2010 6/2011 6/2012 6/2013 6/2014 92nd St - in Hardin, Ray Co - NS 200,000 4 Install active warning devices DOT# 483 834N CR 307 - near Henrietta, Ray Co - NS 4 Install active warning devices 200.000 DOT# 483 837J Pryor Rd - near Henrietta, Ray Co - NS 4 Install active warning devices 200.000 DOT# 483 844U CR 336 - near Camden, Ray Co - NS 4 Install active warning devices 200,000 DOT# 483 850X Minneville Rd (Arlington) - near Birmingham, Clay Co -200.000 4 Upgrade active warning devices NS DOT# 483 894X Atlantic Ave - in North Kansas City, Clay Co - NS 4 Upgrade active warning devices 200,000 DOT# 483 906P Spore Rd - near Missouri City, Clay Co - NS 4 Install active warning devices 200.000 DOT# 916 974R Pig Lane - near Floyd, Ray Co - BNSF 4 Install active warning devices 200.000 DOT# 005 357G 17th St - in Kansas City, Jackson Co - KCS 4 Upgrade active warning devices 25,000 DOT# 329 761L NE 140th near Mosby, Clay Co -UP 4 Install active warning devices 200.000 DOT# 605 519N MO 127/Main St - in LaMonte, Pettis Co - UP 5 200,000 Upgrade active warning devices DOT# 442 090W Rt. T - near Dresden, Pettis Co - UP 5 Upgrade active warning devices 25.000 DOT# 442 097U Rt. MM - near Dresden. Pettis Co - UP 5 Upgrade active warning devices 25,000 DOT# 442 101G Rissler Rd - near Sedalia, Pettis Co - UP 5 Upgrade active warning devices 200,000 DOT# 442 149J Rt. TT - near Smithton. Pettis Co - UP 5 Upgrade active warning devices 200.000 DOT# 442 151K Spur 5/Washington St - in Smithton, Pettis Co - UP 5 Upgrade active warning devices 25,000 DOT# 442 157B Rt. W - near Smithton, Pettis Co - UP 5 Upgrade active warning devices 25,000 DOT# 442 159P

MISSOURI STATEWIDE TRANSPORTATION PROGRAM FY 2010- 2014 PASSENGER RAIL AND HIGHWAY/RAIL CROSSING SAFETY PROGRAM 7/2009-**MoDOT** 7/2010-7/2011-7/2012-7/2013-PROJECT DESCRIPTION LOCATION DISTRICT 6/2010 6/2011 6/2012 6/2013 6/2014 Florence Rd - near Smithton, Pettis Co - UP 5 200.000 Install active warning devices DOT# 442 160J Morgan Co. Dr - near Otterville, Cooper Co - UP 5 Upgrade active warning devices 200.000 DOT# 442 165T Industrial Dr - in Jefferson City, Cole Co - UP 5 Install active warning devices 200.000 DOT# 442 661N Paris Rd - in Columbia, Boone Co - COLT 5 Upgrade active warning devices 25,000 DOT# 480 778Y Boat Ramp Rd - in Hermann, Gasconade Co - UP Upgrade active warning 5 25.000 DOT# 442 786N devices/quiet zone Feltes Rd - in West Alton, St. Charles Co - BNSF 6 Install active warning devices 200,000 DOT# 072 843C 200,000 Brentwood Blvd - in Webster Groves, St. Louis Co - UP 6 Install active warning devices DOT# 425 018L Springfield Rd - near St Clair, Franklin Co - BNSF 6 Install active warning devices 200,000 DOT# 664 378S McDonnell Blvd - in Hazelwood, St. Louis Co - NS 6 Upgrade active warning devices 230.000 DOT# 480 292W Holmes Ave - in Kirkwood, St. Louis Co - UP Upgrade active warning 6 25,000 devices/quiet zone DOT# 425 001H Leffingwell Ave - in Kirkwood, St. Louis Co - UP Upgrade active warning 6 25,000 DOT# 425 003W devices/quiet zone Taylor Ave - in Kirkwood, St. Louis Co - UP Upgrade active warning 6 25.000 DOT# 425 006S devices/quiet zone Kirkwood Rd - in Kirkwood, St. Louis Co - UP Upgrade active warning 6 25,000 devices/quiet zone DOT# 425 014J Geyer Rd - in Kirkwood, St. Louis Co - UP Upgrade active warning 6 25,000 DOT# 425 696P devices/quiet zone Big Bend/Geyer Rd - in Kirkwood, St. Louis Co - BNSF 6 Upgrade active warning devices 25,000 DOT# 664 306N Last St - in Barnhart, Jefferson Co - BNSF 6 Install active warning devices 200.000 DOT# 663 860B

200,000

Install active warning devices at

East St; close East Marriot St

6

Barnhart, Jefferson Co - BNSF

DOT# 663 859G - E Marriot St - close

DOT# 663 860B - Fast St

MISSOURI STATEWIDE TRANSPORTATION PROGRAM FY 2010- 2014 PASSENGER RAIL AND HIGHWAY/RAIL CROSSING SAFETY PROGRAM 7/2011-**MoDOT** 7/2009-7/2010-7/2012-7/2013-LOCATION PROJECT DESCRIPTION DISTRICT 6/2010 6/2011 6/2012 6/2013 6/2014 Rt. Y - near Amsterdam, Bates Co - KCS 7 Upgrade active warning devices 150,000 DOT# 329 876F Main St - in Amsterdam, Bates Co - KCS 7 Upgrade active warning devices 200,000 DOT# 329 880V Rt. A/Hume St - in Hume, Bates Co - KCS 7 200.000 Upgrade active warning devices DOT# 329 904G Farm Rd 1100 - near Monett, Barry Co - BNSF 7 Install active warning devices 200,000 DOT# 673 326Y Morrow Mill Rd - in Carthage, Jasper Co - MNA 7 Install active warning devices 200,000 DOT# 435 217R River St - in Carthage, Jasper Co - MNA 7 Install active warning devices 200,000 DOT# 435 225H Juniper St - in Carthage, Jasper Co - MNA 7 Install active warning devices 200,000 DOT# 443 267P - and close adjacent crossing Rt. V/Main St - in Stotesbury, Vernon Co - KCS 7 Upgrade active warning devices 200,000 DOT# 329 929C Rt. H/8th St - in Richards, Vernon Co - KCS 7 Upgrade active warning devices 200.000 DOT# 329 937U 3rd St - in Richards, Vernon Co - KCS 7 Install active warning devices 200,000 DOT# 329 939H Rt. KK - near Richards, Vernon Co - KCS 7 Upgrade active warning devices 200,000 DOT# 329 956Y Rt. FF - near Oskaloosa, Vernon Co - KCS 7 Upgrade active warning devices 100.000 DOT# 329 961V Rt. KK - near Oskaloosa, Barton Co - KCS 7 Upgrade active warning devices 100,000 DOT# 329 972H Oak/33 Rd - in Mulberry, Barton Co - KCS 7 Install active warning devices 200.000 DOT# 329 981G CR 2185 - near Aurora, Lawrence Co - MNA 7 Install active warning devices 200,000 DOT# 435 117L Rt. AA - near Adrian, Bates Co - MNA 7 Upgrade active warning devices 150,000 DOT# 443 041D Rt. F - near Passaic. Bates Co - MNA 7 Upgrade active warning devices 150.000 DOT# 443 056T

MISSOURI STATEWIDE TRANSPORTATION PROGRAM FY 2010-2014 PASSENGER RAIL AND HIGHWAY/RAIL CROSSING SAFETY PROGRAM **MoDOT** 7/2009-7/2010-7/2011-7/2012-7/2013-LOCATION PROJECT DESCRIPTION **DISTRICT** 6/2010 6/2011 6/2012 6/2013 6/2014 County Rd - near Butler, Bates Co - MNA 7 Install active warning devices 200.000 DOT# 443 060H Rt. TT - near Butler. Bates Co - MNA 7 Upgrade active warning devices 150.000 DOT# 443 064K Mill St - in Butler, Bates Co - MNA 7 Upgrade active warning devices 150.000 DOT# 443 066Y Pine St - in Butler, Bates Co - MNA 7 Upgrade active warning devices 150,000 DOT# 443 067F CR - near Butler. Bates Co - MNA 7 Install active warning devices 200.000 DOT# 443 076F CR - near Rich Hill, Bates Co - MNA 7 Install active warning devices 200,000 DOT# 443 099L Rt. EE - near Lamar, Barton Co - MNA 7 Install active warning devices 200.000 DOT# 443 204K SE 13th Rd - near Lamar, Barton Co - MNA 7 Install active warning devices 200,000 DOT# 443 219A Route NN - near Liberal, Barton Co - BNSF 7 Upgrade active warning devices 200,000 DOT# 668 970D Route K - near Liberal, Barton Co - BNSF 7 Upgrade active warning devices 200.000 DOT# 668 965G Central St - in Marionville, Lawrence Co - BNSF 7 Install active warning devices 200,000 DOT# 673 305F Neosho, Newton, Co - KCS DOT# 330 101W - Washington St - upgrade DOT# 330 102D - N college St - upgrade Quiet Zone Improvements DOT# 330 112J - Spring St - upgrade 7 Upgrade active warning devices and 450.000 450.000 DOT# 330 113R - MO 86/McKinley St - upgrade close crossinas DOT# 330 114X - Park St - close DOT 330 118A - Daugherty Rd - close DOT# 330 121H - Industrial Park Rd - close Route M - near Everton, Dade Co - BNSF 7 Upgrade active warning devices 200,000 DOT# 669 781K Central Ave - in Monett, Lawrence Co - BNSF 7 Safety improvements 55.000 DOT# 673 367D Jefferson Ave - in Neosho, Newton Co - BNSF Upgrade active warning 7 150,000 DOT# 668 367T devices/quiet zone

MISSOURI STATEWIDE TRANSPORTATION PROGRAM FY 2010-2014 PASSENGER RAIL AND HIGHWAY/RAIL CROSSING SAFETY PROGRAM 7/2009-**MoDOT** 7/2010-7/2011-7/2012-7/2013-LOCATION PROJECT DESCRIPTION DISTRICT 6/2010 6/2011 6/2012 6/2013 6/2014 Baxter Rd - in Neosho, Newton Co - BNSF Upgrade active warning 7 150.000 DOT# 668 370B devices/quiet zone Farm Rd 2200 - near Marionville, Lawrence Co - BNSF 7 Install active warning devices 200.000 DOT# 673 308B Murphy Blvd - near Joplin, Jasper Co - MNA 7 Install active warning devices 200.000 DOT# 669 557A Joplin, Newton Co - KCS Close Connecticut Ave at-grade DOT# 330 059A - Connecticut Ave - bridge over crossing and replace with bridge 7 360.000 40.000 over railroad: close New Hampshire railroad DOT# 330 058T - New Hampshire Ave - close Ave at-grade crossing Porter Rd - near Rogersville, Webster Co - BNSF 8 Install active warning devices 200.000 DOT# 667 623D BoxSchool LoopWest - near Diggins, Webster Co -Install active warning devices and **BNSF** 8 300,000 improve roadway, move crossing DOT# 667 652N Farm Rd 107 - near Elwood, Greene Co - BNSF 8 Install active warning devices 200.000 DOT# 669 821F Greene and Webster Co - BNSF 8 200,000 Various improvements 200.000 200.000 200.000 Various crossings Route EE - near Bois D'Arc. Greene Co - BNSF 8 Upgrade active warning devices 200.000 DOT# 669 815C Chestnut Expressway - in Springfield, Greene Co -8 Upgrade active warning devices **BNSF** 25,000 DOT# 664 102C Chestnut Expressway - in Springfield, Greene Co -BNSF 8 Upgrade active warning devices 25,000 DOT# 664 146C Division St - in Springfield, Greene Co - BNSF 8 Upgrade active warning devices 100,000 DOT# 664 151Y National St - in Springfield, Greene Co - BNSF 8 Upgrade active warning devices 100.000 DOT# 664 116K National St - in Springfield, Greene Co - BNSF 8 Upgrade active warning devices 100,000 DOT# 664 172S Calhoun St - in Springfield, Greene Co - BNSF 8 Install active warning devices 200,000 DOT# 664 149X Locust St - in Springfield, Greene Co - BNSF 8 Install active warning devices 200.000

DOT# 664 152F

MISSOURI STATEWIDE TRANSPORTATION PROGRAM FY 2010- 2014 PASSENGER RAIL AND HIGHWAY/RAIL CROSSING SAFETY PROGRAM 7/2009-**MoDOT** 7/2010-7/2011-7/2012-7/2013-LOCATION PROJECT DESCRIPTION DISTRICT 6/2010 6/2011 6/2012 6/2013 6/2014 Fort St - in Springfield, Greene Co - BNSF 8 Install active warning devices 200.000 DOT# 664 145V Webster St - in Springfield, Greene Co - BNSF 8 Install active warning devices 200.000 DOT# 664 148R Royal Road - near Norwood, Wright Co - BNSF 8 Install active warning devices 200.000 DOT# 667 694A Close crossing and upgrade active Hawk St - in Norwood, Wright Co - BNSF 25,000 8 warning devices at adjacent DOT# 667 691E crossina Mansfield, Wright Co - BNSF 8 LED upgrades 40.000 Quiet Zone West Plains, Howell Co - BNSF 9 LED upgrades 100,000 Quiet Zone Route FF - near Sullivan, Crawford Co - BNSF 9 Install active warning devices 200,000 DOT# 664 415S Pine Grove Rd - in Willow Springs, Howell Co - BNSF 9 Upgrade active warning devices 200,000 DOT# 667 860P St. James, Phelps Co - BNSF DOT # TBD - Nelson Park Dr - new crossing DOT#664 577U - CR 3590 - close Install new crossing 400.000 DOT# 664 584E - CR 3390 - close 9 Close 2 crossings DOT#664 580C - MO 68 - upgrade Upgrade 3 crossings DOT# 664 581J – Meramec - upgrade DOT# 664 579H - Seymour - upgrade Upgrade from private to public Landers Rd - near Sullivan, Crawford Co - BNSF 200,000 9 crossing and install active warning DOT# 664 414K devices Warm Fork Rd - in Thayer, Oregon Co - BNSF 9 Close crossing, replace bridge 190.000 DOT# 667 803B CR 717 - near Dexter, Stoddard Co - UP 10 Upgrade active warning devices 200.000 DOT# 446 346L CR 266 - near Hayti, Pemiscot Co - BNSF 10 Install active warning devices 200,000 DOT# 665 542W Sikeston, Scott Co - BNSF 10 Various upgrades and closures 200.000 Various crossings CR 411 - near Oran, Scott Co - BNSF Relocate equipment/upgrade active 10 150,000 DOT# 665 641U warning devices

MISSOURI STATEWIDE TRANSPORTATION PROGRAM FY 2010- 2014 PASSENGER RAIL AND HIGHWAY/RAIL CROSSING SAFETY PROGRAM **MoDOT** 7/2009-7/2010-7/2011-7/2012-7/2013-LOCATION PROJECT DESCRIPTION DISTRICT 6/2010 6/2011 6/2012 6/2013 6/2014 CR 305 - near Illmo, Scott Co - UP 10 Upgrade active warning devices 330,000 DOT# 787 995B CR 326 - near Bell City, Stoddard Co - UP 10 Upgrade active warning devices 100,000 DOT# 789 071D CR 340 - near Bell City, Stoddard Co - UP 10 LED's upgrade 25.000 DOT# 789 073S Rock Ave - near Bell City, Stoddard Co - UP 10 LED's upgrade 25,000 DOT# 789 074Y MO 91 - near Bell City, Stoddard Co - UP 10 LED's upgrade 25.000 DOT# 789 075F CR 331 - near Bell City, Stoddard Co - UP 10 Install active warning devices 200,000 DOT# 789 076M MO 162 - near Portageville, New Madrid Co - BNSF 10 Upgrade active warning devices 200,000 DOT# 665 572N Route A - near Portageville, Pemiscot Co - BNSF 10 Upgrade active warning devices 200,000 DOT# 665 547F Route H - in Matthews, New Madrid Co - BNSF 10 Upgrade active warning devices 200,000 DOT# 665 607M Portageville, New Madrid Co - BNSF 10 Various closures and/or upgrades 500.000 Various crossings Statewide - all railroads LED Upgrades 250,000 250,000 250,000 250,000 250,000 Various LED upgrades Statewide - all railroads 250.000 250,000 250.000 Engineering projects 250.000 250.000 Preliminary/engineering Statewide - all railroads Close crossings 500,000 500,000 500,000 500,000 500,000 Crossing closures Statewide - all railroads Install stop/yield signs; battery 250,000 250,000 250,000 250,000 250,000 Crossing stop/yield signs backup; roadway gates **TOTAL** 14.270.000 14.955.000 6.815.000 3.250.000 1.450.000

Transit Metropolitan Planning Grants Section 5303 and Section 5305

<u>Section 5303 and Section 5305 of Chapter 53, Title 49, U.S.C. Federal Transit Administration</u> – The department administers Federal Transit Administration Section 5303 and Section 5305 (formerly Federal Transit Act Section 8) planning grants for transit planning activities of the seven metropolitan planning areas of East-West Gateway Council of Governments (St. Louis area), Mid-America Regional Council (Kansas City and Lee's Summit areas), Ozark Transportation Organization (Springfield,) and the cities of Joplin, St. Joseph, Columbia and Jefferson City.

Funds are distributed to metropolitan planning organizations (MPOs) based on a federal Census population formula. There is no discretion in the initial distribution of funds, although funds must address identified transit planning activities in a Metropolitan Planning Organization's Unified Planning Work Program. Unused funds can be reallocated to any urbanized area as the department determines.

MoDOT combines their funds in a consolidated planning grant to MPO's with Federal Highway Administration (FHWA) planning (PL) funds to simplify grant administration. Only the Section 5303 and 5305 metropolitan transit planning funds are shown on this page.

		STATE FISCAL YEAR PROJECT BUDGETING					
		7/2009- 6/2010	7/2010- 6/2011	7/2011- 6/2012	7/2012- 6/2013	7/2013- 6/2014	
Section 5303 and 5305	Federal Asst Local Match	1,383,378 345,845	1,383,378 345,845	1,383,378 345,845	1,383,378 345,845	1,383,378 345,845	
	TOTAL	1,729,223	1,729,223	1,729,223	1,729,223	1,729,223	

Urbanized Transit Systems Formula Grants Federal Transit Administration Section 5307 and State Financial Assistance

Section 5307 of Chapter 53, Title 49, U.S.C. Federal Transit Administration — Funds come to Missouri on the basis of a national formula that provides capital assistance to transit systems in urban areas over 200,000 population and both capital assistance and operating assistance to transit systems in small urbanized areas with populations between 50,000 — 200,000. The department allocates funds on behalf of the governor for the small-urbanized areas of Columbia, Joplin, St. Joseph, Jefferson City and Lee's Summit based on the same formula. The Federal Transit Administration allocates funds directly to the St. Louis, Kansas City, and Springfield urbanized areas, including ARRA appropriations.

This federal assistance does not flow through MoDOT. Federal regulations on the use of capital funds for maintenance have been relaxed. Many traditional operating expenses such as major preventative maintenance are now eligible for capital funding. Amounts of Sec. 5307 funds for St. Louis may include some

formula funding for Illinois population and funding for Kansas City and St. Joseph for their Kansas populations.

		7/2009- 6/2010		7/2011- 6/2012	7/2012- 6/2013	7/2013- 6/2014
0	Federal Cost	79,424,696	33,424,696	33,424,696	33,424,696	33,424,696
Section 5307	State Cost	1,365,832	1,365,832	1,365,832	1,365,832	1,365,832
St. Louis	Local Cost	164,220,000	167,504,400	170,854,488	174,271,578	177,757,010
	Total	245,010,528	202,294,928	205,645,016	209,062,106	212,547,538
Section F207	Federal Cost	35,412,427	14,412,427	14,412,427	14,412,427	14,412,427
Section 5307	State Cost	831,780	831,780	831,780	831,780	831,780
Kansas City	Local Cost	49,075,096	50,056,597	51,057,729	52,078,884	53,120,462
•	Total	85,319,303	65,300,804	66,301,936	67,323,091	68,364,669
Continu F207	Federal Cost	5,282,320	2,282,320	2,282,320	2,282,320	2,282,320
Section 5307	State Cost	247,640	247,640	247,640	247,640	247,640
Springfield	Local Cost	4,584,832	5,078,398	5,571,964	5,683,403	5,797,071
	Total	10,114,792	7,608,358	8,101,924	8,213,363	8,327,031
Continu F207	Federal Cost	9,243,739	3,943,739	3,943,739	3,943,739	3,943,739
Section 5307	State Cost	351,890	351,890	351,890	351,890	351,890
Small Urbanized	Local Cost	4,882,893	4,980,552	5,080,163	5,181,766	5,285,401
	Total	14,478,522	9,276,181	9,375,792	9,477,395	9,581,030
Continu F207						
Section 5307	Federal Cost	129,363,182	54,063,182	54,063,182	54,063,182	54,063,182
	State Cost	2,797,142	2,797,142	2,797,142	2,797,142	2,797,142
	Local Cost	222,762,821	227,619,947	232,564,344	237,215,631	241,959,944
TOTAL	Total	354,923,145	284,480,271	289,424,668	294,075,955	298,820,268

Discretionary Transit Capital Grants Section 5309 – Bus and Bus Facilities

Section 5309 of Chapter 53, Title 49, U.S.C. Federal Transit Administration — Section 5309 is a national discretionary capital grant program funded from the Mass Transit Account of the Highway Trust Fund. It restricts funds to capital assistance for general public transportation systems and/or systems that provide community-wide assistance to all persons with disabilities. These funds are applicable statewide. Eligible recipients of Section 5309 assistance are public entities and not-for-profit organizations that provide general public transit services. Section 5309 assistance has become the major source of funding transit capital projects throughout the state. Capital purchases are funded with 80 percent federal and 20 percent local funds. ARRA appropriations flowing through Section 5309 are 100 percent federal.

		STATE FISCAL YEAR PROJECT BUDGETING				G
		7/2009- 6/2010	7/2010- 6/2011	7/2011- 6/2012	7/2012- 6/2013	7/2013- 6/2014
Section 5309	Federal Asst Local Match	30,000,000 5,000,000	20,000,000 5,000,000	20,000,000 5,000,000	20,000,000 5,000,000	20,000,000 5,000,000
	TOTAL	35,000,000	25,000,000	25,000,000	25,000,000	25,000,000

Since 1993 (with the exceptions of 2002, 2006 and 2007), Missouri's Congressional delegation has been able to earmark appropriations of Section 5309 funds on a statewide basis to Missouri for buses and bus facilities. MoDOT administers funding from the statewide appropriation as well as funding designated for rural transit providers.

First priority is given to vehicle purchases; second priority is given to transit support equipment; and third priority is given to facilities.

Within the vehicle category, first priority is given to replacement vehicles that have met federal standards for useful life. Vehicles to expand service are the second priority.

Availability of local matching funds and sufficient funds to operate vehicles over their useful life must be demonstrated prior to award.

Elderly and Persons with Disabilities Capital Assistance Program Federal Transit Administration – Section 5310

Section 5310 of Chapter 53, Title 49, U.S.C. Federal Transit Administration — Section 5310 funds provide capital assistance for non-profit organizations that provide service to senior citizens and persons with disabilities. Missouri receives an annual statewide allocation of federal assistance to purchase vehicles, primarily vans. Capital assistance is 80 percent federal and 20 percent local. Beginning in state FY 2008 with FFY 2007 funds, projects to be funded by Section 5310 must be derived from a locally developed, coordinated public transit — human services transportation plan.

		STATE FISCAL YEAR PROJECT BUDGETING				ING
		7/2009- 6/2010	7/2010- 6/2011	7/2011- 6/2012	7/2012- 6/2013	7/2013- 6/2014
Section 5310	MoDOT Administered Federal Funds Local Match	2,655,250 663,812 3,319,062	2,655,250 663,812 3,319,062	2,655,250 663,812 3,319,062	2,655,250 663,812 3,319,062	2,655,250 663,812 3,319,062

MoDOT sub-allocates this funding to out-state and to urbanized areas of Columbia, Joplin, Jefferson City, Kansas City, Springfield, St. Joseph and St. Louis based on their respective elderly and disabled persons populations. Each of the urbanized areas has established their own project evaluation criteria.

Non-urbanized funds are programmed directly by the department on the basis of trips provided by the recipient organizations with extra weight given to medical, nutritional and other necessary trips. Replacement vehicles are given a priority over expansion vehicles. Financial capability to provide the local match and operate the vehicles must be demonstrated.

Non-Urbanized Area Public Transportation Formula Grants Federal Transit Administration Section 5311 and State Funds

<u>Section 5311 of Chapter 53, Title 49, U.S.C. Federal Transit Administration</u> – Section 5311 provides capital and operating assistance to public transportation systems in non-urbanized areas. A non-urbanized area is an area outside a city of 50,000 or more inhabitants and its densely settled fringe areas. Section 5311 projects include planning and technical studies, system design, capital acquisition, and assistance in defraying operating losses. Intercity over-the-road bus services also are eligible for funding.

Eligible recipients of Section 5311 assistance include public bodies, private not-for-profit corporations and operators of service that provide general public transportation services. Private for-profit providers of service are eligible through purchase of service agreements with a local public body for the provision of public transportation services. For-profit intercity carriers are also eligible.

Planning, program administration, marketing, training and related technical studies are currently funded entirely with federal funds. Capital projects are funded 80 percent federal and 20 percent local. ARRA appropriations flowing through Section 5311 for capital projects are 100 percent federal. Operating assistance projects may receive up to 50 percent of their net loss from the federal grant.

		STATE FISCAL YEAR PROJECT BUDGETING				ETING
		7/2009- 6/2010	7/2010- 6/2011	7/2011- 6/2012	7/2012- 6/2013	7/2013- 6/2014
Section 5311	Federal Asst State Asst Passenger Revenue Local Govt Revenue	34,776,120 1,105,407 262,000 5,000,000	13,776,120 1,105,407 262,000 5,000,000	13,776,120 1,105,407 262,000 5,000,000	13,776,120 1,105,407 262,000 5,000,000	13,776,120 1,105,407 262,000 5,000,000
	TOTAL	41,143,527	20,143,527	20,143,527	20,143,527	20,143,527

MoDOT administers these Sec. 5311 federal funds for eligible transit program costs. State funds are 100 percent of the appropriation with 3 percent held in the governor's reserve. MoDOT does not handle local matching funds. Changes in individual contract amounts up to 10 percent may be made as circumstances warrant.

Fisca	al Year 2009 Grante	es		
Section 5311 Grantees	MoDOT Dist	Federal (\$)	State (\$)	Total (\$)
Cape Girardeau County Transit Authority	10	600,000	23,545	623,545
City of Bloomfield	10	38,000	787	38,787
City of Carthage	7	32,000	5,119	37,119
City of Clinton	4	58,000	3,972	61,972
City of El Dorado Springs	7	58,000	1,611	59,611
City of Excelsior Springs	4	65,000	3,901	68,901
City of Houston	9	65,000	851	65,851
City of Lamar	7	49,000	1,785	50,785
City of Marshfield	8	41,000	2,441	43,441
City of Mt. Vernon	7	51,000	1,778	52,778
City of Nevada	7	58,000	3,674	61,674
City of New Madrid	10	54,000	1,423	55,423
City of West Plains	9	78,000	4,636	82,636
Dunklin County Transit Service, Inc.	10	217,000	13,371	230,371
Franklin County Transportation Council, Inc.	6	160,000	18,914	178,914
Licking Bridge Builders, Inc.	9	28,000	594	28,594
Macon Area Chamber of Commerce	2	27,000	2,362	29,362
Mississippi County Transit System	10	131,000	5,416	136,416
OATS, Inc.	1, 2, 3, 4, 5, 6, 7, 8, 9	6,600,000	799,682	7,399,682
Ray County Transportation, Inc.	4	171,000	9,821	180,821
Ripley County Transit, Inc.	9	102,000	5,448	107,448
Scott County Transportation System	10	130,000	16,300	146,300
SERVE, Inc.	5	137,000	4,891	141,891
Southeast Missouri State University	10	130,000	5,373	135,373
Southeast Missouri Transportation Service, Inc.	9,10	1,640,000	156,521	1,796,521
Stoddard County Transit Services, Inc.	10	132,000	11,191	143,191
Section 5311(f) Grantees	MoDOT Dist	Federal (\$)	State (\$)	Total (\$)
Burlington Trailways	1, 2, 9	100,000	0	100,000
Greyhound Lines	1, 3, 4, 5, 6, 7, 8, 9, 10	0	0	0
Jefferson Lines	1, 4, 7	344,000	0	344,000
Ozark Shuttle	1, 2, 3, 8	55,000	0	55,000
TOTAL		11,351,000	1,105,407	12,456,407

Missouri Elderly and Handicapped Transportation Assistance Program

The Missouri Elderly and Handicapped Transportation Assistance Program (MEHTAP) provides state funds to approximately 200 non-profit organizations statewide who offer transportation services to the senior citizens and persons with disabilities at below-cost rates. State general revenue funds are divided among grantees taking into account ridership, costs and alternative services available (208.250 RSMo). Trips weighted by type (medical, essential services, recreation) determine total ridership. Costs are estimated by total vehicle miles operated by each recipient. Weighted trips and vehicle miles are given equal weights in computing a preliminary formula division of funds.

The preliminary formula division is adjusted for alternative services available, local resources and special client needs. Some discretion is exercised to adjust for inequities stemming from longevity in the program.

Each year, project funding is contingent upon receipt of applications from eligible providers and an appropriation from the state legislature. Federal, local and private matching funds of over \$28,000,000 do not flow through MoDOT.

	STATE FISCAL YEAR PROJECT BUDGETING				
	7/2009-	7/2010-	7/2011-	7/2012-	7/2013-
	6/2010	6/2011	6/2012	6/2013	6/2014
MEHTAP State Funds Non-State (other) funds	3,443,732	3,443,732	3,443,732	3,443,732	3,443,732
	28,713,962	28,713,962	28,713,962	28,713,962	28,713,962
TOTAL	32,157,694	32,157,694	32,157,694	32,157,694	32,157,694

Missouri Elderly and Handicapped Transportation Assistance Program Fiscal Year 2009 Allocations

MoDOT District	MEHTAP Grantee	Amount
10	ADAPT	\$4,800
8	Alternative Opportunities, Inc.	\$3,300
10	Altrusa Club RSVP	\$3,120
1	Andrew County Ministries, Inc	\$1,440
7	Area Agency on Aging, Region X	\$39,800
1	Assoc. of Group Homes-Nodaway Co.	\$4,008
7	Barton County Memorial Hospital	\$1,776
6	Bevo Area Community Imp. Corp.	\$10,500
4	Bi-County Service, Inc.	\$5,580
9	Big Springs Sheltered Workshop., Inc.	\$5,436
10	Bootheel Area Ind. Living Services	\$5,100
10	Bootheel Counseling Services	\$12,504
8	Burrell, Inc.	\$10,080
2	Butterfield Youth Services, Inc.	\$17,500
5	Camden County Heart	\$4,500
5	Camden County SB 40 Board	\$4,500
10	Cape Girardeau Comm. Sheltered Wksp.	\$21,000
5	Capital City Area Council for Spec. Serv.	\$4,800
6	Cardinal Ritter Senior Services	\$11,976
4	Casco Area Workshop	\$2,376
5	Central MO Area Agency on Aging	\$100,000
5	Central MO Community Action	\$6,600
7	Cerebral Palsy of Tri-County	\$6,000
4	Child Advocacy Services Center., Inc.	\$6,720
5	Children's Therapy Center	\$15,756
4	Children's TLC	\$1,740
9	Choices for People Center	\$11,400
8	Christian Co. Enterprises, Inc.	\$4,320
10	Community Counseling Center	\$10,800
6	Community Living, Inc.	\$17,305
4	Community of the Good Shepherd	\$9,240

MoDOT		
District	MEHTAP Grantee	Amount
3	Community Opportunities for People/DD	\$6,240
10	Community Sheltered Workshop	\$12,600
7	Community Support Services, Inc.	\$14,400
4	Comprehensive Mental Health Serv.	\$10,116
2	Concerned Christians/Community	\$3,396
8	Council of Churches-Ozarks	\$12,600
2	County of Chariton Sheltered Workshop	\$3,060
9	County of Dent Sr. Citizens Serv. Fund Bd.	\$4,380
4	County of Platte Sr. Citizens Serv. Fund	\$3,600
9	County of Ripley Senior Services	\$3,996
10	County of Stoddard Sheltered Facilities	\$18,660
9	Crawford Co. Board for DD	\$6,840
6	Crider Center for Mental Health	\$5,820
9	Current River Sheltered Workshop	\$9,500
4	DD Resource Board of Clay County	\$16,320
4	Della Lamb	\$58,836
6	Delta Center for Independent Living	\$2,340
6	Disability Resource Association	\$3,960
9	Disabled Citizens Alliance-Independence	\$3,000
4	District III - Area Agency on Aging	\$131,000
4	Don Bosco Community Center	\$2,544
3	Douglass Community Services	\$3,000
3	East Central MO Behavioral Health Service	\$6,900
4	EITAS	\$57,360
6	Emmaus Homes, Inc.	\$22,596
9	Enrichment Services of Dent County	\$28,800
6	Franklin County Transportation Council	\$23,460
9	Fun & Friends - Thayer Area	\$2,256
6	Gateway Chapter - Paralyzed Veterans	\$4,500
5	Gateway Industries of Eldon	\$3,840
9	Gingerbread House, Inc.	\$5,220
4	Golden Valley Memorial	\$2,500
6	Good Samaritan Independent Living, Inc.	\$5,000
6	Grand Oak Hill Senior Center	\$3,000

MoDOT District	MEHTAP Grantee	Amount
2	Grundy Co. Senate Bill 40 Board	\$3,540
4	Guadalupe Center, Inc.	\$3,840
6	Guardian Angel Settlement Association	\$5,040
1	Harrison County Sheltered Workshop	\$5,520
1	Heartland Regional Medical Center	\$3,600
2	High Hope Employment Services, Inc.	\$7,380
3	Hospital Transportation Council	\$3,900
4	HST Children's Neurological Center`	\$3,900
2	I-70 Medical Center	\$3,000
4	Ideal Industries, Inc.	\$16,020
5	Independent Living Resource Center - ILRC	\$11,220
4	Immacolata Manor, Inc.	\$4,500
6	Independence Center	\$28,332
5	Independent Living Center	\$4,500
1	Interfaith Services	\$2,700
6	Jefferson Co. DD Resource Board	\$35,076
4	Johnson Co. Board of Services	\$6,300
4	KCATA Share-A-Fare	\$100,000
6	Kingdom House	\$3,360
8	Laclede Co. Assoc Retarded Citizens	\$7,884
8	Laclede Early Education Program	\$4,080
8	Laclede Industries	\$6,540
4	Lafayette Co. Board Of Sheltered Services	\$11,321
5	Lake Area Industries, Inc.	\$3,840
5	Lake of the Ozarks Dev. Center, Inc.	\$11,063
7	Lamar Community Betterment Council	\$6,242
7	Lawrence Co. Council on Aging	\$1,200
3	Learning Opportunities	\$25,182
10	LIFE, Inc	\$3,420
3	Lincoln County Council on Aging	\$4,500
1	Living Community of St. Joseph	\$3,000
2	Livingston Co. SB 40 Board	\$7,260
2	Macon Co. Sheltered Workshop	\$3,780
10	Madison Co. Council for DD	\$3,900

MoDOT District	MEHTAP Grantee	Amount
10	Manufacturers Assistance Group	\$12,000
4	MARC - Area Agency on Aging	\$215,000
3	Marion Co. Board Of Serv. For DD	\$9,083
3	Mark Twain Assoc. for Mental Health	\$27,900
3	Mennonite Home Association, Inc.	\$3,000
6	Mid-East Area Agency on Aging	\$225,000
10	Mississippi County Transit	\$17,515
3	Monroe City Sheltered Workshop	\$5,880
3	Montgomery Co. SB 40/DD Assist. Board	\$10,020
4	Mu'min Transportation Service Assoc.	\$8,580
10	My Camp	\$3,564
7	Nevada City Hospital	\$2,784
5	New Horizons Comm. Supp. Service	\$5,897
1	NoCoMo Industries, Inc.	\$6,156
3	Northeast Independent Living Services	\$4,907
2	Northeast Missouri Area Agency on Aging	\$107,000
4	Northland Foundation, Inc.	\$2,220
6	Northside Community Center	\$2,640
1	Northwest Missouri Area Agency on Aging	\$140,000
1	Northwest MO Learning Center, Inc.	\$1,200
1	Northwest Missouri Industries	\$6,540
5	OATS, Inc.	\$77,183
9	Opportunity Sheltered Industries	\$9,000
1	Opportunity Workshop - Gentry County	\$4,320
9	Oregon Co. Board for the Sr. Serv. Fund	\$750
9	Oregon Co. Sheltered Workshop	\$3,384
5	Osage Co. Special Services	\$5,400
9	Ozark Independent Living	\$3,900
9	Ozark Sheltered Industries	\$9,240
8	Ozarks Area Community Action Corp.	\$10,116
6	Paraquad, Inc.	\$4,152
4	Pathways Comm. Behavioral Healthcare	\$16,140
10	Pemiscot Progressive Industries	\$18,553
10	Perry County Memorial Hospital	\$2,100

MoDOT District	MEHTAP Grantee	Amount
10	Perry County Services	Amount \$2,940
9	Phelps Reg. Health Care Foundation	\$2,700
3	Pike Co. Agency for DD	\$17,100
3 4	Platte Co. Board of Services for DD	·
4	Platte Senior Services	\$24,967
6		\$4,740
	Productive Living Board-St. Louis County	\$10,200
9 5	Pulaski Co. Board for the Handicapped	\$6,000
5 4	Quality Industries - Lake Ozarks	\$5,316
	Rainbow Center	\$10,800
6	Ranken Jordan Home	\$3,000
4	Ray County Services for the DD	\$3,000
4	Rediscover	\$13,800
9	Reynolds Co. Sheltered Workshop	\$4,860
1	Rolling Hills Creative Living	\$6,588
4	Royal Oaks Hospital	\$22,500
10	RSVP Cape Gir/New Madrid/Pem/Scott	\$1,644
6	Sarah Community	\$3,060
9	Scenic Rivers Industries	\$4,080
10	SEMO Alliance for Disability	\$4,380
10	SEMO State University	\$6,000
2	Senior Adult Services, Inc.	\$7,980
10	Services For Extended Employment	\$7,260
9	Shannon Co. Council on Aging	\$1,860
6	Sheltered Industries/Meramec Valley	\$2,520
10	Southeast Missouri Area Agency on Aging	\$220,000
8	Southwest Center for Independent Living	\$2,400
8	Southwest MO Office on Aging	\$100,000
1	Specialty Industries Of St. Joseph	\$4,704
8	Springfield Workshop Transit Co.	\$5,340
9	Sr. Citizens of Mountain View	\$2,160
6	St. Anthony's Medical Center	\$4,620
6	St. Elizabeth Adult Day Care Center	\$27,996
10	St. Francois Co. Board For DD	\$9,360
6	St. Louis Area Agency on Aging	\$190,000

MoDOT	MEUTAR COUNTY	A				
District	MEHTAP Grantee	Amount				
6	St. Louis Care & Counseling Services	\$2,436				
6	St. Louis Office for MR/DD Resources	\$22,488				
6	St. Louis Society/Physical Disabilities	\$4,428				
10	Ste. Genevieve Co. Sr. Citizens Services	\$6,000				
8	Stone Co. Council on Aging	\$2,700				
4	Swope Health Services	\$13,644				
8	Tantone Industries, Inc.	-0-				
10	Terrace Gardens Retirement Center	\$3,760				
4	The Whole Person, Inc.	-0-				
9	Three Rivers Sheltered Industries	\$4,860				
8	Unique Services, Inc.	\$6,000				
5	Unlimited Opportunities	\$15,368				
3	Warren Co. Handicapped Services, Inc.	\$14,328				
9	Washington Co. Board for Handicapped	\$5,280				
9	Washington Co. Senior Citizens Serv. Fund	\$5,508				
8	Web-Co Custom Industries, Inc.	\$10,080				
3	Wider Opportunities, Inc.	\$6,000				
9	Willow Health Care, Inc.	\$1,944				
5	Woodhaven Learning Center	\$15,756				
1	Worth County Convalescent Center	\$2,304				
6	Young Women's Christian Assoc.	\$4,319				
6	Zion Housing, Inc.	\$3,000				
	TOTAL	\$3,095,759				

Rural Transit Assistance Program Section 5311 (b)

Section 5311 (b) of Chapter 53, Title 49, U.S.C. Federal Transit Administration - The department administers the Federal Transit Administration Section 5311 (b) Rural Transit Assistance Program for the development and implementation of training, technical assistance and other support services for use by local transit providers in non-urbanized areas. No matching funds are required.

Federal Transit Administration allocates Rural Transit Assistance Program funds to each state based on an administrative formula. Federal Transit Administration first allocates \$65,000 to each state, and then it distributes the balance of the annual funding according to the non-urbanized population of each state.

		STATE FISCAL YEAR PROJECT BUDGETING						
		7/2009- 6/2010	7/2010- 6/2011	7/2011- 6/2012	7/2012- 6/2013	7/2013- 6/2014		
Section 5211 (b)	Federal Assistance	192,568	192,568	192,568	192,568	192,568		
Section 5311 (b)	TOTAL	192,568	192,568	192,568	192,568	192,568		

Statewide Transit Planning Grants Section 5304

<u>Section 5304 of Chapter 53, Title 49, U.S.C. Federal Transit Administration</u> - The department administers Federal Transit Administration statewide transit planning and other technical assistance activities grants (formerly Section 5313) that can be used for planning support for non-urbanized areas, research, development and demonstration projects, fellowships for training in the public transportation field, university research and human resource development.

Federal Transit Administration distributes funds to the department based on the latest census information and the state's urbanized area as compared to the urbanized area of all states. However, a state must receive at least 0.5 percent of the amount annually apportioned. For these planning and technical assistance activities, the federal share is 80 percent, and the local non-federal share is 20 percent.

	STATE FISCAL YEAR PROJECT BUDGETING									
	7/2009- 6/2010	7/2010- 6/2011	7/2011- 6/2012	7/2012- 6/2013	7/2013- 6/2014					
Section 5304										
Federal Assistance	293,983	293,983	293,983	293,983	293,983					
Non-Federal Match	73,496	73,496	73,496	73,496	73,496					
TOTAL	367,479	367,479	367,479	367,479	367,479					

Transit Jobs Access and Reverse Commute Grant Program Section 5316

<u>Section 5316 of Chapter 53, Title 49, U.S.C. - Federal Transit Administration</u> – The department administers Federal Transit Administration Section 5316 Jobs Access and Reverse Commute (JARC) program grants either earmarked to the state or designated to rural and small urban recipients prior to 2006 or appropriated to rural and small urbanized areas by formula in FFY 2006 and thereafter. This grant category funds up to 50 percent of the net cost to provide mobility services designed for new employees and low-income workers. This program will also fund up to 80 percent of capital costs for vehicles, equipment and facilities that support transit services providing mobility to new employees and low-income workers.

Prior to FFY 2006, Job Access and Reverse Commute grants were awarded by both a Congressional discretionary process as well as by a nationwide competitive process. Starting in FFY 2006, Job Access and Reverse Commute funds are appropriated to each state by formula with formula sub-allocations to direct recipient large urbanized areas (St. Louis, Kansas City and Springfield), as well as formula allocation in aggregate for a state's small urbanized areas and formula allocation for the rural area of each state. Projects in small urbanized areas and projects in rural areas must be competitively selected on a statewide basis and be derived from locally developed, coordinated public transit – human services transportation plans. The two focuses of these grants are to either transport low-income or formerly jobless persons to employment and/or to transport low-income city dwellers to job sites located in suburban areas (reverse commute), such as industrial parks.

		STATE FISCAL YEAR PROJECT BUDGETING								
		7/2009-	7/2010-	7/2011-	7/2012-	7/2013-				
		6/2010	6/2011	6/2012	6/2013	6/2014				
	Federal Asst	1,318,047	1,318,047	1,318,047	1,318,047	1,318,047				
Section 5316	Local Match	1,318,047	1,318,047	1,318,047	1,318,047	1,318,047				
	TOTAL	2,636,094	2,636,094	2,636,094	2,636,094	2,636,094				

New Freedom Transit Grant Program Section 5317

Section 5317 of Chapter 53, Title 49, U.S.C. - Federal Transit Administration — The department administers Federal Transit Administration Section 5317 New Freedom formula program grants in a program created by Congress in the federal transportation reauthorization legislation, SAFETEA-LU as appropriated for rural and small urbanized areas by formula. This grant category funds up to 50 percent of the net cost to provide new mobility services, primarily for persons with disabilities when those mobility services are beyond the requirements of the Americans with Disabilities Act (ADA). This program will also fund up to 80 percent of capital costs for vehicles, equipment and facilities that support transit new services, primarily for persons with disabilities, for services beyond the requirements of ADA, or facility accessibility improvements beyond the requirements of the ADA not otherwise incorporated in an existing or planned project.

Starting in FFY 2006, New Freedom funds are appropriated to each state by formula with formula sub-allocations to direct recipient large urbanized areas, as well as formula allocations for a state's small urbanized areas and formula allocations for the rural area of each state. New Freedom projects in small urbanized areas and projects in rural areas must be competitively selected on a statewide basis and be derived from locally developed, coordinated public transit – human services transportation plans.

		STATE FISCAL YEAR PROJECT BUDGETING								
		7/2009-	7/2010-	7/2011-	7/2012-	7/2013-				
		6/2010	6/2011	6/2012	6/2013	6/2014				
	Federal Asst	713,594	713,594	713,594	713,594	713,594				
Section 5317	Local Match	713,594	713,594	713,594	713,594	713,594				
	TOTAL	1,427,188	1,427,188	1,427,188	1,427,188	1,427,188				

Waterways

Missouri is fortunate to have over 1,000 miles of navigable waterways on the Mississippi and Missouri rivers, which provide tremendous opportunities for waterborne commerce. Currently, approximately 2.5 million tons of material, worth an estimated \$4.1 billion, is handled through Missouri's public port authorities annually. Barge transport provides an environmentally friendly way to transport large amounts of material at a lower cost compared to other modes. One barge can hold the equivalent of 15 railcars or 60 trucks. The Missouri General Assembly appropriates funding for waterway programs from general revenue and/or the State Transportation Fund.

Port Authority Administrative Grants - Ports apply for the administrative grants annually. The administrative grants are used to reimburse public port authorities for administrative costs, such as salaries, benefits, travel, office expenses and utilities. These grants are subject to an annual audit and do not require a match. The administrative grants were established to assist public port authorities as they establish their economic base (i.e. "keep the lights on"). New language was added to allow funds to be used for either administrative expenses or capital projects. This program has received an annual appropriation of \$450,000 since FY 2005 and currently provides assistance to the following port authorities:

Howard/Cooper Co. Regional Jefferson County Kansas City

Lewis Co./CantonMarion CountyMississippi CountyNew Bourbon RegionalNew Madrid CountyPemiscot CountySt. Joseph RegionalSt. Louis CountySt. Louis City

Southeast Missouri Regional Mid-America Port Commission

<u>Ferry Boat Operating Assistance</u> - The State of Missouri currently subsidizes two public ferry boat operations in New Bourbon and Mississippi Counties. In 2008, they provided transport to over 31,700 passengers and 13,100 vehicles across the Mississippi River. \$75,000 was appropriated annually to support each ferryboat operation from FY 1999 through FY 2007, an increase to \$80,000 was approved for FY 2008 and FY 2009. Another increase to \$88,000 was requested for FY 2010. The State of Kentucky also matches dollar for dollar support for the Mississippi County ferry boat.

<u>Port Capital Improvement Program</u> – Capital improvement grants assist ports with capital expenditures, such as dock construction, mooring dolphins, access improvements, utility extensions, and general site development. Grants require a 20 percent local match and are subject to audit. There was little state funding support for port capital projects until FY 2007 when \$1,500,000 was appropriated from the State Transportation Fund. In FY 2008 there was no funding for the program but in FY 2009 the program received \$6,650,000 from General Revenue, it is difficult to predict funding in future years. The Missouri Port Authority Association and MoDOT have cooperatively completed an assessment of port infrastructure needs detailing approximately \$15.3 million in critical/immediate port capital improvement needs. Should additional capital funds be appropriated, grants will be awarded based on the applications submitted, respective budgets, audit reports, and viability and opportunity of growth at each port authority.

<u>American Recovery and Reinvestment Act</u> – Five port capital improvement projects are being funded by the ARRA program at 100%. The projects total \$4,500,000 and are listed in the table below and in Section 4 of the STIP.

MISSOURI STATEWIDE TRANSPORTATION PROGRAM FY 2010- 2014 WATERWAYS PROGRAM											
LOCATION	MoDOT DISTRICT	PROJECT DESCRIPTION	7/2009- 6/2010	7/2010- 6/2011	7/2011- 6/2012	7/2012- 6/2013	7/2013-6/2014				
Statewide		Administrative Grants	394,000	290,000	290,000	290,000	290,000				
New Bourbon	10	Ferry Boat Operating Assistance	88,000	88,000	90,000	90,000	94,000				
Mississippi County	10	Ferry Boat Operating Assistance	88,000	88,000	90,000	90,000	94,000				
Mississippi County	10	Port site improvements	40,000								
St. Joseph Regional	1	Fire hydrant	16,000								
St. Joseph Regional	1	Truck staging area, intersection improvements	ARRA Section 4								
St. Joseph Regional	1	Hardstand expansion		80,000							
SEMO Regional	10	Construction of high water rail line	ARRA Section 4								
SEMO Regional	10	Railroad improvements, liquid terminal construction, warehouse, dock and street paving		475,000	708,000	800,000	800,000				
SEMO Regional	10	Loop Track (subject to ARRA - TIGER grant funds)					19,300,000				
New Bourbon Regional	10	Phase IB Port construction	ARRA Section 4								
New Bourbon Regional	10	Water, sewer & electric extensions, mooring dolphins, road improvements, truck scale, loading/unloading cells			2,650,000						
New Bourbon Regional	10	Phases II and III harbor construction				1,600,000	1,000,000				
New Madrid County	10	Rail extension	ARRA Section 4								
New Madrid County	10	Warehouse; land acquisition; road paving		750,000	1,110,000						
New Madrid County	10	Dolphins, truck scales, road improvements				602,000	660,000				
New Madrid County	10	Land purchase				328,000					

	MISSOURI STATEWIDE TRANSPORTATION PROGRAM FY 2010- 2014 WATERWAYS PROGRAM											
LOCATION	MoDOT DISTRICT	PROJECT DESCRIPTION	7/2011- 6/2012	7/2012- 6/2013	7/2013-6/2014							
Pemiscot County	10	Cargo dock/tank barge facility, rail and utility extensions		3,210,000								
Howard/Cooper County	2	Grain storage bin; land purchase			300,000		25,000					
City of St. Louis	6	Dock improvements	ARRA Section 4									
		TOTAL	626,000	4,981,000	5,238,000	3,800,000	22,263,000					

Proposed Allocation of Expenditures for remainder of 1992 Plan RSMo 21.795.3(3)

The information in this section is in accordance with the highlighted portion in the following section of the reporting statute. "(3) The proposed allocation and expenditure of moneys and the proposed work plan for the current fiscal year, at least the next four years, and for any period of time expressed in any public transportation plan approved by either the general assembly or by the voters of Missouri. This proposed allocation and expenditure of moneys shall include the amounts of proposed allocation and expenditure of moneys in each of the categories listed in subdivision (1) of this subsection; ..." Section 21.795.3(3), RSMo 2002 (L. 2003 TAFP HB 668). (emphasis added).

The 2009 Proposed Allocation and Expenditure of Moneys for the 1992 15-Year Plan reports that the total construction funds available for the period 1992-2010 are projected to be \$18.4 billion as compared to the original 1992 Plan estimated revenues of \$12.6 billion. The increase in revenue is attributable in part from including incidental revenue in current revenue whereas the 1992 projections did not include incidental income as revenue. Incidental revenue includes cost reimbursements from local governments, logo program, sale of surplus property, and the collection of other miscellaneous fees. Federal receipts were also higher than expected due to increased apportionments from TEA-21 and SAFETEA-LU. In addition, \$3.9 billion of bond proceeds and additional motor vehicle sales tax revenues were added to construction funding available, which was not anticipated in the original 1992 plan. **The cost of the 1992 Plan projects has more than doubled since 1992.**

2009 Proposed Allocation and Expenditure of Moneys - 1992 Fifteen Year Plan - RSMo 21.795.3 Millions of Dollars

	Actual																			
-	1992	1993	1994	1995	1996	1997	1998	1999	2000	2001	2002	2003	2004	2005	2006	2007	2008	2009	2010*	Total
Revenue:																				
Motor Fuel Tax Receipts	304	354	374	424	440	499	510	512	536	522	527	531	547	560	561	556	558	535	540	9,390
Less: Fuel Refunds	(27)	(30)	(30)	(37)	(37)	(39)	(46)	(42)	(42)	(44)	(34)	(34)	(35)	(40)	(40)	(41)	(38)	(36)	(36)	(708)
Net Motor Fuel	277	324	344	387	403	460	464	470	494	478	493	497	512	520	521	515	520	499	504	8,682
Licenses, Fees & Permits	195	200	203	215	222	228	229	239	241	274	255	256	257	266	282	252	272	265	270	4,621
M.V. Sales & Use Tax	88	95	114	123	130	136	147	156	178	163	180	171	177	174	170	257	257	234	232	3,182
Incidental Income	23	37	36	55	36	35	34	54	101	101	89	110	97	81	74	115	101	162	157	1,498
Road Fund Interest	4	2	3	5	6	6	8	9	9	16	12	12	7	9	23	37	44	25	8	245
Total State Funds	587	658	700	785	797	865	882	928	1,023	1,032	1,029	1,046	1,050	1,050	1,070	1,176	1,194	1,185	1,171	18,228
Bond Proceeds	0	0	0	0	0	0	0	0	0	256	413	0	263	0	370	830	541	136	1,100	3,909
Federal Reimbursement to MoDOT Program	270	317	339	373	338	360	372	394	563	551	740	664	594	682	670	696	796	731	1,032	10,481
Total Funds Available	857	975	1,039	1,158	1,135	1,225	1,254	1,322	1,586	1,839	2,182	1,710	1,907	1,732	2,110	2,702	2,531	2,052	3,303	32,618
Non Construction Disbursements:																				
Administration	27	28	26	27	28	26	24	25	44	53	47	47	41	41	43	45	47	49	49	717
Fleet, Facilities, & Information Systems	0	0	0	0	0	0	0	0	103	101	99	110	105	107	99	108	106	105	104	1,147
Maintenance	244	254	326	301	284	299	273	277	284	291	264	290	339	394	401	417	437	470	469	6,314
Other State Agencies	122	130	139	137	169	173	175	167	171	196	182	176	181	197	170	188	199	197	222	3,291
Article X Refunds	0	0	0	0	0	0	36	31	17	10	0	1	0	0	0	0	0	0	0	95
Debt Service	0	0	0	0	0	0	0	0	0	1	25	44	55	76	114	155	168	198	220	1,056
Accelerated Program Payments	0	0	0	0	0	0	0	1	7	23	21	16	17	24	15	23	17	7	6	177
Total Non Construction	393	412	491	465	481	498	508	501	626	675	638	684	738	839	842	936	974	1,026	1,070	12,797
Available For Construction	464	563	548	693	654	727	746	821	960	1,164	1,544	1,026	1,169	893	1,268	1,766	1,557	1,026	2,233	19,822
Construction Program:									Ac	tual										
Preliminary & Construction Engineering	97	108	110	132	124	137	145	167	152	178	210	204	178	179	193	209	189	207	205	3.124
ROW Parcels	39	42	45	51	47	81	63	102	57	69	71	88	53	54	61	84	60	80	50	1,197
Awards & Utilities	356	347	400	458	496	488	522	519	698	727	962	917	914	730	1,009	1,112	1,004	1,113	1,332	14,104
Total	492	497	555	641	667	706	730	788	907	974	1,243	1,209	1,145	963	1,263	1,405	1,253	1,400	1,587	18,425
Available For Construction	464	563	548	693	654	727	746	821	960	1,164	1,544	1,026	1,169	893	1,268	1,766	1,557	1,026	2,233	19,822
Funding from Cash Balances	28	(66)	7	(52)	13	(21)	(16)	(33)	(53)	(190)	(301)	183	(24)	70	(5)	(361)	(304)	374	(647)	(1,397)
Total Planned For Construction	492	497	555	641	667	706	730	788	907	974	1,243	1,209	1,145	963	1,263	1,405	1,253	1,400	1,587	18,425

^{*} Based on 2010-2014 STIP Forecast

Notes:

- Motor fuel, licenses fees and permits, and m.v. sales and use taxes reflect inclusion of Hancock refund amounts for base revenue projections.
- Original 1992 Plan Projections did not include amounts for incidental income (which includes Local Fund & Innovative Finance construction). Contractor payments reflect amounts funded with incidental income.
- Federal reimbursement/construction contracts do not include federal pass-through work.
- Administration, Fleet, Facilities, & Information Systems, Maintenance, and Preliminary & Construction Engineering include fringe benefits.
- Maintenance includes Motorist Assist expenditures.

Schedule of Funds Expended by Project for Construction Work in Progress in FY 2009 RSMo 21.795.3(4)

Introduction

The information in this section is in accordance with the following section of the reporting statute. "(4) The amounts which were planned, estimated and expended for projects in the state highway and bridge construction program or any other projects relating to other modes of transportation in the preceding state fiscal year and amounts which have been planned, estimated or expended by project for construction work in progress; ..."

Section 21.795.3(4), RSMo Supp. 2002 (L. 2003 TAFP HB 668).

Information in this section compares the cost estimates and expenditures for highway improvements currently in progress. The figures show MoDOT is practicing good fiscal management and is delivering good value for funds taxpayers invest in transportation. Cost estimates at the time projects appeared on the most recent Five-Year Highway and Bridge Construction Schedule are compared with costs, through the end of state fiscal year 2009, of projects that have been put under contract but have not been closed out. Included in the estimate and award costs are costs for preliminary engineering (developing the roadway and bridge plans), right of way, construction engineering (inspecting the project during construction) and construction.

The 699 projects in progress were estimated to cost \$4,535,916,000. The total project costs at award for those projects were \$4,221,376,000. The difference -- \$314,540,000 -- represents a decrease of 6.9 percent. These projects are not complete and additional changes may occur before the projects are finished, which in turn will affect the percentage difference.

For other modes of transportation, the estimate for capital projects in progress during state fiscal year 2009 totaled \$87,239,152. The actual contract costs for these projects is \$87,741,099 which represents an overage of \$501,947 or less than 1 percent over estimate. However, these projects are not complete and additional charges may occur before the projects are finished. These numbers do not include operating assistance for the other modes, such as Amtrak, OATS, Missouri Elderly and Handicapped Transportation Assistance Program and traffic control tower operating assistance.

Construction Work in Progress in SFY 2009 RSMo 21.795.3(4) KEY

County location of project		Job number used to track project costs			Project estimate from the most recent program		Dollars spent on project through SFY 2009
County	Route	Job No.	Award Date	Description of Location/Improvement	Estimate *	Project Cost at Award *	Cost through SFY 2009
	Route location of project		Month and year in which work was started	Details of project description, improvement and location of project		Total project cost at award stage	

(Dollars are in Thousands)

					(2011)	ars are in Thou	acamac _j
County	Route	Job No.	Award Date	Description of Improvement / Location	Estimate *	Project Cost at Award *	Cost through SFY 2009
Andrew	29	2l2161C	4/2009	On-call preventive maintenance and pavement repair from Rte. K to Rte. 92 in Platte County. Includes I-229 in Andrew and Buchanan counties.	\$422	\$426	\$0
Andrew	С	1S2009E	6/2009	Thin lift overlay from Rte. 48 to Rte. E. *Economic Recovery Project*	\$394	\$456	\$0
Andrew	Н	1B0801B	12/2008	Bridge rehabilitation on Rte H over Pedlar Creek. Project involves bridge L0633.	\$268	\$229	\$229
Andrew	W	1S1048	1/2009	Replace bridge deck over Long Branch 0.2 mile south of Rte. 169 near St. Joseph.	\$283	\$332	\$115
Atchison	111	1S2009G	5/2009	Thin lift overlay from Rte. 136 to I-29. *Economic Recovery Project*	\$334	\$302	\$1
Atchison	136	1P0742B	3/2009	Resurface pavement and improve shoulders from I-29 to east of Rte. Y near Rock Port.	\$1,168	\$1,403	\$12
Atchison	136	1P0742D	3/2009	Resurface pavement and improve shoulders from east of Rte. Y near Rock Port to east city limits of Tarkio.	\$1,107	\$1,278	\$10
Atchison	29	111014	3/2008	Resurface driving lanes and shoulders from lowa State Line to Rte. 111 near Rock Port.	\$8,459	\$7,236	\$6,802
1							

(Dollars are in Thousands)

					120110	ars are in Thou	iouriuo)
County	Route	Job No.	Award Date	Description of Improvement / Location	Estimate *	Project Cost at Award *	Cost through SFY 2009
Atchison	29	2l2161B	4/2009	On-call preventive maintenance and pavement repair from the Iowa state line to Rte. K in Andrew County.	\$422	\$426	\$0
Atchison	59	1P1006	3/2009	Intersection improvements at Rte. 136 near Tarkio.	\$154	\$305	\$10
Atchison	59	1S2009M	5/2009	Thin lift overlay from the Iowa State line to Rte. 136. *Economic Recovery Project*	\$516	\$762	\$0
Atchison	0	1S2009F	5/2009	Thin lift overlay from Rte. C to Rte. 136. *Economic Recovery Project*	\$476	\$631	\$1
Buchanan	169	1P0852	6/2009	Intersection improvements at Rte. A in St. Joseph.	\$1,295	\$1,684	\$774
Buchanan	29	110792	6/2009	Replace bridge deck and add sidewalks on the Pickett Road overpass 0.5 mile south of Rte. 36 in St. Joseph.	\$1,010	\$1,276	\$317
Buchanan	31	1S2009L	6/2009	Thin lift overlay from Rte. 36 to Rte. 169. *Economic Recovery Project*	\$315	\$332	\$0
Buchanan	36	1P1046	1/2009	Replace bridge deck over Third Fork of Platte River in the westbound lane 1 mile west of Rte. 31 near St. Joseph.	\$1,693	\$1,373	\$930

(Dollars are in Thousands)

		1		•	1	1	i iiousaiius)	
County	Route	Job No.	Award Date	Description of Improvement / Location	Estimate *	Project Cost at Award *	Cost through SFY 2009	
Buchanan	59	1P0910	1/2004	Bridge deck repair project for the Missouri River bridge at Atchison, Kansas.	\$244	\$175	\$0	
Buchanan	6	1P0903	4/2006	Install curbs, gutters, sidewalks, and pedestrian signals at the intersection of Belt and Frederick Roads in St. Joseph.	\$94	\$115	\$109	
Buchanan	AC	1S0834	8/2006	Grading, drainage, and pavement for new roadway from Pickett Road to Rte. 169 in St. Joseph.	\$11,565	\$10,616	\$10,715	
Buchanan	DD	1S2009J	6/2009	Thin lift overlay from Rte. 371 to Rte. MM. *Economic Recovery Project*	\$222	\$235	\$0	
Buchanan	0	1B0801F	4/2009	Bridge rehabilitation on Rte. O over I-29, Rte. 169 over I-29 and Rte. CC over South Fork of Bee Creek.	\$3,346	\$1,976	\$102	
Caldwell	13	1P0863	1/2008	Resurface driving lanes and improve shoulders from Bus. 36, in Hamilton, to Kingston.	\$2,318	\$1,256	\$1,810	
Caldwell	13	1P0952	1/2008	Resurface driving lanes from Kingston to Ray County.	\$1,451	\$829	\$998	
Clinton	35	111040	2/2009	Resurface north and southbound lanes from north of Shoal Creek to north of Rte. 116 near Lathrop. *Economic Recovery Project*	\$19,911	\$16,271	\$3,090	
				ı				

(Dollars are in Thousands)

							usanus)
County	Route	Job No.	Award Date	Description of Improvement / Location	Estimate *	Project Cost at Award *	Cost through SFY 2009
Clinton	А	1S2009H	3/2009	Thin lift overlay from Rte. 69 to Rte. H. *Economic Recovery Project*	\$609	\$635	\$0
Daviess	35	2l2161E	4/2009	On-call preventive maintenance and pavement repair for FY 2009 from Rte. 6 in Daviess County to Rte. 92 in Clay County.	\$422	\$426	\$0
Daviess	6	1P2173	5/2009	Thin pavement treatment to extend pavement life from west of Rte. V to Grundy County near Jamesport.	\$367	\$412	\$15
Dekalb	169	3\$2009C	6/2009	Pavement and shoulder improvements from Rte. 31 and Rte. to I-29. *Economic Recovery Project*	\$2,585	\$2,977	\$14
Dekalb	36	1P0919	5/2009	Thin pavement treatment to extend the pavement life in eastbound lane from east of Grindstone Creek to west of Bus. 36 near Cameron.	\$133	\$116	\$10
Dekalb	36	1P1036	1/2009	Resurface westbound lanes and shoulders from east of Rte. 31 to Rte. 33 near Stewartsville.	\$2,953	\$2,694	\$526
Dekalb	36	1P1055	1/2008	Construct new intersection on north side of Bus. 36 intersection, 1 mile west of Rte. 69 in Cameron.	\$384	\$422	\$384
Dekalb	С	1B0801E	1/2009	Bridge rehabilitation on Rte. C over Grindstone Creek, on Rte. E over North Fork Lost Creek, Rte V over 3rd Fork latte River. Project involves bridges P0216, N0036, N0215.	\$880	\$854	\$538
L	_1					<u> </u>	L

(Dollars are in Thousands)

		T			1	isarius)	
County	Route	Job No.	Award Date	Description of Improvement / Location	Estimate *	Project Cost at Award *	Cost through SFY 2009
Gentry	ВВ	1B0801G	1/2009	Bridge rehabilitation on Rte. BB over Island Creek and Rte. RA on East Brushy Creek.	\$719	\$583	\$266
Harrison	136	1P1017	4/2009	Resurface, improve shoulders and intersection improvements from Gentry County to Rte. 13 and at the intersection of Rte. 136 and Rte. 69 in Bethany and Rte. 69 near Bethany.	\$3,780	\$2,938	\$1,701
Harrison	35	2l2161D	4/2009	On-call preventive maintenance and pavement repair from the Iowa state line to Rte. 6 in Daviess County.	\$422	\$426	\$0
Harrison	М	1B0801D	1/2009	Bridge rehabilitation on Rte. M over Big Muddy Creek and Rte. HH over Lotts Creek, and Rte. NN over Honey Creek and Brushy Creek.	\$1,090	\$1,031	\$849
Holt	113	1\$20091	6/2009	Thin lift overlay on Spur 113 in Holt County from Rte. 113 to Rte. A and on Rte. A in Nodaway County from Spur 113 to Rte. 71. *Economic Recovery Project*	\$715	\$738	\$1
Holt	159	1P0967	7/2005	Repair and resurface bridge deck over the Missouri River at Rulo, Nebraska, 4.3 miles west of Rte. 111. Project involves Bridge L0097.	\$227	\$152	\$150
Holt	29	110981	3/2008	Improve roadway from Rte. 118 to Rte. 59 (south junction).	\$8,705	\$8,358	\$8,616
Nodaway	136	1P0976	12/2008	Resurface pavement and improve shoulders from 1 mile south of Rte. 46 to Rte. J near Conception Junction.	\$2,671	\$2,591	\$2,415
				1	1	l	L

(Dollars are in Thousands)

	1	T	T		, , , , , , , , , , , , , , , , , , , ,	usanus)	
County	Route	Job No.	Award Date	Description of Improvement / Location	Estimate *	Project Cost at Award *	Cost through SFY 2009
Nodaway	136	1P1060	12/2008	Widen lanes and improve shoulders from One Hundred and Two River to east of Rte. E near Ravenwood.	\$1,827	\$2,080	\$2,014
Nodaway	246	1S2009K	6/2009	Thin lift overlay from Rte. 148 to Rte. E. *Economic Recovery Project*	\$405	\$414	\$0
Nodaway	71	1P1018	4/2009	Resurface pavement and improve shoulders from Rte. 136 north intersection to Bus. 71 near the City of Maryville.	\$3,250	\$2,821	\$21
Nodaway	JJ	1B0801C	3/2009	Bridge rehabilitation on Rte. JJ over West Fork 102 River, on Rte. 275 on Kings River bridge, on Rte. M on Long Branch bridge.	\$1,275	\$869	\$303
Various	Various	1D0691	7/2005	Install or rehabilitate permanent (snowplowable) pavement markers on various Smooth Roads Initiative routes. Amendment 3 project.	\$12,000	\$13,202	\$17,408
Various	Various	1P0898	6/2009	On-call guardcable and guardrail repair contract on various major routes in District 1.	\$413	\$179	\$0
Various	Various	1P1031	6/2007	On-call contract to repair damaged sections of guardcable and guardrail on all major routes in District 1.	\$433	\$243	\$235
Various	Various	1P1032	6/2008	On-call contract to repair damaged sections of guardcable and guardrail on major routes.	\$433	\$322	\$30

(Dollars are in Thousands)

		ī	ſ		120	T	iousarius)	
County	Route	Job No.	Award Date	Description of Improvement / Location	Estimate *	Project Cost at Award *	Cost through SFY 2009	
Various	Various	1P2145	0/2007	3M tape installation at various locations throughout District 1.	\$455	\$430	\$748	
Various	Various	2S2009B	5/2009	Cold in place recycling in Nodaway (Rtes. EE, H, W), Caldwell (Rte. F), Harrison (Rtes. MM, M, K), DeKalb (Rte. E), Daviess (Rtes. E, K), Worth (Rtes. W, YY), Andrew (Rte. H), and Gentry (Rte. H) Counties. *Economic Recovery Project*	\$4,285	\$6,531	\$7	
Adair	63	2P0483H	6/2009	Construct 6 miles of new two-lane roadway on four-lane right of way on the east side of Kirksville from 2 miles north of Rte. P to 0.25 miles south of Rte. 6. *Economic Recovery Project*	\$20,702	\$20,343	\$1,166	
Carroll	41	2P0755	3/2009	Replace existing superstructure of bridge K0999 over Missouri River at Miami.	\$19,715	\$16,960	\$2,769	
Carroll	41	3S2009B	3/2009	Pavement and shoulder improvements from Rte. 24 to Rte. 240 in Saline and Carroll counties. *Economic Recovery Project*	\$1,701	\$1,728	\$1,602	
Carroll	65	2P0776B	12/2008	Resurface pavement from north of Carrollton to beginning of dual lanes at Marshall.	\$9,861	\$8,376	\$164	
Carroll	M	2B0801D	5/2009	Bridge rehabilitation on Rte. M over Bridge Creek, on Rte. W over Moniteau Creek, on Rte F over Edmondson Creek and Rte. TT over Slough Creek.	\$1,394	\$1,066	\$102	
Howard	240	3S2009D	5/2009	Pavement and shoulder improvements from Rte. 5 to Rte. 40. *Economic Recovery Project*	\$1,474	\$1,155	\$3	
				<u> </u>			<u> </u>	

(Dollars are in Thousands)

		T			, , , , , , , , , , , , , , , , , , , ,	ars are in Thou	,
County	Route	Job No.	Award Date	Description of Improvement / Location	Estimate *	Project Cost at Award *	Cost through SFY 2009
Linn	36	1S2009B	5/2009	Thin lift overlay from Rte. 36 to Rte. 11. *Economic Recovery Project*	\$170	\$189	\$1
Livingston	190	1S2009P	5/2009	Thin lift overlay from the Daviess County line to Rte. 65. *Economic Recovery Project*	\$1,259	\$1,345	\$7
Livingston	65	2P0776C	2/2009	Resurface pavement from Rte. 36 to north of Carrollton.	\$9,013	\$7,410	\$144
Macon	156	1S2009C	3/2009	Thin lift overlay from Rte. 63 to Knox County line. *Economic Recovery Project*	\$733	\$600	\$568
Macon	36	2P0482	11/2007	Earthwork and paving for dual lanes from end of divided lanes east of Macon to Shelbina.	\$68,447	\$43,825	\$24,431
Macon	D	1S4009S	3/2009	Thin lift overlay from Rte. 63 to Rte. 156 in LaPlata. *Economic Recovery Project*	\$110	\$98	\$83
Putnam	136	1S2009D	3/2009	Thin lift overlay from Rte. 63 to Rte. N in Schuyler and Putnam counties. *Economic Recovery Project*	\$603	\$1,076	\$884
Randolph	A	1S2009Q	5/2009	Thin lift overlay from Bus. Rte. 63 to Rte. B. *Economic Recovery Project*	\$717	\$637	\$2

(Dollars are in Thousands)

		1			· · · · · · · · · · · · · · · · · · ·	isanus)	
County	Route	Job No.	Award Date	Description of Improvement / Location	Estimate *	Project Cost at Award *	Cost through SFY 2009
Saline	127	2B0801C	3/2009	Bridge rehabilitation on Rte. 127 over Salt Fork Creek and Blackwater River and on Rte. YY over Finney Creek.	\$2,584	\$1,376	\$357
Saline	240	1S2009O	3/2009	Thin lift overlay from east of Rte. 65 to Rte. 41. *Economic Recovery Project*	\$93	\$75	\$67
Saline	240	2P0793	1/2008	Replace existing superstructure of bridge G0069 over Missouri River at Glasgow. Includes rehabilitation work included with project 2P0754.	\$15,109	\$16,461	\$11,282
Saline	240	2P0793B	4/2008	Provide ferry service during closure of the Missouri River bridge at Glasgow Missouri.	\$2,138	\$1,870	\$1,447
Saline	41	1S2009R	3/2009	Thin lift overlay from Rte. 240 to Rte. TT. *Economic Recovery Project*	\$767	\$633	\$533
Saline	65	2P0776	1/2009	Resurface (optional overlay) pavement from beginning of dual lanes south of Marshall to the Pettis County line. Project involves bridge A0493.	\$6,337	\$6,481	\$5,544
Saline	65	2P2169	1/2009	Intersection improvements at Rte. UU 5.6 miles south of Marshall.	\$324	\$258	\$1
Schuyler	202	1S2009N	3/2009	Thin lift overlay from the Iowa State line to Rte. 63. *Economic Recovery Project*	\$652	\$466	\$571

(Dollars are in Thousands)

					120	ars are in Tho	acarrac _j
County	Route	Job No.	Award Date	Description of Improvement / Location	Estimate *	Project Cost at Award *	Cost through SFY 2009
Schuyler	63	2P0778	6/2008	Provide smoother pavement and upgrade shoulders from Iowa state line to Rte. 6 west.	\$5,194	\$6,232	\$514
Schuyler	С	2B0801B	12/2008	Bridge rehabilitation on Rte C over North Fabius River, Rte. J over South Fork Fabius River, Rte. V over North Fork Mid Fabius River, & Rte. 11 over North Fork Salt River.	\$1,181	\$969	\$710
Various	Various	2P2145	0/2007	3M tape installation at various locations throughout District 2.	\$831	\$861	\$851
Audrain	15	3S2178	6/2009	Pavement improvements from 1.1 miles north of Rte. 22 to 0.2 mile north of Rte. 54. *Economic Recovery Project*	\$804	\$987	\$18
Audrain	22	3P0726	7/2008	Resurfacing and rehabilitate bridge from 0.1 mile west of Rte. E east to 0.5 mile west of Rte. 15.	\$1,789	\$2,118	\$1,773
Audrain	54	3P2170	3/2009	Intersection improvements at Rte. 19 and Rte. 54 south junction.	\$181	\$210	\$45
Audrain	К	3B0801F	1/2009	Bridge rehabilitation on Rte. K over Sandy Creek in Audrain County and Rte. M over Lost Creek diversion in Lincoln County.	\$1,185	\$544	\$576
Clark	61	3P0423B	6/2006	Grading, bridges and paving for four-lane expressway from 0.7 mile north of Rtes. 61 and 136 Spur south to Lewis County line. Amendment 3 project.	\$36,030	\$38,702	\$40,459

(Dollars are in Thousands)

					(Donars are in		
County	Route	Job No.	Award Date	Description of Improvement / Location	Estimate *	Project Cost at Award *	Cost through SFY 2009
Clark	61	3P0728	3/2009	Pavement (optional overlay) treatments from Iowa State line to 0.2 mile south of Lewis County line (5 disconnected sections).	\$3,949	\$3,884	\$95
Knox	С	3B0801B	12/2008	Bridge rehabilitation on Rte. C over North Fork South Fabius River in Knox County and Rte. H over South Wyaconda River in Scotland County.	\$805	\$613	\$547
Lewis	61	3P0773	3/2009	Pavement treatments (optional overlay) on northbound and southbound lanes from 1.6 miles south of Rte. C south to 0.3 mile south of Rte. 6.	\$5,652	\$4,900	\$1,166
Lincoln	47	3P0747	3/2008	Widen, improve intersection, and upgrade signals on Rte. 47 from Rte. 61 west ramps to Main Street in Troy.	\$2,035	\$1,806	\$1,750
Lincoln	47	3P0780	3/2008	Intersection improvements at Rtes. H and J intersection in Troy.	\$268	\$236	\$290
Lincoln	61	3P2146	2/2009	Construct new interchange at Rte. U and Mette Rd.	\$12,447	\$6,870	\$2,251
Lincoln	DD	3B0801D	2/2009	Bridge rehabilitation on Rte DD over Bear Creek in Lincoln County, Rte AC over Cuivre River and Rte. F over Bear Creek in Montgomery County, and Rte. P over Spencer Creek in Ralls County.	\$2,012	\$1,298	\$230
Lincoln	EE	1S2009Z	6/2009	Thin lift overlay from Rte. Y to Rte. 47. *Economic Recovery Project*	\$291	\$288	\$1

(Dollars are in Thousands)

			A		(Donars are in Thousands)		
County	Route	Job No.	Award Date	Description of Improvement / Location	Estimate *	Project Cost at Award *	Cost through SFY 2009
Lincoln	KK	1S3009A	6/2009	Thin lift overlay from Old Rte. 61 to Rte. W. *Economic Recovery Project*	\$518	\$329	\$3
Lincoln	U	3P2146C	2/2009	Two-lane roadway relocation of Rte. U from west of Rte. 61 to east of Rte. 61.	\$3,300	\$2,825	\$745
Marion	24	3P0411B	9/2006	Grading and paving for dual divided from 0.4 mile west of Rte. Z to 0.2 mile east of Marion County.	\$9,009	\$8,178	\$8,227
Marion	24	3P0412B	9/2006	Grading and paving for dual divided pavement from 0.2 mile east of Ralls County line to 0.9 mile west of Rte. 24/36 interchange.	\$15,139	\$12,986	\$13,103
Marion	24	3P0751	12/2006	Scour protection for Quincy Bayview Bridge.	\$118	\$116	\$0
Marion	36	3P0410	9/2007	Grading and paving to add lanes from Shelby County to 0.4 mile west of Ralls County.	\$13,457	\$10,336	\$7,410
Marion	W	1S2009W	3/2009	Thin lift overlay on Rte. W from Rte. 61 north junction to Rte. 61 south junction, and Rte. 61 outer road from Rte. W to 0.3 mile south of Rte. W. *Economic Recovery Project*	\$148	\$197	\$188
Monroe	15	3S2009E	5/2009	Pavement and shoulder improvements from Rte. 154 north junction to 1.1 miles north of Rte. 22. *Economic Recovery Project*	\$2,741	\$2,461	\$10
		1		<u> </u>	1	1	1

(Dollars are in Thousands)

T T			(Dollars are in Thousands)			
Route	Job No.	Award Date	Description of Improvement / Location	Estimate *	Project Cost at Award *	Cost through SFY 2009
24	3P2148	4/2009	Slide correction on north and south sides of roadway, 0.9 mile east of Rte. 154 and Rte. 24 intersection and south side of roadway, 0.2 mile east of Rte. 15 and Rte. 2	\$145	\$349	\$210
С	3B0801E	3/2009	Bridge rehabilitation on Rte. C over Elk Fork Salt River in Monroe County and Rte. E over Wayaconda River in Lewis County.	\$1,715	\$950	\$139
W	1S2009V	3/2009	Thin lift overlay from Rte. 24 to Rte. J. *Economic Recovery Project*	\$213	\$235	\$218
70	310775	2/2009	Replace pavement on westbound lanes under railroad overpass 1.5 miles east of Rte. F.	\$460	\$669	\$662
С	3B0801C	12/2008	Bridge rehabilitation on Rte. C over South Spencer Creek.	\$386	\$232	\$118
24	3P0785	12/2008	Resurface eastbound lanes from 1.1 miles west of Rte. J in Ralls County east to 0.9 mile east of Rte. H in Marion County (2 disconnected sections).	\$1,455	\$1,609	\$1,486
61	3P0778	1/2009	Pavement improvements for various sections on Rte. 61 in Ralls and Pike Counties and Rte. 54 in Audrain County (7 disconnected sections).	\$532	\$384	\$487
EE	1S2009U	3/2009	Thin lift overlay from Rte. J to Rte. 19. *Economic Recovery Project*	\$238	\$274	\$251
	24 C W 70 C 24	24 3P2148 C 3B0801E W 1S2009V 70 3I0775 C 3B0801C 24 3P0785	Route Job No. Date 24 3P2148 4/2009 C 3B0801E 3/2009 W 1S2009V 3/2009 70 3I0775 2/2009 C 3B0801C 12/2008 24 3P0785 12/2008 61 3P0778 1/2009	Route Job No. Date Description of Improvement / Location 24 3P2148 4/2009 Slide correction on north and south sides of roadway, 0.9 mile east of Rte. 154 and Rte. 24 intersection and south side of roadway, 0.2 mile east of Rte. 15 and Rte. 2 C 3B0801E 3/2009 Bridge rehabilitation on Rte. C over Elk Fork Salt River in Monroe County and Rte. E over Wayaconda River in Lewis County. W 1S2009V 3/2009 Thin lift overlay from Rte. 24 to Rte. J. *Economic Recovery Project* 70 3I0775 2/2009 Replace pavement on westbound lanes under railroad overpass 1.5 miles east of Rte. F. C 3B0801C 12/2008 Bridge rehabilitation on Rte. C over South Spencer Creek. 24 3P0785 12/2008 Resurface eastbound lanes from 1.1 miles west of Rte. J in Ralls County east to 0.9 mile east of Rte. H in Marion County (2 disconnected sections). 61 3P0778 1/2009 Pavement improvements for various sections on Rte. 61 in Ralls and Pike Counties and Rte. 54 in Audrain County (7 disconnected sections).	Route Job No. Award Date Description of Improvement / Location Estimate* 24 3P2148 4/2009 Slide correction on north and south sides of roadway, 0.9 mile east of Rte. 154 and Rte. 2 \$145 C 3B0801E 3/2009 Bridge rehabilitation on Rte. C over Elk Fork Salt River in Monroe County and Rte. E over Wayaconda River in Lewis County. \$1,715 W 1S2009V 3/2009 Thin lift overlay from Rte. 24 to Rte. J. *Economic Recovery Project* \$213 70 3l0775 2/2009 Replace pavement on westbound lanes under railroad overpass 1.5 miles east of Rte. F. \$460 C 3B0801C 12/2008 Bridge rehabilitation on Rte. C over South Spencer Creek. \$386 24 3P0785 12/2008 Resurface eastbound lanes from 1.1 miles west of Rte. J in Ralls County east to 0.9 mile east of Rte. H in Marion County (2 disconnected sections). \$1,455 61 3P0778 1/2009 Pavement improvements for various sections on Rte. 61 in Ralls and Pike Counties and Rte. 54 in Audrain County (7 disconnected sections). \$532	Route Job No. Award Date Description of Improvement / Location Estimate * Project Cost at Award * 24 3P2148 4/2009 Silde correction on north and south sides of roadway, 0.9 mile east of Rte. 154 and Rte. 2 \$145 \$349 C 3B0801E 3/2009 Bridge rehabilitation on Rte. C over Elk Fork Salt River in Monroe County and Rte. E over Wayaconda River in Lewis County. \$1,715 \$950 W 1S2009V 3/2009 Thin lift overlay from Rte. 24 to Rte. J. "Economic Recovery Project" \$213 \$235 70 3I0775 2/2009 Replace pavement on westbound lanes under railroad overpass 1.5 miles east of Rte. S460 \$669 C 3B0801C 12/2008 Bridge rehabilitation on Rte. C over South Spencer Creek. \$386 \$232 24 3P0785 12/2008 Resurface eastbound lanes from 1.1 miles west of Rte. J in Ralls County east to 0.9 mile east of Rte. H in Marion County (2 disconnected sections). \$1,455 \$1,609 61 3P0778 1/2009 Pavement improvements for various sections on Rte. 61 in Ralls and Pike Counties and Rte. S4 in Audrain County (7 disconnected sections). \$384

(Dollars are in Thousands)

					(Dona's are in Thouse	iousarius)	
County	Route	Job No.	Award Date	Description of Improvement / Location	Estimate *	Project Cost at Award *	Cost through SFY 2009
Ralls	J	1S2009T	3/2009	Thin lift overlay from Rte. EE to Rte. 154. *Economic Recovery Project*	\$414	\$455	\$427
Ralls	J	3L1000B	3/2009	Thin lift overlay from Rte. 36 to Rte. EE.	\$518	\$606	\$559
Shelby	151	1S3009B	5/2009	Thin lift overlay from Bus. Rte. 36 to Rte. 24. *Economic Recovery Project*	\$1,211	\$1,226	\$3
Shelby	36	3P0409C	9/2007	Grading and paving to add lanes from 0.6 mile west of Rte. 15 east to 0.1 mile east of Marion County line.	\$27,105	\$19,809	\$11,977
Various	Various	3P2145	0/2007	3M tape installation at various locations throughout District 3.	\$341	\$314	\$564
Warren	47	3P0748	11/2008	Intersection improvements at Rte. 47 and Warrior Avenue in Warrenton.	\$782	\$1,196	\$1,220
Warren	70	310774	12/2008	Resurface westbound lanes from west of Rte. 47 to the Montgomery County line.	\$2,761	\$2,905	\$71
Warren	J	1S2009S	6/2009	Thin lift overlay from Rte. 47 to the Warren County line in Lincoln County, and from the Lincoln County line to I-70 north outer road in Warren County. *Economic Recovery Project*	\$640	\$575	\$2

(Dollars are in Thousands)

					1	(Donars are in Thousands)			
County	Route	Job No.	Award Date	Description of Improvement / Location	Estimate *	Project Cost at Award *	Cost through SFY 2009		
Warren	ТТ	1S2009X	6/2009	Thin lift overlay from Rte. T to Rte. 94. *Economic Recovery Project*	\$198	\$202	\$3		
Cass	2	1S3009E	5/2009	Thin lift overlay from Commercial St. to Rte. ZZ. *Economic Recovery Project*	\$883	\$557	\$1		
Cass	2	4B0802B	4/2009	Bridge rehabilitation on Rte. 2 over Grand River, on Rte. O over Grand River and Poney Creek.	\$1,946	\$964	\$176		
Cass	7	4S1841	3/2009	Resurfacing and shoulder treatments from the Jackson County line to 163rd Street in Pleasant Hill.	\$501	\$386	\$32		
Cass	71	4P1707	7/2008	Replace bridges and upgrade interchange at 163rd Street.	\$13,977	\$15,102	\$5,710		
Cass	71	4P1708	7/2008	Construct new interchange 2 miles south of Rte. 58.	\$16,727	\$11,233	\$4,675		
Cass	В	4B0802C	5/2009	Bridge rehabilitation on Rte. B over Knob Creek.	\$633	\$361	\$0		
Cass	D	4S2146	3/2009	Thin pavement treatment from Rte. Y to Rte. A.	\$758	\$540	\$15		

(Dollars are in Thousands)

					(Donars are in Thousands)		
County	Route	Job No.	Award Date	Description of Improvement / Location	Estimate *	Project Cost at Award *	Cost through SFY 2009
Cass	Y	4S2245	3/2009	Resufacing from Rte. YY to Rte. D.	\$2,320	\$1,110	\$4
Clay	169	4P1845	1/2008	Pavement treatments southbound from I-29 to Barry Road in the City of Kansas City.	\$1,138	\$995	\$1,210
Clay	169	4P1846	1/2008	Various pavement and shoulder treatments from 1 mile north of I-435 to 108th Street in the City of Kansas City.	\$1,056	\$957	\$859
Clay	169	4P1918	4/2007	Bridge rehabilitation on NB & SB bridges from Missouri River to I-29.	\$3,749	\$2,989	\$3,138
Clay	169	4S1880	1/2008	Experimental test section for various thin preventive maintenance pavement treatments northbound from I-29 to south of Barry Road in the City of Kansas City.	\$379	\$392	\$465
Clay	210	4S1831	12/2008	Thin pavement treatments from Rte. 291 to the city limits of Missouri City.	\$820	\$995	\$9
Clay	210	4S1844	12/2008	Thin pavement treatments on south outer road of Rte. 210 from Searcy Creek Parkway to Brighton Avenue in the City of Kansas City.	\$71	\$81	\$15
Clay	29	411326	1/2005	Rehabilitate bridges (including Paseo Bridge over Missouri River), mill and overlay pavement, retaining wall and lighting from north of I-35/US 24 to Bedford Avenue. Project involves bridges L0788, A3276 and L0734.	\$23,337	\$25,968	\$20,613
1		1					L

(Dollars are in Thousands)

	T	Ī	Award		(Donars are in Thousands)		
County	Route	Job No.	Award Date	Description of Improvement / Location	Estimate *	Project Cost at Award *	Cost through SFY 2009
Clay	29	411507	12/2007	Reconstruct and widen the corridor including the bridge over the MO River from Rte. 210 to north leg of downtown loop. Major project made possible by Amendment 3.	\$253,837	\$269,240	\$141,535
Clay	33	4L0900B	2/2009	Resurfacing from Rte. PP in Clinton County near Holt to Woodson Street in Kearney.	\$502	\$469	\$441
Clay	35	411694	1/2008	Interchange improvements at I-35/Rte. 69/Rte. 33.	\$3,202	\$3,181	\$3,464
Clay	35	411881	1/2008	Pavement and shoulder treatments northbound from Pleasant Valley Road to Fishing Creek in the City of Liberty.	\$2,986	\$2,380	\$2,874
Clay	35	411923	3/2008	Median protection from the Rte. 29/Rte. 35 split to Rte. 92.	\$2,807	\$1,627	\$1,766
Clay	435	411838	12/2008	Thin pavement and shoulder treatments from Rte. 69 to the Missouri River in the City of Kansas City.	\$2,057	\$1,787	\$8
Clay	69	1S3009F	3/2009	Thin lift overlay from the Clinton County line to Rte. 92. *Economic Recovery Project*	\$366	\$287	\$1
Clay	69	4P1393	5/2007	Mill and resurface, rehabilitate bridges and add safety enhancements from I-35 west junction to Platte County line.	\$5,443	\$6,001	\$6,941

(Dollars are in Thousands)

		1	Assemble		(Dollars are III Tribusarius)		
County	Route	Job No.	Award Date	Description of Improvement / Location	Estimate *	Project Cost at Award *	Cost through SFY 2009
Clay	69	4P2000	5/2007	Relocate water line under pavement from Highland to North Oak in the City of Kansas City.	\$2,475	\$3,013	\$2,693
Clay	69	4S1727	5/2007	Geometric improvements, signal upgrades and median improvements in select locations from I-35 west junction to Platte County line.	\$564	\$421	\$558
Clay	9	4S1931	2/2009	Thin pavement treatment from Tenth Avenue to Admiral Boulevard in the Cities of North Kansas City and Kansas City.	\$417	\$459	\$387
Clay	92	4P1116B	9/2008	Replace bridge over Clear Creek 0.9 mile east of Rte. 33.	\$3,615	\$2,347	\$2,309
Clay	92	4P1883	5/2008	Intersection improvement at Commercial Street in Smithville.	\$664	\$1,131	\$1,151
Clay	В	4S1867	2/2009	Resurfacing from Rte. 69 to Rte. H in the City of Liberty.	\$209	\$170	\$157
Henry	52	1S3009G	5/2009	Thin lift overlay from the St. Clair County line to Rte. 13. *Economic Recovery Project*	\$913	\$563	\$2
Henry	7	4P1957	2/2009	Resurfacing and shoulder treatments from Rte. 13 south junction to Rte. PP in Tightwad.	\$3,924	\$3,178	\$2,000

(Dollars are in Thousands)

					120110	ars are in Thou	iourrao _/
County	Route	Job No.	Award Date	Description of Improvement / Location	Estimate *	Project Cost at Award *	Cost through SFY 2009
Henry	N	4B0801G	5/2009	Bridge rehabilitation on Rte. N over Honey Creek.	\$603	\$334	\$0
Jackson	150	4P2205	6/2008	Water line relocation from Colorado Street to east of White Street in Kansas City.	\$1,603	\$1,811	\$1,828
Jackson	150	4P2225	6/2008	Installation of water line from US 71 to Lumpkins Fork Creek.	\$4,275	\$3,522	\$2,808
Jackson	150	4U1129	3/2007	Replace bridge over railroad and Big Creek 2 miles east of Rte. 291 in Greenwood.	\$8,415	\$8,953	\$9,113
Jackson	150	4U1129B	5/2007	Demolition of building for utility relocation at bridge K0593.	\$10	\$6	\$0
Jackson	150	4U1130B	6/2008	Widen to four lanes from Rte. 71 to Lumpkins Fork Creek in the City of Grandview. First phase of construction of job 4U1130. Major project made possible by Amendment 3.	\$11,075	\$14,226	\$3,649
Jackson	150	4U1130C	4/2009	Capacity improvements from Lumpkins Fork Creek to Horridge Road in the City of Kansas City. Second phase of construction of job 4U1130. Major project made possible by Amendment 3.	\$8,638	\$8,012	\$44
Jackson	24	4P1364	4/2008	Replace bridge over Missouri Pacific Railroad between Overton Avenue and Huttig Avenue in Independence.	\$8,167	\$8,584	\$5,031
					1	1	l

(Dollars are in Thousands)

		1	A		(Dollars are III Tribusarius)		
County	Route	Job No.	Award Date	Description of Improvement / Location	Estimate *	Project Cost at Award *	Cost through SFY 2009
Jackson	24	4S2011	1/2009	Bridge maintenance and rehabilitation over Cambridge Avenue and Burlington Northern Santa Fe Railroad.	\$2,955	\$2,216	\$350
Jackson	291	4P1417	1/2007	Rehabilitate bridges over 39th Street in Independence.	\$3,161	\$2,574	\$2,431
Jackson	291	4P1835	3/2009	Pavement and drainage improvements at the interchange of Truman Road.	\$182	\$159	\$151
Jackson	35	411640	4/2004	Repair sidewalk and replace bridge rails on 14th Street Bridge over I-29 in Kansas City.	\$115	\$126	\$475
Jackson	35	411966	2/2009	Resurfacing and shoulder treatments from 25th Street to the Kansas State line.	\$455	\$786	\$9
Jackson	40	4P1653	7/2008	Wetland mitigation bank located beneath dam of Blue Springs Lake reservoir.	\$709	\$887	\$906
Jackson	40	4S1776	8/2007	Safety improvements from Hocker to west of Lee's Summit Road in the City of Kansas City.	\$2,828	\$2,138	\$1,963
Jackson	435	410766C	3/2001	Reconfigure I-435 portion of I-470/I-435/Rte. 71 interchange, new and relocated pavement and bridges from north of Bannister Road to west of Grandview Road.	\$46,628	\$55,888	\$54,353
		1]

(Dollars are in Thousands)

							· · · · · · · · · · · · · · · · · · ·
County	Route	Job No.	Award Date	Description of Improvement / Location	Estimate *	Project Cost at Award *	Cost through SFY 2009
Jackson	435	411930	2/2009	Pavement and shoulder treatments from the Missouri River to Rte. 24 in the City of Kansas City.	\$3,242	\$1,642	\$816
Jackson	435	411977	2/2009	Bridge approach repair on southbound bridge at Raytown Road.	\$175	\$226	\$26
Jackson	435	4Q1572B	4/2008	ITS interstate expansion at various locations from Route 40 to Holmes Road in Jackson County.	\$2,070	\$1,543	\$1,939
Jackson	470	410766D	5/2002	Reconstruct westbound lanes of I-470, build 6 new bridges and remove 9 existing bridges from Blue Ridge Boulevard west to Grandview Road. Bridges A1923, A1876, A1924, A1921, A1922, A1873, A1854.	\$66,279	\$73,328	\$72,218
Jackson	470	410766J	6/2005	Reconstruct I-435/I-470/US 71 interchange, new SB 71 and 435 ramps, finish NB 435, add lane EB 435 at US 71, 470/435 from I-435 at US 71 to I-470 at Hillcrest Overpass. Amendment 3 project.	\$8,429	\$11,595	\$11,129
Jackson	470	4l1571B	10/2006	ITS Deployment on I-470 from Hillcrest Road to Colbern Road and on US-71 from Red Bridge Road to Main Street.	\$1,307	\$943	\$989
Jackson	470	411616	1/2007	Pavement and bridge rehabilitation from north of Bowlin Road to north of I-70.	\$4,974	\$4,744	\$4,635
Jackson	470	4I1641B	7/2007	Construction of half diamond interchange at Pryor Road and installation of a collector distributor lane on EB I-470.	\$26,435	\$21,547	\$21,421
		1			I	1	1

(Dollars are in Thousands)

			Aurond		(Dollars are III Tribusarius)		
County	Route	Job No.	Award Date	Description of Improvement / Location	Estimate *	Project Cost at Award *	Cost through SFY 2009
Jackson	470	4l1641D	8/2008	Construct a half diamond interchange at Blue Parkway and install a collector distributor lane on EB I-470 and WB I-470.	\$25,960	\$32,857	\$17,293
Jackson	470	411650	10/2008	Construct a new interchange at Strother Road and improvements including auxiliary lanes on I-470.	\$21,176	\$15,809	\$286
Jackson	470	411714	10/2006	Rehabilitate Hillcrest Road bridge over I-470.	\$999	\$744	\$693
Jackson	470	411837	1/2009	Pavement and shoulder treatments from west of Hillcrest to Raytown Road in the City of Kansas City.	\$2,046	\$2,058	\$22
Jackson	470	412010	1/2009	Improve bridge approach pavement on bridges from west of Hillcrest Road to Raytown Road in the City of Kansas City.	\$561	\$245	\$1
Jackson	470	412200	12/2008	Median protection on I-470 and Rte. 291 from 32nd Street to Rte. 50 in the cities of Independence and Lee's Summit.	\$1,825	\$1,315	\$209
Jackson	50	4S2197	11/2008	Lighting improvements near Colbern Road near the City of Lee's Summit and at Bynum Road in the City of Lone Jack.	\$222	\$205	\$212
Jackson	670	411762	6/2006	Mill and resurface roadway on the south side of the downtown loop from I-70 south junction to east of Broadway Street.	\$2,630	\$3,389	\$2,865
				<u> </u>	1	1	1

(Dollars are in Thousands)

	1	ı	A		(Donars are in Thousands)		
County	Route	Job No.	Award Date	Description of Improvement / Location	Estimate *	Project Cost at Award *	Cost through SFY 2009
Jackson	7	4S1745	6/2006	Reconstruct two-lane rural to four-lane urban typical section from south of Wyatt Road to north of Colbern Road. Amendment 3 project.	\$6,391	\$6,681	\$6,287
Jackson	70	411402	12/2007	Replace bridge and interchange improvements at Noland Road in the City of Independence.	\$13,734	\$12,298	\$12,535
Jackson	70	4 2013	3/2008	Structural repairs, painting, and rehabilitation of bridge over Manchester Trafficway in the City of Kansas City.	\$8,799	\$7,236	\$7,421
Jackson	70	4 2021	2/2009	Bridge rehabilitation at bridge to I-35 northbound.	\$2,173	\$1,498	\$867
Jackson	71	4l0766F	5/2005	Replace KC Southern Railroad Bridge over US 71 0.1 mile north of Blue Ridge Blvd. Project involves bridge A6260.	\$7,561	\$7,780	\$7,976
Jackson	71	410766G	6/2005	Reconstruct I-435/I-470/US 71 interchange and construct new US 71 service roads on both sides of US 71 from Red Bridge Road south to Blue Ridge Blvd.	\$11,724	\$15,146	\$15,190
Jackson	71	410766K	6/2005	Reconstruct I-435/I-470/US 71 interchange. Relocate Red Bridge Rd., Transit Cntr, widen Hickman Mills Dr., from I-470 to a half mile south of Red Bridge Road.	\$16,412	\$18,919	\$18,031
Jackson	71	410766L	6/2005	Reconstruct I-435/I-470/US 71 interchange. New ramp from WB 470 to NB 71 and add lane to WB 470 from I-470 over US 71 north to I-435 over US 71.	\$12,680	\$16,641	\$15,484
				1	l .		<u> </u>

(Dollars are in Thousands)

		1	Aand		(Donars are in Thousands)		
County	Route	Job No.	Award Date	Description of Improvement / Location	Estimate *	Project Cost at Award *	Cost through SFY 2009
Jackson	71	410766N	10/2006	Rebuild US 71 from Red Bridge Rd. south to Blue Ridge Blvd., complete ramp from EB I-435 to NB US 71, new US 71 pavement from Rte. W to 0.1 mile south of I-470.	\$23,834	\$31,654	\$28,457
Jackson	71	410766Q	10/2006	Widening Longview Road and adding Round-a-bout at Hickman Mills Road.	\$1,256	\$2,323	\$2,185
Jackson	71	4P1429	6/2008	Interchange revisions, including widening to add lanes, replace bridges, and new bridges at Rte. 150 in the cities of Grandview and Kansas City.	\$33,170	\$37,286	\$16,650
Jackson	71	4P1577	10/2006	Resurface roadway and rehabilitate bridges from 87th Street (beginning of Bruce R Watkins Drive) to the bridge over Rte. W. Project involves bridge L842.	\$840	\$748	\$722
Jackson	71	4P1829	12/2007	Pavement repair from Blue Ridge Blvd. to 155th Street in the City of Grandview.	\$1,848	\$607	\$1,063
Jackson	71	4P1849	12/2007	Thin pavement treatment the ramps and outer road from Blue Ridge Boulevard to the Cass County line near the City of Grandview.	\$1,959	\$918	\$908
Jackson	71	4P2007	12/2007	Pavement and shoulder treatments from Blue Ridge Blvd. to 155th Street in the City of Grandview.	\$4,036	\$1,354	\$1,343
Jackson	71	4S1967	2/2009	Pavement treatments from 75th Street to Bannister in the City of Kansas City.	\$1,283	\$922	\$159

(Dollars are in Thousands)

					12011	ars are in Thou	rourruo,
County	Route	Job No.	Award Date	Description of Improvement / Location	Estimate *	Project Cost at Award *	Cost through SFY 2009
Jackson	71	4U0011W	4/2002	Landscaping on Bruce R. Watkins Drive from 31st Street to 52nd Street.	\$2,247	\$2,243	\$1,855
Jackson	71	4U0011X	8/2004	Landscaping on Bruce R. Watkins Drive from Truman Road to 31st Street in Kansas City.	\$2,247	\$1,704	\$0
Jackson	78	4S1839	3/2009	Pavement treatments from Speck Road to Rte. 7 in the City of Independence.	\$1,933	\$1,695	\$1,562
Jackson	78	4S2186	9/2008	Curb and island improvements between I-435 and Sterling Ave. in the City of Independence.	\$149	\$113	\$15
Jackson	BB	4S1864	2/2009	Thin pavement treatment from I-70 to Rte. 24 between the Cities of Grain Valley and Buckner.	\$907	\$787	\$26
Jackson	BB	4S2193	2/2009	Shoulder improvements from Rte. 24 in Buckner to Pink Hill Road in Grain Valley.	\$551	\$552	\$5
Jackson	D	4S2246	6/2008	Pavement rehabilitation from Rte. 150 to Rte. 58 near City of Belton.	\$5,665	\$3,467	\$3,082
Jackson	E	4\$1865	3/2009	Thin pavement treatment from Rte. 150 to Rte. VV near the City of Lone Jack.	\$143	\$197	\$11
İ							

(Dollars are in Thousands)

	Dona's are in The				<u> </u>	rourruo,	
County	Route	Job No.	Award Date	Description of Improvement / Location	Estimate *	Project Cost at Award *	Cost through SFY 2009
Jackson	F	4S1060	5/2008	Improve and widen Rte F/I-70 eastbound off-ramp, and westbound off-ramp from I-70 to south of 10th Street in Oak Grove.	\$6,218	\$6,982	\$4,846
Jackson	F	4S1869	12/2008	Resurfacing from Tenth Street in Oak Grove to Rte. 50.	\$690	\$897	\$29
Jackson	F	4S2198	12/2008	Shoulder and rumble strip improvements from Hillside School Road in Oak Grove to Rte. 50.	\$752	\$760	\$20
Jackson	Various	4l1327D	5/2002	Construction of advanced freeway traffic management system (ITS) at the I-435, I-470, 71 interchange (Triangle).	\$1,168	\$1,728	\$1,748
Jackson	W	4S1937	8/2008	Resurfacing from Kansas State line to I-435 in Kansas City.	\$3,591	\$3,315	\$3,421
Jackson	W	4S2147	8/2008	Repair curb at various locations between I-435 and State Line Road in Kansas City.	\$190	\$183	\$187
Johnson	13	4P1138B	12/2008	Two-lane relocation on four-lane right of way from 0.6 mile north of Rte. 50 to south of Rte. DD. Major project made possible by Amendment 3.	\$20,847	\$22,222	\$8,012
Johnson	13	4P1138C	12/2008	Two lane roadway on four lanes of right of way from south of Rte. DD to north of Rte. Y south of Warrensburg.	\$19,562	\$15,881	\$4,392
İ							

(Dollars are in Thousands)

					120	ars are in Thou	
County	Route	Job No.	Award Date	Description of Improvement / Location	Estimate *	Project Cost at Award *	Cost through SFY 2009
Johnson	131	3S2009H	5/2009	Pavement improvements from Rte. 50 to Rte. 2. *Economic Recovery Project*	\$1,740	\$1,335	\$4
Johnson	50	4P1973B	4/2009	Resurfacing and shoulders treatments on eastbound lanes from Jackson County line to Rte. HH.	\$7,104	\$4,825	\$30
Johnson	DD	4S1814	1/2009	Resurfacing from Rte. 23 to Rte. 13 in the City of Warrensburg.	\$975	\$1,282	\$41
Johnson	00	4B0801F	1/2009	Bridge rehabilitation on Rte. OO over Honey Creek and Rte. ZZ over Panther Creek.	\$1,105	\$764	\$776
Lafayette	13	4P1103	11/2008	Two-lane relocation on four-lane right of way from Rte. 24 to County Road 113 (existing Rte. 13). Major project made possible by Amendment 3.	\$8,784	\$10,724	\$5,238
Lafayette	13	4P1960	2/2009	Resurfacing and shoulder treatments from Burns School Road to Bus. 13 near the City of Higginsville.	\$1,304	\$1,043	\$14
Lafayette	70	412261	3/2009	Pavement improvements on the eastbound and westbound lanes from the Jackson County line to Johnson Drive in the city of Odessa. *Economic Recovery Project*	\$8,348	\$7,559	\$166
Lafayette	FF	1S3009H	3/2009	Thin lift overlay from Gillespie Drive to Rte. O. *Economic Recovery Project*	\$747	\$483	\$1

(Dollars are in Thousands)

	1	<u> </u>	A		(Donars are in Thousands)		
County	Route	Job No.	Award Date	Description of Improvement / Location	Estimate *	Project Cost at Award *	Cost through SFY 2009
Platte	273	3S2009F	5/2009	Pavement improvements on Rte. 273 from Rte. JJ to I-29 and Spur 92 from Rte. 273 to Rte. 92. *Economic Recovery Project*	\$1,255	\$541	\$14
Platte	29	4l1662B	12/2007	Various pavement treatments at bridge approaches, rest area, and weigh station between Buchanan County line and Line Creek.	\$725	\$506	\$560
Platte	29	411979	3/2009	Resurface pavement and shoulders on northbound and southbound lanes at various locations from Rte. 273 to Vivion Road. *Economic Recovery Project*	\$12,927	\$13,022	\$881
Platte	435	411335	12/2007	Resurface pavement and shoulders from I-29 south junction to Clay County line.	\$6,036	\$2,208	\$2,087
Platte	45	1S3009C	5/2009	Thin lift overlay from Rte. 273 to Spur 45 south. *Economic Recovery Project*	\$718	\$559	\$1
Platte	45	4P1567	9/2008	Construct a roundabout to relocate Rte. K and Union Chapel Road 600 feet west of the intersection of existing Rte. 45 and Rte. K near the City of Parkville.	\$6,795	\$6,130	\$4,946
Platte	45	4P2148B	6/2009	Improvements to the bridge and approach over Bear Creek near latan.	\$1,402	\$412	\$32
Platte	635	4P1772	4/2009	Repair slide 0.5 mile north of High Drive in Riverside.	\$836	\$618	\$107

(Dollars are in Thousands)

	Donars are in the					<u> </u>	acarrac _j
County	Route	Job No.	Award Date	Description of Improvement / Location	Estimate *	Project Cost at Award *	Cost through SFY 2009
Platte	9	4I1709A	1/2008	Add lanes to reduce congestion east of Mattox Road to I-635 and Rte. 9 interchange.	\$9,111	\$4,934	\$3,685
Platte	9	4l1709B	1/2008	Constructing 4 lanes with turn lanes and Railroad bridge from Rte. 9 south in order to construct Horizon's Parkway North.	\$12,622	\$8,292	\$7,588
Platte	9	4\$1832	1/2009	Resurfacing from south of Barry Road to Rte. 45 in the Cities of Kansas City and Parkville.	\$354	\$475	\$405
Platte	92	4P1809	2/2009	Thin pavement and shoulder treatments from the Kansas State line to Rte. 45.	\$763	\$621	\$479
Platte	92	4P1925	3/2009	Resurfacing and shoulder treatments from Rte. 29 to Rte. DD near Smithville.	\$2,351	\$1,303	\$554
Platte	92	4P1925B	3/2009	Resurfacing and shoulder treatments from Bethel Road to 0.4 mile east of Winan Road.	\$497	\$386	\$149
Platte	92	4P1961	2/2009	Resurfacing and shoulder treatments from Rte. 45 to Rte. 92 Spur in Tracy.	\$1,095	\$827	\$671
Platte	92	4P2176	3/2009	Pavement improvements from Hampton Lane to east of I-29 near Platte City.	\$488	\$406	\$201
İ							

(Dollars are in Thousands)

		I	Award		(Dollars are in Thousands)			
County	Route	Job No.	Award Date	Description of Improvement / Location	Estimate *	Project Cost at Award *	Cost through SFY 2009	
Platte	D	4S1974	12/2007	Pavement and shoulder improvements from 1000' west of I-29 interchange to I-435 in the City of Kansas City.	\$2,565	\$1,293	\$1,260	
Platte	Н	4B0801C	11/2008	Bridge rehabilitation on Rte. H over I-29.	\$1,198	\$853	\$833	
Platte	V	4B0801B	1/2009	Bridge rehabilitation on Rte. CC over Clear Creek and Jordan bridge on Rte V.	\$873	\$608	\$245	
Ray	С	1S3009D	3/2009	Thin lift overlay from Rte. U to Rte. 10. *Economic Recovery Project*	\$314	\$201	\$1	
Ray	EE	4S2248	11/2008	Replace bridge 0.1 mile north of Route 210 on Route EE.	\$863	\$1,011	\$1,004	
Ray	Н	4B0801E	4/2009	Bridge rehabilitation on Rte H over Willow Creek and Rte E over Platte River.	\$1,025	\$680	\$190	
Ray	M	1S3009I	3/2009	Thin lift overlay from Rte. C to Rte. 10. *Economic Recovery Project*	\$350	\$227	\$0	
Various	Various	4l1327C	7/2001	Construct intelligent transportation system on I-35, I-70, Rte. 71, I-435 and I-670 in Kansas and Missouri. Relates to 4l1327 and 4l1327D.	\$44,762	\$39,227	\$33,214	

(Dollars are in Thousands)

			(Dollars are in Thousands)			
Route	Job No.	Award Date	Description of Improvement / Location	Estimate *	Project Cost at Award *	Cost through SFY 2009
Various	411400	6/2006	Replace bridges and curb of retaining walls for westbound Truman Road over I-35 and south leg of downtown loop from Holmes Road to McGee Street. Amendment 3 project.	\$15,623	\$17,499	\$16,954
Various	411566	8/2002	KC Scout and Transit Interface, Clay County ITS deployment and ramp metering on I-435 at various locations in Kansas City region.	\$1,431	\$1,528	\$566
Various	411573	6/2006	Mill, resurface and rehabilitate bridges on the west leg of downtown loop, on I-29 south to the Southwest Trafficway bridge.	\$5,613	\$8,474	\$7,608
Various	4l1853	4/2008	Asphalt Pavement repair on various routes at various locations in the urban area.	\$549	\$598	\$503
Various	4P1758	3/2006	Microsufacing pavement to improve safety at various rural locations.	\$109	\$145	\$101
Various	4P1759	3/2006	Microsurfacing pavement to improve safety at various urban locations.	\$218	\$188	\$239
Various	4P1760	3/2008	Pavement treatment to improve safety at various urban locations.	\$431	\$427	\$63
Various	4P1761	3/2008	Pavement treatment to improve safety at various rural locations.	\$216	\$252	\$74
	Various Various Various Various Various Various	Various 4I1400 Various 4I1566 Various 4I1573 Various 4I1853 Various 4P1758 Various 4P1759 Various 4P1760	Route Job No. Date Various 4I1400 6/2006 Various 4I1566 8/2002 Various 4I1573 6/2006 Various 4I1853 4/2008 Various 4P1758 3/2006 Various 4P1759 3/2006 Various 4P1760 3/2008	Route Job No. Date Description of Improvement / Location Various 4l1400 6/2006 Replace bridges and curb of retaining walls for westbound Truman Road over I-35 and south leg of downtown loop from Holmes Road to McGee Street. Amendment 3 project. Various 4l1566 8/2002 KC Scout and Transit Interface, Clay County ITS deployment and ramp metering on I-435 at various locations in Kansas City region. Various 4l1573 6/2006 Mill, resurface and rehabilitate bridges on the west leg of downtown loop, on I-29 south to the Southwest Trafficway bridge. Various 4l1853 4/2008 Asphalt Pavement repair on various routes at various locations in the urban area. Various 4P1758 3/2006 Microsufacing pavement to improve safety at various rural locations. Various 4P1759 3/2006 Microsurfacing pavement to improve safety at various urban locations. Various 4P1760 3/2008 Pavement treatment to improve safety at various urban locations.	Route Job No. Date Description of Improvement / Location Estimate* Various 4I1400 6/2006 Replace bridges and curb of retaining walls for westbound Truman Road over I-35 and south leg of downtown loop from Holmes Road to McGee Street. Amendment 3 \$15,623 Various 4I1566 8/2002 KC Scout and Transit Interface, Clay County ITS deployment and ramp metering on I-435 at various locations in Kansas City region. \$1,431 Various 4I1573 6/2006 Mill, resurface and rehabilitate bridges on the west leg of downtown loop, on I-29 south to the Southwest Trafficway bridge. \$5,613 Various 4I1853 4/2008 Asphalt Pavement repair on various routes at various locations in the urban area. \$549 Various 4P1758 3/2006 Microsufacing pavement to improve safety at various rural locations. \$109 Various 4P1759 3/2006 Microsurfacing pavement to improve safety at various urban locations. \$218 Various 4P1760 3/2008 Pavement treatment to improve safety at various urban locations. \$431	Route Job No. Date Description of Improvement / Location Estimate * at Award * at Awa

(Dollars are in Thousands)

	1			1=	(Donars are in Thousands)		
County	Route	Job No.	Award Date	Description of Improvement / Location	Estimate *	Project Cost at Award *	Cost through SFY 2009
Various	Various	4P1786	6/2006	Guardcable and guardrail repair at various locations in the urban District 4 area.	\$908	\$598	\$0
Various	Various	4P1787	6/2006	Guardcable and guardrail repair in rural District 4.	\$561	\$414	\$2
Various	Various	4P1852	3/2009	Preventive maintenance on various bridges in the urban area.	\$2,337	\$1,822	\$1,299
Various	Various	4P1862	6/2007	Guardrail and guardcable repair at various locations in the urban District 4 area.	\$908	\$650	\$1,640
Various	Various	4P1863	6/2007	Guardcable and guardrail repair in rural District 4.	\$561	\$383	\$906
Various	Various	4P1908	6/2008	Guardcable and guardrail repair in rural District 4.	\$561	\$518	\$1
Various	Various	4P1911	6/2008	Guardrail and guardcable repair at various locations in the urban District 4 area.	\$908	\$879	\$1
Various	Various	4P1912	6/2009	Guardrail and guardcable repair at various locations in the urban District 4 area.	\$909	\$1,064	\$1

(Dollars are in Thousands)

					(2011)	ars are in Thou	aourido _/
County	Route	Job No.	Award Date	Description of Improvement / Location	Estimate *	Project Cost at Award *	Cost through SFY 2009
Various	Various	4P1915	6/2009	Guardcable and guardrail repair in rural District 4.	\$562	\$360	\$1
Various	Various	4P2145	0/2007	3M tape installation at various locations throughout urban District 4.	\$715	\$663	\$1,088
Various	Various	4P2145B	0/2007	3M tape installation at various locations throughout rural District 4.	\$374	\$354	\$668
Various	Various	4P2249	6/2009	Pavement treatments at various locations in the urban area.	\$3,025	\$3,049	\$13
Various	Various	4S1999B	6/2007	Rehabilitate bridges, widen sidewalks and install aesthetic pedestrian fencing on the Grand, Main, Walnut, Baltimore and McGee bridges over I-670 in the downtown Kansas City Loop.	\$2,011	\$1,898	\$2,818
Various	Various	5l2153F	4/2008	On call interstate asphalt repair at various locations in District 4.	\$1,070	\$550	\$727
Benton	65	5P0889	5/2009	Bridge deck rehabilitation over Osage River just south of Warsaw. Involves bridge A3021. *Economic Recovery Project*	\$2,091	\$1,664	\$26
Benton	7	5P0866	5/2009	Rehabilitation of bridges on Rte. 83 over Truman Lake near Mockingbird Road; Rte. 65 over the Osage River near Warsaw; and Rte. 7 over Truman Lake. *Economic Recovery Project*	\$7,336	\$5,587	\$58
I.							<u> </u>

(Dollars are in Thousands)

	т		Aand		(Donars are in Thousands)		
County	Route	Job No.	Award Date	Description of Improvement / Location	Estimate *	Project Cost at Award *	Cost through SFY 2009
Benton	83	5P0888	5/2009	Rehabilitation of bridge deck over Truman Reservoir. Project involves bridge A3689. *Economic Recovery Project*	\$3,675	\$2,656	\$17
Boone	163	5\$0897	3/2009	Capacity and safety improvements from Champions Drive north to Rte. 740 in Columbia.	\$625	\$701	\$239
Boone	63	5P0907	10/2007	Grading, paving and bridge construction for interchange at Gans Road 1.0 mile south of Rte. AC.	\$9,281	\$5,483	\$5,447
Boone	63	5P0907B	10/2007	Grading, drainage and paving for Ponderosa Road and Gans Road.	\$6,288	\$3,255	\$3,347
Boone	63	5P0963	12/2008	Resurface (optional overlay) southbound lanes from 0.2 mile north of the Randolph County line to 0.5 mile south of Rte. 124 at the bridge over Silver Fork Creek.	\$2,424	\$2,419	\$56
Boone	70	1S3009N	5/2009	Thin lift overlay from Rte. 63 Connector to Rte. Z. *Economic Recovery Project*	\$314	\$320	\$1
Boone	763	5U0675	3/2008	Grading, drainage, paving, and right of way acquisition to widen to four lanes with left turn lanes from Big Bear Boulevard to Rte. 63 in Columbia.	\$27,900	\$19,347	\$17,406
Boone	Z	1S3009K	5/2009	Thin lift overlay from Rte. 124 to I-70. *Economic Recovery Project*	\$863	\$912	\$1
		1					<u> </u>

(Dollars are in Thousands)

		1	A		(Donars are in Thousands)		
County	Route	Job No.	Award Date	Description of Improvement / Location	Estimate *	Project Cost at Award *	Cost through SFY 2009
Callaway	54	5P0954	1/2009	Resurface (optional overlay) eastbound lanes from east of County Road 318 to 0.1 mile east of north Bus. 54 overpass.	\$2,726	\$2,511	\$432
Callaway	54	5P0955	1/2009	Resurface westbound lanes from 2 miles west of Rte. H to 1 mile west of County Road 348. Shoulder improvements from 1 mile west of County Road 348 to 0.4 mile west of Rte. AA/OO in Holts Summit.	\$2,504	\$2,405	\$884
Callaway	70	2l2161L	4/2009	On-call preventive maintenance and pavement repair from Rte. YY (Williamsburg exit) to Rte. T in Foristell.	\$422	\$426	\$0
Callaway	70	5l2153L	4/2008	On-call statewide preventive maintenance and pavement repair from the Williamsburg exit (Rte. YY) to Rte. T in Foristell.	\$358	\$574	\$131
Callaway	D	5B0801B	1/2009	Bridge rehabilitation on Rte. D over I-70, on Rte. JJ over I-70, Rte. M over I-70, and Rte. J over I-70.	\$2,561	\$1,991	\$808
Callaway	E	5B0801E	3/2009	Bridge rehabilitation on Rte. E at Four Mile bridge, Rte. D over Moniteau Creek, and Rte. HH over Smith Fork Creek.	\$1,111	\$707	\$4
Camden	5	5P0590	1/2008	Grading, drainage, and paving for 4 lanes from 1.7 miles south of Niangua Arm of Lake of the Ozarks to 1 mile north of Camdenton. Major project made possible by Amendment 3.	\$13,178	\$10,527	\$11,352
Camden	5	5P0590B	4/2006	Build bridges for new four-lane highway from 1.7 miles south of Niangua Arm to 1.0 mile north of Camdenton. Involves bridges LR5-89 interchange.	\$3,773	\$3,300	\$3,187
		<u> </u>]	<u> </u>		1	1

(Dollars are in Thousands)

		1	Award	T	(Dollars are in Thousands)		
County	Route	Job No.	Award Date	Description of Improvement / Location	Estimate *	Project Cost at Award *	Cost through SFY 2009
Camden	5	5P0590C	4/2006	Grading for 4 lane highway, outer roads and crossroads from 1.7 miles south of Niangua Bridge to 1.0 mile north of Camdenton.	\$20,465	\$26,976	\$25,697
Camden	5	5P0591	1/2008	Grading, drainage, and paving 4 lanes in part and 2 lanes in part from 1 mile north of Camdenton city limits to 0.2 mile south of new relocated Rte. 5 and Rte. 7 junction. Major project made possible by Amendment 3.	\$17,213	\$15,405	\$14,828
Camden	5	5P0591C	4/2006	Grading for 4 lanes, signals, lighting, outer roads, utilities, drainage, and bridges from 1.0 mile north of Camdenton city limits to 0.2 mile south of new relocated Rte. 7 junction.	\$16,823	\$18,885	\$20,154
Camden	5	5P0592A	4/2008	Grading and drainage for shared four lane pavement on relocation from 1.1 miles south of new Rte. 54 / Rte. 5 interchange to 0.8 mile south of Laclede County line. Relates to 8P0902 and 5P0592F. Major project made possible by Amendment 3.	\$24,461	\$18,454	\$14,224
Camden	5	5P0913	5/2009	Thin pavement treatment from south of the Niangua Bridge to Rte. 7.	\$1,178	\$1,066	\$0
Camden	54	5P0309A	9/2007	Grading, drainage, bridges, retaining walls, paving and utilities for four-lane Osage Beach expressway from Grand Glaize bridge to west of Rte. 42. Major project made possible by Amendment 3.	\$23,209	\$16,974	\$12,062
Camden	54	5P0347A	2/2009	Grading, bridges, and drainage for four-lane pavement and interchanges on relocation from Grand Glaize Bridge to Nichols Road. Paving for outer and side roads, grading and drainage from Rte. KK to 1.3 miles west of Rte. KK. Amendment 3 Major Project.	\$21,876	\$17,925	\$1,866
Camden	54	5P0648A	9/2007	Right of way acquisition, grading, drainage, bridges, and paving for four lanes on Osage Beach Expressway from 0.6 mile east of Bus. 54 south junction to 0.3 west of Rte. 42. Major project made possible by Amendment 3.	\$30,552	\$22,941	\$13,833

(Dollars are in Thousands)

			Award		1	(Dollars are in Thousands)		
County	Route	Job No.	Award Date	Description of Improvement / Location	Estimate *	Project Cost at Award *	Cost through SFY 2009	
Camden	54	5P0648B	11/2006	Grading and bridge 0.5 mile west of Rte. 42 portion of Osage Beach Expressway from west of Rte. 42 to Rte. 54 south junction. Major project made possible by Amendment 3.	\$8,248	\$8,250	\$9,280	
Camden	54	5P0953	3/2009	Resurfacing from 0.6 mile west of the Niangua bridge over the Lake of the Ozarks to 0.3 mile east of Rte. 73.	\$4,356	\$3,783	\$25	
Cole	17	1S3009L	5/2009	Thin lift overlay from Rte. 54 from Brush Creek. *Economic Recovery Project*	\$995	\$943	\$38	
Cole	50	5P0844	8/2007	Grading, paving, and drainage for construction of interchange at City View Drive in eastern Jefferson City. This is a cost share project.	\$12,427	\$11,558	\$11,857	
Cole	50	5P0844B	8/2007	Site grading associated with economic development at City View Drive interchange in eastern Jefferson City.	\$5,471	\$5,172	\$5,090	
Cole	С	3S2009I	5/2009	Pavement improvements from Rte. AA to Rte. 52. *Economic Recovery Project*	\$2,635	\$2,271	\$54	
Cooper	179	5B0801C	1/2009	Bridge rehabilitation on Rte. 179 over I-70, on Rte. 41 over I-70 and Rte. 5 over I-70.	\$2,549	\$1,186	\$419	
Cooper	70	2l2161J	4/2009	On-call preventive maintenance and pavement repair from Rte. F near Oak Grove to Rte. K in Cooper County.	\$422	\$426	\$0	

(Dollars are in Thousands)

	1	1	A		(Dollars are III Thousands)		
County	Route	Job No.	Award Date	Description of Improvement / Location	Estimate *	Project Cost at Award *	Cost through SFY 2009
Cooper	70	2l2161K	4/2009	On-call preventive maintenance and pavement repair from Rte. K to Rte. YY (Williamsburg exit) in Callaway County.	\$422	\$426	\$0
Cooper	70	5l2153J	4/2008	On-call preventive maintenance and pavement repair from Rte. F near Oak Grove to Rte. K in Cooper County.	\$381	\$609	\$476
Cooper	70	5l2153K	4/2008	On-call statewide preventive maintenance and pavement repair from Rte. K to the Williamsburg exit (Rte. YY) in Callaway County.	\$331	\$529	\$445
Cooper	70	512154	3/2009	Pavement improvements on the westbound lanes from 0.3 mile east of Rte. B to the Saline County line. *Economic Recovery Project*	\$7,800	\$8,406	\$263
Cooper	70	512166	5/2009	Installation of guardrail protection for Dynamic Message Signs (DMS) at various locations from Jackson County to Warren County.	\$179	\$139	\$6
Cooper	BB	5B0801F	2/2009	Bridge rehabilitation on Rte. BB at the Harlan bridge, and Rte F. over Sugar Creek.	\$1,035	\$517	\$488
Cooper	M	5B0801G	3/2009	Bridge rehabilitation on Rte. M over Chouteau Creek.	\$648	\$390	\$0
Gasconade	50	5P0957	12/2008	Resurfacing from 0.1 mile west of the Rte. 19 north junction to the Franklin County line.	\$3,363	\$1,880	\$862

(Dollars are in Thousands)

		1	T		(Dollars are III Tribusarius)		
County	Route	Job No.	Award Date	Description of Improvement / Location	Estimate *	Project Cost at Award *	Cost through SFY 2009
Maries	28	1S3009J	3/2009	Thin lift overlay from Rte. 63 to Dixon. *Economic Recovery Project*	\$954	\$913	\$6
Miller	17	5P0887	2/2009	Replace bridge over the Osage River 1 mile east of Tuscumbia. Project involves bridge J0719. *Economic Recovery Project*	\$10,133	\$10,059	\$3,438
Miller	54	5P0648C	3/2009	Right of way acquisition, grading, drainage and utility relocation for four lanes on Osage Beach Expressway from the Osage River Bridge to just east of Bus. 54.	\$11,059	\$13,146	\$12,800
Moniteau	50	5P0631A	7/2008	Right of way acquisition, grading, bridge, drainage, and paving for bypass south of California from west of California near Flag Springs Road to east of California near Rte. K. Major project made possible by Amendment 3.	\$38,864	\$33,098	\$18,681
Moniteau	50	5P0631F	7/2008	Grading and drainage for widening a portion of Jacket Factory Road from new Rte. 50 north approximately 1 mile to existing Rte. 50.	\$443	\$818	\$641
Moniteau	50	5P0632A	1/2007	Right of way acquisition, grading, drainage, and paving for four-lane divided on relocation from east of California near Rte. K to St. Martins. Amendment 3 project.	\$46,330	\$40,734	\$41,323
Moniteau	87	1S3009M	5/2009	Thin lift overlay from Rte. O to Rte. C. *Economic Recovery Project*	\$623	\$535	\$2
Pettis	50	5P0833	2/2008	Geometric improvements at the Rte. 50 and Rte. 65 intersection in Sedalia.	\$7,379	\$6,060	\$6,085
	ĺ				l	I .	

(Dollars are in Thousands)

	_		<u> </u>	•	(Dollars are III Tribusarius)		
County	Route	Job No.	Award Date	Description of Improvement / Location	Estimate *	Project Cost at Award *	Cost through SFY 2009
Pettis	50	5P0869	3/2009	Resurface (asphalt resurfacing) westbound lanes from 0.1 mile west of Rte. MM to Johnson County.	\$3,939	\$3,566	\$81
Pettis	50	5P0919	3/2009	Resurface (asphalt resurfacing) eastbound lanes from Johnson County to 0.1 mile west of Rte. MM.	\$3,974	\$3,713	\$42
Pettis	50	5P0940	3/2009	Safety improvements at intersection with Rte. 127, 9 miles west of Sedalia.	\$238	\$209	\$180
Pettis	65	5P0890	7/2008	Rehabilitate bridge over Rte. 765 in Sedalia. Project involves bridge A1040.	\$354	\$294	\$234
Pettis	65	5P0896	7/2008	Replace bridge deck over Union Pacific Railroad in Sedalia, 0.7 mile north of Rte. 50. Project involves bridge A1039.	\$826	\$800	\$676
Pettis	Н	5B0801D	4/2009	Bridge rehabilitation on Rte. H over Muddy Creek, Rte. E over Flat Creek and Basin Fork, and Rte. Y over Muddy Creek, and Rte. C over Brush Creek.	\$3,154	\$1,508	\$119
Various	Various	5B0800	5/2009	Design-Build Safe and Sound Project.	\$495,500	\$537,400	\$17,627
Various	Various	5P2145	0/2007	3M tape installation at various locations throughout District 5.	\$188	\$110	\$363
				<u> </u>	1	1	

(Dollars are in Thousands)

			Aa.d		(Donars are in Triousanus)		
County	Route	Job No.	Award Date	Description of Improvement / Location	Estimate *	Project Cost at Award *	Cost through SFY 2009
Franklin	100	6P1004	5/2008	Widen from 2 lanes to 4 lanes on same alignment from east of South Point Road to I-44. Major project made possible by Amendment 3.	\$43,991	\$34,386	\$23,046
Franklin	100	6P1004C	12/2006	Grading, bypass paving, and construction of a box culvert extension 950 ft east of International Avenue/Rabbit Trail Drive. Amendment 3 project.	\$50	\$899	\$186
Franklin	100	6P2053	7/2008	Improve signal interconnects on Rte. 100 from Pottery Road to Washington Heights in Washington and Rte. 47 from 3rd Street to Bieker Road in Washington.	\$694	\$535	\$311
Franklin	100	6S1597	2/2008	Replace bridge 0.5 mile east of Rte. 185 at Little Boeuf Creek.	\$1,804	\$1,567	\$1,681
Franklin	100	6S2122	2/2008	Pavement treatment from 1 mile west of St. Louis County line to Rte. T.	\$1,548	\$1,350	\$1,384
Franklin	185	6S1850	3/2007	Rte. 185 and Elmont Road Crossing of I-44 including associated outer road improvements from 1100' north of I-44 to 1450' south of I-44.	\$13,086	\$17,483	\$18,126
Franklin	44	6I0735D	6/2009	Interchange improvements and Osage Street capacity improvements. Major project made possible by Amendment 3.	\$16,923	\$14,909	\$6,745
Franklin	44	611801	6/2008	Widen bridge to accommodate proposed future interchange modifications at Rtes. 185/D over I-44.	\$2,331	\$2,936	\$2,442

(Dollars are in Thousands)

	1	т т			(Dollars are III Thousands)		
County	Route	Job No.	Award Date	Description of Improvement / Location	Estimate *	Project Cost at Award *	Cost through SFY 2009
Franklin	44	611880	10/2008	Rehabilitate eastbound and westbound twin bridges and Rte. AT bridge over the Bourbeuse River.	\$2,157	\$1,781	\$1,133
Franklin	44	612017	5/2009	Improve roadway surface from west of Rte. 30 to Rte. 50 and Rte. O/Pin Oak Creek to east of Rte. 100.	\$4,267	\$2,723	\$24
Franklin	47	6P2053B	7/2008	Improve signal interconnects at Rte. 47 from Clearview to Rte. 50 in Union, Rte. 47 from Rte. 30/47 to I-44 in St. Clair, I-44 at Rte. 100 in Washington, I-44 at Rte. 100 in Gray Summit, and I-44 at 44 BL in Pacific.	\$692	\$670	\$269
Franklin	47	6P2091	5/2009	Safety and capacity improvements at Country Club Lane.	\$650	\$585	\$101
Franklin	47	6P2158	2/2009	Bridge rehabilitation on the Missouri River Bridge in Washington.	\$5,971	\$5,780	\$1,696
Franklin	50	6P1948B	2/2008	Pavement treatment on Rte. 50 from east of Gerald to Rte. 47 South in Union and Rte. 47 from Miller Drive to Commercial Avenue in St. Clair.	\$3,886	\$2,443	\$2,612
Franklin	50	6P1993	6/2009	Construct turn lanes at the intersection of Denmark Road/Progress Parkway.	\$988	\$865	\$30
Franklin	50	6P2053C	7/2008	Improve traffic flow and signal interconnects from Independence Drive to Prairie Dell Road in Union.	\$540	\$498	\$272
<u> </u>		1					L

(Dollars are in Thousands)

					(Donais are in Ti		ousanus)	
County	Route	Job No.	Award Date	Description of Improvement / Location	Estimate *	Project Cost at Award *	Cost through SFY 2009	
Franklin	50	6P2075	6/2009	Widen from two to five lanes from Rte. 47 South to west of Denmark Road.	\$7,705	\$6,020	\$1,561	
Franklin	AP	6L0900F	4/2009	Thin lift pavement treatment from the beginning of state maintenance to Rte. NN.	\$65	\$44	\$1	
Franklin	С	6B0801L	6/2009	Bridge rehabilitation on Rte. C over Boeuf Creek.	\$983	\$631	\$0	
Franklin	PP	6B0801C	5/2009	Bridge rehabilitation on Rte. PP over Hoosier Creek.	\$419	\$258	\$6	
Jefferson	110	6S1984	1/2009	Resurfacing and upgrade shoulders from Rte. 21 to Rte. CC and add turn lanes at Athena School Road, East Upper Plattin Road, and Upper Plattin Road.	\$3,296	\$2,127	\$1,847	
Jefferson	21	6P0876E	6/2007	Paving from 0.3 mile north of Lake Lorraine Road to Hayden Road. Amendment 3 project.	\$9,408	\$7,493	\$8,064	
Jefferson	21	6P1788	2/2009	Thin pavement treatment on 3 disconnected sections from south of new Rte. M to Old Rte. M and north of Lake Lorraine to Rte. A.	\$1,870	\$850	\$99	
Jefferson	21	6P1909	4/2009	Resurface bridge deck over the Meramec River.	\$2,379	\$2,207	\$276	

(Dollars are in Thousands)

,					(Donai's are in Thous		<i>sanus</i>	
County	Route	Job No.	Award Date	Description of Improvement / Location	Estimate *	Project Cost at Award *	Cost through SFY 2009	
Jefferson	30	6B0801D	11/2008	Bridge rehabilitation on Rte. 30 over Dulin Creek.	\$767	\$471	\$463	
Jefferson	30	6P1803	2/2008	Add left-turn lanes for eastbound and westbound Rte. 30, extend box culvert, upgrade signals, signing, and lighting at Little Brennan Road.	\$2,226	\$1,441	\$1,415	
Jefferson	30	6S1962	1/2009	Resurfacing cold-in-place from the Franklin Co. line to the four-lane section west of Rte. B, add left turn lane at Rte. Y and add centerline and edgeline rumble strips from the Jefferson Co. line to Rte. K in Franklin Co.	\$4,621	\$3,512	\$428	
Jefferson	30	6S2184	4/2009	Signal and lighting improvements at Delores Road.	\$317	\$257	\$43	
Jefferson	30	6S2248	6/2009	Signal improvements and construct southbound right turn lane at Rte. PP intersection.	\$321	\$259	\$68	
Jefferson	55	6B0801B	11/2008	Bridge rehabilitation on I-55 over Rte. 61 and Isle Dubois Creek.	\$2,199	\$1,150	\$997	
Jefferson	55	611416	11/2008	Construct half diamond interchange at Rte. TT. MoDOT Economic Development/Cost Share project with the Holcim Plant in Ste. Genevieve County. Project involves bridge A1990.	\$4,727	\$3,414	\$3,260	
Jefferson	55	611923	10/2008	Structural steel painting under all expansion device locations, seal abutment on beam cap and vertical face of back wall on both northbound and southbound bridges over the Meramec River.	\$630	\$584	\$577	
		1	1		1	1	l	

(Dollars are in Thousands)

	1	1	Aand		(Dollars are in Thousands)		
County	Route	Job No.	Award Date	Description of Improvement / Location	Estimate *	Project Cost at Award *	Cost through SFY 2009
Jefferson	55	612016	6/2009	Ultra-thin bonded asphalt wearing surface (UBAWS) overlay from Rte. Z to the Ste. Genevieve County line.	\$4,950	\$4,444	\$29
Jefferson	61	6S1961	11/2008	Resurfacing, roadway improvements and rehabilitate 2 bridges from I-55 at Airport Road to Rte. OO in Ste. Genevieve County.	\$8,926	\$7,035	\$510
Jefferson	61	6S2064	10/2007	Signal interconnects at Rte. 61/67 from north of Meramec River to Rte. 231, I-55 at Richardson Road interchange, I-55 at Imperial Main interchange, and I-55 from Rte. 61/67 to Windsor Harbor.	\$1,164	\$906	\$966
Jefferson	61	6S2197	11/2008	Signal improvements at Rte. 231.	\$244	\$253	\$265
Jefferson	67	6S2202	6/2008	Add guardrail, eliminate crossovers and turn lane improvements from Rte. 61 to the St. Francois County line.	\$1,099	\$1,041	\$848
Jefferson	ВВ	6L0900E	4/2009	Thin lift pavement treatment from Old Rte. 21 to Rte. 30.	\$785	\$513	\$356
Jefferson	MM	6\$2027	2/2009	Improve vertical/horizontal alignments and add shoulders/turn lanes from 500' e/o Geerdes to w/o Miller Rd. and e/o Sycamore Springs Rd. to w/o Buckeye Valley Rd.	\$19,375	\$9,970	\$5,058
Jefferson	N	6\$1981	1/2009	Resurface from Rte. 21 to Thomas St. and full depth pavement replacement from Thomas St. to Donnelly St.	\$785	\$638	\$600

(Dollars are in Thousands)

	1				(Dollars are III Triousarius)		
County	Route	Job No.	Award Date	Description of Improvement / Location	Estimate *	Project Cost at Award *	Cost through SFY 2009
Jefferson	NN	6L0900B	4/2009	Thin asphalt overlay from Rte. 30 to Rte. O.	\$860	\$560	\$37
Jefferson	Old Hwy 21	6P2112	2/2009	Replace bridge deck over Sandy Creek.	\$673	\$542	\$263
Jefferson	Ols Hwy. 21	6P0876I	6/2007	Grading, drainage, and 4 new bridges from 0.3 mile north of Lake Lorraine Road to Hayden Road. Amendment 3 project.	\$29,428	\$22,891	\$21,269
St. Charles	40	6P0672C	5/2007	Interchange, new pavement, grading, drainage, and bridges from I-70 to 0.2 mile west of Lake St. Louis Blvd. Major project made possible by Amendment 3.	\$35,816	\$36,156	\$32,982
St. Charles	61	6P1527	1/2009	Resurface outer roads, commuter parking lot improvements, intersection lighting, and turn lanes at Rte. P.	\$1,303	\$581	\$508
St. Charles	70	611735	6/2005	Install Intelligent Transportation Systems (ITS) Devices from I-270 in St. Louis County to Rte.T in St. Charles County.	\$7,096	\$4,844	\$5,973
St. Charles	70	611863	1/2009	Resurface from east of Lake St. Louis Blvd. to Rte. K.	\$2,698	\$1,786	\$300
St. Charles	70	611982	6/2009	Resurfacing on the north and south outer roads from Rte. K to Rte. 79.	\$1,345	\$1,135	\$19

(Dollars are in Thousands)

	1	1	1		(Donars are in Triousarius)		
County	Route	Job No.	Award Date	Description of Improvement / Location	Estimate *	Project Cost at Award *	Cost through SFY 2009
St. Charles	70	612059	10/2008	Provide signal networking from Rte. 40/61 to 5th Street.	\$1,425	\$686	\$246
St. Charles	94	6S1529	2/2009	Resurface and widening for 3 lanes from north of Rte. 370 to Rte. B.	\$1,551	\$1,077	\$758
St. Charles	94	6S1529B	6/2009	Resurface from Clark Street to south of Rte. 370.	\$749	\$644	\$5
St. Charles	94	6S1946	6/2009	Rehabilitate bridge over Femme Osage Creek.	\$624	\$495	\$51
St. Charles	94	6S1955	4/2009	Pavement overlay and add shoulders from Rte. H/J intersection to Rte. 67.	\$2,942	\$1,607	\$38
St. Charles	94	6U1028E	7/2007	Grading, drainage, paving, one-way outer roads, bridges, retaining walls, signing, signals, and lighting, 0.5 mile west of Harvester Drive to 0.4 mile east of Harvester Drive. Major project made possible by Amendment 3.	\$38,471	\$24,895	\$19,766
St. Charles	A	6S1942	6/2009	Bridge rehabilitation and pavement improvements from Rte. 61 to I-70.	\$3,123	\$2,619	\$76
St. Charles	С	6L0700C	6/2009	Thin lift asphalt overlay from Mid Rivers Mall Drive to end of state maintenance.	\$678	\$538	\$7

(Dollars are in Thousands)

						usarius)	
County	Route	Job No.	Award Date	Description of Improvement / Location	Estimate *	Project Cost at Award *	Cost through SFY 2009
St. Charles	D	6S2119	6/2008	Widen shoulders from 1.2 miles west of Callaway Fork Road to Callaway Fork Road.	\$593	\$505	\$137
St. Louis	100	6S1990B	11/2006	Signal upgrades on Rte. 100 from Big Bend Road to McKnight Road and on Rte. 67 from Rte. D to Rte. 100.	\$1,092	\$900	\$1,102
St. Louis	109	6S2173	7/2008	Replace span-wire signal with mast arm system at Augustine Road.	\$294	\$354	\$341
St. Louis	141	6P2149	2/2009	Bridge improvements at Meramec Station Road over Grand Glaize Creek.	\$303	\$301	\$324
St. Louis	141	6P2254	6/2009	Add right turn lane at Centurion.	\$70	\$66	\$26
St. Louis	170	6l1081B	6/2006	Grading, replace pavement, bridges, signals, lighting, and replace Olive Road interchange from north of Olive Road to north of Delmar Boulevard.	\$27,940	\$34,654	\$35,004
St. Louis	170	6Q1833	6/2008	Install ITS devices from I-270 to I-64.	\$6,968	\$5,172	\$6,022
St. Louis	180	6S2188	6/2009	Provide pedestrian accommodations at Lackland Road and Hanley Road and at Rte. D and Ashby Road.	\$456	\$487	\$81
<u> </u>				<u> </u>			<u> </u>

(Dollars are in Thousands)

			_	1	(Dollars are III Tribusarius)			
County	Route	Job No.	Award Date	Description of Improvement / Location	Estimate *	Project Cost at Award *	Cost through SFY 2009	
St. Louis	21	6S2063	10/2007	Signal interconnects at Rte. 21 from Rte. 30 to Rte. 61 and Rte. 30 from St. Louis City to I-270.	\$1,142	\$883	\$958	
St. Louis	231	611687	4/2007	Replace two bridges with one bridge, addition of northeast loop ramp, and modifications to southeast and southwest ramps over I-255.	\$8,009	\$8,681	\$9,276	
St. Louis	231	6S2063B	10/2007	Signal interconnects at Rte. 231 from north of I-255 to Hoffmeister, Rte. 267 from Rte. 61 to Military Road and Rte. 366 from Rte. P to Rte. 30.	\$1,019	\$784	\$799	
St. Louis	231	6S2153	6/2009	Ultra-thin bonded asphalt wearing surface from Christopher Road to the Meramec River.	\$964	\$875	\$29	
St. Louis	255	611960	4/2009	Resurfacing and roadway improvements from Rte. 61/67 to Koch Road.	\$2,066	\$1,524	\$59	
St. Louis	30	6S1784	10/2008	Replace bridge over Gravois Creek and add outside lane and shoulder from west of Gravois Creek to east of Gravois Creek.	\$3,094	\$2,890	\$3,068	
St. Louis	340	6S1990	11/2006	Signal upgrades from I-270 to I-170.	\$792	\$835	\$944	
St. Louis	364	6U0803N	11/2001	Paving, signals, signing, and lighting along the Page Avenue extension from Missouri River to east of Amiot Drive in St. Louis area.	\$22,693	\$21,074	\$20,823	
				<u> </u>		<u> </u>	I	

(Dollars are in Thousands)

1			A		(Dollars are III Thousands)		
County	Route	Job No.	Award Date	Description of Improvement / Location	Estimate *	Project Cost at Award *	Cost through SFY 2009
St. Louis	40	6P2147	5/2009	Construct westbound exit ramp and eastbound entrance ramp at the Spirit of St. Louis Boulevard.	\$2,260	\$1,844	\$231
St. Louis	44	611796	7/2006	Replace existing lighting facilities and install high mast lighting from Elm Avenue to north of I-55.	\$918	\$2,109	\$2,107
St. Louis	44	611881	3/2009	Rehabilitate westbound bridges over the Meramec River west of Lewis Road.	\$2,823	\$2,631	\$299
St. Louis	44	611979	3/2009	Replace bridge deck at Lewis Road interchange.	\$1,278	\$1,246	\$283
St. Louis	44	612078	4/2009	Pavement treatment on north outer road from Rte. 141 to end of state maintenance and south outer road from Rte. 141 to Rudder Road.	\$1,192	\$1,060	\$933
St. Louis	44	6l2107	7/2007	Restripe existing roadway to provide five lanes in each direction from I-270 to Grand Avenue.	\$2,940	\$3,028	\$3,272
St. Louis	44	612123	6/2009	Asphalt shoulder repair from I-270 to Rte. 109.	\$455	\$307	\$11
St. Louis	44	612208	6/2008	Pavement treatment from Williams Road to I-270.	\$1,685	\$2,098	\$1,797

(Dollars are in Thousands)

			_				
County	Route	Job No.	Award Date	Description of Improvement / Location	Estimate *	Project Cost at Award *	Cost through SFY 2009
St. Louis	55	6l1541B	6/2009	Replace 3 bridges and rehabilitate 3 bridges, resurface ramps, upgrade signals, lighting, fencing, signing, and sidewalks from Rte. 61/67 (Lindbergh Blvd.) to 4500 Broadway.	\$11,871	\$8,375	\$1,086
St. Louis	55	612056	3/2008	Add shared left/right lane to existing dedicated left-turn lane. The existing right-turn lane will become a dedicated right-turn lane at Reavis Barracks Road interchange.	\$630	\$457	\$606
St. Louis	64	610978	12/2006	Design/Build project. 15 interchanges, 41 bridges, bike/ped on cross st., ITS, urban design, soundwalls, retaining walls, and arterial route improvements from west of Spoede to west of Sarah. Project costs for the Design/Build project total \$535 million.	\$548,694	\$529,867	\$441,294
St. Louis	67	6P1538	5/2006	Rehabilitate Missouri River Bridge at the St. Louis/St. Charles County line. Amendment 3 project.	\$7,622	\$4,187	\$4,475
St. Louis	67	6P1828	6/2008	Add turn lanes and improve access control at Patterson Road and Lindsay Lane intersections.	\$746	\$886	\$836
St. Louis	67	6P1829	6/2008	Pavement treatment from I-270 to Rte. AC.	\$9,245	\$7,428	\$6,167
St. Louis	67	6Q2037G	6/2008	Provide signal network system and connect to the Transportation Management Center from I-270 to Rte. AC.	\$1,131	\$1,108	\$909
St. Louis	67	6S2060	6/2008	Upgrade the signal system from Whitehall Manor to Rte. 100.	\$896	\$616	\$711
					l		

(Dollars are in Thousands)

		1			1	1	isarius)
County	Route	Job No.	Award Date	Description of Improvement / Location	Estimate *	Project Cost at Award *	Cost through SFY 2009
St. Louis	67	6S2109	6/2008	Replace signal facilities at White Hall Manor Drive.	\$295	\$259	\$224
St. Louis	67	6S2133	5/2009	Construct sidewalk ramps from Old St. Charles Road to Rte. 100.	\$2,872	\$1,545	\$243
St. Louis	70	611956	5/2009	Pavement repair and resurface shoulders at Earth City Expressway ramps and mainline.	\$567	\$463	\$34
St. Louis	70	612001	5/2009	Install mast lighting facilities at the I-170 interchange.	\$1,519	\$1,133	\$137
St. Louis	70	612106	7/2007	Restripe existing roadway to provide four lanes each direction from I-270 to I-170.	\$3,761	\$2,464	\$2,022
St. Louis	AC	6S2174	6/2008	Replace span-wire signal with mast arm system at I-270.	\$430	\$464	\$502
St. Louis	D	6S1990C	11/2006	Signal upgrades on Rte. D from I-270 to I-170 and I-170 from Rte. D to Ladue Road.	\$716	\$572	\$757
St. Louis	D	6S2169	2/2009	Bridge rehabilitation at Westport Plaza Drive overpass.	\$632	\$408	\$410

(Dollars are in Thousands)

r				(Dollars are in Thousands)			
County	Route	Job No.	Award Date	Description of Improvement / Location	Estimate *	Project Cost at Award *	Cost through SFY 2009
St. Louis	Rudder Rd.	611959	4/2009	Pavement treatment and shoulders from the Rudder Rd. and I-44 exit ramp to the Meramec River in Fenton and Yarnell Road under I-44.	\$592	\$437	\$317
St. Louis	Various	611935	9/2006	Install 33 closed loop signal connections at various locations within St. Louis County and St. Charles County.	\$837	\$991	\$1,064
St. Louis City	30	600026	11/2008	Reconstruct signal at Loughborough Avenue.	\$256	\$278	\$139
St. Louis City	30	600027	11/2008	Reconstruct signal at Grand Avenue.	\$339	\$364	\$187
St. Louis City	30	600028	11/2008	Reconstruct signal at Jefferson Avenue.	\$383	\$461	\$383
St. Louis City	44	611989	3/2008	Replace retaining wall to improve sight distance on Hampton Avenue under the bridge at I-44.	\$560	\$490	\$541
St. Louis City	44	612055	3/2008	Improve interchange at Hampton Avenue between the I-44 on and off-ramps intersections.	\$3,748	\$1,505	\$1,585
St. Louis City	44	612247	6/2009	Add left turn lane from Southwest Avenue to eastbound I-44 on ramp.	\$230	\$151	\$18

(Dollars are in Thousands)

	_		T		· · · · · · · · · · · · · · · · · · ·	ars are in Thou	· · · · · · · · · · · · · · · · · · ·
County	Route	Job No.	Award Date	Description of Improvement / Location	Estimate *	Project Cost at Award *	Cost through SFY 2009
St. Louis City	55	611838	7/2007	Install ITS devices on I-55 from I-70 to Rte. M and I-64 from I-170 to Sara Street.	\$7,630	\$6,089	\$7,122
St. Louis City	55	611890	3/2009	Rehabilitate bridge decks and install fencing and lighting to bridges at 12th, Gravois, Sidney, Petalozzi, Arsenal and Utah Streets.	\$5,207	\$2,357	\$555
St. Louis City	55	611894	3/2009	Rehabilitate bridge at Lafayette Avenue over I-55.	\$1,235	\$791	\$374
St. Louis City	64	611708	6/2009	Coldmill and resurface, guardrail, barrier and signing upgrades from Taylor to Vandeventer.	\$4,567	\$3,494	\$143
St. Louis City	70	611581	12/2002	Enhancements to I-70; landscaping and retaining walls in the city of St Louis, Goodfellow to the Poplar Street Bridge.	\$6,038	\$4,919	\$5,318
St. Louis City	70	612058	10/2008	Add new signals at Grand Avenue and Broadway Street.	\$924	\$1,058	\$989
St. Louis City	70	612157	6/2009	Bridge improvements from Biddle Street to Washington Street (Broadway-Cole Street Viaduct in front of Edward Jones Dome).	\$2,402	\$2,219	\$27
St. Louis City	70	612189	6/2009	Replace bridges over I-70 at Madison and St. Louis Avenue.	\$7,712	\$4,881	\$3
	<u> </u>	<u> </u>		L		l	L

(Dollars are in Thousands)

					120	ars are in Thou	
County	Route	Job No.	Award Date	Description of Improvement / Location	Estimate *	Project Cost at Award *	Cost through SFY 2009
St. Louis City	70	6U1101	12/1998	Rehabilitate the Eads Bridge over the Mississippi River in St. Louis.	\$18,201	\$23,238	\$0
Various	Various	2I2161M	4/2009	On-call interstate concrete pavement repair at various locations in St. Louis Metro.	\$422	\$426	\$88
Various	Various	2l2161N	4/2009	On-call interstate asphalt pavement repair contract at various locations in Franklin and Jefferson counties.	\$422	\$426	\$47
Various	Various	2l2161O	4/2009	On-call interstate asphalt pavement repair contract at various locations in St. Charles and St. Louis counties and St. Louis City.	\$422	\$426	\$0
Various	Various	5l2153M	4/2008	On-call interstate concrete pavement repair at various locations in St. Louis Metro.	\$811	\$663	\$1,013
Various	Various	5l2153N	4/2008	On-call interstate asphalt pavement repair contract at various locations in Franklin and Jefferson Counties.	\$664	\$543	\$1,403
Various	Various	5l2153O	4/2008	On-call interstate asphalt pavement repair contract at various locations in St. Charles and St Louis Counties and St. Louis City.	\$663	\$542	\$0
Various	Various	6l2170	3/2009	Bridge maintenance at various locations in St. Louis County, St. Louis City and Jefferson County.	\$1,180	\$990	\$191
					1	1	

(Dollars are in Thousands)

	1	1			(Dollars are in Thousands)			
County	Route	Job No.	Award Date	Description of Improvement / Location	Estimate *	Project Cost at Award *	Cost through SFY 2009	
Various	Various	6P2145	0/2007	3M tape installation at various locations throughout District 6.	\$666	\$504	\$632	
Various	Various	6S2065	10/2008	Signal improvements on various routes and locations.	\$2,883	\$1,225	\$531	
Barry	60	7P0769	1/2008	Reimbursement of \$4.65 million in SFY 2011 to the City of Monett for previously awarded cost-share project.	\$9,306	\$6,564	\$1,334	
Barry	60	7P0824B	2/2009	Construct alternating/intermittent passing lanes from 0.6 mile east of Bus. 60 West in Monett to 0.3 mile east of Rte. 14. *Economic Recovery Project*	\$3,656	\$2,015	\$634	
Barry	60	7P0869	2/2009	Construct alternating/intermittent passing lanes from east of Chapell Drive in Monett to Kansas Avenue in Republic. *Economic Recovery Project*	\$19,172	\$7,796	\$2,043	
Barry	86	3S2009N	3/2009	Pavement, shoulder improvements and rumble stripes from Rte. F to 2.9 miles east of Rte. H. *Economic Recovery Project*	\$1,530	\$1,046	\$1	
Barry	Various	702146	1/2008	Grading, drainage, and paving for frontage and backage roads.	\$1,207	\$911	\$0	
Barton	160	7P0844	12/2008	Resurface from Rte. 71 to 0.2 mile east of Rte. E.	\$1,187	\$546	\$504	

(Dollars are in Thousands)

					120110	ars are in Thou	iouriuo,
County	Route	Job No.	Award Date	Description of Improvement / Location	Estimate *	Project Cost at Award *	Cost through SFY 2009
Barton	71	7P0589	5/2009	Convert at-grade intersection at Rte. 126 to an interchange as part of the upgrade to I-49. *Economic Recovery Project*	\$6,740	\$5,159	\$195
Barton	71	7P0797C	5/2009	Convert at-grade intersections at Rtes. DD and EE interchanges as part of the upgrade to I-49. *Economic Recovery Project*	\$6,490	\$4,218	\$184
Barton	71	7P0797D	5/2009	Convert at-grade intersections at Rtes. V and C to interchanges as part of the upgrade to I-49. *Economic Recovery Project*	\$5,706	\$4,286	\$236
Bates	52	1S3009O	5/2009	Thin lift overlay from Rte. BB to 1.6 miles east of Rte. W. *Economic Recovery Project*	\$293	\$234	\$1
Bates	71	7P0590	5/2009	Convert at-grade intersection at Rte. 52 (south) to interchange as part of the upgrade to I-49. *Economic Recovery Project*	\$7,868	\$6,035	\$432
Bates	71	7P0860	12/2008	Resurface from Rtes. A and B in Cass County to Rtes. A and B in Bates County.	\$7,923	\$10,199	\$50
Bates	71	7P2165	4/2009	Resurface disconnected sections of northbound lanes from Rte. 18 to Rtes. A/B.	\$3,721	\$3,261	\$4
Bates	D	7B0801B	1/2009	Bridge rehabilitation on Rte. D over Stewart Creek and Ladies Bridge on Rte. M.	\$809	\$601	\$388
					<u> </u>		L

(Dollars are in Thousands)

	1	1			(Dollars are in Thousands)			
County	Route	Job No.	Award Date	Description of Improvement / Location	Estimate *	Project Cost at Award *	Cost through SFY 2009	
Cedar	32	7P0591	10/2008	Roadway improvements on disconnected sections from 0.8 mile east of Rte. A to Rte. RA.	\$3,431	\$2,910	\$1,727	
Cedar	54	7P0855	12/2008	Resurface from 0.1 mile east of Rte. 32 in Cedar County to 0.3 mile east of Rte. MM in St. Clair County.	\$3,609	\$3,118	\$2,848	
Dade	N	7B0801E	5/2009	Bridge rehabilitation on Rte. N over Muddy Creek and Rte O in Jasper County on Buck bridge.	\$1,364	\$723	\$3	
Dade	Z	7B0801D	2/2009	Bridge rehabilitation on Rte. Z over Limestone Creek and Glass Hollow bridge and Rte. B at Campbell bridge.	\$1,848	\$1,196	\$735	
Jasper	43	7S0857	12/2008	Resurface from north of Rte. 171 to 0.1 mile south of Murphy Blvd. in Joplin.	\$881	\$896	\$737	
Jasper	F	7S0719	11/2008	Replace bridge over Cave Spring Branch 3.6 miles east of Rte. 37.	\$632	\$585	\$347	
Jasper	FF	7\$0770	3/2009	Intersection improvements at Main Street in Joplin.	\$7,021	\$3,830	\$2,663	
Jasper	FF	7S2161	6/2009	Construct turn lanes and improved geometrics at the intersection of Rte. FF and Prigmor Avenue and widen Rte. FF to include a center two-way left-turn lane from US 71 to Prigmor Avenue. *Economic Recovery Project*	\$2,285	\$2,016	\$73	

(Dollars are in Thousands)

	1			<u></u>	(Dollars are in Thousands)		
County	Route	Job No.	Award Date	Description of Improvement / Location	Estimate *	Project Cost at Award *	Cost through SFY 2009
Jasper	FF	7U0605B	6/2009	Construct turn lanes and improved geometrics at the intersection of Rte. FF and Prigmor Avenue and widen Rte. FF to include a center two-way left-turn lane from US 71 to Prigmor Avenue. *Economic Recovery Project*	\$2,235	\$1,509	\$355
Jasper	IJ	1S3009V	3/2009	Thin lift overlay from Rte. Z to Rte. P. *Economic Recovery Project*	\$332	\$198	\$178
Jasper	Р	1S3009U	3/2009	Thin lift overlay from Rte. J to Rte. 66. *Economic Recovery Project*	\$271	\$248	\$221
Jasper	Z	7S0883C	12/2008	Resurface from Rte. YY to Rte. 171 in Carl Junction.	\$152	\$222	\$186
Lawrence	39	1S3009R	3/2009	Thin lift overlay from Rte. 60 to 1.5 miles north of Rte. 248. *Economic Recovery Project*	\$752	\$548	\$0
Lawrence	39	7P0852	5/2009	Intersection improvements at Prospect Street in Aurora.	\$357	\$287	\$61
Lawrence	44	710599	9/2008	Replace interchange at Rte. 39 in Mount Vernon.	\$15,326	\$10,554	\$6,129
Lawrence	44	710872	12/2008	Resurface from 0.5 mile east of Rte. 39 to 1.6 miles east of Rte. 96.	\$9,428	\$6,746	\$415

(Dollars are in Thousands)

		- 1	T		(Dollars are III Thousands)		
County	Route	Job No.	Award Date	Description of Improvement / Location	Estimate *	Project Cost at Award *	Cost through SFY 2009
Lawrence	44	710884	12/2008	Resurface from Rte. H to 0.1 mile east of East Avenue in Mt. Vernon.	\$721	\$620	\$126
Newton	43	7S2148	3/2009	Intersection improvements at Douglas Fir Road.	\$589	\$314	\$59
Newton	44	2l2161Q	4/2009	On-call preventive maintenance and pavement repair from the Oklahoma state line to Greene County.	\$422	\$426	\$0
Newton	44	5l2153Q	4/2008	On call asphalt patching contract in Jasper, Newton, and Lawrence Counties from Oklahoma state line to Greene County line.	\$397	\$667	\$277
Newton	59	7S0883B	12/2008	Resurface from Bus. 71/Rte. AA in Newton County to the Arkansas state line.	\$1,246	\$1,227	\$930
Newton	60	7P0828	12/2008	Resurface from the Oklahoma state line to 0.1 mile east of Rte. 71.	\$2,132	\$1,897	\$776
Newton	60	7P0849	3/2009	Construct new intersection at Howard Bush Drive 1 mile east of Bus. 71 in Neosho.	\$528	\$429	\$123
Newton	60	7S0856	12/2008	Resurface disconnected sections from Bus. 71 to Hickory Creek in Neosho.	\$601	\$661	\$195

(Dollars are in Thousands)

					(Dollars are in Thousands)			
County	Route	Job No.	Award Date	Description of Improvement / Location	Estimate *	Project Cost at Award *	Cost through SFY 2009	
Newton	86	3S2009M	3/2009	Pavement, shoulder improvements and rumble stripes from Rte. P to 0.2 mile west of Rte. 71. *Economic Recovery Project*	\$1,225	\$932	\$10	
Newton	Various	702164	3/2009	Construct connections to new Rte. 60 intersection on High Street and Howard Bush Drive in Neosho.	\$170	\$209	\$16	
Newton	W	7B0801C	1/2009	Bridge rehabilitation on Rte. W over Shoal Creek and Rte. O over Turnback Creek.	\$1,156	\$720	\$357	
St. Clair	52	1S3009P	5/2009	Thin lift overlay from 1.0 mile west of Rte. P to 1.8 miles east of Rte. A. *Economic Recovery Project*	\$256	\$212	\$1	
Various	Various	7P0822	7/2006	On-call guard rail and guard cable repair at various locations on various routes in the Southwest Missouri area.	\$735	\$579	\$796	
Various	Various	7P2145	0/2007	3M tape installation at various locations throughout District 7.	\$462	\$433	\$590	
Vernon	54	7P2159	5/2009	Signal improvement at Bus. 71 (east) in Nevada.	\$222	\$126	\$24	
Vernon	ВВ	1S3009T	3/2009	Thin lift overlay from Rte. 54 to Rte. F. *Economic Recovery Project*	\$384	\$310	\$277	

(Dollars are in Thousands)

			Award		(Donars are in Thousands)		
County	Route	Job No.	Award Date	Description of Improvement / Location	Estimate *	Project Cost at Award *	Cost through SFY 2009
Vernon	К	1S3009Q	3/2009	Thin lift overlay from Bus. 71 to County Road 507. *Economic Recovery Project*	\$165	\$138	\$119
Vernon	W	1S3009S	3/2009	Thin lift overlay from Rte. 54 to .9 mile north of Highland. *Economic Recovery Project*	\$138	\$150	\$114
Vernon	ww	7B0801F	5/2009	Bridge rehabilitation on Rte WW over Townsend Slough bridge.	\$549	\$295	\$22
Christian	14	8P0588F	6/2008	Improve interchange capacity at Rte. 65 in Ozark.	\$6,976	\$7,926	\$5,969
Christian	14	8P2189	3/2009	SFY 2009 installation of guardrail and replacement of nonstandard guardrail at bridge J0450 over Spring Branch east of Nixa.	\$60	\$44	\$2
Christian	160	8P0886E	5/2009	Resurface, diamond grind pavement and seal shoulders from Rte. EE to Rte. 176.	\$1,244	\$745	\$19
Dallas	65	8P0591	12/2007	Grading, paving, bridges, and upgrade to expressway from 0.2 mile north of Rte. EE to Rte. 125. Major project made possible by Amendment 3.	\$32,431	\$22,098	\$18,545
Dallas	65	8P0833	7/2008	Construct four-lane roadway to improve congestion and safety from south of Truman Road in Buffalo to Rte. EE near Foose.	\$18,385	\$15,849	\$5,200

(Dollars are in Thousands)

					1= 0	ars are in Thou	acamac _j
County	Route	Job No.	Award Date	Description of Improvement / Location	Estimate *	Project Cost at Award *	Cost through SFY 2009
Dallas	65	8P0844	12/2007	Improve pavement on existing two lanes (future northbound lanes) from 0.2 mile north of Rte. AA in Dallas County to Rte. 125 in Greene County.	\$258	\$218	\$19
Dallas	73	8L0800B	3/2009	Thin pavement treatment from Grant St. to Rte. 32 in Buffalo.	\$142	\$100	\$5
Dallas	73	8\$0853	3/2009	Construct new two-lane roadway for Rte. 73 relocation from 2.0 miles north of Rte. 32 in Buffalo to Rte. 65.	\$1,560	\$1,117	\$227
Greene	13	8P0596	6/2008	Relocate northbound lanes from Pinewood Drive north of Rte. WW to FR 6 connector just south of Polk County line.	\$12,908	\$8,798	\$7,277
Greene	13	8P0841	12/2008	Construct Diverging Diamond Interchange improvements at I-44 and Kansas Expressway in Springfield.	\$4,662	\$3,718	\$2,635
Greene	160	8P2194	6/2009	Geometric improvements and signal at Jackson Street in Willard.	\$452	\$382	\$0
Greene	160	8U0535	12/2005	Widen to 4 lanes with designated left turn lanes, remove two railroad bridges, access management from Kearney Street to Chestnut Expressway in Springfield.	\$11,923	\$17,304	\$18,632
Greene	266	1S4009B	5/2009	Thin lift overlay from Rte. AB to Farm Road 107. *Economic Recovery Project*	\$129	\$100	\$2
							1

(Dollars are in Thousands)

			Award		(Donars are in Thousands)		
County	Route	Job No.	Award Date	Description of Improvement / Location	Estimate *	Project Cost at Award *	Cost through SFY 2009
Greene	266	8\$0851	12/2007	Improve capacity on Chestnut Expressway at the I-44 interchange and between I-44 and Farm Road 107.	\$11,798	\$7,514	\$7,639
Greene	44	2l2161Y	4/2009	On-call preventive maintenance and pavement repair in Greene County.	\$152	\$153	\$0
Greene	44	810904	2/2009	Resurface eastbound lanes from Strafford to Greene/Webster County line.	\$526	\$230	\$6
Greene	60	8P0683C	3/2009	Construct flyover ramps, bridges over the BNSF railway at the Rte. 60 (James River Freeway) and Rte. 65 interchange. Major project made possible by Amendment 3.	\$55,124	\$51,871	\$5,436
Greene	60	8P0692C	9/2007	Roadway improvements at the James River Freeway/Glenstone Avenue interchange in Springfield.	\$6,575	\$5,757	\$6,203
Greene	60	8P0898	3/2009	Rebuild WB bridge L5142 bridge deck and widen EB bridge A1218 over the James River/Lake Springfield.	\$11,788	\$8,348	\$349
Greene	65	8P0570	4/2007	Grading, paving and bridges to upgrade to expressway from Rte. 125 to Valley Water Mill Road. Amendment 3 project.	\$27,579	\$18,733	\$18,474
Greene	65	8P0789	2/2008	Add dual left-turn lanes, improve right-turn lane capacity at the Primrose Street intersection with Glenstone Avenue in Springfield.	\$3,752	\$1,217	\$1,334
				<u> </u>			L

(Dollars are in Thousands)

					(Dollars are III Tribusarius)		
County	Route	Job No.	Award Date	Description of Improvement / Location	Estimate *	Project Cost at Award *	Cost through SFY 2009
Greene	65	8P0832	4/2007	Diamond grind and pavement repair on existing two lanes (future northbound) to provide smoother pavement from Rte. 125 to Valley Water Mill Road.	\$912	\$611	\$463
Greene	65	8P0897	3/2009	Rebuild NB bridge A0647 to replace a deficient bridge and replace deck and superstructure on SB bridge A2072 to improve vertical clearance at the Route 60 interchange in Springfield.	\$6,916	\$6,784	\$208
Greene	65	8U0548B	5/2006	Grading, paving, bridge and retaining walls to reconstruct cloverleaf ramps at I-44 and Rte. 65 in Springfield. Amendment 3 project.	\$24,014	\$30,471	\$29,936
Greene	744	8P0879B	5/2009	Thin pavement treatment on Kearney Street west of Rte. 13.	\$987	\$981	\$22
Greene	744	8S0852	6/2007	Mill and resurface roadway between Route 65 and Route OO.	\$488	\$363	\$337
Greene	744	8S0919	9/2008	Widen to five lanes between Rte. 65 and LeCompte Avenue.	\$2,199	\$3,067	\$1,936
Greene	744	8S2152	9/2008	Rehabilitate Kearney Street bridge over Rte. 65.	\$509	\$603	\$99
Greene	AB	1S4009C	5/2009	Thin lift overlay from Rte. 160 to Rte. 266. *Economic Recovery Project*	\$408	\$329	\$2
	_1	1		1	ı	1	·

(Dollars are in Thousands)

				(Dollars are III Tribusarius)		
Route	Job No.	Award Date	Description of Improvement / Location	Estimate *	Project Cost at Award *	Cost through SFY 2009
Airport Blvd.	8S0795	12/2007	Construct roadway connection to serve new Midfield Terminal at Springfield/Branson National Airport.	\$6,774	\$6,136	\$6,047
D	8S2153	2/2009	Relocate Bedford Avenue intersection to the west to connect with Eastgate Avenue 0.2 mile east of Rte. 65 in Springfield.	\$537	\$293	\$223
EE	1S3009W	5/2009	Thin lift overlay from Rte. AB to Rte. 160. *Economic Recovery Project*	\$397	\$268	\$2
Н	1S4009F	5/2009	Thin lift overlay from south of Rte. KK to north of Valley Water Mill Rd. *Economic Recovery Project*	\$518	\$388	\$4
Н	8S0724	11/2008	Replace bridges, reconstruct as standard diamond interchange and widen Glenstone Avenue from north of Valley Water Mill Road to I-44.	\$11,607	\$10,669	\$4,833
M	8S0835	1/2009	Construct turn lanes and signalize Rte. M and Rte. ZZ intersection at Republic High School.	\$1,843	\$1,035	\$430
44	8U0576	6/2007	Improve Business Loop 44 west interchange in Lebanon.	\$6,809	\$6,828	\$7,107
5	8P2155	1/2009	Signalize the Rte. YY intersection in Lebanon.	\$734	\$723	\$365
_	Airport Blvd. D EE H M 44	Airport Blvd. 880795 D 882153 EE 183009W H 184009F H 880724 M 880835 44 8U0576	Route Job No. Date Airport Blvd. 8S0795 12/2007 D 8S2153 2/2009 EE 1S3009W 5/2009 H 1S4009F 5/2009 H 8S0724 11/2008 M 8S0835 1/2009 44 8U0576 6/2007	Route Job No. Date Description of Improvement / Location Airport Blvd. 880795 12/2007 Construct roadway connection to serve new Midfield Terminal at Springfield/Branson National Airport. D 882153 2/2009 Relocate Bedford Avenue intersection to the west to connect with Eastgate Avenue 0.2 mile east of Rte. 65 in Springfield. EE 1S3009W 5/2009 Thin lift overlay from Rte. AB to Rte. 160. *Economic Recovery Project* H 1S4009F 5/2009 Thin lift overlay from south of Rte. KK to north of Valley Water Mill Rd. *Economic Recovery Project* H 8S0724 11/2008 Replace bridges, reconstruct as standard diamond interchange and widen Glenstone Avenue from north of Valley Water Mill Road to I-44. M 8S0835 1/2009 Construct turn lanes and signalize Rte. M and Rte. ZZ intersection at Republic High School. 44 8U0576 6/2007 Improve Business Loop 44 west interchange in Lebanon.	Route Job No. Date Description of Improvement / Location Estimate * Airport Blvd. 850795 12/2007 Construct roadway connection to serve new Midfield Terminal at Springfield/Branson National Airport. \$6,774 D 8S2153 2/2009 Relocate Bedford Avenue intersection to the west to connect with Eastgate Avenue 0.2 mile east of Rte. 65 in Springfield. \$537 EE 1S3009W 5/2009 Thin lift overlay from Rte. AB to Rte. 160. "Economic Recovery Project" \$397 H 1S4009F 5/2009 Thin lift overlay from south of Rte. KK to north of Valley Water Mill Rd. "Economic Recovery Project" \$518 H 8S0724 11/2008 Replace bridges, reconstruct as standard diamond interchange and widen Glenstone Avenue from north of Valley Water Mill Road to I-44. \$11,607 M 8S0835 1/2009 Construct turn lanes and signalize Rte. M and Rte. ZZ intersection at Republic High School. \$1,843 44 8U0576 6/2007 Improve Business Loop 44 west interchange in Lebanon. \$6,809	Route Job No. Date Description of Improvement / Location Estimate * at Award* at Awar

(Dollars are in Thousands)

		Т	A 1		(Dollars are III Thousands)		
County	Route	Job No.	Award Date	Description of Improvement / Location	Estimate *	Project Cost at Award *	Cost through SFY 2009
Laclede	Various	8P0918	12/2007	SFY 2008 on-call asphalt pavement repair on major routes in Laclede County.	\$83	\$13	\$63
Ozark	160	8L0900B	2/2009	Thin pavement treatment from Rte. 5 to Rte. 181 through Gainesville.	\$609	\$600	\$552
Ozark	5	8L0900C	2/2009	Thin pavement treatment from Gainesville north city limits to Rte. 160.	\$89	\$109	\$110
Polk	13	8P0592C	9/2006	Install sleeve for sewer line 0.25 mile north of Route 32.	\$155	\$405	\$379
Polk	13	8P0597	9/2008	Relocate northbound lanes of Rte. 13 to improve safety from 565th County Road near Greene/Polk County line to 490th County Road south of Bolivar.	\$16,878	\$12,635	\$1,927
Polk	215	1S4009E	5/2009	Thin lift overlay from Rte. 123 to Rte. 13. *Economic Recovery Project*	\$564	\$480	\$3
Polk	AA	8B0801B	1/2009	Bridge rehabilitation on Rte. AA over Hominy Creek and Rte. 32 over the Niangua River.	\$1,201	\$653	\$358
Polk	Н	3S2009O	5/2009	Pavement and shoulder improvements from Rte. 32 to Rte. WW. *Economic Recovery Project*	\$2,973	\$2,202	\$10
					l .		L

(Dollars are in Thousands)

					(Donais are in Thou		ousarius)	
County	Route	Job No.	Award Date	Description of Improvement / Location	Estimate *	Project Cost at Award *	Cost through SFY 2009	
Stone	13	8P0452D	5/2006	Grading and paving for 2-lane relocation on Rte. 13 with left turn lanes. Grade for future 4-lane, delineated left turn lanes, and access from 1.08 miles north of Rte. 76 south junction to 1.26 miles south of Rte. 76 south junction. Amendment 3 project.	\$24,782	\$20,669	\$22,233	
Stone	13	8P0886C	6/2009	Thin pavement treatment from south of Rte. OO at Joe Bald Rd. to Rte. 86.	\$2,865	\$1,549	\$25	
Stone	13	8P0886D	5/2009	Diamond grind pavement and seal shoulders from Rte. 160 to north of Branson West.	\$366	\$247	\$12	
Stone	265	1S4009D	3/2009	Thin lift overlay from Rte. 76 to Rte. 165. *Economic Recovery Project*	\$364	\$324	\$297	
Stone	76	8P0892B	8/2007	Resurface roadway from Rte. 13 to Rte. 465.	\$1,512	\$835	\$847	
Taney	160	8P0813B	4/2009	Improve intersection capacity and safety at Coy Boulevard in Forsyth.	\$457	\$405	\$91	
Taney	248	8L0900D	2/2009	Thin pavement treatment from Rte. 160 to north of Shepherd of the Hills Expressway in Branson.	\$461	\$497	\$468	
Taney	65	8P0798B	3/2009	Demolish structure(s) on right-of-way at Rte. 248 interchange in Branson.	\$50	\$36	\$60	

(Dollars are in Thousands)

		1	A1		(Dollars are III Thousands)		
County	Route	Job No.	Award Date	Description of Improvement / Location	Estimate *	Project Cost at Award *	Cost through SFY 2009
Taney	76	8S0719	9/2006	Add turn lanes and coordinate traffic signals at two locations, at Roark Valley Road and Rte. 65 intersections in Branson.	\$1,590	\$2,474	\$2,613
Taney	86	8P2176	3/2009	SFY 2009 installation of guardrail and replacement of nonstandard guardrail throughout non-metropolitan District 8.	\$337	\$209	\$203
Various	Various	810869	5/2007	SFY 2008 on-call guardrail and guard cable repair in the Ozarks Transportation Organization area.	\$369	\$168	\$133
Various	Various	810870	5/2008	SFY 2009 on-call guardrail and guard cable repair in the Ozarks Transportation Organization area.	\$218	\$187	\$2
Various	Various	8P0856	5/2009	SFY 2010 on-call guardrail and guard cable repair in the Ozarks Transportation Organization area.	\$217	\$147	\$1
Various	Various	8P0857	5/2009	SFY 2010 on-call guardrail and guard cable repair throughout non-metropolitan District 8.	\$351	\$295	\$1
Various	Various	8P0873	5/2007	SFY 2008 on-call guardrail and guardcable repair throughout non-metropolitan District 8.	\$279	\$231	\$314
Various	Various	8P0874	5/2008	SFY 2009 on-call guardrail and guard cable repair throughout non-metropolitan District 8.	\$277	\$218	\$2
			1			1	

(Dollars are in Thousands)

		ı			(Donars are in Tribusarius)		
County	Route	Job No.	Award Date	Description of Improvement / Location	Estimate *	Project Cost at Award *	Cost through SFY 2009
Various	Various	8P0915	12/2007	SFY 2008 on-call asphalt pavement repair on major routes throughout non-metropolitan Christian, Greene and Taney counties.	\$83	\$25	\$51
Various	Various	8P0916	12/2007	SFY 2008 on-call asphalt pavement repair on major routes throughout the Ozarks Transportation Organization area.	\$219	\$22	\$204
Various	Various	8P2145	0/2007	3M tape installation at various locations throughout urban District 8.	\$131	\$118	\$160
Various	Various	8P2145B	0/2007	3M tape installation at various locations throughout rural District 8.	\$225	\$186	\$111
Various	Various	8P2190	4/2009	SFY 2009 on-call asphalt pavement repair on major routes in the Ozarks Transportation Organization area.	\$219	\$221	\$1
Various	Various	8P2191	4/2009	SFY 2009 on-call asphalt pavement repair on major routes throughout non-metropolitan District 8.	\$83	\$83	\$1
Webster	38	8S0820	7/2007	Widening, signals and intersection improvements on Marshfield Spur between I-44 and Rte. CC.	\$6,561	\$3,932	\$4,429
Webster	44	2l2161T	4/2009	On-call preventive maintenance and pavement repair in Webster and Laclede counties.	\$270	\$273	\$0
<u> </u>	i			<u> </u>			<u> </u>

(Dollars are in Thousands)

			A		(Dollars are III Thousands)		
County	Route	Job No.	Award Date	Description of Improvement / Location	Estimate *	Project Cost at Award *	Cost through SFY 2009
Webster	44	810750	2/2009	Resurface westbound lanes from Laclede/Webster County line to west of Bowen Creek bridge.	\$1,300	\$789	\$27
Webster	44	810837	5/2008	Construct new welcome center west of Conway.	\$13,758	\$12,315	\$12,158
Webster	44	810903	2/2009	Resurface eastbound lanes from Greene/Webster County line to Northview.	\$1,493	\$610	\$4
Webster	В	1S3009Z	5/2009	Thin lift overlay from Rte. AD to Bus. Rte. 60. *Economic Recovery Project*	\$308	\$251	\$1
Webster	IS44E TO RTB	8P0894F	2/2009	Thin pavement treatment on the I-44 ramps at Rte. B and Rte. 38 interchange.	\$517	\$209	\$190
Webster	IS44E TO Sampson Rd.	8P0894E	2/2009	Thin pavement treatment on the I-44 ramps at the Sampson Road/Sparkle Brook Road interchange.	\$259	\$123	\$1
Webster	К	1S3009Y	5/2009	Thin lift overlay from Rte. 60 to south of railroad. *Economic Recovery Project*	\$87	\$68	\$2
Webster	PP	1S3009X	5/2009	Thin lift overlay from Rte. 60 to 1.0 mile west of Rte. FF. *Economic Recovery Project*	\$108	\$89	\$1

(Dollars are in Thousands)

					12011	ars are in Thou	acarrac _j
County	Route	Job No.	Award Date	Description of Improvement / Location	Estimate *	Project Cost at Award *	Cost through SFY 2009
Webster	Various	8P0917	12/2007	SFY 2008 on-call asphalt pavement repair on major routes in Webster County.	\$165	\$23	\$23
Carter	J	9S2176	5/2009	Resurface from Rte. 60 to Sinking Creek Bridge. *Economic Recovery Project*	\$435	\$560	\$212
Crawford	44	912168	5/2009	Pavement rehabilitation on westbound lanes from 0.6 mile west of Rte. H to Phelps County line. *Economic Recovery Project*	\$1,030	\$993	\$6
Crawford	M	9B0801B	1/2009	Bridge rehabilitation on Rte. M over the Meramec River and Rte. 185 over Indian Creek.	\$1,403	\$691	\$59
Dent	19	9P2172	6/2009	Asphalt overlay of Rte. 19 (near and through Salem) from Rte. 68 to Rte. B.	\$405	\$433	\$3
Dent	32	9P0561	3/2009	Construct partial shoulders and partial relocation from County Road 605 to Rte. F.	\$1,543	\$1,511	\$510
Howell	17	1S4009I	5/2009	Thin lift overlay from Rte. 60 in Mt. View to Rte. 160. *Economic Recovery Project*	\$1,083	\$967	\$0
Howell	17	9B0801C	1/2009	Bridge rehabilitation on Rte. 17 over the Eleven Point River and the Harrison bridge on Rte. O.	\$1,183	\$557	\$366
1							

(Dollars are in Thousands)

					1	ars are ili Tilot	
County	Route	Job No.	Award Date	Description of Improvement / Location	Estimate *	Project Cost at Award *	Cost through SFY 2009
Howell	60	9P0364	2/2007	Grading, paving, and bridges to add lanes for divided highway from 0.15 mile east of County Road 1550 to 0.2 miles west of County Road 2990. Amendment 3 project.	\$17,861	\$18,239	\$18,800
Howell	60	9P0364L	2/2007	Grading, drainage, paving and bridges to add lanes for undivided highway from 0.2 miles west of County Road 2990 to 0.45 miles east of Route 17 North.	\$19,223	\$11,655	\$11,031
Howell	60	9P0381B	2/2008	Grading, paving and bridges for additional lanes from 0.5 mile east of Rte. 17 North to 0.3 mile west of County Road 60-638. Major project made possible by Amendment 3.	\$20,841	\$18,029	\$9,047
Howell	63	9P0566	1/2008	Widen and construct passing/climbing lanes from south of Rte. ZZ to north of Rte. 19 North.	\$10,009	\$5,832	\$6,886
Howell	63	9P2170	6/2009	Asphalt overlay of Bus. 63 (Willow Springs) from south of Rte. 60/63 North to north of Rte. 60/63 South.	\$283	\$245	\$1
Howell	63	9P2175	6/2009	Asphalt mill and fill from Rte. 63 to Broadway in West Plains. *Economic Recovery Project*	\$539	\$557	\$0
Iron	21	9P2173	6/2009	Asphalt overlay of Rte. 21 from Rte. E to Rte. 49.	\$485	\$389	\$1
Iron	221	9\$0557	1/2008	Resurface and construct shoulders from Rte. 21 in Iron County to Rte. 67 in St. Francois County at Farmington.	\$7,575	\$5,041	\$6,066
				<u> </u>			L

(Dollars are in Thousands)

		1	1 . 1		(Donars are in Thousands)		
County	Route	Job No.	Award Date	Description of Improvement / Location	Estimate *	Project Cost at Award *	Cost through SFY 2009
Iron	КК	9\$0609	5/2009	Asphalt overlay from Rte. 32 to Rte. TT (on Rte. KK) and from Rte. KK to Rte. 72 (on Rte. TT).	\$1,094	\$1,082	\$0
Oregon	Е	9B0801F	2/2009	Bridge rehabilitation on Rte. E over Louse Creek and Rte. W over Brazil Creek.	\$1,154	\$528	\$319
Phelps	44	2l2161S	4/2009	On-call pavement repair on I-44 from Rte. 63 to Rte. 30 in Franklin County.	\$422	\$426	\$49
Phelps	44	5l2153S	4/2008	On call asphalt patching contract in Phelps, Crawford, and Franklin Counties from Route 63 to Route 30.	\$304	\$510	\$357
Phelps	44	910574	6/2008	Replace bridge deck on I-44 eastbound bridge over the Little Piney River. Project involves bridge G0418.	\$3,098	\$2,998	\$3,030
Phelps	44	912166	5/2009	Major pavement rehabilitation/reconstruction on I-44 WBL from Business Loop 44 (Rolla) to Sugartree Road Interchange. *Economic Recovery Project*	\$13,582	\$12,246	\$11
Phelps	E	9S2174	6/2009	Asphalt overlay on Rte. E from Rte. HH to north of I-44 (Rolla).	\$71	\$64	\$2
Phelps	К	9B0801D	2/2009	Bridge rehabilitation on Rte. K over Spring Creek and Rte. M over Corn Creek.	\$1,049	\$751	\$170

(Dollars are in Thousands)

		1	т		1 (20	ars are in Thou	1041140)
County	Route	Job No.	Award Date	Description of Improvement / Location	Estimate *	Project Cost at Award *	Cost through SFY 2009
Pulaski	17	9P0468	3/2009	Bridge and overflow structure improvements north of Waynesville over Gasconade River. Project involves bridges J0802, K0112 and K0113.	\$7,421	\$5,138	\$1,911
Pulaski	17	9P2169	6/2009	Resurface Rte. 17 from Rte. 133 to Bus. Loop 44.	\$731	\$637	\$1
Pulaski	28	9P0546	2/2009	Improve roadway surface and construct shoulders from I-44 to Rte. C.	\$3,648	\$2,516	\$2,265
Pulaski	44	2l2161R	4/2009	On-call pavement repair on I-44 from Laclede County to Rte. 63 in Phelps County.	\$422	\$426	\$168
Pulaski	44	910603	3/2009	Resurface eastbound lane pavement from Rte. 17 to 1 mile west of Rte. 28.	\$6,574	\$5,529	\$340
Pulaski	44	912148	7/2008	Bridge expansion joint repair on I-44 bridges. Project includes bridge numbers A3061 EBL, A3061 WBL, A3062 EBL, A3062 WBL, and A3053 EBL.	\$1,051	\$869	\$948
Pulaski	44	912156	3/2009	Repair pavement in the eastbound lane in eastern Pulaski County and western Phelps County.	\$531	\$216	\$0
Pulaski	44	9P2178	6/2009	Asphalt mill and fill on LP 44 from Rte. H to SP 44 and on Rte. H from LP 44 to I44. *Economic Recovery Project*	\$1,332	\$953	\$0

(Dollars are in Thousands)

			_			ars are ili Tilot	1
County	Route	Job No.	Award Date	Description of Improvement / Location	Estimate *	Project Cost at Award *	Cost through SFY 2009
Ripley	142	1S4009H	3/2009	Thin lift overlay from Rte. V west of Doniphan to Rte. 160 in Doniphan. *Economic Recovery Project*	\$811	\$840	\$1
Shannon	60	9P0359B	8/2007	Grading, paving and bridges to add lanes for divided highway from 0.35 miles east of Rte. DD in Shannon County to 3.5 miles east of Rte. J in Carter County. Major project made possible by Amendment 3.	\$29,645	\$29,127	\$21,160
Shannon	60	9P0381C	2/2008	Grading, paving and bridges for additional lanes from 0.4 mile west of County Road 60-638 to 0.1 mile west of Rte. 19 South. Major project made possible by Amendment 3.	\$12,890	\$12,780	\$5,267
Shannon	60	9P0381D	8/2007	Grading, paving and bridges for additional lanes from 0.3 mile west of Rte. 19 south to 0.4 mile east of Rte. DD. Major project made possible by Amendment 3.	\$11,920	\$12,683	\$6,492
Texas	17	1S4009G	5/2009	Thin lift overlay from Rte. 106 in Summersville to Rte. 60 in Mt. View. *Economic Recovery Project*	\$649	\$602	\$0
Texas	60	9P0579	6/2008	Resurface from the West Branch of Piney Creek to 0.2 miles west of Business 60 and from Route 63 north to 1.5 miles west of Business 60/63 and from Rte. NN to Mountain View.	\$2,072	\$1,806	\$1,539
Texas	60	9P2171	6/2009	Asphalt overlay of Bus. 60 (Cabool) from east of Rte. 181 to Rte. 63.	\$113	\$97	\$0
Various	19	9P0565	1/2009	Rehabilitate bridge, shoulders and intersection improvements from the Gasconade County line to I-44 in Cuba. Project involves bridge J0581 over Prairie Creek.	\$2,093	\$1,931	\$138
		I	l	1	1	1	<u> </u>

(Dollars are in Thousands)

1	1				(Donars are in Thousands)		
County	Route	Job No.	Award Date	Description of Improvement / Location	Estimate *	Project Cost at Award *	Cost through SFY 2009
Various	44	910595	9/2006	On call guard cable repair for I-44 in Pulaski, Phelps, and Crawford Counties.	\$539	\$585	\$0
Various	Various	9P0607	8/2007	On call guard cable repair on various routes and counties in the South Central District.	\$1,160	\$714	\$1
Various	Various	9P2145	0/2007	3M tape installation at various locations throughout District 9.	\$220	\$172	\$369
Various	Various	9P2154	9/2008	On call guard cable and guard rail repair in South Central District.	\$729	\$686	\$0
Washington	21	3S2009P	5/2009	Pavement improvements from 1.7 miles south of Rte. 8 in Potosi to Rte. N. *Economic Recovery Project*	\$2,908	\$2,543	\$1
Washington	21	9P0541	1/2009	Resurface and capacity improvements from Big River Bridge to 3.4 miles south of Rte. 104 West junction.	\$2,371	\$836	\$34
Washington	8	9P0601	2/2009	Resurface from Rte. 185 to Rte. O in Potosi.	\$893	\$620	\$70
Washington	U	9B0801E	4/2009	Bridge rehabilitation on Rte. U over Big River.	\$1,066	\$414	\$107

(Dollars are in Thousands)

		1			(Dollars are in Thous	1	
County	Route	Job No.	Award Date	Description of Improvement / Location	Estimate *	Project Cost at Award *	Cost through SFY 2009
Bollinger	72	0P0848	11/2007	Widen and resurface with paved shoulders from 0.1 mile east of Rte. 51 to the Cape Girardeau County line.	\$5,231	\$5,023	\$4,265
Bollinger	72	0P0917	4/2009	Grading and paving to replace Little Whitewater Creek bridge 1.6 miles west of Rte. 51 to 1.1 miles west of Rte. 51.	\$1,442	\$1,263	\$121
Butler	142	1S4009M	3/2009	Thin lift overlay from Rte. WW in Poplar Bluff to Rte. 158. *Economic Recovery Project*	\$356	\$305	\$233
Butler	53	0P0826B	12/2007	Widen existing pavement and stabilize shoulders from Qulin to Campbell.	\$5,628	\$4,297	\$5,364
Butler	60	0\$0946	12/2008	Install traffic signals and improve intersection geometrics at intersection of Bus. 60/67 and Crestwood Dr. in the City of Poplar Bluff.	\$197	\$241	\$215
Butler	М	1S4009L	3/2009	Thin lift overlay from County Road 462 to Rte. 67. *Economic Recovery Project*	\$472	\$394	\$6
Butler	TT	0B0801B	12/2008	Bridge rehabilitation on Rte. TT over Ten Mile Creek.	\$488	\$311	\$323
Cape Girardeau	34	0U0598C	3/2008	Widen and resurface existing route and widen bridge from 0.1 mile west of Rte. 34 to 1.3 miles east of Rte 34.	\$5,758	\$6,626	\$6,895

(Dollars are in Thousands)

					12 0	is are in Thou	
County	Route	Job No.	Award Date	Description of Improvement / Location	Estimate *	Project Cost at Award *	Cost through SFY 2009
Cape Girardeau	55	010767	8/2006	Grading, paving, bridge 2.4 mi. N/O of Rte 34&61 Int.	\$11,032	\$9,640	\$10,186
Cape Girardeau	55	010978B	4/2008	Install median cable barrier system. Route 61 at Fruitland to Interstate 57 in Sikeston.	\$5,988	\$5,186	\$4,849
Cape Girardeau	55	0P2161D	2/2009	Guardcable repair from Rte. E to I-57.	\$28	\$265	\$65
Cape Girardeau	72	0P0887	11/2007	Widen and resurface with paved shoulders from Bollinger County line to 0.1 mile west of Rte. 34.	\$4,610	\$3,819	\$3,005
Cape Girardeau	72	0P0952	12/2008	Replace bridges over Whitewater River and Byrd Creek. Project involves bridges G0467 and G0514, 0.2 mile west and 0.3 mile east of Whitewater River and 0.2 mile west and 0.2 mile east of Byrd Creek.	\$5,853	\$4,625	\$1,407
Cape Girardeau	К	0S2184	6/2009	Rehabilitate pavement surface from Rte. I-55 to Kingshighway in Cape Girardeau. *Economic Recovery Project*	\$493	\$613	\$0
Dunklin	164	0P0376B	2/2008	Grading, paving, and replace bridge over Elk Chute from 0.1 mile east of County Road 709 to 0.5 mile west of Rte. TT.	\$2,797	\$2,006	\$1,489
Dunklin	25	0P0941B	2/2009	Resurface from Rte. 53 in Holcomb to Rte. 412 in Kennett.	\$2,592	\$2,829	\$2,428
L							

(Dollars are in Thousands)

						ars are ili Tilot	
County	Route	Job No.	Award Date	Description of Improvement / Location	Estimate *	Project Cost at Award *	Cost through SFY 2009
Dunklin	25	0P0958	4/2008	Install signals and add left turn lane at Rte. 25 and Russell Street in Kennett.	\$283	\$359	\$361
Madison	67	0P0828B	4/2007	Resurfacing pavement and asphalt shoulders from 1.0 mile north of Route A to Wayne County Line.	\$5,024	\$3,547	\$3,809
Madison	67	0P0928	10/2007	Construct additional lanes (northbound) and bridges to provide divided pavement from Wayne County line to end of four-lane south of Fredericktown. Major project made possible by Amendment 3.	\$54,577	\$51,416	\$36,541
Madison	67	0P0954	9/2006	Demolition and asbestos contract on Rte. 67 in Madison County. Amendment 3 project.	\$991	\$868	\$718
Madison	67	0P2150	6/2008	Construct median cable barrier system at Interstate 55 at Crystal City to Route E at Fredericktown.	\$8,048	\$5,974	\$4,548
Madison	72	0P0847	9/2006	Widen and resurface with paved shoulders, some new two-lane relocation 0.4 mile east of Castor River to 0.6 mile west of Rte. 51.	\$7,680	\$10,458	\$8,624
Madison	72	0P0851	9/2006	Widen and resurface with paved shoulders from Rte. OO to 0.9 mile west of Castor River.	\$4,575	\$6,947	\$4,860
Madison	72	0P0884	11/2007	Relocation of Highway 72 north of its current intersection with Rte. OO.	\$2,728	\$3,856	\$3,951

(Dollars are in Thousands)

,					12 00	ars are in Thou	
County	Route	Job No.	Award Date	Description of Improvement / Location	Estimate *	Project Cost at Award *	Cost through SFY 2009
Madison	72	0P0884B	12/2008	Grading and paving for relocation of Rte. 72 north of its current location with Rte. OO. MoDOT Economic Development/Cost Share project with Madison County Commission.	\$6,537	\$5,008	\$1,757
Madison	72	0P0933	11/2008	Grading, paving, and replace bridge over Saline Creek from 0.1 mile west of Rte. J to 0.3 mile east of Saline Creek. Project involves bridge G0437.	\$1,775	\$1,397	\$715
Madison	Old Rte. 72	0P0906	2/2006	Relocation and new bridge over Caster River 0.9 mile west of Caster River to 0.4 mile east of Caster River.	\$4,948	\$6,070	\$6,068
Mississippi	57	010945	4/2006	Bridge maintenance and joint repair on Mississippi River Bridge A2000.	\$801	\$486	\$0
Mississippi	57	010973	4/2007	Overlay southbound lanes of I-57 from Mississippi River to 2 miles south of Rte. 105 interchange.	\$17,023	\$11,584	\$11,256
Mississippi	57	010983	2/2009	Pavement treatment (alternate pavement treatment project) of Northbound lanes from west of Rte. 105 to the Mississippi River bridge.	\$11,041	\$10,244	\$948
Mississippi	60	0P0948	4/2006	Bridge maintenance on bridge K0950 at Rte. 60/62 over the Mississippi River in Mississippi County.	\$391	\$430	\$430
Mississippi	62	1S4009N	5/2009	Thin lift overlay from Rte. B in Bertrand to the City of Charleston. *Economic Recovery Project*	\$367	\$355	\$0
		1				1	1

(Dollars are in Thousands)

		Т			120	ars are in Thou	1041140)
County	Route	Job No.	Award Date	Description of Improvement / Location	Estimate *	Project Cost at Award *	Cost through SFY 2009
New Madrid	55	012160	1/2009	Interchange lighting at Rtes. 62, and EE in New Madrid County and Rte 164 in Pemiscot county.	\$505	\$309	\$263
New Madrid	60	0P0989	5/2008	Rehabilitate pavement of WBL from I-55 to Stoddard Co. line and EBL from Rte. 25 to one mile east.	\$2,476	\$2,966	\$3,572
New Madrid	D	0S0349	4/2008	Grading, paving, drainage and replace bridge from 0.5 to 1.1 miles west of Rte. MM near Lilbourn.	\$1,710	\$1,684	\$1,805
New Madrid	W	0B0801G	5/2009	Bridge rehabilitation on Rte. W over Lit River Ditch, on Rte. EE over Lit River Ditch #29, on Rte W over Drain Ditch #45 and Rte. B over Little Muddy Creek.	\$2,374	\$1,233	\$0
Pemiscot	164	1S4009P	5/2009	Thin lift overlay from Rte. D to Rte. DD. *Economic Recovery Project*	\$126	\$119	\$102
Pemiscot	55	012171	5/2009	Pavement rehabilitation of north bound lane of Rte. I-55 in Pemiscot County. Arkansas state line to 2.0 miles south of Rte. I-155. *Economic Recovery Project*	\$16,270	\$17,706	\$90
Pemiscot	55	012173	2/2009	Pavement rehabilitation of north and south bound lanes From Rte. 84 to Scott County in north bound lane. From Scott County to Arkansas line in south bound lane. *Economic Recovery Project*	\$18,550	\$20,275	\$330
Pemiscot	55	5l2153W	4/2008	On call asphalt patching contract from Route 60 in Scott County to Arkansas State Line and all of Route I-155.	\$170	\$570	\$358
						<u> </u>	

(Dollars are in Thousands)

					(20	ars are in Thou	, ca., ac,
County	Route	Job No.	Award Date	Description of Improvement / Location	Estimate *	Project Cost at Award *	Cost through SFY 2009
Pemiscot	D	1S4009O	5/2009	Thin lift overlay from Rte. U to Rte. 164. *Economic Recovery Project*	\$438	\$403	\$478
Pemiscot	DD	1S4009Q	5/2009	Thin lift overlay from Rte. 164 to the Arkansas State line. *Economic Recovery Project*	\$552	\$519	\$377
Perry	51	0P2166	9/2008	Thin pavement treatment from McBride to the Mississippi River bridge.	\$287	\$285	\$300
Perry	51	3S2009Q	5/2009	Pavement improvements from I-55 to Rte. 72. *Economic Recovery Project*	\$1,858	\$1,895	\$2
Perry	55	5l2153U	4/2008	On call asphalt patching contract from Rte. 67 in Jefferson County to Rte. 51 in Perry County.	\$201	\$671	\$121
Perry	55	5l2153V	4/2008	On call asphalt patching contract from Route 51 in Perry County to Route 60 in Scott County and all of Route I-57.	\$164	\$547	\$311
Perry	N	0B0801F	1/2009	Bridge rehabilitation on Rte N over Goose Creek, Rte. BB over Main Drainage Ditch, Rte. AE over Drain Ditch #14.	\$1,010	\$683	\$607
Scott	55	0P2161C	2/2009	Guardrail repair on I-55 from I-57 to the Arkansas State line and all of I-155.	\$28	\$108	\$0

(Dollars are in Thousands)

					(Dollars are III Thousands)			
County	Route	Job No.	Award Date	Description of Improvement / Location	Estimate *	Project Cost at Award *	Cost through SFY 2009	
Scott	55	2l2161W	4/2009	On-call preventive maintenance and pavement repair (concrete only) from Rte. 60 in Scott County to the Arkansas state line and all of I-155.	\$315	\$318	\$0	
Scott	55	2l2161X	4/2009	On-call preventive maintenance and pavement repair (asphalt only) from Rte. 60 in Scott County to the Arkansas State line and all of I-155.	\$315	\$318	\$0	
Scott	61	0P2170	4/2009	Widen and resurface to construct a left turn lane with storage from County Road 472 to 0.5 mi. N/O Rte. HH/ZZ.	\$433	\$389	\$64	
Scott	А	0\$0817	2/2009	Grading, paving, and replace bridge over Caney Creek 0.3 mile north of New Hamburg.	\$548	\$618	\$470	
Scott	К	0S2169	4/2009	Adding right turn lane onto northbound ramp of I-55 and dual use turn lane from northbound Route 61 to Route M At Route K/M/I-55 interchange in Scott City.	\$447	\$224	\$81	
St. Francois	47	1S4009J	5/2009	Thin lift overlay from the Washington County line to the City of Bonne Terre. *Economic Recovery Project*	\$261	\$188	\$0	
St. Francois	47	1S4009K	5/2009	Thin lift overlay from City of Bonne Terre to Rte. 67. *Economic Recovery Project*	\$173	\$141	\$0	
St. Francois	67	0B0801D	2/2009	Bridge rehabilitation on Rte. 67 over Big River and over St. Francis River, Rte. O over Koen Creek, and Rte F over Wolf Creek.	\$4,224	\$2,674	\$841	
<u> </u>				<u> </u>	1		<u> </u>	

(Dollars are in Thousands)

		1			1	ars are in Thou	
County	Route	Job No.	Award Date	Description of Improvement / Location	Estimate *	Project Cost at Award *	Cost through SFY 2009
St. Francois	67	0P0591I	8/2006	Phase two construction of Fairgrounds interchange, bridge and ramps, 1.8 miles south of Rte. 67-32 north interchange at Leadington. Major project made possible by Amendment 3.	\$6,887	\$9,445	\$9,318
St. Francois	67	0P0591L	2/2008	Grading, drainage and paving on Outer Road 2 0.9 miles south of Rte. 47 and Rte. K interchange at Bonne Terre. \$3.2 million SAFETEA-LU earmark.	\$10,670	\$9,320	\$8,706
St. Francois	67	0P2161E	2/2009	Guardrail and guardcable repair from the Jefferson County line to Rte. E in Madison County.	\$28	\$252	\$27
Ste. Genevieve	55	0P2161B	2/2009	Guardrail repair on I-55 from Rte. 32 to I-57 and all of I-57.	\$28	\$118	\$1
Ste. Genevieve	55	2l2161U	4/2009	On-call preventive maintenance and pavement repair (concrete repair only) from Rte. 32 in Ste. Genevieve County to Rte. 60 in Scott County. All of I-57 in Mississippi County.	\$315	\$318	\$0
Ste. Genevieve	55	2l2161V	4/2009	On-call preventive maintenance and pavement repair (asphalt only) from Rte. 32 in Ste. Genevieve County to Rte. 60 in Scott County. All of I-57 in Mississippi County.	\$315	\$318	\$0
Ste. Genevieve	61	0P0673	2/2009	Grading, paving and replace bridge over Establishment Creek 0.3 mile north of Rte. V. Mitigation agreement with Bloomsdale Volunteer Fire Department in the amount of \$50,000.	\$2,135	\$1,622	\$873
Ste. Genevieve	61	0P0934	2/2009	Resurface roadway from Rte. OO in Ste. Genevieve Co. to Rte. 25 in Cape Girardeau Co.	\$4,773	\$4,531	\$433

(Dollars are in Thousands)

· · · · · · · · · · · · · · · · · · ·						ars are in Thou	
County	Route	Job No.	Award Date	Description of Improvement / Location	Estimate *	Project Cost at Award *	Cost through SFY 2009
Ste. Genevieve	61	0P2164	2/2009	Shoulder widening, paving, and rumble stripes from Rte. OO in Ste. Genevieve County to Rte. 25 in Cape Girardeau County.	\$2,497	\$2,844	\$273
Ste. Genevieve	Н	1S4009R	5/2009	Thin lift overlay from Rte. 51 to Rte. 61. *Economic Recovery Project*	\$429	\$361	\$0
Ste. Genevieve	N	0B0801E	3/2009	Bridge rehabilitation on Rte. N over Saline Creek and Rte. 177 over Indian Creek.	\$1,340	\$726	\$358
Ste. Genevieve	00	0S2152	11/2008	Widening, paving and grading from I-55 to Rte. 61.	\$1,746	\$811	\$581
Stoddard	25	0P0942	2/2009	Capacity improvements from Rte. 91 to 0.2 mile south of Rte. O in Advance.	\$391	\$382	\$131
Stoddard	60	0P0572E	1/2008	Construct bridge over Rte. 60 for diamond interchange 0.5 mile east of the St. Francis River. Project involves bridge A7029.	\$2,596	\$1,674	\$1,725
Stoddard	60	0P0572F	10/2008	Paving and signing to complete interchange 0.5 mile east of the St. Francis River. Grading complete on 0P0572E.	\$3,431	\$3,125	\$721
Stoddard	60	0P0883	1/2008	Pavement rehabilitation from Rte. F to Rte. AD.	\$471	\$641	\$1,745

(Dollars are in Thousands)

		1	A.c 1		(Dollars are III Thousands)			
County	Route	Job No.	Award Date	Description of Improvement / Location	Estimate *	Project Cost at Award *	Cost through SFY 2009	
Stoddard	60	0P0969	1/2008	Pavement rehabilitation from Rte. AD to the New Madrid County line.	\$5,878	\$3,646	\$3,426	
Stoddard	Y	0\$0963	4/2009	Widen and resurface pavement from Rte. 25 to Union Pacific Railroad crossing.	\$1,909	\$2,056	\$353	
Various	Various	0P2145	0/2007	3M tape installation at various locations throughout District 10.	\$712	\$691	\$721	
Wayne	67	0P0877B	4/2007	Resurface existing lanes and provide paved shoulders Madison County Line to 4.0 \$7,204 miles south of Butler County line.		\$5,045	\$4,548	
Wayne	67	0P0929	6/2008	Construct additional lanes and bridges to provide divided highway from 0.8 mile south of Rte. 34 to the Madison Co. line. Major project made possible by Amendment 3.		\$29,078	\$9,216	
Wayne	67	0P0930	12/2007	Grading and paving for additional lanes to provide divided highway from 2 miles south of Rte. F in Wayne County to Rte. O in Butler County. Major project made possible by Amendment 3.	\$25,486	\$21,260	\$16,964	
Wayne	67	0P0930A	8/2007	Construct bridges (NB) to provide for divided highway from 2 miles south of Rte. F in Wayne County to Rte. O in Butler County. Amendment 3 project.	\$4,657	\$4,092	\$3,977	
Wayne	67	0P0931	3/2008	Construct additional lanes (involves grading, paving, and bridges) to provide divided pavement 0.1 mile north of Frazier Creek to 1.6 miles south of Rte. F. Major project made possible by Amendment 3.	\$45,972	\$43,042	\$23,198	
							<u> </u>	

(Dollars are in Thousands)

(Donard are in Theadanae)							
County	Route	Job No.	Award Date	Description of Improvement / Location	Estimate *	Project Cost at Award *	Cost through SFY 2009
Wayne	67	0P0931A	3/2007	Build new 4-lane bridge over St. Francis River/Wappapello Lake (grading and bridge only). Includes the earthwork for the bridge approaches 0.2 mile N/O Rte. FF at Old Greenville. Amendment 3 project.	\$11,088	\$11,234	\$10,724
Wayne	67	0P0931E	7/2007	Clear and grub to prepare for 0P0931 grading and paving project 0.1 mile north of Frazier Creek to 1.6 miles south of Rte. F. Amendment 3 project.	\$1,431	\$1,158	\$1,148
Wayne	67	0P0988	6/2008	Grading and bridge construction for new interchange of Routes 67 and 34 in Wayne County near Silva. Part of a \$15 million SAFETEA-LU earmark applied to fully fund this project.	\$9,861	\$10,495	\$4,321

(Dollars are in Thousands)

County	Route	Job No.	Award Date	Description of Improvement / Location	Estimate *	Project Cost at Award *	Cost through SFY 2009
					\$4,535,916	\$4,221,376	\$2,480,725

Total Count of Projects: 699

The completion date of a project is determined by the date the final transaction has been made on a project. This date is determined by the Controller's office and is captured in the construction database, Site Manager.

The completion date of a project is determined by , the field "LASTMODDATE' from site manager, which is determined by FMS. A project is not considered to be completed until the final approval.

Estimate: Estimate is the sum of preliminary engineering, construction engineering, construction contingencies, right of way incidentals, right of way acquired, utilities, and construction estimate.

Award Cost: Award cost is the sum of the award cost plus 10% (for the construction engineering and construction contingencies) and the actual costs of both right of way and preliminary engineering.

*The Missouri Department of Transportation has implemented Statement No. 34 of the Governmental Accounting Standards Board as required by accounting principles generally accepted in the United States of America. Accordingly, the Department has developed a capitalization policy defining costs to be capitalized.

*Depreciable assets (roads and bridges) are valued separate from other assets (right of way land).

*The STIP report covers the right of way and construction program. Some STIP projects are for the purpose of maintaining pavement condition to reach the original useful life of the asset (ex. bridge painting). The STIP also includes projects not capitalized that provide safety improvements and other off-system enhancements (local system improvements).

To obtain a copy of the reconciliation, contact the Director of Transportation Planning at 573-526-1374.

Access: T:\Planning\OTPM\Reports\Accountability\2009\ Rpt Construction Work in Progress SFY 2009.mdb; Query: Qry Work in Progress SFY 2009; Table: Final Work in Progress For SFY 2009
Tables: TMS_STIP_ALLJOBS_CURR (parent); TMS_PROJECT_VW; TMS_PRJ_ACTL_COST_TOT_VW
Work Type <>'Z'; CNAWDCST >0; Award year between SFY 1992 and SFY 2009

Schedule of Funds Expended by Project for Construction Work in Progress in FY 2009

(Multimodal part)

For other modes of transportation, the estimate for capital projects in progress during state fiscal year 2009 totaled \$87,239,152. The actual contract costs for these projects is \$87,741,099 which represents an overage of \$501,947 or less than 1 percent over estimate. However, these projects are not complete and additional charges may occur before the projects are finished. These numbers do not include operating assistance for the other modes, such as Amtrak, OATS, Missouri Elderly and Handicapped Transportation Assistance Program and traffic control tower operating assistance.

AVIATION				,	_		
County	Airport	Project No.	Award Year	Description	STIP Estimate	Award Cost	Cost thru SFY 09
Lawrence	Aurora	AIR 096-91B	2009	Land acquisition	864,000	436,420	334,617
Douglas	Ava	AIR 066-102A	2006	ALP, seal runway, taxiway and apron and obstruction removal	594,000	575,245	561,410
Pike	Bowling Green	AIRE 055-51A AIRE 065-51A AIRE 075-51A AIR 076-51A	2005	Land acquisition and obstruction removal for runway 13/31	1,068,000	930,000	910,405
Stone	Branson West	AIR 035-99A1 AIRS 0354-99A1 AIR 065-99A AIR 066-99A	2005	Land acquisition, site preparation, grading for new airport	6,602,933	6,653,924	7,058,791
Stone	Branson West	08-099A-6	2008	Paving of new airport (Phase II)	7,507,500	9,027,434	433,885
Camden	Camdenton	AIR 096-45B 08-045B-2	2008	Install perimeter fence, obstruction removal, update Exhbit "A", land acquisition	787,500	643,197	358,189
Scott	Cape Girardeau	IAR 096-77A2	2009	Air service promotion	67,500	67,500	0
Carroll	Carrollton	AIR 076-16A	2007	Feasibility study/update ALP/MP	45,000	66,330	45,960
Carroll	Carrollton	AIR 096-16A	2009	Runway pavement maintenance	54,000	63,115	7,155
Mississippi	Charleston (Mississippi County)	AIR 086-78A	2008	Airport Layout Plan	67,500	67,500	62,572
Boone	Columbia Reg	AIR 096-37A	2009	Air service promotion	81,000	81,000	22,871
Jefferson	Festus	AIR 056-114A	2005	ALP update, feasibility study and airfield pavement	135,000	71,352	66,060
Callaway	Fulton	AIR 066-40A 08-040A-1	2006	Seal coat runway 5/23; rehabilitate apron, taxiway and taxilanes;	390,000	382,128	234,636
Camden	Osage Beach (Grand Glaize)	AIR 056-45A	2005	Airport Layout Plan	54,000	47,700	45,619
Callaway	Jefferson City	AIR 066-81A AIRS 0653-40B AIR 065-40B AIRE 065-40B	2005	Construct taxiways A and A2 and apron modifications, new lighting	2,252,500	2,260,242	2,456,550
Jasper	Joplin	AIR 096-90A	2009	Air service promotion	68,400	68,400	20,411
Adair	Kirksville	08-028A-1	2008	Perimeter fence	375,250	364,998	0
Jackson	Lee's Summit	AIR 025-109A AIR 025-109A2 AIRE 015-109A AIRE 025-109A AIRE 035-109A AIR 035-109A AIR 045-109A AIRE 045-109A AIRE 045-109A	2002	Extend, mark, light runway 18/36; design, land, grading, site prep, awos installation. Land acquisition is on-going and dependent on federal discretionary funding.	23,190,000	24,035,984	17,937,481
Lincoln	Lincoln County	AIR 076-053A	2007	Airport feasibility and site selection study, Airport	180,000	180,000	127,350

County	Airport	Project No.	Award Year	Description	STIP Estimate	Award Cost	Cost thru SFY 09
Saline	Marshall	AIRE 035-18B	2003	Overlay runway and lighting	2,142,239	2,014,916	2,028,436
		AIRE 045-18B					
		AIRE 055-18B					
		AIRE 065-18B					
		AIRE 075-18B					
		AIR 0753-18B					
		AIR 075-18B					
Nodaway	Maryville (Northwest	AIRE 035-02A	2003	Extend runway, expand apron andtaxiways, lighting,	1,884,999	1,788,687	1,502,681
-	Missouri Regional)	AIRE 045-02A		entrance road and parking lot			
		AIRE 055-02A					
		AIRS 0554-02A					
		AIR 055-02A					
		AIRE 065-02A					
Clay	Mosby (Midwest	AIR 015-107B	2001	Land, extend runway, parallel taxiway, install runway	8,323,039	8,063,553	6,630,346
	National Air Center)	AIRE 015-107B		lighting, overlay and strengthen existing runway,			
		AIRE 025-107B		taxiway and apron, design and construct hangar			
		AIRE 035-107B		taxiways, wetland mitigation, remove obstructions			
		AIR 035-107B					
		AIRE 045-107B					
		AIRE 055-107B					
		AIRE 065-107B					
		AIRE 075-107B					
Vernon	Nevada	AIRE 045-82A	2004	Rehabilitate runway 2/20, upgrade lighting	2,890,807	2,583,890	2,353,218
		AIRE 055-82A					
		AIRE 065-82A					
		AIRS 0653-82A					
		AIR 065-82A					
		AIRE 075-82A					
Wayne	Piedmont		2008	Repair to lighitng, REIL and AWOS - flood damage	180,000	180,000	173,351
		AIR 086-70A					
Maries	Rolla	AIR 076-56A	2007	Update ALP	90,000	120,424	106,996
St. Charles	St. Charles Smartt	AIR 086-111A	2008	Apron rehabilitation, runway safety area grading	1,350,000	1,295,404	513,185
Saint Louis	Saint Louis Lambert	AIR 096-113C	2009	Air service promotion	646,850	646,850	52,882
Saint Louis	Saint Louis (Spirit)	AIR 076-113A	2007	Construct partial parallel taxiway from taxilane 1 to	2,250,000	2,231,207	2,123,049
				runway 8L; land acquisition			
Saint Louis	Saint Louis (Spirit)	AIR 086-113A	2008	Update Master Plan	270,000	288,000	79,200

County	Airport	Project No.	Award Year	Description	STIP Estimate	Award Cost	Cost thru SFY 09
Pettis	Sedalia	AIRE 035-20A	2003	Land acquisition	930,000	894,068	911,986
		AIRE 045-20A			, and the second	,	,
		AIRE 055-20A					
		AIRE 065-20A					
		AIRE 075-20A					
		AIR 086-20A					
Greene	Springfield-Branson Reg	AIR 096-92A	2009	Air service promotion	123,750	123,750	8,856
Cedar		AIR 086-86B	2008	Seal and mark runway, safety area grading	225,000	70,811	16,871
Taney	Taney County (M Graham Clark)	AIR 076-101A	2007	Airprot Layout Plan	72,000	75,557	60,763
Oregon	Thayer	AIR 075-105A	2007	Sealcoat and mark runway, taxiway and apron (issued partial agreement for the design only at this time)	81,000	17,672	12,540
Pulaski	Waynesville (US	AIRE 035-57B	2003	Master Plan and ALP update, fuel facility, construct	1,905,790	2,105,604	2,094,151
	Army)	AIRE 045-57B		new t-hangars, design and construct general aviation			
		AIRE 055-57B		terminal arrea			
		AIRE 065-57B					
		AIR 065-57B					
		AIR 075-57B					
Morgan	Versailles	AIR 096-41A	2009	Seal coat runway 7-25 and connecting taxiway	450,000	48,856	9,639
Johnson	UCM Max B Swisher	AIR 086-19A	2008	Terminal Area Relocation	270,000	258,930	141,398
Johnson	UCM Max B Swisher	AIR 086-19A1	2008	Grading for terminal area development and access	1,800,000	1,593,428	1,590,037
		07-19A-6		road			
Washington	Washington County	AIR 096-60A	2009	Seal runway, connecting taxiways, apron and taxilanes	162,000	113,963	13,920
Pulaski	Waynesville (US	AIR 096-57B	2009	Air service promotion	63,000	63,000	26,527
	Army)						
				TOTAL	69.630.557	70.164.619	50,799,377

The STIP estimate reflects the federal and state funding share programmed for the project

MoDOT aviation also administers a general aviation airport entitlement program. MoDOT acts as a pass through agency for these funds.

RAIL							
COUNTY	DOT#	Project No.	Award Year	Description	STIP Estimate	Award Cost	Cost thru SFY 09
Knox	005 052J	RRP-000S(234)	2008	New lights and gates installation	200,000	261,723	68,791
Macon	005 106M	RRP-000S(228)	2007	Permanent Stop Sign	5,000	1,474	0
Macon	005 121P	RRP-000S(228)	2007	New lights and gates installation	250,000	209,661	163,948
Chariton	005 286M	RRP-000S(214)	2006	Permanent Stop Sign	754	754	0
Carroll	005 309S	RRP-000S(214)	2006	Permanent Stop Sign	754	754	0
Ray	005 327P	RRP-000S(214)	2007	Permanent Yield Sign	668	734	0
Clark	063 664M	RRP-000S(218)	2007	Permanent Stop Sign	754	754	0
Lincoln	068 762V	RRP-000S(243)	2008	New lights and gates installation	250,000	168,616	75,479
Carroll	068 814K	RRP-000S(237)	2008	New lights and gates installation	200,000	191,729	204,738
Holt	070 167C	RRP-000S (237)	2008	New lights and gates installation	200,000	351,934	258,205
St. Charles	072 849T	RRP-000S(258)	2009	New lights and gates installation	179,090	17,909	0
Holt	083 702Y	RRP-000S (237)	2008	New lights and gates installation	200,000	151,854	144,535
Audrain	293 350A	RRP-000S (232)	2007	New lights and gates installation	250,000	166,474	68,972
Audrain	293 353V	RRP-000S (232)	2007	New lights and gates installation	250,000	163,205	69,818
Audrain	293 355J	RRP-000S(203)	2006	New lights and gates installation	144,000	118,272	70,270
Audrain	293 358E	RRP-000S(203)	2006	New lights and gates installation	144,000	120,796	96,480
Cass	329 837P	RRP-000S(196)	2006	New lights and gates installation	180,000	186,041	104,279
Bates	329 866A	RRP-000S(200)	2006	New lights and gates installation	144,000	152,869	86,622
Bates	329 870P	RRP-000S(203)	2006	New lights and gates installation	144,000	146,532	105,803
Bates	329 872D	RRP-000S(203)	2006	New lights and gates installation	144,000	173,377	143,930
Cass	329 890B	RRP-000S (209)	2006	New lights and gates installation	144,000	161,804	123,338
Bates	329 896S	RRP-000S (209)	2006	New lights and gates installation	180,000	172,359	106,427
Bates	329 970U	RRP-000S(203)	2005	Closure	5,000	18,315	0
Caldwell	375 471B	RRP-000S(226)	2007	New lights and gates installation	180,000	233,434	237,416
Caldwell	375 473P	RRP-000S(226)	2007	New lights and gates installation	180,000	191,989	177,456
Vernon	411 028B	RRP-000S(225)	2007	Permanent Yield Sign	500	195	0
Vernon	411 029H	RRP-000S(225)	2007	Permanent Yield Sign	500	195	0
Vernon	411 032R	RRP-000S(225)	2007	Permanent Stop Sign	500	195	0
Vernon	411 034E	RRP-000S(225)	2007	Permanent Yield Sign	500	195	0
Vernon	411 035L	RRP-000S(225)	2007	Permanent Yield Sign	500	195	0
Vernon	411 038G	RRP-000S(225)	2007	Permanent Yield Sign	500	195	0
Vernon	411 040H	RRP-000S(225)	2007	Permanent Yield Sign	500	195	0
Vernon	411 043D	RRP-000S(225)	2007	Permanent Yield Sign	500	195	0
Vernon	411 044K	RRP-000S(225)	2007	Permanent Yield Sign	500	195	0
Vernon	411 046Y	RRP-000S(225)	2007	Permanent Yield Sign	500	195	0
Vernon	411 051V	RRP-000S(225)	2007	Permanent Yield Sign	500	195	0
Vernon	411 052C	RRP-000S(225)	2007	Permanent Yield Sign	500	195	0
Vernon	411 053J	RRP-000S(225)	2007	Closure	5,000	2,500	0
St. Louis City	424 961E	RRP-000S(211)	2007	New lights and gates installation	120,000	168,548	168,548
Lawrence	435 117L	RRP-000S(237)	2008	New lights and gates installation	175,000	184,956	0

COUNTY	DOT#	Project No.	Award Year	Description	STIP Estimate	Award Cost	Cost thru SFY 09
Johnson	442 006L	RRP-000S(229)	2008	New lights and gates installation	250,000	226,250	80,174
Cooper	442 174S	RRP-000S(217)	2008	New lights and gates installation	144,000	199,341	187,487
Moniteau	442 195K	RRP-000S(217)	2008	New lights and gates installation	144,000	178,894	150,950
Moniteau	442 206V	RRP-000S(217)	2008	New lights and gates installation	144,000	172,394	140,402
Moniteau	442 218P	RRP-000S(217)	2008	New lights and gates installation	144,000	168,087	133,519
Moniteau	442 231D	RRP-000S(207)	2008	New lights and gates installation	144,000	262,735	240,308
Moniteau	442 233S	RRP-000S(207)	2008	New lights and gates installation	144,000	278,806	244,960
Bates	443 089F	RRP-000S(224)	2008	New lights and gates installation	5,000	131,961	67,852
Bates	443 090A	RRP-000S(224)	2008	Closure	127,500	1,975	0
Bates	443 091G	RRP-000S(224)	2008	New lights and gates installation	127,500	131,961	67,009
Bates	443 092N	RRP-000S(224)	2008	New lights and gates installation	127,500	131,961	0
Bates	443 093V	RRP-000S(224)	2008	New lights and gates installation	5,000	135,304	69,593
Bates	443 095J	RRP-000S(224)	2008	Closure	5,000	1,679	0
Bates	443 096R	RRP-000S(224)	2008	New lights and gates installation	5,000	133,338	67,867
Bates	443 097X	RRP-000S(224)	2008	Closure	127,500	1,679	0
Bates	443 098E	RRP-000S(224)	2008	Closure	5,000	1,679	0
Butler	443 538H	RRP-000S(223)	2008	New lights and gates installation	180,000	249,278	201,609
Wayne	446 040G	RRP-000S(217)	2008	New lights and gates installation	180,000	181,403	173,704
Stoddard	446 340V	RRP-000S(181)	2008	New lights and gates installation	180,000	26,000	0
Stoddard	446 346L	RRP-000S(245)	2009	New lights and gates installation	200,000	294,998	0
St. Louis	480 292W	RRP-000S(153)	1999	New lights and gates installation	230,000	7,488	0
Marion	480 609L	RRP-000S(233)	2008	New lights and gates installation	200,000	138,294	10,604
Ralls	480 637P	RRP-000S(238)	2008	New lights and gates installation	150,000	234,906	234,884
Ralls	480 644A	RRP-000S(250)	2008	New lights and gates installation	200,000	296,881	171,444
Boone	480 737U	RRP-000S(227)	2007	Permanent Yield Sign	575	560	0
Boone	480 738B	RRP-000S(227)	2007	Permanent Yield Sign	575	560	0
Boone	480 740C	RRP-000S(227)	2007	Permanent Yield Sign	575	560	0
Boone	480 741J	RRP-000S(227)	2007	Permanent Yield Sign	575	560	0
Boone	480 746T	RRP-000S(227)	2007	Permanent Yield Sign	575	560	0
Boone	480 747A	RRP-000S(227)	2007	Permanent Yield Sign	575	560	0
Boone	480 749N	RRP-000S(227)	2007	Permanent Yield Sign	575	560	0
Boone	480 750H	RRP-000S(227)	2007	Permanent Yield Sign	575	560	0
Boone	480 754K	RRP-000S(227)	2007	Permanent Yield Sign	575	560	0
Boone	480 759U	RRP-000S(227)	2007	Permanent Yield Sign	575	560	0
Boone	480 762C	RRP-000S(227)	2007	Permanent Yield Sign	575	560	0
Boone	480 767L	RRP-000S(227)	2007	Permanent Yield Sign	575	560	0
Boone	480 768T	RRP-000S(227)	2007	Permanent Yield Sign	575	560	0
Boone	480 770U	RRP-000S(227)	2007	Permanent Yield Sign	575	560	0
Boone	480 775D	RRP-000S(227)	2007	Permanent Yield Sign	575	560	0
Boone	480 776K	RRP-000S(227)	2007	Permanent Yield Sign	575	560	0
Boone	480 778Y	RRP-000S(260)	2009	Upgrade lights from incandescent to LEDs	25,000	20,881	0

COUNTY	DOT#	Project No.	Award Year	Description	STIP Estimate	Award Cost	Cost thru SFY 09
Boone	480 791M	RRP-000S(227)	2007	Permanent Yield Sign	575	560	0
Boone	480 793B	RRP-000S(227)	2007	Permanent Yield Sign	575	560	0
Boone	480 799S	RRP-000S(227)	2007	Permanent Yield Sign	575	560	0
Boone	480 801R	RRP-000S(227)	2007	Permanent Yield Sign	575	560	0
Bates	483 088Y	RRP-000S(224)	2008	Closure	5,000	1,975	0
Audrain	483 649U	RRP-000S (232)	2007	New lights and gates installation	200,000	151,416	135,005
Audrain	483 652C	RRP-000S (232)	2007	New lights and gates installation	200,000	145,089	113,280
Chariton	483 770E	RRP-000S(248)	2008	Upgrade active warning devices	150,000	58,585	0
Chariton	483 774G	RRP-000S(248)	2008	New lights and gates installation	150,000	185,981	0
Greene	664 102C	RRP-000S(251)	2008	Upgrade lights from incandescent to LEDs	25,000	21,173	15,783
Crawford	664 414K	RRP-000S(268)	2009	New lights and gates installation	200,000	169,384	0
Phelps	664 577U	RRP-000S(249)	2008	Closure	2,000	1,633	0
Phelps	664 579H	RRP-000S(249)	2008	Upgrade active warning devices	100,000	125,216	56,476
Phelps	664 580C	RRP-000S(249)	2008	Upgrade active warning devices	100,000	117,105	46,751
Phelps	664 581J	RRP-000S(249)	2008	Upgrade active warning devices	100,000	137,669	54,639
New Madrid	665 607M	RRP-000S (240)	2008	New lights and gates installation	200,000	163,838	122,855
Webster	667 633J	RRP-000S (241)	2008	New lights and gates installation	200,000	157,853	138,989
Webster	667 640U	RRP-000S (236)	2008	New lights and gates installation	200,000	159,458	139,960
Oregon	667 803B	RRP-000S(259)	2009	Close crossing, replace bridge	190,000	187,200	0
Newton	668 367T	RRP-000S(255)	2009	New lights and gates installation	150,000	141,491	26,672
Newton	668 370B	RRP-000S(255)	2009	New lights and gates installation	150,000	144,027	30,139
Webster	673 229P	RRP-000S (236)	2008	New lights and gates installation	200,000	161,293	125,396
Lawrence	673 305F	RRP-000S (235)	2008	New lights and gates installation	200,000	134,168	117,695
Barry	673 367D	RRP-000S(190)	2005	Safety improvements	55,000	8,264	0
Greene	676 694Y	RRP-000S(220)	2007	Permanent Yield Sign	2,000	1,738	1,418
Greene	676 695F	RRP-000S(220)	2008	Permanent Yield Sign	500	869	0
Greene	676 696M	RRP-000S(220)	2008	Permanent Yield Sign	500	869	0
Greene	676 697U	RRP-000S(220)	2008	Permanent Yield Sign	500	869	0
Scott	787 995B	RRP-000S(245)	2009	New lights and gates installation	330,000	394,595	0
Boone	913 234B	RRP-000S(227)	2007	Permanent Yield Sign	575	560	0
Newton	919 240A	RRP-000S(191)	2006	lights and gates; close 3 crossings	500,000	473,969	100,484
Phelps	929 007T	RRP-000S(249)	2008	New lights and gates installation	100,000	179,123	59,366
				RAIL TOTAL	10,798,595	10,766,480	6,002,333

WATERWAYS							
County	Port	Project No.	Award Year	Description	STIP Estimate	Award Cost	Cost thru SFY09
	Pemiscot County Port						
Pemiscot		WCI09000111	2009	Rail construction	\$3,226,000	\$3,226,000	\$1,601,045
	New Madrid County						
New Madrid	Port Authority	WCI09000101	2009	Warehouse and rail extension	\$1,150,000	\$1,150,000	\$1,092,720
	St. Joseph Regional			Service road improvements, land acquisition and truck			
Buchanan	Port Authority	WCI09000141	2009	scales	\$528,442	\$528,442	\$344,498
	Howard/Cooper						
Howard	County Regional Port						
Cooper	Authority	WCI09000022	2009	Truck scale and foundation for grain bin	\$84,000	\$84,000	\$0
	New Bourbon Regional			Phase 1 harbor construction and ferry equipment			
Ste. Genevieve	Port Authority	WCI09000121	2009	upgrade	\$550,000	\$550,000	\$80,277
Cape	Southeast Missouri						
Girardeau/	Regional Port Authority	WCI09000081	2009	Rail improvements	\$1,046,558	\$1,046,558	\$964,892
	City of St. Louis Port						
St. Louis City	Authority	WCI09000051	2009	Municipal dock improvements	\$225,000	\$225,000	\$127,731
-				WATERWAYS TOTAL	\$6,810,000	\$6,810,000	\$4,211,163
			•				
AVIATION					69,630,557	70,164,619	50,799,377
RAIL					10,798,595	10,766,480	
WATERWAYS				6,810,000	6,810,000	4,211,163	
DIVISION TOTA	AL				\$87,239,152.00	\$87,741,099.00	\$61,012,873.00

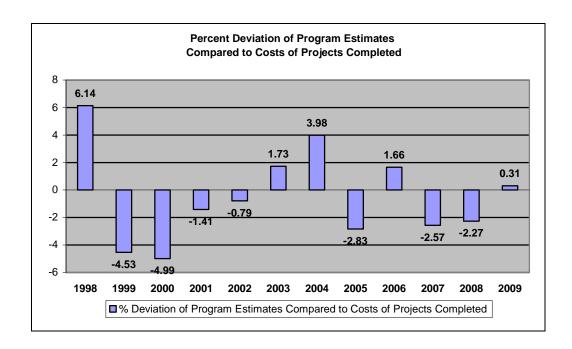
Program Estimates Compared to Costs of Projects Completed in 2009 RSMo 21.795.3(5,6)

Introduction

The information in this section is in accordance with the following sections of the reporting statute. "(5) The current status as to completion, by project, of the fifteen-year road and bridge program adopted in 1992. The first written report submitted pursuant to this section shall include the original cost estimate, updated estimate and final completed cost by project. Each written report submitted thereafter shall include the cost estimate at the time the project was placed on the most recent five-year highway and bridge construction plan and the final completed cost by project; (6) The reasons for cost increases or decreases exceeding five million dollars or ten percent relative to cost estimates and final completed costs for projects in the state highway and bridge construction program or any other projects relating to other modes of transportation completed in the preceding state fiscal year. Cost increases or decreases shall be determined by comparing the cost estimate at the time the project was placed on the most recent fiveyear highway and bridge construction plan and the final completed cost by project. The reasons shall include the amounts resulting from inflation, department-wide design changes, changes in project scope, federal mandates, or other factors; ..." Section 21.795.3(5) and (6), RSMo Supp. 2002 (L. 2003 TAFP HB 668).

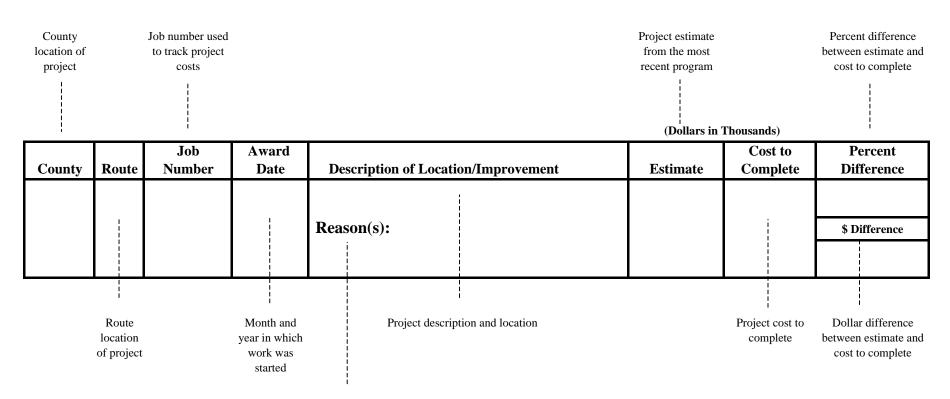
The programmed cost estimates and completed costs are compared in this section. Included in the estimate and award costs are costs for preliminary engineering (developing the roadway and bridge plans), right of way, construction engineering (inspecting the project during construction) and construction. The programmed cost on the most recent Five-Year Highway and Bridge Schedule is compared with the total cost of each project completed in fiscal year 2009. Explanations are provided for projects that indicate a difference of more than 10 percent or \$5 million between the programmed cost estimate and the actual amount spent on the project.

MoDOT is delivering transportation projects within a reasonable deviation from the most recently programmed estimates. A total of 411 projects were completed in fiscal year 2009. The project estimates equaled \$1,588,013,000. The cost to complete the projects totaled \$1,592,980,000. The difference of \$4,967,000 represents an increase of 0.31%. The historical deviations over the last twelve years are shown below.



For other modes of transportation, the estimate for capital projects in progress completed in state fiscal year 2009 equaled \$24,165,033. The actual cost to complete these projects is \$23,302,161, which is a savings of \$862,872 or 4 percent less than the project estimate. These numbers do not include operating assistance for the other modes, such as Amtrak, OATS, Missouri Elderly and Handicapped Transportation Assistance Program and traffic control tower operating assistance.

Program Estimates Compared to Costs of Projects Completed in SFY 2009 RSMo 21.795.3(6) KEY



Reason for increase or decrease, if cost to complete varies from estimate by more than 10% or \$5 million

Program Estimates Compared to Costs of Projects Completed SFY 2009

RSMo.21.795.3.(6)

(Dollars in Thousands)

County	Route	Job Number	Award Date	Description of Improvement / Location	Estimate	Cost to Complete	Percent Difference
Andrew	29	512153C	4/2008	On-call preventive maintenance and pavement repair on I-29 from Rte. K to Rte. 92 in Platte County. Also	\$243	\$259	6.58%
				includes I-229 in Andrew and Buchanan Counties.	PE \$0	\$0	\$ Difference
		0			CE : \$16	\$21	\$ 16
		Completion 5/20/2009			CN: \$227	\$238	
		5/20/2009	Reason(s):	The project cost to complete was within +/- 10 percent	RW Inc: \$0	\$0	
				of the estimate.	RW: \$0	\$0	CN Award Cost + Cont. \$553
					Utilities \$0	\$0	COSI + COIII. \$555
					NonContract \$0	\$0	
					Other:	\$0	
					Budget Transfer:	\$0	
Andrew	48	1L1000B	5/2008	Thin pavement treatment from Rte. 71 to Rte. M.	\$919	\$810	-11.86%
					PE \$2	<i>\$0</i>	\$ Difference
		Completion 12/19/2008			CE: \$59	\$13	\$ -109
			•		CN: \$858	\$796	
			Reason(s):	The cost estimate deviated from the actual cost due to	RW Inc: \$0	<i>\$0</i>	
			()	recent changes in market prices for project	RW: \$0	<i>\$0</i>	CN Award Cost + Cont. \$658
				components, and lower than expected engineering	Utilities \$0	<i>\$0</i>	COST + COIII. \$050
				costs.	NonContract \$0	<i>\$0</i>	
					Other:	\$0	
					Budget Transfer:	\$0	
Andrew	59	1S2151	7/2008	Resurface driving lanes and shoulders from I-29 interchange to LP 29 intersection (North Belt Highway)	\$1,426	\$1,435	0.63%
				near St. Joseph.	PE \$29	\$32	\$ Difference
				·	CE : \$90	<i>\$56</i>	\$ 9
		4/6/2009			CN: \$1,307	\$1,347	·
		4/6/2009	Reason(s):	The project cost to complete was within +/- 10 percent	RW Inc: \$0	<i>\$0</i>	
			` ,	of the estimate.	RW: \$0	<i>\$0</i>	CN Award Cost + Cont. \$1,271
					Utilities \$0	<i>\$0</i>	COSE + COIII. #1,2/1
					NonContract \$0	\$0	
					Other:	\$ <i>0</i>	
					Budget Transfer:	\$0	

9/29/2009 **MoDOT** Page 1

Program Estimates Compared to Costs of Projects Completed SFY 2009

RSMo.21.795.3.(6)

(Dollars in Thousands)

County	Route	Job Number	Award Date	Description of Improvement / Location	Estimate	Cost to Complete	Percent Difference
Andrew	71	1S2152	7/2008	Resurface driving lanes from Price Street in Savannah to the I-29 interchange north of St. Joseph.	\$2,016	\$1,818	-9.82%
				to the 1-29 interchange north of St. 30seph.	PE \$29	\$17	\$ Difference
					CE : \$128	\$85	\$ -198
		Completion 4/6/2009			CN: \$1,859	\$1,717	
		4/0/2009	Reason(s):	The project cost to complete was within +/- 10 percent	RW Inc: \$0	\$0	
				of the estimate.	RW: \$0	\$0	CN Award Cost + Cont. \$1,733
					Utilities \$0	\$0	COSI + COIII. \$1,755
					NonContract \$0	\$0	
					Other:	\$0	
					Budget Transfer:	\$0	
Atchison	29	512153B	4/2008	On-call preventive maintenance and pavement repair	\$334	\$411	23.05%
		Completion		from the Iowa State Line to Route K in Andrew County.	PE \$0	\$0	\$ Difference
					CE: \$22	\$14	\$ 77
					CN: \$312	\$398	*
		5/20/2009	Reason(s):	The cost estimate deviated from the actual cost due to	RW Inc: \$0	\$0	
				this being an on-call repair project. The need for	RW: \$0	\$0	CN Award
				repairs was higher than estimated.	Utilities \$0	\$0	Cost + Cont. \$759
					NonContract \$0	\$0	
					Other:	\$0	
					Budget Transfer:	\$0	
Buchanan	169	1P0965	6/2008	Preventative maintenance treatment on driving lanes	\$1,061	\$865	-18.47%
				from Rte. FF in St. Joseph to Clay County line.	PE \$9	<i>\$28</i>	\$ Difference
					CE: \$68	\$70	\$ -196
		Completion			CN: \$984	<i>\$767</i>	
		2/4/2009	Reason(s):	The cost estimate deviated from the actual cost due to	RW Inc: \$0	<i>\$0</i>	
			ν-,	recent changes in market prices for project	RW: \$0	<i>\$0</i>	CN Award Cost + Cont. \$782
				components.	Utilities \$0	\$0	CUSI + CUIII. \$102
					NonContract \$0	\$0	
					Other:	\$0	
					Budget Transfer:	<i>\$0</i>	

9/29/2009 **MoDOT** Page 2

Program Estimates Compared to Costs of Projects Completed SFY 2009

RSMo.21.795.3.(6)

(Dollars in Thousands)

County	Route	Job Number	Award Date	Description of Improvement / Location	Estimate	Cost to Complete	Percent Difference
Buchanan	229	110968	4/2007	Replace expansion joints 0.15 mile south of Rte. 59	\$3,044	\$2,202	-27.66%
				Ramp, in St. Joseph. Project involves bridge A2225 (northbound and southbound lanes).	PE \$10	<i>\$56</i>	\$ Difference
					CE : \$195	<i>\$150</i>	\$ -842
		Completion 12/19/2008			CN: \$2,839	\$1,996	
		12/19/2006	Reason(s):	The cost estimate deviated from the actual cost due to	RW Inc: \$0	\$0	
				recent changes in market prices for project	RW: \$0	\$0	CN Award Cost + Cont. \$2,052
				components.	Utilities \$0	\$0	COS1 + COM: \$2,032
					NonContract \$0	\$0	
					Other:	\$0	
					Budget Transfer:	\$0	
Buchanan	229	110969	4/2007	Replace expansion joints 0.5 mile south of the Rte. 36	\$632	\$489	-22.63%
		Completion 12/19/2008		interchange, in St. Joseph. Project involves bridge A3032.	PE \$10	\$14	\$ Difference
					CE : \$40	\$23	\$ -143
			-		CN: \$582	<i>\$453</i>	*
			Reason(s):	The cost estimate deviated from the actual cost due to	RW Inc: \$0	<i>\$0</i>	
			(-)	recent changes in market prices for project	RW: \$0	<i>\$0</i>	CN Award Cost + Cont. \$464
				components and lower than expected inspection costs.	Utilities \$0	<i>\$0</i>	COSI + COIII. \$404
					NonContract \$0	<i>\$0</i>	
					Other:	\$0	
					Budget Transfer:	\$0	
Buchanan	229	110972	4/2007	Replace expansion joints on ramp from southbound I-	\$311	\$270	-13.18%
				229 to eastbound Rte. 36 in St. Joseph. Project involves bridge A2232.	PE \$10	\$34	\$ Difference
					CE: \$19	\$10	\$ -41
		Completion			CN: \$282	\$226	
		12/19/2008	Reason(s):	The cost estimate deviated from the actual cost due to	RW Inc: \$0	\$0	
			, ,	recent changes in market prices for project	RW: \$0	\$0	CN Award Cost + Cont. \$232
				components.	Utilities \$0	<i>\$0</i>	CUSI + CUIII. \$232
					NonContract \$0	\$0	
					Other:	\$0	
					Budget Transfer:	\$0	

9/29/2009 **MoDOT** Page 3

RSMo.21.795.3.(6)

(Dollars in Thousands)

County	Route	Job Number	Award Date	Description of Improvement / Location	Estimate	Cost to Complete	Percent Difference
Buchanan	36	1P0970	4/2007	Replace expansion joints 0.2 mile east of the Missouri River in St. Joseph. Project involves bridge L0319.	\$763	\$719	-5.77%
				Triver in St. 303eph. Flojett involves bridge 20313.	PE \$10	\$22	\$ Difference
		0			CE : \$48	\$43	\$ -44
		Completion 12/19/2008			CN: \$705	<i>\$654</i>	
		12/19/2008	Reason(s):	The project cost to complete was within +/- 10 percent	RW Inc: \$0	\$0	
				of the estimate.	RW: \$0	\$0	CN Award Cost + Cont. \$668
					Utilities \$0	<i>\$0</i>	COSI / COM. 4000
					NonContract \$0	<i>\$0</i>	
					Other:	\$0	
					Budget Transfer:	\$0	
Buchanan	36	1P0971	4/2007	Replace expansion joints on Pony Express Bridge over	\$321	\$750	133.64%
				the Missouri River, in St. Joseph. Project involves bridge A3664. MoDOT will bid and award project with KDOT to	PE \$10	\$11	\$ Difference
				reimburse 50% of costs per cost share agreement.	CE: \$19	<i>\$45</i>	\$ 429
		Completion			CN: \$292	<i>\$695</i>	*
		12/19/2008	Reason(s):	The cost estimate deviated from the actual cost due to	RW Inc: \$0	\$0	
			(-,	some of the work originally included in project 1P1008	RW: \$0	<i>\$0</i>	CN Award Cost + Cont. \$694
				was completed under project 1P0971.	Utilities \$0	\$0	COSI + COIII. \$094
					NonContract \$0	\$0	
					Other:	\$0	
					Budget Transfer:	\$0	
Buchanan	36	1P1008	4/2007	Replace expansion joints on eastbound and westbound	\$865	\$482	-44.28%
				bridges east of the Missouri River near Kansas State line. KDOT to reimburse 50% of costs per cost share	PE \$10	<i>\$3</i>	\$ Difference
				agreement. Project involves bridges A3665 and A3666.	CE: \$55	\$24	\$ -383
		Completion			CN: \$800	<i>\$455</i>	*
		12/19/2008	Reason(s):	The cost estimate deviated from the actual cost due to	RW Inc: \$0	\$0	
			(-)-	some of the work originally included in this project was	RW: \$0	<i>\$0</i>	CN Award Cost + Cont. \$454
				accomplished with 1P0971.	Utilities \$0	<i>\$0</i>	CUSI + CUIII. \$404
					NonContract \$0	\$0	
					Other:	\$0	
					Budget Transfer:	\$0	

RSMo.21.795.3.(6)

(Dollars in Thousands)

County	Route	Job Number	Award Date	Description of Improvement / Location	Estimate	Cost to Complete	Percent Difference
Caldwell	36	1P0913	2/2008	Resurface driving lanes and shoulders on westbound lane from east of Rte. 13 to Livingston County.	\$4,499	\$2,646	-41.19%
				lane from east of Rie. 13 to Livingston County.	PE \$160	\$40	\$ Difference
					CE : \$279	\$141	\$ -1853
		Completion 3/4/2009		CN:	CN: \$4,060	<i>\$2,465</i>	
		3/4/2009	Reason(s):	The cost estimate deviated from the actual cost due to	RW Inc: \$0	\$0	
			. ,	practical design after the project was programmed and	RW: \$0	\$0	CN Award Cost + Cont. \$2,063
				lower then expected engineering costs.	Utilities \$0	<i>\$0</i>	COS1 + COM: \$2,000
					NonContract \$0	<i>\$0</i>	
					Other:	\$0	
					Budget Transfer:	\$0	
Caldwell	Α	1L0900B	5/2008	Pavement treatments from Rte. 116 to Ray County.	\$316	\$320	1.27%
					PE \$3	<i>\$0</i>	\$ Difference
					CE: \$20	\$20	\$ 4
		Completion			CN: \$293	\$300	
		1/7/2009	Reason(s):	The project cost to complete was within +/- 10 percent	RW Inc: \$0	<i>\$0</i>	
			()	of the estimate.	RW: \$0	\$0	CN Award Cost + Cont. \$280
					Utilities \$0	<i>\$0</i>	COSI + COIII. \$200
					NonContract \$0	\$0	
					Other:	<i>\$0</i>	
					Budget Transfer:	\$0	
Clinton	69	1S0869	9/2007	Widen driving lanes, resurface and improve shoulders from Rte. 116 to Clay County line.	\$2,708	\$2,072	-23.49%
				Hom Rie. 110 to Glay County line.	PE \$176	\$20	\$ Difference
					CE: \$163	<i>\$123</i>	\$ -636
		Completion 11/19/2008			CN: \$2,369	\$1,930	
		11/19/2008	Reason(s):	The cost estimate deviated from the actual cost due to	RW Inc: \$0	\$0	
			, ,	change in project scope, and lower than expected	RW: \$0	\$0	CN Award Cost + Cont. \$1,965
				engineering costs.	Utilities \$0	\$0	COSI + COΠ. Φ1, 900
					NonContract \$0	\$0	
					Other:	<i>\$0</i>	
					Budget Transfer:	\$0	

RSMo.21.795.3.(6)

(Dollars in Thousands)

County	Route	Job Number	Award Date	Description of Improvement / Location	Estimate	Cost to Complete	Percent Difference	
Daviess	35	5I2153E	4/2008	On-call preventive maintenance and pavement repair from Rte. 6 to Rte. 92 in Clay County.	\$229	\$228	-0.44%	
				nom rue. o to rue. 92 in diay county.	PE \$0	\$0	\$ Difference	
		0			CE : \$15	\$14	\$ -1	
		Completion 5/20/2009			CN: \$214	\$214		
		5/20/2009	Reason(s):	The project cost to complete was within +/- 10 percent	RW Inc: \$0	\$0		
				of the estimate.	RW: \$0	\$0	CN Award Cost + Cont. \$520	
					Utilities \$0	\$0	COSI + COM. \$520	
					NonContract \$0	\$0		
				Other:	\$0			
					Budget Transfer:	\$0		
Daviess	6	1P0760	2/2007	Replace bridges over Muddy Creek, Muddy Creek	\$7,221	\$8,762	21.34%	
					Channel and Brushy Creek; widen shoulders and extend box culvert at Thompson Creek from east of Rte. 13	PE \$505	\$1,197	\$ Difference
				north junction to west of Rte. V near Gallatin. Project	CE : \$404	\$381	\$ 1541	
		Completion		involves bridges F0100, F1136, F0102 and K0224.	CN: \$5,891	\$6,435	*	
		11/19/2008	Reason(s):	The cost estimate deviated from the actual cost due to	RW Inc: \$0	\$90		
				additional changes in project scope after estimates	RW: \$173	<i>\$267</i>	CN Award Cost + Cont. \$6,777	
				were established, higher than expected engineering,	Utilities \$248	<i>\$386</i>	COST + COIII. \$0,777	
				utility, and right of way costs.	NonContract \$0	\$2		
					Other:	\$3		
					Budget Transfer:	\$0		
Daviess	6	1P0950	12/2007	Resurface driving lanes and improve shoulders from 1.9 miles west of Rte. 13 south to Rte. 13 north near	\$2,346	\$1,296	-44.76%	
				Gallatin.	PE \$92	<i>\$23</i>	\$ Difference	
					CE: \$145	\$82	\$ -1050	
		Completion			CN: \$2,109	\$1,191		
		1/7/2009	Reason(s):	The cost estimate deviated from the actual cost due to	RW Inc: \$0	\$0		
			, ,	a change in project scope, and lower than expected	RW: \$0	\$0	CN Award Cost + Cont. \$1,189	
				engineering costs.	Utilities \$0	<i>\$0</i>	CUSI + CUIII. \$1,109	
					NonContract \$0	\$0		
					Other:	\$0		
					Budget Transfer:	\$0		

RSMo.21.795.3.(6)

(Dollars in Thousands)

County	Route	Job Number	Award Date	Description of Improvement / Location	Estimate	Cost to Complete	Percent Difference
Daviess	М	1L0900C	5/2008	Thin pavement treatment from Rte. 13 to Rte. 36.	\$793	\$751	-5.30%
					PE \$5	\$0	\$ Difference
		Completion			CE: \$51	\$34	\$ -42
		Completion 1/7/2009			CN: \$737	\$717	
		17772007	Reason(s):	The project cost to complete was within +/- 10 percent	RW Inc: \$0	\$0	CAL Assessed
				of the estimate.	RW: \$0	\$0	CN Award Cost + Cont. \$650
					Utilities \$0	\$0	
					NonContract \$0	\$0	
				Other:	\$0		
					Budget Transfer:	\$0	
Dekalb	36	1P0876	1/2007	Resurface eastbound lane pavement with 3 3/4" asphalt	\$1,784	\$1,517	-14.97%
				from 0.2 mile west of Rte. 33 north to 1.4 miles east of Rte. 33 north near Cameron.	PE \$73	\$26	\$ Difference
		0			CE: \$110	\$66	\$ -267
		7/7/2008			CN: \$1,601	\$1,424	
		77772000	Reason(s):	The cost estimate deviated from the actual cost due to	RW Inc: \$0	\$0	
				recent changes in market prices for project	RW: \$0	\$0	CN Award Cost + Cont. \$1,225
				components and lower than expected engineering costs.	Utilities \$0	\$0	0031 / 00/11. + 1/220
				COSIS.	NonContract \$0	\$0	
					Other:	\$0	
					Budget Transfer:	\$0	
Dekalb	36	1P0920	1/2007	Resurface westbound lane pavement with 3 3/4" asphalt from Rte. 33 north to west of Bus. 36 near Cameron.	\$2,566	\$1,696	-33.90%
				Hom Rie. 33 Horin to west of Bus. 30 Hear Cameron.	PE \$90	\$27	\$ Difference
		0			CE: \$159	\$88	\$ -870
		7/7/2008			CN: \$2,316	\$1,581	
		////2000	Reason(s):	The cost estimate deviated from the actual cost due to	RW Inc: \$0	\$0	00/ 4
				recent changes in market prices for project	RW: \$0	\$0	CN Award Cost + Cont. \$1,487
				components and lower than expected engineering costs.	Utilities \$0	\$0	000. 7 00m. 7 17 101
				60313.	NonContract \$1	\$0	
					Other:	\$0	
					Budget Transfer:	\$0	

RSMo.21.795.3.(6)

(Dollars in Thousands)

County	Route	Job Number	Award Date	Description of Improvement / Location	Estimate	Cost to Complete	Percent Difference
Dekalb	36	1P0921	5/2007	Resurface eastbound lanes and shoulders with 5" asphalt from 1.5 miles east of Rte. 31 (north) to Rte. 33	\$6,330	\$3,340	-47.24%
				(north), near Stewartsville.	PE \$222	\$37	\$ Difference
		0			CE : \$392	\$143	\$ -2990
		Completion 8/21/2008			CN: \$5,716	\$3,160	
		6/21/2006	Reason(s):	The cost estimate deviated from the actual cost due to	RW Inc: \$0	\$0	
				practical design after the project was programmed and	RW: \$0	\$0	CN Award Cost + Cont. \$3,108
				lower than expected engineering costs.	Utilities \$0	\$0	COSI + COM. \$5,100
					NonContract \$0	\$0	
					Other:	\$0	
					Budget Transfer:	\$0	
Gentry	136	1P1035	12/2007	Preventative maintenance treatment on driving lanes	\$348	\$141	-59.48%
				and shoulders from east of Rte. 169 (east junction) to west of Rte. C in Albany.	PE \$5	\$0	\$ Difference
				,	CE: \$22	\$12	\$ -207
		Completion			CN: \$321	\$129	*
		8/6/2008	Reason(s):	The cost estimate deviated from the actual cost due to	RW Inc: \$0	<i>\$0</i>	
			(-)	changes in project requirements after estimates were	RW: \$0	<i>\$0</i>	CN Award Cost + Cont. \$155
				established, and changes in market prices for project	Utilities \$0	<i>\$0</i>	COST + COIII. \$155
				components.	NonContract \$0	\$0	
					Other:	\$0	
					Budget Transfer:	\$0	
Harrison	35	110926	2/2007	Grading, drainage, paving and structure work for	\$5,305	\$5,762	8.61%
				Welcome Center along southbound I-35 in Harrison County near Iowa State line. Funding by statewide	PE \$363	\$177	\$ Difference
				enhancement funds.	CE: \$306	<i>\$355</i>	\$ 457
		Completion			CN: \$4,457	<i>\$5,126</i>	
		2/19/2009	Reason(s):	The project cost to complete was within +/- 10 percent	RW Inc: \$0	\$4	
			ζ-,	of the estimate.	RW: \$130	\$80	CN Award Cost + Cont. \$5,176
					Utilities \$49	\$19	CUSI + CUIII. \$3,170
					NonContract \$0	\$1	
					Other:	\$0	
					Budget Transfer:	\$0	

RSMo.21.795.3.(6)

(Dollars in Thousands)

County	Route	Job Number	Award Date	Description of Improvement / Location	Estimate	Cost to Complete	Percent Difference
Harrison	35	110966	3/2007	Resurface existing pavement with 2" hot-in-place recycled material and resurface with 1 3/4" asphalt from	\$16,524	\$14,050	-14.97%
				the Iowa State line to Rte. 136 in Bethany.	PE \$585	\$161	\$ Difference
		Campulation			CE: \$1,024	\$648	\$ -2474
		Completion 6/19/2009			CN: \$14,915	\$13,241	
		0/19/2009	Reason(s):	The cost estimate deviated from the actual cost due to	RW Inc: \$0	\$0	CAL Assessed
				a value engineering study (cost savings), recent	RW: \$0	<i>\$0</i>	CN Award Cost + Cont.\$13,215
				changes in market prices for project components, and lower than anticipated engineering costs.	Utilities \$0	\$0	0031 7 00711.4 10,2 10
				lower than anticipated engineering costs.	NonContract \$0	\$0	
					Other:	\$0	
					Budget Transfer:	\$0	
Harrison	35	512153D	4/2008	On-call preventive maintenance and pavement repair from the Iowa State Line to Rte. 6 in Daviess County.	\$264	\$142	-46.21%
				from the lowa State Line to Rie. 6 in Daviess County.	PE \$0	<i>\$0</i>	\$ Difference
		0			CE: \$17	\$6	\$ -122
		Completion 5/20/2009			CN: \$247	\$136	
		3/20/2009	Reason(s):	The cost estimate deviated from the actual cost due to	RW Inc: \$0	\$0	
				this being an on-call repair project. The need for	RW: \$0	\$0	CN Award Cost + Cont. \$601
				repairs was lower than estimated.	Utilities \$0	<i>\$0</i>	0031 7 COM. 4007
					NonContract \$0	\$0	
					Other:	<i>\$0</i>	
					Budget Transfer:	\$0	
Harrison	Н	1L0800C	11/2007	Thin pavement treatment from I-35 east to Rte. 146.	\$453	\$431	-4.86%
					PE \$5	\$0	\$ Difference
		0			CE: \$29	\$17	\$ -22
		Completion 9/5/2008			CN: \$419	\$414	
		9/3/2008	Reason(s):	The project cost to complete was within +/- 10 percent	RW Inc: \$0	\$0	24.4
				of the estimate.	RW: \$0	\$0	CN Award Cost + Cont. \$383
					Utilities \$0	\$0	5551 , 551n. 4550
					NonContract \$0	\$0	
					Other:	\$0	
					Budget Transfer:	\$0	

RSMo.21.795.3.(6)

(Dollars in Thousands)

County	Route	Job Number	Award Date	Description of Improvement / Location	Estimate	Cost to Complete	Percent Difference
Holt	159	1P0954	1/2008	Resurface pavement from the Nebraska State line to I-29.	\$1,672	\$1,696	1.44%
				29.	PE \$15	\$9	\$ Difference
					CE: \$106	\$74	\$ 24
		Completion 9/18/2008			CN: \$1,551	\$1,614	
		9/10/2006	Reason(s):	The project cost to complete was within +/- 10 percent	RW Inc: \$0	\$0	
				of the estimate.	RW: \$0	\$0	CN Award Cost + Cont. \$1,466
					Utilities \$0	<i>\$0</i>	COSt + COM. \$1,400
					NonContract \$0	<i>\$0</i>	
					Other:	\$0	
					Budget Transfer:	\$0	
Nodaway	Е	1L0800B	11/2007	Thin pavement treatment from Rte. 246 to Rte. 136.	\$752	\$674	-10.37%
					PE \$5	<i>\$0</i>	\$ Difference
					CE: \$48	\$18	\$ -78
		Completion			CN: \$699	<i>\$655</i>	*
		3/19/2009	Reason(s):	The cost estimate deviated from the actual cost due to	RW Inc: \$0	<i>\$0</i>	
			(-)	recent changes in market prices for project	RW: \$0	<i>\$0</i>	CN Award Cost + Cont. \$661
				components and lower than expected engineering	Utilities \$0	\$0	COST + COIII. \$001
				costs.	NonContract \$0	\$0	
					Other:	\$0	
					Budget Transfer:	\$0	
Nodaway	M	1L1000C	5/2008	Thin pavement treatment from Rte. 71 to Rte. AH.	\$419	\$422	0.72%
					PE \$5	\$0	\$ Difference
					CE : \$27	\$14	\$ 3
		Completion 12/19/2008			CN: \$387	\$408	
		12/19/2008	Reason(s):	The project cost to complete was within +/- 10 percent	RW Inc: \$0	\$0	
			, ,	of the estimate.	RW: \$0	\$0	CN Award Cost + Cont. \$402
					Utilities \$0	\$0	CUSI + CUIII. Ψ402
					NonContract \$0	\$0	
					Other:	\$0	
					Budget Transfer:	<i>\$0</i>	

RSMo.21.795.3.(6)

(Dollars in Thousands)

County	Route	Job Number	Award Date	Description of Improvement / Location	Estimate	Cost to Complete	Percent Difference
Various	Various	1Q2160	4/2008	Installation of dynamic message signs at various locations on I-29 and I-35. Funded by Central Office	\$237	\$260	9.70%
				Traffic Division (\$1.6 million) and an Amber Alert grant	PE \$10	\$10	\$ Difference
		Campletian		(\$400,000).	CE: \$15	\$40	\$ 23
		Completion 4/6/2009			CN: \$212	\$210	
		4/6/2009	Reason(s):	The project cost to complete was within +/- 10 percent	RW Inc: \$0	\$0	
				of the estimate.	RW: \$0	\$0	CN Award Cost + Cont. \$181
					Utilities \$0	\$0	cost / com. ¢/o/
					NonContract \$0	\$0	
					Other:	\$0	
					Budget Transfer:	\$0	
Adair	63	2P0747	1/2007	Widen to four lanes from 1.1 miles south of Rte. KK to	\$6,424	\$7,099	10.51%
				Rte. 11 south near Kirksville.	PE \$574	\$499	\$ Difference
					CE: \$245	<i>\$505</i>	\$ 675
		Completion 3/19/2009			CN: \$3,735	<i>\$5,192</i>	
		3/19/2009	Reason(s):	The cost estimate deviated from the actual cost due to	RW Inc: \$60	\$62	
			` ,	recent changes in market prices for project	RW: \$1,255	\$569	CN Award Cost + Cont. \$5,345
				components and higher than expected inspection	Utilities \$555	\$272	COSI + COIII. ψ3,343
				costs.	NonContract \$0	\$0	
					Other:	\$0	
					Budget Transfer:	\$0	
Adair	63	2P0773	12/2007	Resurface pavement and redeck bridge A0133 from south of Rte. 6 in Adair County to Rte. M in Macon	\$8,207	\$6,877	-16.21%
				County.	PE \$20	\$47	\$ Difference
		0			CE : \$526	<i>\$288</i>	\$ -1330
		Completion 5/6/2009			CN: \$7,661	\$6,541	
		5/0/2009	Reason(s):	The cost estimate deviated from the actual cost due to	RW Inc: \$0	\$0	
				competition among contractors and lower than	RW: \$0	\$0	CN Award Cost + Cont. \$6,548
				expected inspection costs.	Utilities \$0	\$0	0031 7 00111. \$0,040
					NonContract \$0	\$0	
					Other:	\$0	
					Budget Transfer:	\$0	

RSMo.21.795.3.(6)

(Dollars in Thousands)

County	Route	Job Number	Award Date	Description of Improvement / Location	Estimate	Cost to Complete	Percent Difference
Carroll	24	2P0417	5/2008	Right of way acquisition and replace bridge over Wild Cat Creek 1.5 miles east of Rte. 139. Project involves	\$836	\$599	-28.35%
				bridge H0423.	PE \$157	\$114	\$ Difference
		0			CE : \$39	\$61	\$ -237
		Completion 4/6/2009			CN: \$572	\$314	
		4/6/2009	Reason(s):	The cost estimate deviated from the actual cost due to	RW Inc: \$11	\$7	
				competition among contractors.	RW: \$18	\$17	CN Award Cost + Cont. \$329
					Utilities \$39	\$87	COST / COM. \$027
					NonContract \$0	\$0	
					Other:	\$0	
					Budget Transfer:	\$0	
Carroll	65	2P2149	9/2008	Intersection improvements into American Energy Bio-	\$425	\$543	27.76%
				diesel plant at CR 170. Cost Share Project with American Energy Producers, Inc.	PE \$25	\$127	\$ Difference
				3,	CE: \$22	\$6	\$ 118
		Completion			CN: \$321	<i>\$352</i>	
		6/5/2009	Reason(s):	The cost estimate deviated from the actual cost due to	RW Inc: \$3	<i>\$3</i>	
			()	higher than expected design costs and recent changes	RW: \$4	\$1	CN Award Cost + Cont. \$355
				in market prices for project components.	Utilities \$50	<i>\$55</i>	COST + COIII. \$333
					NonContract \$0	\$0	
					Other:	\$0	
					Budget Transfer:	\$0	
Carroll	65	2P2154	6/2008	Lighting improvements at Rte. 24 interchange at Carrollton.	\$163	\$140	-14.11%
				Carrollon.	PE \$10	\$9	\$ Difference
					CE : \$10	\$34	\$ -23
		4/6/2009			CN: \$143	\$97	
		4/0/2009	Reason(s):	The cost estimate deviated from the actual cost due to	RW Inc: \$0	\$0	
				competition among contractors.	RW: \$0	\$0	CN Award Cost + Cont. \$103
					Utilities \$0	\$0	0031 7 00HL \$103
					NonContract \$0	\$0	
					Other:	\$0	
					Budget Transfer:	\$0	

9/29/2009 **MoDOT** Page 12

RSMo.21.795.3.(6)

(Dollars in Thousands)

County	Route	Job Number	Award Date	Description of Improvement / Location	Estimate	Cost to Complete	Percent Difference
Chariton	129	2P0768	1/2008	Rehabilitate bridge 2.2 miles south of Rte. 24. Project includes bridge A2035.	\$351	\$417	18.80%
				includes bridge A2033.	PE \$30	\$34	\$ Difference
		0			CE : \$20	\$70	\$ 66
		3/19/2009			CN: \$298	\$312	
		3/19/2009	Reason(s):	The cost estimate deviated from the actual cost due to	RW Inc: \$0	\$0	
				higher than expected inspection costs.	RW: \$0	\$0	CN Award Cost + Cont. \$294
					Utilities \$0	\$0	COST / COM. \$271
					NonContract \$3	\$0	
					Other:	\$0	
					Budget Transfer:	\$0	
Chariton	5	2P0723	4/2007	Right of way acquisition and bridge replacement over	\$1,495	\$1,588	6.22%
				Shannon Creek 0.5 mile south of Rte. WW. Project involves bridge H0647.	PE \$54	\$279	\$ Difference
					CE: \$74	\$199	\$ 93
		Completion 9/5/2008			CN: \$1,084	\$918	*
			Reason(s):	The project cost to complete was within +/- 10 percent	RW Inc: \$10	<i>\$28</i>	
			(-)	of the estimate.	RW: \$35	\$27	CN Award Cost + Cont. \$936
					Utilities \$238	<i>\$137</i>	COSI + COIII. \$750
					NonContract \$0	<i>\$0</i>	
					Other:	\$0	
					Budget Transfer:	\$0	
Linn	36	2P0750	2/2007	Resurface pavement and rehabilitate bridges to provide	\$4,823	\$3,871	-19.74%
				smoother pavement from 2 miles west of Rte. 11 east to Macon County line. Project involves bridges G0657,	PE \$80	<i>\$45</i>	\$ Difference
				G0659 and G0815.	CE : \$305	\$231	\$ -952
		Completion 1/22/2009			CN: \$4,437	\$3,595	·
		1/22/2009	Reason(s):	The cost estimate deviated from the actual cost due to	RW Inc: \$0	\$0	
				competition among contractors and lower than	RW: \$0	\$0	CN Award Cost + Cont. \$3,636
				expected inspection costs.	Utilities \$0	\$0	COSI + COIII. \$5,030
					NonContract \$1	<i>\$0</i>	
					Other:	\$0	
					Budget Transfer:	<i>\$0</i>	

RSMo.21.795.3.(6)

(Dollars in Thousands)

County	Route	Job Number	Award Date	Description of Improvement / Location	Estimate	Cost to Complete	Percent Difference
Linn	36	2P2150	6/2008	Eastbound pavement improvements from Van Dorsen Creek to the Macon/Linn County line.	\$472	\$524	11.02%
				Greek to the Macon/Limit County line.	PE \$5	\$7	\$ Difference
		0			CE : \$30	<i>\$32</i>	\$ 52
		4/6/2009			CN: \$437	\$485	
		4/6/2009	Reason(s):	The cost estimate deviated from the actual cost due to	RW Inc: \$0	\$0	
				additional requirements after estimates were	RW: \$0	\$0	CN Award Cost + Cont. \$490
				established.	Utilities \$0	<i>\$0</i>	COSI + COM. \$470
					NonContract \$0	\$0	
					Other:	\$0	
					Budget Transfer:	\$0	
Livingston	190	2S2153	5/2008	Extend turn lane and place school flasher sign at Hornet Drive.	\$51	\$80	56.86%
				Dilve.	PE \$5	\$1	\$ Difference
		0			CE : \$3	\$7	\$ 29
		Completion 5/6/2009			CN: \$43	<i>\$72</i>	
			Reason(s):	The cost estimate deviated from the actual cost due to	RW Inc: \$0	\$0	
			, ,	no historical data for estimating (solar-powered	RW: \$0	\$0	CN Award Cost + Cont. \$73
				flasher).	Utilities \$0	<i>\$0</i>	COSI + COIII. 473
					NonContract \$0	\$0	
					Other:	\$0	
					Budget Transfer:	\$0	
Livingston	36	2P0733	12/2006	Resurface pavement and rehabilitate bridges 1.0 mile east of Rte. 65 to 0.7 mile east of Brookfield. Bridges	\$27,560	\$23,362	-15.23%
				A4639, A4640, A0845, A0793, A1047, A5498, A5499,	PE \$1,553	\$284	\$ Difference
				A5500, A1166, A1167, A3253, A4434, G0608, L0158,	CE: \$1,670	\$1,000	\$ -4198
		Completion 10/6/2008		A1169, A1170, A1171, A1172, A3254, A3255, A3256.	CN: \$24,337	\$22,078	
		10/6/2008	Reason(s):	The cost estimate deviated from the actual cost due to	RW Inc: \$0	\$0	
			, ,	competition among contractors and lower than	RW: \$0	\$0	CN Award Cost + Cont.\$22,237
				expected engineering costs.	Utilities \$0	\$0	COSE + COIII.422,237
					NonContract \$0	\$0	
					Other:	\$0	
					Budget Transfer:	\$0	

9/29/2009 **MoDOT** Page 14

RSMo.21.795.3.(6)

(Dollars in Thousands)

County	Route	Job Number	Award Date	Description of Improvement / Location	Estimate	Cost to Complete	Percent Difference
Livingston	36	2P0751	3/2007	Resurface pavement to provide smoother pavement from Caldwell County line to Rte. 65 in Chillicothe.	\$4,614	\$2,815	-38.99%
				morn caldwell county line to Kte. 65 in Chillicothe.	PE \$125	\$13	\$ Difference
		0			CE : \$288	<i>\$105</i>	\$ -1799
		2/19/2009			CN: \$4,198	\$2,697	
		2/19/2009	Reason(s):	The cost estimate deviated from the actual cost due to	RW Inc: \$0	\$0	
				competition among contractors and lower than	RW: \$0	\$0	CN Award Cost + Cont. \$2,632
				expected engineering costs.	Utilities \$0	\$0	0031 / 00/11. \$2,002
					NonContract \$3	\$0	
					Other:	\$0	
					Budget Transfer:	\$0	
Livingston	65	2P0768B	1/2008	Rehabilitate bridges on Rte. 65 north of Chillicothe.	\$437	\$389	-10.98%
				Project involves bridges A3595, A3596, and A3597.	PE \$36	\$4	\$ Difference
					CE : \$26	<i>\$54</i>	\$ -48
		Completion 11/5/2008			CN: \$375	\$331	
		11/5/2008	Reason(s):	The cost estimate deviated from the actual cost due to	RW Inc: \$0	\$0	
			()	unexpected change orders.	RW: \$0	\$0	CN Award Cost + Cont. \$380
					Utilities \$0	\$0	COSI + COIII. \$500
					NonContract \$0	\$0	
					Other:	\$0	
					Budget Transfer:	\$0	
Livingston	65	2P2146	5/2008	Advanced construction funded by the City of Chillicothe for signals and geometric revisions at County Road 228.	\$382	\$418	9.42%
				To improve intersection condition. Cost Share Project.	PE \$40	\$44	\$ Difference
				,	CE : \$22	\$47	\$ 36
		Completion 5/6/2009			CN: \$316	<i>\$328</i>	-
		3/0/2009	Reason(s):	The project cost to complete was within +/- 10 percent	RW Inc: \$0	\$0	.
			, ,	of the estimate.	RW: \$0	\$0	CN Award Cost + Cont. \$333
					Utilities \$0	<i>\$0</i>	COSI + COIII. \$333
					NonContract \$4	\$0	
					Other:	\$0	
					Budget Transfer:	\$0	

9/29/2009 **MoDOT** Page 15

RSMo.21.795.3.(6)

(Dollars in Thousands)

County	Route	Job Number	Award Date	Description of Improvement / Location	Estimate	Cost to Complete	Percent Difference
Macon	36	2P0769	2/2007	Diamond grind and overlay pavement to provide smoother pavement and rehabilitate bridges A2041 and	\$5,452	\$4,008	-26.49%
				L0569 from Middle Fork Chariton River to end of dual	PE \$249	\$41	\$ Difference
		0		lanes east of Macon.	CE : \$334	<i>\$217</i>	\$ -1444
		Completion 2/4/2009			CN: \$4,869	\$3,749	
		2/4/2009	Reason(s):	The cost estimate deviated from the actual cost due to	RW Inc: \$0	\$0	
				competition among contractors and lower than	RW: \$0	\$0	CN Award Cost + Cont. \$3,738
				expected engineering costs.	Utilities \$0	\$0	COSI + COM. \$5,750
					NonContract \$0	\$0	
					Other:	\$0	
					Budget Transfer:	\$0	
Macon	63	2P0748	2/2007	Construction of dual lanes undivided and three lanes	\$6,698	\$7,109	6.14%
				with two way left turn from existing dual lanes north of 63/36 interchange to 0.3 miles north of Rte. DD.	PE \$792	\$917	\$ Difference
					CE: \$212	\$580	\$ 411
		Completion			CN: \$3,225	\$4,809	*
		3/4/2009	Reason(s):	The project cost to complete was within +/- 10 percent	RW Inc: \$129	\$130	
				of the estimate.	RW: \$2,000	<i>\$564</i>	CN Award Cost + Cont. \$5,331
					Utilities \$340	<i>\$108</i>	COSt + CONt. \$5,331
					NonContract \$0	\$0	
					Other:	\$0	
					Budget Transfer:	\$0	
Macon	63	2P0770	12/2007	Resurface pavement from divided four-lane highway south of Macon to Jacksonville.	\$3,108	\$2,768	-10.94%
				South of Macon to Jacksonville.	PE \$90	\$29	\$ Difference
					CE: \$194	<i>\$134</i>	\$ -340
		Completion 5/6/2009			CN: \$2,824	\$2,605	
		5/6/2009	Reason(s):	The cost estimate deviated from the actual cost due to	RW Inc: \$0	<i>\$0</i>	
			, ,	competition among contractors and lower than	RW: \$0	\$0	CN Award Cost + Cont. \$2,203
				expected engineering costs.	Utilities \$0	<i>\$0</i>	CUSI + CUIII. Ψ2,203
					NonContract \$0	\$0	
					Other:	\$0	
					Budget Transfer:	\$0	

RSMo.21.795.3.(6)

(Dollars in Thousands)

County	Route	Job Number	Award Date	Description of Improvement / Location	Estimate	Cost to Complete	Percent Difference
Mercer	136	2P0442B	11/2006	Replace bridge and roadway resurfacing. Project involves bridges J0027 and L0073 from Rte. 65	\$4,081	\$3,815	-6.52%
				intersection to 0.4 miles east of Union Pacific Railway	PE \$517	\$440	\$ Difference
		0		bridge. 2P0445 has been added to this project.	CE : \$207	\$348	\$ -266
		Completion 10/6/2008			CN: \$3,022	\$2,718	
		10/6/2008	Reason(s):	The project cost to complete was within +/- 10 percent	RW Inc: \$63	\$80	
				of the estimate.	RW: \$191	<i>\$78</i>	CN Award Cost + Cont. \$2,942
					Utilities \$81	<i>\$151</i>	COSI + COIII. \$2,742
					NonContract \$0	\$0	
					Other:	\$0	
					Budget Transfer:	\$0	
Mercer	Е	2S2148	2/2008	Bridge replacement project over Muddy Creek 1.5 miles west of Rte. Y.	\$807	\$750	-7.06%
				west of Rie. 1.	PE \$2	\$60	\$ Difference
					CE: \$73	\$80	\$ -57
		Completion			CN: \$731	\$609	
		11/5/2008	Reason(s):	The project cost to complete was within +/- 10 percent	RW Inc: \$1	\$1	24.4
			()	of the estimate.	RW: \$0	<i>\$0</i>	CN Award Cost + Cont. \$652
					Utilities \$0	<i>\$0</i>	COSI + COIII. \$032
					NonContract \$0	<i>\$0</i>	
					Other:	\$0	
					Budget Transfer:	\$0	
Putnam	136	2P0448	3/2008	Replace bridge over Chariton River, and replace overflow bridges from approx. 0.1 mile west of Rte. N to	\$1,585	\$1,982	25.05%
				approx. 0.6 mile east of Putnam-Schuyler County line.	PE \$217	\$226	\$ Difference
				Project involves bridges K0026, K0025 and K0060.	CE : \$87	<i>\$157</i>	\$ 397
		4/20/2009			CN: \$1,262	\$1,599	
		4/20/2009	Reason(s):	The cost estimate deviated from the actual cost due to	RW Inc: \$0	\$0	
			` ,	recent changes in market prices for project	RW: \$0	\$0	CN Award Cost + Cont. \$1,617
				components and higher than expected engineering	Utilities \$19	<i>\$0</i>	- τ τουπ. Ψ1,017
				costs.	NonContract \$0	<i>\$0</i>	
					Other:	\$0	
					Budget Transfer:	\$0	

9/29/2009 **MoDOT** Page 17

RSMo.21.795.3.(6)

(Dollars in Thousands)

1.1 miles east of Rte. 3 north junction. Project involves bridges F0403R1 and F0529R1. Completion Completion	\$0	-32.67% \$ Difference \$ -1405 CN Award Cost + Cont. \$2,214
Completion 6/19/2009 Reason(s): bridges F0403R1 and F0529R1. PE CCF: CN: \$. RW Inc: RW Inc: RW: right of way, and lower utility costs. Utilities	\$240 \$360 \$3,504 \$2,105 \$8 \$11 \$63 \$7 \$28 \$0 \$3 \$1 \$0	\$ -1405 CN Award
Completion 6/19/2009 Reason(s): The cost estimate deviated from the actual cost due to competition among contractors, lower than expected right of way, and lower utility costs. CN: \$. RW Inc: RW: Utilities	\$3,504 \$2,105 \$8 \$11 \$63 \$7 \$28 \$0 \$3 \$1 \$0	CN Award
Reason(s): The cost estimate deviated from the actual cost due to competition among contractors, lower than expected right of way, and lower utility costs. CN: \$. RW Inc: RW: Utilities	\$8 \$11 \$63 \$7 \$28 \$0 \$3 \$1 \$0	
Reason(s): The cost estimate deviated from the actual cost due to competition among contractors, lower than expected right of way, and lower utility costs. RW Inc: RW: Utilities	\$63 \$7 \$28 \$0 \$3 \$1 \$0	
competition among contractors, lower than expected right of way, and lower utility costs. **RW:** Utilities**	\$28 \$3 \$3 \$50	
Ountles	\$3 \$1 \$0	
NonContract	\$0	
	, ,	
Other:	ifer: \$0	
Budget Transf		•
Randolph 63 2P0487 8/2004 Grading and paving from north of Jacksonville to north Bus. Rte. 63, including interchange at north Bus. Rte.	9,151 \$35,976	23.41%
	\$1,891 \$940	\$ Difference
dual with freeway right of way. Partially funded by	\$1,514 \$1,841	\$ 6825
Completion 8/6/2008 MoDOT Economic Development.	22,273 \$26,108	
Reason(s): The cost estimate deviated from the actual cost due to RW Inc:	<i>\$0 \$573</i>	24.4
excavation changes and higher right of way and utility RW: \$2	\$2,373 \$4,546	CN Award Cost + Cont.\$25,351
costs. Utilities \$	\$1,100 \$1,952	
NonContract NonContract		
Other:	\$0	
Budget Transf	sfer: \$0	
Randolph 63 2P0727 8/2004 Resurface the existing lanes utilized as part of the four-lane section from north of Jacksonville to North \$2	2,633 \$1,426	-45.84%
	\$130 \$48	\$ Difference
63. Actual length to be resurfaced is approximately 5.4 CE:	\$164 \$18	\$ -1207
Completion miles.	\$2,339 \$1,360	
Reason(s): The cost estimate deviated from the actual cost due to RW Inc:	\$0 \$0	24.4
competition among contractors, unexpected change RW:	\$0 \$0	CN Award Cost + Cont. \$1,818
orders, and lower than expected engineering costs. **Utilities**	\$0 \$0	0001 / 00/11. + 1/0 /0
NonContract NonContract		
Other:	\$0	
Budget Transf	sfer: \$0	1

9/29/2009 **MoDOT** Page 18

RSMo.21.795.3.(6)

(Dollars in Thousands)

County	Route	Job Number	Award Date	Description of Improvement / Location	Estimate	Cost to Complete	Percent Difference
Randolph	63	2P0771	12/2007	Resurface pavement and provide edge line rumble strips from Rte. 24 to Boone County line.	\$4,615	\$4,486	-2.80%
				Strips from Re. 24 to boone county line.	PE \$68	\$18	\$ Difference
		0			CE : \$292	\$220	\$ -129
		Completion 5/6/2009			CN: \$4,255	\$4,248	
		5/6/2009	Reason(s):	The project cost to complete was within +/- 10 percent	RW Inc: \$0	\$0	
			` ,	of the estimate.	RW: \$0	\$0	CN Award Cost + Cont. \$3,455
					Utilities \$0	\$0	COSI + COIII. \$5,455
					NonContract \$0	\$0	
					Other:	\$0	
					Budget Transfer:	\$0	
Saline	65	2P0752	7/2007	Safety improvement of curve near Rte. N.	\$999	\$1,221	22.22%
					PE \$65	\$120	\$ Difference
					CE: \$47	<i>\$72</i>	\$ 222
		Completion			CN: \$682	<i>\$859</i>	•
		9/5/2008	Reason(s):	The cost estimate deviated from the actual cost due to	RW Inc: \$11	\$17	
			(1)	redesigns and higher engineering costs.	RW: \$47	\$43	CN Award Cost + Cont. \$844
					Utilities \$144	\$110	COSI + COIII. \$044
					NonContract \$3	\$0	
					Other:	\$0	
					Budget Transfer:	\$0	
Saline	65	2P0786	6/2007	Install permanent signals at intersection, add turn lanes to College Street and right turn lanes to Rte. 65 at	\$467	\$538	15.20%
				intersection within the city limits of Marshall.	PE \$36	\$37	\$ Difference
				·	CE : \$28	\$70	\$ 71
		Completion 9/5/2008			CN: \$403	\$431	
		9/5/2008	Reason(s):	The cost estimate deviated from the actual cost due to	RW Inc: \$0	<i>\$0</i>	
			` ,	higher than expected inspection costs.	RW: \$0	\$0	CN Award Cost + Cont. \$336
					Utilities \$0	\$0	COSI + COIII. \$330
					NonContract \$0	\$0	
					Other:	\$0	
					Budget Transfer:	\$0	

9/29/2009 **MoDOT** Page 19

RSMo.21.795.3.(6)

(Dollars in Thousands)

County	Route	Job Number	Award Date	Description of Improvement / Location	Estimate	Cost to Complete	Percent Difference
Saline	70	212147	12/2007	Bridge rehabilitation 1.1 miles east of Rte. 65. Project involves Bridge A0207.	\$185	\$250	35.14%
				involves Bridge A0207.	PE \$8	\$2	\$ Difference
		0			CE: \$11	\$60	\$ 65
		Completion 12/19/2008			CN: \$166	<i>\$187</i>	
		12/19/2006	Reason(s):	The cost estimate deviated from the actual cost due to	RW Inc: \$0	\$0	
				higher than expected inspection costs and recent	RW: \$0	\$0	CN Award Cost + Cont. \$190
				changes in market prices for project components.	Utilities \$0	\$0	COSI + COIII. \$170
					NonContract \$0	\$0	
					Other:	\$0	
				Budget Transfer:	\$0		
Saline	70	4P2236C	4/2008	Striping on I-70 within Saline County.	\$86	\$69	-19.77%
					PE \$7	\$1	\$ Difference
					CE: \$5	\$1	\$ -17
		Completion			CN: \$74	\$67	*
		1/22/2009	Reason(s):	The cost estimate deviated from the actual cost due to	RW Inc: \$0	\$0	
				competition among contractors and lower than	RW: \$0	\$0	CN Award Cost + Cont. \$70
				expected engineering costs.	Utilities \$0	<i>\$0</i>	COST + COIII. \$70
					NonContract \$0	\$0	
					Other:	\$0	
					Budget Transfer:	\$0	
Sullivan	6	2P0768D	5/2008	Bridge improvements over West Yellow creek 3.0 miles	\$891	\$1,057	18.63%
				west of Route 129. Project involves bridge L0797.	PE \$10	\$102	\$ Difference
					CE: \$57	<i>\$165</i>	\$ 166
		Completion			CN: \$824	\$790	-
		6/5/2009	Reason(s):	The cost estimate deviated from the actual cost due to	RW Inc: \$0	<i>\$0</i>	
			ζ-,	higher than expected engineering costs.	RW: \$0	<i>\$0</i>	CN Award Cost + Cont. \$859
					Utilities \$0	\$0	CUSI + CUIII. \$039
					NonContract \$0	\$0	
					Other:	\$0	
					Budget Transfer:	<i>\$0</i>	

9/29/2009 **MoDOT** Page 20

RSMo.21.795.3.(6)

(Dollars in Thousands)

County	Route	Job Number	Award Date	Description of Improvement / Location	Estimate	Cost to Complete	Percent Difference
Audrain	54	3P0664	5/2008	Improve intersection at Rte. 54 and Rte. 19 north junction.	\$324	\$570	75.93%
				junction.	PE \$31	\$130	\$ Difference
		0			CE: \$19	\$33	\$ 246
		Completion 4/6/2009			CN: \$270	\$379	
		4/6/2009	Reason(s):	The cost estimate deviated from the actual cost due to	RW Inc: \$0	\$9	
				recent changes in market prices for project	RW: \$3	\$19	CN Award Cost + Cont. \$331
				components and redesigns.	Utilities \$0	\$0	COST + COIII. \$551
					NonContract \$1	\$0	
					Other:	\$0	
				Budget Transfer:	\$0		
Audrain	54	3P0687	4/2007	Resurfacing pavement and shoulders from 0.5 mile west of Rte. P to Rte. 79 (2 disconnected sections).	\$858	\$2,982	247.55%
				of Rie. P to Rie. 19 (2 disconnected sections).	PE \$35	\$67	\$ Difference
					CE: \$51	\$179	\$ 2124
		Completion 9/5/2008			CN: \$772	\$2,736	
		9/5/2008	Reason(s):	The cost estimate deviated from the actual cost due to	RW Inc: \$0	\$0	
				additional requirements after estimates were	RW: \$0	\$0	CN Award Cost + Cont. \$2,685
				established and due to conditions deteriorating faster	Utilities \$0	\$0	COSt + COM. \$2,000
				than expected.	NonContract \$0	\$0	
					Other:	\$0	
					Budget Transfer:	\$0	
Audrain	54	3P0727	5/2008	Pavement treatments from Rte. 19 north junction east to 0.5 mile west of Rte. P.	\$2,308	\$3,375	46.23%
				0.5 Time west of file. 1 .	PE \$91	\$70	\$ Difference
					CE: \$142	\$171	\$ 1067
		4/6/2009			CN: \$2,071	\$3,130	
		4/6/2009	Reason(s):	The cost estimate deviated from the actual cost due to	RW Inc: \$1	\$3	
				recent changes in market prices for project	RW: \$2	\$1	CN Award Cost + Cont. \$2,674
				components and higher than expected inspection	Utilities \$0	<i>\$0</i>	
				costs.	NonContract \$1	<i>\$0</i>	
					Other:	\$0	
					Budget Transfer:	\$0	

RSMo.21.795.3.(6)

(Dollars in Thousands)

County	Route	Job Number	Award Date	Description of Improvement / Location	Estimate	Cost to Complete	Percent Difference
Clark	61	3P0722	0/2005	Stream stabilization to protect bridge A4584 5.8 miles west of Rte. 136 at Fox River. 65% funding by Corps of	\$78	\$101	29.49%
				Engineers. Cost shown is MoDOT's share. Joint	PE \$3	\$4	\$ Difference
		0		project with Corps of Engineers. Will be let by Corps.	CE: \$4	<i>\$0</i>	\$ 23
		Completion 9/11/2008			CN: \$60	\$94	
		9/11/2008	Reason(s):	The cost estimate deviated from the actual cost due to	RW Inc: \$1	\$3	
				coordination with outside agencies and unexpected	RW: \$10	\$1	CN Award Cost + Cont. \$61
				change orders.	Utilities \$0	\$0	cost / com. vo
					NonContract \$0	\$0	
					Other:	\$0	
				Budget Transfer:	\$0		
Clark	AA	3S0653	3/2008	Bridge project over Linn Creek 2.9 miles south of Rte. NN. Project involves bridge N0487.	\$379	\$526	38.79%
				NN. Project involves bridge No467.	PE \$100	\$137	\$ Difference
					CE: \$18	\$89	\$ 147
		Completion 4/6/2009			CN: \$261	\$300	
		4/6/2009	Reason(s):	The cost estimate deviated from the actual cost due to	RW Inc: \$0	\$0	
				redesigns and higher than expected inspection costs.	RW: \$0	\$0	CN Award Cost + Cont. \$291
					Utilities \$0	\$0	COSI + COIII. \$271
					NonContract \$0	\$0	
					Other:	\$0	
					Budget Transfer:	\$0	
Knox	156	3S0662	2/2004	Stream stabilization to protect bridge X0905, 2.1 miles east of Macon County line at Salt River. 65% funding by	\$85	\$90	5.88%
				Corps of Engineers. Cost shown is MoDOT's share.	PE \$0	\$9	\$ Difference
				Joint project with Corps of Engineers. Will be let by the	CE: \$0	\$1	\$ 5
		Completion 9/11/2008		Corps.	CN: \$70	\$68	
		7/11/2008	Reason(s):	The project cost to complete was within +/- 10 percent	RW Inc: \$0	\$5	
				of the estimate.	RW: \$15	\$7	CN Award Cost + Cont. \$52
					Utilities \$0	<i>\$0</i>	ουσι τ ουπ. ψ32
					NonContract \$0	<i>\$0</i>	
					Other:	\$0	
					Budget Transfer:	\$0	

RSMo.21.795.3.(6)

(Dollars in Thousands)

County	Route	Job Number	Award Date	Description of Improvement / Location	Estimate	Cost to Complete	Percent Difference
Knox	6	3P0783	2/2008	Pavement treatment from Adair County line east to Rte. 15 south junction.	\$1,481	\$735	-50.37%
				15 South junction.	PE \$7	\$7	\$ Difference
					CE : \$95	\$30	\$ -746
		Completion 4/6/2009			CN: \$1,379	\$672	
		4/6/2009	Reason(s):	The cost estimate deviated from the actual cost due to	RW Inc: \$0	\$0	
				practical design.	RW: \$0	\$0	CN Award Cost + Cont. \$483
					Utilities \$0	\$0	COSI + COIII. \$400
					NonContract \$0	<i>\$26</i>	
					Other:	\$0	
					Budget Transfer:	\$0	
Lewis	61	3P0424B	7/2005	Grading, bridges and paving for four-lane expressway	\$23,836	\$25,885	8.60%
				from Clark County line to Rte. B. 3P0424 incorporated into this project.	PE \$1,301	\$3,977	\$ Difference
					CE: \$1,279	\$1,028	\$ 2049
		Completion			CN: \$18,631	\$18,350	*
		4/6/2009	Reason(s):	The project cost to complete was within +/- 10 percent	RW Inc: \$0	<i>\$128</i>	
			(-)	of the estimate.	RW: \$1,271	\$893	CN Award Cost + Cont.\$18,172
					Utilities \$1,350	\$1,510	COST + COIII.\$10,172
					NonContract \$4	\$0	
					Other:	\$0	
					Budget Transfer:	\$0	
Lewis	61	3P0711	11/2007	Rehabilitate pavement on southbound lanes from 0.8	\$3,768	\$3,541	-6.02%
				mile south of Clark County line south to 1.6 miles south of Rte. C. (4 disconnected sections)	PE \$97	<i>\$95</i>	\$ Difference
				,	CE: \$231	\$141	\$ -227
		Completion			CN: \$3,363	\$3,162	•
		10/21/2008	Reason(s):	The project cost to complete was within +/- 10 percent	RW Inc: \$0	\$0	
			, ,	of the estimate.	RW: \$0	\$0	CN Award Cost + Cont. \$2,764
					Utilities \$0	<i>\$0</i>	CUSI + CUIII. Ψ2,/04
					NonContract \$77	\$142	
					Other:	\$0	
					Budget Transfer:	<i>\$0</i>	

9/29/2009 **MoDOT** Page 23

RSMo.21.795.3.(6)

(Dollars in Thousands)

			(Dollars III Thousands)				
County	Route	Job Number	Award Date	Description of Improvement / Location	Estimate	Cost to Complete	Percent Difference
Lincoln	61	3P0596C	3/2006	Grading, paving and bridge for construction of interchange at Moscow Mills. \$2.428 million	\$16,969	\$21,629	27.46%
				discretionary funds for preliminary engineering and right	PE \$485	<i>\$725</i>	\$ Difference
				of way acquisition. Split from 3P0596.	CE: \$539	<i>\$853</i>	\$ 4660
		4/6/2009			CN: \$7,853	\$11,577	
		4/6/2009	Reason(s):	The cost estimate deviated from the actual cost due to	RW Inc: \$100	<i>\$135</i>	
			. ,	additional requirements after estimates were	RW: \$7,000	\$7,204	CN Award Cost + Cont.\$10,70
			established and higher than expected engineering	Utilities \$990	\$1,136	COST + COIII. \$ 10,704	
				costs.	NonContract \$2	\$0	
					Other:	\$0	
					Budget Transfer:	\$0	
Lincoln	61	3P0753	6/2007	Intersection improvements at Rte. U and Mette Road.	\$526	\$1,058	101.14%
					PE \$10	<i>\$45</i>	\$ Difference
					CE: \$33	\$83	\$ 532
		Completion			CN: \$483	\$930	
		7/21/2008	Reason(s):	The cost estimate deviated from the actual cost due to	RW Inc: \$0	<i>\$0</i>	
			. ,	unexpected change orders and higher than expected	RW: \$0	\$0	CN Award Cost + Cont. \$542
				engineering costs.	Utilities \$0	<i>\$0</i>	COSI + COIII. \$342
					NonContract \$0	\$0	
					Other:	\$0	
					Budget Transfer:	\$0	
Lincoln	79	3P0789	12/2007	Rehabilitate pavement from the Pike County line to 0.9 mile north of Rte. C.	\$1,705	\$1,668	-2.17%
				Time Horti of Ixte. C.	PE \$20	\$29	\$ Difference
		0			CE: \$108	\$103	\$ -37
		1/22/2009			CN: \$1,577	\$1,536	
		1/22/2009	Reason(s):	The project cost to complete was within +/- 10 percent	RW Inc: \$0	\$0	
			. ,	of the estimate.	RW: \$0	\$0	CN Award Cost + Cont. \$1,316
					Utilities \$0	\$0	ουσι γ ουπ. ψ 1,5 10
					NonContract \$0	\$0	
					Other:	\$0	
			Budget Transfer:	\$0			

9/29/2009 **MoDOT** Page 24

RSMo.21.795.3.(6)

(Dollars in Thousands)

County	Route	Job Number	Award Date	Description of Improvement / Location	Estimate	Cost to Complete	Percent Difference
Lincoln	С	3S0765	1/2008	Rehabilitate bridges over Cuivre River and overflow. Project involves bridges A1658 and A1659.	\$1,032	\$818	-20.74%
				Floject involves bridges A 1036 and A 1035.	PE \$57	\$42	\$ Difference
					CE: \$63	\$69	\$ -214
		3/19/2009			CN: \$912	<i>\$707</i>	
		3/19/2009	Reason(s):	The cost estimate deviated from the actual cost due to	RW Inc: \$0	\$0	
				no historical data for estimating (hydro-demolition of	RW: \$0	\$0	CN Award Cost + Cont. \$707
				bridge deck).	Utilities \$0	<i>\$0</i>	COST + COM. 4707
					NonContract \$0	\$0	
					Other:	\$0	
				Budget Transfer:	\$0		
Marion 24	24	3P0731	4/2007	Rehabilitate pavement on northbound lanes from 0.5 mile north of Rte. 6 to 0.3 mile south of Bus. 61 south of	\$3,774	\$3,078	-18.44%
				Palmyra.	PE \$24	\$60	\$ Difference
				,	CE : \$236	\$80	\$ -696
		7/7/2008			CN: \$3,514	\$2,850	
		77772008	Reason(s):	The cost estimate deviated from the actual cost due to	RW Inc: \$0	\$0	
				performing projects in combination, competition among	RW: \$0	\$0	CN Award Cost + Cont. \$2,926
				contractors, and lower than expected inspection costs.	Utilities \$0	\$0	COSt + COM. \$2,720
					NonContract \$0	\$88	
					Other:	\$0	
					Budget Transfer:	\$0	
Marion	36	3P0790	11/2007	Rehabilitate pavement on eastbound and westbound lanes from east of Shinn Lane to Central Avenue in	\$902	\$852	-5.54%
				Hannibal.	PE \$20	\$29	\$ Difference
					CE: \$57	\$37	\$ -50
		3/19/2009			CN: \$825	<i>\$786</i>	
		3/19/2009	Reason(s):	The project cost to complete was within +/- 10 percent	RW Inc: \$0	<i>\$0</i>	l
			, ,	of the estimate.	RW: \$0	<i>\$0</i>	CN Award Cost + Cont. \$776
					Utilities \$0	<i>\$0</i>	COSI + COIII. \$770
					NonContract \$0	\$0	
					Other:	\$0	
					Budget Transfer:	\$0	

9/29/2009 **MoDOT** Page 25

RSMo.21.795.3.(6)

(Dollars in Thousands)

County	Route	Job Number	Award Date	Description of Improvement / Location	Estimate	Cost to Complete	Percent Difference
Marion	61	3P0704	4/2007	Rehabilitate pavement on southbound lanes from 0.9 mile west of Rte. KK south 5.7 miles.	\$2,010	\$1,534	-23.68%
				Time west of Rie. RK South 5.7 Times.	PE \$63	\$34	\$ Difference
		0			CE: \$121	<i>\$28</i>	\$ -476
		7/7/2008			CN: \$1,826	\$1,426	
		77772006	Reason(s):	The cost estimate deviated from the actual cost due to	RW Inc: \$0	\$0	
				performing projects in combination, competition among	RW: \$0	\$0	CN Award Cost + Cont. \$1,319
				contractors, and lower than expected engineering	Utilities \$0	<i>\$0</i>	COST + COM. \$1,017
				costs.	NonContract \$0	\$46	
					Other:	\$0	
				Budget Transfer:	\$0		
Marion	61	3P0730	4/2007	Rehabilitate pavement on the southbound lanes from 0.5 mile north of Rte. 168 to 0.9 mile west of Rte. KK.	\$2,540	\$2,079	-18.15%
				Project involves bridge A0556.	PE \$26	<i>\$105</i>	\$ Difference
				.,	CE: \$161	\$43	\$ -461
		Completion			CN: \$2,353	\$1,898	,
		7/7/2008	Reason(s):	The cost estimate deviated from the actual cost due to	RW Inc: \$0	\$0	
			(,,	performing projects in combination, competition among	RW: \$0	<i>\$0</i>	CN Award Cost + Cont. \$1,896
				contractors, and lower than expected inspection costs.	Utilities \$0	\$0	COST + COIII. \$1,090
					NonContract \$0	\$33	
					Other:	\$0	
					Budget Transfer:	\$0	
Monroe	107	3S0768	10/2006	Demolition of spans 3 and 4 of bridge A3798 over Mark Twain Lake 0.9 mile north of Rte. U.	\$635	\$760	19.69%
				I wain Lake 0.9 mile north of Rte. 0.	PE \$2	<i>\$0</i>	\$ Difference
					CE: \$41	\$140	\$ 125
		Completion 9/11/2008			CN: \$592	\$619	
		9/11/2008	Reason(s):	The cost estimate deviated from the actual cost due to	RW Inc: \$0	<i>\$0</i>	
			, ,	higher than expected inspection costs.	RW: \$0	\$0	CN Award Cost + Cont. \$592
					Utilities \$0	<i>\$0</i>	COSI + COIII. \$372
					NonContract \$0	\$0	
					Other:	\$0	
					Budget Transfer:	\$0	

9/29/2009 **MoDOT** Page 26

RSMo.21.795.3.(6)

(Dollars in Thousands)

0	Route	Job	Award	Description of Improvement / Location	Fatimata	Cost to	Percent
County	Koule	Number	Date	•	Estimate	Complete	Difference
Montgomery	19	3P0584B	8/2005	Replace bridge over the Missouri River at Hermann. TEA-21 High Priority project #96 - \$1.1 million,	\$35,276	\$33,901	-3.90%
				#1644 - \$5 million. Project involves bridge K-226. Split	PE \$1,012	<i>\$76</i>	\$ Difference
		0		from 3P0584. Omnibus Appropriations Act - FY 03 - \$2	CE: \$2,199	\$1,260	\$ -1375
		Completion 7/7/2008		million, FY 04 - \$6 million.	CN: \$32,039	\$32,495	
		77772008	Reason(s):	The project cost to complete was within +/- 10 percent	RW Inc: \$0	\$4	
			. ,	of the estimate.	RW: \$25	\$7	CN Award Cost + Cont.\$33,445
					Utilities \$0	\$60	COSI + COIII. \$00,440
					NonContract \$1	\$0	
					Other:	\$0	
					Budget Transfer:	\$0	
Montgomery	19	3P0584C	10/2007	Demolition of existing bridge over the Missouri River at	\$1,773	\$1,556	-12.24%
				Hermann. Project involves bridge K0226.	PE \$25	\$37	\$ Difference
					CE: \$112	<i>\$205</i>	\$ -217
		Completion			CN: \$1,635	\$1,313	*
		5/6/2009	Reason(s):	The cost estimate deviated from the actual cost due to	RW Inc: \$0	\$0	
			(1)	competition among contractors.	RW: \$0	<i>\$0</i>	CN Award Cost + Cont. \$1,316
					Utilities \$0	\$0	COST + COIII. \$1,510
					NonContract \$1	\$0	
					Other:	\$0	
					Budget Transfer:	\$0	
Montgomery	70	4P2236F	4/2008	Striping at various locations on I-70 in Montgomery and Warren Counties.	\$249	\$171	-31.33%
				wanen counties.	PE \$0	\$0	\$ Difference
					CE: \$16	\$3	\$ -78
		Completion 1/22/2009			CN: \$233	<i>\$168</i>	
		1/22/2009	Reason(s):	The cost estimate deviated from the actual cost due to	RW Inc: \$0	<i>\$0</i>	
			. ,	performing projects in combination.	RW: \$0	<i>\$0</i>	CN Award Cost + Cont. \$167
					Utilities \$0	<i>\$0</i>	COSI + COIII. \$107
					NonContract \$0	<i>\$0</i>	
					Other:	\$0	
					Budget Transfer:	\$0	

RSMo.21.795.3.(6)

(Dollars in Thousands)

County	Route	Job Number	Award Date	Description of Improvement / Location	Estimate	Cost to Complete	Percent Difference
Montgomery	N	3S0490	7/2008	Replace bridges over Slough and Branch Loutre River with a box culvert 3 miles east of I-70. Project involves	\$305	\$400	31.15%
				bridges H0214 and H0234R.	PE \$98	\$147	\$ Difference
		Campletian			CE: \$13	<i>\$32</i>	\$ 95
		3/19/2009			CN: \$192	\$214	
		3/19/2009	Reason(s):	The cost estimate deviated from the actual cost due to	RW Inc: \$0	\$6	
				higher than expected engineering and right of way	RW: \$1	\$2	CN Award Cost + Cont. \$219
				costs.	Utilities \$0	<i>\$0</i>	COSI / COM. \$217
					NonContract \$1	<i>\$0</i>	
					Other:	\$0	
					Budget Transfer:	\$0	
Pike	54	3P0733	5/2008	Pavement (optional overlay) treatments from 0.1 mile	\$1,801	\$2,095	16.32%
			east of Rte. 154 to 0.1 mile east of Rte. U (2 disconnected sections).	PE \$70	<i>\$55</i>	\$ Difference	
				,	CE: \$111	\$97	\$ 294
		Completion 4/6/2009			CN: \$1,619	\$1,944	*
			Reason(s):	The cost estimate deviated from the actual cost due to	RW Inc: \$0	\$0	
			(,,	asphalt cement price adjustment during construction.	RW: \$0	<i>\$0</i>	CN Award Cost + Cont. \$1,670
					Utilities \$0	<i>\$0</i>	COST + COIII. \$1,070
					NonContract \$1	\$0	
					Other:	<i>\$0</i>	
					Budget Transfer:	\$0	
Pike	61	3P0501	3/2007	Grading, paving and replace bridge over Spencer Creek 0.1 mile north of Pike County. Project involves bridge	\$2,354	\$2,099	-10.83%
				G0923R.	PE \$218	\$186	\$ Difference
					CE: \$137	\$120	\$ -255
		Completion 10/21/2008			CN: \$1,998	\$1,793	·
		10/21/2008	Reason(s):	The cost estimate deviated from the actual cost due to	RW Inc: \$0	\$0	
				no historical data for estimating (NU girders for the	RW: \$0	\$0	CN Award Cost + Cont. \$1,828
				bridge).	Utilities \$0	\$0	CO31 + CO111. Ψ1,020
					NonContract \$1	\$0	
					Other:	\$0	
					Budget Transfer:	\$0	

9/29/2009 **MoDOT** Page 28

RSMo.21.795.3.(6)

(Dollars in Thousands)

County	Route	Job Number	Award Date	Description of Improvement / Location	Estimate	Cost to Complete	Percent Difference
Pike	61	3P0742	4/2008	Improve roadway on northbound lanes 0.2 mile north of Rte. NN.	\$509	\$557	9.43%
				Rie. NN.	PE \$25	\$81	\$ Difference
					CE: \$31	\$30	\$ 48
		Completion 1/22/2009			CN: \$453	\$446	
		1/22/2009	Reason(s):	The project cost to complete was within +/- 10 percent	RW Inc: \$0	\$0	
				of the estimate.	RW: \$0	\$0	CN Award Cost + Cont. \$415
					Utilities \$0	\$0	COSI + COIII. \$415
					NonContract \$0	\$0	
					Other:	\$0	
					Budget Transfer:	\$0	
Pike	79	3P2157	5/2008	Slide correction 0.5 mile south of Rte. TT.	\$285	\$413	44.91%
					PE \$10	\$50	\$ Difference
					CE: \$14	\$47	\$ 128
		Completion			CN: \$205	\$311	
		12/5/2008	Reason(s):	The cost estimate deviated from the actual cost due to	RW Inc: \$1	\$1	
			` ,	no historical data for estimating (welded wire form	RW: \$5	\$4	CN Award Cost + Cont. \$233
				baskets).	Utilities \$0	\$0	COSI + COIII. \$255
					NonContract \$50	\$0	
					Other:	\$0	
					Budget Transfer:	\$0	
Shelby	15	3P0510	4/2008	Replace bridge over Messner Creek 0.7 mile south of Rte. M. Project involves bridge H589R.	\$441	\$460	4.31%
				Kte. W. Froject involves bridge 11369K.	PE \$46	\$110	\$ Difference
					CE : \$25	\$51	\$ 19
		Completion 1/22/2009			CN: \$365	\$293	·
		1/22/2009	Reason(s):	The project cost to complete was within +/- 10 percent	RW Inc: \$1	\$1	
			` ,	of the estimate.	RW: \$4	\$5	CN Award Cost + Cont. \$306
					Utilities \$0	<i>\$0</i>	υσι + υσιι. φουσ
					NonContract \$0	\$0	
					Other:	\$0	
					Budget Transfer:	\$0	

9/29/2009 **MoDOT** Page 29

RSMo.21.795.3.(6)

(Dollars in Thousands)

County	Route	Job Number	Award Date	Description of Improvement / Location	Estimate	Cost to Complete	Percent Difference
Warren	47	3P0708	11/2007	Rehabilitate pavement from Lincoln County line south to 0.2 mile north of I-70.	\$673	\$651	-3.27%
				0.2 Time notifi of 1-70.	PE \$40	\$38	\$ Difference
					CE : \$41	<i>\$55</i>	\$ -22
		Completion 12/5/2008			CN: \$592	<i>\$558</i>	
		12/3/2006	Reason(s):	The project cost to complete was within +/- 10 percent	RW Inc: \$0	\$0	
				of the estimate.	RW: \$0	\$0	CN Award Cost + Cont. \$537
					Utilities \$0	\$0	COSI + COM. 4007
					NonContract \$0	\$0	
					Other:	\$0	
					Budget Transfer:	\$0	
Cass	291	4P1811	1/2008	Pavement and shoulder treatments from the north leg of	\$2,206	\$1,968	-10.79%
		Completion 1/7/2009		Rte. 58 to Crestwood Drive in Harrisonville.	PE \$55	\$14	\$ Difference
					CE: \$138	<i>\$238</i>	\$ -238
					CN: \$2,012	\$1,716	
			Reason(s):	The cost estimate deviated from the actual cost due to	RW Inc: \$0	\$0	
			` ,	practical design after the project was programmed and	RW: \$0	\$0	CN Award Cost + Cont. \$1,657
				lower than expected design cost.	Utilities \$0	<i>\$0</i>	COST + COIII. \$1,007
					NonContract \$1	\$0	
					Other:	\$0	
					Budget Transfer:	\$0	
Cass	291	4P1986	3/2008	Island repair at various locations on Rte. 291 and Rte. 2 in Harrisonville. Project also includes enlarging the	\$210	\$229	9.05%
				turning radius at the intersection of Rte. 2 and	PE \$2	\$9	\$ Difference
				Independence Street.	CE: \$13	\$29	\$ 19
		Completion			CN: \$195	\$191	
		10/21/2008	Reason(s):	The project cost to complete was within +/- 10 percent	RW Inc: \$0	\$0	
			ν-,	of the estimate.	RW: \$0	\$0	CN Award Cost + Cont. \$180
					Utilities \$0	\$0	CUSI + CUIII. \$100
					NonContract \$0	\$0	
					Other:	\$0	
					Budget Transfer:	\$0	

RSMo.21.795.3.(6)

(Dollars in Thousands)

County	Route	Job Number	Award Date	Description of Improvement / Location	Estimate	Cost to Complete	Percent Difference
Cass	7	4P1929	2/2008	Various pavement and shoulder treatments from Rte. Z near Garden City to the Henry County line.	\$2,822	\$2,061	-26.97%
				Hear Garden City to the Herity County line.	PE \$52	\$33	\$ Difference
					CE: \$178	<i>\$78</i>	\$ -761
		Completion 3/4/2009			CN: \$2,591	\$1,950	
		3/4/2009	Reason(s):	The cost estimate deviated from the actual cost due to	RW Inc: \$0	\$0	
				practical design after the project was programmed and	RW: \$0	\$0	CN Award Cost + Cont. \$1,720
				lower than expected engineering cost.	Utilities \$0	\$0	0031 7 00111. \$17,120
					NonContract \$1	\$0	
					Other:	\$0	
					Budget Transfer:	\$0	
Cass	7	4S1704	5/2007	Addition of two-way left turn lane, sidewalks, closed	\$1,629	\$1,953	19.89%
				drainage system, and curb and gutter from 163rd Street to Rte. VV in Pleasant Hill. This project is being funded	PE \$100	<i>\$182</i>	\$ Difference
				by Mid America Regional Council STP funds, MoDOT,	CE: \$90	<i>\$154</i>	\$ 324
		Completion		and by the City of Pleasant Hill.	CN: \$1,305	\$1,338	*
		10/21/2008	Reason(s):	The cost estimate deviated from the actual cost due to	RW Inc: \$33	\$28	
			(-,	higher than expected right of way costs, higher than	RW: \$100	\$184	CN Award Cost + Cont. \$1,321
				expected utility costs, and higher than expected	Utilities \$0	\$68	COSI + COIII. \$1,321
				engineering costs.	NonContract \$1	<i>\$0</i>	
					Other:	\$0	
					Budget Transfer:	\$0	
Cass	7	4S1705	5/2007	Addition of two-way left turn lane, sidewalks, curb &	\$1,414	\$1,423	0.64%
				gutter, and a closed drainage system from Cedar Street to Richland Street in Pleasant Hill. This project is being	PE \$85	<i>\$157</i>	\$ Difference
				funded by Mid America Regional Council STP funds,	CE : \$83	\$116	\$ 9
		Completion 10/21/2008		MoDOT, and by the City of Pleasant Hi	CN: \$1,208	\$1,121	
		10/21/2008	Reason(s):	The project cost to complete was within +/- 10 percent	RW Inc: \$18	\$16	
			, ,	of the estimate.	RW: \$20	<i>\$13</i>	CN Award Cost + Cont. \$1,123
					Utilities \$0	<i>\$0</i>	CUSI + CUIII. φ1,123
					NonContract \$0	\$0	
					Other:	\$0	
					Budget Transfer:	\$0	

RSMo.21.795.3.(6)

(Dollars in Thousands)

County	Route	Job Number	Award Date	Description of Improvement / Location	Estimate	Cost to Complete	Percent Difference
Cass	VV	4S1706	5/2007	Construct a roundabout at intersection of Lexington Road in Pleasant Hill. This project is being funded by	\$1,008	\$1,212	20.24%
				Mid America Regional Council STP funds, MoDOT, and	PE \$113	\$146	\$ Difference
				by the City of Pleasant Hill.	CE : \$54	\$93	\$ 204
		Completion 10/21/2008			CN: \$789	\$817	
		10/21/2006	Reason(s):	The cost estimate deviated from the actual cost due to	RW Inc: \$21	\$16	
			. ,	higher than expected utility, right of way, and	RW: \$10	\$28	CN Award Cost + Cont. \$822
				engineering costs.	Utilities \$20	<i>\$112</i>	COSI + COIII. \$022
					NonContract \$1	\$0	
					Other:	\$0	
					Budget Transfer:	\$0	
Clay	1	4S1843	9/2007	Pavement and shoulder treatments from I-35 to Rte.	\$291	\$356	22.34%
				210 in the City of Kansas City.	PE \$5	\$11	\$ Difference
		0	on		CE : \$18	<i>\$36</i>	\$ 65
		Completion 4/20/2009			CN: \$268	\$309	
			Reason(s):	The cost estimate deviated from the actual cost due to	RW Inc: \$0	\$0	
			. ,	unexpected change orders and higher than expected	RW: \$0	\$0	CN Award Cost + Cont. \$244
				engineering costs.	Utilities \$0	\$0	COST + COIII. \$244
					NonContract \$0	\$0	
					Other:	\$0	
					Budget Transfer:	\$0	
Clay	1	4S1955	2/2008	Pavement treatments from Rte. 152 to 64th Street in the City of Gladstone.	\$636	\$576	-9.43%
				Oity of Gladstoffe.	PE \$11	\$17	\$ Difference
					CE : \$40	\$33	\$ -60
		Completion 5/6/2009			CN: \$585	<i>\$526</i>	
		3/0/2009	Reason(s):	The project cost to complete was within +/- 10 percent	RW Inc: \$0	\$0	
				of the estimate.	RW: \$0	\$0	CN Award Cost + Cont. \$498
					Utilities \$0	<i>\$0</i>	COSI + COΠΙ. Ψ+70
					NonContract \$0	\$0	
					Other:	\$0	
					Budget Transfer:	\$0	

RSMo.21.795.3.(6)

(Dollars in Thousands)

County	Route	Job Number	Award Date	Description of Improvement / Location	Estimate	Cost to Complete	Percent Difference
Clay	10	4S1984	11/2007	Pavement treatments on Jesse James Road from Rte. 10 to Rte. 69 in the City of Excelsior Springs.	\$183	\$159	-13.11%
				To to rite. 09 in the City of Excelsion Springs.	PE \$3	<i>\$5</i>	\$ Difference
		0			CE : \$12	<i>\$15</i>	\$ -24
		2/19/2009			CN: \$168	<i>\$138</i>	
		2/19/2009	Reason(s):	The cost estimate deviated from the actual cost due to	RW Inc: \$0	\$0	
			` ,	practical design after the project was programmed.	RW: \$0	\$0	CN Award Cost + Cont. \$113
					Utilities \$0	\$0	COSI + COIII. \$113
					NonContract \$0	\$0	
					Other:	\$0	
					Budget Transfer:	\$0	
Clay	152	4S1952	2/2008	Pavement treatments from Rte. 1 to I-35 in the City of Kansas City.	\$2,234	\$1,760	-21.22%
				ransas City.	PE \$11	\$16	\$ Difference
					CE : \$143	<i>\$95</i>	\$ -474
		Completion			CN: \$2,080	\$1,649	
		5/6/2009	Reason(s):	The cost estimate deviated from the actual cost due to	RW Inc: \$0	<i>\$0</i>	
			()	practical design after the project was programmed and	RW: \$0	<i>\$0</i>	CN Award Cost + Cont. \$1,736
				lower than expected inspections costs.	Utilities \$0	\$0	COST + COIII. \$1,730
					NonContract \$0	\$0	
					Other:	\$0	
					Budget Transfer:	\$0	
Clay	169	4P1807	4/2007	1 3/4" Resurfacing from the Clinton County line to Route 169 spur.	\$688	\$683	-0.73%
				100 Spur.	PE \$20	<i>\$25</i>	\$ Difference
		0			CE : \$43	\$29	\$ -5
		3/19/2009			CN: \$625	\$629	
		3/17/2009	Reason(s):	The project cost to complete was within +/- 10 percent	RW Inc: \$0	<i>\$0</i>	
			, ,	of the estimate.	RW: \$0	\$0	CN Award Cost + Cont. \$454
					Utilities \$0	<i>\$0</i>	COSI + COIII. \$434
					NonContract \$0	\$0	
					Other:	\$0	
					Budget Transfer:	\$0	

RSMo.21.795.3.(6)

(Dollars in Thousands)

County	Route	Job Number	Award Date	Description of Improvement / Location	Estimate	Cost to Complete	Percent Difference
Clay	169	4S2224	7/2008	Navigation lighting access enhancements on the Broadway Bridge in Kansas City. Project involves bridge	\$116	\$201	73.28%
				A4649.	PE \$7	\$21	\$ Difference
		0			CE : \$7	\$2	\$ 85
		3/19/2009			CN: \$102	\$178	
		3/19/2009	Reason(s):	The cost estimate deviated from the actual cost due to	RW Inc: \$0	\$0	
				additional requirements after estimates were	RW: \$0	\$0	CN Award Cost + Cont. \$171
				established.	Utilities \$0	\$0	cost / com. \$177
					NonContract \$0	\$0	
				Other:	\$0		
					Budget Transfer:	\$0	
Clay	33	4S1825	4/2007	1 3/4" resurfacing from 19th Street to Rte. 69.	\$991	\$416	-58.02%
					PE \$27	\$6	\$ Difference
					CE: \$62	\$30	\$ -575
		Completion 3/19/2009			CN: \$902	\$380	
			Reason(s):	The cost estimate deviated from the actual cost due to	RW Inc: \$0	<i>\$0</i>	
			(1)	practical design after the project was programmed and	RW: \$0	<i>\$0</i>	CN Award Cost + Cont. \$741
				lower than expected engineering costs.	Utilities \$0	\$0	COST + COIII. \$741
					NonContract \$0	\$0	
					Other:	\$0	
					Budget Transfer:	\$0	
Clay	435	411331	6/2007	Resurfacing of pavement and shoulders from Platte County line to 108th Street.	\$6,268	\$7,160	14.23%
				County line to 100th Street.	PE \$276	\$93	\$ Difference
					CE : \$385	<i>\$275</i>	\$ 892
		Completion 5/6/2009			CN: \$5,607	\$6,792	·
		3/0/2009	Reason(s):	The cost estimate deviated from the actual cost due to	RW Inc: \$0	\$0	
			` ,	unexpected change orders.	RW: \$0	\$0	CN Award Cost + Cont. \$5,707
				-	Utilities \$0	<i>\$0</i>	COSI + COIII. \$5,707
					NonContract \$0	\$0	
					Other:	\$0	
					Budget Transfer:	\$0	

9/29/2009 **MoDOT** Page 34

RSMo.21.795.3.(6)

(Dollars in Thousands)

County	Route	Job Number	Award Date	Description of Improvement / Location	Estimate	Cost to Complete	Percent Difference
Clay	435	411332	6/2007	Resurfacing of pavement and shoulders from 108th Street to Rte. 69.	\$8,872	\$6,046	-31.85%
				Street to Rie. 09.	PE \$369	\$93	\$ Difference
		Campletian			CE : \$546	\$212	\$ -2826
		Completion 5/6/2009			CN: \$7,957	\$5,741	
		5/0/2009	Reason(s):	The cost estimate deviated from the actual cost due to	RW Inc: \$0	\$0	
				practical design after the project was programmed and	RW: \$0	\$0	CN Award Cost + Cont. \$5,701
				lower than expected engineering costs.	Utilities \$0	\$0	COSt + COM: \$0,707
					NonContract \$0	\$0	
					Other:	\$0	
					Budget Transfer:	\$0	
Clay	92	4P1795	4/2007	Various pavement and shoulder treatments from I-35 to Rte. 69.	\$836	\$1,239	48.21%
				Ne. 03.	PE \$15	\$0	\$ Difference
					CE : \$53	<i>\$105</i>	\$ 403
		3/19/2009			CN: \$768	\$1,134	
		3/19/2009	Reason(s):	The cost estimate deviated from the actual cost due to	RW Inc: \$0	\$0	
			. ,	additional requirements after estimates were	RW: \$0	\$0	CN Award Cost + Cont. \$955
				established, unexpected change orders, and higher	Utilities \$0	\$0	COST + COIN. 4755
				than expected inspections costs.	NonContract \$0	\$0	
					Other:	\$0	
					Budget Transfer:	\$0	
Henry	13	4P1810	2/2008	Pavement and shoulder treatments from Rte. 18 to the St. Clair County line.	\$2,391	\$1,518	-36.51%
				St. Glair County line.	PE \$44	\$16	\$ Difference
		0			CE: \$151	\$110	\$ -873
		Completion 3/4/2009			CN: \$2,195	\$1,392	
		3/4/2009	Reason(s):	The cost estimate deviated from the actual cost due to	RW Inc: \$0	\$0	
				practical design after the project was programmed and	RW: \$0	\$0	CN Award Cost + Cont. \$1,298
				lower than expected engineering costs.	Utilities \$0	\$0	0031 + 00m. \$1/270
					NonContract \$1	<i>\$0</i>	
					Other:	\$0	
					Budget Transfer:	\$0	

9/29/2009 **MoDOT** Page 35

RSMo.21.795.3.(6)

(Dollars in Thousands)

County	Route	Job Number	Award Date	Description of Improvement / Location	Estimate	Cost to Complete	Percent Difference
Henry	7	4P1934	2/2008	Pavement treatments from the Cass County line to Rte. 13 in Clinton.	\$8,067	\$5,110	-36.66%
				13 III Gillilott.	PE \$123	\$33	\$ Difference
		0			CE : \$510	\$216	\$ -2957
		Completion 3/4/2009			CN: \$7,433	\$4,861	
		3/4/2009	Reason(s):	The cost estimate deviated from the actual cost due to	RW Inc: \$0	\$0	
			. ,	practical design after the project was programmed and	RW: \$0	\$0	CN Award Cost + Cont. \$4,686
				lower than expected engineering costs.	Utilities \$0	<i>\$0</i>	CO31 + COπ. ψ+,000
					NonContract \$1	\$0	
					Other:	\$0	
					Budget Transfer:	\$0	
Jackson	291	4P1998	9/2007	Install video detection at various locations.	\$214	\$236	10.28%
					PE \$4	\$0	\$ Difference
					CE: \$13	\$18	\$ 22
		Completion 9/5/2008			CN: \$196	\$218	
		9/3/2006	Reason(s):	The cost estimate deviated from the actual cost due to	RW Inc: \$0	\$0	
			. ,	unexpected change orders.	RW: \$0	\$0	CN Award Cost + Cont. \$180
					Utilities \$0	\$0	COST + COIII. \$100
					NonContract \$1	\$0	
					Other:	\$0	
					Budget Transfer:	\$0	
Jackson	7	4S1779	5/2007	Install signals at Rte. 150.	\$313	\$418	33.55%
					PE \$38	<i>\$53</i>	\$ Difference
					CE : \$18	\$4	\$ 105
		Completion 10/21/2008			CN: \$257	\$361	
		10/21/2008	Reason(s):	The cost estimate deviated from the actual cost due to	RW Inc: \$0	\$0	
			. ,	additional requirements after estimates were	RW: \$0	\$0	CN Award Cost + Cont. \$359
				established and due to higher than expected design	Utilities \$0	<i>\$0</i>	COSI + COIII. #337
				cost.	NonContract \$0	\$0	
					Other:	\$0	
					Budget Transfer:	\$0	

9/29/2009 **MoDOT** Page 36

RSMo.21.795.3.(6)

(Dollars in Thousands)

County	Route	Job Number	Award Date	Description of Improvement / Location	Estimate	Cost to Complete	Percent Difference
Jackson	70	412031	9/2007	Safety enhancements on Woods Chapel Road in the City of Blue Springs.	\$141	\$178	26.24%
				Only of blue opinings.	PE \$4	\$3	\$ Difference
		Campletian			CE: \$9	\$42	\$ 37
		Completion 9/5/2008			CN: \$128	\$133	
		9/3/2008	Reason(s):	The cost estimate deviated from the actual cost due to	RW Inc: \$0	\$0	
				higher than expected inspection costs.	RW: \$0	\$0	CN Award Cost + Cont. \$134
					Utilities \$0	\$0	0031 / 00/11. 4.07
					NonContract \$0	\$0	
					Other:	\$0	
					Budget Transfer:	\$0	
Jackson	70	412210	6/2008	Interchange improvements westbound at Woods Chapel	\$262	\$429	63.74%
				Road in Blue Springs. Project to be paid for by the City of Blue Springs.	PE \$0	\$0	\$ Difference
					CE: \$17	\$62	\$ 167
		Completion 3/19/2009			CN: \$245	\$367	*
			Reason(s):	The cost estimate deviated from the actual cost due to	RW Inc: \$0	\$0	
			(1)	additional requirements after estimates were	RW: \$0	<i>\$0</i>	CN Award Cost + Cont. \$386
				established and higher than expected inspection costs.	Utilities \$0	<i>\$0</i>	COST + COIII. \$300
					NonContract \$0	\$0	
					Other:	\$0	
					Budget Transfer:	\$0	
Jackson	70	4P1851	3/2008	Preventive maintenance on the eastbound and	\$2,342	\$1,414	-39.62%
				westbound Lewis and Clark Bridges. Project involves bridges A5658 and A0507.	PE \$205	<i>\$45</i>	\$ Difference
					CE: \$137	\$149	\$ -928
		Completion			CN: \$2,000	\$1,219	
		3/19/2009	Reason(s):	The cost estimate deviated from the actual cost due to	RW Inc: \$0	\$0	
			` ,	practical design after the project was programmed and	RW: \$0	\$0	CN Award Cost + Cont. \$1,217
				lower than expected design cost.	Utilities \$0	<i>\$0</i>	CUSI + CUIII. Ψ1,217
					NonContract \$0	\$0	
					Other:	\$0	
					Budget Transfer:	\$0	

9/29/2009 **MoDOT** Page 37

RSMo.21.795.3.(6)

(Dollars in Thousands)

County	Route	Job Number	Award Date	Description of Improvement / Location	Estimate	Cost to Complete	Percent Difference
Jackson	AA	4S1775	0/2006	Payment as part of agreement to City of Grain Valley to take ownership of Route AA from station 612+00 to	\$96	\$90	-6.25%
				station 716+60 at Main Street.	PE \$0	<i>\$0</i>	\$ Difference
		Cammiatian			CE : \$6	\$0	\$ -6
		9/23/2008			CN: \$90	\$90	
		7/23/2000	Reason(s):	The project cost to complete was within +/- 10 percent	RW Inc: \$0	\$0	24.4
				of the estimate.	RW: \$0	\$0	CN Award Cost + Cont. \$90
					Utilities \$0	<i>\$0</i>	0031 / 00/H. 470
					NonContract \$0	<i>\$0</i>	
					Other:	\$0	
					Budget Transfer:	\$0	
Jackson	Various	4P1850	9/2007	Install video detection at various locations in the urban	\$213	\$117	-45.07%
				area.	PE \$3	\$4	\$ Difference
					CE: \$13	\$11	\$ -96
		Completion 9/5/2008			CN: \$196	\$102	
			Reason(s):	The cost estimate deviated from the actual cost due to	RW Inc: \$0	<i>\$0</i>	
			()	practical design after the project was programmed and	RW: \$0	\$0	CN Award Cost + Cont. \$138
				unexpected change orders.	Utilities \$0	<i>\$0</i>	COST + COIII. \$130
					NonContract \$1	\$0	
					Other:	<i>\$0</i>	
					Budget Transfer:	\$0	
Johnson	13	4P1796	3/2007	Resurfacing pavement and shoulders from DD in	\$3,240	\$4,414	36.23%
				Johnson County to 3 miles south of Rte. N in Henry County. Project in required combination with 4P1797.	PE \$78	\$51	\$ Difference
					CE: \$203	<i>\$262</i>	\$ 1174
		Completion			CN: \$2,959	\$4,101	
		8/21/2008	Reason(s):	The cost estimate deviated from the actual cost due to	RW Inc: \$0	\$0	
				unexpected change orders.	RW: \$0	<i>\$0</i>	CN Award Cost + Cont. \$2,980
					Utilities \$0	<i>\$0</i>	CUSt + CUIII. Ψ2,700
					NonContract \$0	\$0	
					Other:	\$0	
					Budget Transfer:	\$0	

9/29/2009 **MoDOT** Page 38

RSMo.21.795.3.(6)

(Dollars in Thousands)

County	Route	Job Number	Award Date	Description of Improvement / Location	Estimate	Cost to Complete	Percent Difference
Johnson	13	4P1797	3/2007	Resurfacing pavement and shoulders from Rte. E to 0.25 mile south of County Road 400. Project in required	\$650	\$706	8.62%
				combination with 4P1796.	PE \$12	<i>\$15</i>	\$ Difference
		0			CE: \$41	\$48	\$ 56
		Completion 8/21/2008			CN: \$597	\$642	
		6/21/2006	Reason(s):	The project cost to complete was within +/- 10 percent	RW Inc: \$0	\$0	
				of the estimate.	RW: \$0	\$0	CN Award Cost + Cont. \$543
					Utilities \$0	\$0	C031 / C0111. 40 10
					NonContract \$0	\$0	
					Other:	\$0	
					Budget Transfer:	\$0	
Johnson	13	4P2019	1/2008	Pavement and shoulder treatments from Rte. YY to Rte.	\$1,222	\$881	-27.91%
				E north of Warrensburg.	PE \$2	\$14	\$ Difference
					CE: \$78	<i>\$57</i>	\$ -341
		Completion			CN: \$1,142	\$810	•
		9/18/2008	Reason(s):	The cost estimate deviated from the actual cost due to	RW Inc: \$0	<i>\$0</i>	
			(-)	practical design after the project was programmed.	RW: \$0	<i>\$0</i>	CN Award Cost + Cont. \$841
					Utilities \$0	<i>\$0</i>	COSI + COIII. \$041
					NonContract \$0	\$0	
					Other:	\$0	
					Budget Transfer:	\$0	
Johnson	50	4P1630	4/2006	Rehabilitate roadway and bridge from Rte. HH to Rte.	\$7,728	\$12,477	61.45%
				FF (Pettis County line). Project involves bridges L-901, A-4193, L-801, L-899 and A-2090.	PE \$228	\$206	\$ Difference
				, ,	CE: \$482	<i>\$968</i>	\$ 4749
		Completion			CN: \$7,018	\$11,302	
		8/21/2008	Reason(s):	The cost estimate deviated from the actual cost due to	RW Inc: \$0	\$0	
			, ,	additional requirements after estimates were	RW: \$0	\$0	CN Award Cost + Cont.\$10,238
				established, unexpected change orders, and higher	Utilities \$0	<i>\$0</i>	CUSI + CUIII.#10,230
				than expected inspection costs.	NonContract \$0	\$0	
					Other:	\$0	
					Budget Transfer:	\$0	

RSMo.21.795.3.(6)

(Dollars in Thousands)

County	Route	Job Number	Award Date	Description of Improvement / Location	Estimate	Cost to Complete	Percent Difference
Lafayette	13	4L0700B	11/2007	Pavement treatments from Rte. 20 north to Rte. 13 (North of Higginsville City Limits).	\$102	\$116	13.73%
				(Notifi of Fliggins ville City Littles).	PE \$2	\$3	\$ Difference
		Commission			CE : \$6	\$9	\$ 14
		Completion 8/6/2008			CN: \$94	\$104	
		6/0/2006	Reason(s):	The cost estimate deviated from the actual cost due to	RW Inc: \$0	\$0	
				unexpected change orders, higher than expected	RW: \$0	\$0	CN Award Cost + Cont. \$101
				engineering costs, and recent changes in market	Utilities \$0	\$0	COSI + COIII. \$101
				prices for project components.	NonContract \$0	\$0	
					Other:	\$0	
					Budget Transfer:	\$0	
Lafayette	13	4P1932	1/2008	Pavement and shoulder treatments from I-70 to Rte. YY.	\$830	\$1,042	25.54%
				11.	PE \$5	\$21	\$ Difference
					CE: \$53	\$71	\$ 212
		Completion			CN: \$772	\$951	
		9/18/2008	Reason(s):	The cost estimate deviated from the actual cost due to	RW Inc: \$0	<i>\$0</i>	
			, ,	additional requirements after estimates were	RW: \$0	<i>\$0</i>	CN Award Cost + Cont. \$836
				established, unexpected change orders, and higher	Utilities \$0	<i>\$0</i>	COST + COIII. \$030
				than expected engineering costs.	NonContract \$0	<i>\$0</i>	
					Other:	\$0	
					Budget Transfer:	\$0	
Lafayette	224	4L0800B	11/2007	Pavement treatment from Rte. 24 to Route 13 near the	\$1,290	\$859	-33.41%
				City of Lexington.	PE \$23	<i>\$15</i>	\$ Difference
					CE: \$81	\$35	\$ -431
		Completion			CN: \$1,186	\$809	*
		2/19/2009	Reason(s):	The cost estimate deviated from the actual cost due to	RW Inc: \$0	\$0	
			, (-).	practical design after the project was programmed.	RW: \$0	\$0	CN Award Cost + Cont. \$792
					Utilities \$0	\$0	CUSI + CUIII. \$792
					NonContract \$0	\$0	
					Other:	\$0	
					Budget Transfer:	\$0	

9/29/2009 **MoDOT** Page 40

RSMo.21.795.3.(6)

(Dollars in Thousands)

County	Route	Job Number	Award Date	Description of Improvement / Location	Estimate	Cost to Complete	Percent Difference
Lafayette	24	4P2020	6/2008	Pavement treatments from Rte. 13 to Rte. 65 between the cities of Lexington and Waverly.	\$6,946	\$5,953	-14.30%
				the cities of Lexington and waverry.	PE \$10	\$7	\$ Difference
					CE : \$445	\$241	\$ -993
		Completion 5/6/2009			CN: \$6,491	<i>\$5,706</i>	
		5/6/2009	Reason(s):	The cost estimate deviated from the actual cost due to	RW Inc: \$0	\$0	
				practical design after the project was programmed and	RW: \$0	\$0	CN Award Cost + Cont. \$4,792
				lower than expected inspection costs.	Utilities \$0	<i>\$0</i>	CO31 + COπ. ψ+,772
					NonContract \$0	\$0	
					Other:	\$0	
					Budget Transfer:	\$0	
Lafayette	70	411976	7/2008	Thin pavement treatment from Rte. 13 to Saline County line.	\$3,773	\$3,805	0.85%
				iirie.	PE \$47	\$38	\$ Difference
					CE : \$239	<i>\$142</i>	\$ 32
		2/19/2009			CN: \$3,487	\$3,625	-
		2/19/2009	Reason(s):	The project cost to complete was within +/- 10 percent	RW Inc: \$0	\$0	
				of the estimate.	RW: \$0	\$0	CN Award Cost + Cont. \$3,517
					Utilities \$0	<i>\$0</i>	COST + COM. \$5,517
					NonContract \$0	\$0	
					Other:	\$0	
					Budget Transfer:	\$0	
Lafayette	70	412004	12/2007	Pavement repair from west of the Sni A Bar bridge east 0.2 miles near Odessa.	\$379	\$475	25.33%
				0.2 Illies fieal Odessa.	PE \$10	\$8	\$ Difference
					CE: \$24	<i>\$142</i>	\$ 96
		Completion 9/18/2008			CN: \$344	\$324	
		7/10/2008	Reason(s):	The cost estimate deviated from the actual cost due to	RW Inc: \$0	\$0	
				higher than expected inspection costs.	RW: \$0	\$0	CN Award Cost + Cont. \$356
					Utilities \$0	<i>\$0</i>	COSI + COIII. \$550
					NonContract \$1	<i>\$0</i>	
					Other:	\$0	
					Budget Transfer:	\$ <i>0</i>	

RSMo.21.795.3.(6)

(Dollars in Thousands)

County	Route	Job Number	Award Date	Description of Improvement / Location	Estimate	Cost to Complete	Percent Difference
Platte	29	411662	7/2007	Bridge improvements at Line Creek. Project involves bridges L0689.	\$2,948	\$2,832	-3.93%
				blidges £0009.	PE \$1,000	\$445	\$ Difference
		0			CE: \$125	\$176	\$ -116
		Completion 12/5/2008			CN: \$1,823	\$2,210	
		12/3/2006	Reason(s):	The project cost to complete was within +/- 10 percent	RW Inc: \$0	\$0	
				of the estimate.	RW: \$0	\$0	CN Award Cost + Cont. \$1,782
					Utilities \$0	\$0	COST + COM: \$1,702
					NonContract \$0	\$0	
					Other:	\$0	
					Budget Transfer:	\$0	
Platte	29	4I1662C	12/2007	Bridge rehabilitation at Bee Creek, NB Platte River	\$3,425	\$3,429	0.12%
				overflow, and NB Platte River. Project involves bridges A01145, A01146, A01983, and A01993.	PE \$2	\$1	\$ Difference
					CE: \$220	\$218	\$ 4
		Completion 3/4/2009			CN: \$3,203	\$3,209	*
			Reason(s):	The project cost to complete was within +/- 10 percent	RW Inc: \$0	\$0	
			(1)	of the estimate.	RW: \$0	\$0	CN Award Cost + Cont. \$3,226
					Utilities \$0	<i>\$0</i>	COST + COIII. \$3,220
					NonContract \$0	\$0	
					Other:	\$0	
					Budget Transfer:	\$0	
Platte	29	4I1662D	2/2008	Bridge rehabilitation at Todd Creek, SB Platte River, SB	\$3,477	\$3,940	13.32%
				Platte River Overflow, and 56th Street. Project also includes various ramp and pavement work. Project	PE \$5	\$3	\$ Difference
				involves bridges NB and SB bridges A16694, A16695,	CE: \$223	\$319	\$ 463
		Completion		A17443, A17444, L03544 and L03804.	CN: \$3,249	\$3,618	
		6/19/2009	Reason(s):	The cost estimate deviated from the actual cost due to	RW Inc: \$0	\$0	
			. ,	unexpected change orders and higher than expected	RW: \$0	\$0	CN Award Cost + Cont. \$3,114
				inspection costs.	Utilities \$0	<i>\$0</i>	COSI + COΠΙ. Ψ3,114
					NonContract \$0	<i>\$0</i>	
					Other:	\$0	
					Budget Transfer:	\$0	

9/29/2009 **MoDOT** Page 42

RSMo.21.795.3.(6)

(Dollars in Thousands)

County	Route	Job Number	Award Date	Description of Improvement / Location	Estimate	Cost to Complete	Percent Difference
Platte	29	411985	2/2008	Pedestrian safety improvements from the southern end of bridge over Barry Road south 4500 feet.	\$123	\$88	-28.46%
				of bridge over barry Road South 4500 feet.	PE \$2	\$16	\$ Difference
		0			CE : \$8	\$8	\$ -35
		7/21/2008			CN: \$113	\$64	
		772172008	Reason(s):	The cost estimate deviated from the actual cost due to	RW Inc: \$0	\$0	
				practical design after the project was programmed.	RW: \$0	\$0	CN Award Cost + Cont. \$65
					Utilities \$0	\$0	cost / com. vec
					NonContract \$0	\$0	
					Other:	\$0	
					Budget Transfer:	\$0	
Platte	45	4P1808	6/2008	Pavement treatments from Rte. 45 Spur to I-435.	\$309	\$425	37.54%
					PE \$8	<i>\$5</i>	\$ Difference
					CE: \$19	\$17	\$ 116
		Completion 3/4/2009			CN: \$282	\$403	
		3/4/2007	Reason(s):	The cost estimate deviated from the actual cost due to	RW Inc: \$0	\$0	
			. ,	additional requirements after estimates were	RW: \$0	\$0	CN Award Cost + Cont. \$379
				established and due to unexpected change orders.	Utilities \$0	\$0	COST + COIII. \$577
					NonContract \$0	\$0	
					Other:	\$0	
					Budget Transfer:	\$0	
Platte	45	4P1857	2/2008	Pavement treatment from Rte. 92 to Rte. 45 near Tracy.	\$407	\$333	-18.18%
					PE \$8	\$33	\$ Difference
					CE : \$26	<i>\$25</i>	\$ -74
		Completion 1/7/2009			CN: \$372	<i>\$275</i>	
		1/1/2009	Reason(s):	The cost estimate deviated from the actual cost due to	RW Inc: \$0	\$0	
			. ,	practical design after the project was programmed.	RW: \$0	\$0	CN Award Cost + Cont. \$279
					Utilities \$0	<i>\$0</i>	ουσι + ουπ. Ψ279
					NonContract \$1	<i>\$0</i>	
					Other:	\$0	
					Budget Transfer:	\$0	

9/29/2009 **MoDOT** Page 43

RSMo.21.795.3.(6)

(Dollars in Thousands)

Completion 10/6/2008 Reason(s): The cost estimate deviated from the actual cost due to additional requirements after estimates were established. PE \$72 \$74 \$75 \$7	ty R	Job Number	Award Date	Description of Improvement / Location	Estimate	Cost to Complete	Percent Difference
Completion 10/6/2008 Reason(s): The cost estimate deviated from the actual cost due to additional requirements after estimates were established. The cost estimate deviated from the actual cost due to additional requirements after estimates were established. The cost estimate deviated from the actual cost due to additional requirements after estimates were established. The cost estimate deviated from the actual cost due to additional requirements after estimates were established. The cost estimate deviated from the actual cost due to additional requirements after estimates were established. The cost estimate deviated from the actual cost due to coordination with outside agencies and additional requirements after estimates were established. The cost estimate deviated from the actual cost due to coordination with outside agencies and additional requirements after estimates were established. The additional cost increase was covered by outside agencies and additional requirements after estimates were established. The additional requirements after estimates were established. The additional requirements after estimates were established. The additional requirements after estimates were established. The additional requirements after estimates were established. The additional requirements after estimates were established. The additional requirements after estimates were established. The additional requirements after estimates were established. The additional requirements after estimates were established. The additional requirements after estimates were established. The additional requirements after estimates were established. The additional requirements after estimates were established. The additional requirements after estimates were established. The additional requirements after estimates were established. The additional requirements after estimates were established. The additional requirements after estimates were established. The additional requirements after esti		35 4D0600E	2/2006		\$2,046	\$2,332	13.98%
Completion 10/6/2008 Reason(s): The cost estimate deviated from the actual cost due to additional requirements after estimates were established. The cost estimate deviated from the actual cost due to additional requirements after estimates were CN / N / COST COMPLETE SO					PE \$72	\$24	\$ Difference
Platte 635 411709 Completion 10/6/2008 Reason(s): The cost estimate deviated from the actual cost due to additional requirements after estimates were established. The cost estimate deviated from the actual cost due to additional requirements after estimates were established. The cost estimate deviated from the actual cost due to additional requirements after estimates were established. The cost estimate deviated from the actual cost due to additional requirements after estimates were established. The cost estimate deviated from the actual cost due to additional requirements after estimates were established. The cost estimate deviated from the actual cost due to additional requirements after estimates were established. The cost estimate deviated from the actual cost due to additional requirements after estimates were established. The cost estimate deviated from the actual cost due to additional requirements after estimates were established. The cost estimate deviated from the actual cost due to additional requirements after estimates were established. The cost estimate deviated from the actual cost due to additional requirements after estimates were established. The cost estimate deviated from the actual cost due to additional requirements after estimates were established. The cost estimate deviated from the actual cost due to additional requirements after estimates were established. The cost estimate deviated from the actual cost due to additional requirements after estimates were established. The cost estimate deviated from the actual cost due to additional requirements after estimates were established. The cost estimate deviated from the actual cost due to additional requirements after estimates were established. The cost estimate deviated from the actual cost due to additional requirements after estimates were established. The cost estimate deviated from the actual cost due to additional requirements after estimates were established. The cost established from t		Completion			CE: \$129	\$74	\$ 286
Platte 635 411709 2/2006 Reason(s): The cost estimate deviated from the actual cost due to additional requirements after estimates were established. RW Inc: \$0					CN: \$1,845	\$2,234	
Platte 635		10/0/2000	Reason(s):	The cost estimate deviated from the actual cost due to	RW Inc: \$0	\$0	CAL Assessed
Platte 635				additional requirements after estimates were	RW: \$0	\$0	CN Award Cost + Cont. \$2,174
Platte 635				established.	Utilities \$0	\$0	
Platte 635					NonContract \$0	, -	
Platte 635					Other:	· ·	
Completion 10/6/2008 Reason(s): Completion 10/6/2008 Reason(s): Completion 10/6/2008 mpletion 10/6/2008 Co					Budget Transfer:	\$0	
Completion 10/6/2008 Reason(s): Reason(s): The cost estimate deviated from the actual cost due to additional requirements after estimates were established. PE \$20		35 411709	2/2006		\$11,692	\$13,366	14.32%
Completion 10/6/2008 Reason(s): Reason(s): The cost estimate deviated from the actual cost due to coordination with outside agencies and additional requirements after estimates were established. The cost estimate deviated from the actual cost due to coordination with outside agencies and additional RW: \$374 \$357 \$					PE \$20	\$50	\$ Difference
10/6/2008 Reason(s): The cost estimate deviated from the actual cost due to coordination with outside agencies and additional requirements after estimates were established. The cost estimate deviated from the actual cost due to coordination with outside agencies and additional requirements after estimates were established. The cost estimate were established. The cost estimate deviated from the actual cost due to additional requirements after estimates were Since Sin		0		Maintenance Discretionary Program. Remainder paid		<i>\$753</i>	\$ 1674
Platte 635				for by the City of Riverside. Let with 4D0600E, 411/1/.	CN: \$10,482	\$12,164	
Coordination with outside agencies and additional requirements after estimates were established. The additional cost increase was covered by outside agency.		10/6/2006	Reason(s):	The cost estimate deviated from the actual cost due to	RW Inc: \$16	\$21	
Platte 635				coordination with outside agencies and additional	RW: \$374	<i>\$357</i>	CN Award Cost + Cont.\$12,235
Platte 635					Utilities \$66	\$22	COSt + COM. \$ 12,200
Platte 635				· ·	NonContract \$0	\$0	
Platte 635 411717 2/2006 Resurfacing ramps from I-635 to Rte. 9. Let in combination with 4D0600E and 4l1709. Completion 10/6/2008 Reason(s): The cost estimate deviated from the actual cost due to additional requirements after estimates were established. Reason(s): The cost estimate deviated from the actual cost due to additional requirements after estimates were established. Reason(s): The cost estimate deviated from the actual cost due to additional requirements after estimates were established. RW Inc: \$0 \$0 \$0 \$0 \$0 \$0 \$0 \$0 \$0 \$0					Other:	\$0	
Completion 10/6/2008 Reason(s): The cost estimate deviated from the actual cost due to additional requirements after estimates were established. Completion 10/6/2008 Reason(s): The cost estimate deviated from the actual cost due to additional requirements after estimates were established. Combination with 4D0600E and 4I1709. PE \$8 \$8 \$0 \$1 \$CE: \$14 \$11 \$1 \$1 \$1 \$1 \$1 \$1 \$1 \$1 \$1 \$1 \$1 \$1					Budget Transfer:	\$0	
Completion 10/6/2008 Reason(s): The cost estimate deviated from the actual cost due to additional requirements after estimates were established. PE		35 411717	2/2006		\$227	\$611	169.16%
Completion 10/6/2008 Reason(s): The cost estimate deviated from the actual cost due to additional requirements after estimates were established. The cost estimate deviated from the actual cost due to additional requirements after estimates were established. The cost estimate deviated from the actual cost due to additional requirements after estimates were established. The cost estimate deviated from the actual cost due to additional requirements after estimates were established. The cost estimate deviated from the actual cost due to additional requirements after estimates were established. The cost estimate deviated from the actual cost due to additional requirements after estimates were established. The cost estimate deviated from the actual cost due to additional requirements after estimates were established.				COMBINATION WITH 4D0000L and 411709.	PE \$8	\$0	\$ Difference
Reason(s): The cost estimate deviated from the actual cost due to additional requirements after estimates were established. The cost estimate deviated from the actual cost due to additional requirements after estimates were established. CN: \$205 \$600 \$0 \$0 \$0 \$0		Commission			CE: \$14	\$11	\$ 384
Reason(s): The cost estimate deviated from the actual cost due to additional requirements after estimates were established. The cost estimate deviated from the actual cost due to additional requirements after estimates were established. RW: \$0 \$0 \$0 \$0 \$0					CN: \$205	\$600	
additional requirements after estimates were established. RW: \$0		10/0/2008	Reason(s):	The cost estimate deviated from the actual cost due to	RW Inc: \$0	\$0	CAL Assessed
established. Utilities \$0				additional requirements after estimates were	RW: \$0	\$0	CN Award Cost + Cont. \$567
Other: \$0				established.	Utilities \$0	\$0	0001 , 00m. 4007
Guid.					NonContract \$0	· ·	
Rudget Transfer: \$0					Other:	· ·	
Badget Hanstel. 40					Budget Transfer:	\$0	

9/29/2009 **MoDOT** Page 44

RSMo.21.795.3.(6)

(Dollars in Thousands)

County	Route	Job Number	Award Date	Description of Improvement / Location	Estimate	Cost to Complete	Percent Difference
Platte	92	4P1452	5/2007	Replace bridge over Todd Creek 0.5 mile east of Rte. B. Project involves bridge J783.	\$3,413	\$1,970	-42.28%
				Froject involves bridge 3763.	PE \$602	\$246	\$ Difference
		0			CE: \$111	<i>\$262</i>	\$ -1443
		Completion 7/7/2008			CN: \$1,612	\$1,315	
		77772006	Reason(s):	The cost estimate deviated from the actual cost due to	RW Inc: \$65	\$16	
				lower than expected right of way costs, practical	RW: \$935	\$37	CN Award Cost + Cont. \$1,301
				design after the project was programmed, and lower	Utilities \$88	\$93	COSt + COM. \$1,501
				than expected design costs.	NonContract \$0	\$0	
					Other:	\$0	
					Budget Transfer:	\$0	
Platte	D	4S1982	11/2007	Pavement treatments from Brightwell Road to Rte. N near the City of Kansas City.	\$232	\$178	-23.28%
				near the City of Kansas City.	PE \$7	<i>\$5</i>	\$ Difference
					CE: \$14	\$3	\$ -54
		2/19/2009			CN: \$211	\$169	•
		2/19/2009	Reason(s):	The cost estimate deviated from the actual cost due to	RW Inc: \$0	<i>\$0</i>	
			. ,	practical design after the project was programmed and	RW: \$0	\$0	CN Award Cost + Cont. \$156
				lower than expected inspection costs.	Utilities \$0	\$0	COST + COIII. \$150
					NonContract \$0	\$0	
					Other:	\$0	
					Budget Transfer:	\$0	
Ray	10	4L0600H	6/2008	Pavement treatments from Rte. 10 to Rte. 10.	\$423	\$493	16.55%
					PE \$8	\$1	\$ Difference
					CE : \$27	\$12	\$ 70
		2/19/2009			CN: \$388	\$481	
		2/19/2009	Reason(s):	The cost estimate deviated from the actual cost due to	RW Inc: \$0	\$0	
			, ,	unexpected change orders.	RW: \$0	\$0	CN Award Cost + Cont. \$379
				-	Utilities \$0	<i>\$0</i>	COSI + COIII. \$379
					NonContract \$0	\$0	
					Other:	\$0	
					Budget Transfer:	\$0	

9/29/2009 **MoDOT** Page 45

RSMo.21.795.3.(6)

(Dollars in Thousands)

County	Route	Job Number	Award Date	Description of Improvement / Location	Estimate	Cost to Complete	Percent Difference
Ray	10	4L0900C	11/2007	Pavement treatments from Excelsior Springs to Rte. C.	\$939	\$623	-33.65%
					PE \$23	<i>\$5</i>	\$ Difference
					CE: \$59	<i>\$36</i>	\$ -316
		2/19/2009			CN: \$857	<i>\$582</i>	
		2/19/2009	Reason(s):	The cost estimate deviated from the actual cost due to	RW Inc: \$0	\$0	
				practical design after the project was programmed.	RW: \$0	\$0	CN Award Cost + Cont. \$550
					Utilities \$0	\$0	COSI + COM. \$550
					NonContract \$0	\$0	
					Other:	\$0	
					Budget Transfer:	\$0	
Ray	210	0P2149B	6/2008	Install edgeline rumble stripes and re-stripe with epoxy	\$97	\$79	-18.56%
				paint from east of BNSF RR overpass to Rte. 10 intersection.	PE \$0	<i>\$0</i>	\$ Difference
					CE: \$6	<i>\$15</i>	\$ -18
		Completion			CN: \$91	\$64	•
		2/19/2009	Reason(s):	The cost estimate deviated from the actual cost due to	RW Inc: \$0	<i>\$0</i>	
			(-,	practical design after the project was programmed and	RW: \$0	<i>\$0</i>	CN Award Cost + Cont. \$66
				due to splitting projects	Utilities \$0	<i>\$0</i>	COSI + COIII. \$00
					NonContract \$0	<i>\$0</i>	
					Other:	\$0	
					Budget Transfer:	\$0	
Ray	Lexington	400047	0/2008	Payment to Ray County to transfer ownership of bridge	\$245	\$245	0.00%
	Rd.			K0900. This payment is associated with an agreement with Ray County on previous MoDOT projects 4P1102G,	PE \$0	\$0	\$ Difference
				4P1102H, 4P1102I, and 4P1102K.	CE: \$0	\$0	\$ 0
		Completion 6/22/2009			CN: \$245	<i>\$245</i>	
		6/22/2009	Reason(s):	The project cost to complete was within +/- 10 percent	RW Inc: \$0	<i>\$0</i>	
			ν-,	of the estimate.	RW: \$0	<i>\$0</i>	CN Award Cost + Cont. \$0
					Utilities	<i>\$0</i>	COSI + COIII. 90
					NonContract \$0	\$0	
					Other:	\$ <i>0</i>	
		1			Budget Transfer:	\$0	

9/29/2009 **MoDOT** Page 46

RSMo.21.795.3.(6)

(Dollars in Thousands)

County	Route	Job Number	Award Date	Description of Improvement / Location	Estimate	Cost to Complete	Percent Difference
Various	Various	411569	6/2004	SFY 2004 Intelligent Transportation System (ITS) operations at various locations in Jackson, Clay and	\$4,000	\$2,881	-27.98%
				Platte counties. Project to be funded 58% by MoDOT	PE \$0	\$979	\$ Difference
		0		and 42% (\$1.68 Million) by KDOT.	CE : \$0	<i>\$0</i>	\$ -1119
		8/30/2008			CN: \$4,000	\$1,877	
		8/30/2008	Reason(s):	The cost estimate deviated from the actual cost due to	RW Inc: \$0	\$0	
			. ,	no historical data for estimating (ITS project).	RW: \$0	\$0	CN Award Cost + Cont. \$4,000
					Utilities \$0	\$0	CO31 + COπ. ψ4,000
					NonContract \$0	\$0	
					Other:	\$25	
					Budget Transfer:	\$0	
Various	Various	4P2236B	5/2008	Striping at various locations in District 4.	\$361	\$215	-40.44%
					PE \$0	\$0	\$ Difference
					CE: \$23	\$20	\$ -146
		Completion 10/6/2008			CN: \$338	\$194	
		10/6/2008	Reason(s):	The cost estimate deviated from the actual cost due to	RW Inc: \$0	<i>\$0</i>	
			()	practical design after the project was programmed.	RW: \$0	<i>\$0</i>	CN Award Cost + Cont. \$217
					Utilities \$0	\$0	COST + COIII. \$217
					NonContract \$0	\$0	
					Other:	\$0	
					Budget Transfer:	\$0	
Various	Various	4S1856	6/2008	Improve bridge decks in various rural locations in SFY 2008.	\$381	\$441	15.75%
				2006.	PE \$7	<i>\$26</i>	\$ Difference
					CE : \$24	\$99	\$ 60
		4/20/2009			CN: \$350	\$317	
		4/20/2009	Reason(s):	The cost estimate deviated from the actual cost due to	RW Inc: \$0	\$0	
			. ,	higher than expected engineering costs.	RW: \$0	\$0	CN Award Cost + Cont. \$325
					Utilities \$0	\$0	CO31 + COΠ1, Ψ020
					NonContract \$0	\$0	
					Other:	\$0	
					Budget Transfer:	\$0	

9/29/2009 **MoDOT** Page 47

RSMo.21.795.3.(6)

(Dollars in Thousands)

County	Route	Job Number	Award Date	Description of Improvement / Location	Estimate	Cost to Complete	Percent Difference
Boone	70	510971	10/2007	Resurfacing on the westbound lanes from Rte. 740 to the Missouri River Bridge.	\$3,926	\$3,745	-4.61%
				the Missouti River Bridge.	PE \$60	<i>\$23</i>	\$ Difference
					CE : \$248	<i>\$276</i>	\$ -181
		4/6/2009			CN: \$3,618	\$3,446	
		4/6/2009	Reason(s):	The project cost to complete was within +/- 10 percent	RW Inc: \$0	<i>\$0</i>	
			()	of the estimate.	RW: \$0	<i>\$0</i>	CN Award Cost + Cont. \$2,726
					Utilities \$0	<i>\$0</i>	COST + COIII. \$2,720
					NonContract \$0	\$0	
					Other:	\$0	
					Budget Transfer:	\$0	
Boone	ww	5U0671	11/2004	Widen to four lanes, with left turn pockets, replace	\$4,793	\$4,736	-1.19%
				bridge from Old Rte. 63 to Rte. 63 in Columbia. Project involves bridge A0859. Sidewalks, Pedway funded from	PE \$117	<i>\$55</i>	\$ Difference
				Enhancement Funds STP-2100(517) *22. City of	CE: \$10	<i>\$354</i>	\$ -57
		Completion		Columbia will design and administer project.	CN: \$4,169	\$4,327	*
		9/23/2008	Reason(s):	The project cost to complete was within 1/ 10 percent	RW Inc: \$0	\$0	
				The project cost to complete was within +/- 10 percent of the estimate.	RW: \$450	\$0	CN Award
					Utilities \$47	<i>\$0</i>	Cost + Cont. \$4,337
					NonContract \$0	\$0	
					Other:	\$ <i>o</i>	
					Budget Transfer:	\$0	
Callaway	54	5P0955B	7/2008	Thin pavement treatment on the westbound lanes from	\$278	\$277	-0.36%
				1 mile west of County Road 348 to 0.4 mile west of Rte. AA/OO in Holts Summit. Shoulder improvements to be	PE \$5	<i>\$0</i>	\$ Difference
				completed under 5P0955.	CE: \$18	\$39	\$ -1
		Completion			CN: \$255	<i>\$238</i>	•
		2/19/2009	Reason(s):	The project cost to complete was within +/- 10 percent	RW Inc: \$0	<i>\$0</i>	
			ν-,	of the estimate.	RW: \$0	<i>\$0</i>	CN Award Cost + Cont. \$236
					Utilities \$0	<i>\$0</i>	COSI + COIII. \$250
					NonContract \$0	\$0	
					Other:	\$0	
					Budget Transfer:	<i>\$0</i>	

9/29/2009 **MoDOT** Page 48

RSMo.21.795.3.(6)

(Dollars in Thousands)

County	Route	Job Number	Award Date	Description of Improvement / Location	Estimate	Cost to Complete	Percent Difference
Callaway	F	5S0504	2/2007	Replace bridge over Miller Creek 2 miles east of Rte. J. Project involves bridge P0387.	\$793	\$664	-16.27%
				1 Toject involves bridge 1 0007.	PE \$115	\$226	\$ Difference
		Completion			CE: \$34	\$9	\$ -129
		Completion 10/21/2008			CN: \$495	\$389	
		10/21/2000	Reason(s):	The cost estimate deviated from the actual cost due to	RW Inc: \$24	\$1	24.4
				competition among contractors. Utility costs were also	RW: \$13	<i>\$15</i>	CN Award Cost + Cont. \$389
				less than originally estimated.	Utilities \$112	\$23	0031 / 00/11. 4007
					NonContract \$0	\$0	
					Other:	<i>\$0</i>	
					Budget Transfer:	\$0	
Camden	Greens	5P0309J	7/2008	Modify three low water crossings at various locations	\$500	\$755	51.00%
	Ford Rd.	Rd.		over the Little Niangua River northwest of Rte. N, near Macks Creek. For stream mitigation of corridor projects	PE \$23	<i>\$158</i>	\$ Difference
				on Rtes. 54 and 5.	CE: \$31	\$7	\$ 255
		Completion 6/5/2009			CN: \$446	\$590	
		6/5/2009	Reason(s):	The cost estimate deviated from the actual cost due to	RW Inc: \$0	\$0	
			` ,	higher than expected engineering costs and no	RW: \$0	\$0	CN Award Cost + Cont. \$572
				historical data for estimating the scope of this project.	Utilities \$0	<i>\$0</i>	COSI + COIII. \$572
					NonContract \$0	\$0	
					Other:	\$0	
					Budget Transfer:	\$0	
Cole	54	5P2151	12/2007	Replace bridge over Rte. 54 at Jefferson Street in Jefferson City. Project involves bridge A1308.	\$1,289	\$1,619	25.60%
				Jenerson City. Project involves bridge A1306.	PE \$5	\$37	\$ Difference
					CE : \$57	\$119	\$ 330
		Completion 9/18/2008			CN: \$836	\$1,121	
		9/18/2008	Reason(s):	The cost estimate deviated from the actual cost due to	RW Inc: \$0	\$0	
				this project being an emergency repair contract that	RW: \$1	\$1	CN Award Cost + Cont. \$894
				included a very aggressive construction schedule	Utilities \$0	<i>\$0</i>	ουσι τ ουπ. ψυση
				during inclement weather and higher than expected inspection costs.	NonContract \$390	<i>\$342</i>	
					Other:	\$0	
					Budget Transfer:	\$0	

9/29/2009 **MoDOT** Page 49

RSMo.21.795.3.(6)

(Dollars in Thousands)

County	Route	Job Number	Award Date	Description of Improvement / Location	Estimate	Cost to Complete	Percent Difference
Cooper	135	5S0516	9/2007	Bridge replacement over Lamine River and raise the	\$2,877	\$2,136	-25.76%
				grade 1mile south of Rte. N south junction. Project involves bridge T0257.	PE \$316	<i>\$295</i>	\$ Difference
				sss 2.1gs 102511	CE: \$161	\$154	\$ -741
		Completion			CN: \$2,353	\$1,634	•
		10/6/2008	Reason(s):	The control of the decided form the control control of	RW Inc: \$6	\$2	
			rreason(s).	The cost estimate deviated from the actual cost due to competition among contractors.	RW: \$41	<i>\$25</i>	CN Award
				compounding contractors.	Utilities \$0	\$25	Cost + Cont. \$1,693
					NonContract \$0	\$O	
					Other:	\$0	
					Budget Transfer:	\$0	
Cooper	70	4P2236I	4/2008	Gap striping at various locations in Cooper, Boone and	\$318	\$252	-20.75%
				Callaway Counties.	PE \$10	\$7	\$ Difference
					CE: \$20	\$12	\$ -66
		Completion 1/22/2009			CN: \$288	<i>\$234</i>	—
			Reason(s):	The control of the decided for the control control of	RW Inc: \$0	\$0	
			rreason(s).	The cost estimate deviated from the actual cost due to performing projects in combination.	RW: \$0	<i>\$0</i>	CN Award
				pononing projecto in contantantin	Utilities \$0	\$0	Cost + Cont. \$231
					NonContract \$0	\$0	
					Other:	\$0	
					Budget Transfer:	\$0	
Gasconade	100	5S0824	11/2006	Intersection improvements and bridge replacement at	\$1,388	\$1,726	24.35%
				Rte. 100 and Rte. 19 in Hermann. Project involves bridge S0826.	PE \$105	<i>\$249</i>	\$ Difference
					CE: \$81	\$194	\$ 338
		Completion			CN: \$1,177	\$1,246	
		8/6/2008	Reason(s):	The cost estimate deviated from the actual cost due to	RW Inc: \$0	\$0	
			ζ-,	higher than expected engineering and change orders.	RW: \$0	<i>\$0</i>	CN Award Cost + Cont. \$1,196
					Utilities \$25	<i>\$37</i>	CUSI + CUIII. \$1,190
					NonContract \$0	\$0	
					Other:	\$0	
					Budget Transfer:	\$0	

RSMo.21.795.3.(6)

(Dollars in Thousands)

County	Route	Job Number	Award Date	Description of Improvement / Location	Estimate	Cost to Complete	Percent Difference
Gasconade	50	5P0948	4/2007	Safety improvement at Wehmeyer Rd. intersection 3.5 miles east of Rte. 19.	\$241	\$152	-36.93%
				Times east of Rie. 13.	PE \$20	\$11	\$ Difference
		Campletian			CE: \$14	\$10	\$ -89
		7/7/2008			CN: \$207	\$131	
		77772008	Reason(s):	The cost estimate deviated from the actual cost due to	RW Inc: \$0	\$0	
				performing projects in combination and unexpected	RW: \$0	\$0	CN Award Cost + Cont. \$155
				change orders. This project was combined with a larger resurfacing project (5P0868). This resulted in	Utilities \$0	\$0	Cost / Com. 4100
				more competition and better bids.	NonContract \$0	<i>\$0</i>	
					Other:	\$0	
					Budget Transfer:	\$0	
Gasconade	Н	5S0792	3/2007	Bridge replacement over Berger Creek 4.2 miles south	\$900	\$863	-4.11%
				of Rte. Z. Project involves bridge N0682.	PE \$247	<i>\$287</i>	\$ Difference
					CE: \$37	\$111	\$ -37
		Completion 12/19/2008			CN: \$536	\$436	
			Reason(s):	The project cost to complete was within +/- 10 percent	RW Inc: \$8	\$12	
			. ,	of the estimate.	RW: \$10	\$6	CN Award Cost + Cont. \$477
					Utilities \$61	\$10	COSI + COIII. V477
					NonContract \$1	\$0	
					Other:	\$0	
					Budget Transfer:	\$0	
Maries	63	5P0783	9/2005	Resurfacing, stabilizing and widening shoulders and adding turn lanes at Rte. 68, and at Rte. 28 from 2.2	\$7,806	\$9,584	22.78%
				miles north of Vichy to the Phelps County line. Includes	PE \$953	<i>\$721</i>	\$ Difference
				a retaining wall.	CE : \$351	\$1,304	\$ 1778
		Completion			CN: \$5,111	\$6,149	
		8/6/2008	Reason(s):	The cost estimate deviated from the actual cost due to	RW Inc: \$0	<i>\$287</i>	
			, ,	recent changes in market prices for project	RW: \$657	\$519	CN Award Cost + Cont. \$6,376
				components and higher than expected engineering	Utilities \$730	\$604	CO3ι + COπ. ψ0,570
				costs.	NonContract \$4	\$0	
					Other:	\$0	
					Budget Transfer:	\$0	

RSMo.21.795.3.(6)

(Dollars in Thousands)

County	Route	Job Number	Award Date	Description of Improvement / Location	Estimate	Cost to Complete	Percent Difference
Morgan	135	5S0970	7/2008	Grading, paving and drainage to relocate intersection and increase sight distance 1.3 miles north of Rte. J at	\$103	\$163	58.25%
				the intersection with Ivy Bend Rd.	PE \$12	<i>\$53</i>	\$ Difference
		Completion			CE: \$4	\$3	\$ 60
		2/4/2009			CN: \$65	\$99	
		2/4/2007	Reason(s):	The cost estimate deviated from the actual cost due to	RW Inc: \$0	\$3	24/4
			higher than expected design cost. Actual construction	RW: \$10	<i>\$5</i>	CN Award Cost + Cont. \$98	
			costs also were higher than estimated. This can be attributed to the small scope of project and the lack of	Utilities \$12	<i>\$0</i>	0031 / 00/11. 712	
			contractor competition.	NonContract \$0	<i>\$0</i>		
				'	Other:	\$0	
					Budget Transfer:	\$0	
Osage	50	5P0832	12/2006	Resurfacing and shoulder stabilization on three disconnected sections from 0.9 mile east of Cole/Osage	\$4,428	\$3,271	-26.13%
				County line east to just west of Rte. 100. Also includes	PE \$315	\$190	\$ Difference
				the addition of left turn lanes at Rte. A and Rte. 100.	CE : \$258	\$488	\$ -1157
		9/18/2008			CN: \$3,760	\$2,516	·
		9/18/2008	Reason(s):	The cost estimate deviated from the actual cost due to	RW Inc: \$18	\$21	
				unexpected change orders and competition among	RW: \$17	\$12	CN Award Cost + Cont. \$2,861
				contractors, resulting in lower than estimated bids.	Utilities \$60	<i>\$45</i>	COSt 7 COM: \$2,001
					NonContract \$0	\$0	
					Other:	\$0	
					Budget Transfer:	\$0	
Osage	50	5P0868	4/2007	Resurfacing and shoulder stabilization from 0.5 mile east of Rte. 89 south Jct. east to 0.1 mile west of Rte.	\$8,047	\$5,087	-36.78%
				19 Jct. in Gasconade County. Also includes	PE \$180	\$80	\$ Difference
				improvements at Rte. CC and Linn State intersections.	CE : \$493	<i>\$297</i>	\$ -2960
		7/7/2008			CN: \$7,190	\$4,661	·
		////2008	Reason(s):	The cost estimate deviated from the actual cost due to	RW Inc: \$30	\$9	
				competition among contractors, resulting in lower than	RW: \$54	\$17	CN Award Cost + Cont. \$4,620
				estimated bids, and lower than expected engineering	Utilities \$100	\$22	CO31 + CO111. ψ4,020
				costs.	NonContract \$0	<i>\$0</i>	
					Other:	\$0	
					Budget Transfer:	<i>\$0</i>	

9/29/2009 **MoDOT** Page 52

RSMo.21.795.3.(6)

(Dollars in Thousands)

County	Route	Job Number	Award Date	Description of Improvement / Location	Estimate	Cost to Complete	Percent Difference
Osage	63	5P0935	11/2007	Resurfacing and shoulder stabilization from Rte. P near Freeburg to 1.7 miles south of Rte. 28.	\$4,226	\$5,397	27.71%
				r reeding to 1.7 miles south of file. 20.	PE \$70	\$42	\$ Difference
		0			CE : \$267	\$167	\$ 1171
		Completion 4/6/2009			CN: \$3,889	\$5,188	
		4/6/2009	Reason(s):	The cost estimate deviated from the actual cost due to	RW Inc: \$0	\$0	
				redesigns. Once construction began field conditions	RW: \$0	\$0	CN Award Cost + Cont. \$3,707
				warranted a change in scope due to existing widening and aggregate shoulders consistently failing during the	Utilities \$0	\$0	COST / COM: \$0,707
				Cold-in-place recycling operation.	NonContract \$0	\$0	
				3 4 4 4 4 4 4 4 4 4 4 4 4 4 4 4 4 4 4 4	Other:	\$0	
					Budget Transfer:	\$0	
Pettis	65	5P0934	6/2008	Resurface southbound lanes from the Saline County line south to Rte. H and HH.	\$4,244	\$3,887	-8.41%
				South to Rie. IT and Till.	PE \$50	\$4	\$ Difference
		0			CE : \$269	<i>\$127</i>	\$ -357
		Completion 4/6/2009			CN: \$3,925	<i>\$3,755</i>	
		4/0/2009	Reason(s):	The project cost to complete was within +/- 10 percent	RW Inc: \$0	\$0	
			. ,	of the estimate.	RW: \$0	\$0	CN Award Cost + Cont. \$3,062
					Utilities \$0	\$0	COSI + COM. \$5,002
					NonContract \$0	\$0	
					Other:	\$0	
					Budget Transfer:	\$0	
Pettis	65	5P0952	6/2008	Resurface northbound lanes from 0.2 miles north of Rte. HH to 1.9 miles south of Rte. J.	\$1,945	\$1,662	-14.55%
				THE IO 1.9 Hilles South of Pite. 3.	PE \$40	\$2	\$ Difference
		0			CE: \$122	\$36	\$ -283
		Completion 4/6/2009			CN: \$1,783	\$1,624	
		4/0/2009	Reason(s):	The cost estimate deviated from the actual cost due to	RW Inc: \$0	\$0	
				performing projects in combination. In addition, both	RW: \$0	\$0	CN Award Cost + Cont. \$1,385
				design and construction engineering costs were less	Utilities \$0	\$0	0031 7 00111. \$ 17000
				than estimated.	NonContract \$0	\$0	
					Other:	\$0	
					Budget Transfer:	\$0	

9/29/2009 **MoDOT** Page 53

RSMo.21.795.3.(6)

(Dollars in Thousands)

County	Route	Job Number	Award Date	Description of Improvement / Location	Estimate	Cost to Complete	Percent Difference
Franklin	100	6P1004B	3/2007	Widen from 2 lanes to 5 lanes on same alignment, grading, drainage, retaining walls, signals, lighting ad	\$476	\$413	-13.24%
				pavement widening from Rte. 47 to 985' east of South	PE \$0	<i>\$0</i>	\$ Difference
		0		Point Road. Cost Share project. City will let project and	CE : \$475	\$410	\$ -63
		2/19/2009		acquire R/W	CN: \$0	\$0	
		2/19/2009	Reason(s):	The cost estimate deviated from the actual cost due to	RW Inc: \$0	\$0	
			coordination with outside agencies and lower than	RW: \$1	\$0	CN Award Cost + Cont. \$0	
				expected inspection costs.	Utilities	<i>\$3</i>	COST + COIII. 40
				NonContract \$0	\$0		
					Other:	\$0	
					Budget Transfer:	\$0	
Franklin	100	6P1004D	3/2008	Building demolition and asbestos abatement at Rte. M.	\$26	\$55	111.54%
					PE \$5	\$6	\$ Difference
					CE: \$1	\$6	\$ 29
		Completion			CN: \$20	\$42	
		1/7/2009	Reason(s):	The cost estimate deviated from the actual cost due to	RW Inc: \$0	<i>\$0</i>	
			(1)	additional requirements after estimates were	RW: \$0	<i>\$0</i>	CN Award Cost + Cont. \$43
				established and higher than expected engineering	Utilities \$0	<i>\$0</i>	COSI + COIII. \$45
				costs.	NonContract \$0	<i>\$0</i>	
					Other:	\$0	
					Budget Transfer:	\$0	
Franklin	100	6S2032	7/2007	Resurface, pavement repair, and shoulder improvements from I-44 to Rte. OO. STP funds from	\$1,431	\$1,634	14.19%
				EW Gateway - \$195,200 maximum.	PE \$75	\$24	\$ Difference
				,	CE : \$87	<i>\$126</i>	\$ 203
		Completion 12/5/2008			CN: \$1,269	\$1,483	
		12/3/2008	Reason(s):	The cost estimate deviated from the actual cost due to	RW Inc: \$0	\$0	
			. ,	additional requirements after estimates were	RW: \$0	\$0	CN Award Cost + Cont. \$1,541
				established and higher than expected inspection costs.	Utilities \$0	<i>\$0</i>	υσι + υσιι. ψ1,541
					NonContract \$0	<i>\$0</i>	
					Other:	\$0	
					Budget Transfer:	\$ <i>0</i>	

9/29/2009 **MoDOT** Page 54

RSMo.21.795.3.(6)

(Dollars in Thousands)

	1			1			T
County	Route	Job Number	Award Date	Description of Improvement / Location	Estimate	Cost to Complete	Percent Difference
Franklin	44	610735E	6/2004	Grading, bridges, pavement widening and resurfacing from west of Viaduct Street to St. Louis County. Involves	\$23,555	\$23,952	1.69%
				bridges A0040 and A0041. Split from 610735.	PE \$804	<i>\$95</i>	\$ Difference
		0		,	CE: \$1,438	\$1,671	\$ 397
		7/7/2008			CN: \$21,163	\$21,971	
		77772008	Reason(s):	The project cost to complete was within +/- 10 percent	RW Inc: \$0	\$0	
				of the estimate.	RW: \$0	\$0	CN Award Cost + Cont.\$22,360
				Utilities \$150	<i>\$213</i>	COSt + COIII. \$22,500	
				NonContract \$0	\$3		
					Other:	\$0	
					Budget Transfer:	\$0	
Franklin	44	612025	6/2007	Ultra-thin bonded asphalt wearing surface (UBAWS)	\$4,328	\$4,641	7.23%
				resurfacing, pavement repair, and striping from Crawford County Line to west of the Pacific interchange.	PE \$77	<i>\$26</i>	\$ Difference
				g.	CE: \$273	\$216	\$ 313
		Completion			CN: \$3,978	\$4,399	*
		7/21/2008	Reason(s):	The project cost to complete was within +/- 10 percent	RW Inc: \$0	\$0	
			(-)	of the estimate.	RW: \$0	<i>\$0</i>	CN Award Cost + Cont. \$4,477
					Utilities \$0	<i>\$0</i>	COSt + COIII. \$4,477
					NonContract \$0	\$0	
					Other:	<i>\$0</i>	
					Budget Transfer:	\$0	
Franklin	44	612186	3/2008	Building demolition and asbestos removal at the I-44 rest area and weigh station near St. Clair in Franklin	\$41	\$45	9.76%
				County and asbestos removal on I-55 weigh scales near	PE \$5	\$7	\$ Difference
				Barnhart in Jefferson County.	CE: \$2	\$7	\$ 4
		Completion 1/7/2009			CN: \$34	\$31	
		1///2009	Reason(s):	The project cost to complete was within +/- 10 percent	RW Inc: \$0	\$0	
				of the estimate.	RW: \$0	\$0	CN Award Cost + Cont. \$26
					Utilities \$0	<i>\$0</i>	ουσι τ ουπ. Ψ20
					NonContract \$0	\$0	
					Other:	\$0	
					Budget Transfer:	\$0	

9/29/2009 **MoDOT** Page 55

RSMo.21.795.3.(6)

(Dollars in Thousands)

County	Route	Job Number	Award Date	Description of Improvement / Location	Estimate	Cost to Complete	Percent Difference
Franklin	44	6L0800G	6/2008	Thin lift overlay from Viaduct Street in Pacific to 2.5 miles west of end state maintenance.	\$238	\$255	7.14%
				Times west of end state maintenance.	PE \$20	\$13	\$ Difference
					CE : \$14	\$7	\$ 17
		Completion 3/4/2009			CN: \$204	\$235	
		3/4/2009	Reason(s):	The project cost to complete was within +/- 10 percent	RW Inc: \$0	\$0	
			of the estimate.	RW: \$0	\$0	CN Award Cost + Cont. \$223	
					Utilities \$0	\$0	COSI + COM. \$223
				NonContract \$0	\$0		
					Other:	\$0	
					Budget Transfer:	\$0	
Franklin	47	6P1562	4/2006	Grading, pavement and replace bridge from West Oak	\$5,708	\$9,291	62.77%
				Street to Springfield Road in St. Clair. Project involves bridge K-479R.	PE \$512	<i>\$737</i>	\$ Difference
					CE: \$272	\$500	\$ 3583
		Completion			CN: \$3,958	\$4,941	*
		6/19/2009	Reason(s):	The cost estimate deviated from the actual cost due to	RW Inc: \$0	\$279	
				higher than expected engineering cost, right of way	RW: \$889	\$2,600	CN Award Cost + Cont. \$5,118
				costs, utilities costs, and additional requirements after	Utilities \$75	<i>\$138</i>	COST + COIII. \$5,110
				the estimates were established.	NonContract \$2	\$95	
					Other:	\$0	
					Budget Transfer:	\$0	
Franklin	47	6P1852	6/2007	Pave approach to create a four-way signalized	\$215	\$276	28.37%
				intersection, add signals and lighting at the intersection of Rte. 47 and 14th Street/Rainbow Drive. Cost shown is	PE \$34	\$31	\$ Difference
				MoDOT's 50% share of project with City of Washington.	CE: \$10	\$27	\$ 61
		Completion			CN: \$148	\$217	•
		12/19/2008	Reason(s):	The cost estimate deviated from the actual cost due to	RW Inc: \$0	\$0	
			,	redesigns and higher inspection costs.	RW: \$0	\$0	CN Award
					Utilities \$23	<i>\$0</i>	Cost + Cont. \$222
					NonContract \$0	\$0	
					Other:	\$0	
					Budget Transfer:	\$0	

9/29/2009 **MoDOT** Page 56

RSMo.21.795.3.(6)

(Dollars in Thousands)

County	Route	Job Number	Award Date	Description of Improvement / Location	Estimate	Cost to Complete	Percent Difference
Franklin	50	6P1914	7/2007	Construct left and right turn lanes at Rte. BB, 2.36 miles west of Union.	\$633	\$778	22.91%
				west of official	PE \$50	<i>\$154</i>	\$ Difference
		0			CE : \$32	\$146	\$ 145
		Completion 9/18/2008			CN: \$464	\$313	
		9/10/2006	Reason(s):	The cost estimate deviated from the actual cost due to	RW Inc: \$25	<i>\$23</i>	
				higher than expected engineering and right of way	RW: \$12	\$94	CN Award Cost + Cont. \$325
				costs.	Utilities \$50	<i>\$45</i>	COSI / COM. \$020
					NonContract \$0	\$3	
					Other:	\$0	
					Budget Transfer:	\$0	
Franklin	F	6S1799	6/2007	Mill and resurface pavement from 1st Street to Rte. O.	\$1,516	\$885	-41.62%
				Project limits have two bridge exceptions (A2187 and A2188).	PE \$89	\$60	\$ Difference
					CE: \$92	\$47	\$ -631
		Completion			CN: \$1,335	<i>\$778</i>	*
		10/6/2008	Reason(s):	The cost estimate deviated from the actual cost due to	RW Inc: \$0	<i>\$0</i>	
			()	practical design after the project was programmed and	RW: \$0	\$0	CN Award Cost + Cont. \$899
				competition among contractors.	Utilities \$0	<i>\$0</i>	COSI + COIII. 4077
					NonContract \$0	\$0	
					Other:	\$0	
					Budget Transfer:	\$0	
Franklin	N	6L0800F	6/2008	Thin lift overlay from St. Louis Street in Pacific to Bend Road at the Meramec River.	\$222	\$292	31.53%
				Road at the Meramet River.	PE \$15	\$13	\$ Difference
					CE: \$13	\$18	\$ 70
		Completion 3/4/2009			CN: \$194	\$261	
		3/4/2009	Reason(s):	The cost estimate deviated from the actual cost due to	RW Inc: \$0	\$0	
				unexpected change orders and additional	RW: \$0	\$0	CN Award Cost + Cont. \$218
				requirements after estimates were established.	Utilities \$0	\$0	0031 / 00III. WZ 10
					NonContract \$0	<i>\$0</i>	
				Other:	\$0		
					Budget Transfer:	\$0	

RSMo.21.795.3.(6)

(Dollars in Thousands)

County	Route	Job Number	Award Date	Description of Improvement / Location	Estimate	Cost to Complete	Percent Difference
Franklin	Т	6L0900D	6/2008	Pavement treatment from Rte. 100 near Villa Ridge to Rte. 100 in Wildwood.	\$1,891	\$1,606	-15.07%
				Rie. 100 III Wildwood.	PE \$3	\$0	\$ Difference
					CE: \$121	\$98	\$ -285
		Completion 6/5/2009			CN: \$1,767	\$1,508	
		6/5/2009	Reason(s):	The cost deviated from the actual cost due to practical	RW Inc: \$0	\$0	
			. ,	design after the project was programmed, recent	RW: \$0	\$0	CN Award Cost + Cont. \$1,392
				changes in market prices for project components, and	Utilities \$0	<i>\$0</i>	COSt + COM. \$1,072
				lower than expected inspection costs.	NonContract \$0	\$0	
					Other:	\$0	
					Budget Transfer:	\$0	
Franklin	Т	6S1007	3/2006	Replace railroad bridge at Labadie. \$290,000 will be distributed to Central Midland R.R. for construction of	\$4,183	\$5,153	23.19%
				siding track by agreement. Project involves R.R. bridge	PE \$890	<i>\$708</i>	\$ Difference
				461.	CE: \$187	\$317	\$ 970
		Completion			CN: \$2,723	\$3,266	•
		12/5/2008	Reason(s):	The cost estimate deviated from the actual cost due to	RW Inc: \$0	<i>\$77</i>	
			. ,	higher than expected right of way costs, utilities, and	RW: \$383	\$640	CN Award Cost + Cont. \$3,188
				additional requirements after estimates were	Utilities \$0	\$144	COST + COM. \$5,100
				established.	NonContract \$0	\$1	
					Other:	\$0	
					Budget Transfer:	\$0	
Franklin	Т	6S1675	7/2006	Replace bridge at Labadie Creek 0.25 mile east of Rte. MM. Project involves bridge X92.	\$1,951	\$1,658	-15.02%
				ivivi. Project involves bridge A92.	PE \$202	\$261	\$ Difference
					CE : \$92	<i>\$276</i>	\$ -293
		Completion 11/19/2008			CN: \$1,341	\$1,061	
		11/19/2008	Reason(s):	The cost estimate deviated from the actual cost due to	RW Inc: \$46	\$29	
			. ,	practical design after the project was programmed and	RW: \$258	\$31	CN Award Cost + Cont. \$1,085
				lower right of way costs.	Utilities \$12	<i>\$0</i>	CO31 + CO111. φ1,003
					NonContract \$0	<i>\$0</i>	
					Other:	\$0	
					Budget Transfer:	\$0	

RSMo.21.795.3.(6)

(Dollars in Thousands)

County	Route	Job Number	Award Date	Description of Improvement / Location	Estimate	Cost to Complete	Percent Difference
Jefferson	141	6P2172	2/2008	Slide repair at Rte. 21.	\$310	\$86	-72.26%
					PE \$10	\$26	\$ Difference
		0			CE: \$19	\$27	\$ -224
		Completion 2/4/2009			CN: \$281	\$33	
		2/4/2009	Reason(s):	The cost estimate deviated from the actual cost due to	RW Inc: \$0	\$0	
				redesigns.	RW: \$0	\$0	CN Award Cost + Cont. \$39
					Utilities \$0	\$0	COSI + COM. 457
					NonContract \$0	\$0	
					Other:	\$0	
					Budget Transfer:	\$0	
Jefferson	21	6P0876	5/2006	Paving from Hayden Road to Rte. A. \$496,000 2005	\$20,587	\$24,621	19.59%
				Appropriation funds (demo).	PE \$3,782	\$4,957	\$ Difference
					CE: \$235	<i>\$52</i>	\$ 4034
		Completion			CN: \$3,429	\$2,306	
		11/19/2008	Reason(s):	The cost estimate deviated from the actual cost due to	RW Inc: \$192	\$589	
			()	redesigns and higher than expected right of way and	RW: \$12,749	\$16,430	CN Award Cost + Cont. \$3,948
				utility costs.	Utilities \$200	<i>\$286</i>	COSI + COΠ. Ψ3,740
					NonContract \$0	\$0	
					Other:	\$0	
					Budget Transfer:	\$0	
Jefferson	21	6P0876J	5/2006	Grading, drainage and four new bridges from Hayden Road to Rte. A. \$6 million SAFETEA-LU earmark - not	\$10,955	\$11,708	6.87%
				additional funds to district.	PE \$1,154	\$764	\$ Difference
					CE: \$597	<i>\$729</i>	\$ 753
		Completion 11/19/2008			CN: \$8,704	\$10,003	
		11/19/2008	Reason(s):	The project cost to complete was within +/- 10 percent	RW Inc: \$0	<i>\$0</i>	
			, ,	of the estimate.	RW: \$0	\$0	CN Award Cost + Cont.\$11,043
					Utilities \$500	\$212	
					NonContract \$0	<i>\$0</i>	
					Other:	\$0	
					Budget Transfer:	\$0	

9/29/2009 **MoDOT** Page 59

RSMo.21.795.3.(6)

(Dollars in Thousands)

County	Route	Job Number	Award Date	Description of Improvement / Location	Estimate	Cost to Complete	Percent Difference
Jefferson	55	611787	3/2008	Replace bridge, add left-turn lane and improve shoulders at I-55 west outer road over Rock Creek.	\$2,064	\$2,087	1.11%
				Project involves bridge R0131.	PE \$320	<i>\$164</i>	\$ Difference
		Cammiatian			CE: \$111	\$318	\$ 23
		Completion 5/20/2009			CN: \$1,623	\$1,606	
		3/20/2009	Reason(s):	The project cost to complete was within +/- 10 percent	RW Inc: \$10	\$0	
				of the estimate.	RW: \$0	<i>\$0</i>	CN Award Cost + Cont. \$1,496
					Utilities \$0	\$0	Cost + Com. \$1,110
				NonContract \$0	\$0		
					Other:	\$0	
					Budget Transfer:	\$0	
Jefferson	55	612108	9/2007	Install median guard cable from Rte. 61 to Rte. M.	\$764	\$864	13.09%
				Funded by statewide safety funds and \$57,000 from Citizens for Safe Medians.	PE \$55	\$19	\$ Difference
					CE: \$46	<i>\$75</i>	\$ 100
		Completion			CN: \$663	<i>\$769</i>	,
		9/5/2008	Reason(s):	The cost estimate deviated from the actual cost due to	RW Inc: \$0	<i>\$0</i>	
			(-)	additional requirements after estimates were	RW: \$0	<i>\$0</i>	CN Award Cost + Cont. \$792
				established.	Utilities \$0	\$0	COSI + COIII. \$772
					NonContract \$0	\$0	
					Other:	\$0	
					Budget Transfer:	\$0	
Jefferson	61	6S1903	3/2008	Add dual left-turn lane from eastbound Rte. 61/67 to	\$1,262	\$1,727	36.85%
				westbound Richardson Road and dual right-turn lane from eastbound Richardson Road to southbound Rte.	PE \$110	<i>\$124</i>	\$ Difference
				61/67.	CE : \$56	<i>\$259</i>	\$ 465
		4/20/2009			CN: \$816	<i>\$731</i>	
		4/20/2009	Reason(s):	The cost estimate deviated from the actual cost due to	RW Inc: \$0	<i>\$26</i>	
			, ,	higher than expected engineering costs and right of	RW: \$177	\$489	CN Award Cost + Cont. \$731
				way costs.	Utilities \$103	\$99	COSI + COIII. \$751
					NonContract \$0	\$0	
					Other:	\$0	
					Budget Transfer:	\$0	

9/29/2009 **MoDOT** Page 60

RSMo.21.795.3.(6)

(Dollars in Thousands)

County	Route	Job Number	Award Date	Description of Improvement / Location	Estimate	Cost to Complete	Percent Difference
Jefferson	61	6S1963	2/2008	Bridge improvements over Joachim Creek. Project involves bridge K0294R.	\$863	\$768	-11.01%
				involves bridge No254N.	PE \$45	<i>\$45</i>	\$ Difference
		0			CE: \$53	\$79	\$ -95
		Completion 11/19/2008			CN: \$765	\$643	
		11/19/2008	Reason(s):	The cost estimate deviated from the actual cost due to	RW Inc: \$0	\$0	
				practical design after the project was programmed.	RW: \$0	\$0	CN Award Cost + Cont. \$675
					Utilities \$0	\$0	COST / COM. \$676
					NonContract \$0	\$0	
					Other:	\$0	
					Budget Transfer:	\$0	
Jefferson	Α	6S1704	7/2007	Rehabilitate pavement from Collins to Rte. 21.	\$777	\$472	-38.87%
					PE \$120	\$14	\$ Difference
					CE: \$42	\$34	\$ -302
		Completion 9/5/2008			CN: \$615	\$420	
			Reason(s):	The cost estimate deviated from the actual cost due to	RW Inc: \$0	\$0	
				practical design after the project was programmed and	RW: \$0	\$0	CN Award Cost + Cont. \$459
				lower engineering costs.	Utilities \$0	\$0	COST + COIII. \$457
					NonContract \$0	\$4	
					Other:	<i>\$0</i>	
					Budget Transfer:	\$0	
Jefferson	А	6S1786	7/2007	Rehabilitate 3 bridges, lengthen eastbound right-turn lanes, minor shoulder replacement and provide lighting	\$2,428	\$1,814	-25.29%
				from 0.7 mile west of Rte. P to 0.4 mile east of Rte. P.	PE \$156	\$103	\$ Difference
				Project involves bridges A2896, A2897, and A2898.	CE: \$145	\$140	\$ -614
		Completion 9/5/2008			CN: \$2,117	\$1,571	
		9/3/2008	Reason(s):	The cost estimate deviated from the actual cost due to	RW Inc: \$0	\$0	
			, ,	practical design after the project was programmed and	RW: \$0	\$0	CN Award Cost + Cont. \$1,712
				unexpected change orders.	Utilities \$5	<i>\$0</i>	υσι + υσιι. φ1,/12
					NonContract \$5	\$0	
					Other:	\$0	
					Budget Transfer:	\$0	

9/29/2009 **MoDOT** Page 61

RSMo.21.795.3.(6)

(Dollars in Thousands)

County	Route	Job Number	Award Date	Description of Improvement / Location	Estimate	Cost to Complete	Percent Difference
Jefferson	А	6S2177	6/2008	Replace span-wire signal with mast arm system at Collins Drive.	\$291	\$330	13.40%
				Commis Drive.	PE \$50	\$20	\$ Difference
		0			CE : \$15	<i>\$132</i>	\$ 39
		Completion 5/20/2009			CN: \$222	\$178	
		3/20/2009	Reason(s):	The cost deviated from the actual cost due to higher	RW Inc: \$0	\$0	
				than expected inspection costs.	RW: \$0	\$0	CN Award Cost + Cont. \$188
					Utilities \$4	\$0	COST / COM. \$100
					NonContract \$0	\$0	
					Other:	\$0	
					Budget Transfer:	\$0	
Jefferson	BB	6S1783	10/2007	Replace various box culverts on Rte. BB from east of	\$1,868	\$1,545	-17.29%
				Rte. 30 to west of Rte. 21.	PE \$180	\$374	\$ Difference
					CE: \$105	\$191	\$ -323
		Completion			CN: \$1,530	\$895	*
		4/6/2009	Reason(s):	The cost estimate deviated from the actual cost due to	RW Inc: \$1	<i>\$56</i>	
			(1)	redesigns.	RW: \$1	<i>\$26</i>	CN Award Cost + Cont. \$1,023
					Utilities \$51	\$0	COST + COIII. \$1,023
					NonContract \$0	\$3	
					Other:	\$0	
					Budget Transfer:	\$0	
Jefferson	BB	6S1888	10/2007	Realign roadway at Olde Baker School Lane.	\$800	\$352	-56.00%
					PE \$80	\$69	\$ Difference
					CE: \$43	\$22	\$ -448
		Completion			CN: \$627	\$240	
		4/6/2009	Reason(s):	The cost estimate deviated from the actual cost due to	RW Inc: \$0	\$3	
			(-)-	redesigns.	RW: \$35	\$19	CN Award Cost + Cont. \$280
				-	Utilities \$15	<i>\$0</i>	CUST + CUIII. \$200
					NonContract \$0	\$0	
					Other:	\$ <i>0</i>	
					Budget Transfer:	<i>\$0</i>	

9/29/2009 **MoDOT** Page 62

RSMo.21.795.3.(6)

(Dollars in Thousands)

County	Route	Job Number	Award Date	Description of Improvement / Location	Estimate	Cost to Complete	Percent Difference
Jefferson	BB	6S1911	10/2007	Rehabilitate bridge over Sand Creek south of Regina Road. Project involves bridge R0486.	\$518	\$406	-21.62%
				Road. 1 Toject involves bridge Ro400.	PE \$160	\$79	\$ Difference
		Commission			CE: \$23	\$36	\$ -112
		Completion 4/6/2009			CN: \$335	\$290	
		4/0/2009	Reason(s):	The cost estimate deviated from the actual cost due to	RW Inc: \$0	\$0	
				redesigns and lower than expected design cost.	RW: \$0	\$0	CN Award Cost + Cont. \$307
					Utilities \$0	\$0	cost / com. voor
					NonContract \$0	\$0	
					Other:	\$0	
					Budget Transfer:	\$0	
Jefferson	F	6L0800C	6/2007	Thin lift overlay and asphalt pavement repair from Rte. O to end of state maintenance.	\$407	\$333	-18.18%
				O to end of state maintenance.	PE \$20	\$2	\$ Difference
					CE : \$25	<i>\$53</i>	\$ -74
		Completion 10/6/2008			CN: \$362	\$279	
		10/6/2008	Reason(s):	The cost estimate deviated from the actual cost due to	RW Inc: \$0	\$0	
			. ,	redesigns and unexpected change orders.	RW: \$0	\$0	CN Award Cost + Cont. \$300
					Utilities \$0	\$0	COST + COIII. \$500
					NonContract \$0	\$0	
					Other:	\$0	
					Budget Transfer:	\$0	
Jefferson	FF	6L0800B	6/2007	Thin lift overlay and asphalt pavement repair from Rte. W to Rte. F.	\$420	\$344	-18.10%
				W to Ixte. I .	PE \$10	\$2	\$ Difference
					CE : \$26	\$21	\$ -76
		Completion 10/6/2008			CN: \$384	\$321	
		10/0/2008	Reason(s):	The cost estimate deviated from the actual cost due to	RW Inc: \$0	\$0	
			, ,	redesigns and lower engineering costs.	RW: \$0	\$0	CN Award Cost + Cont. \$337
					Utilities \$0	\$0	COST + COIII. \$337
					NonContract \$0	\$0	
					Other:	\$0	
					Budget Transfer:	\$0	

9/29/2009 **MoDOT** Page 63

RSMo.21.795.3.(6)

(Dollars in Thousands)

County	Route	Job Number	Award Date	Description of Improvement / Location	Estimate	Cost to Complete	Percent Difference
Jefferson	М	6P1777	6/2007	U-turns, signing and lighting at Moss Hollow Road and Old Lemay Ferry Road.	\$387	\$578	49.35%
				Old Lemay Ferry Road.	PE \$60	<i>\$65</i>	\$ Difference
		0			CE : \$21	<i>\$76</i>	\$ 191
		Completion 8/6/2008			CN: \$306	\$410	
		0/0/2006	Reason(s):	The cost estimate deviated from the actual cost due to	RW Inc: \$0	\$0	
				additional requirements after estimates were	RW: \$0	\$0	CN Award Cost + Cont. \$377
				established and higher than expected engineering	Utilities \$0	\$0	COSI + COIII. \$577
				costs.	NonContract \$0	<i>\$28</i>	
					Other:	\$0	
					Budget Transfer:	\$0	
St. Charles	364	6U0803L	7/1999	Bridge deck and concrete girders for Missouri River	\$18,598	\$28,354	52.46%
				Bridge on the Page Avenue extension in the St. Louis area. Project involves bridge A-5585.	PE \$8	<i>\$151</i>	\$ Difference
				,,	CE: \$1,183	<i>\$576</i>	\$ 9756
		Completion			CN: \$17,407	\$27,627	*
		10/21/2008	Reason(s):	The cost estimate deviated from the actual cost due to	RW Inc: \$0	\$0	
			(,,	recent changes in market prices for project	RW: \$0	<i>\$0</i>	CN Award Cost + Cont.\$28,368
				components and higher than expected design cost.	Utilities \$0	<i>\$0</i>	COSt + COIII. \$20,300
				The increase is due to higher than expected steel prices and only one bid on the project.	NonContract \$0	<i>\$0</i>	
				prices and only one sid on the project.	Other:	\$0	
					Budget Transfer:	\$0	
St. Charles	364	6U1028R	3/2008	Building demolition and asbestos abatement along	\$70	\$65	-7.14%
				existing Rte 94 at Harvest Drive.	PE \$5	\$9	\$ Difference
					CE : \$4	\$4	\$ -5
		Completion 1/7/2009			CN: \$61	<i>\$53</i>	
		1///2009	Reason(s):	The project cost to complete was within +/- 10 percent	RW Inc: \$0	\$0	
			, ,	of the estimate.	RW: \$0	\$0	CN Award Cost + Cont. \$54
					Utilities \$0	<i>\$0</i>	COSI + COIII. \$34
					NonContract \$0	\$0	
					Other:	\$0	
					Budget Transfer:	\$0	

9/29/2009 **MoDOT** Page 64

RSMo.21.795.3.(6)

(Dollars in Thousands)

County	Route	Job Number	Award Date	Description of Improvement / Location	Estimate	Cost to Complete	Percent Difference
St. Charles	370	6U0759N	12/2004	Grading and paving for relocation of Boschertown Road and grading to correct creek channel near intersection of	\$6,649	\$8,367	25.84%
				Boschertown Road and Little Hills Expressway.	PE \$198	\$350	\$ Difference
		Completion			CE: \$148	<i>\$322</i>	\$ 1718
		4/6/2009			CN: \$2,185	\$2,119	
		4/0/2007	Reason(s):	The cost estimate deviated from the actual cost due to	RW Inc: \$0	<i>\$112</i>	CAL Assembly
				higher than expected right of way and engineering	RW: \$4,118	<i>\$5,432</i>	CN Award Cost + Cont. \$1,694
				costs.	Utilities \$0	<i>\$32</i>	0031 7 00711. 4 1751 1
					NonContract \$0	\$0	
					Other:	\$0	
					Budget Transfer:	\$0	
St. Charles	40	6P0672	2/2006	Grading, paving, bridges and ITS from east of Rte. DD	\$51,633	\$69,419	34.45%
				to 0.3 mile west of Rte. K. Project involves bridges A1458, J994, A6753, A6752, K348. Involves new lanes,	PE \$3,829	\$4,947	\$ Difference
				outer roads to convert existing roadway to interstate	CE: \$1,416	\$1,111	\$ 17786
		Completion 5/6/2009		standards.	CN: \$21,030	\$17,636	
		3/0/2007	Reason(s):	The cost estimate deviated from the actual cost due to	RW Inc: \$884	\$668	
				higher than expected right of way, utility, and design	RW: \$24,425	\$44,830	CN Award Cost + Cont.\$18,710
				costs.	Utilities \$49	\$227	0031 7 00711.4 1071 10
					NonContract \$0	\$0	
					Other:	\$0	
					Budget Transfer:	\$0	
St. Charles	40	6P0672D	6/2003	Add lanes and upgrade to freeway from east of Lake St. Louis Blvd. to east of Page Avenue interchange.	\$23,565	\$23,401	-0.70%
				Upgrade to interstate standards.	PE \$1,210	\$447	\$ Difference
		Campletian			CE: \$1,160	\$1,060	\$ -164
		8/21/2008			CN: \$17,075	<i>\$17,586</i>	
		0/21/2000	Reason(s):	The project cost to complete was within +/- 10 percent	RW Inc: \$0	\$13	CAL Assembly
				of the estimate.	RW: \$0	<i>\$0</i>	CN Award Cost + Cont.\$17,449
					Utilities \$4,120	<i>\$4,295</i>	Service of the servic
					NonContract \$0	\$1	
					Other:	\$0	
					Budget Transfer:	\$0	

9/29/2009 **MoDOT** Page 65

RSMo.21.795.3.(6)

(Dollars in Thousands)

County	Route	Job Number	Award Date	Description of Improvement / Location	Estimate	Cost to Complete	Percent Difference
St. Charles	40	6P0672K	6/2003	Construct new collector road from future north outer road to Henke Road from west of Page Avenue to	\$2,566	\$2,092	-18.47%
				Henke Road. Right of way donated by City of Lake St.	PE \$160	\$6	\$ Difference
		0		Louis/St. Charles Road Board.	CE: \$153	\$88	\$ -474
		Completion 8/21/2008			CN: \$2,253	\$1,998	
		6/21/2006	Reason(s):	The cost estimate deviated from the actual cost due to	RW Inc: \$0	\$0	
				lower than expected engineering costs and redesigns.	RW: \$0	\$0	CN Award Cost + Cont. \$2,081
					Utilities \$0	<i>\$0</i>	COSt 7 COM: \$2,007
					NonContract \$0	<i>\$0</i>	
					Other:	\$0	
					Budget Transfer:	\$0	
St. Charles	40	6P2100	4/2008	Construct an eastbound off-ramp at Missouri Research	\$743	\$634	-14.67%
				Park interchange. Cost Share project with Missouri Research Park. MoDOT's maximum contribution is	PE \$250	<i>\$95</i>	\$ Difference
				\$541,075 in 2008.	CE: \$32	\$92	\$ -109
		Completion			CN: \$461	\$446	*
		4/20/2009	Reason(s):	The cost estimate deviated from the actual cost due to	RW Inc: \$0	\$1	
			(-,	lower than expected design cost.	RW: \$0	\$0	CN Award Cost + Cont. \$415
					Utilities \$0	<i>\$0</i>	COSI + COIII. \$415
					NonContract \$0	\$0	
					Other:	\$0	
					Budget Transfer:	\$0	
St. Charles	61	6P1792	11/2007	Widen and rehabilitate bridge 4.1 miles north of I-70 at McCoy Creek. Project involves bridges H141 and A2698.	\$1,819	\$1,406	-22.70%
				Wiccoy Creek. Project involves bridges F141 and A2090.	PE \$225	<i>\$182</i>	\$ Difference
					CE : \$102	\$190	\$ -413
		Completion 1/7/2009			CN: \$1,492	\$1,034	
		1///2009	Reason(s):	The cost estimate deviated from the actual cost due to	RW Inc: \$0	\$0	
				practical design after the project was programmed.	RW: \$0	\$0	CN Award Cost + Cont. \$1,088
					Utilities \$0	<i>\$0</i>	
					NonContract \$0	\$0	
					Other:	\$0	
					Budget Transfer:	\$0	

RSMo.21.795.3.(6)

(Dollars in Thousands)

County	Route	Job Number	Award Date	Description of Improvement / Location	Estimate	Cost to Complete	Percent Difference
St. Charles	67	6P1814	6/2007	Seal bridge deck to extend life of Mississippi River bridge at Alton, IL. Cost shown is MoDOT's share.	\$82	\$0	-100.00%
				Project involves bridge A4278 and will be let by Illinois.	PE \$2	\$0	\$ Difference
		C			CE : \$5	\$0	\$ -82
		7/30/2008			CN: \$75	\$0	
		773072000	Reason(s):	The cost estimate deviated from the actual cost due to	RW Inc: \$0	<i>\$0</i>	CAL Assessed
				coordination with outside agencies. After bids were	RW: \$0	<i>\$0</i>	CN Award Cost + Cont. \$84
				too high, IDOT completed the project with their own forces and did not charge MoDOT.	Utilities \$0	\$0	Cost / com. 40 /
				loices and did not charge MoDOT.	NonContract \$0	\$0	
					Other:	\$0	
					Budget Transfer:	\$0	
St. Charles	70	610736	2/2003	Grading, paving, bridges, retaining wall and resurface	\$11,615	\$13,077	12.59%
			i	from Rte. 40/61 to 0.1 mile west of Lake St. Louis interchange. 6l0736E split from this project. The project	PE \$1,173	\$1,006	\$ Difference
				involves adding median lanes on I-70 and bridges L-	CE: \$658	<i>\$468</i>	\$ 1462
		Completion 10/6/2008		206 and L-709.	CN: \$9,689	\$11,504	
			Reason(s):	The cost estimate deviated from the actual cost due to	RW Inc: \$0	\$0	
				additional requirements after estimates were	RW: \$0	\$0	CN Award Cost + Cont.\$10,925
				established. Overruns include significant changes to	Utilities \$95	\$99	0031 7 00111.410,720
				asphalt quantities and added work to north outer road.	NonContract \$0	<i>\$0</i>	
					Other:	\$1	
					Budget Transfer:	\$0	
St. Charles	70	610736C	2/2003	Grading, paving, bridge and ramp widening, signals and lighting at the Lake St. Louis interchange. Project	\$3,417	\$3,576	4.65%
				involves bridge A-851R. Relates to 610736 and 610736D.	PE \$210	<i>\$158</i>	\$ Difference
				-	CE : \$204	<i>\$120</i>	\$ 159
		Completion 10/6/2008			CN: \$3,003	\$3,296	
		10/0/2008	Reason(s):	The project cost to complete was within +/- 10 percent	RW Inc: \$0	\$0	
				of the estimate.	RW: \$0	\$0	CN Award Cost + Cont. \$2,633
					Utilities \$0	\$3	CO3ι + COΠι. Ψ2,000
					NonContract \$0	<i>\$0</i>	
					Other:	\$0	
					Budget Transfer:	\$0	

RSMo.21.795.3.(6)

(Dollars in Thousands)

		Job	Award	T	T (Bonaro n	Cost to	Percent
County	Route	Number	Date	Description of Improvement / Location	Estimate	Complete	Difference
St. Charles	70	610950	1/2006	Grading, paving, bridges, signals, signing and lighting at Rte. 94 interchange. Project involves bridges L-876 and	\$27,585	\$26,490	-3.97%
				L-876R.	PE \$3,270	\$3,073	\$ Difference
		Completion			CE: \$1,269	<i>\$1,638</i>	\$ -1095
		4/20/2009			CN: \$18,493	<i>\$18,264</i>	
		4/20/2007	Reason(s):	The project cost to complete was within +/- 10 percent	RW Inc: \$0	\$119	CAL Assembly
				of the estimate.	RW: \$3,457	\$3,242	CN Award Cost + Cont.\$18,589
					Utilities \$1,096	\$146	
					NonContract \$0	\$7	
					Other:	\$0	
					Budget Transfer:	\$0	
St. Charles	70	611444	12/2003	Rehabilitate eastbound and westbound bridges at 5th	\$724	\$765	5.66%
				Street in St. Charles. To be let in combination with 610950D. Project involves bridges A-3582 and A-3583.	PE \$30	<i>\$15</i>	\$ Difference
		0			CE : \$44	<i>\$76</i>	\$ 41
		3/19/2009			CN: \$650	\$674	
		3/1//2007	Reason(s):	The project cost to complete was within +/- 10 percent	RW Inc: \$0	\$0	
				of the estimate.	RW: \$0	\$0	CN Award Cost + Cont. \$693
					Utilities \$0	<i>\$0</i>	0031 / 00111. +=+=
					NonContract \$0	<i>\$0</i>	
					Other:	\$0	
					Budget Transfer:	\$0	
St. Charles	70	611531	6/2006	Construct auxiliary lane westbound only from east of T.R. Hughes to Rte. 79. Maximum CMAQ Funding is	\$4,777	\$3,573	-25.20%
				\$3,356,000. St. Charles Co. is funding \$200,000 PE to	PE \$500	\$89	\$ Difference
		0		continue designing the westbound auxiliary lanes from	CE : \$275	\$160	\$ -1204
		7/7/2008		TR Hughes to Rte	CN: \$4,002	\$3,324	
		77772008	Reason(s):	The cost estimate deviated from the actual cost due to	RW Inc: \$0	\$0	24.4
				practical design after the project was programmed and	RW: \$0	\$0	CN Award Cost + Cont. \$3,031
				lower engineering costs.	Utilities \$0	<i>\$0</i>	0001 / 00111. 40/001
					NonContract \$0	\$0	
					Other:	\$0	
					Budget Transfer:	\$0	
		•					

9/29/2009 **MoDOT** Page 68

RSMo.21.795.3.(6)

(Dollars in Thousands)

County	Route	Job Number	Award Date	Description of Improvement / Location	Estimate	Cost to Complete	Percent Difference
St. Charles	70	611591	2/2003	Pavement repair, milling, and resurfacing east of Wentzville Parkway to west of Rte. Z. To be let in	\$1,547	\$1,159	-25.08%
				combination with 610736 and 610736C.	PE \$117	\$1	\$ Difference
		Campletian			CE : \$91	<i>\$32</i>	\$ -388
		Completion 10/6/2008			CN: \$1,339	<i>\$1,125</i>	
		10/0/2008	Reason(s):	The cost estimate deviated from the actual cost due to	RW Inc: \$0	\$0	
				lower than expected engineering costs and unexpected	RW: \$0	\$0	CN Award Cost + Cont. \$1,470
				change orders.	Utilities \$0	\$0	COSt + COM: \$1,110
					NonContract \$0	\$0	
					Other:	\$0	
					Budget Transfer:	\$0	
St. Charles	70	611936	4/2007	Add auxiliary lane eastbound only and rehabilitate	\$7,297	\$4,610	-36.82%
			existing eastbound I-70 bridge at Dardenne Drive from Rte. 79 to east of Mid Rivers Mall Drive. Maximum	PE \$600	\$480	\$ Difference	
				CMAQ funding is \$4,273,240. Project involves bridge	CE : \$424	\$353	\$ -2687
		Completion		G0336.	CN: \$6,173	\$3,777	*
		1/22/2009	Reason(s):	The cost estimate deviated from the actual cost due to	RW Inc: \$0	\$0	
			(-)	practical design after the project was programmed.	RW: \$0	<i>\$0</i>	CN Award Cost + Cont. \$3,891
					Utilities \$100	<i>\$0</i>	COST + COIII. \$5,091
					NonContract \$0	\$0	
					Other:	\$0	
					Budget Transfer:	\$0	
St. Charles	70	611995	8/2007	Addition of a dual right turn lane to the westbound off- ramp at Wentzville Parkway.	\$362	\$402	11.05%
				Tamp at Wentzville Farkway.	PE \$30	<i>\$26</i>	\$ Difference
					CE : \$20	\$70	\$ 40
		Completion 12/5/2008			CN: \$286	\$306	
		12/3/2008	Reason(s):	The cost estimate deviated from the actual cost due to	RW Inc: \$0	<i>\$0</i>	
				higher than expected inspection costs and change	RW: \$1	<i>\$0</i>	CN Award Cost + Cont. \$257
				orders.	Utilities \$25	<i>\$0</i>	COSI + COIII. #207
					NonContract \$0	\$0	
					Other:	\$0	
					Budget Transfer:	\$0	

9/29/2009 **MoDOT** Page 69

RSMo.21.795.3.(6)

(Dollars in Thousands)

County	Route	Job Number	Award Date	Description of Improvement / Location	Estimate	Cost to Complete	Percent Difference
St. Charles	70	611999	6/2008	Add a southbound right turn lane to the I-70 westbound on-ramp and add a dual left turn lane to the eastbound I-	\$485	\$707	45.77%
				70 on-ramp at Wentzville Parkway. Right of way will be	PE \$40	\$69	\$ Difference
		C		donated by TDD.	CE: \$29	\$74	\$ 222
		Completion 5/20/2009			CN: \$416	<i>\$563</i>	
		3/20/2009	Reason(s):	The cost estimate deviated from the actual due to	RW Inc: \$0	\$1	
				recent changes in market prices for project	RW: \$0	\$0	CN Award Cost + Cont. \$536
				components and higher than expected engineering	Utilities \$0	<i>\$0</i>	COSI / COM. \$000
				costs.	NonContract \$0	<i>\$0</i>	
					Other:	\$0	
					Budget Transfer:	\$0	
St. Charles	70	612051	6/2007	Add an auxiliary lane on I-70 eastbound from T.R.	\$1,463	\$1,010	-30.96%
				Hughes to Rte. 79. Maximum CMAQ funding \$1,630,560.	PE \$100	<i>\$70</i>	\$ Difference
				¥ //	CE : \$88	\$93	\$ -453
		Completion			CN: \$1,275	\$846	*
		12/19/2008	Reason(s):	The cost estimate deviated from the actual cost due to	RW Inc: \$0	\$0	
			(-,	practical design after the project was programmed.	RW: \$0	<i>\$0</i>	CN Award Cost + Cont. \$852
					Utilities \$0	<i>\$0</i>	COSI + COIII. \$032
					NonContract \$0	\$0	
					Other:	<i>\$0</i>	
					Budget Transfer:	\$0	
St. Charles	70	612052	6/2007	Add an auxiliary lane on I-70 eastbound from Rte. K/M	\$1,388	\$1,014	-26.95%
				to T.R. Hughes. Maximum CMAQ funding - \$954,160.	PE \$80	<i>\$52</i>	\$ Difference
					CE: \$84	\$12	\$ -374
		Completion			CN: \$1,224	<i>\$951</i>	
		12/19/2008	Reason(s):	The cost estimate deviated from the actual cost due to	RW Inc: \$0	\$0	
			, ,	practical design after the project was programmed and	RW: \$0	\$0	CN Award Cost + Cont. \$924
				lower engineering costs.	Utilities \$0	<i>\$0</i>	CUSI + CUIII. \$724
					NonContract \$0	\$0	
					Other:	\$0	
					Budget Transfer:	\$0	

9/29/2009 **MoDOT** Page 70

RSMo.21.795.3.(6)

(Dollars in Thousands)

County	Route	Job Number	Award Date	Description of Improvement / Location	Estimate	Cost to Complete	Percent Difference
St. Charles	70	612155	5/2008	Install new traffic signal facilities and fiber interconnect system to the immediate signals to the east and west of	\$243	\$241	-0.82%
				the intersection at Shady Springs Road/Ehlmann Road.	PE \$25	\$28	\$ Difference
		C		Cost participation project with the City of St. Peters.	CE: \$14	\$59	\$ -2
		3/19/2009			CN: \$204	<i>\$153</i>	
		3/19/2009	Reason(s):	The project cost to complete was within +/- 10 percent	RW Inc: \$0	\$0	
				of the estimate.	RW: \$0	\$0	CN Award Cost + Cont. \$159
					Utilities \$0	\$0	Cost / Com. 4101
					NonContract \$0	\$0	
					Other:	\$0	
					Budget Transfer:	\$0	
St. Charles	70	612180	7/2008	Replace span-wire signal with mast arm system at	\$255	\$111	-56.47%
				Jungermann Road.	PE \$60	\$10	\$ Difference
					CE: \$12	\$11	\$ -144
		Completion 5/20/2009			CN: \$174	\$90	
		5/20/2009	Reason(s):	The cost deviated from the actual cost due to	RW Inc: \$0	<i>\$0</i>	
				competition among contractors, recent changes in	RW: \$0	\$0	CN Award Cost + Cont. \$97
				market prices for project components, and lower than	Utilities \$5	<i>\$0</i>	COST + COIII. 477
				expected design costs.	NonContract \$4	<i>\$0</i>	
					Other:	\$0	
					Budget Transfer:	\$0	
St. Charles	79	6P1532	2/2006	Replace existing bridges over Hostetter, Peruque and Belleau Creek 1.3 miles, 4 miles and 5.2 miles north of I-	\$5,340	\$6,488	21.50%
				70. Project involves bridges L-503R, L-504R and L-	PE \$336	\$534	\$ Difference
		C		505R.	CE: \$316	<i>\$569</i>	\$ 1148
		Completion 12/19/2008			CN: \$4,607	\$5,321	
		12/17/2000	Reason(s):	The cost estimate deviated from the actual cost due to	RW Inc: \$0	\$10	CAL Assessed
				additional requirements after estimates were	RW: \$81	<i>\$52</i>	CN Award Cost + Cont. \$5,318
				established and higher than expected engineering	Utilities \$0	\$2	0031 7 00111. \$0,010
				costs.	NonContract \$0	\$0	
					Other:	\$0	
					Budget Transfer:	\$0	

RSMo.21.795.3.(6)

(Dollars in Thousands)

County	Route	Job Number	Award Date	Description of Improvement / Location	Estimate	Cost to Complete	Percent Difference
St. Charles	94	610950D	12/2003	Grading, paving, replace bridge, signals, signing and lighting at Rte. I-70 and Rte. 94 interchange. Project	\$7,253	\$6,787	-6.42%
				split from 610950. To be let in combination with 611444.	PE \$547	\$20	\$ Difference
		0		Replace bridges L-876 and L-876R with one structure.	CE : \$408	<i>\$728</i>	\$ -466
		3/19/2009			CN: \$5,998	\$6,033	
		3/19/2009	Reason(s):	The project cost to complete was within +/- 10 percent	RW Inc: \$0	\$0	
				of the estimate.	RW: \$0	\$0	CN Award Cost + Cont. \$6,129
					Utilities \$300	<i>\$0</i>	COST + COM. \$0,127
					NonContract \$0	<i>\$5</i>	
					Other:	\$0	
					Budget Transfer:	\$0	
St. Charles	94	6P1825	4/2006	Widen for a dual left lane from westbound Rte. 94 to	\$1,507	\$1,645	9.16%
				Pralle Lane. \$264,000 funding from City of St. Charles for improvements to Pralle Lane.	PE \$100	\$3	\$ Difference
					CE: \$84	\$171	\$ 138
		Completion			CN: \$1,223	\$1,471	*
		8/7/2008	Reason(s):	The project cost to complete was within +/- 10 percent	RW Inc: \$0	\$0	
			(1)	of the estimate.	RW: \$0	<i>\$0</i>	CN Award Cost + Cont. \$1,451
					Utilities \$100	\$0	COST + COIII. \$1,431
					NonContract \$0	\$0	
					Other:	\$0	
					Budget Transfer:	\$0	
St. Charles	94	6S1599	2/2007	Replace bridge at Sehrt Creek and Rte. 94. Project	\$2,544	\$1,772	-30.35%
				involves bridge T401.	PE \$350	<i>\$282</i>	\$ Difference
					CE: \$102	\$211	\$ -772
		Completion			CN: \$1,492	<i>\$1,154</i>	
		7/7/2008	Reason(s):	The cost estimate deviated from the actual cost due to	RW Inc: \$0	\$15	
			, ,	practical design after the project was programmed.	RW: \$500	<i>\$78</i>	CN Award Cost + Cont. \$1,210
					Utilities \$100	<i>\$33</i>	CUSI + CUIII. φ1,210
					NonContract \$0	\$0	
					Other:	\$0	
					Budget Transfer:	\$0	

9/29/2009 **MoDOT** Page 72

RSMo.21.795.3.(6)

(Dollars in Thousands)

County	Route	Job Number	Award Date	Description of Improvement / Location	Estimate	Cost to Complete	Percent Difference
St. Charles	94	6S1864	1/2008	Pavement treatment from Rte. D to Rte. 40 and outer road south of Rte. 94.	\$1,298	\$781	-39.83%
				Todu South of Rie. 54.	PE \$250	\$62	\$ Difference
					CE : \$67	\$80	\$ -517
		3/19/2009			CN: \$981	\$639	
		3/19/2009	Reason(s):	The cost estimate deviated from the actual cost due to	RW Inc: \$0	\$0	
				competition among contractors, lower than expected	RW: \$0	\$0	CN Award Cost + Cont. \$609
				design costs and practical design after the project was	Utilities \$0	<i>\$0</i>	COSI + COM. 4007
				programmed.	NonContract \$0	\$0	
					Other:	\$0	
					Budget Transfer:	\$0	
St. Charles	94	6S2226	2/2009	Resurfacing on Rte 94 outer road from Zumbehl Road to Sherman Drive and from west of Zumbehl Road to the	\$371	\$275	-25.88%
				end of state maintenance and Rte. 40 outer road from	PE \$20	\$9	\$ Difference
				end of state maintenance to Meadows Parkway	CE: \$23	\$13	\$ -96
		Completion 6/5/2009		(Missouri Research Park roundabout).	CN: \$328	<i>\$253</i>	*
			Reason(s):	The cost deviated from the actual cost due to recent	RW Inc: \$0	\$0	
			(-)	changes in market prices for project components and	RW: \$0	\$0	CN Award Cost + Cont. \$272
				lower than expected engineering costs, and minor	Utilities \$0	\$0	COSI + COIII. \$272
				changes to several bid items.	NonContract \$0	\$0	
					Other:	\$ <i>0</i>	
					Budget Transfer:	\$0	
St. Charles	А	6S1600	1/2006	Rehabilitate deck, widen bridge, widen roadway, signals and signing at Rte. 61. Project involves bridge A-2766.	\$6,197	\$6,807	9.84%
				and signing at Rie. 61. Project involves bridge A-2766.	PE \$310	\$413	\$ Difference
					CE: \$352	\$439	\$ 610
		Completion			CN: \$5,135	\$5,656	
		4/6/2009	Reason(s):	The project cost to complete was within +/- 10 percent	RW Inc: \$0	\$24	
			ν-,	of the estimate.	RW: \$200	<i>\$269</i>	CN Award Cost + Cont. \$5,330
					Utilities \$200	\$0	CUSI + CUIII. \$5,530
					NonContract \$0	\$7	
					Other:	\$0	
					Budget Transfer:	\$0	

9/29/2009 **MoDOT** Page 73

RSMo.21.795.3.(6)

(Dollars in Thousands)

County	Route	Job Number	Award Date	Description of Improvement / Location	Estimate	Cost to Complete	Percent Difference
St. Charles	А	6S2142	1/2008	Widen and add signals at Mexico Road. Cost share with the City of Wentzville. MoDOT share \$100,000. Let by	\$117	\$100	-14.53%
				the City of Wentzville.	PE \$10	\$0	\$ Difference
		Campletian			CE: \$7	\$0	\$ -17
		Completion 11/26/2008			CN: \$100	\$100	
		11/20/2000	Reason(s):	The cost estimate deviated from the actual cost due to	RW Inc: \$0	\$0	24/4
				coordination with outside agencies and lower than	RW: \$0	\$0	CN Award Cost + Cont. \$100
				expected engineering costs.	Utilities \$0	\$0	0031 / 00/11. 4.55
					NonContract \$0	\$0	
					Other:	\$0	
					Budget Transfer:	\$0	
St. Charles	DD	6S1528	4/2006	Replace bridge at Dardenne Creek. Project involves bridge L-57.	\$1,656	\$1,724	4.11%
				bridge E 37.	PE \$390	\$367	\$ Difference
					CE : \$66	<i>\$135</i>	\$ 68
		Completion			CN: \$963	\$1,184	
		8/21/2008	Reason(s):	The project cost to complete was within +/- 10 percent	RW Inc: \$0	\$9	
			()	of the estimate.	RW: \$50	\$29	CN Award Cost + Cont. \$1,208
					Utilities \$187	<i>\$0</i>	COST + COIII. \$1,200
					NonContract \$0	\$0	
					Other:	\$0	
					Budget Transfer:	\$0	
St. Charles	N	6S1826	4/2007	Add shoulders and left turn lanes from Spring Orchard Drive to Meadow Lake Drive east of Rte. K.	\$1,924	\$2,117	10.03%
				Drive to Meadow Lake Drive east of Rie. K.	PE \$330	\$187	\$ Difference
					CE: \$70	<i>\$148</i>	\$ 193
		Completion 10/21/2008			CN: \$1,024	\$1,356	
		10/21/2008	Reason(s):	The cost estimate deviated from the actual cost due to	RW Inc: \$0	<i>\$35</i>	
				recent changes in market prices for project	RW: \$200	\$302	CN Award Cost + Cont. \$1,318
				components.	Utilities \$300	\$89	
					NonContract \$0	\$0	
					Other:	\$0	
					Budget Transfer:	\$0	

9/29/2009 **MoDOT** Page 74

RSMo.21.795.3.(6)

(Dollars in Thousands)

County	Route	Job Number	Award Date	Description of Improvement / Location	Estimate	Cost to Complete	Percent Difference
St. Charles	N	6S2098	0/2008	Miscellaneous improvements from Dardenne Creek to Mid Rivers Mall Drive. Let by City of Cottleville and	\$302	\$260	-13.91%
				relinquished to the City upon completion.	PE \$45	\$0	\$ Difference
		Completion			CE: \$0	\$3	\$ -42
		Completion 10/6/2008			CN: \$257	<i>\$257</i>	
		10/0/2000	Reason(s):	The cost estimate deviated from the actual cost due to	RW Inc: \$0	\$0	24.4
				coordination with outside agencies and lower than	RW: \$0	\$0	CN Award Cost + Cont. \$257
				expected design costs.	Utilities \$0	<i>\$0</i>	0031 / 00/11. 420
					NonContract \$0	\$0	
					Other:	\$0	
					Budget Transfer:	\$0	
St. Charles	Т	6S1470	7/2006	Rehabilitate bridge 0.9 mile south of I-70 at Peruque Creek. Project involves bridge A2348.	\$687	\$830	20.82%
			Gleek. Floject involves bridge A2346.	PE \$208	\$139	\$ Difference	
					CE: \$30	<i>\$55</i>	\$ 143
		Completion 7/7/2008			CN: \$449	\$636	
			Reason(s):	The cost estimate deviated from the actual cost due to	RW Inc: \$0	\$0	
			()	redesigns.	RW: \$0	\$0	CN Award Cost + Cont. \$662
					Utilities \$0	\$0	COST + COIII. \$002
					NonContract \$0	\$0	
					Other:	\$0	
					Budget Transfer:	\$0	
St. Louis	109	6S1805	10/2007	Mill and resurface pavement from Rte. CC to Rte. 100.	\$3,153	\$2,545	-19.28%
					PE \$142	\$111	\$ Difference
					CE: \$193	<i>\$206</i>	\$ -608
		Completion 3/4/2009			CN: \$2,818	\$2,228	
		3/4/2009	Reason(s):	The cost estimate deviated from the actual cost due to	RW Inc: \$0	\$0	
			, ,	recent changes in market prices for project	RW: \$0	\$0	CN Award Cost + Cont. \$2,190
				components.	Utilities \$0	<i>\$0</i>	υσι + υσιι. ψ2,170
					NonContract \$0	\$0	
					Other:	\$0	
					Budget Transfer:	\$0	

9/29/2009 **MoDOT** Page 75

RSMo.21.795.3.(6)

(Dollars in Thousands)

County	Route	Job Number	Award Date	Description of Improvement / Location	Estimate	Cost to Complete	Percent Difference
St. Louis	115	6S2175	7/2008	Replace lighting facilities at Lucas and Hunt Road.	\$421	\$392	-6.89%
					PE \$60	\$37	\$ Difference
		Completion			CE: \$23	\$64	\$ -29
		Completion 6/5/2009			CN: \$329	\$291	
		0/3/2009	Reason(s):	The project cost to complete was within +/- 10 percent	RW Inc: \$0	\$0	24.4
				of the estimate.	RW: \$0	\$0	CN Award Cost + Cont. \$283
					Utilities \$5	\$0	0031 / 00M. ¥200
					NonContract \$4	\$0	
					Other:	\$0	
					Budget Transfer:	\$0	
St. Louis	141	6P1985	2/2008	Pavement treatment on Rte. 141 from north of Rte. 30	\$2,113	\$1,398	-33.84%
				to the Jefferson Co line and north of Rte. HH (Clayton Rd) to north of Ladue Farm Rd, and Rte. 21 from the	PE \$170	<i>\$63</i>	\$ Difference
				Meramec River to 1 mile south of Rte. 141.	CE: \$125	<i>\$123</i>	\$ -715
		Completion			CN: \$1,818	\$1,212	•
		11/5/2008	Reason(s):	The cost estimate deviated from the actual cost due to	RW Inc: \$0	\$0	
				redesigns and lower than expected design costs.	RW: \$0	\$0	CN Award Cost + Cont. \$1,300
					Utilities \$0	\$0	COST + CONT. \$1,300
					NonContract \$0	\$0	
					Other:	\$0	
					Budget Transfer:	\$0	
St. Louis	170	6I1080B	9/2001	Grading, paving, widen bridges and interchange	\$47,436	\$48,378	1.99%
				improvements at I-270 interchange. Project involves widening bridges A-211R, A-3824, A-3823, and A-3808.	PE \$3,436	\$4,411	\$ Difference
					CE: \$2,800	\$842	\$ 942
		Completion			CN: \$41,200	\$43,013	
		7/21/2008	Reason(s):	The project cost to complete was within +/- 10 percent	RW Inc: \$0	\$0	
			, ,	of the estimate.	RW: \$0	\$0	CN Award Cost + Cont.\$38,967
					Utilities \$0	\$111	CUSI + CUIII.430,707
					NonContract \$0	\$0	
					Other:	\$1	
					Budget Transfer:	\$0	

9/29/2009 **MoDOT** Page 76

RSMo.21.795.3.(6)

(Dollars in Thousands)

County	Route	Job Number	Award Date	Description of Improvement / Location	Estimate	Cost to Complete	Percent Difference
St. Louis	170	611933	4/2007	Addition of a merging lane at ramp convergence to provide dual lane capacity on exiting ramp from	\$4,464	\$2,638	-40.91%
				westbound I-270 to southbound I-170. Maximum CMAQ	PE \$193	<i>\$231</i>	\$ Difference
		0		funding is \$3,332,800.	CE : \$273	\$342	\$ -1826
		Completion 5/6/2009			CN: \$3,973	\$2,064	
		3/0/2009	Reason(s):	The cost estimate deviated from the actual cost due to	RW Inc: \$0	\$0	
			redesigns.	RW: \$0	\$0	CN Award Cost + Cont. \$2,121	
				Utilities \$25	\$0	COSI + COIII. \$2,121	
					NonContract \$0	\$0	
					Other:	\$0	
					Budget Transfer:	\$0	
St. Louis	180	6D0500L	6/2005	1 3/4" mill and fill lanes from west of Rte. 61/67 to east of San Carlos. Let in combination with 6D0501F and	\$336	\$703	109.23%
				6S1729.	PE \$0	\$0	\$ Difference
					CE: \$21	<i>\$15</i>	\$ 367
		Completion 4/20/2009			CN: \$315	\$689	*
			Reason(s):	The cost estimate deviated from the actual cost due to	RW Inc: \$0	\$0	
			(-,	additional requirements after estimates were	RW: \$0	<i>\$0</i>	CN Award Cost + Cont. \$714
				established.	Utilities \$0	<i>\$0</i>	COST + COIII. \$714
					NonContract \$0	<i>\$0</i>	
					Other:	\$0	
					Budget Transfer:	\$0	
St. Louis	21	6D0600D	7/2005	1 3/4" mill and resurface lanes, fog seal shoulders and pavement repair from Rte. 30 to north of Lindbergh and	\$1,632	\$2,222	36.15%
				south of Lindbergh to Butler Spur. Let in combination	PE \$0	\$0	\$ Difference
				with 6D0600C & 6D0600E.	CE: \$105	<i>\$127</i>	\$ 590
		Completion 8/6/2008			CN: \$1,527	\$2,095	·
		8/6/2008	Reason(s):	The cost estimate deviated from the actual cost due to	RW Inc: \$0	\$0	
				additional requirements after estimates were	RW: \$0	\$0	CN Award Cost + Cont. \$1,945
				established.	Utilities \$0	\$0	- τ τοιπ. Ψ1,743
					NonContract \$0	\$0	
					Other:	\$0	
					Budget Transfer:	\$0	

RSMo.21.795.3.(6)

(Dollars in Thousands)

County	Route	Job Number	Award Date	Description of Improvement / Location	Estimate	Cost to Complete	Percent Difference
St. Louis	267	6S1789	6/2007	Mill and resurface including signals, guardrail, repair pavement and curb upgrade from 150' north of Bayless	\$3,706	\$2,870	-22.56%
				Avenue to 450' north of Rte. 61/67 (Lindberg	PE \$285	\$82	\$ Difference
		Campletian		Boulevard).	CE : \$220	<i>\$233</i>	\$ -836
		Completion 10/21/2008			CN: \$3,201	\$2,555	
	10/21/2006	Reason(s):	The cost estimate deviated from the actual cost due to	RW Inc: \$0	\$0		
				lower than expected design cost and less pavement	RW: \$0	\$0	CN Award Cost + Cont. \$3,193
				repair than estimated.	Utilities \$0	\$0	COSt + COM. \$6,170
					NonContract \$0	\$0	
					Other:	\$0	
					Budget Transfer:	\$0	
St. Louis	270	611688	3/2007	Replace bridge including widening and ramp	\$8,651	\$8,353	-3.44%
				modifications at Dougherty Ferry Road over I-270. Project involves bridge A0961. City of Des Peres	PE \$806	\$1,000	\$ Difference
				paying for enhancements to the bridges (estimate	CE: \$503	\$443	\$ -298
		Completion 11/5/2008		\$141,833).	CN: \$7,324	\$6,910	•
		11/5/2008	Reason(s):	The project cost to complete was within +/- 10 percent	RW Inc: \$0	\$0	
				of the estimate.	RW: \$0	\$0	CN Award Cost + Cont. \$6,296
					Utilities \$10	\$0	COSt 7 COM: \$6,270
					NonContract \$8	\$0	
					Other:	\$0	
					Budget Transfer:	\$0	
St. Louis	270	611715	12/2005	Mill and resurface mainline asphalt lanes and shoulders with asphalt (superpave) plus ramps at Rte. 67 and	\$9,662	\$8,471	-12.33%
				epoxy bridge deck seal from I-70 to Coldwater Creek.	PE \$680	\$212	\$ Difference
				Regrade ditch near Coldwater Creek and line with fabric	CE : \$577	<i>\$353</i>	\$ -1191
		7/21/2008		and rock.	CN: \$8,405	\$7,906	-
		1/21/2008	Reason(s):	The cost estimate deviated from the actual cost due to	RW Inc: \$0	<i>\$0</i>	
				redesigns and lower than expected engineering costs.	RW: \$0	\$0	CN Award Cost + Cont. \$8,016
					Utilities \$0	<i>\$0</i>	- τ τοιπ. ψο,στο
					NonContract \$0	<i>\$0</i>	
					Other:	\$0	
					Budget Transfer:	\$0	

9/29/2009 **MoDOT** Page 78

RSMo.21.795.3.(6)

(Dollars in Thousands)

County	Route	Job Number	Award Date	Description of Improvement / Location	Estimate	Cost to Complete	Percent Difference
St. Louis	270	611951	5/2008	Replace pipe on I-270 from Ladue Road to Marine Avenue and on Rte. 100 at Holloway Road.	\$183	\$155	-15.30%
				Avenue and office. Too at Holloway Road.	PE \$19	<i>\$25</i>	\$ Difference
		0			CE: \$11	<i>\$29</i>	\$ -28
		Completion 11/5/2008			CN: \$153	\$101	
	11/3/2006	Reason(s):	The cost estimate deviated from the actual cost due to	RW Inc: \$0	\$0		
				no historical data for estimating (extent of work).	RW: \$0	\$0	CN Award Cost + Cont. \$108
					Utilities \$0	\$0	0031 / 00/11. 4 / 00
					NonContract \$0	\$0	
					Other:	\$0	
					Budget Transfer:	\$0	
St. Louis	270	612029	9/2007	Upgrade guardrail at various locations on I-270 from	\$650	\$584	-10.15%
				Dorsett to Riverview Drive and on I-70 from the Blanchette Bridge to Goodfellow Boulevard.	PE \$50	\$34	\$ Difference
		Completion 8/6/2008			CE: \$39	\$6	\$ -66
					CN: \$561	\$544	•
			Reason(s):	The cost estimate deviated from the actual cost due to	RW Inc: \$0	\$0	
			(1)	a value engineering study (cost savings) and lower	RW: \$0	<i>\$0</i>	CN Award Cost + Cont. \$619
				than expected engineering costs, and minor changes	Utilities \$0	<i>\$0</i>	COST + COIII. \$019
				to several bid items.	NonContract \$0	\$0	
					Other:	\$0	
					Budget Transfer:	\$0	
St. Louis	30	6S1927	10/2007	Fiber and wireless upgrades from Rte. 141 to Rte B/NN. Maximum CMAQ funding - \$1,460,386.	\$2,257	\$1,412	-37.44%
				iviaximum civiAQ funding - \$1,400,300.	PE \$270	\$6	\$ Difference
					CE : \$125	<i>\$128</i>	\$ -845
		Completion 6/19/2009			CN: \$1,818	\$1,022	
		0/19/2009	Reason(s):	The cost estimate deviated from the actual cost due to	RW Inc: \$0	<i>\$0</i>	
				lower than expected design costs and recent changes	RW: \$0	<i>\$0</i>	CN Award Cost + Cont. \$1,119
				in market prices for project components.	Utilities \$0	<i>\$0</i>	ουσι + ουπ. ψτ, 119
					NonContract \$44	<i>\$5</i>	
					Other:	\$250	
					Budget Transfer:	\$0	

9/29/2009 **MoDOT** Page 79

RSMo.21.795.3.(6)

(Dollars in Thousands)

County	Route	Job Number	Award Date	Description of Improvement / Location	Estimate	Cost to Complete	Percent Difference
St. Louis	30	6S2117	6/2008	Construct signal at Geyer Road/Sappington Barracks Road.	\$519	\$454	-12.52%
				Noau.	PE \$30	\$90	\$ Difference
		0			CE : \$31	\$70	\$ -65
		Completion 5/6/2009			CN: \$458	\$294	
		3/0/2009	Reason(s):	The cost estimate deviated from the actual cost due to	RW Inc: \$0	\$0	
				redesigns.	RW: \$0	\$0	CN Award Cost + Cont. \$315
					Utilities \$0	<i>\$0</i>	cost / com. voro
					NonContract \$0	<i>\$0</i>	
					Other:	\$0	
					Budget Transfer:	\$0	
St. Louis	340	6S2162	12/2007	Signal improvements from I-270 to Ferguson Road.	\$171	\$168	-1.75%
				Maximum CMAQ funds - \$160,000. 100% federal - no match required.	PE \$10	\$28	\$ Difference
					CE: \$11	<i>\$25</i>	\$ -3
		Completion			CN: \$150	\$116	*
		10/6/2008	Reason(s):	The project cost to complete was within +/- 10 percent	RW Inc: \$0	\$0	
			(,,	of the estimate.	RW: \$0	<i>\$0</i>	CN Award Cost + Cont. \$119
					Utilities \$0	<i>\$0</i>	COST + COIII. \$117
					NonContract \$0	\$0	
					Other:	<i>\$0</i>	
					Budget Transfer:	\$0	
St. Louis	364	6U0803I	7/1999	Superstructure, tied arch and steel girders for bridge	\$42,581	\$56,978	33.81%
				over the Missouri River on the Page Avenue extension. Relates to 6U0803C, D, G and U. Project involves	PE \$11	\$12	\$ Difference
				bridge A-5585.	CE: \$2,709	<i>\$746</i>	\$ 14397
		Completion			CN: \$39,861	\$56,160	
		10/21/2008	Reason(s):	The cost estimate deviated from the actual cost due to	RW Inc: \$0	\$0	
			, ,	recent changes in market prices for project	RW: \$0	\$0	CN Award Cost + Cont.\$52,679
				components. The increase is due to higher than	Utilities \$0	<i>\$0</i>	COSt + COIII. 402,019
				expected steel prices and only one bid on the project.	NonContract \$0	\$0	
					Other:	\$59	
					Budget Transfer:	\$0	

9/29/2009 **MoDOT** Page 80

RSMo.21.795.3.(6)

(Dollars in Thousands)

County	Route	Job Number	Award Date	Description of Improvement / Location	Estimate	Cost to Complete	Percent Difference
St. Louis	366	6D0600E	7/2005	1 3/4" mill and resurface lanes, rehabilitate shoulders and pavement from Grant Road to St. Louis City limits.	\$1,173	\$1,514	29.07%
				Let in combination with 6D0600C and 6D0600D.	PE \$0	\$0	\$ Difference
				Project involves bridges A-3208 and J-0228.	CE : \$75	<i>\$78</i>	\$ 341
		Completion 8/6/2008			CN: \$1,098	\$1,436	
		6/0/2006	Reason(s):	The cost estimate deviated from the actual cost due to	RW Inc: \$0	\$0	
			. ,	additional requirements after estimates were	RW: \$0	\$0	CN Award Cost + Cont. \$1,443
				established.	Utilities \$0	\$0	COST + COM. \$1,443
					NonContract \$0	\$0	
					Other:	\$0	
					Budget Transfer:	\$0	
St. Louis	366	6S1931	9/2006	Signal interconnect and cabinet upgrades on Rte. 366	\$2,306	\$1,331	-42.28%
				from I-270 to Rte. P. Maximum CMAQ funding is \$1,601,504.	PE \$131	<i>\$65</i>	\$ Difference
				+ 1,000,000 ii	CE: \$133	\$187	\$ -975
		Completion			CN: \$1,939	\$1,071	· ·
		2/19/2009	Reason(s):	The cost estimate deviated from the actual cost due to	RW Inc: \$0	\$0	
			(-)	competition among contractors and recent changes in	RW: \$0	<i>\$0</i>	CN Award Cost + Cont. \$1,109
				market price for project components.	Utilities \$0	\$0	COST + COIII. \$1,109
					NonContract \$103	\$8	
					Other:	\$0	
					Budget Transfer:	\$0	
St. Louis	367	6P1620	4/2005	Replace bridge at Coldwater Creek. Involves bridge A-	\$1,838	\$1,691	-8.00%
				693.	PE \$140	\$104	\$ Difference
					CE: \$103	\$74	\$ -147
		Completion 8/6/2008			CN: \$1,515	\$1,514	
		8/6/2008	Reason(s):	The project cost to complete was within +/- 10 percent	RW Inc: \$0	<i>\$0</i>	
			ζ-,	of the estimate.	RW: \$0	\$0	CN Award Cost + Cont. \$1,610
					Utilities \$80	\$0	CUST + CUIII. \$1,010
					NonContract \$0	\$0	
					Other:	\$0	
					Budget Transfer:	\$0	

9/29/2009 **MoDOT** Page 81

RSMo.21.795.3.(6)

(Dollars in Thousands)

St. Louis St.	Percent Difference	Cost to Complete	Estimate	Description of Improvement / Location	Award Date	Job Number	Route	County
Completion 4/20/2009 Reason(s): The cost estimate deviated from the actual cost due to higher than expected design cost and utility costs. Per \$3,318 \$17,780 \$478 \$47	14.01%	\$26,588	\$23,321		10/2006	6U1085	367	St. Louis
Completion 4/20/2009 Reason(s): The cost estimate deviated from the actual cost due to higher than expected design cost and utility costs. RW Inc: \$20 \$15.771	\$ Difference	\$7,780	PE \$3,318					
A/20/2009 Reason(s): The cost estimate deviated from the actual cost due to higher than expected design cost and utility costs. The cost estimate deviated from the actual cost due to higher than expected design cost and utility costs. RW Inc: \$20	\$ 3267	<i>\$478</i>	CE: \$1,162			Commission		
Reason(s): The cost estimate deviated from the actual cost due to higher than expected design cost and utility costs.		\$15,771	CN: \$16,932	south of 1-270 (2 disconnected sections).				
higher than expected design cost and utility costs. RW: \$1,789 \$51,714 Utilities \$100 \$692 NonContract \$0 Other:	24.4	<i>\$153</i>	RW Inc: \$20	The cost estimate deviated from the actual cost due to	Reason(s):	4/20/2009		
St. Louis 40 6L0900C 6/2008 Pavement treatment on two outer roads near I-270/Rte. 40 interchange, on two outer roads near I-270/Rte. AB interchange and at I-270 rest area parking lot. S638 S458 S4	CN Award Cost + Cont.\$15,930	\$1,714	RW: \$1,789					
St. Louis 40 6L0900C 6/2008 Pavement treatment on two outer roads near I-270/Rte. AB interchange, on two outer roads near I-270/Rte. AB interchange and at I-270 rest area parking lot. S638	0031 7 00111.4 10,700	\$692	Utilities \$100					
St. Louis 40 6L0900C 6/2008 Pavement treatment on two outer roads near I-270/Rte. 40 interchange, on two outer roads near I-270/Rte. AB interchange and at I-270 rest area parking lot. \$638 \$458 \$458 \$66/2009 \$66		, ,	NonContract \$0					
St. Louis 40 6L0900C 6/2008 Pavement treatment on two outer roads near I-270/Rte. AB interchange, on two outer roads near I-270/Rte. AB interchange and at I-270 rest area parking lot. S638 PE		\$0						
Completion 5/6/2009 Reason(s): The cost estimate deviated from the actual cost due to redesigns and lower than expected inspection costs. 40 6P2097 5/2007 Completion Com		\$0	Budget Transfer:					
Completion 5/6/2009 Reason(s): The cost estimate deviated from the actual cost due to redesigns and lower than expected inspection costs. FE \$3 \$18	-28.21%	\$458	\$638		6/2008	6L0900C	40	St. Louis
Completion 5/6/2009 Reason(s): The cost estimate deviated from the actual cost due to redesigns and lower than expected inspection costs. RW Inc: \$0	\$ Difference	\$3	PE \$3					
Reason(s): The cost estimate deviated from the actual cost due to redesigns and lower than expected inspection costs. The cost estimate deviated from the actual cost due to redesigns and lower than expected inspection costs. The cost estimate deviated from the actual cost due to redesigns and lower than expected inspection costs. RW: \$0	\$ -180	\$18						
Reason(s): The cost estimate deviated from the actual cost due to redesigns and lower than expected inspection costs. RW Inc: \$0 RW: \$0 \$0 \$0 \$0 \$0 \$0 \$0 \$0 \$0 \$0 \$0 \$0 \$0		\$437	CN: \$594			-		
redesigns and lower than expected inspection costs. RW: \$0 Utilities \$0 NonContract \$0 Other: \$0 Other: \$0 Budget Transfer: \$0 St. Louis 40 6P2097 5/2007 Ultrathin asphalt overlay and striping from the Missouri River to Chesterfield Parkway. Completion Fig. \$50 Completion Completion Fig. \$50 Completion Completion Fig. \$50 Completion F		\$0	RW Inc: \$0	The cost estimate deviated from the actual cost due to	Reason(s):	5/6/2009		
St. Louis 40 6P2097 5/2007 Ultrathin asphalt overlay and striping from the Missouri River to Chesterfield Parkway. Completion NonContract \$0 Other: \$0 Other: \$0 Budget Transfer: \$0 St. Louis \$0 CE: \$165 St. Louis \$1,739 PE \$50 CE: \$165 St. Louis \$1,648 St	CN Award Cost + Cont. \$413	\$0	RW: \$0					
St. Louis 40 6P2097 5/2007 Ultrathin asphalt overlay and striping from the Missouri River to Chesterfield Parkway. Completion Completion St. Louis 40 6P2097 5/2007 Ultrathin asphalt overlay and striping from the Missouri River to Chesterfield Parkway. Completion Completion St. Louis 6P2097 5/2007 Completion St. Louis 6P2097 5/2007 Completion St. Louis 6P2097 5/2007 Completion 6P2097 5/2007 Completion 6P2097 6P209	Cost / Com. 4110	\$0	Utilities \$0					
St. Louis 40 6P2097 5/2007 Ultrathin asphalt overlay and striping from the Missouri River to Chesterfield Parkway. Completion Completio		\$0	NonContract \$0					
St. Louis 40 6P2097 5/2007 Ultrathin asphalt overlay and striping from the Missouri River to Chesterfield Parkway. Completion Completion 40 6P2097 5/2007 Ultrathin asphalt overlay and striping from the Missouri River to Chesterfield Parkway. PE \$50 \$0 CE: \$165 \$91		\$0	Other:					
River to Chesterfield Parkway. PE		\$0	Budget Transfer:					
Completion PE \$50 \$0 CE: \$165 \$91	-33.58%	\$1,739	\$2,618		5/2007	6P2097	40	St. Louis
Completion Completion	\$ Difference	\$0	PE \$50	Niver to Griesteniela i arkway.				
	\$ -879	\$91	CE: \$165			0		
		\$1,648	CN: \$2,403					
Reason(s): The cost estimate deviated from the actual cost due to \$0 \$0	24.4	\$0	RW Inc: \$0	The cost estimate deviated from the actual cost due to	Reason(s):	10/0/2008		
redesigns and lower than expected engineering costs. RW: \$0 \$0	CN Award Cost + Cont. \$1,737	\$0	RW: \$0					
Utilities \$0 \$0	0001 / 00/11. 41//0/	\$0	Utilities \$0					
NonContract \$0 \$0			NonContract \$0					
Other: \$0		<i>,</i>	Other:					
Budget Transfer: \$0		\$0	Budget Transfer:					

RSMo.21.795.3.(6)

(Dollars in Thousands)

County	Route	Job Number	Award Date	Description of Improvement / Location	Estimate	Cost to Complete	Percent Difference
St. Louis	40	6P2124	7/2008	Resurfacing from east of Rte. 141 to west of Mason.	\$559	\$630	12.70%
					PE \$50	<i>\$15</i>	\$ Difference
		0			CE: \$33	\$77	\$ 71
		Completion 6/19/2009			CN: \$475	<i>\$539</i>	
		0/19/2009	Reason(s):	The cost estimate deviated from the actual cost due to	RW Inc: \$0	\$0	
				unexpected change orders, and higher than expected	RW: \$0	\$0	CN Award Cost + Cont. \$438
				inspection costs.	Utilities \$0	<i>\$0</i>	Cost + Com. 4 100
					NonContract \$1	<i>\$0</i>	
					Other:	\$0	
					Budget Transfer:	\$0	
St. Louis	44	611804	6/2008	Pavement treatment on I-44 north outer road from east	\$1,834	\$1,865	1.69%
		Completion 3/19/2009		of Six Flags exit to Central Avenue.	PE \$122	\$33	\$ Difference
					CE: \$110	\$97	\$ 31
					CN: \$1,602	<i>\$1,736</i>	
		3/19/2009	Reason(s):	The project cost to complete was within +/- 10 percent	RW Inc: \$0	\$0	
			. ,	of the estimate.	RW: \$0	\$0	CN Award Cost + Cont. \$1,900
					Utilities \$0	<i>\$0</i>	COSI + COIII. \$1,700
					NonContract \$0	\$0	
					Other:	\$0	
					Budget Transfer:	\$0	
St. Louis	44	611832	6/2006	Installation of Intelligence Transportation System (ITS) devices from downtown St. Louis City to west of the Six	\$11,135	\$8,676	-22.08%
				Flags exit. 611832B split from this project.	PE \$2,400	<i>\$32</i>	\$ Difference
					CE : \$455	\$1,619	\$ -2459
		Completion 5/20/2009			CN: \$6,430	\$5,680	
		3/20/2009	Reason(s):	The cost deviated from the actual cost due to	RW Inc: \$0	\$0	
				competition among contractors, redesigns, lower than	RW: \$0	\$0	CN Award Cost + Cont. \$5,070
				expected design costs, and lower than expected non-	Utilities \$50	\$0	CO31 + COπ. ψ0,070
				contractual costs.	NonContract\$1,800	\$74	
					Other:	\$1,271	
					Budget Transfer:	\$0	

RSMo.21.795.3.(6)

(Dollars in Thousands)

County	Route	Job Number	Award Date	Description of Improvement / Location	Estimate	Cost to Complete	Percent Difference
St. Louis	44	6S2057	7/2007	Construct a new commuter lot at Six Flags Road and I- 44 interchange. Maximum CMAQ funds - \$240,000.	\$453	\$331	-26.93%
				44 interchange. Maximum CMAQ runus - \$240,000.	PE \$30	\$64	\$ Difference
		0			CE: \$19	<i>\$82</i>	\$ -122
		Completion 1/7/2009			CN: \$284	<i>\$153</i>	
	1/7/2007	Reason(s):	The cost estimate deviated from the actual cost due to	RW Inc: \$0	\$0		
				redesigns and lower than expected utility costs.	RW: \$0	\$0	CN Award Cost + Cont. \$180
					Utilities \$120	<i>\$0</i>	Cost / Com. 4700
					NonContract \$0	<i>\$32</i>	
					Other:	\$0	
					Budget Transfer:	\$0	
St. Louis	64	610978F	3/2008	Demolition of structures to prepare for future roadway	\$28	\$2	-92.86%
				construction at Highland Terrace.	PE \$0	<i>\$2</i>	\$ Difference
		Completion 1/7/2009			CE: \$2	\$0	\$ -26
					CN: \$26	\$0	•
		1///2009	Reason(s):	The cost estimate deviated from the actual cost due to	RW Inc: \$0	\$0	
			(-,	the work was no longer needed. The building will be	RW: \$0	<i>\$0</i>	CN Award Cost + Cont. \$16
				resold as excess right of way.	Utilities \$0	<i>\$0</i>	COSI + COIII. \$10
					NonContract \$0	\$0	
					Other:	<i>\$0</i>	
					Budget Transfer:	\$0	
St. Louis	64	611817	6/2005	Install and connect fiber optics to existing ITS devices	\$1,745	\$2,011	15.24%
				from Rte. 141 (D6 TMC Building) to Rte. K. Project will also connect St. Charles County field operations center	PE \$95	\$108	\$ Difference
				with TMC Building.	CE: \$105	\$549	\$ 266
		Completion			CN: \$1,545	\$1,349	•
		1/22/2009	Reason(s):	The cost estimate deviated from the actual cost due to	RW Inc: \$0	\$0	
			,	higher than expected engineering costs.	RW: \$0	\$0	CN Award Cost + Cont. \$1,288
					Utilities \$0	\$0	CUSI + CUIII. \$1,200
					NonContract \$0	\$5	
					Other:	\$0	
					Budget Transfer:	\$0	

9/29/2009 **MoDOT** Page 84

RSMo.21.795.3.(6)

(Dollars in Thousands)

County	Route	Job Number	Award Date	Description of Improvement / Location	Estimate	Cost to Complete	Percent Difference
St. Louis	64	612152	6/2008	Pavement treatment from east of Ballas Road to west of Spoede Road.	\$4,358	\$658	-84.90%
				Spoede Road.	PE \$434	<i>\$37</i>	\$ Difference
		0			CE : \$252	\$79	\$ -3700
		Completion 3/4/2009			CN: \$3,672	<i>\$542</i>	
		3/4/2009	Reason(s):	The cost estimate deviated from the actual cost due to	RW Inc: \$0	\$0	
				practical design after the project was programmed,	RW: \$0	\$0	CN Award Cost + Cont. \$818
				redesigns, lower than expected design and	Utilities \$0	<i>\$0</i>	COSI / COM. 4010
				engineering cost.	NonContract \$0	<i>\$0</i>	
					Other:	\$0	
					Budget Transfer:	\$0	
St. Louis	67	6D0501F	6/2005	Resurface pavement & shoulders with 3 3/4" asphalt,	\$3,588	\$3,879	8.11%
				mill & resurface pavement & shoulders with 1 3/4" asph. from Rte. 367 to Rte. AC to north of I-270 to Missouri	PE \$0	\$0	\$ Difference
				Bottom Rd. & Long Rd. to Old St. Charles Rd. Let in	CE: \$228	\$109	\$ 291
		Completion 4/20/2009		combination with 6S1729 and 6D0500L.	CN: \$3,360	\$3,770	*
		4/20/2009	Reason(s):	The project cost to complete was within +/- 10 percent	RW Inc: \$0	\$0	
			(-)	of the estimate.	RW: \$0	<i>\$0</i>	CN Award Cost + Cont. \$4,041
					Utilities \$0	\$0	COSI + COIII. \$4,041
					NonContract \$0	\$0	
					Other:	\$0	
					Budget Transfer:	\$0	
St. Louis	67	6P1625	4/2005	Replace bridge on southbound Rte. 67 at Rte. 367 at	\$2,156	\$2,245	4.13%
				the Rte. 67/367 interchange. Involves bridge A-692.	PE \$103	\$181	\$ Difference
					CE: \$131	<i>\$175</i>	\$ 89
		Completion 8/6/2008			CN: \$1,922	\$1,889	·
		8/0/2008	Reason(s):	The project cost to complete was within +/- 10 percent	RW Inc: \$0	\$0	.
			` `	of the estimate.	RW: \$0	\$0	CN Award Cost + Cont. \$2,013
					Utilities \$0	<i>\$0</i>	ουσι + ουπ. ψ2,013
					NonContract \$0	\$0	
					Other:	\$0	
					Budget Transfer:	\$0	

RSMo.21.795.3.(6)

(Dollars in Thousands)

County	Route	Job Number	Award Date	Description of Improvement / Location	Estimate	Cost to Complete	Percent Difference
St. Louis	67	6P1686	6/2007	Replace pavement under the bridge carrying railroad over Rte. 67 at north end of Lambert Airport. Improves	\$10,331	\$1,861	-81.99%
				horizontal and vertical clearances and flooding concerns	PE \$708	\$323	\$ Difference
		0		at Norfolk Southern Railroad overpass.	CE : \$613	<i>\$157</i>	\$ -8470
		Completion 4/6/2009			CN: \$8,928	\$1,377	
	4/0/2009	Reason(s):	The cost estimate deviated from the actual cost due to	RW Inc: \$2	\$0		
			. ,	coordination with outside agencies, redesigns, and	RW: \$80	\$0	CN Award Cost + Cont. \$1,384
				lower than expected engineering costs.	Utilities \$0	\$0	COSI + COM. \$1,004
					NonContract \$0	\$3	
					Other:	\$0	
					Budget Transfer:	\$0	
St. Louis	67	6P2129	4/2008	Traffic safety improvements from Rte. AC to Rte. 367.	\$352	\$406	15.34%
					PE \$25	<i>\$45</i>	\$ Difference
					CE: \$21	\$67	\$ 54
		Completion			CN: \$306	\$290	*
		1/7/2009	Reason(s):	The cost estimate deviated from the actual cost due to	RW Inc: \$0	\$0	
			(-)	higher than expected engineering costs.	RW: \$0	<i>\$0</i>	CN Award Cost + Cont. \$289
					Utilities \$0	<i>\$0</i>	COSI + COIII. \$209
					NonContract \$0	\$5	
					Other:	\$0	
					Budget Transfer:	\$0	
St. Louis	67	6S1729	6/2005	Coldmill, resurface, pavement repair, signals, signing and lighting from Old St. Charles Road to Swan.	\$16,246	\$13,294	-18.17%
				Pavement repair from Swan to Rte. 367. Let in	PE \$1,331	\$120	\$ Difference
				combination with 6D0501F and 6D0500L	CE: \$949	\$700	\$ -2952
		4/20/2009			CN: \$13,966	\$12,474	-
		4/20/2009	Reason(s):	The cost estimate deviated from the actual cost due to	RW Inc: \$0	\$0	
			` ,	lower than expected engineering costs and practical	RW: \$0	\$0	CN Award Cost + Cont.\$12,539
				design after the project was programmed.	Utilities \$0	<i>\$0</i>	CUST + CUITE. \$ 12,007
					NonContract \$0	\$0	
					Other:	\$0	
					Budget Transfer:	\$0	

9/29/2009 **MoDOT** Page 86

RSMo.21.795.3.(6)

(Dollars in Thousands)

	1	T		T	1	ii Tilousalius)	
County	Route	Job Number	Award Date	Description of Improvement / Location	Estimate	Cost to Complete	Percent Difference
St. Louis	70	6I1220D	1/2001	Interchange reconstruction and realignment and replace Hanley and Bermuda Bridges at Rte. N. Project 6I1171	\$49,949	\$55,495	11.10%
				combined into 6l1220D. Project is phased over SFY	PE \$2,143	\$2,210	\$ Difference
		0		2001 and 2002. Involves bridges L0672, L0640, L673 &	CE : \$2,925	\$1,199	\$ 5546
		1/22/2009		L686R. Split from 6I1220H.	CN: \$42,739	\$49,653	
		1/22/2009	Reason(s):	The cost estimate deviated from the actual cost due to	RW Inc: \$0	\$39	
			redesigns and higher than expected utilities. The major	RW: \$1,842	\$1,850	CN Award Cost + Cont.\$48,770	
			increases are due to unexpected excavation, temporary shoring, pavement, signals, and box culvert.	Utilities \$300	<i>\$543</i>	COSt 7 COM: \$ 10,770	
			temporary shoring, pavement, signals, and box curvert.	NonContract \$0	\$0		
				Other:	\$1		
					Budget Transfer:	\$0	
St. Louis	70	6I1450C	1/2001	Installation of ITS devices at Rte. N. Let in combination with 6l1220D. Split from 6l1450. Contract cost	\$629	\$599	-4.77%
				includes \$211,000 in non-contractual (Commission	PE \$0	<i>\$0</i>	\$ Difference
		Completion 1/22/2009		furnished) items.	CE : \$40	\$20	\$ -30
					CN: \$589	<i>\$521</i>	
			Reason(s):	con(s): The project cost to complete was within +/- 10 percent	RW Inc: \$0	\$0	
			. ,	of the estimate.	RW: \$0	\$0	CN Award Cost + Cont. \$464
					Utilities \$0	<i>\$0</i>	Cost / Com. Vier
					NonContract \$0	<i>\$58</i>	
					Other:	\$0	
					Budget Transfer:	\$0	
St. Louis	AC	6D0600T	11/2005	1 3/4" resurface lanes from south of Rte. 67 to Parker Road. Let in combination with 6P1725.	\$275	\$578	110.18%
				road. Let in combination with or 1725.	PE \$0	<i>\$0</i>	\$ Difference
		Commission			CE: \$18	<i>\$12</i>	\$ 303
		Completion 12/19/2008			CN: \$257	<i>\$567</i>	
		12/19/2006	Reason(s):	The cost estimate deviated from the actual cost due to	RW Inc: \$0	\$0	
			. ,	conditions deteriorating faster than expected and	RW: \$0	\$0	CN Award Cost + Cont. \$472
	1			change orders.	Utilities \$0	\$0	0031 / 00111. W172
					NonContract \$0	\$0	
					Other:	\$0	
					Budget Transfer:	\$0	
		1		1		1	1

9/29/2009 **MoDOT** Page 87

RSMo.21.795.3.(6)

(Dollars in Thousands)

County	Route	Job Number	Award Date	Description of Improvement / Location	Estimate	Cost to Complete	Percent Difference
St. Louis	AC	6P1725	11/2005	Mill and resurface with asphalt (superpave) from I-270 south to end of state maintenance at Cozens. Replace	\$4,693	\$4,796	2.19%
				damaged curb sections. Repair inlets and install bicycle	PE \$455	\$272	\$ Difference
		Cammiatian		grates. Let in combination with 6D0600T.	CE : \$272	\$348	\$ 103
		Completion 12/19/2008			CN: \$3,966	\$4,177	
		12/19/2008	Reason(s):	The project cost to complete was within +/- 10 percent	RW Inc: \$0	\$0	24/4
				of the estimate.	RW: \$0	\$0	CN Award Cost + Cont. \$4,216
					Utilities \$0	\$0	COST 7 COM: \$ 1/2 10
					NonContract \$0	<i>\$0</i>	
					Other:	\$0	
					Budget Transfer:	\$0	
St. Louis	AC	6S2127	4/2008	Resurfacing from Parker Road to south of I-270.	\$744	\$524	-29.57%
					PE \$35	<i>\$15</i>	\$ Difference
		0			CE : \$46	\$80	\$ -220
		Completion 6/5/2009			CN: \$663	\$429	
		6/5/2009	Reason(s):	The cost deviated from the actual cost due to practical	RW Inc: \$0	\$0	
			. ,	design after the project was programmed, recent	RW: \$0	\$0	CN Award Cost + Cont. \$482
				changes in market prices for project components,	Utilities \$0	\$0	COSI + COIII. \$402
				lower than expected design costs, and minor changes to several bid items.	NonContract \$0	\$0	
					Other:	<i>\$0</i>	
					Budget Transfer:	\$0	
St. Louis	BA	6S1367	6/2008	Pavement treatment from Rte. 109 north to Rte. 109 south.	\$1,917	\$1,132	-40.95%
				South.	PE \$236	\$61	\$ Difference
		0			CE : \$108	\$90	\$ -785
		Completion 5/20/2009			CN: \$1,573	<i>\$982</i>	
		5/20/2009	Reason(s):	The cost deviated from the actual cost due to practical	RW Inc: \$0	\$0	
			. ,	design after the project was programmed, recent	RW: \$0	\$0	CN Award Cost + Cont. \$950
				changes in market prices for project components, and	Utilities \$0	\$0	COST / COIII. WYOU
				lower than expected engineering costs.	NonContract \$0	\$0	
					Other:	\$0	
					Budget Transfer:	\$0	

9/29/2009 **MoDOT** Page 88

RSMo.21.795.3.(6)

(Dollars in Thousands)

Completion 9/5/2008 Reason(s): The cost estimate deviated from the actual cost due to additional requirements after estimates were established, higher than expected inspection costs, recent changes in market prices for project components, and unexpected change orders. Since the components and unexpected change orders. Since the components and unexpected change orders. Since the components and unexpected change orders. Since the cost of the cost estimate to additional requirements after estimates were established, higher than expected inspection costs, recent changes in market prices for project or components, and unexpected change orders. Since the components and unexpected change orders. Sin	County	Route	Job Number	Award Date	Description of Improvement / Location	Estimate	Cost to Complete	Percent Difference
Completion 9/5/2008 Reason(s): The cost estimate deviated from the actual cost due to additional requirements after estimates were established, higher than expected upspection roats, recent changes in market prices for project CN: \$1,702 \$2,2452 \$700 \$1,702 \$2,2452 \$700 \$1,702 \$2,2452 \$700 \$1,702 \$2,2452 \$1,702 \$2,2452 \$1,702 \$2,2452 \$1,702 \$2,2452 \$1,702 \$1,702 \$2,2452 \$1,702 \$1,	St. Louis	D	6S1472	2/2006		\$2,061	\$2,971	44.15%
Completion 9/5/2008 Reason(s): The cost estimate deviated from the actual cost due to additional requirements after estimates were established, higher than expected inspection costs, recent changes in market prices for project components, and unexpected change orders. Willies \$0 \$10 \\ NonContract \$0 \\ Other: \$0 \\ NonContract \$0 \\ Other: \$1,806 \\ NonContract \$0 \\ Other: \$1,806 \\ S1,806 \\ S1,807 \\ S1,806 \\ S1,807 \\ S1,806 \\ S1,807 \\ S1,806 \\ S1,807 \					east of 1-170. I Toject involves bridge Los IIX.	PE \$242	<i>\$198</i>	\$ Difference
P/5/2008 Reason(s): The cost estimate deviated from the actual cost due to additional requirements after estimates were established, higher than expected inspection costs, recent changes in market prices for project components, and unexpected change orders. FW: 50			Commission			CE: \$117	<i>\$312</i>	\$ 910
Reason(s):						CN: \$1,702	<i>\$2,452</i>	
Additional requirements after estimates were established, higher than expected inspection costs, recent changes in market prices for project components, and unexpected change orders. Cost + Conditional requirements after estimates were established, higher than expected inspection costs, recent changes in market prices for project components, and unexpected change orders. Cother: \$0 cothe			9/3/2006	Reason(s):	The cost estimate deviated from the actual cost due to	RW Inc: \$0	\$0	24/4
St. Louis					additional requirements after estimates were	RW: \$0	\$0	CN Award Cost + Cont. \$2,232
St. Louis						Utilities \$0	\$10	0031 / 00111. 42/202
St. Louis						NonContract \$0	, ,	
St. Louis						Other:	\$0	
141 and west of Rte. 340 to east of Rte. 340.						Budget Transfer:	\$0	
Completion 4/6/2009 Reason(s): The project cost to complete was within +/- 10 percent of the estimate. The project cost to complete was within +/- 10 percent of the estimate. The project cost to complete was within +/- 10 percent of the estimate. RW Inc: \$0 \$0 \$0 \$0 \$0 \$0 \$0 \$0 \$0 \$0 \$0 \$0 \$0	St. Louis	НН	6S2151	6/2008		\$1,806	\$1,849	2.38%
Completion 4/6/2009 Reason(s): The project cost to complete was within +/- 10 percent of the estimate. The project cost to complete was within +/- 10 percent of the estimate. RW Inc: \$0					141 and west of Rie. 340 to east of Rie. 340.	PE \$136	<i>\$27</i>	\$ Difference
A/6/2009 Reason(s): The project cost to complete was within +/- 10 percent of the estimate. The project cost to complete was within +/- 10 percent of the estimate. The project cost to complete was within +/- 10 percent of the estimate. RW Inc: \$0							<i>\$158</i>	*
Reason(s):			-			CN: \$1,516	\$1,664	·
St. Louis HH 6U0808 Completion 2/4/2009 Reason(s): The cost estimate deviated from the actual cost due to additional requirements after estimates were established, higher than expected engineering, right of way, utility costs, and change orders. Changes include replacement of subbase stabilization and increased asphalt costs. RW: \$0			4/6/2009	Reason(s):	The project cost to complete was within ±/- 10 percent	RW Inc: \$0	\$0	
St. Louis HH 6U0808 Completion 2/4/2009 Reason(s): The cost estimate deviated from the actual cost due to additional requirements after estimates were established, higher than expected engineering, right of way, utility costs, and change orders. Changes include replacement of subbase stabilization and increased asphalt costs. Utilities \$50 \$0 \$0 \$0 \$0 \$0 \$0 \$0 \$0 \$0 \$0 \$0 \$0 \$0				. ,		RW: \$0	\$0	CN Award Cost + Cont. \$1,451
St. Louis HH 6U0808 2/2006 Grading, widen to 3 lanes, resurface, signals, lights, bicycle lanes and sidewalks from Rte. 340 to Baxter Road. Completion 2/4/2009 Reason(s): The cost estimate deviated from the actual cost due to additional requirements after estimates were established, higher than expected engineering, right of way, utility costs, and change orders. Changes include replacement of subbase stabilization and increased asphalt costs. St. Louis HH 6U0808 2/2006 Grading, widen to 3 lanes, resurface, signals, lights, bicycle lanes, resurface, signals, lights, bicycle lanes, resurface, signals, lights, bicycle lanes and sidewalks from Rte. 340 to Baxter PE \$979 \$1,449 \$1							\$0	COSI + COIII. \$1,431
St. Louis HH 6U0808 2/2006 Grading, widen to 3 lanes, resurface, signals, lights, bicycle lanes and sidewalks from Rte. 340 to Baxter Road. Completion 2/4/2009 Reason(s): The cost estimate deviated from the actual cost due to additional requirements after estimates were established, higher than expected engineering, right of way, utility costs, and change orders. Changes include replacement of subbase stabilization and increased asphalt costs. St. Louis HH 6U0808 2/2006 Grading, widen to 3 lanes, resurface, signals, lights, bicycle lanes and sidewalks from Rte. 340 to Baxter PE \$979 \$1,449 \$Differed CE: \$736 CN: \$10,721 \$14,772 \$7787 \$778						NonContract \$0	\$0	
St. Louis HH 6U0808 2/2006 Grading, widen to 3 lanes, resurface, signals, lights, bicycle lanes and sidewalks from Rte. 340 to Baxter Road. Completion 2/4/2009 Reason(s): The cost estimate deviated from the actual cost due to additional requirements after estimates were established, higher than expected engineering, right of way, utility costs, and change orders. Changes include replacement of subbase stabilization and increased asphalt costs. Grading, widen to 3 lanes, resurface, signals, lights, bicycle lanes and sidewalks from Rte. 340 to Baxter PE \$979 \$1,449 \$11,735 CN: \$10,721 \$14,772 \$7787 CN Award CN Award Cost + Continues Willities \$199 NonContract \$0 Other: \$0 Other:						Other:	\$0	
bicycle lanes and sidewalks from Rte. 340 to Baxter Road. Completion 2/4/2009 Reason(s): The cost estimate deviated from the actual cost due to additional requirements after estimates were established, higher than expected engineering, right of way, utility costs, and change orders. Changes include replacement of subbase stabilization and increased asphalt costs. Solution 318,041 PE \$979 \$1,449 \$1,735 \$7787 CN: \$10,721 \$780 CN Award CN Award CN Award Cost + Continuous \$199 NonContract \$0 Other: \$0 Other:						Budget Transfer:	\$0	
Completion 2/4/2009 Reason(s): Reason(s)	St. Louis	НН	6U0808	2/2006		\$16,641	\$24,428	46.79%
Completion 2/4/2009 Reason(s): The cost estimate deviated from the actual cost due to additional requirements after estimates were established, higher than expected engineering, right of way, utility costs, and change orders. Changes include replacement of subbase stabilization and increased asphalt costs. **Total **S14,772** **RW Inc: \$0 RW: \$4,006 **Utilities \$199 **NonContract \$0 Other: \$0 CN Award Cost + Contract \$0 Other:						PE \$979	\$1,449	\$ Difference
Reason(s): The cost estimate deviated from the actual cost due to additional requirements after estimates were established, higher than expected engineering, right of way, utility costs, and change orders. Changes include replacement of subbase stabilization and increased asphalt costs. CN: \$10,721 \$14,772 \$561			Commission			CE: \$736	<i>\$1,735</i>	\$ 7787
Reason(s): The cost estimate deviated from the actual cost due to additional requirements after estimates were established, higher than expected engineering, right of way, utility costs, and change orders. Changes include replacement of subbase stabilization and increased asphalt costs. RW: \$4,006 Utilities \$199 NonContract \$0 Utilities \$199 NonContract \$0 Other:						CN: \$10,721	<i>\$14,772</i>	
additional requirements after estimates were established, higher than expected engineering, right of way, utility costs, and change orders. Changes include replacement of subbase stabilization and increased asphalt costs. RW: \$4,006 Utilities \$199 NonContract \$0 Other: \$0			2/4/2009	Reason(s):	The cost estimate deviated from the actual cost due to	RW Inc: \$0	<i>\$561</i>	CAL Assessed
established, higher than expected engineering, right of way, utility costs, and change orders. Changes include replacement of subbase stabilization and increased asphalt costs. Utilities \$199					additional requirements after estimates were	RW: \$4,006	\$5,323	CN Award Cost + Cont.\$13,406
replacement of subbase stabilization and increased asphalt costs. NonContract						Utilities \$199	<i>\$563</i>	0001 , 00111.4 .0, 100
asphalt costs. Other: \$0						NonContract \$0	· ·	
Budget Transfer: \$0						Other:	·	
						Budget Transfer:	\$0	

9/29/2009 **MoDOT** Page 89

RSMo.21.795.3.(6)

(Dollars in Thousands)

County	Route	Job Number	Award Date	Description of Improvement / Location	Estimate	Cost to Complete	Percent Difference
St. Louis	IJ	6S2061	9/2007	Signal interconnects at Rte. JJ from Clayton to Conway, Rte. HH from Rte. 141 to Rte. 340, Rte. 364 at	\$916	\$1,055	15.17%
				Bennington and I-270 west outer road at Clayton.	PE \$71	\$0	\$ Difference
				Maximum CMAQ funds - \$624,000.	CE: \$51	<i>\$155</i>	\$ 139
		4/20/2009			CN: \$742	\$803	
		4/20/2009	Reason(s):	The cost estimate deviated from the actual cost due to	RW Inc: \$0	\$0	
			. ,	additional requirements after estimates were	RW: \$0	\$0	CN Award Cost + Cont. \$910
				established and higher than expected inspection costs.	Utilities \$0	\$0	COST + COIII. \$710
					NonContract \$52	\$0	
					Other:	\$97	
					Budget Transfer:	\$0	
St. Louis	Р	6D0600C	7/2005	1 3/4" resurface lanes and repair pavement from Rte.	\$718	\$1,096	52.65%
				366 to Rte. 30. Let in combination with 6D0600D and 6D0600E.	PE \$0	\$0	\$ Difference
					CE: \$46	\$86	\$ 378
		Completion			CN: \$672	\$1,009	,
		8/6/2008 Reason(s	Reason(s):	Reason(s): The cost estimate deviated from the actual cost due to	RW Inc: \$0	\$0	
			(-)	additional requirements after estimates were	RW: \$0	<i>\$0</i>	CN Award Cost + Cont. \$826
				established and change orders.	Utilities \$0	\$0	COSI + COIII. \$020
					NonContract \$0	\$0	
					Other:	\$0	
					Budget Transfer:	\$0	
St. Louis	Various	611797	5/2006	Replace aged structural signs per SRI requirements at	\$1,353	\$1,093	-19.22%
				various locations.	PE \$45	<i>\$78</i>	\$ Difference
					CE: \$84	<i>\$267</i>	\$ -260
		Completion			CN: \$1,224	\$748	
		11/5/2008	Reason(s):	The cost estimate deviated from the actual cost due to	RW Inc: \$0	\$0	
			(-)-	competition among contractors and recent changes in	RW: \$0	\$0	CN Award Cost + Cont. \$689
				market prices for project components.	Utilities \$0	<i>\$0</i>	CUSI + CUIII. \$009
					NonContract \$0	\$0	
					Other:	\$0	
					Budget Transfer:	\$0	

RSMo.21.795.3.(6)

(Dollars in Thousands)

County	Route	Job Number	Award Date	Description of Improvement / Location	Estimate	Cost to Complete	Percent Difference
St. Louis	Wild	6S1807	6/2007	Mill and resurface pavement from Rte. 109 to Chesterfield Airport Road.	\$3,592	\$2,921	-18.68%
	Horse Creek Rd.			Chesternelu Airport Roau.	PE \$60	\$59	\$ Difference
	CIEER Ru.	Completion			CE: \$227	<i>\$298</i>	\$ -671
		Completion 10/21/2008			CN: \$3,305	<i>\$2,565</i>	
		10/21/2000	Reason(s):	The cost estimate deviated from the actual cost due to	RW Inc: \$0	<i>\$0</i>	CAL Assembly
				redesigns.	RW: \$0	\$0	CN Award Cost + Cont. \$2,741
					Utilities \$0	\$0	0031 / 00m. +=/
					NonContract \$0	\$0	
					Other:	\$0	
					Budget Transfer:	\$0	
St. Louis City	100	611335	1/2005	Replace Chouteau Avenue bridge over railroad with 2 bridges and 6 retained fill sections on Rte. 100 at	\$16,869	\$15,479	-8.24%
				Vandeventer. St. Louis City providing \$1,276 and	PE \$200	\$89	\$ Difference
		Commistion		EWGCC BRM funds for \$5878 under project BRM-	CE: \$1,088	\$1,243	\$ -1390
	10/6/2008	Completion		5451(601).	CN: \$14,837	\$13,630	
		10/0/2006	Reason(s):	The project cost to complete was within +/- 10 percent	RW Inc: \$0	\$0	
				of the estimate.	RW: \$0	\$0	CN Award Cost + Cont.\$12,138
					Utilities \$80	<i>\$254</i>	0031 / 00/11.4 /2/100
					NonContract \$664	<i>\$264</i>	
					Other:	\$0	
					Budget Transfer:	\$0	
St. Louis City	100	6S1879	5/2006	Upgrade signals from McCausland to 4th Street. Arterial improvements for the new I-64.	\$3,641	\$4,982	36.83%
				improvements for the new ros.	PE \$475	<i>\$5</i>	\$ Difference
		Completion			CE: \$203	<i>\$718</i>	\$ 1341
		2/19/2009			CN: \$2,958	\$3,591	
		2/1//2007	Reason(s):	The cost estimate deviated from the actual cost due to	RW Inc: \$0	\$2	CN Award
				additional requirements after estimates were	RW: \$5	\$6	CN Award Cost + Cont. \$3,443
				established, redesigns, and higher than expected inspection costs.	Utilities \$0	\$0	
				mopositori socio.	NonContract \$0	\$12	
					Other:	\$648	
					Budget Transfer:	\$0	

9/29/2009 **MoDOT** Page 91

RSMo.21.795.3.(6)

(Dollars in Thousands)

County	Route	Job Number	Award Date	Description of Improvement / Location	Estimate	Cost to Complete	Percent Difference
St. Louis City	44	611791	7/2007	Rehabilitate existing deck, repair abutment caps, replace abutment and backwall on south side of bridge	\$1,636	\$1,676	2.44%
				and paint bridge at Mississippi Avenue over I-44. Project	PE \$80	\$99	\$ Difference
		Camaniatian		involves bridge A1096.	CE: \$100	<i>\$122</i>	\$ 40
		8/21/2008			CN: \$1,456	<i>\$1,455</i>	
		6/21/2006	Reason(s):	The project cost to complete was within +/- 10 percent	RW Inc: \$0	\$0	
				of the estimate.	RW: \$0	\$0	CN Award Cost + Cont. \$1,468
					Utilities \$0	<i>\$0</i>	COSt 7 COM. \$17100
					NonContract \$0	<i>\$0</i>	
					Other:	\$0	
					Budget Transfer:	\$0	
St. Louis City	44	611929	10/2007	Signal interconnects at the Vandeventer interchange	\$61	\$99	62.30%
				ramps. Maximum CMAQ funding - \$44,625.	PE \$6	<i>\$23</i>	\$ Difference
					CE: \$3	\$31	\$ 38
		Completion 6/5/2009			CN: \$49	<i>\$45</i>	
		0/5/2009	Reason(s):	Reason(s): The cost deviated from the actual cost due to higher	RW Inc: \$0	\$0	
			. ,	than expected engineering costs.	RW: \$0	\$0	CN Award Cost + Cont. \$53
					Utilities \$0	<i>\$0</i>	Cost / Com. 400
					NonContract \$3	\$0	
					Other:	\$0	
					Budget Transfer:	\$0	
St. Louis City	64	6109851	8/2006	Seismic retrofit and replace drainage system from 16th	\$6,857	\$7,385	7.70%
				to 18th Street. Project involves bridge A-15017. Let in combination with 6l1246.	PE \$350	\$1,176	\$ Difference
					CE : \$383	\$109	\$ 528
		Completion 11/5/2008			CN: \$5,574	<i>\$5,902</i>	
		11/3/2008	Reason(s):	The project cost to complete was within +/- 10 percent	RW Inc: \$0	\$8	
				of the estimate.	RW: \$500	\$191	CN Award Cost + Cont. \$5,730
					Utilities \$50	<i>\$0</i>	0031 7 00111. \$3,700
					NonContract \$0	\$0	
					Other:	\$0	
					Budget Transfer:	\$0	

RSMo.21.795.3.(6)

(Dollars in Thousands)

County	Route	Job Number	Award Date	Description of Improvement / Location	Estimate	Cost to Complete	Percent Difference	
St. Louis City	64	610985K	4/2004	Seismic retrofit and replace drainage system, includes retrofit of ramps 6 and 7 from west of relocated 7th	\$19,910	\$28,979	45.55%	
				Street to 4th Street. \$7,000,000 from discretionary	PE \$260	<i>\$172</i>	\$ Difference	
		0		funds. Project involves bridges A-15017 and A-15172.	CE: \$1,250	\$1,441	\$ 9069	
		Completion 11/5/2008		6I0985L combined into this project.	CN: \$18,400	\$27,325		
		11/3/2006	Reason(s):	The cost estimate deviated from the actual cost due to	RW Inc: \$0	\$0		
				redesigns, unexpected change orders, higher than	RW: \$0	\$0	CN Award Cost + Cont.\$20,235	
				expected inspection costs. The increased cost is due to emergency repairs, contaminated soil removal,	Utilities \$0	<i>\$0</i>	COSt 7 COM: \$20,200	
				design changes, and a contract claim in the amount of	NonContract \$0	\$41		
				\$4 million.	Other:	\$0		
					Budget Transfer:	\$0		
St. Louis City	64	611246	8/2006	Roadway improvements for multi-modal center.	\$3,520	\$3,984	13.18%	
				Construct outer road to I-64 between 16th Street and 18th Street. Project involves bridge A-7047. Let with	PE \$314	\$313	\$ Difference	
				6I0985I. MoDOT's maximum commitment is \$3479.	CE: \$210	\$88	\$ 464	
		Completion 11/5/2008			CN: \$2,996	\$3,517		
		11/5/2008	Reason(s):	The cost estimate deviated from the actual cost due to	RW Inc: \$0	\$0		
					coordination with outside agencies, which resulted in	RW: \$0	\$0	CN Award Cost + Cont. \$3,349
				higher than expected utilities, redesigns, and change	Utilities \$0	\$66	COSt + COIII. \$5,547	
				orders.	NonContract \$0	<i>\$0</i>		
					Other:	\$0		
					Budget Transfer:	\$0		
St. Louis City	64	611667	4/2006	Construct new 6th Street ramp downtown St. Louis on I- 64 to replace 8th Street ramp at I-64. Funded from	\$9,764	\$15,601	59.78%	
				Economic Development Funds.	PE \$1,450	\$1,471	\$ Difference	
		0		·	CE : \$428	\$899	\$ 5837	
		Completion 1/7/2009			CN: \$6,240	<i>\$9,158</i>		
		17772009	Reason(s):	The cost estimate deviated from the actual cost due to	RW Inc: \$0	\$107		
				higher than expected right of way costs, redesigns,	RW: \$1,334	\$3,930	CN Award Cost + Cont. \$7,915	
				and unexpected change orders, structural steel redesign, and incentive payment to contractor.	Utilities \$300	\$17	0031 / 00111. 47/710	
				redesign, and incentive payment to contractor.	NonContract \$12	\$20		
					Other:	\$0		
					Budget Transfer:	\$0		

9/29/2009 **MoDOT** Page 93

RSMo.21.795.3.(6)

(Dollars in Thousands)

County	Route	Job Number	Award Date	Description of Improvement / Location	Estimate	Cost to Complete	Percent Difference
St. Louis City	70	611375	2/2001	Replace bridges at Kingshighway and O'Fallon Park and replace signals at three locations in the St. Louis area.	\$5,249	\$8,214	56.49%
				Signals at Kingshighway, O'Fallon Park and Adelaide.	PE \$321	\$416	\$ Difference
				Project involves bridges A-463 and A-264.	CE : \$314	\$202	\$ 2965
		Completion 1/7/2009			CN: \$4,614	\$7,596	
		1///2009	Reason(s):	The cost estimate deviated from the actual cost due to	RW Inc: \$0	\$0	
				redesigns and unexpected change orders.	RW: \$0	\$0	CN Award Cost + Cont. \$5,317
					Utilities \$0	\$0	COST + COM. \$5,517
				NonContract \$0	\$0		
					Other:	\$0	
					Budget Transfer:	\$0	
St. Louis City	70	611376	2/2001	Replace bridges at McKinley (Salisbury) over I-70,	\$4,173	\$4,969	19.08%
				coldmill and resurface east end reversibles in the St. Louis area. Project involves bridges S-262 and A-279.	PE \$363	\$367	\$ Difference
				Lighting and signals will also be replaced.	CE : \$242	\$100	\$ 796
		Completion			CN: \$3,568	\$4,503	*
		1/7/2009	Reason(s):	The cost estimate deviated from the actual cost due to	RW Inc: \$0	\$0	
			(-,	redesigns and unexpected change orders.	RW: \$0	\$0	CN Award Cost + Cont. \$3,888
					Utilities \$0	<i>\$0</i>	COST + COIII. \$5,000
					NonContract \$0	<i>\$0</i>	
					Other:	\$0	
					Budget Transfer:	\$0	
St. Louis City	70	611377	2/2001	Replace Shreve Avenue bridge over I-70 and replace	\$2,052	\$2,537	23.64%
				lighting and signals in the St. Louis area. Project involves bridge A-471.	PE \$252	<i>\$258</i>	\$ Difference
					CE: \$115	\$43	\$ 485
		Completion			CN: \$1,685	\$2,236	
		1/7/2009	Reason(s):	The cost estimate deviated from the actual cost due to	RW Inc: \$0	\$0	
			` ,	unexpected change orders.	RW: \$0	\$0	CN Award Cost + Cont. \$1,700
				-	Utilities \$0	<i>\$0</i>	COSI + COΠΕ. Φ1,700
					NonContract \$0	\$0	
					Other:	\$0	
					Budget Transfer:	\$0	

RSMo.21.795.3.(6)

(Dollars in Thousands)

County	Route	Job Number	Award Date	Description of Improvement / Location	Estimate	Cost to Complete	Percent Difference
St. Louis City	70	611574	2/2002	Waterproofing and deck overlay Martin Luther King Bridge. Bridge no. A4856. Cost shown are 50%	\$181	\$200	10.50%
				MoDOT's share - \$15k for PE and \$150 for construction.	PE \$0	<i>\$0</i>	\$ Difference
				Will be let by IDOT Funded from 6R0200A - 2002 area	CE: \$11	\$0	\$ 19
		Completion 5/21/2009		improvement funds.	CN: \$170	\$200	
		5/21/2009	Reason(s):	The cost deviated from the actual cost due to	RW Inc: \$0	\$0	
				additional requirements after estimates were	RW: \$0	\$0	CN Award Cost + Cont. \$323
				established.	Utilities \$0	\$0	COSI + COIII. \$323
					NonContract \$0	\$0	
					Other:	\$0	
					Budget Transfer:	\$0	
St. Louis City	Н	6P2128	6/2008	Pavement treatment from south of I-270 to Hall Street.	\$698	\$763	9.31%
					PE \$20	\$0	\$ Difference
					CE : \$44	\$103	\$ 65
		Completion			CN: \$634	\$661	,
		1/7/2009	Reason(s):	The project cost to complete was within +/- 10 percent	RW Inc: \$0	\$0	
			(-)	of the estimate.	RW: \$0	\$0	CN Award Cost + Cont. \$648
					Utilities \$0	<i>\$0</i>	COST + COIII. \$040
					NonContract \$0	\$0	
					Other:	\$0	
					Budget Transfer:	\$0	
St. Louis City	Н	6S1987	10/2007	Upgrade closed loop system and install new signals at	\$867	\$699	-19.38%
				Riverview, Gimblim and Adelaide. Maximum CMAQ funding - \$649,932.	PE \$58	\$77	\$ Difference
					CE: \$50	\$122	\$ -168
		Completion			CN: \$731	\$497	
		6/5/2009	Reason(s):	The cost deviated from the actual cost due to	RW Inc: \$0	\$0	
			ν-,	competition among contractors.	RW: \$0	\$0	CN Award Cost + Cont. \$505
					Utilities \$0	\$0	CUSI + CUIII. \$303
					NonContract \$28	\$2	
					Other:	\$0	
					Budget Transfer:	\$0	

9/29/2009 **MoDOT** Page 95

RSMo.21.795.3.(6)

(Dollars in Thousands)

County	Route	Job Number	Award Date	Description of Improvement / Location	Estimate	Cost to Complete	Percent Difference
St. Louis City	Various	6S2156	9/2007	Remove existing signs and light fixtures from various bridges and replace them at new locations on various	\$1,061	\$1,039	-2.07%
				interstates in St. Louis County and St. Louis City.	PE \$90	\$97	\$ Difference
		0			CE : \$62	<i>\$93</i>	\$ -22
		2/19/2009			CN: \$909	\$850	
		2/19/2009	Reason(s):	The project cost to complete was within +/- 10 percent	RW Inc: \$0	\$0	
				of the estimate.	RW: \$0	\$0	CN Award Cost + Cont. \$947
				Utilities \$0	\$0	COST + COIII. \$747	
				NonContract \$0	\$0		
					Other:	\$0	
					Budget Transfer:	\$0	
Various	Various	611645	0/2002	Intelligent Transportation System operation and	\$815	\$679	-16.69%
				management on various interstate routes in the St. Louis area and the Transportation Information Center.	PE \$62	<i>\$0</i>	\$ Difference
				Split from 6R0013D	CE: \$48	\$0	\$ -136
		Completion			CN: \$705	\$679	•
		10/3/2008	Reason(s):	The cost estimate deviated from the actual cost due to	RW Inc: \$0	\$0	
				lower than expected engineering costs.	RW: \$0	\$0	CN Award Cost + Cont. \$700
					Utilities	<i>\$0</i>	COST + COIII. \$700
					NonContract \$0	\$0	
					Other:	\$0	
					Budget Transfer:	\$0	
Various	Various	612035	1/2007	Bridge deck repair on 24 bridges on various locations in	\$704	\$636	-9.66%
				St. Louis and St. Louis City. Several bridges are twin bridges.	PE \$50	\$2	\$ Difference
					CE: \$42	\$140	\$ -68
		Completion			CN: \$612	\$494	*
		12/5/2008	Reason(s):	The project cost to complete was within +/- 10 percent	RW Inc: \$0	\$0	
			(- / -	of the estimate.	RW: \$0	\$0	CN Award
					Utilities \$0	\$0	Cost + Cont. \$551
					NonContract \$0	\$0	
					Other:	\$0	
					Budget Transfer:	\$ <i>0</i>	

9/29/2009 **MoDOT** Page 96

RSMo.21.795.3.(6)

(Dollars in Thousands)

County	Route	Job Number	Award Date	Description of Improvement / Location	Estimate	Cost to Complete	Percent Difference
Various	Various	612144	9/2008	Replace pavement marker lenses at various locations.	\$748	\$757	1.20%
					PE \$100	\$0	\$ Difference
		0			CE : \$42	<i>\$95</i>	\$ 9
		4/20/2009			CN: \$606	\$662	
		4/20/2009	Reason(s):	The project cost to complete was within +/- 10 percent	RW Inc: \$0	\$0	
			. ,	of the estimate.	RW: \$0	\$0	CN Award Cost + Cont. \$710
					Utilities \$0	<i>\$0</i>	COSI + COM. 4710
					NonContract \$0	\$0	
					Other:	\$0	
					Budget Transfer:	\$0	
Various	Various	6P2113	6/2008	Replace existing incandescent signal bulbs with LEDs at various signalized intersections.	\$274	\$349	27.37%
				various signalized intersections.	PE \$10	\$19	\$ Difference
					CE: \$17	\$79	\$ 75
		Completion			CN: \$247	<i>\$251</i>	
		6/5/2009	Reason(s):	The cost deviated from the actual cost due to higher	RW Inc: \$0	<i>\$0</i>	
			()	than expected engineering costs.	RW: \$0	<i>\$0</i>	CN Award Cost + Cont. \$257
					Utilities \$0	<i>\$0</i>	COSI + COIII. \$237
					NonContract \$0	\$0	
					Other:	<i>\$0</i>	
					Budget Transfer:	\$0	
Various	Various	6P2115	3/2008	Repair bridge decks at various locations in St. Louis County, St. Louis City and Jefferson County.	\$759	\$602	-20.69%
				County, St. Louis City and Jenerson County.	PE \$50	\$11	\$ Difference
					CE : \$46	\$117	\$ -157
		Completion 6/5/2009			CN: \$663	\$474	·
		0/3/2009	Reason(s):	The cost deviated from the actual cost due to recent	RW Inc: \$0	\$0	
			, ,	changes in market prices for project components,	RW: \$0	\$0	CN Award Cost + Cont. \$581
				lower than expected design costs, and minor changes	Utilities \$0	<i>\$0</i>	COSI + COIII. \$301
				to several bid items.	NonContract \$0	\$0	
					Other:	\$0	
					Budget Transfer:	\$0	

9/29/2009 **MoDOT** Page 97

RSMo.21.795.3.(6)

(Dollars in Thousands)

County	Route	Job Number	Award Date	Description of Improvement / Location	Estimate	Cost to Complete	Percent Difference
Various	Various	6P2225	6/2008	Replace pedestrian signal heads at various signalized intersections.	\$272	\$239	-12.13%
				intersections.	PE \$5	\$0	\$ Difference
					CE: \$17	<i>\$35</i>	\$ -33
		Completion 6/5/2009			CN: \$250	\$204	
		0/3/2009	Reason(s):	The cost deviated from the actual cost due to	RW Inc: \$0	\$0	
				competition among contractors and minor changes to	RW: \$0	\$0	CN Award Cost + Cont. \$244
				several bid items.	Utilities \$0	\$0	COSI + COIII. \$244
					NonContract \$0	\$0	
					Other:	\$0	
					Budget Transfer:	\$0	
Various	Various	6Q2102	5/2007	Installation of dynamic message signs at various locations statewide on I-44 and I-70. Funded by Central	\$2,124	\$4,762	124.20%
				Office Traffic Division (\$1.6 million) and an Amber Alert	PE \$200	\$137	\$ Difference
				grant (\$400,000).	CE: \$124	\$2,530	\$ 2638
		Completion 11/5/2008			CN: \$1,800	\$2,095	
		11/5/2008	Reason(s):	The cost estimate deviated from the actual cost due to	RW Inc: \$0	\$0	
				higher than expected inspection costs and change	RW: \$0	\$0	CN Award Cost + Cont. \$1,893
				orders.	Utilities \$0	\$0	COST + COIII. \$1,070
					NonContract \$0	\$0	
					Other:	\$0	
					Budget Transfer:	\$0	
Barry	37	7S0830	10/2007	Resurface from Rte. Y to 0.5 mile north of Rte. 37 (south) in Cassville.	\$330	\$211	-36.06%
				(South) in Cassvine.	PE \$13	\$4	\$ Difference
					CE : \$20	\$11	\$ -119
		Completion 2/4/2009			CN: \$296	\$197	
		2/4/2009	Reason(s):	The cost estimate deviated from the actual cost due to	RW Inc: \$0	\$0	
				performing projects in combination, competition among	RW: \$0	\$0	CN Award Cost + Cont. \$172
				contractors, and lower than expected engineering	Utilities \$0	\$0	
				costs.	NonContract \$1	\$0	
					Other:	\$0	
					Budget Transfer:	\$0	

9/29/2009 **MoDOT** Page 98

RSMo.21.795.3.(6)

(Dollars in Thousands)

County	Route	Job Number	Award Date	Description of Improvement / Location	Estimate	Cost to Complete	Percent Difference
Barry	60	7S0845	10/2007	Resurface from 9th Street to east of Chapell Drive in Monett.	\$367	\$221	-39.78%
				ivioriett.	PE \$20	<i>\$5</i>	\$ Difference
		0			CE : \$22	\$11	\$ -146
		2/4/2009			CN: \$324	<i>\$205</i>	
		2/4/2009	Reason(s):	The cost estimate deviated from the actual cost due to	RW Inc: \$0	\$0	
			. ,	performing projects in combination, competition among	RW: \$0	\$0	CN Award Cost + Cont. \$181
				contractors, and lower than expected engineering	Utilities \$0	<i>\$0</i>	COSI + COM. VIOI
				costs.	NonContract \$1	<i>\$0</i>	
					Other:	\$0	
					Budget Transfer:	\$0	
Barton	43	7S0839	10/2007	Resurface from Rte. 160 to Rte. 171.	\$2,437	\$1,836	-24.66%
					PE \$100	\$3	\$ Difference
					CE: \$150	<i>\$51</i>	\$ -601
		4/6/2009			CN: \$2,186	<i>\$1,783</i>	
		4/6/2009	Reason(s):	The cost estimate deviated from the actual cost due	RW Inc: \$0	<i>\$0</i>	
			, ,	to performing the work in combination, competition	RW: \$0	<i>\$0</i>	CN Award Cost + Cont. \$1,540
				among contractors, and lower than expected	Utilities \$0	<i>\$0</i>	COSI + COM. \$1,040
				engineering costs.	NonContract \$1	<i>\$0</i>	
					Other:	\$0	
					Budget Transfer:	\$0	
Jasper	171	7P0853	10/2007	Resurface from Rte. 43 to Bus. 71 and disconnected sections of shoulders from 0.3 mile east of Rte. D to	\$2,189	\$1,544	-29.47%
				Rte. 71.	PE \$20	\$7	\$ Difference
		0			CE: \$139	\$48	\$ -645
		Completion 4/6/2009			CN: \$2,029	\$1,489	
		4/0/2009	Reason(s):	The cost estimate deviated from the actual cost due to	RW Inc: \$0	\$0	
			. ,	performing the work in combination, competition	RW: \$0	\$0	CN Award Cost + Cont. \$1,696
				among contractors, lower than expected engineering	Utilities \$0	<i>\$0</i>	0031 7 00111. \$ 17070
				costs, and change orders.	NonContract \$1	<i>\$0</i>	
					Other:	\$0	
					Budget Transfer:	\$0	

9/29/2009 **MoDOT** Page 99

RSMo.21.795.3.(6)

(Dollars in Thousands)

1/1 to Rte. 66. Project involves 1-24 pavement and relates to 7U0436J. Includes interchanges at Zora Street and Newman Road. Amendment 3 new major project.	\$10,58 \$1,438 \$542 \$2	e Difference -25.55%
171 to Rte. 66. Project involves 1-24' pavement and relates to 7U0436J. Includes interchanges at Zora Street and Newman Road. Amendment 3 new major project.	\$1,438 \$1,10 \$542 \$2	
relates to 7U0436J. Includes interchanges at Zora Street and Newman Road. Amendment 3 new major project.	\$542 \$2	\$ Difference
Completion project	ψ3+Z	
Completion project.	47.000	9 3633
7/21/2008 CN:	\$7,900 \$4,5	57
Reason(s): The cost estimate deviated from the actual cost due to RW Inc:	\$5 \$4	16
competition among contractors, lower than expected RW:	\$4,336 \$4,2	CN Award Cost + Cont. \$4,502
asphalt costs, and lower than expected engineering Utilities		50
costs. NonContract	t \$0	50
Other:	,	80
Budget Trans	nsfer:	0
Jasper 249 7U0436H 9/2007 Grading, drainage, paving, and interchange lighting from \$	59,374 \$8,62	-8.00%
Rte. 171 to Zora Street. Project relates to 7U0436, 7U0436G and 7U0436I.	\$445 \$1,02	\$ Difference
CF.	\$573 \$3	
Completion CN:	\$8,356 \$7,2	78
Reason(s): The project cost to complete was within +/- 10 percent RW Inc:	\$0	50
of the estimate.	\$0	CN Award Cost + Cont. \$6,831
Utilities		50
NonContract	t \$0	50
Other:	;	80
Budget Trans	nsfer:	0
Jasper 249 7U0436I 3/2006 Grading and bridges for interchange at Rte. 171. Project \$2 relates to 7U0436K.	26,871 \$26,92	0.20%
PE	\$760 \$3,34	Difference
CE:	\$1,677 \$1,00	97 \$ 55
Completion 1/22/2009 CN: \$.	\$24,434 \$22,5	36
Reason(s): The project cost to complete was within +/- 10 percent RW Inc:	\$0	\$0
of the estimate.	\$0	CN Award Cost + Cont.\$22,379
Utilities	\$0	50
NonContract	t \$0	50
Other:	,	80
Budget Trans	nsfer:	0

9/29/2009 **MoDOT** Page 100

RSMo.21.795.3.(6)

(Dollars in Thousands)

		Job	Award			Cost to	Percent
County	Route	Number	Date	Description of Improvement / Location	Estimate	Complete	Difference
Jasper	249	7U0436J	7/2006	Grading and bridges to add lanes for a dual divided highway from Rte. 171 to Rte. 66. Project relates to	\$14,736	\$10,469	-28.96%
				7U0436 and incorporates work formerly associated with	PE \$1,026	<i>\$623</i>	\$ Difference
		Campletian		7U0436L. Includes interchanges at Zora Street and	CE : \$880	<i>\$511</i>	\$ -4267
		Completion 8/6/2008		Newman Road.	CN: \$12,829	\$9,336	
		6/6/2006	Reason(s):	The cost estimate deviated from the actual cost due to	RW Inc: \$0	\$0	
				competition among contractors, lower than expected	RW: \$0	\$0	CN Award Cost + Cont. \$9,911
				earthwork costs, and lower than expected engineering	Utilities \$0	\$0	0031 7 00711. 427711
				costs.	NonContract \$1	\$0	
					Other:	\$0	
					Budget Transfer:	\$0	
Jasper 249	249	7U0436K	3/2006	Specialized bridge foundation work and sub-surface ground improvements for interchange at Rte. 171.	\$6,299	\$9,481	50.52%
				Project relates to 7U0436I.	PE \$169	\$3	\$ Difference
					CE : \$394	\$487	\$ 3182
		1/22/2009			CN: \$5,736	\$8,991	
		1/22/2009	Reason(s):	The cost estimate deviated from the actual cost due to	RW Inc: \$0	\$0	
			. ,	no historical data for estimating and uncertainties	RW: \$0	\$0	CN Award Cost + Cont. \$7,380
				about the actual extent of mine shafts.	Utilities \$0	<i>\$0</i>	COST + COM. \$7,000
					NonContract \$0	\$0	
					Other:	\$0	
					Budget Transfer:	\$0	
Jasper	44	712153	6/2008	Resurface westbound lanes from 0.3 mile east of Rte. 66 (west) to 0.7 mile west of Rte. 66 (west).	\$142	\$123	-13.38%
				oo (west) to 0.7 Time west of Rie. oo (west).	PE \$3	\$1	\$ Difference
					CE: \$9	\$7	\$ -19
		Completion 1/7/2009			CN: \$130	\$114	
		1/1/2009	Reason(s):	The cost estimate deviated from the actual cost due to	RW Inc: \$0	\$0	
			. ,	this being an on-call repair project. The need for	RW: \$0	\$0	CN Award Cost + Cont. \$134
				repairs was lower than estimated.	Utilities \$0	\$0	υσι τ υσιι. φ134
					NonContract \$0	\$0	
					Other:	\$0	
					Budget Transfer:	\$0	

9/29/2009 **MoDOT** Page 101

RSMo.21.795.3.(6)

(Dollars in Thousands)

County	Route	Job Number	Award Date	Description of Improvement / Location	Estimate	Cost to Complete	Percent Difference
Jasper	571	7S0774	1/2007	Grading and paving for geometric and signal improvements at Rte. E (Fairview Avenue) in Carthage.	\$275	\$370	34.55%
				Cost-share project with City of Carthage. Right of way	PE \$28	\$31	\$ Difference
		Cammiatian		acquisition by City of Carthage.	CE : \$16	\$36	\$ 95
		7/21/2008			CN: \$230	\$303	
		7/21/2006	Reason(s):	The cost estimate deviated from the actual cost due to	RW Inc: \$0	\$0	
			. ,	higher than expected earthwork and engineering costs.	RW: \$1	\$0	CN Award Cost + Cont. \$296
					Utilities \$0	<i>\$0</i>	COST + COIII. \$270
					NonContract \$0	<i>\$0</i>	
					Other:	\$0	
					Budget Transfer:	\$0	
Jasper	571	7S0836	10/2007	Pavement improvement from 0.3 mile north of Rte. 71	\$55	\$21	-61.82%
				(south) to Rte. 71 (south) in Carthage.	PE \$5	\$6	\$ Difference
					CE: \$3	\$1	\$ -34
		Completion			CN: \$46	<i>\$15</i>	*
		10/6/2008	Reason(s):	The cost estimate deviated from the actual cost due to	RW Inc: \$0	\$0	
				performing projects in combination and competition	RW: \$0	\$0	CN Award
				among contractors.	Utilities \$0	<i>\$0</i>	Cost + Cont. \$19
					NonContract \$1	\$0	
					Other:	<i>\$0</i>	
					Budget Transfer:	\$0	
Jasper	66	7S0741	11/2007	Replace culvert between Moffet and Byers avenues in Joplin.	\$384	\$310	-19.27%
				Зорин.	PE \$72	\$69	\$ Difference
					CE : \$20	<i>\$76</i>	\$ -74
		Completion 12/5/2008			CN: \$291	\$166	
		12/3/2008	Reason(s):	The cost estimate deviated from the actual cost due to	RW Inc: \$0	\$0	 .
			` ,	competition among contractors and practical design	RW: \$0	\$0	CN Award Cost + Cont. \$174
				after the project was programmed.	Utilities \$0	<i>\$0</i>	COST + COIII. WITH
					NonContract \$1	\$0	
					Other:	\$0	
					Budget Transfer:	\$0	

9/29/2009 **MoDOT** Page 102

RSMo.21.795.3.(6)

(Dollars in Thousands)

County	Route	Job Number	Award Date	Description of Improvement / Location	Estimate	Cost to Complete	Percent Difference
Jasper	66	7S0835	10/2007	Pavement improvement from 0.4 mile west of Bus. 71 to 0.1 mile west of Bus. 71 in Joplin.	\$61	\$41	-32.79%
				0.1 Titile West of Bus. 71 iii sopiiii.	PE \$1	\$8	\$ Difference
		0			CE : \$4	<i>\$2</i>	\$ -20
		Completion 10/6/2008			CN: \$55	\$31	
		10/0/2008	Reason(s):	The cost estimate deviated from the actual cost due to	RW Inc: \$0	\$0	
			performing projects in combination and competition	RW: \$0	\$0	CN Award Cost + Cont. \$34	
				among contractors.	Utilities \$0	\$0	Cost / Com. vo /
					NonContract \$1	\$0	
					Other:	\$0	
					Budget Transfer:	\$0	
Jasper 71	71	7P0699	1/2007	Grading and paving to construct ramps for interchange at Fairview Avenue in Carthage. Cost share project with	\$3,737	\$3,245	-13.17%
				City of Carthage and TEA-21 high priority project.	PE \$283	\$380	\$ Difference
				Project involves bridge A3564.	CE : \$186	\$189	\$ -492
		Completion			CN: \$2,717	\$1,870	
		7/21/2008	Reason(s):	The cost estimate deviated from the actual cost due to	RW Inc: \$35	\$86	
			()	practical design after the project was programmed,	RW: \$233	\$593	CN Award Cost + Cont. \$1,920
				competition among contractors, and lower than	Utilities \$283	<i>\$127</i>	COSt + COIN. \$1,720
				expected utility costs.	NonContract \$0	<i>\$0</i>	
					Other:	\$0	
					Budget Transfer:	\$0	
Jasper	71	7P0833	10/2007	Pavement and bridge improvement from 20th Street in	\$800	\$583	-27.13%
				Joplin to Rte. 175. Project incorporates project 7P0840 and involves bridges A5153, A5218, A5219, A5222,	PE \$7	\$9	\$ Difference
				A5223, A5224, A5225, A5872, A5873, A5154, and	CE : \$51	\$16	\$ -217
		Completion 10/6/2008		A5221.	CN: \$741	<i>\$558</i>	-
		10/0/2008	Reason(s):	The cost estimate deviated from the actual cost due to	RW Inc: \$0	<i>\$0</i>	
			, ,	performing projects in combination, competition among	RW: \$0	<i>\$0</i>	CN Award Cost + Cont. \$598
				contractors, lower than expected engineering costs,	Utilities \$0	<i>\$0</i>	COSI + COIII. \$370
				and change orders.	NonContract \$1	<i>\$0</i>	
					Other:	\$0	
					Budget Transfer:	\$0	

9/29/2009 **MoDOT** Page 103

RSMo.21.795.3.(6)

(Dollars in Thousands)

County	Route	Job Number	Award Date	Description of Improvement / Location	Estimate	Cost to Complete	Percent Difference
Jasper	FF	7S0854	10/2007	Resurface disconnected sections from 0.2 mile east of Duquesne Road to County Road 190 in Joplin.	\$657	\$385	-41.40%
				Buquesite Road to County Road 150 in Sopiin.	PE \$6	<i>\$5</i>	\$ Difference
		Completion			CE: \$42	\$38	\$ -272
		Completion 4/6/2009			CN: \$608	<i>\$342</i>	
		4/0/2009	Reason(s):	The cost estimate deviated from the actual cost due to	RW Inc: \$0	\$0	24/4
				performing the work in combination and competition	RW: \$0	\$0	CN Award Cost + Cont. \$359
				among contractors.	Utilities \$0	<i>\$0</i>	0031 / 00/11. 4007
					NonContract \$1	<i>\$0</i>	
					Other:	\$0	
					Budget Transfer:	\$0	
Lawrence	174	7S0829	10/2007	Resurface from I-44 to Rtes. K and N.	\$462	\$491	6.28%
					PE \$60	\$3	\$ Difference
					CE: \$26	\$14	\$ 29
		Completion 2/4/2009			CN: \$376	\$474	
		2/4/2009	Reason(s):	The project cost to complete was within +/- 10 percent	RW Inc: \$0	\$0	
			()	of the estimate.	RW: \$0	\$0	CN Award Cost + Cont. \$302
					Utilities \$0	\$0	COSI + COIII. \$302
					NonContract \$0	\$0	
					Other:	\$0	
					Budget Transfer:	\$0	
Lawrence	39	7P0831	10/2007	Resurface from Carnation Street to Rte. 60 in Aurora.	\$723	\$399	-44.81%
					PE \$20	\$6	\$ Difference
					CE : \$45	<i>\$28</i>	\$ -324
		Completion 2/4/2009			CN: \$656	\$366	·
		2/4/2009	Reason(s):	The cost estimate deviated from the actual cost due to	RW Inc: \$0	\$0	
			, ,	performing projects in combination, competition among	RW: \$0	\$0	CN Award Cost + Cont. \$370
				contractors, and lower than expected engineering	Utilities \$0	<i>\$0</i>	COSI + COIII. \$570
				costs.	NonContract \$2	\$0	
					Other:	\$0	
					Budget Transfer:	\$0	

9/29/2009 **MoDOT** Page 104

RSMo.21.795.3.(6)

(Dollars in Thousands)

County	Route	Job Number	Award Date	Description of Improvement / Location	Estimate	Cost to Complete	Percent Difference
Lawrence	44	4P2236H	5/2008	Striping from 0.4 mile east of Jasper County line to 0.9 mile west of Rte. 97.	\$23	\$24	4.35%
				Time west of rite. 97.	PE \$2	\$2	\$ Difference
		0			CE: \$1	\$1	\$ 1
		Completion 11/19/2008			CN: \$20	\$22	
		11/19/2006	Reason(s):	The project cost to complete was within +/- 10 percent	RW Inc: \$0	\$0	
			. ,	of the estimate.	RW: \$0	\$0	CN Award Cost + Cont. \$21
					Utilities \$0	<i>\$0</i>	COSI + COIII. \$21
					NonContract \$0	\$0	
					Other:	\$0	
					Budget Transfer:	\$0	
Lawrence	44	710841	10/2007	Resurface from 0.8 mile west of Rte. 97 to 0.4 mile east of Rte. 39.	\$6,420	\$5,393	-16.00%
				of Rie. 59.	PE \$170	<i>\$5</i>	\$ Difference
					CE : \$401	<i>\$178</i>	\$ -1027
		Completion 2/4/2009			CN: \$5,848	\$5,210	
		2/4/2009	Reason(s):	The cost estimate deviated from the actual cost due to	RW Inc: \$0	\$0	
			. ,	performing projects in combination, competition among	RW: \$0	\$0	CN Award Cost + Cont. \$4,433
				contractors, and lower than expected engineering	Utilities \$0	<i>\$0</i>	COSt + COIII. \$4,430
				costs.	NonContract \$1	\$0	
					Other:	\$0	
					Budget Transfer:	\$0	
Lawrence	60	7S0843	10/2007	Resurface from 1.6 miles west of Rte. 39 to 1.2 miles east of Rte. 39 in Aurora.	\$459	\$258	-43.79%
				east of Rie. 33 III Autora.	PE \$25	\$4	\$ Difference
		0			CE : \$28	\$11	\$ -201
		Completion 2/4/2009			CN: \$406	<i>\$243</i>	
		2/4/2009	Reason(s):	The cost estimate deviated from the actual cost due to	RW Inc: \$0	<i>\$0</i>	
			. ,	performing projects in combination, competition among	RW: \$0	\$0	CN Award Cost + Cont. \$241
				contractors, and lower than expected engineering	Utilities \$0	<i>\$0</i>	COST + COIII. VZ41
				costs.	NonContract \$0	<i>\$0</i>	
					Other:	\$0	
					Budget Transfer:	\$0	

9/29/2009 **MoDOT** Page 105

RSMo.21.795.3.(6)

(Dollars in Thousands)

Reason(s): The project cost to complete was within +/- 10 percent of the estimate. The project cost to complete was within +/- 10 percent of the estimate. The project cost to complete was within +/- 10 percent of the estimate. The project cost to complete was within +/- 10 percent of the estimate. The project cost to complete was within +/- 10 percent of the estimate. The project cost to complete was within +/- 10 percent of the estimate. The project cost to complete was within +/- 10 percent of the estimate. S2,247,766	County	Route	Job Number	Award Date	Description of Improvement / Location	Estimate	Cost to Complete	Percent Difference
Completion 8/6/2008 Reason(s): The project cost to complete was within +/- 10 percent of the estimate. The project cost to complete was within +/- 10 percent of the estimate. The project cost to complete was within +/- 10 percent of the estimate. The project cost to complete was within +/- 10 percent of the estimate. The project cost to complete was within +/- 10 percent of the estimate. The project cost to complete was within +/- 10 percent of the estimate. The project cost to complete was within +/- 10 percent of the estimate. The project cost to complete was within +/- 10 percent of the estimate. The project cost to complete was within +/- 10 percent of the estimate. The project cost to complete was within +/- 10 percent of the estimate. The project cost to complete was within +/- 10 percent of the estimate. The project cost to complete was within +/- 10 percent of the estimate. The project cost to complete was within +/- 10 percent of the estimate. The project cost to complete was within +/- 10 percent of the estimate. The project cost to complete was within +/- 10 percent of the estimate. The project cost to complete was within +/- 10 percent of the estimate. The project cost to complete was within +/- 10 percent of the estimate. The project cost to complete was within +/- 10 percent of the estimate. The project cost to complete was within +/- 10 percent of the estimate. The project cost to complete was within +/- 10 percent of the estimate. The project cost to complete was within +/- 10 percent of the estimate. The project cost to complete was within +/- 10 percent of the estimate. The project cost to complete was within +/- 10 percent of the estimate. The project cost to complete was within +/- 10 percent of the estimate estimate deviated from the actual cost due to percent of the estimate. The project cost to complete was within +/- 10 percent of the estimate estimate deviated from the actual cost due to percent of the estimate deviated from the actu	McDonald	71	7P0601C	5/2005		\$30,644	\$29,017	-5.31%
Completion 8/6/2008 Reason(s): The project cost to complete was within +/- 10 percent of the estimate. The project cost to complete was within +/- 10 percent of the estimate. The project cost to complete was within +/- 10 percent of the estimate. The project cost to complete was within +/- 10 percent of the estimate. The project cost to complete was within +/- 10 percent of the estimate. The project cost to complete was within +/- 10 percent of the estimate. The project cost to complete was within +/- 10 percent of the estimate. The project cost to complete was within +/- 10 percent of the estimate. The project cost to complete was within +/- 10 percent of the estimate. The project cost to complete was within +/- 10 percent of the estimate. The project cost to complete was within +/- 10 percent of the estimate of the estimate. The project cost to complete was within +/- 10 percent of the estimate of t						PE \$2,358	\$1,357	\$ Difference
Reason(s): The project cost to complete was within +/- 10 percent of the estimate. The project cost to complete was within +/- 10 percent of the estimate. The project cost to complete was within +/- 10 percent of the estimate. Subject to the estimate.			0		7P0601I.	CE: \$1,680	\$1,090	\$ -1627
Reason(s): The project cost to complete was within +/- 10 percent of the estimate. The project cost to complete was within +/- 10 percent of the estimate. The project cost to complete was within +/- 10 percent of the estimate. So S.25 S.2.119 CN Award Cost + Cont. \$25.						CN: \$24,716	\$24,028	
McDonald 71 7P0601F 5/2005 Paving of 4-lane divided freeway from 0.9 mile south of Rte. EE to 2.1 miles south of Pineville. Relates to P0601C, 7P0601G, 7P0601G and 7P0601L Sp. 20 Sp. 366 Sp.			6/0/2006	Reason(s):	The project cost to complete was within +/- 10 percent	RW Inc: \$0	<i>\$225</i>	
McDonald 71 7P0601F 5/2005 Paving of 4-lane divided freeway from 0.9 mile south of Rte. EE to 2.1 miles south of Pineville, Relates to 7P0601C, 7P0601G and 7P06011. Sp.366 SB.428 -10.01% Sp.366 SB.428 Sp.337 Sp.366 SB.428 Sp.337 Sp.366 SB.428 Sp.337 Sp.366 SB.428 Sp.337 Sp.338 Sp.33						RW: \$1,655	\$2,119	
McDonald 71 7P0601F 5/2005 Paving of 4-lane divided freeway from 0.9 mile south of Re. EE to 2.1 miles south of Proeville. Relates to 7P0601C, 7P0601G and 7P06011. S 9,366 S 8,428 -10.0196 S 9,366 S 8,428 -10.0196 S 9,366 S 8,428 -10.0196 S 9,366 S 8,428 S 9,344						Utilities \$234	<i>\$196</i>	COSt / COM. \$20,020
McDonald 71 7P0601F 5/2005 Paving of 4-lane divided freeway from 0.9 mile south of Rte. EE to 2.1 miles south of Proposition Reason(s): Performing projects in combination, competition among contractors, and lower than expected engineering costs. Paving for 4-lane divided freeway from 0.8 mile north of Rte. EE. Relates to Proposition among contractors, and lower than expected engineering costs. Performing projects in combination, competition among contractors, and lower than expected engineering costs. Performing projects in combination with 7P0601C, 7P0601F, and 7P0601B. Performing projects in combination, competition among contractors, and lower than expected engineering costs. Performing projects in combination, competition among contractors, and lower than expected engineering costs. Performing projects in combination, competition among contractors, and lower than expected engineering costs. Performing projects in combination, competition among contractors, and lower than expected engineering costs. Performing projects in combination, competition among costs. Performing projects in combination with Performing projects in combination with Performing projects in combination with Performing projects in combination with Performing projects in combination with Performing projects in combination with Perf						NonContract \$1	, ,	
McDonald 71 7P0601F 5/2005 Paving of 4-lane divided freeway from 0.9 mile south of Rte. EE to 2.1 miles south of Procotic, 7P0601C, 7P0601C, 3P0601C. PE \$569 \$137 \$13						Other:	\$2	
Reserved Reserved						Budget Transfer:	\$0	
Completion 8/6/2008 Reason(s): The cost estimate deviated from the actual cost due to performing projects in combination, competition among contractors, and lower than expected engineering costs. Paint for the cost estimate deviated from the actual cost due to performing projects in combination, competition among contractors, and lower than expected engineering costs. Paint for the cost estimate deviated from the actual cost due to performing projects in combination, competition among contract \$1	McDonald 7	71	7P0601F	5/2005		\$9,366	\$8,428	-10.01%
Completion 8/6/2008 Reason(s): The cost estimate deviated from the actual cost due to performing projects in combination, competition among contractors, and lower than expected engineering costs. The cost estimate deviated from the actual cost due to performing projects in combination, competition among contractors, and lower than expected engineering costs. The cost estimate deviated from the actual cost due to performing projects in combination with 7P0601C, 7P0601F, and 7P0601L. Let in combination with 7P0601C, 7P0601F, and 7P0601L. The cost estimate deviated from the actual cost due to performing projects in combination, competition among contractors, and lower than expected engineering costs. CE: \$560						PE \$569	\$137	\$ Difference
Reason(s): The cost estimate deviated from the actual cost due to performing projects in combination, competition among costs. The cost estimate deviated from the actual cost due to performing projects in combination, competition among costs. The cost estimate deviated from the actual cost due to performing projects in combination with 7P0601C, 7P0601F, and 7P0601B. Let in combination with 7P0601C, 7P0601F, and 7P0601B. The cost estimate deviated from the actual cost due to performing projects in combination, competition among contractors, and lower than expected engineering costs. Security Se					,		\$444	*
Reason(s): The cost estimate deviated from the actual cost due to performing projects in combination, competition among contractors, and lower than expected engineering costs. McDonald 71 7P0601G Completion 8/6/2008 Reason(s): The cost estimate deviated from the actual cost due to performing projects in combination, competition among contractors, and lower than expected engineering RW: \$0 \$0 \$0 \$0 \$0 \$0 \$0 \$0			-			CN: \$8,236	\$7,847	
performing projects in combination, competition among contractors, and lower than expected engineering costs. RW: \$0			8/6/2008	Reason(s):	The cost estimate deviated from the actual cost due to	RW Inc: \$0	\$0	
McDonald 71 7P0601G 5/2005 Paving for 4-lane divided freeway from 0.8 mile north of Rte. EE to 0.9 mile south of Rte. EE. Relates to 7P0601D. Let in combination with 7P0601C, 7P0601F, and 7P0601I. The cost estimate deviated from the actual cost due to performing projects in combination, competition among contractors, and lower than expected engineering costs. Willities \$0 NonContract \$1 \$0 \$0 \$0 \$0 \$0 \$0 \$0						RW: \$0	\$0	
McDonald 71 7P0601G 5/2005 Paving for 4-lane divided freeway from 0.8 mile north of Rte. EE to 0.9 mile south of Rte. EE. Relates to 7P0601D. Let in combination with 7P0601C, 7P0601F, and 7P0601I. PE \$386 \$1.24 \$1.50 \$-36.72%						Utilities \$0	\$0	COSt 7 COM: \$77012
McDonald 71 7P0601G					Costs.	NonContract \$1	\$0	
McDonald 71 7P0601G 5/2005 Paving for 4-lane divided freeway from 0.8 mile north of Rte. EE to 0.9 mile south of Rte. EE. Relates to 7P0601D. Let in combination with 7P0601C, 7P0601F, and 7P0601I. PE \$386 \$124 \$151 \$-2408						Other:	\$0	
Reason(s): Reason						Budget Transfer:	\$0	
Completion 8/6/2008 Reason(s): Reason(s): The cost estimate deviated from the actual cost due to performing projects in combination, competition among contractors, and lower than expected engineering costs. The cost estimate deviated from the actual cost due to performing projects in combination, competition among contractors, and lower than expected engineering costs. The cost estimate deviated from the actual cost due to performing projects in combination, competition among contractors, and lower than expected engineering costs. The cost estimate deviated from the actual cost due to performing projects in combination, competition among contractors, and lower than expected engineering costs. PE \$386 CE: \$393 CN: \$5,778 RW Inc: \$0 RW: \$0 Utilities \$0 NonContract \$1 S0 Cost + Cont. \$4,0 Cost + Cost + Cont. \$4,0 Cost +	McDonald	71	7P0601G	5/2005		\$6,558	\$4,150	-36.72%
Completion 8/6/2008 Reason(s): The cost estimate deviated from the actual cost due to performing projects in combination, competition among contractors, and lower than expected engineering costs. The cost estimate deviated from the actual cost due to performing projects in combination, competition among contractors, and lower than expected engineering costs. The cost estimate deviated from the actual cost due to performing projects in combination, competition among contractors, and lower than expected engineering costs. The cost estimate deviated from the actual cost due to performing projects in combination, competition among contractors, and lower than expected engineering costs. The cost estimate deviated from the actual cost due to performing projects in combination, competition among contractors, and lower than expected engineering costs.						PE \$386	<i>\$124</i>	\$ Difference
Reason(s): The cost estimate deviated from the actual cost due to performing projects in combination, competition among contractors, and lower than expected engineering costs. The cost estimate deviated from the actual cost due to performing projects in combination, competition among contractors, and lower than expected engineering costs. CN: \$5,778 RW Inc: \$0 RW: \$0 Utilities \$0 NonContract \$1 Other: \$0 CN Award Cost + Cont. \$4,0			0		and 7P0601I.	CE : \$393	<i>\$151</i>	\$ -2408
Reason(s): The cost estimate deviated from the actual cost due to performing projects in combination, competition among contractors, and lower than expected engineering costs. RW Inc: \$0						CN: \$5,778	\$3,875	
performing projects in combination, competition among contractors, and lower than expected engineering costs. RW: \$0			8/0/2008	Reason(s):	The cost estimate deviated from the actual cost due to	RW Inc: \$0	\$0	
contractors, and lower than expected engineering costs. Utilities					performing projects in combination, competition among	RW: \$0	\$0	CN Award Cost + Cont. \$4,037
		1				Utilities \$0	\$0	0001, 00111. 4 1,007
Guer.					cosis.	NonContract \$1	*	
Budget Transfer: \$0						Other:	·	
						Budget Transfer:	\$0	

9/29/2009 **MoDOT** Page 106

RSMo.21.795.3.(6)

(Dollars in Thousands)

County Route Number Date Description of Improvement / Location Estimate Commodition McDonald 71 7P06011 5/2005 Bridges, minor grading and drainage for 4-lane divided freeway from 0.9 mile south of Rte. EE to 2.1 miles south of Pineville. Relates to 7P0601C, 7P0601F and 7P0601G. PE \$11,111 CE: \$773 CN: \$11,364 \$1.00 CE: \$11,364 \$1.00 CE: \$11,364 \$1.00 CE: \$11,364 \$1.	st to plete 1,205 \$592 \$623	Percent Difference
Completion 8/6/2008 Reason(s): The cost estimate deviated from the actual cost due to performing projects in combination, competition among contractors, and lower than expected engineering costs. Safety improvements from 0.2 mile north of Bus. 71/Wolf Den Road. The project cost to complete was within +/- 10 percent of the estimate. Safety improvements from 0.2 miles outh of Pineville. Relates to 7P0601C, 7P0601F and PE \$1,111 CE: \$773 CN: \$11,364 RW Inc: \$0 RW: \$0 Utilities \$0 NonContract \$0 Other: Budget Transfer:	\$592	4- 4-4
Completion 8/6/2008 Reason(s): Reason(s): The cost estimate deviated from the actual cost due to performing projects in combination, competition among contractors, and lower than expected engineering costs. McDonald 71 7P2151 8/2008 Reason(s): Safety improvements from 0.2 mile north of Bus. 71/Wolf Den Road to 0.7 mile south of Bus. 71/Wolf Den Road. Completion 2/19/2009 Reason(s): The project cost to complete was within +/- 10 percent of the estimate. South of Pineville. Relates to 7P0601C, 7P0601F and PE \$1,111 CE: \$7773 CN: \$11,364 RW Inc: \$0 Utilities \$0 NonContract \$0 Other: Budget Transfer: \$322 PE \$39 CE: \$18 CN: \$265 RW Inc: \$0 RW: \$0 Utilities \$0 NonContract \$0 Utilities \$0 NonContract \$0 Utilities \$0 NonContract \$0 Utilities \$0 NonContract \$0 Utilities \$0 NonContract \$0 Utilities \$0 NonContract \$0	, -	-15.42%
Completion 8/6/2008 Reason(s): The cost estimate deviated from the actual cost due to performing projects in combination, competition among contractors, and lower than expected engineering costs. The cost estimate deviated from the actual cost due to performing projects in combination, competition among contractors, and lower than expected engineering RW: \$0 Vtillities \$0 NonContract \$0 Other: Budget Transfer: McDonald 71	\$623	\$ Difference
Reason(s): The cost estimate deviated from the actual cost due to performing projects in combination, competition among contractors, and lower than expected engineering costs. McDonald 71 7P2151 8/2008 Safety improvements from 0.2 mile north of Bus. 71/Wolf Den Road to 0.7 mile south of Bus. 71/Wolf Den Road. Completion 2/19/2009 Reason(s): The project cost to complete was within +/- 10 percent of the estimate. CN: \$11,364 RW Inc: \$0 RW: \$0 Utilities \$0 NonContract \$0 Other: Budget Transfer: \$22 PE \$39 CE: \$18 CN: \$265 RW Inc: \$0 RW: \$0 Utilities \$0 NonContract \$0 Other: Budget Transfer:		\$ -2043
Reason(s): The cost estimate deviated from the actual cost due to performing projects in combination, competition among contractors, and lower than expected engineering costs. The cost estimate deviated from the actual cost due to performing projects in combination, competition among contractors, and lower than expected engineering costs. RW: \$0 Utilities \$0 NonContract \$0 Other: Budget Transfer: McDonald 71 7P2151 8/2008 Safety improvements from 0.2 mile north of Bus. 71/Wolf Den Road to 0.7 mile south of Bus. 71/Wolf Den Road. Completion 2/19/2009 Reason(s): The project cost to complete was within +/- 10 percent of the estimate. The project cost to complete was within +/- 10 percent of the estimate. RW: \$0 Utilities \$0 NonContract \$0 Utilities \$0 Utilities \$0 NonContract \$0 Utilities \$0 Ut	\$9,990	
McDonald 71 7P2151 8/2008 Safety improvements from 0.2 mile north of Bus. 71/Wolf Den Road to 0.7 mile south of Bus. 71/Wolf Den Road. Safety improvements from 0.2 mile south of Bus. 71/Wolf Den Road. Safety improvements from 0.2 mile south of Bus. 71/Wolf Den Road to 0.7 mile south of Bus. 71/Wolf Den Road. Safety improvements from 0.2 mile north of Bus. 71/Wolf Den Road to 0.7 mile south of Bus. 71/Wolf Den Road. Safety improvements from 0.2 mile north of Bus. 71/Wolf Den Road to 0.7 mile south of Bus. 71/Wolf Den Road. Safety improvements from 0.2 mile north of Bus. 71/Wolf Den Road to 0.7 mile south of Bus. 71/Wolf Den Road to 0.7 mile so	\$0	CAL Assessed
McDonald 71 7P2151 8/2008 Safety improvements from 0.2 mile north of Bus. 71/Wolf Den Road to 0.7 mile south of Bus. 71/Wolf Den Road. Completion 2/19/2009 Reason(s): The project cost to complete was within +/- 10 percent of the estimate. Completion 2/19/2009 Reason(s): The project cost to complete was within +/- 10 percent of the estimate.	\$0	CN Award Cost + Cont.\$10,202
McDonald 71 7P2151 8/2008 Safety improvements from 0.2 mile north of Bus. 71/Wolf Den Road to 0.7 mile south of Bus. 71/Wolf Den Road. Completion 2/19/2009 Reason(s): The project cost to complete was within +/- 10 percent of the estimate. NonContract \$0 Other: Budget Transfer: \$322 PE \$39 CE: \$18 CN: \$265 RW Inc: \$0 RW: \$0 Utilities \$0 NonContract \$0 NonContract \$0	<i>\$0</i>	0031 / 00/11.4 1 -/-11
McDonald 71 7P2151 8/2008 Safety improvements from 0.2 mile north of Bus. 71/Wolf Den Road to 0.7 mile south of Bus. 71/Wolf Den Road. Completion 2/19/2009 Reason(s): The project cost to complete was within +/- 10 percent of the estimate. Budget Transfer: \$322 PE \$39 CE: \$18 CN: \$265 RW Inc: \$0 RW: \$0 Utilities \$0 NonContract \$0	<i>\$0</i>	
McDonald 71 7P2151 8/2008 Safety improvements from 0.2 mile north of Bus. 71/Wolf Den Road to 0.7 mile south of Bus. 71/Wolf Den Road. Completion 2/19/2009 Reason(s): The project cost to complete was within +/- 10 percent of the estimate. The project cost to complete was within +/- 10 percent of the estimate.	<i>\$0</i>	
Completion 2/19/2009 Reason(s): The project cost to complete was within +/- 10 percent of the estimate. The project cost to complete was within +/- 10 percent of the estimate. The project cost to complete was within +/- 10 percent of the estimate.	\$0	
Completion 2/19/2009 Reason(s): Den Road. PE \$39 CE: \$18 CN: \$265 RW Inc: \$0 RW: \$0 Utilities \$0 NonContract \$0	\$324	0.62%
Reason(s): The project cost to complete was within +/- 10 percent of the estimate. CN: \$265 RW Inc: \$0 RW: \$0 Utilities \$0 NonContract \$0	\$70	\$ Difference
2/19/2009 Reason(s): The project cost to complete was within +/- 10 percent of the estimate. The project cost to complete was within +/- 10 percent of the estimate. CN: \$265 RW Inc: \$0 RW: \$0 Utilities \$0 NonContract \$0	\$30	\$ 2
Reason(s): The project cost to complete was within +/- 10 percent of the estimate. The project cost to complete was within +/- 10 percent of the estimate. RW Inc: \$0 RW: \$0 Utilities \$0 NonContract \$0	\$222	
of the estimate. RW: \$0 Utilities \$0 NonContract \$0	<i>\$0</i>	24/4
NonContract \$0	<i>\$0</i>	CN Award Cost + Cont. \$293
	<i>\$0</i>	0031 7 00711. 7=10
	\$2	
Other:	<i>\$0</i>	
Budget Transfer:	<i>\$0</i>	
Newton 44 4P2236G 5/2008 Striping from Bus. 71 to 1.5 miles east of Rte. 37. \$142	\$119	-16.20%
PE \$2	\$2	\$ Difference
Completion CE: \$9	\$6	\$ -23
Completion 11/19/2008 CN: \$131	\$111	
Reason(s): The cost estimate deviated from the actual cost due to RW Inc: \$0	\$0	
performing projects in combination. RW: \$0	\$0	CN Award Cost + Cont. \$113
Utilities \$0	<i>\$0</i>	
NonContract \$0	\$0	
Other:	<i>\$0</i>	
Budget Transfer:	<i>\$0</i>	

9/29/2009 **MoDOT** Page 107

RSMo.21.795.3.(6)

(Dollars in Thousands)

County	Route	Job Number	Award Date	Description of Improvement / Location	Estimate	Cost to Complete	Percent Difference
Newton	44	710767	11/2006	Construct improvements to welcome center 2 miles east of Oklahoma state line. Funded by Statewide	\$6,562	\$5,928	-9.66%
				Enhancement funds.	PE \$420	\$366	\$ Difference
		0			CE : \$355	<i>\$282</i>	\$ -634
		Completion 10/21/2008			CN: \$5,168	\$4,805	
		10/21/2006	Reason(s):	The project cost to complete was within +/- 10 percent	RW Inc: \$9	\$9	
			of the estimate.	RW: \$160	\$106	CN Award Cost + Cont. \$5,030	
				Utilities \$0	<i>\$0</i>	COST + COM. \$5,050	
				NonContract \$450	\$359		
				Other:	\$0		
				Budget Transfer:	\$0		
Newton 44	44	44 710862	4/2008	Demolish existing restroom facility and replace with	\$239	\$191	-20.08%
				limited restroom facility 2.0 miles east of the Oklahoma state line. Project relates to 7l0767.	PE \$10	\$30	\$ Difference
				,,	CE: \$15	<i>\$25</i>	\$ -48
		Completion			CN: \$214	\$136	,
		11/5/2008	Reason(s):	The cost estimate deviated from the actual cost due to	RW Inc: \$0	<i>\$0</i>	
			(-,	competition among contractors and practical design	RW: \$0	<i>\$0</i>	CN Award Cost + Cont. \$176
				after the project was programmed, and due to	Utilities \$0	\$0	COST + COIII. \$170
				contractor retaining asphalt millings from the work site.	NonContract \$0	\$0	
					Other:	\$0	
					Budget Transfer:	\$0	
Newton	60	7P0867	10/2007	Pavement and bridge improvement from 0.7 mile west of Rtes. M and W to 1.2 miles east of Shoal Creek.	\$292	\$187	-35.96%
				Project involves bridges A4893 and A4894.	PE \$5	\$4	\$ Difference
				,	CE : \$18	\$8	\$ -105
		Completion 10/6/2008			CN: \$269	\$176	
		10/0/2008	Reason(s):	The cost estimate deviated from the actual cost due to	RW Inc: \$0	\$0	
			, ,	performing projects in combination, competition among	RW: \$0	\$0	CN Award Cost + Cont. \$199
				contractors, and change orders.	Utilities \$0	\$0	COST + COIII. \$177
					NonContract \$0	\$0	
					Other:	\$0	
					Budget Transfer:	\$0	

9/29/2009 **MoDOT** Page 108

RSMo.21.795.3.(6)

(Dollars in Thousands)

County	Route	Job Number	Award Date	Description of Improvement / Location	Estimate	Cost to Complete	Percent Difference
Newton	60	7P0868	10/2007	Resurface from 1.2 miles east of Shoal Creek to Rte. 37.	\$1,817	\$1,327	-26.97%
				37.	PE \$17	\$4	\$ Difference
					CE: \$116	\$42	\$ -490
		2/4/2009			CN: \$1,684	\$1,281	
		2/4/2009	Reason(s):	The cost estimate deviated from the actual cost due to	RW Inc: \$0	\$0	
				performing projects in combination, competition among	RW: \$0	\$0	CN Award Cost + Cont. \$1,143
				contractors, and lower than expected engineering	Utilities \$0	\$0	COSI + COIII. \$1,140
				costs.	NonContract \$0	\$0	
					Other:	\$0	
					Budget Transfer:	\$0	
Newton	60	7S0856B	10/2007	Pavement improvement from north of Hatler Memorial Drive to Stadium Street in Neosho.	\$307	\$168	-45.28%
				Drive to Stadium Street in Neosilo.	PE \$5	\$3	\$ Difference
					CE: \$19	\$11	\$ -139
		Completion 10/6/2008			CN: \$283	<i>\$154</i>	·
		10/6/2008	Reason(s):	The cost estimate deviated from the actual cost due to	RW Inc: \$0	\$0	
				performing projects in combination and competition	RW: \$0	\$0	CN Award Cost + Cont. \$171
				among contractors.	Utilities \$0	\$0	COSI + COIII. VIII
					NonContract \$0	\$0	
					Other:	\$0	
					Budget Transfer:	\$0	
Newton	71	7P0876	10/2007	Pavement and bridge improvements from Rte. 175 to Rte. 60. Project involves bridges A5526, A5527, A5314,	\$888	\$631	-28.94%
				A5315, A5331, A5332, A5333, A5334, A5365, A5366,	PE \$8	\$4	\$ Difference
				A5367, A5540, A5541, A5542, A5543, A5545, A5546,	CE : \$56	\$37	\$ -257
		Completion 10/6/2008		A5547.	CN: \$823	\$590	
		10/0/2008	Reason(s):	The cost estimate deviated from the actual cost due to	RW Inc: \$0	\$0	
				performing projects in combination, competition among	RW: \$0	\$0	CN Award Cost + Cont. \$638
				contractors, lower than expected engineering costs,	Utilities \$0	\$0	0031 + COIII. \$000
				and change orders.	NonContract \$1	<i>\$0</i>	
					Other:	\$0	
					Budget Transfer:	\$0	

RSMo.21.795.3.(6)

(Dollars in Thousands)

County	Route	Job Number	Award Date	Description of Improvement / Location	Estimate	Cost to Complete	Percent Difference
Newton	FF	7S0837	10/2007	Pavement improvement to disconnected sections from east of Bus. 71 to 0.1 mile east of Rte. 71.	\$327	\$215	-34.25%
				east of bus. 71 to 0.1 filline east of file. 71.	PE \$3	\$6	\$ Difference
		0			CE: \$21	\$16	\$ -112
		Completion 10/6/2008			CN: \$302	\$193	
		10/0/2008	Reason(s):	The cost estimate deviated from the actual cost due to	RW Inc: \$0	\$0	
				performing projects in combination and competition	RW: \$0	\$0	CN Award Cost + Cont. \$212
				among contractors.	Utilities \$0	<i>\$0</i>	0031 7 COM. \$212
					NonContract \$1	<i>\$0</i>	
					Other:	\$0	
					Budget Transfer:	\$0	
St. Clair	13	7P0428	8/2006	Grading, paving and interchange for dual divided highway from 2.6 miles north of Rte. 54 to 1.6 miles	\$33,073	\$34,446	4.15%
				south of Rte. 54 at Collins.	PE \$5,102	\$6,532	\$ Difference
					CE: \$1,636	\$1,715	\$ 1373
		2/19/2009			CN: \$23,832	\$23,063	
		2/19/2009	Reason(s):	The project cost to complete was within +/- 10 percent	RW Inc: \$0	<i>\$365</i>	
			()	of the estimate.	RW: \$1,982	\$2,500	CN Award Cost + Cont.\$23,492
					Utilities \$518	\$234	COSt + COIII. 425, 472
					NonContract \$3	\$36	
					Other:	\$1	
					Budget Transfer:	\$0	
St. Clair	13	7P0604	9/2004	Grading, paving and bridges to add two lanes for dual divided highway from 1.3 miles south of Rte. 54 to Polk	\$7,673	\$5,242	-31.68%
				County. District 8 designing plans. Construct with	PE \$228	\$277	\$ Difference
		0		8P0590B.	CE: \$412	\$321	\$ -2431
		Completion 3/4/2009			CN: \$6,065	\$4,348	
		3/4/2009	Reason(s):	The cost estimate deviated from the actual cost due	RW Inc: \$9	\$42	
				to performing the work in combination and lower than	RW: \$203	\$66	CN Award Cost + Cont. \$4,398
				expected right of way and utility costs.	Utilities \$753	\$188	0031 7 00111. 4 7,070
					NonContract \$3	\$0	
					Other:	\$1	
					Budget Transfer:	\$0	

9/29/2009 **MoDOT** Page 110

RSMo.21.795.3.(6)

(Dollars in Thousands)

County	Route	Job Number	Award Date	Description of Improvement / Location	Estimate	Cost to Complete	Percent Difference
St. Clair	13	7P0604B	9/2004	Resurfacing of existing lanes with thin-lift overlay from 1.3 miles south of Rte. 54 to Polk County. Split from	\$153	\$255	66.67%
				7P0604. Construct with 8P0732. District 8 designing	PE \$17	<i>\$12</i>	\$ Difference
		Campletian		plans.	CE: \$9	\$10	\$ 102
		Completion 3/4/2009			CN: \$126	\$233	
		3/4/2009	Reason(s):	The cost estimate deviated from the actual cost due to	RW Inc: \$0	\$0	
			the addition of needed bridge repair work after the	RW: \$0	\$0	CN Award Cost + Cont. \$239	
				project was programmed.	Utilities \$0	<i>\$0</i>	COSI / COM. \$207
					NonContract \$1	<i>\$0</i>	
					Other:	\$0	
					Budget Transfer:	\$0	
St. Clair	13	7P0861	6/2008	Install signs and activated flashers from 0.3 mile north	\$365	\$320	-12.33%
				of 1st Street to 0.3 mile south of 7th Street in Lowry City.	PE \$31	<i>\$48</i>	\$ Difference
					CE: \$21	\$43	\$ -45
		Completion			CN: \$313	\$229	*
		3/19/2009	Reason(s):	The cost estimate deviated from the actual cost due	RW Inc: \$0	<i>\$0</i>	
			(-)	to performing the work in combination and the more	RW: \$0	<i>\$0</i>	CN Award Cost + Cont. \$256
				efficient and economical placement of power supply	Utilities \$0	<i>\$0</i>	COSI + COIII. \$250
				and signal controller cabinets.	NonContract \$0	<i>\$0</i>	
					Other:	\$0	
					Budget Transfer:	\$0	
St. Clair	13	7P0870	6/2008	Install signs and activated flashers at Bus. 13 (north) in Osceola.	\$113	\$118	4.42%
				Osceola.	PE \$21	\$31	\$ Difference
					CE : \$6	<i>\$5</i>	\$ 5
		3/19/2009			CN: \$85	\$83	·
		3/19/2009	Reason(s):	The project cost to complete was within +/- 10 percent	RW Inc: \$0	\$0	
			, ,	of the estimate.	RW: \$0	<i>\$0</i>	CN Award Cost + Cont. \$111
					Utilities \$0	<i>\$0</i>	COSI + COIII. FITT
					NonContract \$1	\$0	
					Other:	\$0	
					Budget Transfer:	\$0	

RSMo.21.795.3.(6)

(Dollars in Thousands)

County	Route	Job Number	Award Date	Description of Improvement / Location	Estimate	Cost to Complete	Percent Difference
St. Clair	13	7P0871	6/2008	Intersection improvements 0.6 mile north of Rte. B at Old Rte. 13.	\$843	\$801	-4.98%
				Old Rie. 13.	PE \$80	\$97	\$ Difference
					CE: \$47	\$44	\$ -42
		Completion 6/19/2009			CN: \$684	\$660	
		6/19/2009	Reason(s):	The project cost to complete was within +/- 10 percent	RW Inc: \$2	\$0	
			. ,	of the estimate.	RW: \$0	\$0	CN Award Cost + Cont. \$722
					Utilities \$30	\$0	COSI + COIII. 4722
					NonContract \$0	\$0	
					Other:	\$0	
					Budget Transfer:	\$0	
St. Clair	А	7S0693	11/2007	Grading, paving and replace bridge over Monegaw	\$659	\$622	-5.61%
				Creek 1.8 miles west of Rte. M. Project involves bridge S0283.	PE \$214	<i>\$284</i>	\$ Difference
					CE: \$27	\$34	\$ -37
		Completion			CN: \$394	\$292	*
		11/19/2008	Reason(s):	The project cost to complete was within +/- 10 percent	RW Inc: \$0	\$6	
				of the estimate.	RW: \$15	<i>\$5</i>	CN Award Cost + Cont. \$317
					Utilities \$8	<i>\$0</i>	COST + COIII. \$317
					NonContract \$1	\$0	
					Other:	\$0	
					Budget Transfer:	\$0	
Vernon	54	7P0877	6/2008	Signal improvement at Bus. 71 (west) in Nevada.	\$176	\$172	-2.27%
					PE \$21	<i>\$32</i>	\$ Difference
					CE: \$10	\$5	\$ -4
		Completion 11/19/2008			CN: \$144	<i>\$135</i>	
		11/19/2008	Reason(s):	The project cost to complete was within +/- 10 percent	RW Inc: \$0	\$0	
			(-)-	of the estimate.	RW: \$0	\$0	CN Award Cost + Cont. \$145
					Utilities \$0	<i>\$0</i>	COST + COIII. \$145
					NonContract \$1	\$0	
					Other:	\$0	
					Budget Transfer:	\$0	

RSMo.21.795.3.(6)

(Dollars in Thousands)

County	Route	Job Number	Award Date	Description of Improvement / Location	Estimate	Cost to Complete	Percent Difference
Vernon	71	7P0838	10/2007	Resurface disconnected sections from 0.3 mile south of Highland Avenue in Nevada to 2.7 miles south of Rte.	\$4,672	\$4,412	-5.57%
				126. Incorporates project 7P0813.	PE \$43	\$8	\$ Difference
		Campletian			CE: \$297	<i>\$113</i>	\$ -260
		Completion 4/6/2009			CN: \$4,331	\$4,291	
		4/0/2009	Reason(s):	The project cost to complete was within +/- 10 percent	RW Inc: \$0	\$0	
				of the estimate.	RW: \$0	\$0	CN Award Cost + Cont. \$3,421
					Utilities \$0	\$0	COST + COM: \$0,121
					NonContract \$1	\$0	
					Other:	\$0	
					Budget Transfer:	\$0	
Christian	14	8P0878C	5/2008	Resurface roadway from Rte. 160 in Nixa to the Finley	\$1,211	\$1,097	-9.41%
				River Bridge in Ozark.	PE \$25	\$4	\$ Difference
					CE: \$76	\$115	\$ -114
		Completion 6/5/2009			CN: \$1,110	<i>\$978</i>	
		6/3/2009	Reason(s):	The project cost to complete was within +/- 10 percent	RW Inc: \$0	<i>\$0</i>	
			()	of the estimate.	RW: \$0	\$0	CN Award Cost + Cont. \$939
					Utilities \$0	\$0	COST + COIII. \$757
					NonContract \$0	\$0	
					Other:	\$0	
					Budget Transfer:	\$0	
Christian	AA	8S0889F	11/2007	Resurface roadway from end of route to Rte. 160 north of Nixa.	\$217	\$180	-17.05%
				OI IVIXA.	PE \$5	\$0	\$ Difference
					CE: \$14	\$6	\$ -37
		Completion 1/7/2009			CN: \$198	\$174	
		17772009	Reason(s):	The cost estimate deviated from the actual cost due to	RW Inc: \$0	\$0	
			. ,	redesigns.	RW: \$0	\$0	CN Award Cost + Cont. \$146
					Utilities \$0	\$0	COST + COIII. \$140
					NonContract \$0	\$0	
					Other:	\$0	
					Budget Transfer:	\$0	

RSMo.21.795.3.(6)

(Dollars in Thousands)

County	Route	Job Number	Award Date	Description of Improvement / Location	Estimate	Cost to Complete	Percent Difference
Christian	СС	8P0878B	5/2008	Resurface roadway from Rte. 160 to Rte. 65.	\$617	\$748	21.23%
					PE \$25	<i>\$15</i>	\$ Difference
					CE : \$38	\$91	\$ 131
		Completion 6/5/2009			CN: \$554	\$642	
		Reason(s): The cost estimate deviated from the actu unexpected change orders and higher the	The cost estimate deviated from the actual cost due to	RW Inc: \$0	\$0		
				unexpected change orders and higher than expected	RW: \$0	\$0	CN Award Cost + Cont. \$543
				inspection costs.	Utilities \$0	<i>\$0</i>	COSI + COIII. \$545
					NonContract \$0	\$0	
					Other:	\$0	
					Budget Transfer:	\$0	
Dallas	65	8P0779	8/2007	Add left-turn lanes at Rte. C intersection north of	\$394	\$573	45.43%
				Buffalo. Includes right of way acquisition.	PE \$49	<i>\$92</i>	\$ Difference
					CE: \$20	<i>\$35</i>	\$ 179
		Completion			CN: \$297	\$371	
		8/6/2008	Reason(s):	The cost estimate deviated from the actual cost due to	RW Inc: \$4	<i>\$22</i>	
			(-)	excavation changes, higher than expected right of way,	RW: \$22	\$36	CN Award Cost + Cont. \$378
				utility, and engineering costs.	Utilities \$2	\$18	COST + COIII. \$370
					NonContract \$0	\$0	
					Other:	\$0	
					Budget Transfer:	\$0	
Greene	160	8P0879C	6/2008	Pavement improvement between Rte. 123 in Willard and	\$1,331	\$916	-31.18%
				I-44 in Springfield.	PE \$2	\$9	\$ Difference
					CE : \$85	<i>\$56</i>	\$ -415
		3/19/2009			CN: \$1,244	\$850	·
		3/19/2009	Reason(s):	The cost estimate deviated from the actual cost due to	RW Inc: \$0	\$0	
			ν-,	competition among contractors.	RW: \$0	<i>\$0</i>	CN Award Cost + Cont. \$845
				·	Utilities \$0	\$0	CUSI + CUIII. \$043
					NonContract \$0	\$0	
					Other:	\$0	
					Budget Transfer:	\$0	

RSMo.21.795.3.(6)

(Dollars in Thousands)

County	Route	Job Number	Award Date	Description of Improvement / Location	Estimate	Cost to Complete	Percent Difference
Greene	413	8P0877B	6/2007	Mill and resurface segments of the eastbound and westbound lanes from Rte 174 in Republic to Scenic	\$2,991	\$1,942	-35.07%
				Ave. in Springfield. "Better Roads, Brighter Future"	PE \$7	\$9	\$ Difference
		Campletian		Project.	CE: \$192	<i>\$102</i>	\$ -1049
		Completion 11/5/2008			CN: \$2,792	\$1,831	
		11/3/2006	Reason(s):	The cost estimate deviated from the actual cost due to	RW Inc: \$0	\$0	
				competition among contractors.	RW: \$0	\$0	CN Award Cost + Cont. \$1,838
					Utilities \$0	<i>\$0</i>	COST 7 COM: \$ 1,000
					NonContract \$0	<i>\$0</i>	
					Other:	\$0	
					Budget Transfer:	\$0	
Greene	413	8S0818	4/2007	Redeck northbound bridge L0598 over Wilson Creek east of Republic.	\$679	\$785	15.61%
				east of Republic.	PE \$50	<i>\$55</i>	\$ Difference
					CE : \$40	\$71	\$ 106
		Completion 9/5/2008			CN: \$589	\$659	
			Reason(s):	The cost estimate deviated from the actual cost due to	RW Inc: \$0	<i>\$0</i>	
			. ,	additional requirements after estimates were	RW: \$0	\$0	CN Award Cost + Cont. \$627
				established and conditions deteriorating faster than	Utilities \$0	<i>\$0</i>	COSI + COIII. \$027
				expected and higher than expected inspection costs.	NonContract \$0	\$0	
					Other:	<i>\$0</i>	
					Budget Transfer:	\$0	
Greene	44	4P2236K	5/2008	Provide gap striping at various locations on Interstate 44 in District 8. Paid for by MoDOT Operations Funds.	\$469	\$382	-18.55%
				in district 6. Faid for by MoDOT Operations Funds.	PE \$5	<i>\$0</i>	\$ Difference
					CE : \$30	\$20	\$ -87
		Completion 11/19/2008			CN: \$434	\$362	
		11/19/2008	Reason(s):	The cost estimate deviated from the actual cost due to	RW Inc: \$0	\$0	
				redesigns and unexpected change orders.	RW: \$0	\$0	CN Award Cost + Cont. \$391
					Utilities \$0	\$0	COSI + COIII. \$371
					NonContract \$0	<i>\$0</i>	
					Other:	\$0	
					Budget Transfer:	\$0	

9/29/2009 **MoDOT** Page 115

RSMo.21.795.3.(6)

(Dollars in Thousands)

County	Route	Job Number	Award Date	Description of Improvement / Location	Estimate	Cost to Complete	Percent Difference
Greene	44	8D0600K	9/2005	Diamond grind pavement and fog seal shoulders on disconnected sections of Rte. 65, Chestnut Expressway,	\$1,517	\$1,111	-26.76%
				and Glenstone Avenue in Springfield. Smooth roads	PE \$41	\$9	\$ Difference
		Camplatian		initiative project. Let in combination with 8D0600G.	CE : \$97	\$70	\$ -406
		Completion 8/6/2008			CN: \$1,379	\$1,032	
		8/0/2008	Reason(s):	The cost estimate deviated from the actual cost due to	RW Inc: \$0	\$0	
				performing projects in combination and lower than	RW: \$0	\$0	CN Award Cost + Cont. \$1,168
				expected engineering costs.	Utilities \$0	\$0	0031 / 00111. \$ 17.00
					NonContract \$0	\$0	
					Other:	\$0	
					Budget Transfer:	\$0	
Greene	44	812160	6/2008	Install new guardrail at the I-44 and Rte. 65 interchange	\$88	\$70	-20.45%
				in Springfield.	PE \$3	\$0	\$ Difference
			ompletion		CE : \$5	\$3	\$ -18
		2/19/2009			CN: \$80	\$67	·
			Reason(s):	The cost estimate deviated from the actual cost due to	RW Inc: \$0	\$0	
				competition among contractors.	RW: \$0	\$0	CN Award Cost + Cont. \$62
					Utilities \$0	\$0	COSI + COIII. 402
					NonContract \$0	\$0	
					Other:	\$0	
					Budget Transfer:	\$0	
Greene	60	8D0600I	9/2005	Resurface with 1 3/4" asphalt on disconnected sections of westbound Rte. 60 east of Springfield. Smooth roads	\$746	\$1,011	35.52%
				initiative project. Let in combination with 8D0600B,	PE \$20	\$9	\$ Difference
				8D0600M and 8D0600N.	CE : \$48	\$42	\$ 265
		Completion 1/22/2009			CN: \$678	\$960	·
		1/22/2009	Reason(s):	The cost estimate deviated from the actual cost due to	RW Inc: \$0	\$0	
			, ,	recent changes in market prices for project	RW: \$0	\$0	CN Award Cost + Cont. \$920
				components.	Utilities \$0	<i>\$0</i>	COSI + COIII. \$720
					NonContract \$0	\$0	
					Other:	\$0	
					Budget Transfer:	\$0	

9/29/2009 **MoDOT** Page 116

RSMo.21.795.3.(6)

(Dollars in Thousands)

County	Route	Job Number	Award Date	Description of Improvement / Location	Estimate	Cost to Complete	Percent Difference
Greene	65	8P0914	11/2007	Improve safety on northbound bridge over Lake Springfield.	\$288	\$210	-27.08%
				Spirigheid.	PE \$15	\$6	\$ Difference
		0			CE: \$18	\$17	\$ -78
		Completion 8/6/2008			CN: \$255	\$186	
		8/0/2008	Reason(s):	The cost estimate deviated from the actual cost due to	RW Inc: \$0	\$0	
				competition among contractors.	RW: \$0	\$0	CN Award Cost + Cont. \$191
					Utilities \$0	\$0	cost / com. \$171
					NonContract \$0	\$0	
					Other:	\$0	
					Budget Transfer:	\$0	
Greene	AA	8S0889B	11/2007	Resurface roadway from Rte. H to Rte. 65 north of Springfield.	\$419	\$331	-21.00%
				Springheid.	PE \$5	\$0	\$ Difference
					CE : \$27	\$9	\$ -88
		Completion 1/7/2009			CN: \$387	\$321	·
		17772009	Reason(s):	The cost estimate deviated from the actual cost due to	RW Inc: \$0	\$0	
				redesigns and lower than expected engineering costs.	RW: \$0	\$0	CN Award Cost + Cont. \$275
					Utilities \$0	\$0	COSI + COIII. \$275
					NonContract \$0	\$0	
					Other:	\$0	
					Budget Transfer:	\$0	
Greene	С	8S0889C	11/2007	Resurface roadway from Rte. 65 to Rte. 125 north of Springfield.	\$152	\$130	-14.47%
				Opinighcia.	PE \$5	\$0	\$ Difference
		Campletian			CE: \$9	\$10	\$ -22
		Completion 1/7/2009			CN: \$138	\$119	
		1/1/2009	Reason(s):	The cost estimate deviated from the actual cost due to	RW Inc: \$0	\$0	
				redesigns and lower than expected design costs.	RW: \$0	\$0	CN Award Cost + Cont. \$109
					Utilities \$0	\$0	0031 / 00III. \$107
					NonContract \$0	\$0	
					Other:	\$0	
					Budget Transfer:	<i>\$0</i>	

9/29/2009 **MoDOT** Page 117

RSMo.21.795.3.(6)

(Dollars in Thousands)

County	Route	Job Number	Award Date	Description of Improvement / Location	Estimate	Cost to Complete	Percent Difference
Greene	0	8S0889E	11/2007	Resurface roadway from Bus. 160 in Willard to Rte. 13.	\$384	\$240	-37.50%
					PE \$5	<i>\$0</i>	\$ Difference
		Completion			CE: \$24	\$9	\$ -144
		1/7/2009			CN: \$355	\$231	
		17772007	Reason(s):	The cost estimate deviated from the actual cost due to	RW Inc: \$0	\$0	CN Award
				redesigns.	RW: \$0	\$0	Cost + Cont. \$190
					Utilities \$0	\$0	
					NonContract \$0	\$0	
					Other:	\$0	
					Budget Transfer:	\$0	
Greene	WW	8S0889D	11/2007	Resurface roadway from Rte. 13 to Rte. H north of	\$206	\$157	-23.79%
				Springfield.	PE \$5	\$0	\$ Difference
					CE: \$13	\$6	\$ -49
		Completion 1/7/2009			CN: \$188	<i>\$150</i>	
		1///2009	Reason(s):	The cost estimate deviated from the actual cost due to	RW Inc: \$0	\$0	
				redesigns and lower than expected engineering costs.	RW: \$0	\$0	CN Award Cost + Cont. \$136
					Utilities \$0	<i>\$0</i>	0031 / 00m. 4.00
					NonContract \$0	<i>\$0</i>	
					Other:	\$0	
					Budget Transfer:	\$0	
Hickory	54	8P0886B	6/2008	Resurface roadway from St. Clair County to Rte. D in Preston.	\$4,929	\$5,723	16.11%
				i restori.	PE \$50	\$9	\$ Difference
		0			CE: \$313	\$197	\$ 794
		Completion 6/5/2009			CN: \$4,566	<i>\$5,516</i>	
		0/3/2009	Reason(s):	The cost estimate deviated from the actual cost due to	RW Inc: \$0	\$0	CAL Account
				additional requirements after estimates were	RW: \$0	\$0	CN Award Cost + Cont. \$5,240
				established and unexpected change orders.	Utilities \$0	\$0	000. 7 0011. 7 3/2 10
					NonContract \$0	\$0	
					Other:	\$0	
					Budget Transfer:	\$0	

9/29/2009 **MoDOT** Page 118

RSMo.21.795.3.(6)

(Dollars in Thousands)

	Ī	T		T	(Donaro I	Triousarius)	Davaget
County	Route	Job Number	Award Date	Description of Improvement / Location	Estimate	Cost to Complete	Percent Difference
Hickory	64	8S0654	4/2004	Widen and replace bridge deck and superstructure over Pomme de Terre Lake 1.5 miles southwest of Rte. NN.	\$5,985	\$6,302	5.30%
				160,000 funded through innovative Bridge Research and	PE \$968	\$477	\$ Difference
		0		Construction Program Involves bridge A-894.	CE: \$319	<i>\$233</i>	\$ 317
		Completion 1/7/2009			CN: \$4,693	\$5,591	
		17772009	Reason(s):	The project cost to complete was within +/- 10 percent	RW Inc: \$2	\$1	
				of the estimate.	RW: \$3	\$1	CN Award Cost + Cont. \$5,648
					Utilities \$0	\$0	COSt 7 COM: \$0,070
					NonContract \$0	\$0	
					Other:	\$0	
					Budget Transfer:	\$0	
Hickory	65	8P0843C	10/2007	Resurface roadway from Rte. 54 to Rte. 32.	\$7,361	\$5,065	-31.19%
					PE \$15	\$17	\$ Difference
		Commission			CE : \$472	\$181	\$ -2296
		Completion 6/19/2009			CN: \$6,874	\$4,867	
		0/1//2007	Reason(s):	The cost estimate deviated from the actual cost due to	RW Inc: \$0	\$0	
				competition among contractors.	RW: \$0	<i>\$0</i>	CN Award Cost + Cont. \$4,510
					Utilities \$0	\$0	0031 7 00111. 7 172 12
					NonContract \$0	\$0	
					Other:	\$0	
					Budget Transfer:	\$0	
Laclede	32	8L0800C	11/2007	Resurface roadway from Tower Rd to Rte. N in Lebanon.	\$540	\$523	-3.15%
				Lobalion.	PE \$5	\$0	\$ Difference
		Commission			CE: \$34	\$17	\$ -17
		Completion 5/20/2009			CN: \$501	<i>\$506</i>	
		3/20/2009	Reason(s):	The project cost to complete was within +/- 10 percent	RW Inc: \$0	\$0	
				of the estimate.	RW: \$0	<i>\$0</i>	CN Award Cost + Cont. \$401
					Utilities \$0	\$0	0031 / 00m. 4107
					NonContract \$0	\$0	
					Other:	\$0	
					Budget Transfer:	\$0	
					l	•	

9/29/2009 **MoDOT** Page 119

RSMo.21.795.3.(6)

(Dollars in Thousands)

County	Route	Job Number	Award Date	Description of Improvement / Location	Estimate	Cost to Complete	Percent Difference
Laclede	64A	8L0800D	11/2007	Resurface roadway from Rte OO to Rte 64 at Bennett Spring State Park west of Lebanon.	\$96	\$66	-31.25%
				Spring State Fark west of Lebanon.	PE \$5	\$0	\$ Difference
		Commission			CE: \$6	\$3	\$ -30
		Completion 5/20/2009			CN: \$85	\$63	
		5/20/2009	Reason(s):	The cost estimate deviated from the actual cost due to	RW Inc: \$0	\$0	
				competition among contractors and lower than	RW: \$0	\$0	CN Award Cost + Cont. \$66
				expected engineering costs.	Utilities \$0	<i>\$0</i>	Cost / Com. 400
					NonContract \$0	\$0	
					Other:	\$0	
					Budget Transfer:	\$0	
Polk	13	8P0590	11/2002	Grading, paving and bridges from 1.1 miles south of	\$29,823	\$23,353	-21.69%
				Rte. 123 to 1.1 miles north of Rte. 32. 8P0590B and 8P0590C split from this job. Involves bridges A-02161,	PE \$1,331	\$1,414	\$ Difference
				A-00641 and A-00651. Upgrade to 4 lane expressway.	CE: \$1,664	\$1,171	\$ -6470
		Completion 9/18/2008			CN: \$24,489	\$18,469	*
		9/18/2008	Reason(s):	The cost estimate deviated from the actual cost due to	RW Inc: \$32	\$224	
			(,,	competition among contractors and lower than	RW: \$2,140	\$1,644	CN Award Cost + Cont.\$18,687
				expected inspection and right of way costs.	Utilities \$167	<i>\$428</i>	COST + COM. \$10,007
					NonContract \$0	<i>\$0</i>	
					Other:	\$4	
					Budget Transfer:	\$0	
Polk	13	8P0590B	9/2004	Grading, paving and bridges to upgrade to four lane expressway from St. Clair County line to 1.1 miles south	\$24,663	\$19,728	-20.01%
				of Rte. 123. Includes right of way for future interchange	PE \$1,443	<i>\$926</i>	\$ Difference
				at Humansville. Involves bridges A-216, A-63 and T-	CE: \$1,422	\$1,469	\$ -4935
		Completion 3/4/2009		894. Let in combination with 7P0604.	CN: \$19,762	<i>\$16,138</i>	
		3/4/2009	Reason(s):	The cost estimate deviated from the actual cost due to	RW Inc: \$0	<i>\$167</i>	
				competition among contractors and lower than	RW: \$1,481	\$714	CN Award Cost + Cont.\$16,707
				expected design costs.	Utilities \$550	<i>\$315</i>	
					NonContract \$5	<i>\$0</i>	
					Other:	\$0	
					Budget Transfer:	\$0	

9/29/2009 **MoDOT** Page 120

RSMo.21.795.3.(6)

(Dollars in Thousands)

County	Route	Job Number	Award Date	Description of Improvement / Location	Estimate	Cost to Complete	Percent Difference
Polk	13	8P0732	9/2004	Thin-lift overlay and bridge deck repair on updated four lane expressway from St. Clair County to 1.1 miles	\$1,762	\$756	-57.09%
				south of Rte. 123. Required combination with 8P0590B.	PE \$852	\$10	\$ Difference
		Campletian			CE : \$54	\$57	\$ -1006
		Completion 3/4/2009			CN: \$775	\$689	
	3/4/2009	Reason(s):	The cost estimate deviated from the actual cost due to	RW Inc: \$0	\$0		
				lower than expected right of way and engineering costs.	RW: \$81	\$0	CN Award Cost + Cont. \$755
					Utilities \$0	\$0	COSI / COM. \$700
					NonContract \$0	\$0	
					Other:	\$0	
					Budget Transfer:	\$0	
Polk	215	8S0727	2/2007	Remove and replace deck and approach slabs plus	\$981	\$902	-8.05%
				miscellaneous work on bridge over Turkey Creek 0.6 mile east of Dade County. Project involves bridge A2082.	PE \$99	<i>\$58</i>	\$ Difference
				, ,,,,,,,,,,,,,,,,,,,,,,,,,,,,,,,,,,,,,	CE: \$55	\$84	\$ -79
		Completion			CN: \$827	\$760	,
		7/7/2008	Reason(s):	The project cost to complete was within +/- 10 percent	RW Inc: \$0	\$0	
			(,,	of the estimate.	RW: \$0	\$0	CN Award Cost + Cont. \$811
					Utilities \$0	<i>\$0</i>	COST + COIII. \$011
					NonContract \$0	\$0	
					Other:	\$0	
					Budget Transfer:	\$0	
Polk	32	8P0885D	5/2008	Resurface roadway from west of Rte. T to east of Redel Place.	\$556	\$707	27.16%
				Flace.	PE \$5	\$2	\$ Difference
					CE : \$35	\$39	\$ 151
		Completion 2/4/2009			CN: \$516	\$667	·
		2/4/2009	Reason(s):	The cost estimate deviated from the actual cost due to	RW Inc: \$0	\$0	
			, ,	recent changes in market prices for project	RW: \$0	\$0	CN Award Cost + Cont. \$682
				components.	Utilities \$0	<i>\$0</i>	CUSI + CUIII. Ψ002
					NonContract \$0	\$0	
					Other:	\$0	
					Budget Transfer:	\$0	

9/29/2009 **MoDOT** Page 121

RSMo.21.795.3.(6)

(Dollars in Thousands)

County	Route	Job Number	Award Date	Description of Improvement / Location	Estimate	Cost to Complete	Percent Difference
Taney	160	8P0825	4/2007	Paint bridge J-0952 over Swan Creek. To be let in combination with project 8P0824.	\$300	\$523	74.33%
				Combination with project of 0024.	PE \$10	\$58	\$ Difference
		Campletian			CE: \$19	\$130	\$ 223
		Completion 1/7/2009			CN: \$271	\$335	
		1/1/2009	Reason(s):	The cost estimate deviated from the actual cost due to	RW Inc: \$0	\$0	
				additional requirements after estimates were	RW: \$0	\$0	CN Award Cost + Cont. \$341
				established and higher than expected engineering	Utilities \$0	\$0	COSt 7 COM: \$517
				costs.	NonContract \$0	\$0	
					Other:	\$0	
					Budget Transfer:	\$0	
Taney	176	8L0800E	11/2007	Resurface roadway from Rte. 160 thru Merrian Woods	\$312	\$352	12.82%
				and Rockaway Beach to north of Forsyth.	PE \$5	\$0	\$ Difference
					CE: \$20	\$28	\$ 40
		Completion			CN: \$287	<i>\$324</i>	•
		2/19/2009	Reason(s):	The cost estimate deviated from the actual cost due to	RW Inc: \$0	\$0	
			(1)	unexpected change orders.	RW: \$0	\$0	CN Award Cost + Cont. \$250
					Utilities \$0	<i>\$0</i>	COSI + COIII. \$250
					NonContract \$0	\$0	
					Other:	\$0	
					Budget Transfer:	\$0	
Taney	65	8P0609	6/2006	Grading and paving to upgrade to expressway from south of Rte. 165 in Hollister to Arkansas State line.	\$38,003	\$32,708	-13.93%
				South of Rie. 103 III Hollister to Afransas State line.	PE \$2,613	\$2,861	\$ Difference
					CE: \$2,071	\$1,274	\$ -5295
		Completion			CN: \$30,171	\$26,936	*
		6/19/2009	Reason(s):	The cost estimate deviated from the actual cost due to	RW Inc: \$274	\$239	
			, ,	practical design after the project was programmed and	RW: \$2,462	\$1,170	CN Award Cost + Cont.\$27,809
				unexpected change orders.	Utilities \$412	<i>\$225</i>	CUSI + CUIII.427,009
					NonContract \$0	\$0	
					Other:	\$4	
					Budget Transfer:	\$0	

9/29/2009 **MoDOT** Page 122

RSMo.21.795.3.(6)

(Dollars in Thousands)

County	Route	Job Number	Award Date	Description of Improvement / Location	Estimate	Cost to Complete	Percent Difference
Taney	65	8P0609F	6/2006	Create wetland mitigation area to replace existing area between Rte. 65 and Rte. 165 south of Hollister. Project	\$75	\$85	13.33%
				relates to 8P0609E.	PE \$10	\$18	\$ Difference
		0			CE : \$4	\$13	\$ 10
		Completion 10/21/2008			CN: \$61	\$54	
		10/21/2008	Reason(s):	The cost estimate deviated from the actual cost due to	RW Inc: \$0	\$0	
				higher than expected engineering costs.	RW: \$0	\$0	CN Award Cost + Cont. \$55
					Utilities \$0	\$0	COSI / COM. 400
					NonContract \$0	\$0	
					Other:	\$0	
					Budget Transfer:	\$0	
Taney	76	8P0824	4/2007	Paint and epoxy bridge deck on bridge F0364 over Bull Shoals Lake. To be let in combination with 8P0825.	\$728	\$678	-6.87%
				Shoals take. To be let in combination with 6P0625.	PE \$10	\$89	\$ Difference
					CE : \$46	\$19	\$ -50
		Completion			CN: \$672	<i>\$570</i>	
		1/7/2009	Reason(s):	The project cost to complete was within +/- 10 percent	RW Inc: \$0	\$0	
			()	of the estimate.	RW: \$0	\$0	CN Award Cost + Cont. \$903
					Utilities \$0	\$0	COSI + COIII. \$703
					NonContract \$0	\$0	
					Other:	\$0	
					Budget Transfer:	\$0	
Taney	EE	8L0800F	11/2007	Resurface roadway from Rte 176W to Rte 176E in Rockaway Beach and Merriam Woods.	\$49	\$43	-12.24%
				Rockaway beach and Memani Woods.	PE \$5	\$0	\$ Difference
		0			CE: \$3	\$2	\$ -6
		2/19/2009			CN: \$41	\$41	
		2/17/2009	Reason(s):	The cost estimate deviated from the actual cost due to	RW Inc: \$0	\$0	
				lower than expected engineering costs.	RW: \$0	\$0	CN Award Cost + Cont. \$38
				_	Utilities \$0	\$0	υσι + υσιι, ψου
					NonContract \$0	\$0	
					Other:	\$0	
					Budget Transfer:	\$0	

9/29/2009 **MoDOT** Page 123

RSMo.21.795.3.(6)

(Dollars in Thousands)

County	Route	Job Number	Award Date	Description of Improvement / Location	Estimate	Cost to Complete	Percent Difference
Various	60	1D0694A	11/2005	Remove old and install new delineators on all four-lane divided sections of Rtes. 13, 60, 65, 71 and 160.	\$1,017	\$808	-20.55%
				\$266,000 of statewide Taking Care of The System funds	PE \$5	\$11	\$ Difference
				will be used on the non-SRI portion of the project.	CE : \$65	\$66	\$ -209
		Completion 11/5/2008			CN: \$947	\$731	
		11/3/2006	Reason(s):	The cost estimate deviated from the actual cost due to	RW Inc: \$0	\$0	
				performing projects in combination and unexpected	RW: \$0	\$0	CN Award Cost + Cont. \$853
				change orders.	Utilities \$0	\$0	COSI + COM. \$000
					NonContract \$0	\$0	
					Other:	\$0	
					Budget Transfer:	\$0	
Various	65	8P0843B	5/2008	Resurface roadway from Benton County to Rte. 54.	\$3,393	\$2,777	-18.16%
				PE \$10	\$8	\$ Difference	
					CE: \$217	\$94	\$ -616
		Completion 6/19/2009			CN: \$3,166	<i>\$2,675</i>	
			Reason(s):	The cost estimate deviated from the actual cost due to	RW Inc: \$0	\$0	
				competition among contractors and lower than	RW: \$0	\$0	CN Award Cost + Cont. \$2,370
				expected inspection costs.	Utilities \$0	\$0	CO31 + COπ. ψ2,370
					NonContract \$0	\$0	
					Other:	\$0	
					Budget Transfer:	\$0	
Webster	А	8S0737	10/2003	Paving only in Marshfield. Funding from MoDOT only. Reimbursement to Webster County for portion of	\$77	\$159	106.49%
				permit. Project on state right of way.	PE \$5	<i>\$96</i>	\$ Difference
		0			CE : \$5	\$1	\$ 82
		8/12/2008			CN: \$67	\$62	
		0/12/2000	Reason(s):	The cost estimate deviated from the actual cost due to	RW Inc: \$0	\$0	
				higher than expected design cost.	RW: \$0	\$0	CN Award Cost + Cont. \$69
					Utilities \$0	\$0	
					NonContract \$0	\$0	
					Other:	\$0	
					Budget Transfer:	\$0	

9/29/2009 **MoDOT** Page 124

RSMo.21.795.3.(6)

(Dollars in Thousands)

County	Route	Job Number	Award Date	Description of Improvement / Location	Estimate	Cost to Complete	Percent Difference
Wright	60	8P0885C	3/2008	Improve pavement from Rte. 5 in Mansfield to Texas County.	\$6,009	\$4,408	-26.64%
				County.	PE \$25	\$11	\$ Difference
		Campletian			CE : \$384	\$89	\$ -1601
		Completion 5/20/2009			CN: \$5,600	\$4,308	
		3/20/2009	Reason(s):	The cost estimate deviated from the actual cost due to	RW Inc: \$0	\$0	
				competition among contractors and lower than	RW: \$0	\$0	CN Award Cost + Cont. \$3,536
				expected inspection costs.	Utilities \$0	\$0	0031 / 00/11. \$0/000
					NonContract \$0	\$0	
					Other:	\$0	
					Budget Transfer:	\$0	
Carter	60	9P0359D	12/2005	Grading and paving for dual divided highway from 3.1 miles east of Rte. J to 1.0 mile west of Rte. M. Relates	\$14,557	\$12,212	-16.11%
				to 9P0359.	PE \$3,048	\$634	\$ Difference
					CE: \$612	\$202	\$ -2345
		7/21/2008			CN: \$10,397	\$10,036	*
		7/21/2008	Reason(s):	The cost estimate deviated from the actual cost due to	RW Inc: \$0	\$69	
			(,,	lower than expected design cost.	RW: \$500	<i>\$537</i>	CN Award Cost + Cont.\$11,521
					Utilities \$0	<i>\$735</i>	COSt + COIII.#11,321
					NonContract \$0	\$0	
					Other:	\$0	
					Budget Transfer:	\$0	
Crawford	8	9P0567	6/2007	Asphalt overlay and paved shoulders from Steelville to	\$1,863	\$4,499	141.49%
				Rte AA in Washington County and from Rte 21 to the St. Francois County line (2 disconnected sections).	PE \$200	\$0	\$ Difference
					CE: \$103	<i>\$215</i>	\$ 2636
		Completion			CN: \$1,560	<i>\$4,283</i>	
		3/19/2009	Reason(s):	The cost estimate deviated from the actual cost due	RW Inc: \$0	\$0	
			, ,	to additional requirements after estimates were	RW: \$0	\$0	CN Award Cost + Cont. \$3,596
				established and unexpected change orders.	Utilities \$0	<i>\$0</i>	CUSI + CUIII. Ψ3,070
					NonContract \$0	\$0	
					Other:	\$0	
					Budget Transfer:	\$0	

9/29/2009 **MoDOT** Page 125

RSMo.21.795.3.(6)

(Dollars in Thousands)

Dent	72			Description of Improvement / Location	Estimate	Complete	Difference
		9P0362	5/2005	Grading, paving and bridges from south of Rte. FF to Salem. Right of way was bonded in SFY 2002. Upgrade	\$25,404	\$20,860	-17.89%
				existing 2 lane pavement. Involves bridges J-893, J-895	PE \$1,956	\$1,192	\$ Difference
		Camplatian		and J-946.	CE: \$1,293	\$889	\$ -4544
		Completion 8/21/2008			CN: \$18,465	<i>\$15,623</i>	
		0/21/2000	Reason(s):	The cost estimate deviated from the actual cost due to	RW Inc: \$0	\$318	CAL Accessed
				competition among contractors, recent changes in	RW: \$3,093	\$2,142	CN Award Cost + Cont.\$15,925
				market prices for project components, and practical design after the project was programmed.	Utilities \$597	\$696	0031 / 00/11.410/120
				design after the project was programmed.	NonContract \$0	\$0	
					Other:	\$0	
					Budget Transfer:	<i>\$0</i>	
Howell	142	9S0273	11/2007	Grading, paving and replace bridges on 2 disconnected sections at 1.8 miles and 3.2 miles west of Rte. 17.	\$821	\$1,173	42.87%
				Project involves bridges P0451 and P0452 over west	PE \$264	<i>\$524</i>	\$ Difference
		0		and south forks of Spring River.	CE : \$32	\$63	\$ 352
		Completion 12/19/2008			CN: \$464	\$519	
		12/19/2006	Reason(s):	The cost estimate deviated from the actual cost due to	RW Inc: \$0	\$14	
				higher than expected engineering costs.	RW: \$51	<i>\$51</i>	CN Award Cost + Cont. \$534
					Utilities \$10	\$3	Cost + com. 400+
					NonContract \$0	\$0	
					Other:	\$0	
					Budget Transfer:	\$0	
Iron	N	9S0421	6/2007	Replace bridge K0136 over Union Pacific railroad with resurfacing and shoulders from 0.3 miles north of Rte.	\$2,968	\$2,618	-11.79%
				21 to 0.2 mile north of Radford Road.	PE \$432	\$322	\$ Difference
		0			CE: \$155	\$139	\$ -350
		Completion 1/22/2009			CN: \$2,261	\$1,768	
		1/22/2009	Reason(s):	The cost estimate deviated from the actual cost due to	RW Inc: \$19	<i>\$15</i>	CAL Account
				practical design after the project was programmed.	RW: \$66	\$43	CN Award Cost + Cont. \$1,814
					Utilities \$35	\$330	5551 / 557H. + 1/51 /
					NonContract \$0	\$0	
					Other:	\$0	
					Budget Transfer:	\$0	

9/29/2009 **MoDOT** Page 126

RSMo.21.795.3.(6)

(Dollars in Thousands)

County	Route	Job Number	Award Date	Description of Improvement / Location	Estimate	Cost to Complete	Percent Difference
Phelps	63	9P0526	10/2007	Replace bridge approximately 1.3 mile north of Rte. W over Beaver Creek. Project involves bridge G0300.	\$2,266	\$1,776	-21.62%
				over beaver creek. Project involves bridge 90300.	PE \$595	\$179	\$ Difference
		0			CE : \$88	<i>\$236</i>	\$ -490
		4/6/2009			CN: \$1,276	\$1,356	
		4/6/2009	Reason(s):	The cost estimate deviated from the actual cost due to	RW Inc: \$18	\$4	
				lower than expected design cost and lower than	RW: \$281	\$1	CN Award Cost + Cont. \$1,372
				expected right of way costs resulting from design	Utilities \$8	\$0	COSI + COIII. \$1,572
				modification.	NonContract \$0	\$0	
					Other:	\$0	
					Budget Transfer:	\$0	
Phelps	63	9P0537	5/2007	Diamond grind pavement and construct asphalt	\$1,160	\$1,078	-7.07%
				shoulders from Maries County to I-44.	PE \$90	\$0	\$ Difference
					CE: \$70	<i>\$55</i>	\$ -82
		Completion 11/19/2008			CN: \$1,000	\$1,023	
		11/19/2008	Reason(s):	The project cost to complete was within +/- 10 percent	RW Inc: \$0	<i>\$0</i>	
			()	of the estimate.	RW: \$0	\$0	CN Award Cost + Cont. \$971
					Utilities \$0	<i>\$0</i>	COSI + COIII. \$771
					NonContract \$0	\$0	
					Other:	<i>\$0</i>	
					Budget Transfer:	\$0	
Phelps	63	9P0545	4/2007	Add climbing/passing lanes and resurface from Rte. CC in Rolla to 3.6 miles south of Little Piney River.	\$6,238	\$7,028	12.66%
				in Rolla to 3.6 filles south of Little Filley River.	PE \$205	\$68	\$ Difference
					CE : \$343	<i>\$215</i>	\$ 790
		3/19/2009			CN: \$5,190	\$6,745	
		3/19/2009	Reason(s):	The cost estimate deviated from the actual cost due	RW Inc: \$50	\$0	
			, ,	to conditions deteriorating faster than expected,	RW: \$450	\$0	CN Award Cost + Cont. \$6,004
				additional requirements after estimates were	Utilities \$0	<i>\$0</i>	τους: + τοιπ. φυ,ου 4
				established, and change orders.	NonContract \$0	\$0	
					Other:	\$0	
					Budget Transfer:	\$0	

9/29/2009 **MoDOT** Page 127

RSMo.21.795.3.(6)

(Dollars in Thousands)

County	Route	Job Number	Award Date	Description of Improvement / Location	Estimate	Cost to Complete	Percent Difference
Phelps	63	9P0598	6/2007	Construct a 5 3/4" asphalt overlay from 3.1 miles north of Edgar Springs to County Road 6330.	\$6,060	\$4,730	-21.95%
				of Edgar Springs to County Road 6330.	PE \$50	<i>\$15</i>	\$ Difference
					CE : \$386	<i>\$232</i>	\$ -1330
		Completion 4/6/2009			CN: \$5,624	\$4,483	
		4/0/2009	Reason(s):	The cost estimate deviated from the actual cost due to	RW Inc: \$0	\$0	
			. ,	recent changes in market prices for project	RW: \$0	\$0	CN Award Cost + Cont. \$4,096
				components.	Utilities \$0	<i>\$0</i>	COSI + COM: \$4,070
					NonContract \$0	\$0	
					Other:	\$0	
					Budget Transfer:	\$0	
Pulaski	44	5I2153R	4/2008	On call asphalt patching contract from Laclede/Pulaski line to Route 63 in Phelps County.	\$369	\$738	100.00%
				line to Route 63 in Frielps County.	PE \$0	\$0	\$ Difference
					CE: \$24	\$38	\$ 369
		Completion 6/5/2009			CN: \$345	\$700	
		6/3/2009	Reason(s):	The cost estimate deviated from the actual cost due to	RW Inc: \$0	<i>\$0</i>	
			()	this being an on-call repair project. The need for	RW: \$0	<i>\$0</i>	CN Award Cost + Cont. \$563
				repairs was higher than estimated.	Utilities \$0	\$0	COSI + COIII. \$303
					NonContract \$0	\$0	
					Other:	\$0	
					Budget Transfer:	\$0	
Reynolds	34	9L0700L	12/2007	Thin pavement treatment and construct shoulders from Rte. 21 to County Road 582.	\$1,935	\$2,284	18.04%
				Rie. 21 to County Road 362.	PE \$60	\$19	\$ Difference
					CE: \$120	\$108	\$ 349
		3/19/2009			CN: \$1,755	<i>\$2,156</i>	
		3/19/2009	Reason(s):	The cost estimate deviated from the actual cost due to	RW Inc: \$0	\$0	
			` ,	unexpected change orders.	RW: \$0	\$0	CN Award Cost + Cont. \$1,811
				_	Utilities \$0	<i>\$0</i>	COST + COIII. \$1,011
					NonContract \$0	\$0	
					Other:	\$0	
					Budget Transfer:	\$0	

9/29/2009 **MoDOT** Page 128

RSMo.21.795.3.(6)

(Dollars in Thousands)

County	Route	Job Number	Award Date	Description of Improvement / Location	Estimate	Cost to Complete	Percent Difference
Shannon	106	9P2157	4/2008	Replace road bed approximately 0.33 miles west of Rte. 106 intersection.	\$299	\$254	-15.05%
				ixte. 100 intersection.	PE \$5	<i>\$5</i>	\$ Difference
		0			CE: \$19	\$3	\$ -45
		Completion 9/5/2008			CN: \$275	\$246	
		9/3/2006	Reason(s):	The cost estimate deviated from the actual cost due to	RW Inc: \$0	\$0	
				no historical data for estimating and lower than	RW: \$0	\$0	CN Award Cost + Cont. \$246
				expected inspection costs. This was an emergency	Utilities \$0	\$0	COSI + COIII. \$240
				contract due to slope failure.	NonContract \$0	\$0	
					Other:	\$0	
					Budget Transfer:	\$0	
Various	60	9P0600	3/2008	Diamond grind and construct paved shoulders from	\$3,590	\$4,328	20.56%
				Wright County line to Rte. 63 north.	PE \$100	\$12	\$ Difference
					CE : \$224	\$91	\$ 738
		Completion			CN: \$3,266	\$4,225	
		5/20/2009	Reason(s):	The cost estimate deviated from the actual cost due to	RW Inc: \$0	\$0	
			. ,	higher than expected asphalt cement price	RW: \$0	\$0	CN Award Cost + Cont. \$3,213
				adjustments during construction.	Utilities \$0	\$0	COST + COIII. \$5,215
					NonContract \$0	\$0	
					Other:	\$0	
					Budget Transfer:	\$0	
Various	Various	4P2236J	5/2008	Striping at various locations in District 9.	\$185	\$162	-12.43%
					PE \$5	\$0	\$ Difference
					CE: \$12	\$10	\$ -23
		Completion 11/19/2008			CN: \$168	<i>\$153</i>	
		11/19/2008	Reason(s):	The cost estimate deviated from the actual cost due to	RW Inc: \$0	\$0	
			. ,	lower than expected engineering costs and due to	RW: \$0	\$0	CN Award Cost + Cont. \$150
				recent changes in market prices for project	Utilities \$0	\$0	COST + COIII. \$150
				components.	NonContract \$0	<i>\$0</i>	
					Other:	\$0	
					Budget Transfer:	<i>\$0</i>	

9/29/2009 **MoDOT** Page 129

RSMo.21.795.3.(6)

(Dollars in Thousands)

County	Route	Job Number	Award Date	Description of Improvement / Location	Estimate	Cost to Complete	Percent Difference
Butler	67	0P0918A	2/2006	Build bridge over Black River and bridge over Union Pacific Railroad.	\$4,579	\$3,778	-17.49%
				Facilic Nailloau.	PE \$294	\$0	\$ Difference
		0			CE : \$272	\$344	\$ -801
		Completion 11/5/2008			CN: \$3,958	\$3,433	
		11/3/2006	Reason(s):	The cost estimate deviated from the actual cost due	RW Inc: \$0	\$0	
				unexpected change orders, lower than expected	RW: \$0	\$0	CN Award Cost + Cont. \$3,650
				design cost and reorganization of overall 0P0918 job	Utilities \$0	<i>\$0</i>	COSI + COM. \$5,000
				into a separate bridge project which improved competition among contractors.	NonContract \$55	<i>\$0</i>	
					Other:	\$0	
					Budget Transfer:	\$0	
Butler	67	0P0925	3/2007	Resurface with 3 3/4" asphalt from 0.5 mile south of Rte. 160 to the Arkansas State Line.	\$4,073	\$3,060	-24.87%
				Rie. 100 to the Arkansas State Line.	PE \$85	\$41	\$ Difference
					CE : \$256	\$149	\$ -1013
		Completion 9/5/2008			CN: \$3,732	\$2,870	
		7/3/2000	Reason(s):	The cost estimate deviated from the actual cost due to	RW Inc: \$0	\$0	
				recent changes in market prices for project	RW: \$0	\$0	CN Award Cost + Cont. \$3,007
				components.	Utilities \$0	<i>\$0</i>	0031 / 00/11. \$0,007
					NonContract \$0	<i>\$0</i>	
					Other:	\$0	
					Budget Transfer:	\$0	
Cape Girardeau	34	0U0598B	4/2006	Widen and resurface existing route, signals, curb, gutter and part storm sewer 2.2 miles to 1.0 mile west of Rte.	\$8,351	\$12,161	45.62%
				25.	PE \$364	\$477	\$ Difference
					CE : \$354	<i>\$853</i>	\$ 3810
		7/21/2008			CN: \$5,205	\$7,994	
		7/21/2006	Reason(s):	The cost estimate deviated from the actual cost due to	RW Inc: \$112	\$284	
				recent changes in market prices for project	RW: \$2,316	\$2,434	CN Award Cost + Cont. \$8,147
				components. Asphalt prices bid were higher than	Utilities \$0	\$119	CO3ι + CO1ιι. ψΟ, 147
				expected due to increases in oil prices and low production requirements based on construction staging.	NonContract \$0	\$0	
					Other:	\$0	
					Budget Transfer:	\$0	

9/29/2009 **MoDOT** Page 130

RSMo.21.795.3.(6)

(Dollars in Thousands)

County	Route	Job Number	Award Date	Description of Improvement / Location	Estimate	Cost to Complete	Percent Difference
Cape Girardeau	74	0P0873	12/2002	Paved entrance for the southward extension of Mount Auburn Rd. and Rte. 74. Let by District 10.	\$41	\$41	0.00%
				Aubum Ru. and Rie. 74. Let by District 10.	PE \$0	<i>\$0</i>	\$ Difference
		0			CE : \$0	<i>\$0</i>	\$ 0
		Completion 8/11/2008			CN: \$41	\$41	
		6/11/2006	Reason(s):	The project cost to complete was within +/- 10 percent	RW Inc: \$0	\$0	
				of the estimate.	RW: \$0	\$0	CN Award Cost + Cont. \$41
					Utilities \$0	\$0	COSI + COIII. \$41
					NonContract \$0	\$0	
					Other:	\$0	
					Budget Transfer:	\$0	
Dunklin	412	0P0570	12/2005	Grading and paving to add lanes for a 4-lane divided	\$6,814	\$9,033	32.57%
				highway from 0.4 mile west of Rte. Z to Pemiscot County line.	PE \$530	\$477	\$ Difference
					CE : \$400	\$488	\$ 2219
		Completion 5/6/2009			CN: \$5,883	\$8,067	•
		5/6/2009	Reason(s):	The cost estimate deviated from the actual cost due to	RW Inc: \$0	\$0	
			(-)	due to additional requirements after estimates were	RW: \$0	<i>\$0</i>	CN Award Cost + Cont. \$7,977
				established and recent changes in market prices for	Utilities \$0	<i>\$0</i>	COSt + COIII. \$7,977
				project components.	NonContract \$1	<i>\$0</i>	
					Other:	\$1	
					Budget Transfer:	\$0	
Dunklin	412	0P0936	3/2006	Thin lift resurface 1 3/4" asphalt, additional thickness in	\$578	\$618	6.92%
				other locations where milling is necessary to remove rutting. Rte. 84 at intersection with Rte. E, Rte. 412 from	PE \$5	<i>\$3</i>	\$ Difference
				Rte. 84 to Rte. 25, Rte. 25 at intersection with Rte. E.	CE: \$37	\$37	\$ 40
		Completion		Kennet Urban.	CN: \$536	<i>\$578</i>	
		8/6/2008	Reason(s):	The project cost to complete was within +/- 10 percent	RW Inc: \$0	\$0	
			ν-,	of the estimate.	RW: \$0	<i>\$0</i>	CN Award Cost + Cont. \$595
					Utilities \$0	<i>\$0</i>	CUSI + CUIII. \$393
					NonContract \$0	\$0	
					Other:	\$0	
					Budget Transfer:	\$0	

9/29/2009 **MoDOT** Page 131

RSMo.21.795.3.(6)

(Dollars in Thousands)

County	Route	Job Number	Award Date	Description of Improvement / Location	Estimate	Cost to Complete	Percent Difference
Mississippi	57	0D0500B	4/2005	Paving, diamond grinding, and shoulders from Illinois state line to 0.283 mile west of I-55. Let in combination	\$6,827	\$6,789	-0.56%
				with 010909.	PE \$150	\$0	\$ Difference
					CE : \$425	<i>\$395</i>	\$ -38
		Completion 9/18/2008			CN: \$6,251	\$6,394	
		9/18/2008	Reason(s):	The project cost to complete was within +/- 10 percent	RW Inc: \$0	\$0	
				of the estimate.	RW: \$0	\$0	CN Award Cost + Cont. \$6,313
					Utilities \$0	\$0	COSI + COM: \$0,010
					NonContract \$1	\$0	
					Other:	\$0	
					Budget Transfer:	\$0	
Mississippi	57	010822	6/2004	Finger joint reconstruction and bridge deck overlay on	\$1,163	\$1,222	5.07%
				Mississippi River Bridge at Cairo II. Involves bridge A- 2000. Cost represents MoDOT's 50% share of project.	PE \$0	\$0	\$ Difference
				Let by Illinois.	CE: \$0	\$0	\$ 59
		Completion			CN: \$1,163	\$1,222	*
		8/11/2008	Reason(s):	The project cost to complete was within +/- 10 percent	RW Inc: \$0	\$0	
			(-)	of the estimate.	RW: \$0	<i>\$0</i>	CN Award Cost + Cont. \$1,163
					Utilities \$0	<i>\$0</i>	COSI + COIII. \$1,103
					NonContract \$0	<i>\$0</i>	
					Other:	\$0	
					Budget Transfer:	\$0	
Mississippi	57	010909	4/2005	Reconstruct a section of northbound lanes of interstate	\$915	\$1,826	99.56%
				using precast concrete pavement 0.3 mile west of Rte. 105 to Rte. 105. 50% of project funded from FHWA	PE \$60	\$11	\$ Difference
				Research Funds. Let in combination with 0D0500B.	CE : \$55	\$113	\$ 911
		Completion 9/18/2008			CN: \$800	\$1,703	
		9/18/2008	Reason(s):	The cost estimate deviated from the actual cost due to	RW Inc: \$0	\$0	
			, ,	no historical data for estimating. This was a first of its	RW: \$0	\$0	CN Award Cost + Cont. \$1,646
				kind project in Missouri to test the feasibility of casting	Utilities \$0	<i>\$0</i>	ουσι + ουπι. φ1,040
				pavement off site and placing pavement sections in an expedited manner.	NonContract \$0	<i>\$0</i>	
				orpositos marinon	Other:	\$0	
					Budget Transfer:	<i>\$0</i>	

9/29/2009 **MoDOT** Page 132

RSMo.21.795.3.(6)

(Dollars in Thousands)

County	Route	Job Number	Award Date	Description of Improvement / Location	Estimate	Cost to Complete	Percent Difference	
Mississippi	77, 80,	0P0937	6/2007	Grading, paving and bridge 0.2 mi N of Rte. 80, 6.2 mi S of Rte. 80, 1.2 mi S of Rte. YY, 2.9 mi N of Rte. YY, 0.5	\$48	\$73	52.08%	
	102			mi W of Rte. 77. Bridges T0542, T0543, T0544, T0545,	PE \$2	\$29	\$ Difference	
		0		F0788. Determine solutions for Bridge Railing issues.	CE : \$3	\$11	\$ 25	
		Completion 9/18/2008			CN: \$43	\$33		
		9/10/2008	Reason(s):	The cost estimate deviated from the actual cost due to	RW Inc: \$0	\$0		
				higher than expected engineering costs.	RW: \$0	\$0	CN Award Cost + Cont. \$35	
					Utilities \$0	\$0	0031 / 00111. 400	
					NonContract \$0	<i>\$0</i>		
					Other:	\$0		
					Budget Transfer:	\$0		
New Madrid	55	012156	6/2008	Pavement rehabilitation from 0.5 mile N/O Rte. 80 at St. Johns Bayo to Rte. 80.	\$643	\$752	16.95%	
				JOHNS BAYO to Rie. 60.	PE \$2	\$3	\$ Difference	
					CE : \$41	\$31	\$ 109	
		3/19/2009			CN: \$600	\$718		
		3/19/2009	Reason(s):	The cost estimate deviated from the actual cost due to	RW Inc: \$0	\$0		
						tight timelines for completion, and relatively small	RW: \$0	\$0
				quantities of work.	Utilities \$0	<i>\$0</i>	Cost / Com. 4700	
					NonContract \$0	<i>\$0</i>		
					Other:	\$0		
					Budget Transfer:	\$0		
New Madrid	60	0P0974	6/2007	Diamond grind existing pavement. East bound lane in New Madrid County from Rte. I-57 to Stoddard County	\$3,716	\$2,504	-32.62%	
				line. West bound lane in Butler County from Rte. T to	PE \$10	<i>\$0</i>	\$ Difference	
				Rte. 67.	CE : \$238	\$139	\$ -1212	
		Completion 11/19/2008			CN: \$3,468	\$2,366		
		11/19/2008	Reason(s):	The cost estimate deviated from the actual cost due to	RW Inc: \$0	\$0		
				competition among contractors. Unit bid prices for	RW: \$0	\$0	CN Award Cost + Cont. \$2,548	
				grinding the existing pavement were lower than	Utilities \$0	<i>\$0</i>	ουσι + ουπ. ψ2,040	
				expected.	NonContract \$0	\$0		
					Other:	\$0		
					Budget Transfer:	\$0		

9/29/2009 **MoDOT** Page 133

RSMo.21.795.3.(6)

(Dollars in Thousands)

County	Route	Job Number	Award Date	Description of Improvement / Location	Estimate	Cost to Complete	Percent Difference
New Madrid	U	0S0885	8/2007	Paving and construct additional entrance and drainage structure over a ditch in the city of Lilbourn at a site on	\$261	\$321	22.99%
				the north side of Rte. U.	PE \$21	\$0	\$ Difference
		0			CE : \$15	\$34	\$ 60
		Completion 11/19/2008			CN: \$225	\$287	
		11/19/2006	Reason(s):	The cost estimate deviated from the actual cost due to	RW Inc: \$0	\$0	
				additional requirements after estimates were	RW: \$0	\$0	CN Award Cost + Cont. \$284
				established and higher than expected inspection	Utilities \$0	\$0	COSI + COIII. \$204
				costs. Railroad crossing work was included that had not originally been planned.	NonContract \$0	\$0	
				The originally book plannous	Other:	\$0	
					Budget Transfer:	\$0	
Pemiscot	155	010975	6/2007	Diamond grind existing lanes and rehabilitate shoulders. Rte. I-55 to Tennessee State line.	\$2,317	\$2,554	10.23%
				Rie. 1-33 to Termessee State line.	PE \$25	\$0	\$ Difference
					CE: \$147	<i>\$135</i>	\$ 237
		Completion 11/19/2008			CN: \$2,145	\$2,419	
		11/19/2008	Reason(s):	The cost estimate deviated from the actual cost due to	RW Inc: \$0	\$0	
			()	additional requirements after estimates were	RW: \$0	\$0	CN Award Cost + Cont. \$2,597
				established. More shoulder work was required than	Utilities \$0	<i>\$0</i>	COSt + COIII. Ψ2,397
				originally thought.	NonContract \$0	\$0	
					Other:	\$0	
					Budget Transfer:	\$0	
Perry	55	012153	3/2008	Pavement rehabilitation of north bound lane, I-55, from Biehle to Perryville. Route I-55, NBL, Biehle to	\$3,339	\$3,524	5.54%
				Perryville.	PE \$10	<i>\$0</i>	\$ Difference
					CE : \$214	<i>\$152</i>	\$ 185
		4/6/2009			CN: \$3,115	\$3,372	-
		4/0/2009	Reason(s):	The project cost to complete was within +/- 10 percent	RW Inc: \$0	\$0	
			, ,	of the estimate.	RW: \$0	\$0	CN Award Cost + Cont. \$3,271
					Utilities \$0	<i>\$0</i>	ουσι + ουπ. φυ,271
					NonContract \$0	\$0	
					Other:	\$0	
					Budget Transfer:	\$0	

9/29/2009 **MoDOT** Page 134

RSMo.21.795.3.(6)

(Dollars in Thousands)

County	Route	Job Number	Award Date	Description of Improvement / Location	Estimate	Cost to Complete	Percent Difference
Scott	55	010950	10/2006	Install lighting at various interchanges along I-55 on Rtes. 62, P, 80 and I-57. \$413,000 from Central Office	\$882	\$746	-15.42%
				Traffic Division.	PE \$10	\$12	\$ Difference
		Campletian			CE : \$56	\$103	\$ -136
		Completion 10/6/2008			CN: \$816	\$631	
		10/0/2008	Reason(s):	The cost estimate deviated from the actual cost due to	RW Inc: \$0	\$0	
				practical design after the project was programmed.	RW: \$0	\$0	CN Award Cost + Cont. \$648
				Design of traffic lighting layout and acquisition of	Utilities \$0	\$0	COST / COM. \$010
				power supply led to lower than expected project cost.	NonContract \$0	\$0	
					Other:	\$0	
					Budget Transfer:	\$0	
Scott	55	010985	4/2008	Interchange lighting at Rte. K in Scott City to Rte. 74 in Cape Girardeau.	\$332	\$660	98.80%
				Cape Girardeau.	PE \$10	\$0	\$ Difference
		0			CE: \$21	<i>\$45</i>	\$ 328
		Completion 5/6/2009			CN: \$301	<i>\$615</i>	
		5/6/2009	Reason(s):	The cost estimate deviated from the actual cost due to	RW Inc: \$0	\$0	
			. ,	additional requirements after estimates were	RW: \$0	\$0	CN Award Cost + Cont. \$616
				established. Additional work was paid for by the cities	Utilities \$0	\$0	COST + COIII. \$010
				of Hayti and Dexter.	NonContract \$0	\$0	
					Other:	\$0	
					Budget Transfer:	\$0	
Scott	57	010660	11/2005	Replace twin bridge A0233 over North Cut Ditch 0.5 mile east of I-55.	\$2,909	\$2,699	-7.22%
				Time east of 1-55.	PE \$415	<i>\$156</i>	\$ Difference
					CE: \$160	\$192	\$ -210
		Completion 10/6/2008			CN: \$2,334	\$2,351	-
		10/6/2008	Reason(s):	The project cost to complete was within +/- 10 percent	RW Inc: \$0	<i>\$0</i>	
			ζ-,	of the estimate.	RW: \$0	\$0	CN Award Cost + Cont. \$2,426
					Utilities \$0	<i>\$0</i>	CUSI + CUIII. Ψ2,420
					NonContract \$0	\$0	
					Other:	\$0	
					Budget Transfer:	\$0	

9/29/2009 **MoDOT** Page 135

RSMo.21.795.3.(6)

(Dollars in Thousands)

County	Route	Job Number	Award Date	Description of Improvement / Location	Estimate	Cost to Complete	Percent Difference
Scott	61	0P0961	3/2007	Mill and resurface pavement and shoulders with 1 3/4 inches of asphalt 1.5 miles south of Rtes. HH and ZZ to	\$1,410	\$1,200	-14.89%
				Rte. 60 interchange.	PE \$30	\$4	\$ Difference
		0			CE : \$89	\$71	\$ -210
		Completion 9/18/2008			CN: \$1,291	\$1,124	
		9/10/2000	Reason(s):	The cost estimate deviated from the actual cost due to	RW Inc: \$0	\$0	
				recent changes in market prices for project	RW: \$0	\$0	CN Award Cost + Cont. \$1,243
				components, lower than expected engineering costs	Utilities \$0	COST + COTT	CO31 + COπ. ψ1,243
				and due to the contractor covering the cost of asphalt segregation.	NonContract \$0	\$0	
				oogrogator	Other:	\$0	
					Budget Transfer:	\$0	
Scott	W	0S2163	7/2008	Replace bridge P099 over ditch 35, 1.8 miles east of	\$432	\$284	-34.26%
				Rte. P. Project to replace flood damaged bridge.	PE \$40	\$20	\$ Difference
					CE : \$25	\$29	\$ -148
		Completion			CN: \$367	<i>\$235</i>	,
		1/22/2009	Reason(s):	The cost estimate deviated from the actual cost due to	RW Inc: \$0	\$0	
				practical design after the project was programmed. A	RW: \$0	<i>\$0</i>	CN Award
				bridge type was used that decreased construction time	Utilities \$0	\$0	Cost + Cont. \$240
				for the contractor as well as road closure time.	NonContract \$0	\$0	
					Other:	\$0	
					Budget Transfer:	\$0	
Various	Various	0Q2151	4/2008	Installation of dynamic message signs at various	\$284	\$332	16.90%
				locations statewide on I-55, I-57 and I-155. Funded by Central Office Traffic Division (\$1.6 million) and an	PE \$10	\$9	\$ Difference
				Amber Alert grant (\$400,000).	CE: \$18	\$41	\$ 48
		Completion			CN: \$256	<i>\$281</i>	,
		4/6/2009	Reason(s):	The cost estimate deviated from the estual cost due to	RW Inc: \$0	\$0	
				The cost estimate deviated from the actual cost due to additional guard rail items needed for safety of	RW: \$0	\$0	CN Award
				motorists and higher than expected inspection costs.	Utilities \$0	\$0	Cost + Cont. \$222
					NonContract \$0	<i>\$0</i>	
					Other:	\$0	
					Budget Transfer:	\$0	

9/29/2009 **MoDOT** Page 136

RSMo.21.795.3.(6)

(Dollars in Thousands)

County	Route	Job Number	Award Date	Description of Improvement / Location	Estimate	Cost to Complete	Percent Difference
Various	Various	1D0693B	3/2006	Replacement of nonstandard guardrail end sections with crashworthy end sections on various smooth road	\$3,741	\$4,136	10.56%
				initiative routes throughout districts 3 and 10. District 3	PE \$100	\$0	\$ Difference
				allocation is \$245,000 and District 10 allocation is	CE : \$234	<i>\$176</i>	\$ 395
		Completion 5/6/2009		\$2,595,000.	CN: \$3,407	\$3,960	
		5/6/2009	Reason(s):	The cost estimate deviated from the actual cost due to	RW Inc: \$0	\$0	
				very tight time constraints. The work in this project was	RW: \$0	\$0	CN Award Cost + Cont. \$4,048
				part of the smooth roads initiative.	Utilities \$0	\$0	0031 7 00711. \$ 170 10
					NonContract \$0	\$0	
					Other:	\$0	
					Budget Transfer:	\$0	
Wayne	67	0P0930D	10/2006	Demolish structures and clear parcels to prepare for utility relocation and roadway construction from 2 miles	\$1,247	\$873	-29.99%
				south of Rte. F in Wayne County to Rte. O in Butler	PE \$85	\$0	\$ Difference
		Completion 9/18/2008 Reason(s):		County. Section B - Project made possible through a	CE: \$75	\$139	\$ -374
			local tax initiative.	CN: \$1,087	<i>\$733</i>	-	
			Reason(s):	The cost estimate deviated from the actual cost due to	RW Inc: \$0	\$0	
			, ,	competition among contractors.	RW: \$0	\$0	CN Award Cost + Cont. \$713
					Utilities \$0	\$0	COSt + COM. 4710
					NonContract \$0	\$0	
					Other:	\$0	
					Budget Transfer:	\$0	
Wayne	67	0P0931C	10/2006	Demolish structures and clear trees to prepare for utility relocations and roadway construction 0.1 mile north of	\$1,905	\$80	-95.80%
				Frazier Creek to 1.6 miles south of Rte. F. Split out from	PE \$10	\$0	\$ Difference
				0P0931 to accelerate structure demolition and tree	CE: \$122	\$10	\$ -1825
		Completion 11/5/2008		clearing.	CN: \$1,773	\$68	
		11/5/2008	Reason(s):	The cost estimate deviated from the actual cost due to	RW Inc: \$0	\$0	
			, ,	performing projects in combination (demolition costs	RW: \$0	\$0	CN Award Cost + Cont. \$233
				were charged to project 0P0931).	Utilities \$0	\$0	υσεί τ σοπι. ψ233
					NonContract \$0	\$2	
					Other:	\$0	
					Budget Transfer:	\$0	
	1	ī	1	1	i .	Ī	1

RSMo.21.795.3.(6)

(Dollars in Thousands)

County	Route	Job Number	Award Date	Description of Improvement / Location	Estimate	Cost to Complete	Percent Difference
Number of Pro	jects Compl	ete SFY 2009:	411	Total for Projects Completed in SFY 2009	\$1,588,013	\$1,592,980	0.31%
							\$ Difference \$ 4,967

* Projects completed prior to SFY 2009 but has not been reported as completed projects.

Estimate: The sum of preliminary engineering, construction estimate, construction engineering, construction contingencies, right of way incidentals, right of way acquired, utilities and noncontractual costs. This is from the EST_TOT field in the [TMS_STIP_ALLJOBS_CURR].dbf.

Cost to Complete: The ACTUAL cost spent on a project consisting of the construction, construction engineering, preliminary engineering (internal and external), right of way incidentals, utilities and noncontractuals. This is from the TOTAL field in the TMS_PRJ_ACTL_COST_TOT_Vw.dbf file.

CN Award Cost: This is the construction award cost (contractor's bid) that was approved by the Commission plus 3%.

PE: Preliminary Engineering (PRE_ENG)

CN Inc: Construction Estimated Incidentals: [TMS_STIP_ALLJOBS_CURR]![CN_ENG]; RW Inc: Right of Way Incidentals: [TMS_STIP_ALLJOBS_CURR]![RW_INC]

RW: Right of way aguisition (RW_ACQ)

CN: Estimated Const ([TMS_STIP_ALLJOBS_CURR]![CN_EST])+nz([TMS_STIP_ALLJOBS_CURR]![CN_CONTIG])

Utilities: =IIf([SFY]>2002,[[TMS_STIP_ALLJOBS_CURR].[UTILITIES],0)

NonContractuals: =IIf([SFY]>2002,[[TMS_STIP_ALLJOBS_CURR].[Noncontrac],0)

Note: This total has been reconciled to the financial statements prepared in conformity with accounting principles generally accepted in the United States of America. These financial statements have been audited by BKD.

T:Planning\otpm\Reports\Accountability\2009\Prog Est Comp to Costs of Proj Comp SFY 2009.mdb; Query: Completed Projects SFY 2009 Report: Rpt completed SFY 2009; Tables: Final 2009 Completed Projects (parent); Reasons T:\planning\stap\data\reasons.dbf

For other modes of transportation, the estimate for capital projects in progress completed in state fiscal year 2009 equaled \$24,165,033. The actual cost to complete these projects is \$23,302,161 which is a savings of \$862,872 or 4 percent less than the project estimate. These numbers do not include operating assistance for the other modes, such as Amtrak, OATS, Missouri Elderly and Handicapped Transportation Assistance Program and traffic control tower operating assistance.

RAIL							
	DOT#	D : (N	Award	5 5	OTID E .:		Percentage
COUNTY	DOT#	Project No.	Year	Project Description	STIP Estimate	Cost to Complete	Difference
Clark	005 011E	RRP-000S(218)	2006	New lights and gates installation	140,000.00	100,541.10	-28%
				Reason: Crossing improved at the same time as an			
Clark	00E 042T	DDD 000C(240)	2006	adjacent crossing lowering costs	140,000,00	151,602.99	00/
Clark	005 013T	RRP-000S(218)		New lights and gates installation	140,000.00	·	8%
Scotland	005 045Y	RRP-000S (231)	2008	New lights and gates installation	200,000.00	125,823.92	-37%
				Reason: Crossing improved at the same time as an			
Scotland	005 047M	RRP-000S-234	2008	adjacent crossing lowering costs Upgrade lights from incandescent to LED	25,000.00	17,920.72	-28%
Scolland	005 047 WI	KKP-0003-234	2006	. 5	25,000.00	17,920.72	-20%
				Reason: Crossing improved at the same time as an			
Knox	005 057T	RRP-000S(215)	2007	adjacent crossing lowering costs Upgrade lights from incandescent to LED	8,000.00	13,436.38	68%
KIIOX	003 037 1	10003(213)	2001	Reason: Actual construction costs were higher	0,000.00	10,400.00	00 /0
Knox	005 063W	RRP-000S(215)	2007	Upgrade lights from incandescent to LED	8,000.00	6,120.19	-23%
KIIOX	005 063	KKP-0005(215)	2007	. •	6,000.00	0,120.19	-23%
I/a av	005.0000	DDD 000C(045)	2007	Reason: Actual construction costs were lower Upgrade lights from incandescent to LED	0,000,00	42 242 50	CC0/
Knox	005 066S	RRP-000S(215)	2007	. 0	8,000.00	13,313.58	66%
14	225 225	DDD 0000 (004)	2222	Reason: Actual construction costs were higher	200 000 00	040 550 74	
Knox	005 068F	RRP-000S (231)	2008	New lights and gates installation	200,000.00	-	6%
Macon	005 101D	RRP-000S(228)	2007	Upgrade lights from incandescent to LED	12,000.00	7,707.76	-36%
				Reason: Actual construction costs were lower			
Macon	005 113X	RRP-000S(228)	2007	New lights and gates installation	160,000.00	133,904.50	-16%
				Reason: Crossing improved at the same time as an			
				adjacent crossing lowering costs			
Macon	005 114E	RRP-000S(228)	2007	New lights and gates installation	160,000.00	361,030.14	126%
				Reason: The original cost estimate recorded in the STIP			
				was based on early assumptions of the railroad cost to			
				build the improvements. However, the project proved to			
				be more complex than originally conceived and thus the			
Macon	005 115L	RRP-000S(228)	2007	cost to complete was higher. Upgrade lights from incandescent to LED	12,000.00	9,160.82	-24%
Macon	000 1102	1444 0000(220)	200.	Reason: Actual construction costs were lower	,000.00	5,.55.52	2.70
Linn	005 127F	RRP-000S(228)	2007	Upgrade lights from incandescent to LED	12,000.00	6,146.46	-49%
LIIII1	003 1271	1414 -0000(220)	2001	Reason: Actual construction costs were lower	12,000.00	0,140.40	75 70
				New gate mechanisms and upgrade lights from			
Linn	005 40014	DDD 000C(220)	2007	incandescent to LED	160,000.00	43,543.05	720/
Linn	005 128M	RRP-000S(228)	2007		160,000.00	43,343.03	-73%
	005 400N	DDD 0000(000)	0007	Reason: Actual construction costs were lower	40,000,00	5.040.05	540 /
Linn	005 130N	RRP-000S(228)	2007	Upgrade lights from incandescent to LED	12,000.00	5,916.05	-51%
				Reason: Actual construction costs were lower			
Linn	005 132C	RRP-000S(228)	2007	Upgrade lights from incandescent to LED	12,000.00	5,727.75	-52%
				Reason: Actual construction costs were lower			
				Remove sight distance obstruction and install			
Linn	005 133J	RRP-000S(213)	2007	permanent stop signs	65,000.00	57,492.50	-12%
				Reason: Actual construction costs were lower			

			Award				Percentage
COUNTY	DOT#	Project No.	Year	Project Description	STIP Estimate	Cost to Complete	Difference
Linn	005 136E	RRP-000S(213)	2007	New lights and gates installation	115,200.00	227,133.66	97%
		, ,		Reason: The estimate deviated from the actual cost due			
				to the STIP estimate was established in an earlier period			
				and not updated to reflect most recent costs.			
Linn	005 138T	RRP-000S(213)	2006	New lights and gates installation	144,000.00	101,315.98	-30%
				Reason: Crossing improved at the same time as an			
				adjacent crossing lowering costs			
Ray	005 326H	RRP-000S(214)	2008	Install permanent yield signs	663.00	1,517.28	129%
				Reason: Actual construction costs were higher			
Ray	005 337V	RRP-000S(198)	2007	New lights and gates installation	200,000.00	145,555.81	-27%
				Reason: Actual construction costs were lower			
Andrew	070 147R	RRP-000S(220)	2007	New lights and gates installation	200,000.00	153,128.61	-23%
				Reason: Actual construction costs were lower			
Shelby	072 718P	RRP-000S(213)	2006	New lights and gates installation	160,000.00	128,946.93	-19%
				Reason: Actual construction costs were lower			
Lincoln	072 863N	RRP-000S(218)	2007	New lights and gates installation	200,000.00	214,379.50	7%
Lincoln	072 877W	RRP-000S(218)	2007	New lights and gates installation	200,000.00	110,326.80	-45%
		` '		Reason: Crossing improved at the same time as an			
				adjacent crossing lowering costs			
Atchison	074 485C	RRP-000S(220)	2007	New lights and gates installation	160,000.00	112,255.11	-30%
				Reason: Actual construction costs were lower			
Macon	078 254H	RRP-000S(218)	2007	New lights and gates installation	160,000.00	117,781.55	-26%
				Reason: Actual construction costs were lower			
Johnson	442 007T	RRP-000S(207)	2007	New lights and gates installation	144,000.00	138,522.61	-4%
Johnson	442 027E	RRP-000S(207)	2007	New lights and gates installation	144,000.00	201,232.02	40%
		` '		Reason: The estimate deviated from the actual cost due			
				to the STIP estimate was established in an earlier period			
				and not updated to reflect most recent costs.			
Johnson	442 029T	RRP-000S(211)	2007	New lights and gates installation	144,000.00	128,238.04	-11%
				Reason: Crossing improved at the same time as an			
		555 555(511)		adjacent crossing lowering costs	4.44.000.00	101 700 11	
Johnson	442 030M	RRP-000S(211)	2007	New lights and gates installation	144,000.00	101,706.14	-29%
				Reason: Crossing improved at the same time as an			
labaaaa	440.0000	DDD 000C(044)	2007	adjacent crossing lowering costs	144,000,00	02.405.64	250
Johnson	442 032B	RRP-000S(211)	2007	New lights and gates installation	144,000.00	93,485.61	-35%
				Reason: Crossing improved at the same time as an			
Moniteau	442 205N	RRP-000S(213)	2007	adjacent crossing lowering costs New lights and gates installation	180,000.00	81,565.11	-55%
Monteau	442 203N	KKF-0003(213)	2007		100,000.00	01,303.11	-33 //
lookeen	442 275D	RRP-000S(217)	2008	Reason: Actual construction costs were lower New lights and gates installation	144,000.00	125,870.80	-13%
Jackson	442 2/50	KKP-0005(217)	2008		144,000.00	125,870.80	-13%
Cala	440.5000	DDD 0000 (0.40)	2022	Reason: Actual construction costs were lower	0.000.00	4 070 00	00
Cole	442 529R	RRP-000S (242)	2008	Install permanent stop signs	2,000.00	1,870.03	-6%

COLINITY	DOT"	Doole of No	Award	Bushed Basedadan	OTID Fatherate	0	Percentage
COUNTY	DOT#	Project No.	Year	Project Description	STIP Estimate	Cost to Complete	Difference
Franklin	442 756W	RRP-000S(217)	2007	Upgrade lights from incandescent to LED	6,000.00	3,682.89	-39%
				Reason: Actual construction costs were lower			
Bates	443 043S	RRP-000S(171)	2007	New lights and gates installation	160,000.00	162,586.23	2%
Bates	443 046M	RRP-000S(171)	2007	New lights and gates installation	160,000.00	178,368.72	11%
				Reason: Actual construction costs were higher			
Bates	443 047U	RRP-000S(171)	2007	New lights and gates installation	165,000.00	126,257.99	-23%
				Reason: Crossing improved at the same time as an			
·	440.04011	DDD 0000(474)	0007	adjacent crossing lowering costs	450,000,00	4.47.040.05	40
Bates	443 049H	RRP-000S(171)	2007	New lights and gates installation	150,000.00	147,910.65	-1%
St. Louis	480 300L	RRP-000S(216)	2007	New lights and gates installation	200,000.00	142,311.10	-29%
				Reason: Actual construction costs were lower			
Monroe	480 659P	RRP-000S(216)	2007	New lights and gates installation	93,750.00	127,560.71	36%
				Reason: Actual construction costs were higher			
Boone	480 739H	RRP-000S(233)	2008	New lights and gates installation	120,000.00	112,067.65	-7%
Boone	480 769A	RRP-000S-227	2008	Closure	5,000.00	5,800.00	16%
				Reason: Actual construction costs were higher			
Carroll	483 799C	RRP-000S(208)	2006	New lights and gates installation	169,500.00	163,201.90	-4%
St. Louis	663 842D	RRP-000S(212)	2007	New lights and gates installation	160,000.00	158,500.86	-1%
Greene	664 198U	RRP-000S(220)	2007	New lights and gates installation	200,000.00	191,543.73	-4%
Franklin	664 378S	RRP-000S(239)	2008	New lights and gates installation	200,000.00	110,325.55	-45%
				Reason: Actual construction costs were lower			
Crawford	664 415S	RRP-000S(239)	2008	New lights and gates installation	200,000.00	87,785.44	-56%
				Reason: Actual construction costs were lower			
Greene	667 609H	RRP-000S(205)	2007	New lights and gates installation	116,770.00	137,257.12	18%
				Reason: Actual construction costs were higher			
Greene	667 617A	RRP-000S(213)	2007	New lights and gates installation	200,000.00	151,390.67	-24%
		, ,		Reason: Actual construction costs were lower	·		
Howell	667 844F	RRP-000S(202)	2005	New lights and gates installation	160,000.00	103,069.89	-36%
		, ,		Reason: Actual construction costs were lower	,	,	
Barry	668 316H	RRP-000S (190)	2008	Grade Separation	750,000	816,700	9%
Barton	668 965G	RRP-000S(212)	2006	New lights and gates installation	200,000.00	119,296.69	-40%
				Reason: Actual construction costs were lower		,,_,,_,,	
Greene	669 815C	RRP-000S(212)	2006	New lights and gates installation	200,000.00	186,681.91	-7%
Webster	673 223Y	RRP-000S(215)	2007	New lights and gates installation	160,000.00	107,663.77	-33%
	3.0 2201	5555(210)		Reason: Actual construction costs were lower	100,000.00	101,000.11	007
Dunklin	787 946E	RRP-000S(211)	2007	New lights and gates installation	200,000.00	181,370.97	-9%
St. Charles	925 389C	RRP-000S(247)	2008	Grade Separation	600,000.00	600,000.00	0%
Ct. Offarios	320 0000	1411 0000(241)	2000	TOTALS	8,495,883	7,578,107	-11%

AVIATION							
AVIATION			Award				Percentage
County	Airport	Project No.	Year	Project Description	STIP Estimate	Cost to Complete	Difference
Taney	Branson Regional			Air service promotion	332,500	•	0%
				·	,	,	
Dunklin	Campell Muni	AIR 076-30C	2007	Pavement maintenance - rwy, twy & apron	355,965	374,286	5%
Scott	Cape Girardeau Reg		2007	Replace airfield signage	90,000		17%
				Reason: Relocated existing wind cone per new federal	,	,	
				advisory circulars and added two additional signs			
Scott	Cape Girardeau Reg	AIR 086-77A		Land acquisition	225,000	212,040	-6%
Henry		AIRE 055-22A		Land acquisition	907,106		5%
		AIRE 065-22A					
		AIRE 075-22A					
		AIR 086-78A					
Stoddard		AIRE 025-76A	2002	Construct runway extension	1,638,000	1,570,676	-4%
		AIRE 035-76A					
		AIRE 045-76A					
		AIRE 055-76A					
		AIRE 065-76A					
		AIRE 075-76A					
		AIR0753-76A					
Callaway		AIR 016-40A	2001	Land, environmental, design and construct new	3,649,600	3,420,050	-6%
		AIR 036-40A		runway and connecting taxiway; pavement			
		AIRE 015-40A		maintenance			
		AIRE 025-40A					
		AIRE 035-40A					
		AIRE 045-40a					
		AIR 045-40A					
Clay	,	AIR 086-107C	2008	Construct apron and taxilane	1,575,000	1,575,000	0%
	(Charles B Wheeler						
	Downtown)						
	·						
Adair	Kirksville	AIR 015-28A	2001	Runway safety area improvements, land, road	1,229,999	1,300,601	6%
		AIRE 015-28A		relocation, hangar taxiway, expand apron,			
		AIRE 025-28A		environmental, pavement maintenance, beacon			
		AIRE 035-28A		replacement, wildlife study, signage, relocate			
	+	AIRE 045-28A		localizer, windcone			
	+	AIR 055-28A					
		AIRE 055-28A					
NI NA 1111	Now Madeint	AIRE 065-28A	2002	Airmont Love et Dion, access variables are and a	FOF 00F	400.050	70/
New Madrid	New Madrid	AIRE 035-80B	2003	Airport Layout Plan, access road improvements,	525,905	489,350	-7%
	<u> </u>	AIRE 045-80B		pavement maintenance and grading			
		AIRE 055-80B					
		AIRE 065-80B					
		AIRE 075-80B					
	†	AIR 086-80B		1			

			Award				Percentage
County	Airport	Project No.	Year	Project Description	STIP Estimate	Cost to Complete	Difference
Maries	Rolla	AIR 056-56A	2005	Lighting improvements and safety area grading for runway 4/22 Reason: Bids came in below estimate.	688,500	417,495	-39%
Saint Louis	Saint Louis (Spirit)	AIR 035-113A AIR 045-113A AIRS 0451-113A AIRS 0452-113A AIRE 045-113A	2003	Rehabilitate taxiways A, B and E, taxiway lighting rehabilitation Reason: Bid quantities included in plans were higher than quantities at completion of project.	4,235,000	4,788,658	13%
Greene	Springfield (Springfield- Branson National)	AIR 086-92A	2008	Improve access road	500,040	500,040	0%
Pemiscot	Steele	AIR 066-81B	2006	Widen runway 18/36, install medium intensity runway lights, install windcone and airport beacon	405,000	396,976	-2%
				TOTALS	15,669,150	15,724,054	0%
RAIL				TOTAL	8,495,883	7,578,107	-11%
AVIATION				TOTAL	15,669,150	15,724,054	0%
Division Total	S				\$24,165,033.00	\$23,302,161.00	-4%

7

Recommendations for Statutory or Regulatory Changes 21.795. 3(7) RSMo

The information in this section is in accordance with the following section of the reporting statute. "Specific recommendations for any statutory or regulatory changes necessary for the efficient and effective operation of the department;..." Section 21.795.3(7)

The Missouri Department of Transportation (MoDOT) strives to improve its existing transportation system, and continues to work with available resources for the construction and rehabilitation of the state road system. MoDOT is committed to working with the Governor's Office and the General Assembly in the 2010 legislative session to explore ways to improve safety on Missouri's roadways, address financial shortfalls in highway and non-highway modes of transportation, and enhance transportation programs and operations to better serve MoDOT customers.

Last year, the General Assembly passed a number of legislative proposals that affected transportation operations, programs and safety. Some of the legislative proposals included improving incident management operations by reducing the amount of time an unattended vehicle would be allowed to sit along the roadside in non-urban areas, expanding the Missouri Highways and Transportation Commission's authority to enter into design build contracts, approval of two separate land conveyances, one to assist in the progress of constructing a new Mississippi River Bridge and the other to assist in conveying excess property, and a resolution urging Congress to acknowledge the Missouri River as a vital link in the State of Missouri's total transportation system. The General Assembly also passed legislation that would repeal Missouri's all rider motorcycle helmet law. However, Governor Jeremiah W. (Jay) Nixon vetoed this legislation.

The budget committees were also supportive in appropriating money to improve passenger rail service in Missouri.

The MHTC and MoDOT have no recommendations for any legislative changes for the 2010 legislative session. However, MoDOT will be supportive of any proposals to advance transportation issues or address transportation funding.

Expenditures by Source of Funds by District RSMo 21.795.3(8)

The information in this section is in accordance with the following section of the reporting statute. "(8) An accounting of the total amount of state, federal and earmarked federal highway funds expended in each district of the department of transportation; and ..." Section 21.795.3(8), RSMo Supp. 2002 (L. 2003 TAFP HB 668).

MoDOT is divided into ten districts that cover the state and work closely with local organizations to provide transportation improvements. The Central Office, located in Jefferson City, provides management of statewide issues as well as general guidance, support, and leadership. Districts handle the details of local expenditures and are held accountable for results. Cash expenditures of state and federal highway funds by the department totaled \$2.35 billion in fiscal year 2009. This does not include expenditures by other state agencies.

EXPENDITURES BY SOURCE OF FUNDS BY DISTRICT The FY09 expenditures by source of funds by District was prepared from the department's cash expenditures.

FISCAL YEAR 2009 EXPENDITURES BY SOURCE OF FUNDS BY DISTRICT TOTAL AMOUNT OF STATE, FEDERAL AND EARMARKED FEDERAL HIGHWAY FUNDS EXPENDED IN EACH DISTRICT

(thousands of dollars) RSMo. 21.795.3(8)

	Total	State Funds	Federal Funds	*Earmarked Federal Funds
District	- I Otal	Otato i unao	T GGGTGT T GTTGG	T Guorai i unao
1 - St. Joseph	\$ 93,748	\$ 70,025	\$ 23,723	\$ 4,385
2 - Macon	107,982	74,252	33,730	2,737
3 - Hannibal	88,506	35,792	52,714	3,612
4 - Kansas City	400,347	232,292	168,055	17,741
5 - Jefferson City	191,980	147,355	44,625	7,924
6 - St. Louis	502,386	204,895	297,491	48,207
7 - Joplin	93,328	59,791	33,537	4,010
8 - Springfield	169,405	110,593	58,812	17,941
9 - Willow Springs	123,101	59,083	64,018	1,892
10 - Sikeston	184,992	129,032	55,960	6,872
Central Office**	396,546	381,309	15,237	11,722
Total	\$ 2,352,321	\$ 1,504,419	\$ 847,902	\$ 127,043

^{*}These funds are allocated for local transportation programs and are included in federal funds.

^{**}Funds expended by Central Office Divisions in support of, but not directly allocable to the Districts:

- Program Delivery		34,199
- System Management		31,577
- System Facilitation		85,955
- Organization Support		16,756
- Multimodal Operations		791
- Missouri Logo and Escrow Refunds		9,901
- Retiree Medical State Share		11,933
- Bond and Accelerated Program Debt Service		205,434
Central Office Total	\$_	396,546

Design-Build Projects Progress in FY 2009

Introduction

The information in this section is in accordance with the following section of the reporting statute.

Information in this section provides the progress on design-build projects currently in progress. As per Sec. 227.107, RSMo, MoDOT has been given the authority for three pilot projects using the design-build project delivery technique: The New I-64; kcICON; and the Safe & Sound Bridge Improvement Program.

Design-build is a delivery method that includes hiring one contracting team to complete the design work and build the highway improvement under one contract. MoDOT provides the project goals, budget and schedule and the contractor team completes the work. This technique has been used by other departments of transportation around the country and has been known to significantly save time and provide cost savings.

The New I-64

This project – the largest, single highway construction project in MoDOT history – involves rebuilding 10 miles of Interstate 64 from west of Spoede Road in St. Louis County to Kingshighway Boulevard in St. Louis City, including about one-half mile of I-170 as it approaches the I-170/I-64 interchange. The \$535 million contract was awarded to Gateway Constructors in November 2006. Design began immediately and was completed in December 2007. Construction began in March 2007 and will be completed no later than July 31, 2010.

The western five miles of I-64 from I-270 to I-170 was closed January 2, 2008, for construction. St. Louisans quickly adjusted to the closure and traffic moved around the region very well throughout 2008. The western five miles reopened to traffic two weeks early on December 15, 2008. The eastern five miles of I-64 from I-170 to Kingshighway then closed for reconstruction. Once again, traffic is moving around just fine and the contractor is on schedule to reopen this segment no later than Dec. 31, 2009. All final work must be complete by July 31, 2010.

For more information on The New I-64 project, please contact the I-64 Project Director Lesley Hoffarth at 314-340-4392 or check the project Web site at www.thenewi64.org.

kcICON

The kcICON project will reconstruct and rehabilitate 4.7 miles of Interstate 29/35 from just north of Route 210/Armour Road to the northeast corner of the downtown Kansas City, Mo. freeway loop. The project will improve five interchanges to maximize safety, mobility and capacity for the approximately 102,000 motorists who travel the corridor daily. It also includes the construction of the Christopher S. Bond Bridge - a new landmark, cable-stay Missouri River bridge. The interstate corridor and existing Paseo

Bridge will remain open to traffic during construction. Construction began in April 2008 and will be completed by July 31, 2011.

For more information on the kcICON project, please contact Project Manager Brian Kidwell at 816-841-6020 or check the project Web site at www.kcicon.com.

Safe & Sound Bridge Improvement Program

Most of Missouri's worst bridges are being repaired or replaced under the five-year Safe & Sound Bridge Improvement Program. The \$700 million project is a large-scale system improvement that includes 802 bridges, with at least one in each of Missouri's 114 counties.

The project is broken into two groups of bridges – 248 bridges are being rehabilitated using a modified design-bid-build approach where projects are grouped by type, size or location to accelerate construction schedules. More than 110 of the rehabilitation projects will be completed in 2009. Another 554 bridge replacements are included in a single design-build package. The design-build contract was awarded to the KTU Constructors team in May 2009 at a cost of \$487 million. KTU has committed to deliver the 554 new bridges by the end of 2013.

MoDOT has issued bonds to pay for the project with annual payments of approximately \$50 million as budgeted in the department's five-year construction program. MoDOT will make its payments using about one-third of the federal bridge replacement funds it receives each year.

An interactive map of all the bridges in the Safe & Sound program and other information can be found on the MoDOT Web site at www.modot.org/safeandsound. For more information, please contact Project Director Ken Warbritton at 573-526-3282.