

# Issue: Corridor Safety

# Safety Statistics (2016-2020)

728 TOTAL CRASHES

5 Fatal Crashes

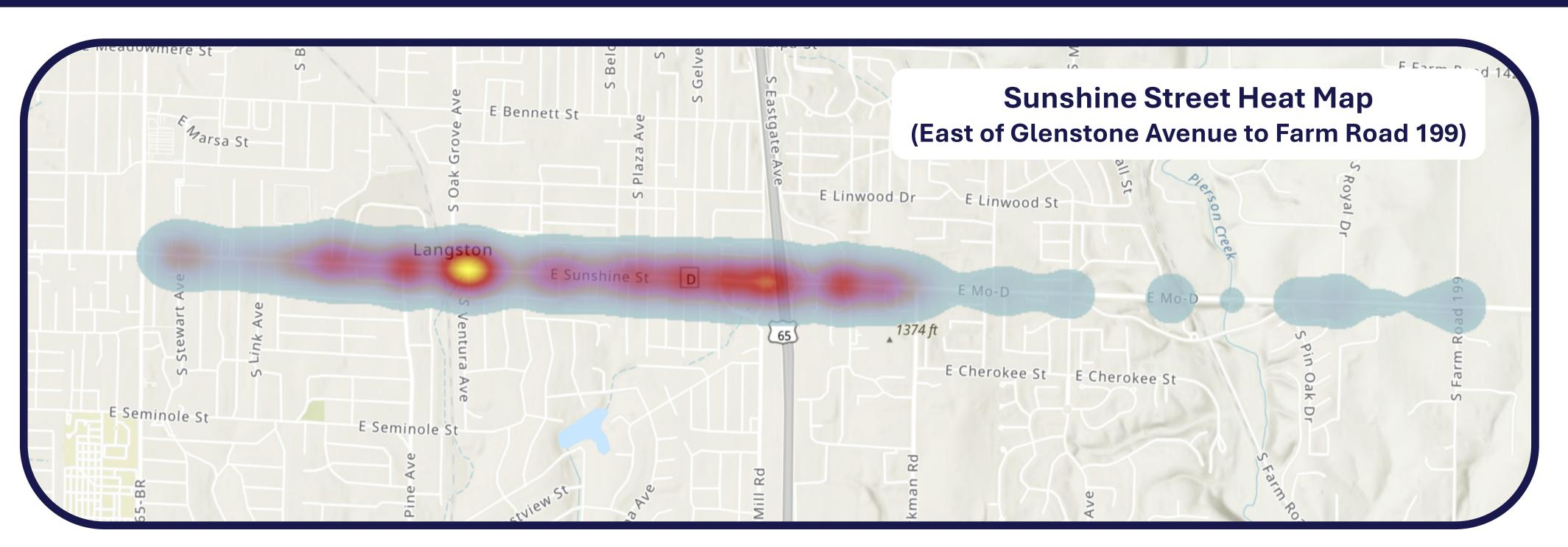
13 Disabling Injury Crashes

305 Minor Injury Crashes

405 Property Damage Only

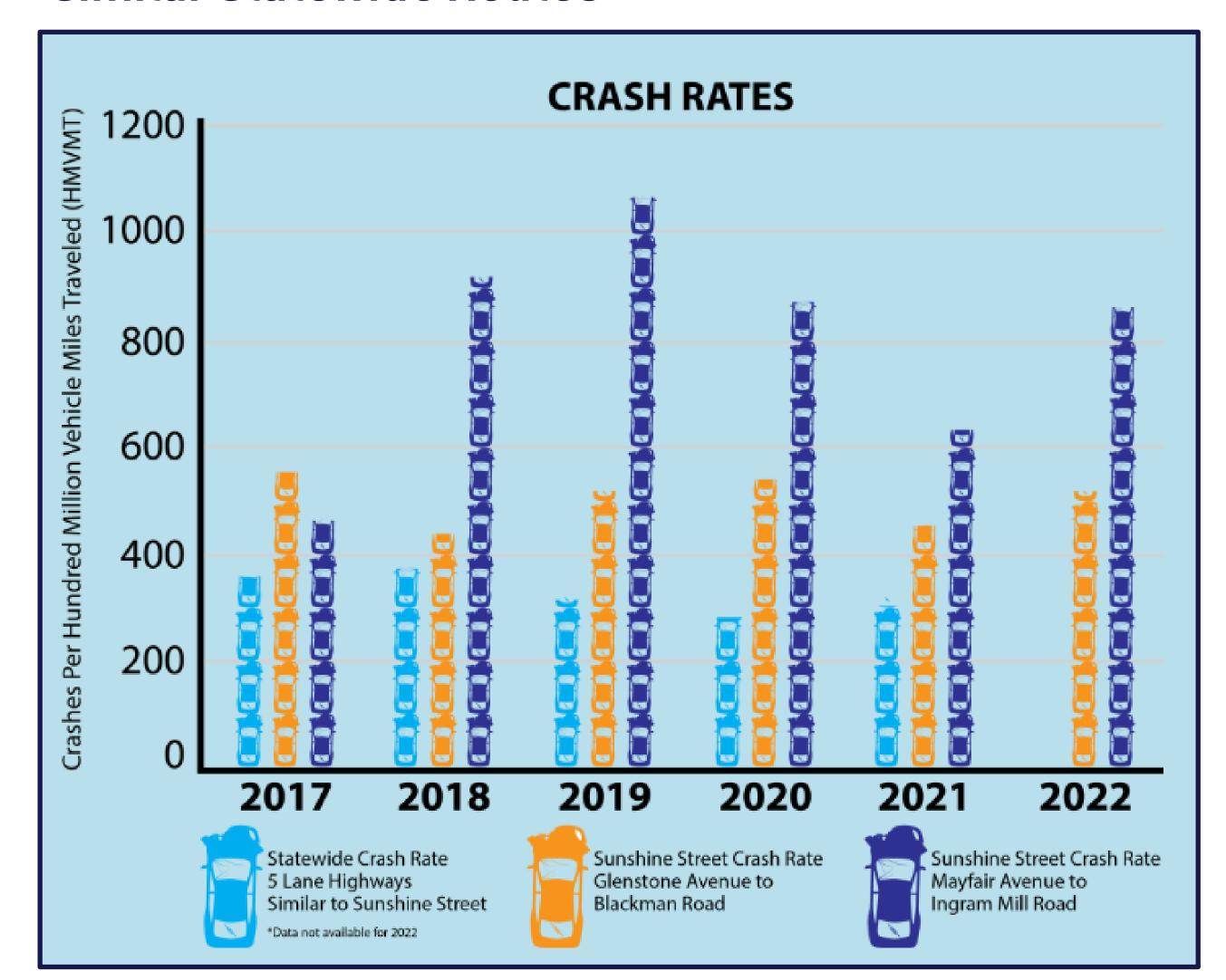
An additional 297 "Property Damage Only" crashes were reported to Springfield Police Department.



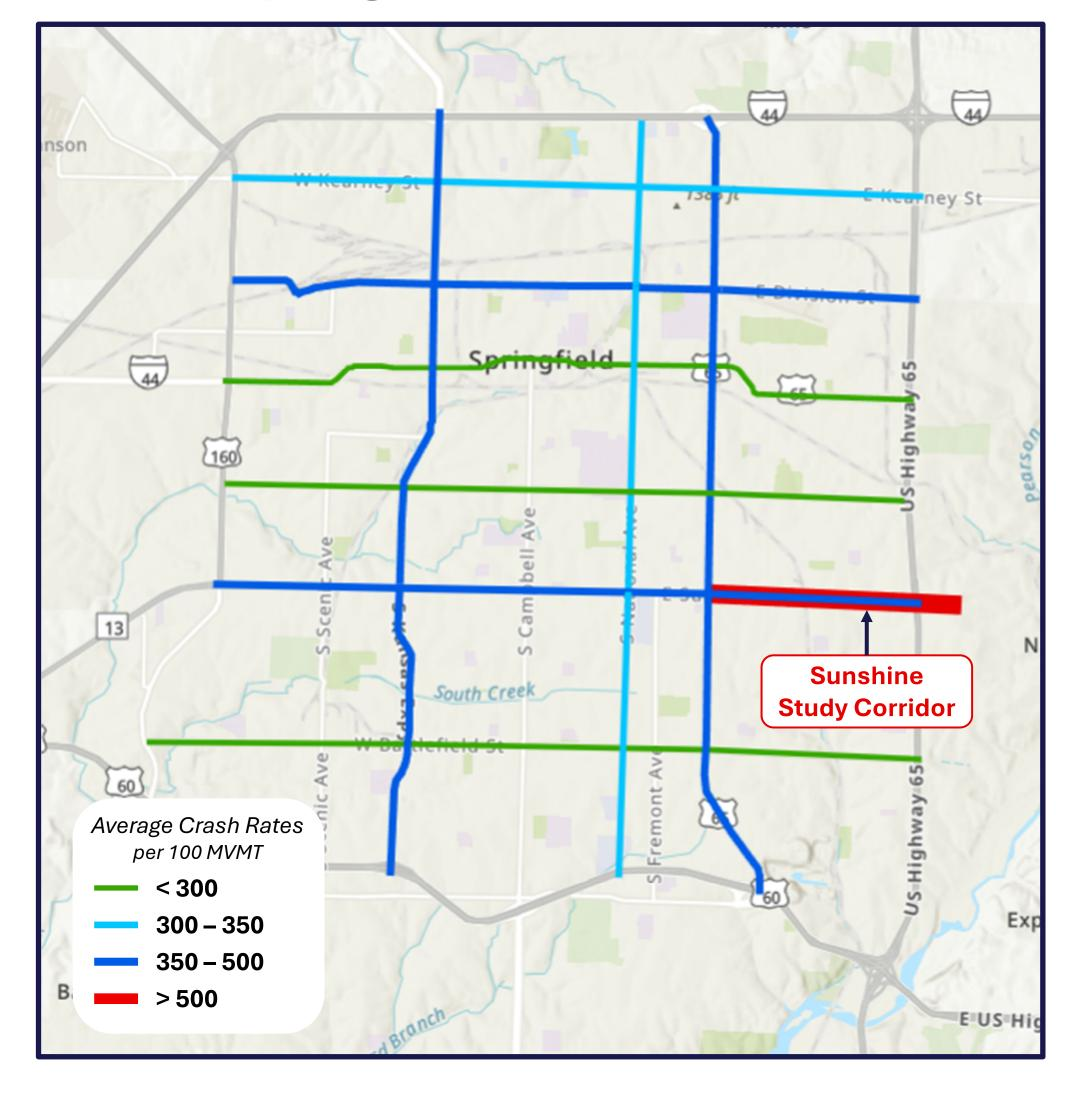


How Does Study Corridor Compare to....

### Similar Statewide Routes



## Similar Springfield Routes



	Average Crash Rate per 100 MVMT	Statewide (STW) Comparison
Sunshine Study Corridor*	568.41	2.06x
Kansas	386.63	1.40x
Glenstone	380.33	1.38x
Sunshine Total Corridor**	370.99	1.34x
Division	351.57	1.27x
Kearney	319.03	1.16x
National	302.42	1.10x
Chestnut	287.57	1.04x
Grand	281.69	1.02x
Battlefield	276.55	1.00x

**Statewide Crash Rate = 276.16** for 5 Lane Highways similar to Sunshine per 100 Million Vehicle Miles Traveled (MVMT)

#### **Sunshine Street Distinction:**

\*Glenstone Avenue to Blackman Road; \*\*West Bypass to US-65