

ADDENDUM NUMBER 3 REQUEST FOR BID FOR PROJECT NO. 70191308 BLUE RIVER TRAIL CONNECTOR – MARTHA TRUMAN ROAD PARKS AND RECREATION DEPARTMENT CITY OF KANSAS CITY, MISSOURI

ISSUE DATE: 10/30/2024

Proposers are hereby notified that the above project, for which Bids are to be received on **November 6, 2024**, is amended as follows:

Revise Drawing Sheet 6 to add CONCRETE FENCE location at north end of trail as shown on drawing.

Revise Drawing Sheet 15 to add CONCRETE FENCE detail.

Revise 00412 Unit Prices Bid Form as follows:

Change line item #18 quantity from 20 LF to 32 LF

Add Bollard line item #24, quantity of 2, unit "EA"

Move Asphalt Pavement Replacement and Repair line item to item #25

The following is provided to Proposers for information only:

| Q1. | Addendum #2 refers to the Contractor needing to pay for all permits. Is this project on anyone else's ROW other than P&R? If so, please tell us who? | | | |
|-----|--|--|--|--|
| A1. | Part of this project is in Minor Park which is owned by Kansas City, Missouri Parks and Recreation Department. Part of this project is in the Blue River Greenway which is owned by Jackson County Parks + Recreation Department. There is a cooperative agreement between the two entities for this the Blue River Trail Corridor extending through multiple areas and its amendment was documented August 13, 2018 as Resolution 19953 by Jackson County, Missouri to include the area surrounding this trail. | | | |
| Q2. | Will P&R be waiving all permit fees (including for traffic control permit and/or excavation permit)? | | | |
| A2. | City of Kansas City, Missouri permit fees will be waived for this project. | | | |
| Q3. | Is there a specific Trail Head Marker Supplier? | | | |
| A3. | No. Allied Concrete Products in Grandview, Missouri or equivalent have been used before and would be acceptable. | | | |

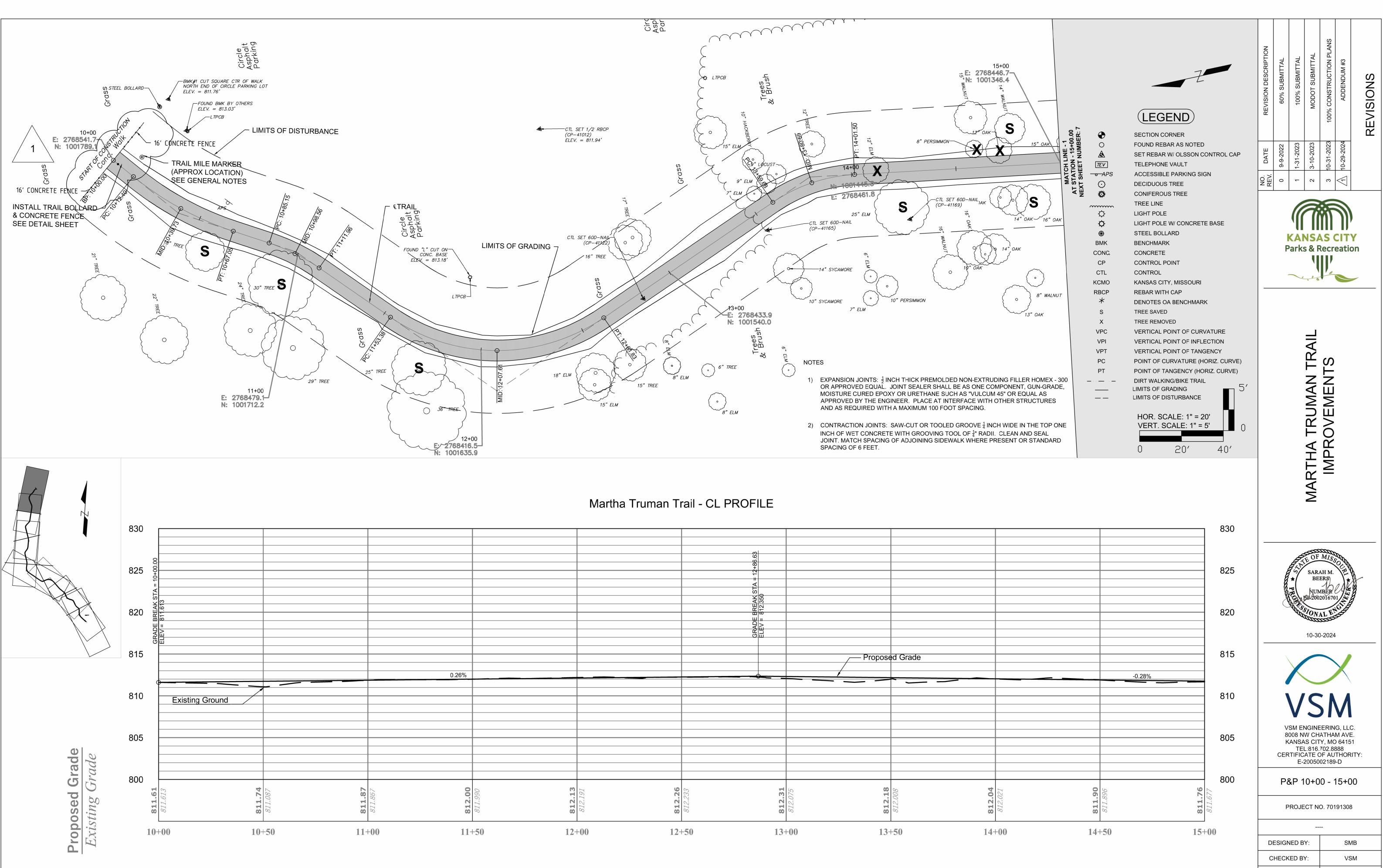
NOTE: Proposers must acknowledge receipt of this Addendum 3. This signed addendum notice must accompany your proposal.

CERTIFICATE BY BIDDER/PROPOSER

I acknowledge receipt of this Addendum No. 3 for Project No. 70191308 Project: Blue River Trail Connector - Martha Truman Road and that the bid is in accordance with the information, instructions, and stipulations set forth herein.

Ву _____

Company _____



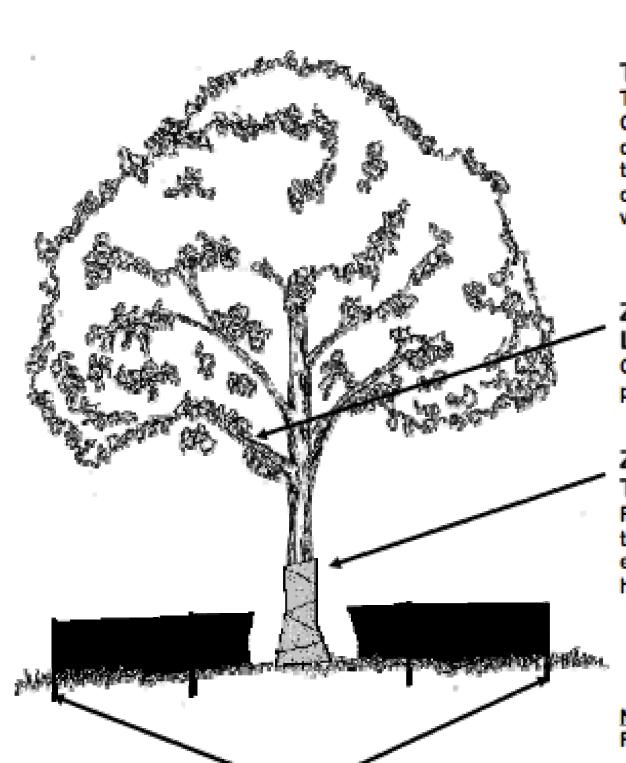
DATE:

SHEET:

10-31-2023

6 OF 32





ZONE 1 ROOT PROTECTION.

Extends through entire tree protection area.

Any digging, excavating, trenching, changing of grade, or other actions that may potentially impact the rooting environment must be authorized by the City Forester prior to work commencement. Work within the CRZ must take place in accordance with the conditions established by the City Forester.

TREE PROTECTION AREA

The area inside a perimeter established at the Critical Root Zone (CRZ). The CRZ is equal to the dripline (furthest extent of tree canopy) or is equal to one foot radially from the tree for every one inch of trunk diameter at breast height (DBH), whichever is greater.

ZONE 2 LOWER CANOPY PROTECTION. Contact City Forester if any pruning is needed

prior to work if potential for damage exists.

ZONE 3 TRUNK PROTECTION.

Required if construction equipment involved within ten feet or less (permitted inside the CRZ only if equipment is operated exclusively on existing hardscape and no soil compaction takes place).

NOTES

Fencing Height must be at least 48."

Attach "Tree Protection Area" Signs (template available from City Forester) to Fencing every 50 feet.

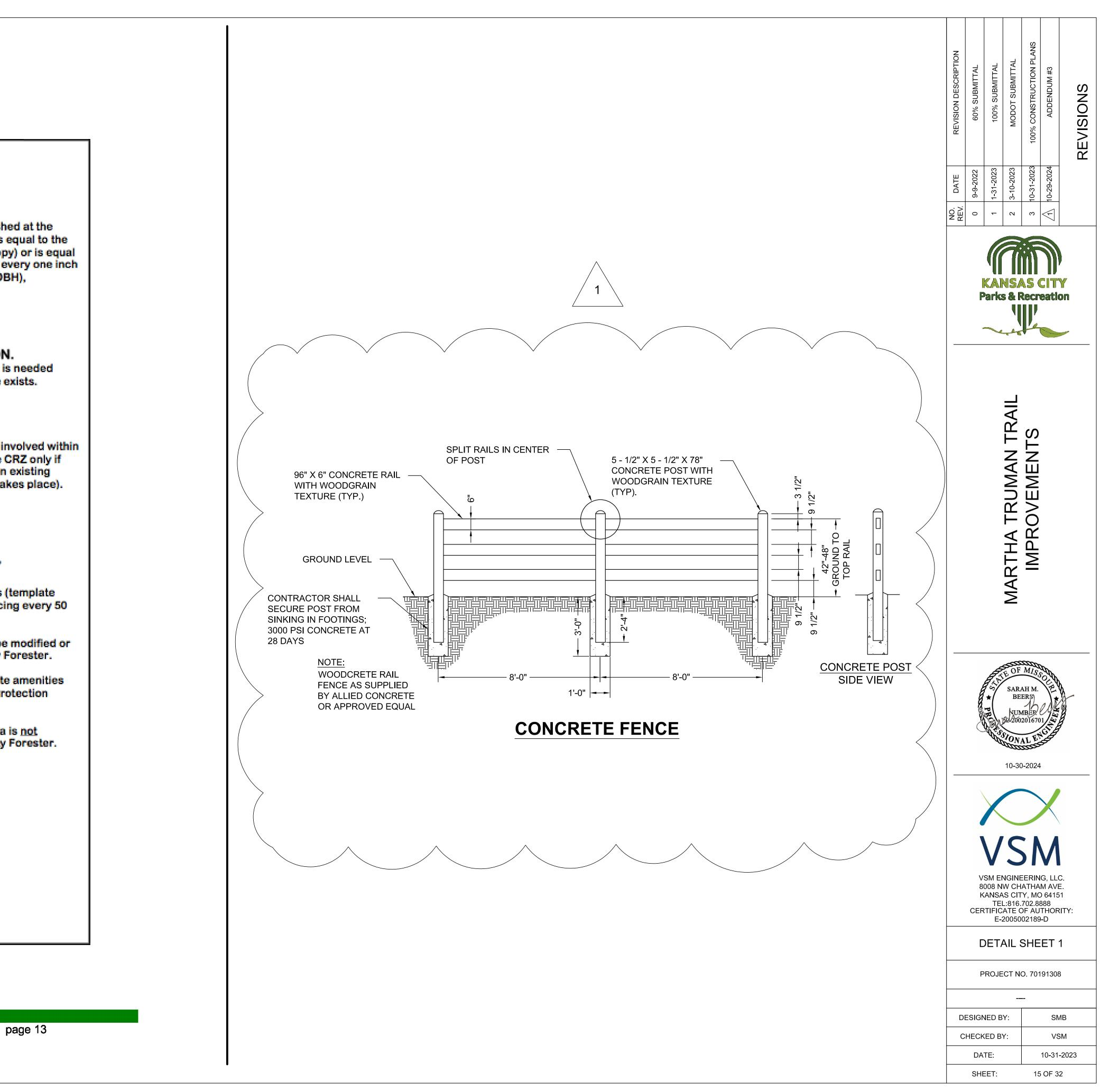
The Tree Protection Area shall not be modified or removed prior to consent of the City Forester.

Materials, debris, equipment, and site amenities shall not be stored within the Tree Protection Area.

Entrance to the Tree Protection Area is not permitted without consent of the City Forester.

Tree Protection Detail – Individual Tree NOT TO SCALE

Forestry Section, Street Tree Planting Requirements – November 2018



Bidder:





UNIT PRICES BID

Project Number: TAP 3301(519) City No. 70191308

Project Title: Blue River Martha Truman Connector Trail

Revised per Addendum #3

NOTE: IN THE EVENT OF DISCREPANCY, UNIT PRICE SHALL GOVERN.

| Item No. | Unit | Quantity | Item Description: | Unit Price | Extension |
|----------|------|----------|--|------------|-----------|
| 1 | LS | 1 | Mobilization | | |
| 2 | LS | 1 | Contractor Furnished Surveying | | |
| 3 | LS | 1 | Clearing, Grubbing, Demolition | | |
| 4 | CY | 630 | Excavation | | |
| 5 | CY | 1620 | Embankment | | |
| 6 | SY | 3538 | 6" Concrete Trail with WWF Reinforcement | | |
| 7 | SY | 3538 | 4" MoDOT Type 5 Aggregate Base | | |
| 8 | EA | 3 | Rock Ditch Check | | |
| 9 | LF | 3184 | Silt Fence | | |
| 10 | LF | 44 | 30" RCP Culvert Pipe | | |
| 11 | EA | 2 | Single 30" Culvert End Section | | |
| 12 | SY | 36 | KCMO Parks Standard 8" Commercial Drive | | |
| 13 | LF | 44 | Concrete Grout Backfill for Culvert | | |
| 14 | CY | 18 | Rip Rap | | |
| 15 | EA | 4 | Trail Mile Marker | | |
| 16 | SF | 8 | Other Permanent Signage | | |
| 17 | LS | 1 | Tree Protection | | |
| 18 | LF | 32 | Concrete Fencing at Trail Heads | | |
| 19 | AC | 0.58 | Seeding and Straw Mat | | |
| 20 | EA | 2 | Sign: Road Work Ahead (W-20-1) | | |
| 21 | EA | 2 | Sign: End Road Work (G-20-2) | | |
| 22 | EA | 2 | Sign: Flagger (W-20-7a) | | |
| 23 | EA | 2 | Flagger | | |
| 24 | EA | 2 | Bollard | | |
| 25 | SY | 4 | Asphalt Pavement Replacement and Repair | | |

Bidder:





UNIT PRICES BID

Project Number: TAP 3301(519) City No. 70191308

Project Title: Blue River Martha Truman Connector Trail

Revised per Addendum #3

NOTE: IN THE EVENT OF DISCREPANCY, UNIT PRICE SHALL GOVERN.

| Item No. | Unit | Quantity | Item Description: | Unit Price | Extension |
|---------------|------|----------|-------------------|------------|-----------|
| | | | | | |
| | | | | | |
| | | | | | |
| | | | | | |
| | | | | | |
| | | | | | |
| | | | | | |
| | | | | | |
| | | | | | |
| | | | | | |
| | | | | | |
| TOTAL PROJECT | | | | | |

Note: May be printed, for manual fill-in, or filled in on electronic excel spreadsheet version. This form is provided for the convenience of the bidder. This Spreadsheet contains no formulas created by its authors or editors. By use of this form, the Bidder waives all of bidders claims against City and further waives all defenses from a claim made by City that may arise from any clerical mistakes, mathematical mistakes or other mistakes resulting from the use of this Spreadsheet Form.

PROJECT 70191308