

June 19, 2024

To: Plan Holders for Improvements to the

Washington County Airport Mineral Point, Missouri MoDOT Project No. 24-060A-1 & 24-060A-2

Transmitted herewith is **Addendum No. 4** to the Issued for Bid Contract Documents, Specifications and Plans dated May 28, 2024, for Improvements to the Washington County Airport.

Schedule I: Runway 2/20 Reconstruction
Schedule II: Runway 2/20 Widening and Taxiway Reconstruction
Schedule III: Apron Reconstruction
Schedule IV: Runway Lighting Rehabilitation
Schedule V: Runway Guidance Signs
Bid Alternate No. 1: Full Depth Reclamation



Sincerely,

Woolpert, Inc.

Laura Koonce, P.E. Project Manager





ADDENDUM NO. 4
TO
CONTRACT DOCUMENTS, SPECIFICATIONS AND PLANS
FOR IMPROVEMENTS TO THE
WASHINGTON COUNTY AIRPORT
MINERAL POINT, MISSOURI
MODOT PROJECT NO. 24-060A-1 & 24-060A-2

To All Bidders: You are requested to make all changes and/or additions contained in this addendum to the Bidding Documents. Failure to acknowledge this Addendum in Proposal shall result in rejection of bid. Bidders are informed that the above referenced Contract Documents, Specifications and Plans are modified as follows as of June 19, 2024:

## 1. CONTRACT DOCUMENTS/SPECIFICATIONS

**Contract Documents**. Section 1, Notice to Bidders

Revision: Contract Work Items table on Section 1-10 has been updated

*Justification:* The quantities associated with the changes in this addendum have been updated and reflected in the contract document quantity table.

## Contract Documents. Proposal sheets

Revision: The proposal sheets for Schedules I - III and Bid Alternate No. 1 have been reissued

*Justification:* The proposal sheets for Schedules I - III and Bid Alternate No. 1 have been updated to reflect the quantity changes associated with the items in this addendum.

Specifications. P-152 Excavation, Subgrade, and Embankment

Revision: Information within the P-152 specification has been updated

*Justification:* The information specified within the P-152 technical specification has been updated to reflect the recommendations provided by the Geotechnical Report and to provide clarification on the density testing.

**Specifications**. P-156 Cement Treated Subgrade

Revision: Information within the P-156 specification has been updated

*Justification:* The information specified within the P-156 technical specification has been updated to reflect the recommendations provided by the Geotechnical Report and to provide clarification on the mix design to be done by the Contractor.

### 2. PLANS

## G003B - (5 of 150) General Notes

Revision: Quantities Note No. 7.2 has been updated

*Justification:* Cement Treated Subgrade and for Full Depth Reclamation were estimated at 8% application rate of cement at 95 LBS per Cubic Foot.

### G005A - (7 of 150) Summary of Approximate Quantities

**Revision:** The Summary of Approximate Quantities table has been updated

**Justification:** The summary of approximate quantities table has been updated for the quantity changes associated with this addendum.

## C220 - (59 of 150) Pavement Typical Sections

Revision: Full Depth Reclamation (Bid Alternate No. 1) typical section has been updated

*Justification:* The Full Depth Reclamation (FDR) typical pavement section has been updated to show 12 inches of FDR (P-207a) to reflect the recommendations provided by the Geotechnical Report.

Revision: Note has been added to the Full Depth Reclamation (Bid Alternate No. 1) typical section

*Justification:* A note has been added to the FDR typical section to clarify that the Contractor is to provide a mix design prior to production that shall meet a minimum CBR value of 30, as approved by the RPR.

**Revision:** The Typical Pavement Sections have been updated

**Justification:** The typical pavement sections have been updated to provide a clearer visualization of the underdrain location in relation to the pavement section overbuild and to reflect the line items shown in the summary of approximate quantities table.

# C221 - (60 of 150) Pavement Typical Sections

Revision: The Typical Pavement Sections have been updated

**Justification:** The typical pavement sections have been updated to provide a clearer visualization of the underdrain location in relation to the pavement section overbuild and to reflect the line items shown in the summary of approximate quantities table.

## C551 - (100 of 150) Underdrain Details

Revision: The Underdrain Trench Section (Adjacent to Pavement) Detail has been updated

**Justification:** The underdrain detail was updated to provide a clearer visualization of the underdrain location in relation to the pavement section overbuild.

Revision: The Underdrain Trench Section (Across Pavement) Detail has been updated

*Justification:* The underdrain detail was updated to reflect the line items shown in the summary of approximate quantities table.

The final questions will be accepted until 4:00 p.m. (CT) Thursday, June 20, 2024.

\*\* END OF ADDENDUM NO. 4 \*

P-101e	Remove Existing 36-Inch Reinforced Concrete Pipe, Flared End Section (FES)	EA	1	0	0	0	0	1
P-101f	Remove Existing Barbed Wire Fence, Complete	LF	210	0	0	0	0	210
P-101g	Remove Aircraft Tie-Down Anchors, Complete	EA	0	0	27	0	0	0
P-151a	Tree Removal	AC	2	0	0	0	0	2
P-152a	Unclassified Excavation	CY	9,200	16,400	5,500	0	0	9,200
P-154a	Subbase Course	CY	4,540	1,460	2,420	0	0	0
P-154b	Separation Geotextile	SY	27,200	8,740	14,470	0	0	0
P-156a	Cement Treated Subgrade	SY	27,200	8,740	14,470	0	0	0
P-156b	Cement	TON	960	320	520	0	0	0
P-207a	Asphalt Pavement Full Depth Reclamation (FDR), Trimming, & Grading	SY	0	0	0	0	0	27,210
P-207b	Cement	TON	0	0	0	0	0	960
P-207c	Emulsified Asphalt	TON	0	0	0	0	0	330
P-208a	Aggregate Base Course	CY	<b>4,6</b> 70	1,500	2,490	0	0	0
P-401a	Asphalt Paving Course	TON	6,820	1,960	3,590	0	0	6,820
P-602a	Emulsified Asphalt Prime Coat	GAL	0	0	0	0	0	8,160
P-603a	Emulsified Asphalt Tack Coat	GAL	4,200	1,210	2,220	0	0	4,200
P-620a	Temporary Pavement Marking	SF	19,560	3,970	1,170	0	0	19,560
P-620b	Permanent Pavement Marking, White	SF	19,130	3,630	0	0	0	19,130
P-620c	Permanent Pavement Marking, Yellow	SF	440	340	1,170	0	0	440
P-620d	Permanent Pavement Marking, Black	SF	0	700	0	0	0	0
P-640a	Install Aircraft Tie-Down Anchor	EA	0	0	27	0	0	0
F-160a	Install Class B Fence (3-Strand Barb Wire, Wood Posts with Metal Line Posts)	LF	220	0	0	0	0	220
D-701a	Install 12-Inch Reinforced Concrete Pipe, Class V	LF	80	0	0	0	0	80
D-701b	Install 24-Inch Reinforced Concrete Pipe, Class V	LF	0	0	129	0	0	0
D-701c	Install 36-Inch Reinforced Concrete Pipe, Class V	LF	33	0	0	0	0	33
D-701d	Install 12-Inch Reinforced Concrete Pipe, Flared End Section (FES)	EA	2	0	0	0	0	2
D-701e	Install 24-Inch Reinforced Concrete Pipe, Flared End Section (FES)	EA	0	0	2	0	0	0
D-701f	Install 36-Inch Reinforced Concrete Pipe, Flared End Section (FES)	EA	1	0	0	0	0	1
D-705a	Install 6-Inch Perforated Polyethylene Pipe	LF	0	8,610	1,520	0	0	0
D-705b	Install 6-Inch Non-Perforated Polyethylene Pipe	LF	0	970	270	0	0	0
D-751a	Install 6-Inch Underdrain Cleanout	EA	0	27	13	0	0	0
D-751b	Install Inspection Pit	EA	0	18	9	0	0	0
D-751c	Install Aircraft Rated Inlet	EA	0	2	0	0	0	0
D-754a	Construct 4-Foot Concrete Drain Pan, Complete	LF	290	0	0	0	0	290
T-901a	Seeding with Hydromulch	AC	17	0	2	0	0	17

			SCHEDULE I				
Item No.	Description			Units	Estimated Quantity	Unit Price	Total
C-100a	Contractor Quality Control Program (CQCP)	at the unit price of:and	cents.	LS	1	\$	\$
C-102a	Erosion Control	at the unit price of:and	dollars	LS	1	\$	\$
C-105a	Mobilization	at the unit price of:and	dollars cents.	LS	1	\$	\$
P-101a	Asphalt Pavement Removal, Full Depth	at the unit price of:and	dollars cents.	SY	27,370	\$	\$
P-101e	Remove Existing 36-Inch Reinforced Concrete Pipe, Flared End Section (FES)	at the unit price of:and		EA	1	\$	\$
P-101f	Remove Existing Barbed Wire Fence, Complete	at the unit price of:and	dollars	LF	210	\$	\$
P-151a	Tree Removal	at the unit price of:	dollars cents.	AC	2	\$	\$
P-152a	Unclassified Excavation	at the unit price of:and	dollars	CY	9,200	\$	\$
P-154a	Subbase Course	at the unit price of:and		CY	4,540	\$	\$
P-154b	Separation Geotextile	at the unit price of:and	dollars cents.	SY	27,200	\$	\$
P-156a	Cement Treated Subgrade	at the unit price of:and	dollars	SY	27,200	\$	\$
P-156b	Cement	at the unit price of:	dollars cents.	TON	960	\$	\$
P-208a	Aggregate Base Course	at the unit price of:and		CY	4,670	\$	\$
P-401a	Asphalt Paving Course	at the unit price of:and	dollars	TON	6,820	\$	\$
P-603a	Emulsified Asphalt Tack Coat	at the unit price of:and	dollars	GAL	4,200	\$	\$
P-620a	Temporary Pavement Marking	at the unit price of:and	dollars	SF	19,560	\$	\$
P-620b	Permanent Pavement Marking, White	at the unit price of:	dollars	SF	19,130	\$	\$
P-620c	Permanent Pavement Marking, Yellow	andat the unit price of:and	dollars cents.	SF	440	\$	\$
F-160a	Install Class B Fence (3-Strand Barb Wire, Wood Posts with Metal Line Posts)	at the unit price of:and	dollars	LF	220	\$	\$
D-701a	Install 12-Inch Reinforced Concrete Pipe, Class V	at the unit price of:and	dollars	LF	80	\$	\$
D-701c	Install 36-Inch Reinforced Concrete Pipe, Class V	at the unit price of:and	dollars	LF	33	\$	\$

			SCHEDULE I					
Item No.	Description				Units	Estimated Quantity	Unit Price	Total
D-701d	Install 12-Inch Reinforced Concrete Pipe, Flared End Section (FES)	at the unit price of:and		_ dollars	EA	2	\$	\$
D-701f	Install 36-Inch Reinforced Concrete Pipe, Flared End Section (FES)	at the unit price of:and		_ dollars	EA	1	\$	\$
D-754a	Construct 4-Foot Concrete Drain Pan, Complete	at the unit price of:and		_ dollars	LF	290	\$	\$
T-901a	Seeding with Hydromulch	at the unit price of:and		_ dollars	AC	17	\$	\$
T-901b	Seeding Under Erosion Control Blanket	at the unit price of:and		_ dollars	AC	4	\$	\$
T-901c	Erosion Control Blanket	at the unit price of:and		_ dollars	SY	17,870	\$	\$

		9	SCHEDULE II				
Item No.	Description			Units	Estimated Quantity	Unit Price	Total
C-100a	Contractor Quality Control Program (CQCP)	at the unit price of:and		LS	1	\$	\$
C-102a	Erosion Control	at the unit price of:and	dollars	LS	1	\$	\$
C-105a	Mobilization	at the unit price of:and	dollars	LS	1	\$	\$
P-101a	Asphalt Pavement Removal, Full Depth	at the unit price of:and	dollars cents.	SY	1,630	\$	\$
P-152a	Unclassified Excavation	at the unit price of:and	dollars cents.	CY	16,400	\$	\$
P-154a	Subbase Course	at the unit price of:and	dollars cents.	CY	1,460	\$	\$
P-154b	Separation Geotextile	at the unit price of:and	dollars cents.	SY	8,740	\$	\$
P-156a	Cement Treated Subgrade	at the unit price of:and	dollars cents.	SY	8,740	\$	\$
P-156b	Cement	at the unit price of:and	dollars cents.	TON	320	\$	\$
P-208a	Aggregate Base Course	at the unit price of:and		CY	1,500	\$	\$
P-401a	Asphalt Paving Course	at the unit price of:and	dollars	TON	1,960	\$	\$
P-603a	Emulsified Asphalt Tack Coat	at the unit price of:and		GAL	1,210	\$	\$
P-620a	Temporary Pavement Marking	at the unit price of:and		SF	3,970	\$	\$
P-620b	Permanent Pavement Marking, White	at the unit price of:and	dollars	SF	3,630	\$	\$
P-620c	Permanent Pavement Marking, Yellow	at the unit price of:and	dollars cents.	SF	340	\$	\$
P-620d	Permanent Pavement Marking, Black	at the unit price of:and	dollars cents.	SF	700	\$	\$
D-705a	Install 6-Inch Perforated Polyethylene Pipe	at the unit price of:and	dollars cents.	LF	8,610	\$	\$
D-705b	Install 6-Inch Non-Perforated Polyethylene Pipe	at the unit price of:and	dollars cents.	LF	970	\$	\$
D-751a	Install 6-Inch Underdrain Cleanout	at the unit price of:and		EA	27	\$	\$
D-751b	Install Inspection Pit	at the unit price of:and	dollars	EA	18	\$	\$
D-751c	Install Aircraft Rated Inlet	at the unit price of:and	dollars	EA	2	\$	\$

	SCHEDULE II											
Item No.	Description		Units	Estimated Quantity	Unit Price	Total						
L-125a	Remove Runway Edge Light and Base, Complete	at the unit price of: dollars and cents.	EA	42	\$	\$						
L-125b	Remove Runway Threshold Light and Base, Complete	at the unit price of: dollars and cents.	EA	16	\$	\$						
L-125c	Remove Taxiway Edge Light and Base, Complete	at the unit price of:dollars andcents.	EA	4	\$	\$						

SCHEDULE II TOTAL	\$
-------------------	----

		SCHEDULE III	<b>,</b>			
Item No.	Description		Units	Estimated Quantity	Unit Price	Total
C-100a	Contractor Quality Control Program (CQCP)	at the unit price of: dollars and cents.	LS	1	\$	\$
C-102a	Erosion Control	at the unit price of: dollars and cents.	LS	1	\$	\$
C-105a	Mobilization	at the unit price of: dollars	LS	1	\$	\$
P-101a	Asphalt Pavement Removal, Full Depth	and cents.  at the unit price of: dollars and cents.	SY	11,550	\$	\$
P-101b	Asphalt Pavement Removal, Partial Depth	at the unit price of: dollars	SY	60	\$	\$
P-101c	Concrete Pavement & Building Foundation Removal, Full Depth	and cents.  at the unit price of: dollars and cents.	SY	500	\$	\$
P-101d	Remove Existing 24-Inch Reinforced Concrete Pipe and Flared End Sections	and cents.  at the unit price of: dollars and cents.	LF	132	\$	\$
P-101g	Remove Aircraft Tie-Down Anchors, Complete	at the unit price of: dollars and cents.	EA	27	\$	\$
P-152a	Unclassified Excavation	at the unit price of: dollars and cents.	СУ	5,500	\$	\$
P-154a	Subbase Course	at the unit price of: dollars and cents.	CY	2,420	\$	\$
P-154b	Separation Geotextile	at the unit price of: dollars and cents.	SY	14,470	\$	\$
P-156a	Cement Treated Subgrade	at the unit price of: dollars and cents.	SY	14,470	\$	\$
P-156b	Cement	at the unit price of: dollars and cents.	TON	520	\$	\$
P-208a	Aggregate Base Course	at the unit price of: dollars	CY	2,490	\$	\$
P-401a	Asphalt Paving Course	andcents.  at the unit price of:dollars andcents.	TON	3,590	\$	\$
P-603a	Emulsified Asphalt Tack Coat	at the unit price of: dollars and cents.	GAL	2,220	\$	\$
P-620a	Temporary Pavement Marking	at the unit price of: dollars and cents.	SF	1,170	\$	\$
P-620c	Permanent Pavement Marking, Yellow	at the unit price of: dollars and cents.	SF	1,170	\$	\$
P-640a	Install Aircraft Tie-Down Anchor	at the unit price of: dollars and cents.	EA	27	\$	\$
D-701b	Install 24-Inch Reinforced Concrete Pipe, Class V	at the unit price of: dollars and cents.	LF	129	\$	\$

			SCHEDULE III					
Item No.	Description				Units	Estimated Quantity	Unit Price	Total
D-701e	Install 24-Inch Reinforced Concrete Pipe, Flared End Section (FES)	at the unit price of:and		llars	EA	2	\$	\$
D-705a	Install 6-Inch Perforated Polyethylene Pipe	at the unit price of:and		llars	LF	1,520	\$	\$
D-705b	Install 6-Inch Non-Perforated Polyethylene Pipe	at the unit price of:and		llars	LF	270	\$	\$
D-751a	Install 6-Inch Underdrain Cleanout	at the unit price of:and		llars	EA	13	\$	\$
D-751b	Install Inspection Pit	at the unit price of:and		llars	EA	9	\$	\$
T-901a	Seeding with Hydromulch	at the unit price of:and		llars	AC	2	\$	\$
L-125c	Remove Taxiway Edge Light and Base, Complete	at the unit price of:and		llars	EA	21	\$	\$

SCHEDULE III TOTAL	<b>4</b> \$
--------------------	-------------

		BID A	ALTERNATE NO. 1				
Item No.	Description			Units	Estimated Quantity	Unit Price	Total
C-100a	Contractor Quality Control Program (CQCP)	at the unit price of:and	cents.	LS	1	\$	\$
C-102a	Erosion Control	at the unit price of:	dollars cents.	LS	1	\$	\$
C-105a	Mobilization	at the unit price of:and	dollars	LS	1	\$	\$
P-101a	Asphalt Pavement Removal, Full Depth	at the unit price of:and	dollars	SY	27,370	\$	\$
P-101e	Remove Existing 36-Inch Reinforced Concrete Pipe, Flared End Section (FES)	at the unit price of:and	dollars cents.	EA	1	\$	\$
P-101f	Remove Existing Barbed Wire Fence, Complete	at the unit price of:and		LF	210	\$	\$
P-151a	Tree Removal	at the unit price of:and	dollars cents.	AC	2	\$	\$
P-152a	Unclassified Excavation	at the unit price of:and	dollars	CY	9,200	\$	\$
P-207a	Asphalt Pavement Full Depth Reclamation (FDR), Trimming, & Grading	at the unit price of:and	dollars	SY	27,210	\$	\$
P-207b	Cement	at the unit price of:and	dollars cents.	TON	960	\$	\$
P-207c	Emulsified Asphalt	at the unit price of:and	dollars	TON	330	\$	\$
P-401a	Asphalt Paving Course	at the unit price of:and	dollars	TON	6,820	\$	\$
P-602a	Emulsified Asphalt Prime Coat	at the unit price of:and	dollars cents.	GAL	8,160	\$	\$
P-603a	Emulsified Asphalt Tack Coat	at the unit price of:and		GAL	4,200	\$	\$
P-620a	Temporary Pavement Marking	at the unit price of:and	dollars cents.	SF	19,560	\$	\$
P-620b	Permanent Pavement Marking, White	at the unit price of:and	dollars cents.	SF	19,130	\$	\$
P-620c	Permanent Pavement Marking, Yellow	at the unit price of:	dollars cents.	SF	440	\$	\$
F-160a	Install Class B Fence (3-Strand Barb Wire, Wood Posts with Metal Line Posts)	at the unit price of:and	dollars	LF	220	\$	\$
D-701a	Install 12-Inch Reinforced Concrete Pipe, Class V	at the unit price of:and		LF	80	\$	\$

		BID ALTERNATE NO. 1				
Item No.	Description		Units	Estimated Quantity	Unit Price	Total
D-701c	=	at the unit price of: dollars and cents.	LF	33	\$	\$
D-701d	-	at the unit price of: dollars and cents.	EA	2	\$	\$
D-701f	Install 36-Inch Reinforced Concrete Pipe,	at the unit price of: dollars and cents.	EA	1	\$	\$
D-754a	Construct 4-Foot Concrete Drain Pan, Complete	at the unit price of: dollars and cents.	LF	290	\$	\$
T-901a	Seeding with Hydromulch	at the unit price of: dollars and cents.	AC	17	\$	\$
T-901b	Seeding Under Erosion Control Blanket	at the unit price of: dollars and cents.	AC	4	\$	\$
T-901c	Erosion Control Blanket	at the unit price of: dollars and cents.	SY	17,870	\$	\$

by the RPR. The Contractor shall use the same equipment, materials, and construction methods for the remainder of construction, unless adjustments made by the Contractor are approved in advance by the RPR.

207208209

206

**152-2.8 FORMATION OF EMBANKMENTS.** The material shall be constructed in lifts as established in the control strip, but not less than 6 inches (150 mm) nor more than 12 inches (300 mm) of compacted thickness.

211212213

214

215

210

When more than one lift is required to establish the layer thickness shown on the plans, the construction procedure described here shall apply to each lift. No lift shall be covered by subsequent lifts until tests verify that compaction requirements have been met. The Contractor shall rework, re-compact and retest any material placed which does not meet the specifications.

216217218

The lifts shall be placed, to produce a soil structure as shown on the typical cross-section or as directed by the RPR. Materials such as brush, hedge, roots, stumps, grass and other organic matter, shall not be incorporated or buried in the embankment.

220221222

223

224

225

219

Earthwork operations shall be suspended at any time when satisfactory results cannot be obtained due to rain, freezing, or other unsatisfactory weather conditions in the field. Frozen material shall not be placed in the embankment nor shall embankment be placed upon frozen material. Material shall not be placed on surfaces that are muddy, frozen, or contain frost. The Contractor shall drag, blade, or slope the embankment to provide surface drainage at all times.

226227228

229230

The material in each lift shall be within  $\pm 3\%$  of optimum moisture content before rolling to obtain the prescribed compaction. The material shall be moistened or aerated as necessary to achieve a uniform moisture content throughout the lift. Natural drying may be accelerated by blending in dry material or manipulation alone to increase the rate of evaporation.

231232233

The Contractor shall make the necessary corrections and adjustments in methods, materials or moisture content to achieve the specified embankment density.

234235236

The RPR will take samples of excavated materials which will be used in embankment for testing and develop a Moisture-Density Relations of Soils Report (Proctor) in accordance with ASTM D698. A new Proctor shall be developed for each soil type based on visual classification.

238239240

237

Density tests will be taken by the RPR for every 1,000 square yards of compacted embankment for each lift which is required to be compacted on other appropriate frequencies as determined by the RPR.

241242243

If the material has greater than 30% retained on the 3/4-inch (19.0 mm) sieve, follow AASHTO T-180 Annex Correction of maximum dry density and optimum moisture for oversized particles.

244245246

247

248

249

250

Rolling operations shall be continued until the embankment is compacted to not less than 100% of maximum density for non-cohesive soils, and 95% of maximum density for cohesive soils as determined by ASTM D698. Under all areas to be paved, the embankments shall be compacted to a depth of 12-inches and to a density of not less than 95% for cohesive soils and 100% for non-cohesive soils percent of the maximum density as determined by ASTM D698. As used in this specification, "non-cohesive" shall mean those soils having a plasticity index (PI) of less than 3 as determined by ASTM D4318.

251252253

On all areas outside of the pavement areas, no compaction will be required on the top 4 inches (100 mm) which shall be prepared for a seedbed in accordance with Item T-901.

254255

<u>12/21/2018</u> AC 150/5370-10H

The material to be compacted shall be within ±3% of optimum moisture content before being rolled to obtain the prescribed compaction (except for expansive soils). When the material has greater than 30 percent retained on the <sup>3</sup>/<sub>4</sub> inch (19.0 mm) sieve, follow the methods in ASTM D698 **or** procedures in AASHTO T180 Annex for correction of maximum dry density and optimum moisture for oversized particles. Tests for moisture content and compaction will be taken at a minimum of 1000 S.Y. of subgrade. All quality assurance testing shall be done by the RPR..

The in-place field density shall be determined in accordance with ASTM D1556 or ASTM D6938 using Procedure A, the direct transmission method, and ASTM D6938 shall be used to determine the moisture content of the material. The machine shall be calibrated in accordance with ASTM D6938 within 12 months prior to its use on this contract. The gage shall be field standardized daily.

Maximum density refers to maximum dry density at optimum moisture content unless otherwise specified.

If the specified density is not attained, the entire lot shall be reworked and/or re-compacted and additional random tests made. This procedure shall be followed until the specified density is reached.

All cut-and-fill slopes shall be uniformly dressed to the slope, cross-section, and alignment shown on the plans or as directed by the RPR and the finished subgrade shall be maintained.

**152-2.11 FINISHING AND PROTECTION OF SUBGRADE.** Finishing and protection of the subgrade is incidental to this item. Grading and compacting of the subgrade shall be performed so that it will drain readily. All low areas, holes or depressions in the subgrade shall be brought to grade. Scarifying, blading, rolling and other methods shall be performed to provide a thoroughly compacted subgrade shaped to the lines and grades shown on the plans. All ruts or rough places that develop in the completed subgrade shall be graded, re-compacted, and retested. The Contractor shall protect the subgrade from damage and limit hauling over the finished subgrade to only traffic essential for construction purposes.

The Contractor shall maintain the completed course in satisfactory condition throughout placement of subsequent layers. No subbase, base, or surface course shall be placed on the subgrade until the subgrade has been accepted by the RPR.

**152-2.12 HAUL.** All hauling will be considered a necessary and incidental part of the work. The Contractor shall include the cost in the contract unit price for the pay of items of work involved. No payment will be made separately or directly for hauling on any part of the work.

The Contractor's equipment shall not cause damage to any excavated surface, compacted lift or to the subgrade as a result of hauling operations. Any damage caused as a result of the Contractor's hauling operations shall be repaired at the Contractor's expense.

The Contractor shall be responsible for providing, maintaining and removing any haul roads or routes within or outside of the work area, and shall return the affected areas to their former condition, unless otherwise authorized in writing by the Owner. No separate payment will be made for any work or materials associated with providing, maintaining and removing haul roads or routes.

**152-2.13 SURFACE TOLERANCEs.** In those areas on which a subbase or base course is to be placed, the surface shall be tested for smoothness and accuracy of grade and crown. Any portion lacking the required smoothness or failing in accuracy of grade or crown shall be scarified to a depth of at least 3 inches (75 mm), reshaped and re-compacted to grade until the required smoothness and accuracy are obtained and approved by the RPR. The Contractor shall perform all final smoothness and grade checks in the presence of the RPR. Any deviation in surface tolerances shall be corrected by the Contractor at the Contractor's expense.

# ITEM P-156 CEMENT TREATED SUBGRADE

### 2 **DESCRIPTION**

1

- 3 156-1.1 This item shall consist of constructing one or more courses of a mixture of soil, stabilizer, and water in
- 4 accordance with this specification, and in conformity with the lines, grades, thickness, and typical cross-sections
- 5 shown on the plans.

#### 6 **MATERIALS**

- 7 **156-2.1 CEMENT.** Cement shall conform to the requirements of ASTM C150, Type I, IA, II, or IIA or ASTM
- 8 C595, Type IS, IL, IP, or IS(A).
- 9 **156-2.2 WATER.** Water used in mixing or curing shall be from potable water sources. Other sources shall be
- tested in accordance with ASTM C1602 prior to use.
- 11 **156-2.3 SOIL.** The soil for this work shall consist of on-site materials free of roots, sod, weeds, and stones
- larger than 2-1/2 inches and have a sulfate content of less than 0.3%.

### 13 **COMPOSITION**

- 14 156-3.1 SOIL-CEMENT MIXTURE. Cement shall be added at an application rate of 4-8 percent for soils.
- 15 (Contractor shall provide a mix design prior to production for RPR approval.
- 16 Prior to field production of the control strip the Contractor shall collect representative samples of the in-place
- 17 subgrade material to be stabilized. These materials shall be mixed at 4-percent, 6-percent, and 8-percent of
- 18 cement, in accordance with ASTM D558 Moisture-Density Relations of Soil-Cement Mixtures and molded in
- 19 accordance with ASTM D1883 Standard Test Method for California Bearing Ratio. The compacted samples
- 20 shall be allowed to cure for 7-days in a moist room or suitable covered container capable of maintaining 70 +/-
- 21 > 3 °F and a relative humidity of 100%. Following the 7-day curing period Laboratory CBR testing shall be
- 22 performed in accordance with ASTM D1883. The Engineer may adjust the required application rate based on
- performed in accordance with 151 in 151605. The Engineer may adjust the required application rate based
- 23 these results, however an application rate of less than 4% will not be permitted.

24

25

27

- **156-3.2 TOLERANCES.** At final compaction, the cement and water content for each course of subgrade
- 26 treatment shall conform to the following tolerances:

## Tolerances

Material/Properties	Target	Tolerance	Specifications
Cement	Based on Mix Design	0 to +1%	% Total Dry Materials
Moisture Content	Optimum +2%	0 to +1%	ASTM D558

### 28 **WEATHER LIMITATIONS**

- 29 **156-4.1 WEATHER LIMITATIONS.** Do not construct subgrade when weather conditions detrimentally
- 30 affect the quality of the materials. Do not apply cement unless the air temperature is at least 40°F (4°C) and
- 31 rising. Do not apply cement to soils that are frozen or contain frost. Do not apply cement when conditions are

- 32 too windy to allow even distribution of the cement to the subgrade. If the air temperature falls below 35°F
- 33 (2°C), protect completed treated areas against freezing. Remove and replace any damaged portion of the
- 34 completed treated area with new material in accordance with this specification.

## 35 **EQUIPMENT**

39

- 36 **156-5.1 EQUIPMENT.** All equipment necessary to grade, scarify, spread, mix and compact the material shall
- 37 be provided. The Resident Project Representative (RPR) must approve the Contractor's proposed equipment
- 38 prior to the start of the treatment.

#### CONSTRUCTION METHODS

- 40 **156-6.1 GENERAL.** This specification is to construct a subgrade consisting of a uniform cement mixture
- 41 which shall be free from loose or segregated areas. The subgrade shall be of uniform density and moisture
- 42 content, well mixed for its full depth and have a smooth surface suitable for placing subsequent courses. The
- 43 Contractor shall be responsible for meeting the above requirements.
- 44 Prior to any treatment, the subgrade shall be constructed as specified in Item P-152, Excavation, Subgrade and
- 45 Embankment, and shaped to conform to the typical sections, lines, and grades as shown on the plans.
- 46 The mixing machine must give visible indication at all times that it is cutting, pulverizing and mixing the material
- 47 uniformly to the proper depth over the full width of the cut.
- 48 156-6.2 APPLICATION. Cement shall be uniformly spread only over an area where the initial mixing
- 49 operations and compaction can be completed during the same workday. The cement shall not be applied when
- 50 wind conditions are detrimental to proper application. A motor grader shall not be used to spread the lime.
- 51 Adequate moisture shall be added to the cement/soil mixture to maintain the proper moisture content.
- 52 Materials shall be handled, stored, and applied in accordance with all federal, state, and local requirements.
- 53 **156-6.3 MIXING PROCEDURE.** The full depth of the treated subgrade shall be mixed with equipment as
- 54 approved by the RPR. Cement shall not be left exposed for more than one (1) hour after distribution. Mixing
- and pulverization shall continue until the soil cement mixture contains no clods greater than 1-1/2 inches in
- size. Final moisture content of the mix shall be determined by the Contractor immediately prior to compaction
- 57 in accordance with ASTM D2216 or ASTM D4959.
- 58 **156-6.4 CONTROL STRIP.** The first half-day of construction shall be considered the control strip. The
- 59 Contractor shall demonstrate, in the presence of the RPR, that the materials, equipment, and construction
- 60 processes meet the requirements of the specification. The sequence and manner of rolling necessary to obtain
- specified density requirements shall be determined. Control strips that do not meet specification requirements
- shall be reworked, re-compacted, or removed and replaced at the Contractor's expense. Full operations shall
- 63 not continue until the control strip has been accepted by the RPR. Upon acceptance of the control strip by the
- 64 RPR, the Contractor shall use the same equipment, materials, and construction methods for the remainder of
- 65 construction, unless adjustments made by the Contractor are approved in advance by the RPR.
- 66 **156-6.5 TREAMENT APPLICATION AND DEPTH CHECKS.** The amount of cement applied shall be
- 67 monitored by the Contractor to assure that no less than the amount of cement required by the mix design is
- 68 applied. The depth of stabilization shall be measured by the Contractor no less than 2 tests per day of material
- 69 placed; test shall be witnessed by the RPR. Measurements shall be made in test holes excavated to show the full
- 70 depth of mixing.
- 71 **156-6.6 COMPACTION.** The moisture content shall be within the tolerance as specified in paragraph 156-
- 72 3.2. The field density of the compacted mixture shall be at least 95% of the maximum density as specified in
- paragraph 156-6.10. Compaction of the soil/cement mixture shall begin within 30 minutes after mixing the
- 74 cement into the subgrade. All compaction operations shall be completed within 2 hours from the start of
- 75 mixing.

76 Perform in-place density test immediately after completion of compaction to determine degree of compaction.

- 77 If the material fails to meet the density requirements, compaction shall continue or the material shall be
- 78 removed and replaced. Maximum density refers to maximum dry density at optimum moisture content unless
- 79 otherwise specified.
- 80 **156-6.7 FINISHING AND CURING.** After the final lift or course of treated subgrade has been compacted,
- 81 it shall be brought to the required lines and grades in accordance with the typical sections. Finished portions
- 82 of treated subgrade shall be protected to prevent equipment from marring, permanently deforming, or
- 83 damaging completed work.
- Not later than 24 hours after completion of final finishing, the surface shall be cured by application of an curing
- compound or other moisture retention methods as approved by the RPR.
- 86 Sufficient protection from freezing shall be provided for at least 7 days after its construction or as approved by
- 87 the RPR.
- 88 **156-6.8 MAINTENANCE**. The Contractor shall maintain the entire treated subgrade in good condition from
- 89 the start of work until all the work has been completed, cured, and accepted by the RPR. When material has
- 90 been exposed to excessive rain, snow, or freeze-thaw conditions, prior to placement of additional material, the
- 91 Contractor shall verify that materials still meets all specification requirements. The cost shall be incidental to
- 92 this item.

99

100

101

102103

104

105

106 107

108

109

110111

112

113

114

115

116

117

118

119

120

- 93 **156-6.9 SURFACE TOLERANCE.** In those areas on which a subbase or base course is to be placed, the
- 94 surface shall be tested for smoothness and accuracy of grade and crown. Any portion lacking the required
- 95 smoothness or failing in accuracy of grade or crown shall be scarified to a depth of at least 3 inches, reshaped
- and re-compacted to grade until the required smoothness and accuracy are obtained and approved by the RPR.
- 97 The Contractor shall perform all final smoothness and grade checks in the presence of the RPR. Any deviation
- 98 in surface tolerances shall be corrected by the Contractor at the Contractor's expense.
  - **a. Smoothness.** The finished surface shall not vary more than +/- ½ inch when tested with a 12-foot straightedge applied parallel with and at right angles to the centerline. The straightedge shall be moved continuously forward at half the length of the 12-foot straightedge for the full length of each line on a 50-foot grid.
  - **b. Grade.** The grade and crown shall be measured on a 50-foot grid and shall be within  $\pm -0.05$  feet of the specified grade.
  - **156-6.10 ACCEPTANCE SAMPLING AND TESTING.** Cement treated subgrade shall be accepted for density and thickness on an area basis. Testing frequency shall be a minimum of one (1) compaction and thickness test per 1,000 square yards of stabilized subgrade, but not less than four (4) tests per day of production. Sampling locations will be determined on a random basis per ASTM D3665.
    - **a. Density.** All testing shall be done by the RPR.
      - The field density of the compacted mixture shall be at least 95% of the maximum density as determined by ASTM D558. The in-place field density shall be determined in accordance with ASTM D1556 or ASTM D6938, Procedure A, direct transmission method. The in-place moisture content shall be determined in accordance with ASTM D2216. If the material fails to meet the density requirements, compaction shall continue, or the material shall be removed and replaced. Maximum density refers to maximum dry density at optimum moisture content unless otherwise specified.
    - **b.** Thickness. The thickness of the stabilized subgrade shall be within +0 and -1/2 inch of the specified thickness as determined by depth tests taken by the Contractor in the presence of the RPR for each sublot. Where the thickness is deficient by more than 1/2-inch, the material shall be removed to full depth and replaced, at Contractor's expense.

### METHOD OF MEASUREMENT

122 **156-7.1** The amount of cement treated subgrade shall be based on the number of square yards complete and

123 accepted.

121

- The amount of cement used is based upon an application rate as specified in paragraph 156-3.1. The amount
- of cement shall be paid by the number of tons of cement used in the completed and accepted work.

### 126 BASIS OF PAYMENT

- 127 **156-8.1** Payment for cement treated subgrade placement shall be made at the contract unit price per square yard
- for the cement treated subgrade for the thickness specified. The price shall be full compensation for all
- preparation, delivering, placing and mixing these materials, establishing surface tolerances as specified in P-156-
- 6.9 and all labor, equipment, tools and incidentals necessary to complete this item.
- Payment for cement shall be made at the contract unit price per ton for the cement. The price shall be full
- 132 compensation for all preparation, delivering, placing and mixing these materials, and all labor, equipment, tools
- and incidentals, including but not limited to materials for curing and their application, necessary to complete
- this item.
- 135 Payment will be made under:

136	Item P 156A	Cement Treated Subgrade – per square yard

137 Item P-156B Cement - per ton

138139

#### REFERENCES

The publications listed below form a part of this specification to the extent referenced. The publications are

referred to within the text by the basic designation only.

### 142 <u>ASTM International (ASTM)</u>

143	ASTM C150	Standard Specification for Portland Cement
144	ASTM C595	Standard Specification for Blended Hydraulic Cements
145 146	ASTM C1602	Standard Specification for Mixing Water Used in the Production of Hydraulic Cement Concrete
147 148	ASTM D558	Standard Test Methods for Moisture-Density (Unit Weight) Relations of Soil-Cement Mixtures
149 150	ASTM D1556	Standard Test Method for Density and Unit Weight of Soil in Place by the Sand-Cone Method
151 152	ASTM D1557	Standard Test Methods for Laboratory Compaction Characteristics of Soil Using Modified Effort (56,000 ft-lbf/ft³ (2,700 kN-m/m³))
153 154	ASTM D1663	Standard Test Methods for Compressive Strength of Molded Soil-Cement Cylinders
155 156	ASTM D2216	Test Methods for Laboratory Determination of Water (Moisture) Soil and Rock by Mass
157 158	ASTM D2487	Standard Practice for Classification of Soils for Engineering Purposes (Unified Soil Classification System)
159 160	ASTM D4318	Standard Test Methods for Liquid Limit, Plastic Limit and Plasticity Index of Soils

<u>12/21/2018</u> AC 150/5370-10H

161 162	ASTM D4959	Standard Test Method for Determination of Water Content of Soil by Direct Heating
163 164	ASTM D6938	Standard Test Methods for In-Place Density and Water Content of Soil and Soil-Aggregate by Nuclear Methods (Shallow Depth)
165		**END OF ITEM P-156**

#### SAFETY

- DURING CONSTRUCTION, THE CONTRACTOR SHALL COMPLY WITH FAA ADVISORY CIRCULAR (AC) 150/5370-2 (CURRENT VERSION), "OPERATIONAL SAFETY ON AIRPORTS DURING CONSTRUCTION".
- THE CONTRACTOR SHALL REVIEW THE CONSTRUCTION SAFETY AND PHASING PLAN (CSPP) CONTAINED IN THE CONTRACT DOCUMENTS, AND PREPARE FOR APPROVAL BY THE ENGINEER, A SAFETY PLAN COMPLIANCE DOCUMENT (SPCD) PRIOR TO NOTICE TO PROCEED, AS REQUIRED PER ADVISORY CIRCULAR (AC) 150/5370-2 (CURRENT VERSION), "OPERATIONAL SAFETY ON AIRPORTS DURING CONSTRUCTION".
- 3. ALL VEHICLES AND EQUIPMENT WORKING REGULARLY ON THE PROJECT SITE SHALL BE REQUIRED TO BE EQUIPPED WITH STANDARD FAA MARKINGS PER FAA ADVISORY CIRCULAR 150/5210-5 (CURRENT VERSION) OR BE ESCORTED BY A PROPERLY MARKED VEHICLE. AN ORANGE AND WHITE 3 FOOT BY 3 FOOT FAA STANDARD VEHICLE FLAG MAY BE USED DURING DAYTIME OPERATIONS OR A FLASHING BEACON MAY BE USED AT ANY TIME. FAILURE TO PROVIDE SUCH MARKINGS OR ESCORT FOR ANY EQUIPMENT INSIDE THE AIRPORT PERIMETER FENCE WILL PRECLUDE THAT EQUIPMENT FROM OPERATING ON THE PROJECT. DELAYS CAUSED DUE TO LACK OF CONFORMANCE SHALL BE THE RESPONSIBILITY OF THE CONTRACTOR. BACKUP ALARMS SHALL BE ADJUSTED FOR SURROUNDING NOISE LEVELS. TRITON HARK-ALARM OR APPROVED EQUAL.
- 4. ALL VEHICLES AND EQUIPMENT WORKING ON THE SITE SHALL BE EQUIPPED WITH STANDARD FAA MARKINGS PER FAA ADVISORY CIRCULAR 150/5210-5 (CURRENT VERSION) OR BE ESCORTED BY A PROPERLY MARKED VEHICLE. ANY VEHICLE OR EQUIPMENT OPERATING WITHIN THE AIRPORT'S PERIMETER FENCE NOT PROPERLY MARKED OR ESCORTED MAY NOT OPERATE ON THE SITE AND MUST BE REMOVED IMMEDIATELY. ANY DELAY OR COST TO CONTRACTOR OPERATIONS FROM UNMARKED OR UNESCORTED VEHICLES OR EQUIPMENT WILL BE THE RESPONSIBILITY OF THE CONTRACTOR. STANDARD FAA VEHICLE FLAGS (3 FOOT BY 3 FOOT ORANGE AND WHITE) MAY BE USED DURING DAYTIME HOURS. FLASHING BEACONS MAY BE USED ANY TIME. BACKUP ALARMS ARE REQUIRED AND SHALL BE PROXIMITY BASED AND ADJUSTED FROM SURROUNDING NOISE LEVELS. SEE THE CONSTRUCTION SAFETY AND PHASING PLAN (CSPP) FOR MORE DETAILS.
- CONTRACTOR SHALL MAINTAIN AIRPORT PERIMETER SECURITY FOR THE DURATION OF THE PROJECT. ANY REVISIONS TO FENCE ALIGNMENT SHALL BE COORDINATED WITH ENGINEER FOR APPROVAL AT LEAST ONE WEEK PRIOR TO CONSTRUCTION. ALL COSTS SHALL BE INCIDENTAL TO PROJECT BID ITEMS.
- THE CONTRACTOR SHALL BE RESPONSIBLE FOR ALL ASPECTS OF SAFETY INCLUDING, BUT NOT LIMITED TO, EXCAVATION, TRENCHING. SHORING. TRAFFIC CONTROL. AND SECURITY.
- CONTRACTOR SHALL MAINTAIN EMERGENCY ACCESS THROUGH PROJECT SITE AT ALL TIMES. ALL ROADWAYS (TEMPORARY OR PERMANENT) SHALL BE MAINTAINED BY CONTRACTOR.

#### **EROSION CONTROL**

- . THE CONTRACTOR SHALL COMPLY WITH ALL TERMS AND CONDITIONS OF THE MISSOURI LAND DISTURBANCE STORMWATER GENERAL OPERATING PERMIT, THE STORMWATER POLLUTION PREVENTION PLAN (SWPPP), THE EROSION CONTROL PLAN, AND ALL REQUIREMENTS OF THE LOCAL DRAINAGE AUTHORITY.
- ALL STRUCTURAL EROSION CONTROL MEASURES SHALL BE INSTALLED, AT THE LIMITS OF CONSTRUCTION, PRIOR TO ANY OTHER GROUND-DISTURBING ACTIVITY. ALL EROSION CONTROL MEASURES SHALL BE MAINTAINED IN GOOD REPAIR BY THE CONTRACTOR, UNTIL SUCH TIME AS THE ENTIRE DISTURBED AREA IS STABILIZED WITH HARD SURFACE OR LANDSCAPING.
- B. CONTRACTOR SHALL MAINTAIN POSITIVE DUST CONTROL DURING THE ENTIRE PROJECT DURATION. THE METHOD OF DUST CONTROL EMPLOYED DURING ALL PHASES SHALL BE SUBMITTED FOR APPROVAL BY THE ENGINEER. DUST CONTROL SHALL BE EMPLOYED DURING ANY PROJECT SHUTDOWN PERIODS, WINTER OR OTHERWISE. PAYMENT FOR THIS WORK SHALL BE INCIDENTAL TO THE VARIOUS ITEMS OF WORK, AND NO SEPARATE PAYMENT WILL BE MADE.
- ANY EROSION CONTROL FACILITY DAMAGED OR DESTROYED PREMATURELY, BY ANY MEANS, SHALL BE IMMEDIATELY REPAIRED BY THE CONTRACTOR.
- 5. A WATER TRUCK SHALL BE KEPT ON SITE AT ALL TIMES DURING EARTHWORK ACTIVITIES FOR DUST ABATEMENT.

- 6. THE STORMWATER BMPS SHOWN IN THE ISSUED FOR CONSTRUCTION EROSION CONTROL SHEETS ARE TO BE USED AS A GUIDE FOR THE CONTRACTOR WHEN DEVELOPING HIS/HER STORMWATER MANAGEMENT PLAN. FIELD CONDITIONS MAY WARRANT MORE, LESS OR DIFFERENT BMP INSTALLATION. IT IS THE CONTRACTOR'S RESPONSIBILITY TO DEVELOP A STORMWATER AND EROSION CONTROL PLAN THAT MEETS ALL LOCAL, STATE, AND FEDERAL REQUIREMENTS ASSOCIATED WITH THE STORMWATER PERMIT.
- SILT AND SEDIMENT SHALL BE REMOVED AFTER EACH SUBSTANTIAL RAINFALL.
- NEGATIVE IMPACTS TO DOWNSTREAM AREAS CAUSED BY GRADING ARE TO BE MONITORED AND CORRECTED BY THE CONTRACTOR. ANY OFF-SITE CLEAN-UP, DIRECTED BY THE PUBLIC WORKS INSPECTOR, (INCLUDING STREET CLEANING), SHALL BE COMPLETED WITHIN 24-HOURS OF WRITTEN INSTRUCTION, OR RISK CONSTRUCTION STOPPAGE.
- TEMPORARY EROSION CONTROL MEASURES SHALL NOT BE REMOVED UNTIL SUCH TIME AS ALL TRIBUTARY-DISTURBED AREAS ARE SUFFICIENTLY STABILIZED IN THE OPINION OF THE PUBLIC WORKS INSPECTOR OR RESIDENT ENGINEER, TO MINIMIZE EROSION POTENTIAL
- 10. WHEN TEMPORARY EROSION CONTROL MEASURES ARE REMOVED, THE CONTRACTOR SHALL BE RESPONSIBLE FOR THE CLEAN-UP AND REMOVAL OF ALL SEDIMENT AND DEBRIS FROM ALL DRAINAGE AND OTHER PUBLIC FACILITIES.
- 11. ALL AREAS FOR SEEDING SHALL BE TILLED TO BREAK UP ROOTING RESTRICTIVE LAYERS, HAVE A MINIMUM OF 4" OF TOPSOIL REAPPLIED, AND THEN BE HARROWED, AND ROLLED OR PACKED, TO PREPARE THE REQUIRED FIRM SEED BED.

#### QUANTITIES

- ALL STATED QUANTITIES ARE CONSIDERED APPROXIMATE.
   ACTUAL QUANTITIES WILL BE DETERMINED BY THE ENGINEER
   FROM WOOK IN-DI ACE
- ACTUAL RATES OF APPLICATION WILL BE DETERMINED BY THE ENGINEER.
- THE PROJECT PAY ITEMS PROVIDED ARE TO BE INCLUSIVE OF ALL WORK TO BE PERFORMED AS SHOWN IN THE CONTRACT DOCUMENTS. ALL WORK NOT IDENTIFIED WITH A SPECIFIC PAY ITEM IS TO BE CONSIDERED REQUIRED WORK TO COMPLETE THE PROJECT, AND IS TO BE INCIDENTAL TO THE COST OF PROJECT PAY ITEMS PROVIDED.
- ALL PAVEMENT REMOVAL SHALL BE MEASURED AND PAID TO NEAT LINE DIMENSIONS.
- IF THE CONTRACTOR CHOOSES TO OVERBUILD PAVEMENT LAYERS BEYOND THE DIMENSIONS SHOWN ON THE PLANS FOR CONSTRUCTABILITY, NO PAYMENT WILL BE MADE FOR THIS ADDITIONAL MATERIAL.
- PIPE LENGTHS SHOWN ON PLANS ARE FROM CENTER OF STRUCTURE TO CENTER OF STRUCTURE.
- 7. THE FOLLOWING RATES WERE USED TO CALCULATE ESTIMATED QUANTITIES:
  - 7.1. BITUMINOUS PAVEMENT COURSE AT THE RATE OF 155 LBS PER CUBIC FOOT.
- 7.2. CEMENT TREATED SUBGRADE AND FOR FULL DEPTH
  RECLAMATION WERE ESTIMATED AT 8% APPLICATION RATE OF
  CEMENT AT 95 LBS PER CUBIC FOOT.
- 7.3. ASPHALT ROTOMILLING IS BASED ON SQUARE YARD REGARDLESS OF ASPHALT DEPTH.
- 7.4. BITUMINOUS TACK COAT AT THE RATE OF 0.10 GAL. PER SQUARE YARD PER LIFT.

#### SURVEY

1. TWO WEEKS PRIOR TO START OF CONSTRUCTION, THE CONTRACTOR SHALL PROVIDE THE ENGINEER WITH A PRE-CONSTRUCTION SURVEY VERIFYING EXISTING ELEVATIONS OF ALL PAVEMENT AREAS AND OTHER CRITICAL AREAS DETERMINED BY THE ENGINEER. THE SURVEY SHALL BE PERFORMED USING SPECIFIED PROJECT CONTROL AND SHALL PROVIDE SUFFICIENT SHOTS TO ACCURATELY REPRESENT THE EXISTING SURFACE. SURVEY SHALL BE PROVIDED TO THE ENGINEER IN ELECTRONIC FORMAT THAT IS ACCEPTABLE TO THE ENGINEER. THIS SURVEY

WILL BE USED TO DETERMINE IF ANY MODIFICATIONS TO DESIGN GRADES ARE REQUIRED. THIS SURVEY WILL BE INCIDENTAL TO C-105. PRE-CONSTRUCTION SURVEY SHALL BE PERFORMED BY A STATE LICENSED LAND SURVEYOR. SEE SECTION 50 OF THE CONTRACT DOCUMENTS AND THE "CONSTRUCTION STAKING AND LAYOUT" NOTES CONTAINED IN THESE GENERAL NOTES SHEETS FOR ADDITIONAL SURVEY INFORMATION.

- 2. BEFORE AND DURING THE PROJECT, ANY DISCREPANCIES IN EXISTING CONDITIONS DISCOVERED BY THE CONTRACTOR SHALL BE IMMEDIATELY IDENTIFIED TO THE ENGINEER.
- ALL SURVEY PROVIDED TO THE ENGINEER FOR PRE-CONSTRUCTION SURVEYS AND VERIFICATION SURVEYS SHALL BE PROVIDED ELECTRONICALLY AND SHALL INCLUDE POINT NUMBERS, NORTHING, EASTINGS, ELEVATIONS, AND DESCRIPTIONS (PNEZD, COMMA DELINEATED FORMAT).
- DAILY FIELD SURVEY NOTES SHALL BE GIVEN TO THE ENGINEER SO THAT PERIODIC CHECKS FOR CONFORMANCE WITH PLAN GRADES, ALIGNMENTS, AND GRADE TOLERANCES CAN BE REVIEWED.
- 5. ALL REQUIRED SURVEY WILL BE INCIDENTAL TO OTHER BID ITEMS.
- THE HORIZONTAL AND VERTICAL COORDINATES ARE BASED ON THE HORIZONTAL DATUM NAD 83 AND VERTICAL DATUM NAV 88.

#### CONSTRUCTION STAKING AND LAYOUT

- DRAINAGE SWALES SLOPE STAKES AND FLOW LINE BLUE TOPS AT 50-FOOT (15-M) STATIONS.
- SUBGRADE BLUE TOPS AT 50-FOOT STATIONS WITH A 50-FOOT OFFSET DISTANCE (MAXIMUM) AND AT THE EDGE OF PAVEMENT
- SUBBASE AND BASE COURSE BLUE TOPS AT 50-FOOT STATIONS WITH A 50-FOOT OFFSET DISTANCE (MAXIMUM) AND AT THE EDGE OF PAVEMENT.
- 4. PAVEMENT AREAS:
  - 4.1. EDGE OF PAVEMENT HUBS AND TACKS (FOR STRINGLINE BY CONTRACTOR) AT 100-FOOT STATIONS
  - 4.2. BETWEEN LIFTS AT 25-FOOT STATIONS FOR RUNWAYS (EACH PAVING LANE WIDTH), TAXIWAYS (EACH PAVING LANE WIDTH), AND HOLDING AREAS (EACH PAVING LANE WIDTH)
  - 4.3. AFTER FINISH PAVING OPERATIONS AT 50-FOOT STATIONS (FOR GRADE ACCEPTANCE VERIFICATION) AT ALL PAVED AREAS AT THE EDGE OF EACH PAVING LANE AND ALL GRADE BREAKS PRIOR TO NEXT PAVING LOT
  - 4.4. SHOULDER AND SAFETY AREA BLUE TOPS AT 50-FOOT STATIONS AND AT ALL BREAK POINTS WITH MAXIMUM OF
- REQUIRED VERIFICATION/AS-BUILT SURVEY SHALL BE PROVIDED ELECTRONICALLY IN AN ENGINEER APPROVED FORMAT AND SHALL INCLUDE POINT NUMBER, NORTHING, EASTING, ELEVATION, AND DESCRIPTION (PNEZD, COMMA DELIMITED FORMAT).
- 5. THE CONTRACTOR SHALL PROVIDE VERIFICATION SURVEY TO THE ENGINEER FOR ALL LOCATIONS WHERE PROPOSED CONSTRUCTION WILL TIE INTO ANY EXISTING STRUCTURES AND PAVEMENTS. THIS SURVEY SHALL BE USED FOR VERIFICATION OF EXISTING CONDITIONS AND SHALL BE SUBMITTED PRIOR TO COMMENCING CONSTRUCTION ACTIVITIES IN THE AREAS OF THE EXISTING INFRASTRUCTURE. THIS SURVEY SHALL BE CONSIDERED INCIDENTAL TO CONSTRUCTION OPERATIONS AND SHALL BE PROVIDED BY THE CONTRACTOR AT NO ADDITIONAL COST TO THE SPONSOR. WORK IN THESE AREAS SHALL NOT BE ALLOWED TO COMMENCE UNTIL THIS SURVEY VERIFICATION HAS BEEN SUPPLIED BY THE CONTRACTOR TO THE ENGINEER AND THE ENGINEER HAS PROVIDED ACCEPTANCE, BASED ON A TIMELY REVIEW OF THE VERIFICATION SURVEY.
- IN ADDITION TO ALL REQUIRED UTILITY LOCATES, THE CONTRACTOR SHALL BE REQUIRED TO VERIFY THE ELEVATIONS OF ALL UTILITY CROSSINGS BEFORE COMMENCING CONSTRUCTION OPERATIONS. FOR EXAMPLE, BEFORE THE CONTRACTOR BEGINS WORK ON A PROPOSED STORM DRAIN, THE ELEVATION, BOTH TOP AND BOTTOM, OF ALL UTILITIES THAT CROSS THE PROPOSED PIPE SHALL BE VERIFIED AND PROVIDED TO THE ENGINEER. THIS VERIFICATION SHALL BE CONSIDERED INCIDENTAL TO CONSTRUCTION OPERATIONS AND SHALL BE PROVIDED BY THE CONTRACTOR AT NO ADDITIONAL COST TO THE SPONSOR. WORK IN THESE AREAS SHALL NOT BE ALLOWED TO COMMENCE UNTIL THESE UTILITY VERIFICATIONS HAVE BEEN SUPPLIED BY THE CONTRACTOR TO THE ENGINEER AND THE ENGINEER HAS PROVIDED ACCEPTANCE. BASED ON A TIMELY REVIEW OF THE

VERIFICATION SURVEY

- AREAS WHERE EXCAVATIONS OR EMBANKMENTS ARE TO BE CONSTRUCTED, THE CONTRACTOR SHALL PROVIDE VERIFICATION SURVEY OF THE INITIAL AND FINAL CONDITIONS FOR USE IN THE DETERMINATION OF FINAL EARTHWORK QUANTITIES FOR PAYMENT, THE CONTRACTOR SHALL FURNISH THE INITIAL SURVEY BEFORE CONSTRUCTION OPERATIONS COMMENCE AND THE FINAL SURVEY AFTER CONSTRUCTION OPERATIONS HAVE CONCLUDED TO THE ENGINEER FOR QUANTITY DETERMINATION. IN PAVEMENT AREAS, THE FINAL SURFACE SHALL BE THE TOP OF APPROVED SUBGRADE, SURVEYS SHALL PROVIDE SUFFICIENT SHOTS TO ACCURATELY REPRESENT BOTH INITIAL AND FINAL SURFACES. IF ENGINEER DETERMINES THAT THE SUBMITTED SURVEY IS DEFICIENT IN ACCURATELY DETAILING SURVEYED SURFACES, THE CONTRACTOR SHALL PERFORM ADDITIONAL SURVEY TO THE SATISFACTION OF THE ENGINEER. ALL SURVEY SHALL BE CONSIDERED INCIDENTAL TO CONSTRUCTION OPERATIONS AND SHALL BE PROVIDED BY THE CONTRACTOR AT NO ADDITIONAL COST TO THE SPONSOR. SHOULD THE CONTRACTOR FAIL TO PROVIDE THESE INITIAL AND FINAL SURVEYS TO THE ENGINEER THE EXISTING AND PROPOSED DESIGN SURFACES THAT ARE SHOWN IN THE PLANS SHALL BE USED FOR QUANTITY DETERMINATION
- ADDITIONAL STAKES OR MARKINGS SHALL BE REQUIRED AT AN INTERVAL TO CLEARLY DEFINE GRADES FOR SUB-GRADE AND ALL MATERIAL LIFTS REQUIRED FOR THE PAVEMENT STRUCTURE INCLUDING ALL SUBBASES, BASES, AND PAVEMENTS. ADDITIONAL STAKING AND CONTROLS SHALL BE PLACED AS NEEDED FOR CONSTRUCTION TO MEET THE DESIGN AS REQUIRED BY THE SPECIFICATIONS OR SHOWN ON THE DRAWINGS. IN ADDITION TO LOCATIONS STATED ABOVE, STAKING FOR LAYOUT AND SURVEY FOR GRADE VERIFICATIONS SHALL BE PROVIDED AT LOCATIONS OF ALL SPOT ELEVATIONS WHEN PROVIDED FOR IN THE PLANS.
- 10. ON ALL PAVEMENT LIFTS AND MILLED SURFACES, CONTRACTOR SHALL SPRAY PAINT ON THE PAVEMENT SURFACES FILL DEPTHS TO FINAL SURFACE GRADES SO THE ENGINEER CAN VISUALLY VERIFY PAVEMENT GRADES AND THICKNESSES. FILL LOCATIONS SHALL MATCH ALL SPOT ELEVATIONS AND STAKING AND LAYOUT LOCATIONS DISCUSSED IN THIS SECTION.
- 11. THE ESTABLISHMENT OF SURVEY CONTROL AND/OR REESTABLISHMENT OF SURVEY CONTROL SHALL BE BY A STATE LICENSED LAND SURVEYOR.
- 12. CONTROLS AND STAKES DISTURBED OR SUSPECT OF HAVING BEEN DISTURBED SHALL BE CHECKED AND/OR RESET AS DIRECTED BY THE ENGINEER WITHOUT ADDITIONAL COST TO THE OWNER.

ISSUED FOR BID

THESE DRAWINGS ARE FOR PURPOSES ONLY. THEY WERE PREPARED BY OR UNDER THE SUPERVISION OF:

 LAURA K. KOONCE
 2022012014
 05/28/24

 NAME
 REG. NO.
 DATE

 FOR AND ON BEHALF OF WOOLPERT

SHEET NAME G003B SHEET NO.

WOOLPERT



DES: N.B.B.		ISSUE RECORD					
	NO.	BY	DATE	DESCRIPTION			
DR: V.S.B.	1	L.K.K.	05/28/24	ISSUED FOR BID			
	/2\	L.K.K.	06/06/2024	ADDENDUM NO. 1			
CH: C.L.G.	<u>/5</u>	L.K.K.	06/19/2024	ADDENDUM NO. 4			
APP: L.K.K.							
7 (1 1 . E.I C.I C.							

RUNWAY 2/20 RECONSTRUCTION & WIDENING AND APRON RECONSTRUCTION

MoDOT PROJ. NO. 24-060A-1 & 24-060A-2 WOOLPERT PROJ. NO. 1015274

**GENERAL NOTES** 

5 of 150

		SU	JMMARY O	F APPROXI	MATE QUAN	NTITIES								
ITEM NO. ITEM DESCRIPTION			SCHE	DULE I	SCHE	DULE II	SCHEDULE III		SCHEE	DULE IV	SCHE	DULE V	SCHED	ULE ALT
		UNITS	ESTIMATE	AS BUILT	ESTIMATE	AS BUILT	ESTIMATE	AS BUILT	ESTIMATE	AS BUILT	ESTIMATE	AS BUILT	ESTIMATE	AS BUILT
C-100a	Contractor Quality Control Program (CQCP)	LS	1		1		1		1		0		1	
C-102a	Erosion Control	LS	1		1		1		0		0		1	
C-105a	Mobilization	LS	1		1		1		1		1		1	
P-101a	Asphalt Pavement Removal, Full Depth	SY	27,370		1,630		11,550		0		0		27,370	
P-101b	Asphalt Pavement Removal, Partial Depth	SY	0		0		60		0		0		0	
P-101c	Concrete Pavement & Building Foundation Removal, Full Depth	SY	0		0		500		0		0		0	
P-101d	Remove Existing 24-Inch Reinforced Concrete Pipe and Flared End Sections	LF	0		0		132		0		0		0	
P-101e	Remove Existing 36-Inch Reinforced Concrete Pipe, Flared End Section (FES)	EA	1		0		0		0		0		1	
P-101f	Remove Existing Barbed Wire Fence, Complete	LF	210		0		0		0		0		210	
P-101g	Remove Aircraft Tie-Down Anchors, Complete	EA	0		0		27		0		0		0	
P-151a	Tree Removal	AC	2		0		0		0		0		2	
P-152a	Unclassified Excavation	CY	9,200		16,400		5,500		0		0		9,200	
P-154a	Subbase Course	CY	4,540		1,460		2,420		0		0		0	
P-154b	Separation Geotextile	SY	27,200		8,740		14,470		0		0		0	
P-156a	Cement Treated Subgrade	SY	27,200	~~~	8,740		14,470	~~~	0		0		0	
P-156b	Cement	TON	960		320		520		0		0		0	
P-207a	Asphalt Pavement Full Depth Reclamation (FDR), Trimming, & Grading	SY	0		0		0		0		0		27,210	
P-207b	Cement	TON	0		0		0		0		0		960	
P-207c	Emulsified Asphalt	TON	0	~~~	0	~~~	0	~~~	0		0		330	~~~
P-208a	Aggregate Base Course	CY	4,670		1,500		2,490		0		0		0	
P-401a	Asphalt Paving Course	TON	6,820		1,960		3,590		0		0		6,820	
P-602a	Emulsified Asphalt Prime Coat	GAL	0		0		0		0		0		8,160	
P-603a	Emulsified Asphalt Tack Coat	GAL	4,200		1,210		2,220		0		0		4,200	
P-620a	Temporary Pavement Marking	SF	19,560		3,970		1,170		0		0		19,560	
P-620b	Permanent Pavement Marking, White	SF	19,130		3,630		0		0		0		19,130	
P-620c	Permanent Pavement Marking, Yellow	SF	440		340		1,170		0		0		440	
P-620d	Permanent Pavement Marking, Black	SF	0		700		0		0		0		0	
P-640a	Install Aircraft Tie-Down Anchor	EA	0		0		27		0		0		0	
F-160a	Install Class B Fence (3-Strand Barb Wire, Wood Posts with Metal Line Posts)	LF	220		0		0		0		0		220	
D-701a	Install 12-Inch Reinforced Concrete Pipe, Class V	LF	80		0		0		0		0		80	
D-701b	Install 24-Inch Reinforced Concrete Pipe, Class V	LF	0		0		129		0		0		0	
D-701c	Install 36-Inch Reinforced Concrete Pipe, Class V	LF	33		0		0		0		0		33	
D-701d	Install 12-Inch Reinforced Concrete Pipe, Flared End Section (FES)	EA	2		0		0		0		0		2	
D-701e	Install 24-Inch Reinforced Concrete Pipe, Flared End Section (FES)	EA	0		0		2		0		0		0	
D-701f	Install 36-inch Reinforced Concrete Pipe, Flared End Section (FES)	EA	1		0		0		0		0	-	1	
D-705a	Install 6-Inch Perforated Polyethylene Pipe	LF	0		8,610		1,520		0		0		0	
D-705b	Install 6-Inch Non-Perforated Polyethylene Pipe	LF	0		970		270		0		0		0	
D-705b	Install 6-Inch Underdrain Cleanout	EA	0		27		13		0		0		0	
D-751a	Install Inspection Pit	EA	0		18		9		0		0		0	
D-751b	Install Aircraft Rated Inlet	EA	0		2		0		0		0		0	
	Install Aircraft Kated Inlet  Construct 4-Foot Concrete Drain Pan, Complete	LF	290		0		0		0		0			
D-754a					-				-			-	290	
T-901a	Seeding with Hydromulch	AC	17		0		2		0		0		17	
T-901b	Seeding Under Erosion Control Blanket	AC	4		0		0		0		0		4	
T-901c	Erosion Control Blanket	SY	17,870		0		0		0		0		17,870	
L-108a	Install #8 AWG, L-824C, 5000V, Wire	LF	0		0		0		24,500		0	-	0	
L-108b	Install #6 AWG, Bare Copper Counterpoise Including Ground Rods and Terminations	LF	0		0		0		11,500		0		0	

ISSUED FOR BID THESE DRAWINGS ARE FOR PURPOSES ONLY. THEY WERE PREPARED BY OR UNDER THE SUPERVISION OF:

FOR AND ON BEHALF OF WOOLPERT

WOOLPERT



DES:N.B.B.		ISSUE RECORD				
	NO.	BY	DATE	DESCRIPTION		
DR: V.S.B.	1	L.K.K.	05/28/24	ISSUED FOR BID		
	/2\	L.K.K.	06/11/2024	ADDENDUM NO. 1	ı	
CH: C.L.G.	3	L.K.K.	06/17/2024	ADDENDUM NO. 2	ı	
	<b>/5</b> \	L.K.K.	06/19/2024	ADDENDUM NO. 4		
APP: L.K.K.						
ALT LEIKIK.						

RUNWAY 2/20 RECONSTRUCTION & WIDENING AND APRON RECONSTRUCTION

# SUMMARY OF APPROXIMATE QUANTITIES

MoDOT PROJ. NO. 24-060A-1 & 24-060A-2

LAURA K. KOONCE

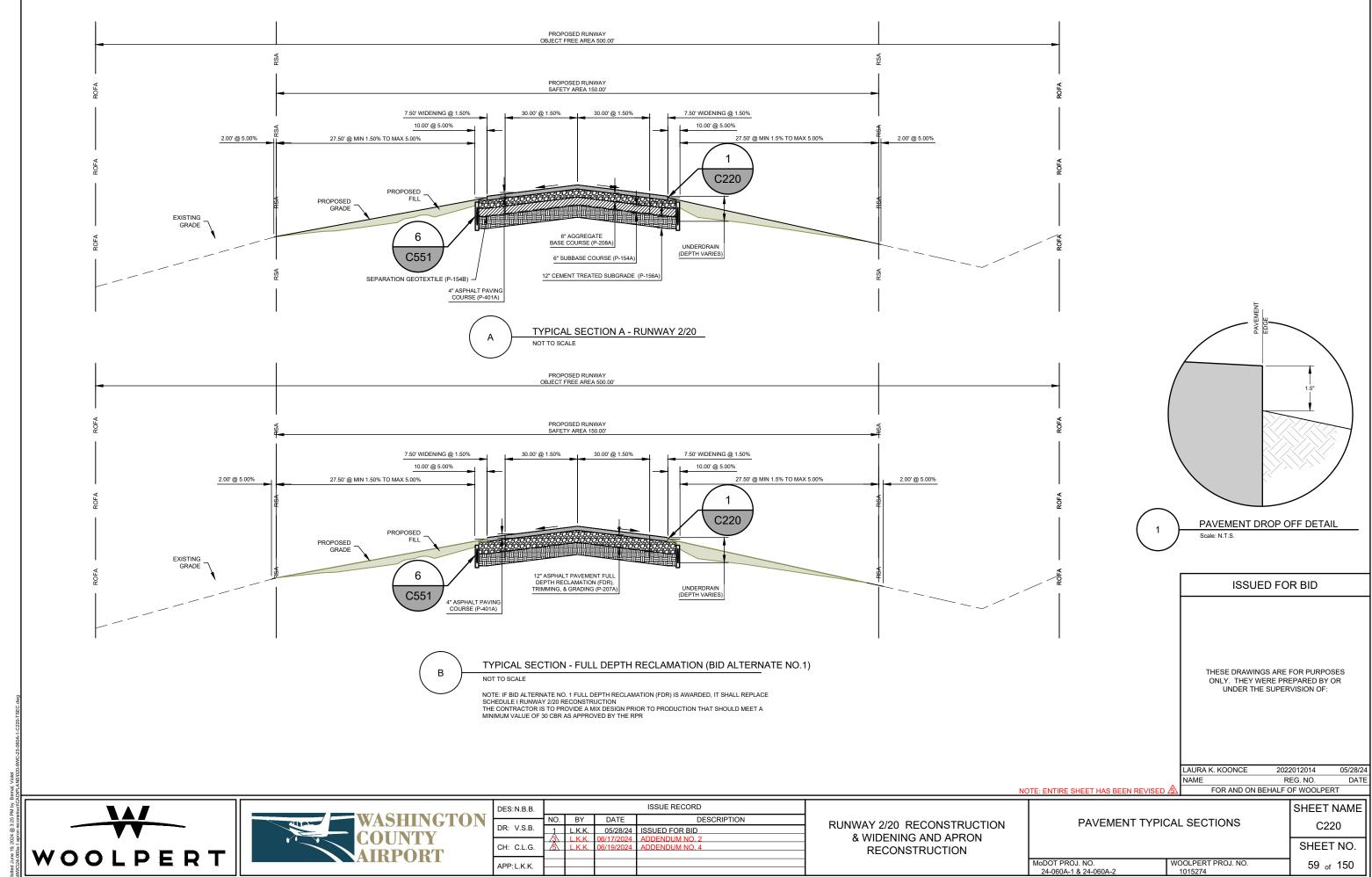
SHEET NAME G005A SHEET NO.

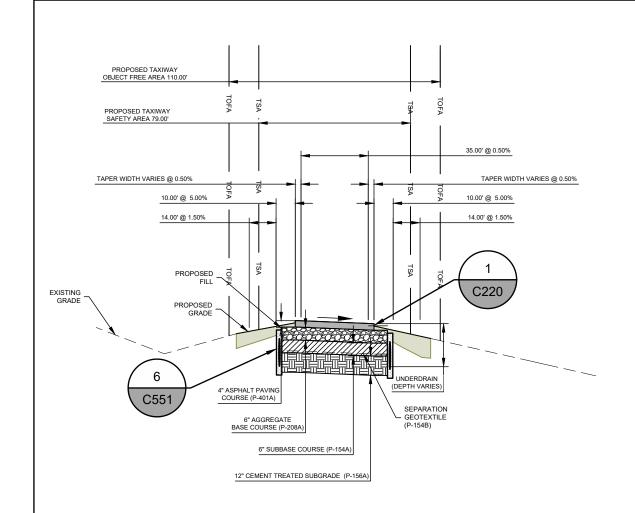
05/28/24

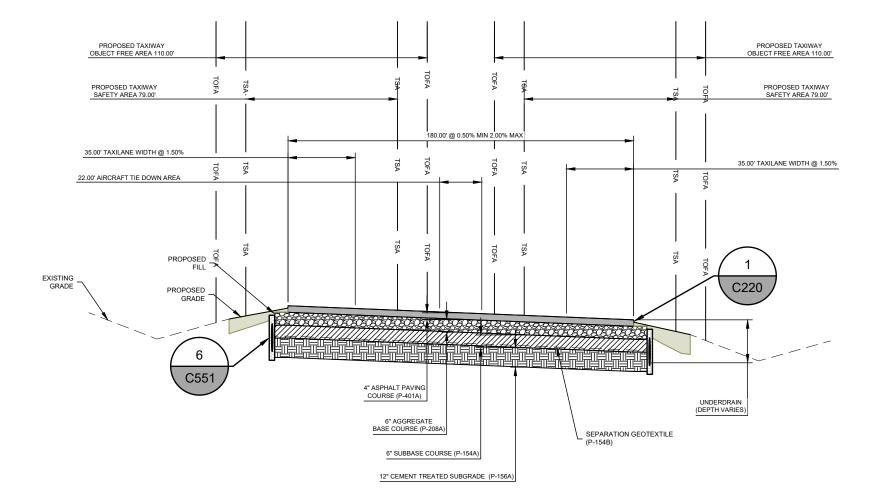
2022012014

REG. NO.

7 of 150







C TYPICAL SECTION - TAXIWAY A AND B

NOT TO SCALE

D TYPICAL SECTION - APRON

NOT TO SCALE

ISSUED FOR BID

THESE DRAWINGS ARE FOR PURPOSES ONLY. THEY WERE PREPARED BY OR UNDER THE SUPERVISION OF:

 LAURA K. KOONCE
 2022012014
 05/28/24

 NAME
 REG. NO.
 DATE

 FOR AND ON BEHALF OF WOOLPERT

NOTE: ENTIRE SHEET HAS BEEN REVISED 🛕

MoDOT PROJ. NO. 24-060A-1 & 24-060A-2

WOOLPERT

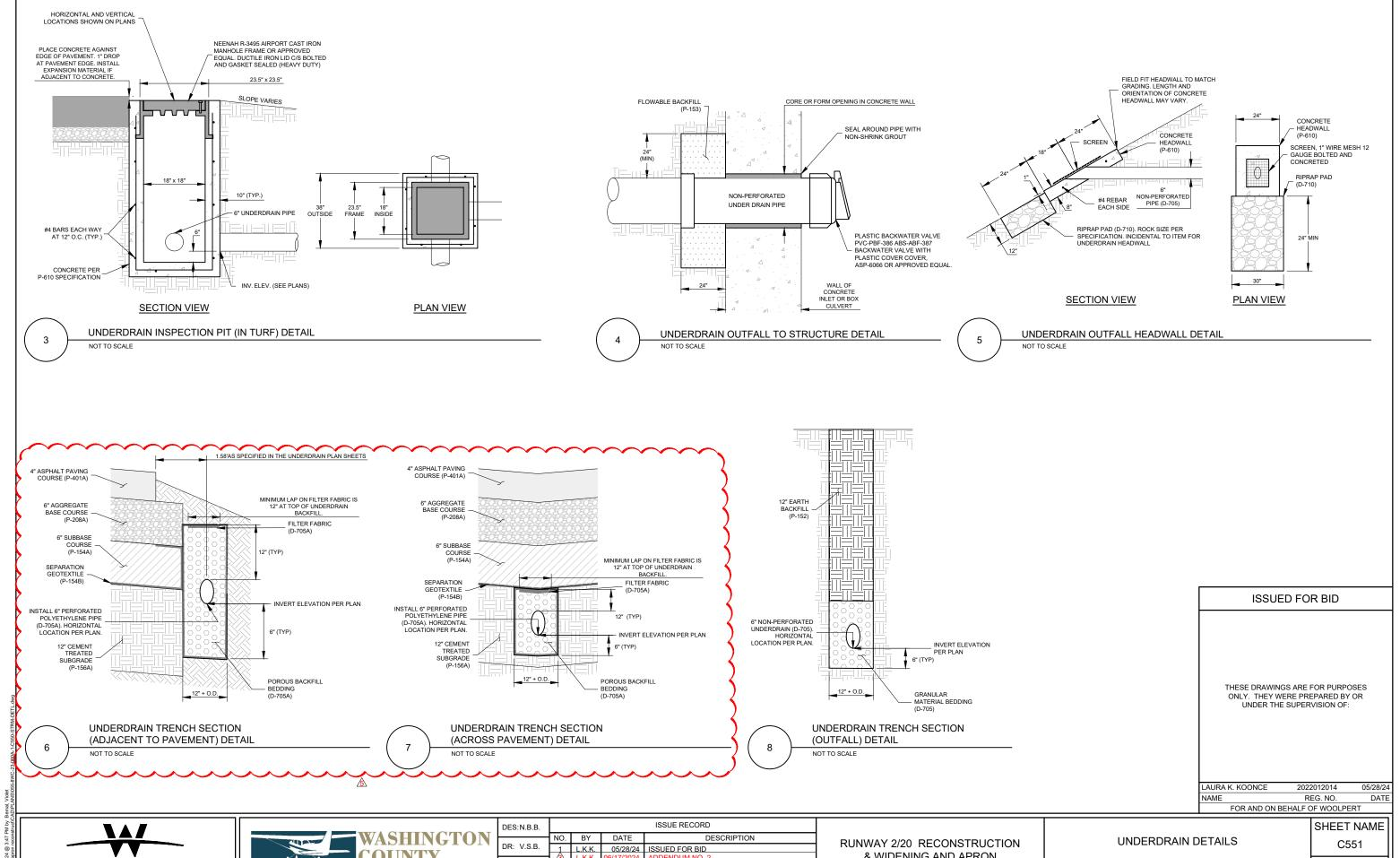


	DES:N.B.B.	ISSUE RECORD				
V		NO.	BY	DATE	DESCRIPTION	ĺ
. 1	DR: V.S.B.	_1	L.K.K.	05/28/24	ISSUED FOR BID	
		/2\	L.K.K.	06/11/2024	ADDENDUM NO. 1	1
	CH: C.L.G.	3	L.K.K.	06/17/2024	ADDENDUM NO. 2	ı
		/5	L.K.K.	06/19/2024	ADDENDUM NO. 4	ı
	APP: L.K.K.					ı

RUNWAY 2/20 RECONSTRUCTION & WIDENING AND APRON RECONSTRUCTION PAVEMENT TYPICAL SECTIONS

WOOLPERT PROJ. NO. 1015274 C221 SHEET NO. 60 of 150

SHEET NAME



WOOLPERT



	DEC.IV.D.D.				
V		NO.	BY	DATE	DESCRIPTION
4	DR: V.S.B.	1	L.K.K.	05/28/24	ISSUED FOR BID
		3	L.K.K.	06/17/2024	ADDENDUM NO. 2
	CH: C.L.G.	5	L.K.K.	06/19/2024	ADDENDUM NO. 4
	APP: L.K.K.			l	
	ALT LEIGH				

& WIDENING AND APRON RECONSTRUCTION

	SHEET NAME	
UNDERDRAII	C551	
		SHEET NO.
MoDOT PROJ. NO. 24-060A-1 & 24-060A-2	WOOLPERT PROJ. NO. 1015274	100 of 150