

105 West Capitol AvenueP.O. Box 270Jefferson City, Missouri 65102

Missouri Department of Transportation

Kevin Keith, Director

573.751.2551 Fax: 573.751.6555 1.888.ASK MODOT (275.6636)

December 17, 2012

Dear Members of the Joint Committee on Transportation Oversight:

I'm pleased to present you with the Missouri Department of Transportation's 2012 Report to the Joint Committee on Transportation Oversight.

This comprehensive account of MoDOT's projects and finances covers July 1, 2011 to June 30, 2012 and demonstrates our commitment to fiscal responsibility and wise use of taxpayer dollars. In addition, the executive summary highlights some of our accomplishments over the past year, provides information on the implementation of our Bolder Five-Year Direction, and discusses the steps we are taking to keep Missouri moving forward.

I look forward to working with you to deliver a safe, affordable and efficient transportation system in Missouri.

Sincerely,

Kevin Keith, P.E.

min //1/1

Director



2012 Report to the Joint Committee On Transportation Oversight

Table of Contents

In Compliance with Revised Statutes of Missouri 21.795 (Paragraph Reference)

Executive Summary

Statute

1.	Financial Statements	Paragraph (1) (a)-(c)						
	A. Combined Financial Statements and Schedules							
	with Independent Auditor's Report							
	B. Total State & Federal Revenue as proposed in 1992 Plan	Paragraph (1) (d)						
2.	Program Changes	Paragraph (2)						
	A. Criteria for project Prioritization	- w- wg- wp (=)						
	B. Reprioritized Projects in the 2012-2016 Highway and B Schedule	ridge Construction						
	C. Projects Added to the 2012-2016 STIP in FY 2012 or in the							
	2013-2017 Highway and Bridge Construction Schedule							
3.	Forecast of Planned Expenditures	Paragraph (3)						
	A. Detailed Work Plan for Five Years (Statewide	81 ()						
	Transportation Improvement Program)							
	1. Highway and Bridge Construction Schedule							
	2. Other Transportation Modes							
	B. Proposed Allocation of Expenditures for remainder of 1992 Plan							
4.	Schedule of Funds Expended by Project for Construction Work in Progress FY 2012	Paragraph (4)						
5 - 6.	Program Estimates Compared to Costs of Projects Completed in 2012	Paragraph (5) & (6)						
7.	Recommendations for Statutory or Regulatory Changes	Paragraph (7)						
8.	Expenditures by Source of Funds by District	Paragraph (8)						
9.	Design-Build Projects Progress	In Compliance with Revised Statutes of Missouri 227.107 Paragraph (16)						

Missouri Revised Statutes

Chapter 21 General Assembly Section 21.795

August 28, 2012

Joint committee on transportation oversight, members, quorum--report, when, contents--meetings, examination of reports, records required to be submitted.

- 21.795. 1. There is established a permanent joint committee of the general assembly to be known as the "Joint Committee on Transportation Oversight" to be composed of seven members of the standing transportation committees of both the senate and the house of representatives and three nonvoting ex officio members. Of the fourteen members to be appointed to the joint committee, the seven senate members of the joint committee shall be appointed by the president pro tem of the senate and minority leader of the senate and the seven house members shall be appointed by the speaker of the house of representatives and the minority floor leader of the house of representatives. The seven senate members shall be composed, as nearly as may be, of majority and minority party members in the same proportion as the number of majority and minority party members in the senate bears to the total membership of the senate. No major party shall be represented by more than four members from the house of representatives. The ex officio members shall be the state auditor, the director of the oversight division of the committee on legislative research, and the commissioner of the office of administration or the designee of such auditor, director or commissioner. The joint committee shall be chaired jointly by both chairs of the senate and house transportation committees. A majority of the committee shall constitute a quorum, but the concurrence of a majority of the members, other than the ex officio members, shall be required for the determination of any matter within the committee's duties.
- 2. The department of transportation shall submit a written report prior to December thirty-first of each year to the governor and the lieutenant governor. The report shall be posted to the department's internet website so that general assembly members may elect to access a copy of the report electronically. The written report shall contain the following:
- (1) A comprehensive financial report of all funds for the preceding state fiscal year which shall include a report by independent certified public accountants, selected by the commissioner of the office of administration, attesting that the financial statements present fairly the financial position of the department in conformity with generally accepted government accounting principles. This report shall include amounts of:
- (a) State revenues by sources, including all new state revenue derived from highway users which results from action of the general assembly or voter-approved measures taken after August 28,

2003, and projects funded in whole or in part from such new state revenue, and amounts of federal revenues by source;

- (b) Any other revenues available to the department by source;
- (c) Funds appropriated, the amount the department has budgeted and expended for the following: contracts, right-of-way purchases, preliminary and construction engineering, maintenance operations and administration;
- (d) Total state and federal revenue compared to the revenue estimate in the fifteen-year highway plan as adopted in 1992. All expenditures made by, or on behalf of, the department for personal services including fringe benefits, all categories of expense and equipment, real estate and capital improvements shall be assigned to the categories listed in this subdivision in conformity with generally accepted government accounting principles;
- (2) A detailed explanation of the methods or criteria employed to select construction projects, including a listing of any new or reprioritized projects not mentioned in a previous report, and an explanation as to how the new or reprioritized projects meet the selection methods or criteria;
- (3) The proposed allocation and expenditure of moneys and the proposed work plan for the current fiscal year, at least the next four years, and for any period of time expressed in any public transportation plan approved by either the general assembly or by the voters of Missouri. This proposed allocation and expenditure of moneys shall include the amounts of proposed allocation and expenditure of moneys in each of the categories listed in subdivision (1) of this subsection;
- (4) The amounts which were planned, estimated and expended for projects in the state highway and bridge construction program or any other projects relating to other modes of transportation in the preceding state fiscal year and amounts which have been planned, estimated or expended by project for construction work in progress;
- (5) The current status as to completion, by project, of the fifteen-year road and bridge program adopted in 1992. The first written report submitted pursuant to this section shall include the original cost estimate, updated estimate and final completed cost by project. Each written report submitted thereafter shall include the cost estimate at the time the project was placed on the most recent five-year highway and bridge construction plan and the final completed cost by project;
- (6) The reasons for cost increases or decreases exceeding five million dollars or ten percent relative to cost estimates and final completed costs for projects in the state highway and bridge construction program or any other projects relating to other modes of transportation completed in the preceding state fiscal year. Cost increases or decreases shall be determined by comparing the cost estimate at the time the project was placed on the most recent five-year highway and bridge construction plan and the final completed cost by project. The reasons shall include the amounts resulting from inflation, department-wide design changes, changes in project scope, federal mandates, or other factors;

- (7) Specific recommendations for any statutory or regulatory changes necessary for the efficient and effective operation of the department;
- (8) An accounting of the total amount of state, federal and earmarked federal highway funds expended in each district of the department of transportation; and
- (9) Any further information specifically requested by the joint committee on transportation oversight.
- 3. Prior to February fifteenth of each year, the committee shall hold an annual meeting and call before its members, officials or employees of the state highways and transportation commission or department of transportation, as determined by the committee, for the sole purpose of receiving and examining the report required pursuant to subsection 2 of this section. The committee shall not have the power to modify projects or priorities of the state highways and transportation commission or department of transportation. The committee may make recommendations to the state highways and transportation commission or the department of transportation. Disposition of those recommendations shall be reported by the commission or the department to the joint committee on transportation oversight.
- 4. In addition to the annual meeting required by subsection 3 of this section, the committee shall meet two times each year. The co-chairs of the committee shall establish an agenda for each meeting that may include, but not be limited to, the following items to be discussed with the committee members throughout the year during the scheduled meeting:
- (1) Presentation of a prioritized plan for all modes of transportation;
- (2) Discussion of department efficiencies and expenditure of cost-savings within the department;
- (3) Presentation of a status report on department of transportation revenues and expenditures, including a detailed summary of projects funded by new state revenue as provided in paragraph (a) of subdivision (1) of subsection 2 of this section; and
- (4) Implementation of any actions as may be deemed necessary by the committee as authorized by law.

The co-chairs of the committee may call special meetings of the committee with ten days' notice to the members of the committee, the director of the department of transportation, and the department of transportation.

- 5. The committee shall also review all applications for the development of specialty plates submitted to it by the department of revenue. The committee shall approve such application by a majority vote. The committee shall approve any application unless the committee receives:
- (1) A signed petition from five house members or two senators that they are opposed to the approval of the proposed license plate and the reason for such opposition;

- (2) Notification that the organization seeking authorization to establish a new specialty license plate has not met all the requirements of section 301.3150;
- (3) A proposed new specialty license plate containing objectionable language or design;
- (4) A proposed license plate not meeting the requirements of any reason promulgated by rule.

The committee shall notify the director of the department of revenue upon approval or denial of an application for the development of a specialty plate.

6. The committee shall submit records of its meetings to the secretary of the senate and the chief clerk of the house of representatives in accordance with sections 610.020 and 610.023.

(L. 1998 H.B. 1681 & 1342 merged with S.B. 883, A.L. 2003 H.B. 668, A.L. 2004 S.B. 1233, et al., A.L. 2009 H.B. 683 merged with H.B. 752, A.L. 2012 H.B. 1402)

(2009) Messages on specialty license plates communicate private, not government, speech; specialty plate program allows the State to engage in viewpoint discrimination and thus violates the First Amendment. Roach v. Stouffer, 560 F.3d 860 (8th Cir.).

Financial Statements RSMo 21.795.2

The information in this section is in accordance with the following section of the reporting statute. "2. The department of transportation shall submit a written report prior to December thirty-first of each year to the governor and the lieutenant governor. The report shall be posted to the department's Internet website so that general assembly members may elect to access a copy of the report electronically. The written report shall contain the following:

- (1) A comprehensive financial report of all funds for the preceding state fiscal year which shall include a report by independent certified public accountants, selected by the commissioner of the office of administration, attesting that the financial statements present fairly the financial position of the department in conformity with generally accepted government accounting principles. This report shall include amounts of:
- (a) State revenues by sources, including all new state revenue derived from highway users which results from action of the general assembly or voterapproved measures taken after August 28, 2003, and projects funded in whole or in part from such new state revenue, and amounts of federal revenues by source;
- (b) Any other revenues available to the department by source;
- (c) Funds appropriated, the amount the department has budgeted and expended for the following: contracts, right-of-way purchases, preliminary and construction engineering, maintenance operations and administration;
- (d) Total state and federal revenue compared to the revenue estimate in the fifteen-year highway plan as adopted in 1992. All expenditures made by, or on behalf of, the department for personal services including fringe benefits, all categories of expense and equipment, real estate and capital improvements shall be assigned to the categories listed in this subdivision in conformity with generally accepted government accounting principles,..." Section 21.795.2(1), RSMo Supp. 2009.

As part of the annual report legislation, MoDOT is required to have its financial data audited by independent certified public accountants. MoDOT retained BKD, LLP, who audited the department's financial statements for the fiscal year ended June 30, 2012.

The audit encompasses \$2.60 billion in expenditures. The agency is responsible for building and maintaining the 33,845-mile state highway system, as well as for planning and distributing funds for the state's aviation, waterways, railroads and transit needs. MoDOT has facilities in every county in the state and has over 5,100 employees providing services to the citizens of Missouri.

As with last year's report, the fiscal year 2012 auditor's report contains the unqualified opinion of the auditors that the combined financial statements present fairly, in all material respects, the financial position of the department and the results of its operations and cash flows, in conformity with accounting principles generally accepted in the United States.

Comprehensive Annual Financial Report

for the fiscal year ended **June 30, 2012**

Prepared by the Financial Services Division under the direction of Roberta Broeker, CPA, Chief Financial Officer and Brenda Morris, CPA, Financial Services Director

> Missouri Department of Transportation 105 West Capitol Avenue Jefferson City, MO 65102 573-526-8106



Table of Contents

	Page
Introductory Section	
Letter of Transmittal	7
Principal Officials	12
Organizational Chart	13
Financial Section	
Independent Accountants' Report on Financial Statements and Supplementary Information	17
Management's Discussion and Analysis	20
Basic Financial Statements	
Government-wide Financial Statements	
Statements of Net Assets	34
Statements of Activities	35
Fund Financial Statements	
Governmental Funds	
Balance Sheets	38
Reconciliation of the Governmental Funds Balance Sheets to the Statements of Net Assets	41
Statements of Revenues, Expenditures and Changes in Fund Balances	42
Reconciliation of the Governmental Funds Statements of Revenues, Expenditures and Changes in Fund Balances to the Statements of Activities	45
Proprietary Funds	
Statements of Net Assets	46
Statements of Revenues, Expenses and Changes in Net Assets	47
Statements of Cash Flows	48
Fiduciary Funds	
Statements of Assets and Liabilities – Agency Fund	49
Index for the Notes to the Financial Statements	53
Required Supplementary Information	
Budgetary Comparison Schedules – State Highways and Transportation Department Fund	80
Budgetary Comparison Schedules – State Road Fund	81
Budget Basis to GAAP Reconciliations and Disclosure	82
Schedule of Funding Progress – Other Post-Employment Benefits	83
Combining Financial Statements	
Nonmajor Governmental Funds	
Combining Balance Sheets	86
Combining Statements of Revenues, Expenditures and Changes in Fund Balances	88
Proprietary Funds – Internal Service	
Combining Statements of Net Assets	92
Combining Statements of Revenues, Expenses and Changes in Net Assets	93
Combining Statements of Cash Flows	94

Table of Contents

(continued)

	raye
Fiduciary Funds – Agency	
Combining Statements of Assets and Liabilities	97
Combining Statements of Changes in Assets and Liabilities	98
Budgetary Comparison Schedules and Reconciliations – Debt Service and Nonmajor Governmental Funds	
Budgetary Comparison Schedule and Reconciliation – State Road Bond Fund	102
Budgetary Comparison Schedule and Reconciliation – Multimodal Federal Fund	103
Budgetary Comparison Schedule and Reconciliation – State Transportation Fund	104
Budgetary Comparison Schedule and Reconciliation – Aviation Trust Fund	105
Budgetary Comparison Schedule and Reconciliation – State Transportation Assistance Revolving Fund	106
Budgetary Comparison Schedule and Reconciliation – Motor Carrier Services (MCS) Federal Fund	107
Budgetary Comparison Schedule and Reconciliation – Grade Crossing Safety Fund	108
Budgetary Comparison Schedule and Reconciliation – Railroad Expense Fund	109
Budgetary Comparison Schedule and Reconciliation – Highway Safety Fund	110
Budgetary Comparison Schedule and Reconciliation – Motorcycle Safety Fund	111
Statistical Section	
Index to Statistical Section	115
Financial Trends	117
Revenue Capacity	124
Debt Capacity	127
Demographic and Economic Information	132
Operating Information	136
Other Information	
Independent Accountants' Report on Internal Control Over Financial Reporting and on Compliance and Other Matters Based on an Audit of the Financial Statements Performed in Accordance with Government Auditing Standards	145

This page intentionally left blank



This page intentionally left blank



Missouri Department of Transportation

Kevin Keith, Director

105 West Capitol Avenue P.O. Box 270 Jefferson City, Missouri 65102

573.751.2551 Fax: 573.751.6555

1.888.ASK MODOT (275.6636)

September 28, 2012

The Honorable Jay Nixon, Governor Members of the Missouri Legislature Members of the Missouri Highways and Transportation Commission Citizens of the State of Missouri

The Missouri Department of Transportation (MoDOT or the Department) is pleased to submit the Comprehensive Annual Financial Report (CAFR) of the Department for the fiscal year ended June 30, 2012.

Revised Statutes of Missouri, Section 21.795, require the Department, an agency of the state of Missouri, to have a financial statement audit performed by independent certified public accountants annually. In fulfillment of this requirement, as well as bond requirements, the Department prepared this CAFR and contracted with the independent auditing firm of BKD, LLP to audit the financial statements.

The objective of the independent audit is to provide a reasonable assurance the financial statements are free from material misstatement. The independent audit involved examining, on a test basis, evidence supporting the amounts and disclosures in the financial statements, assessing the accounting principles used and significant estimates made by management and evaluating the overall financial statement presentation. The independent auditors concluded, based upon the audit, that there was a reasonable basis for rendering an unqualified opinion and that the Department's financial statements for the fiscal year ended June 30, 2012, are fairly presented, in all material respects, in conformity with accounting principles generally accepted in the United States of America (GAAP). Their report is presented as the first component in the financial section of this report.

GAAP requires management provide a narrative introduction, overview and analysis to accompany the basic financial statements in the form of Management's Discussion and Analysis. This letter of transmittal is designed to complement Management's Discussion and Analysis, which can be found immediately following the report of the independent auditors, and should be read in conjunction with it.

The CAFR comprises all funds from which MoDOT spends including certain other state agencies' spending as allowed by Missouri law. Only MoDOT appropriations are reported for other state of Missouri funds. Responsibility for both the accuracy of the data and the completeness and fairness of the presentation, including all disclosures, rests with the Department.

To provide a reasonable basis for making these representations, the Department has established a comprehensive internal control framework designed to protect the Department's assets from loss, theft, or misuse and to compile reliable information for the preparation of the financial statements in conformity with GAAP. The Department's internal control includes both automated controls, which are an integral component of the financial accounting system, and comprehensive policies and procedures. In addition, the Department's Audits and Investigations Division is an independent audit unit that performs audits of the various districts and divisions of the Department.

Because the cost of internal controls should not outweigh their benefits, the Department's comprehensive framework of internal control has been designed to provide reasonable rather than absolute assurance that the financial statements are free from material misstatements.

To the best of our knowledge and belief, this financial report is complete and reliable in all material respects and is reported in a manner designed to present fairly the financial position and results of operations of the various funds. All disclosures necessary to enable the reader to gain an understanding of the Department's financial activities have been included.

Profile of the Department

MoDOT works to provide a world-class transportation experience that delights our customers and promotes a prosperous Missouri. The Department is responsible for designing, building, operating and maintaining Missouri's transportation system - the seventh largest in the United States with more than 33,500 miles of highway and 10,000 bridges. The Department also works to improve airports, river ports, railroads, public transit systems and pedestrian and bicycle travel.

In 1979, voters of the State passed a constitutional amendment merging the State Highway Department with the Department of Transportation, becoming the Missouri Highways and Transportation Department. In 1996, the Missouri Highways and Transportation Department became the Missouri Department of Transportation by legislative action. The Missouri Highways and Transportation Commission (MHTC or Commission), a six-member bipartisan board, governs the Department. Commission members are appointed by the governor and are confirmed by the Missouri Senate. No more than three commission members may be of the same political party. The Commission appoints the MoDOT director.

The Commission is responsible for the annual update of the Department's five-year Statewide Transportation Improvement Program (STIP) and awards contracts for highway projects. The Commission has authority to issue bonds secured by highway revenues.

As shown on the organizational chart following this letter, the Department is organized in three operating teams:

- The System Delivery team includes central office divisions and MoDOT's seven districts. This team is responsible for design and construction of new highways and facilities, external civil rights, transportation planning and the five-year STIP, maintenance and safety of the existing highway system and all other modes of transportation.
- The System Facilitation team provides support to the Department's districts and divisions, including personnel, workforce diversity, financial services, general services, information systems, motor carriers regulations and registrations, risk management and employee benefits.
- The Organizational Support team is responsible for customer relations, governmental relations, legal counsel, audits and investigations and the overall results of the organization to ensure the Department is accountable to taxpayers.

In March 2010, the Department adopted a Five-Year Direction designed to maintain customer satisfaction. The direction was for the Department to deliver commitments promised to Missouri citizens in the STIP, while maintaining major highways in good condition, improving minor state roads and holding our own on bridges. The Five-Year Direction required significant cost-saving strategies including reducing the number of the Department's salaried employees and operating expenditures. The measures were estimated to save more than \$200.0 million that would be used in achieving the direction.

Faced with a severe decline in funding for transportation and the inability to match federal funds in the future, the Commission in June 2011 adopted a plan that expands on the original Five-Year Direction outlined in March 2010. This new bolder plan, known as the Bolder Five-Year Direction, includes reducing the size of the Department's staff by 1,200, closing 131 facilities, including three district offices, and reducing the equipment it owns by more than 740 pieces. By 2015, the plan will save \$512.0 million that will be used for vital road and bridge projects.

Budgetary Controls

The Commission approves the appropriation request submitted to the State Legislature for all governmental funds reported by MoDOT with the exception of those funds appropriated to other state agencies and to the Office of

Administration for certain fringe benefits. The request is developed with input from the districts and central office divisions. The legal authority of the State Road Fund budget and amendments is the Commission. The legal authority for all other funds rests with the Legislature, taking action on appropriation requests between January and May for the subsequent year's appropriations.

The Department relies on the statewide accounting system to control total expenditures by appropriation, utilizing features in the system to ensure budgetary compliance. An additional budgetary control in place includes management using reports to monitor spending by program, division or appropriation.

Missouri Economy

Missouri employment is continuing to rebound following the recession. Per the Bureau of Labor Statistics, United States Department of Labor, in fiscal year 2012, the unemployment rate declined to 7.1 percent in June 2012. This compares to an unemployment rate of 8.7 percent in June 2011. Compared to the national trend, the Missouri unemployment rate declined more than the United States rate, ending 1.1 percent lower in June of 2012. Employment gains occurred over the previous year in the areas of manufacturing, professional/business services and educational/health services. Personal income in the first quarter of 2012 is continuing to show growth, 2.6 percent over the previous year. Consumer confidence has increased in fiscal year 2012, but still remains fairly low which may impact consumer spending.

MoDOT continues to contribute to the economy in the areas of job creation, personal income growth and new value added to the economy. Based on the 2012-2016 STIP investment of \$4,545.0 million, an analysis estimates that on average, each year the plan creates 8,786 additional jobs paying an average wage of \$27,773 per job, \$366.4 million in new personal income and \$550.0 million in new value added to the economy. Comparing the analysis of the 2011-2015 STIP investment of \$3,842.0 million, which estimates 6,817 jobs created at an average of \$30,875 per job, \$318.3 million in new personal income and \$442.1 million in new value added to the economy, shows the impact to the economy by the increased STIP investment. This increased investment was possible as a result of redirecting savings associated with the Bolder Five-Year Direction to the STIP.

The Department's state fuel tax receipts, the second largest source of transportation revenue, decreased 1.0 percent in 2012 from 2011, and the 2012 state fuel tax receipts are 4.6 percent lower than receipts from 2008, the year with the most receipts in the last five years. Fuel taxes continue to decrease because vehicles continue to be more fuel efficient and people are driving fewer miles. There have been no increases in the state motor fuel tax since 1996 and it is not indexed to keep pace with inflation. Motor vehicle sales tax receipts had strong growth, increasing 5.2 percent from 2011, and motor vehicle and driver licensing fees increased 1.4 percent from 2011. Vehicle and driver licensing fees, similar to motor fuel taxes, are not indexed to keep pace with inflation and no annual registration fee increases have occurred since 1984.

After more than two and a half years of extensions, ten in total, to the federal highway act, Safe Accountable Flexible Efficient Transportation Equity Act – A Legacy for Users (SAFETEA-LU), Congress reached an agreement for a new transportation bill on June 29, 2012. Congress passed Moving Ahead for Progress in the 21st Century (MAP-21), a two-year, \$105.0 billion transportation bill for the nation's transportation projects. The president signed the bill into law on July 6, 2012. While states now have federal transportation funding for a full 27-months, federal gas tax receipts are insufficient to fund the bill. General Fund transfers of \$18.8 billion to the Highway Trust Fund are necessary to fund the bill through September 30, 2014. The Congressional Budget Office (CBO) estimates the Highway Trust Fund's Highway and Transit Accounts will face deficits in federal fiscal year 2015. The impact to Missouri's transportation funding remains uncertain; however, we estimate at least a \$70.0 million reduction annually.

Construction

As of December 2011, 88.1 percent of Missouri's major roadways are in good condition compared to December 2005 when only 61.0 percent were in good condition. This improvement is the result of the Department's unprecedented amount of work. The construction has been possible due to Missouri voters approving Constitutional Amendment 3 in 2004. The amendment provides additional revenue by directing motor vehicle sales and use taxes that formerly were deposited in the State's General Revenue Fund to transportation. In accordance with the language of the constitutional amendment, the revenues are used to repay bonds the Department has issued.

In addition to the work on major highway system roadways, the Department has worked at improving minor roads as well. In December 2011, 71.5 percent of minor highway system roadways were in good condition, up from 60.3 percent in December 2009. The Department continues to find opportunities to invest in minor road improvements with its limited funding.

An unprecedented amount of work was also made possible when the President signed into law the American Recovery and Reinvestment Act (ARRA) in February 2009. This \$787.0 billion act was intended to stimulate the economy and provide jobs to the American public. As of June 30, 2012, the Department has expended \$611.6 million of the \$639.2 million allocated for Missouri's highway infrastructure, on the job training, ferry boat and forest highway projects. In addition, the Department has also expended \$38.1 million for other transportation modes, such as aviation and transit.

As of June 2012, customer satisfaction with MoDOT was 85.0 percent, up from 68.0 percent in 2003. Very satisfied customers are at 23.0 percent, compared to 5.0 percent in 2003. During 2012, the Department awarded 422 new highway and bridge project contracts totaling \$640.9 million. This compares to \$658.1 million, \$1.2 billion and \$1.4 billion in 2011, 2010 and 2009, respectively.

During 2012, the Department completed 299 of the Safe & Sound Bridge Improvement Program bridges, a combined design-build and modified design-bid-build program to replace or rehabilitate 802 small bridges throughout the state. As of June 30, 2012, 755 bridges have been replaced or rehabilitated. The Safe & Sound Bridge Improvement Program is projected to be completed by October 2012, over one year ahead of schedule. Construction started in April 2010 and continued through fiscal year 2012 on the Mississippi River Bridge project, a joint project with Illinois to build a new bridge over the Mississippi River at St. Louis. In addition, the I-64 Daniel Boone Bridge Design-Build project costing \$125.0 million was awarded in July 2012. This project is needed to maintain the existing system by constructing a new westbound bridge over the Missouri River between St. Louis and St. Charles counties to replace an aging structure. The current westbound bridge was built in the mid-1930s and was not designed for interstate level traffic.

Long-term financial planning

The Department's 2013 budget, \$2.22 billion, approved by the Commission in June, is approximately \$269.2 million less than the Department's 2012 budget, with amendments. In fact, the fiscal year 2013 budget is the smallest since fiscal year 2006. With the completion of projects built with Amendment 3 bond proceeds and federal stimulus funds, the construction program continues its decline. Program funds will focus on taking care of the existing transportation system as revenues are insufficient to do more.

The 2013-2017 STIP, approved by the Commission in July, includes \$709.7 million available for highway and bridge right of away and construction awards in 2013, compared to \$647.9 million in 2012. From 2013 through 2017, construction awards average \$699.9 million each year, an increase of approximately \$100.0 million from the average of \$602.0 million in the 2012-2016 STIP. This increase is the result of redirecting savings from the Bolder Five-Year Direction to the STIP. The amount available in 2013 is significantly lower than the average awards of \$1.2 billion for the five years 2006-2010.

The Commission approved the Bolder Five-Year Direction in June 2011. As of June 30, 2012, significant progress has been made in the implementation of this direction. The Department's total number of salaried employees as of June 30, 2012 was 5,104, a total reduction of 1,198 since February 28, 2010. Under the Bolder Five-Year Direction, the goal was to eliminate 131 facilities. As of June 30, 2012, the Commission has conveyed 26 facilities, terminated five leases and vacated 120 facilities. The Department plans to dispose of more than 740 pieces of equipment, including dump trucks, tractors, stripers, loaders, pickups and other equipment. As of June 30, 2012, the Department has 265 fewer pieces of equipment.

The plan projected savings of \$169.0 million as of June 30, 2012 and the Department has realized \$218.0 million in savings as of this date. The savings have been invested in minor road improvements and in the STIP. In addition to monetary savings, the Department continues to explore ways to do things differently to maximize the limited resources the Department has available.

Other Information

The Department is required to undergo an annual Single Audit in accordance with the provisions of the Single Audit Act Amendments of 1996 and the U.S. Office of Management and Budget Circular A-133, "Audits of States, Local Governments and Non-Profit Organizations." The Department's information will be included in the state of Missouri's Single Audit for the fiscal year ended June 30, 2012.

Acknowledgements

This CAFR is published to demonstrate our intention to maintain the highest quality standards of public accountability. This report could not have been published without the dedicated efforts of MoDOT employees. The commitment, professionalism and dedicated efforts of the Financial Services Division staff contributed significantly to the timely preparation of the 2012 report.

Respectfully submitted,

Kevin Keith Director Roberta Broeker, CPA Chief Financial Officer

oberto Brocker

Principal Officials

as of June 30, 2012

	าiss	

Rudolph E. Farber Chairman Grace M. Nichols Vice Chairman Lloyd J. Carmichael Member Stephen R. Miller Member Kenneth H. Suelthaus Member Pam Harlan Secretary

MoDOT

Kevin Keith Director **Dave Nichols** Chief Engineer Chief Financial Officer Roberta Broeker Don Hillis Assistant Chief Engineer Rich Tiemeyer **Chief Counsel** Bill Rogers Director of Audits and Investigations

Dennis Heckman

State Bridge Engineer

Dave Ahlvers State Construction and Materials Engineer

Mara Campbell **Customer Relations Director** Kathy Harvey State Design Engineer

Rudy Nickens **Equal Opportunity and Diversity Director**

Lester Woods External Civil Rights Director Brenda Morris Financial Services Director Debbie Rickard General Services Director Jay Wunderlich Governmental Relations Director Micki Knudsen **Human Resources Director** Beth Ring Information Systems Director Jan Skouby Motor Carrier Services Director Michelle Teel Multimodal Operations Director Jeff Padgett Risk and Benefits Management Director

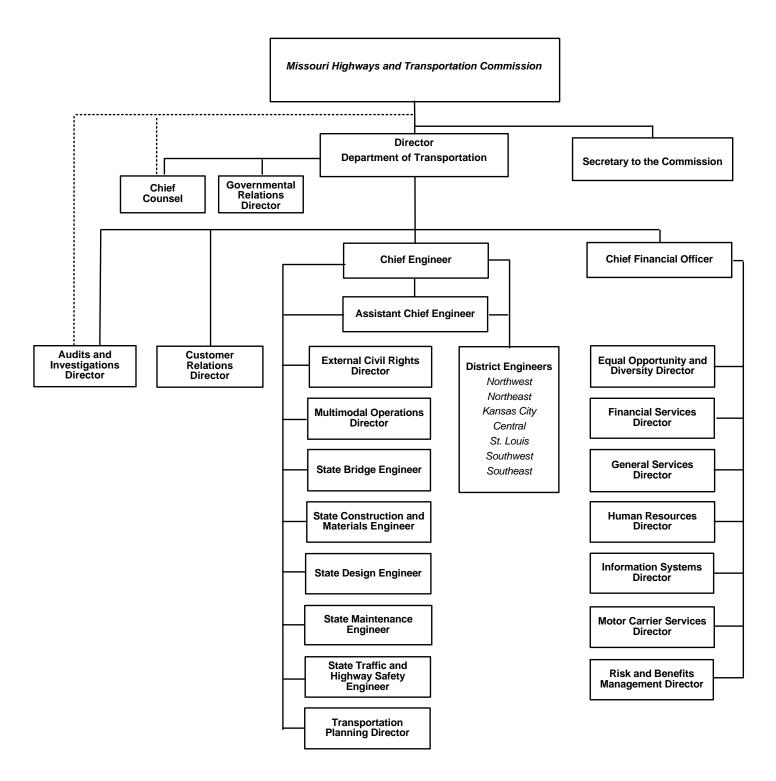
Eileen Rackers State Traffic and Highway Safety Engineer Machelle Watkins State Transportation Planning Director

Districts

Northwest District Engineer Don Wichern Northeast District Engineer Paula Gough Kansas City District Engineer Dan Niec Dave Silvester Central District Engineer Ed Hassinger St. Louis District Engineer Rebecca Baltz Southwest District Engineer Mark Shelton Southeast District Engineer

Organizational Chart

June 30, 2012



The System Delivery team reports to the Chief Engineer.

The System Facilitation team reports to the Chief Financial Officer.

The Organizational Support team reports to the Director.



This page intentionally left blank



This page intentionally left blank





Independent Accountants' Report on Financial Statements and Supplementary Information

Missouri Highways and Transportation Commission Missouri Department of Transportation Jefferson City, Missouri

We have audited the accompanying financial statements of the governmental activities, each major fund, and the aggregate remaining fund information of the Missouri Department of Transportation (Department) as of and for the years ended June 30, 2012 and 2011, which collectively comprise the Department's basic financial statements as listed in the table of contents. These financial statements are the responsibility of the Department's management. Our responsibility is to express opinions on these financial statements based on our audits.

We conducted our audits in accordance with auditing standards generally accepted in the United States of America and the standards applicable to financial audits contained in *Government Auditing Standards*, issued by the Comptroller General of the United States. Those standards require that we plan and perform the audit to obtain reasonable assurance about whether the financial statements are free of material misstatement. An audit includes examining, on a test basis, evidence supporting the amounts and disclosures in the financial statements. An audit also includes assessing the accounting principles used and significant estimates made by management, as well as evaluating the overall financial statement presentation. We believe that our audits provide a reasonable basis for our opinions.

As discussed in *Note 1*, the financial statements of the Missouri Department of Transportation are intended to present the financial position, the changes in financial position and cash flows, where applicable, of only that portion of the governmental activities, each major fund and the aggregate remaining fund information of the State of Missouri that is attributable to the transactions of the Department. They do not purport to, and do not, present fairly the financial position of the State of Missouri as of June 30, 2012 and 2011, and the changes in its financial position and cash flows, where applicable, for the years then ended in conformity with accounting principles generally accepted in the United States of America.

In our opinion, the financial statements referred to above present fairly, in all material respects, the respective financial position of the governmental activities, each major fund, and the aggregate remaining fund information of the Missouri Department of Transportation as of June 30, 2012 and 2011, and the respective changes in financial position and cash flows, where applicable, thereof for the years then ended in conformity with accounting principles generally accepted in the United States of America.



Missouri Highways and Transportation Commission Missouri Department of Transportation Page 2

In accordance with Government Auditing Standards, we have also issued our report dated September 28, 2012, on our consideration of the Department's internal control over financial reporting and our tests of its compliance with certain provisions of laws, regulations, contracts and grant agreements and other matters. The purpose of that report is to describe the scope of our testing of internal control over financial reporting and compliance and the results of that testing, and not to provide an opinion on the internal control over financial reporting or on compliance. That report is an integral part of an audit performed in accordance with Government Auditing Standards and should be considered in assessing the results of our audit.

Accounting principles generally accepted in the United States of America require that the management's discussion and analysis and budgetary and postemployment benefit information listed in the table of contents be presented to supplement the basic financial statements. Such information, although not part of the basic financial statements, is required by the Governmental Accounting Standards Board, who considers it to be an essential part of financial reporting for placing the basic financial statements in an appropriate operational, economic or historical context. We have applied certain limited procedures to the required supplementary information in accordance with auditing standards generally accepted in the United States of America, which consisted of inquiries of management about the methods of preparing the information and comparing the information for consistency with management's responses to our inquiries, the basic financial statements and other knowledge we obtained during our audit of the basic financial statements. We do not express an opinion or provide any assurance on the information because the limited procedures do not provide us with sufficient evidence to express an opinion or provide any assurance.

Our audits were performed for the purpose of forming opinions on the basic financial statements as a whole. The combining financial statements and the budgetary comparison schedules and reconciliations – debt service and nonmajor governmental funds, the introductory and statistical sections listed in the table of contents are presented for purposes of additional analysis and are not a required part of the basic financial statements. Such information has not been subjected to the auditing procedures applied in the audit of the basic financial statements, and accordingly, we do not express an opinion or provide any assurance on it.

BKDup

September 28, 2012

Management's Discussion and Analysis

Management's Discussion and Analysis

The following section of our annual financial report presents our discussion and analysis of the Department's (or MoDOT's) financial performance during the year. It is intended to assist you in understanding how the various statements relate to each other and provide an objective and easily readable analysis of the Department's financial activities based on currently known facts, decisions and conditions. We encourage readers to consider the information presented here in conjunction with the letter of transmittal included in the introductory section and information presented in the Department's financial statements and notes, which follow this section.

FINANCIAL HIGHLIGHTS

Government-wide Highlights

- The net assets of the Department at the close of the fiscal year were \$26.6 billion, compared to \$26.0 billion at 2011. Of this amount, \$1.0 billion represents the amount available for highways and transportation uses, compared to \$1.4 billion in 2011. This represents a 24.7 percent decrease in the amount available for highways and transportation uses from 2011 compared to a 41.1 percent increase in 2011 from 2010.
- The Department's capital assets totaled \$28.7 billion and \$27.9 billion for fiscal years 2012 and 2011, respectively, comprising the majority of noncurrent assts. This represents a 2.8 percent increase compared to a 1.8 percent increase in 2011 from 2010. The Department's investment in capital assets, net of related debt, is \$25.5 billion compared to \$24.6 billion in 2011.
- Non-current liabilities of the Department total \$3.4 billion at June 30, 2012, compared to \$3.5 billion at 2011. This decrease of \$0.1 billion is the same as the decrease in non-current liabilities in 2011 from 2010.

Fund Highlights

- As of the close of the fiscal year, the Department's *governmental funds* reported combined ending fund balances of \$1.3 billion, compared to \$1.6 billion in 2011. The decrease of \$0.3 billion is compared to no decrease from 2011 to 2010.
- Approximately 96.7 percent of the Department's governmental fund balances, or \$1.25 billion, are available for spending at the
 Department's discretion in accordance with the purpose of the funds, compared to 97.1 percent, or \$1.57 billion, in 2011.
 The remaining nonspendable fund balance is inventories of \$45.8 million, compared to \$46.7 million in 2011. At June 30, 2012,
 there was \$2.9 million of unassigned (negative) fund balance due to the timing of receipts, while the corresponding
 expenditures were recorded as incurred.
- The proprietary funds reported combined net assets of \$23.7 million at the close of the fiscal year, compared to \$11.5 million in 2011. This increase is primarily the result of decreases in highway liability self-insurance claims. Restricted investments at the close of both years totaled \$0.3 million, resulting in unrestricted net assets of \$23.4 million and \$11.2 million for fiscal years 2012 and 2011, respectively.

OVERVIEW OF THE FINANCIAL STATEMENTS

This discussion and analysis is an introduction to the Department's basic financial statements, which include three components: (1) *government-wide financial statements*, (2) *fund financial statements* and (3) *notes to the financial statements*. This section also contains required supplementary information and combining financial statements.

Government-wide Financial Statements (Reporting the Department as a Whole)

The government-wide financial statements are designed to provide readers an overall picture of the Department's financial position. The statements provide both current and noncurrent information about the Department's financial status, which assist the reader in assessing the Department's economic condition at the end of the fiscal year. These statements are prepared using the economic resources measurement focus and the accrual basis of accounting, which are similar to methods followed by most private-sector businesses. These statements take into account all of the current year's revenues and expenses, even if the related cash has not been received or paid. The government-wide financial statements include two statements: the Statements of Net Assets and the Statements of Activities. These statements take a much longer view of the Department's finances than do the fund-level statements.

- The Statements of Net Assets combine and consolidate all of the Department's assets and liabilities, except fiduciary funds, with the difference between the two reported as "net assets". This includes current financial resources, capital assets and long-term obligations. Over time, increases or decreases in the net assets indicate whether the Department's financial health is improving or deteriorating, respectively. Fiduciary fund resources are not reported, as they are not available to support Department programs.
- The Statements of Activities present information showing how the Department's net assets changed during the fiscal year. The Department reports changes in net assets as soon as the event giving rise to the change occurs, regardless of the timing of the related cash flows. Thus revenues and expenses are reported in the statements for some items that will result in cash flows in future fiscal periods (e.g., uncollected taxes and earned but unused compensated absences).

The Department's basic services are reported as governmental activities, including administration, fleet, facilities and information systems, maintenance, construction, other modal systems and other activities. Taxes, fees and federal grants finance most of these activities.

This report includes two schedules that reconcile the amounts reported on the governmental fund financial statements (prepared using the modified accrual basis of accounting and current financial resources measurement focus) with the governmental activities on the appropriate government-wide statements (prepared using the accrual basis of accounting and economic resources measurement focus). The following summarizes the impact of utilizing Governmental Accounting Standards Board (GASB) Statement 34 reporting:

- Other long-term assets that are not available to pay for current period expenditures are not reported on governmental fund statements.
- Internal service fund activities are reported as governmental activities on the government-wide statements, but reported separately as proprietary funds in the fund financial statements.
- Bond issuance costs are capitalized and amortized to expense as governmental activities, but reported as expenditures in the
 governmental fund statements.
- Unless currently due and payable, long-term liabilities, such as capital lease obligations, compensated absences and others, appear as liabilities only on the government-wide statements.
- Capital outlay spending results in capital assets on the government-wide statements, but is reported as expenditures on the governmental fund statements.
- Bond, note and capital lease issuances result in liabilities on the government-wide statements, but are recorded as other financing sources on the governmental fund statements.
- Certain other outflows represent either increases or decreases in liabilities on the government-wide statements, but are reported as expenditures on the governmental fund statements.

Fund Financial Statements (Reporting the Department's Major Funds)

The fund financial statements provide detailed information about the major individual funds. A fund is an accounting entity with a self-balancing set of accounts the Department uses to keep track of specific sources of funding and spending for a particular purpose. The Department, like other state and local governments, uses fund accounting to ensure and demonstrate compliance with finance-related legal and contractual requirements. All of the funds of the Department can be divided into three categories: governmental funds, proprietary funds and fiduciary funds. It is important to note these fund categories use different accounting approaches and should be interpreted differently.

• Governmental Funds Most of the basic services provided by the Department are reported in governmental funds. Reporting focuses on how financial resources flow in and out of the funds, and amounts remaining at year-end for future spending. Governmental funds are accounted for using the modified accrual basis of accounting, which measures cash and other assets that can be readily converted to cash. These statements provide a detailed short-term view of the Department's general governmental operations and the basic services it provides. This information should help determine whether there are more or less current financial resources available for the Department's current needs. Because the focus of governmental fund financial statements is narrower than that of government-wide financial statements, it is useful to compare these statements with the governmental activities information presented in the government-wide financial statements. By doing so, readers may better understand the long-term impact of the government's short-term financing decisions. Both the governmental fund Balance Sheets and the governmental fund Statements of Revenues, Expenditures and Changes in Fund Balances provide a reconciliation to facilitate a comparison between governmental funds and governmental activities in the government-wide statements. These reconciliations are presented on the page immediately following the governmental fund financial statements.

The Department reports three major governmental funds. Information is presented separately in the governmental funds Balance Sheets and the governmental funds Statements of Revenues, Expenditures and Changes in Fund Balances for the State Highways and Transportation Department Fund (Highway Fund), the State Road Fund (Road Fund) and the State Road Bond Fund. The Highway and Road funds are special revenue funds used to account for the proceeds of specific revenue sources that are legally restricted to expenditures for specified purposes. The State Road Bond Fund is a debt service fund, which was constitutionally established to receive monies from the state's motor vehicle sales tax and is used to fund the repayment of bonds. Data from other funds are combined into a single, aggregated presentation as nonmajor governmental funds. Examples of the nonmajor funds include statutorily established funds for multimodal activities. Individual fund data for each of these nonmajor governmental funds is provided within combining financial statements following the Notes to the Financial Statements.

Proprietary Funds When the Department charges customers for some of the services it provides, whether to outside
customers, other agencies, or to units within the Department, these funds are reported in proprietary funds. These funds are
used to show activities that operate more like those found in the private sector and utilize full accrual accounting, like the
government-wide statements.

The Department has two internal service funds: MHTC Self-Insurance Plan and the MoDOT and Missouri State Highway Patrol (MSHP) Medical and Life Insurance Plan. Individual data for each of these funds is provided within the combining financial statements following the Notes to the Financial Statements. Internal service fund activities are reported as governmental activities on the government-wide statements with eliminations made to remove the effect of the interfund activity.

• **Fiduciary Funds** Fiduciary funds are used to account for resources held for the benefit of parties outside the Department. These funds are not reflected in the government-wide financial statements because the resources of these funds are not available to support the Department's activities. These agency funds account for monies held on behalf of various political subdivisions and other interested parties.

Notes to the Financial Statements

The *Notes to the Financial Statements* provide additional information that is essential to a full understanding of the data provided in the government-wide and fund financial statements. The notes to the financial statements, which discuss particular accounts in more detail, can be found immediately following the fiduciary funds Statements of Assets and Liabilities.

Required Supplementary Information

A section of *Required Supplementary Information* follows the Notes to the Financial Statements. This section includes budgetary comparisons and a separate reconciliation between the fund balances for budgetary purposes and the fund balances as presented for the major special revenue funds in the governmental fund financial statements. The Budgetary Comparison has been provided for the Department's two major special revenue funds to demonstrate compliance with this budget. The legal authority for approval of the Department's budget and amendments for all funds, except the Road Fund, rests with the State Legislature. The authority for the Road Fund rests with the Commission.

Also included is a schedule that reports information about the funding progress of the MoDOT and MSHP Medical and Life Insurance Plan.

Combining Statements

The Combining Statements section presents statements reporting individual and total columns for nonmajor governmental funds, proprietary (internal service) funds and fiduciary (agency) funds. This information is presented only in summary form in the basic financial statements.

Budgetary Comparison Schedules and Reconciliations

The Budgetary Comparison Schedules and Reconciliations section includes budgetary comparisons and reconciliations between the fund balances for budgetary purposes and the fund balances as presented for the major debt service and nonmajor special revenue funds in the governmental fund financial statements. The legal authority for approval of these budgets and amendments rests with the State Legislature.

GOVERNMENT-WIDE FINANCIAL ANALYSIS

Statements of Net Assets

As noted earlier, net assets may serve over time as a useful indicator of the Department's financial health. The following tables, graphs and analyses discuss the financial position and changes in financial position for the Department as a whole as of and for the fiscal years ended June 30, 2012, 2011 and 2010. The Department's combined net assets increased \$580.0 million over the course of this fiscal year's operations, an increase of 2.2 percent. This compares to an increase of \$612.0 million in 2011 from 2010.

The following table reflects the condensed financial information derived from the Statements of Net Assets as of June 30, 2012, 2011 and 2010:

(Amounts in millions)				Percent Change
	2012	2011	2010	2012-2011
Assets				
Current and other assets	\$ 1,643	\$ 1,957	\$ 1,947	(16.0)%
Capital assets, net	<u>28,712</u>	<u>27,937</u>	<u>27,449</u>	2.8
Total assets	<u>30,355</u>	<u>29,894</u>	<u>29,396</u>	1.5
Liabilities				
Current liabilities	415	408	433	1.7
Noncurrent liabilities	3,366	3,492	3,581	(3.6)
Total liabilities	3,781	3,900	4,014	(3.1)
Net Assets				
Investment in capital assets net of related debt	25,528	24,604	24,397	3.8
Restricted (internal service fund requirements and	,	•	,	
highways and transportation uses)	<u>1,046</u>	1,390	<u>985</u>	(24.7)
Total net assets	\$ <u>26,574</u>	\$ <u>25,994</u>	\$ <u>25,382</u>	2.2 %
J , , , , , , , , , , , , , , , , , , ,				, ,

The total assets of the Department were \$30.4 billion, while total liabilities were \$3.8 billion, resulting in a net asset balance of \$26.6 billion. By far, the largest portion of the Department's net assets, \$25.5 billion, 96.1 percent, was invested in capital assets (i.e., land, buildings, equipment, infrastructure and other), less any related debt outstanding that was needed to acquire or construct the assets. The Department uses capital assets to provide services to citizens; consequently, these assets are not available for future spending. Although the Department's investment in capital assets is reported net of related debt, it should be noted that the resources needed to repay this debt must be provided from other sources, since the capital assets themselves cannot be used to liquidate the liabilities.

Total assets increased \$0.5 billion in 2012, the same as the increase in 2011 from 2010. Total liabilities decreased \$0.1 billion in 2012 compared to the same decrease in 2011 from 2010. The Department did not issue new long-term debt while making debt payments subsequently decreasing liabilities and current and other assets.

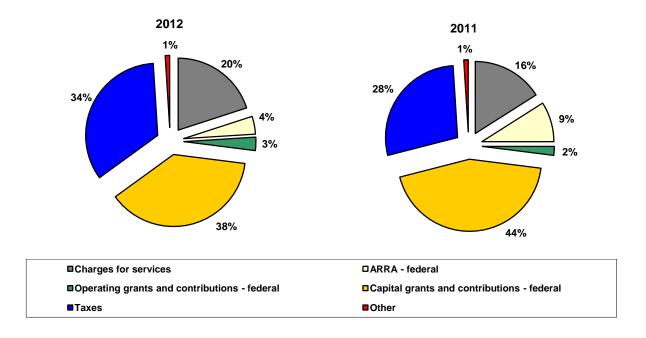
Statements of Activities

The following condensed financial information was derived from the government-wide Statements of Activities and reflects how the Department's net assets changed during the year, compared to the prior year. The information is for the fiscal years ended June 30, 2012, 2011 and 2010.

(Amounts in millions)				Percent
	2012	2011	2010	Change 2012-2011
Revenues	2012	2011	2010	2012-2011
Program revenues				
Charges for services	\$ 452	\$ 458	\$ 423	(1.3)%
American Recovery and Reinvestment Act	99	249	298	(60.2)
Operating grants and contributions – federal				()
government	74	58	84	27.6
Capital grants and contributions – federal				
government	861	1,228	974	(29.9)
General revenues		,		` ,
Taxes	788	769	754	2.5
Investment earnings	13	14	12	(7.1)
Miscellaneous	8	7	(4)	14.3
Total revenues	2,295	2,783	2,541	(17.5)
Expenses				
Program expenses				
Administration	30	33	34	(9.1)
Fleet, facilities and information systems	37	45	55	(17.8)
Maintenance	390	412	434	(5.3)
Construction	321	319	268	0.6
Multimodal operations	68	65	110	4.6)
Interest on debt	144	148	138	(2.7)
Other state agencies	215	199	178	8.0
Self-insurance (workers' compensation and				
liability)	14	29	32	(51.7)
Medical and life insurance	97	94	91	3.2
Other post-employment benefits	76	79	83	(3.8)
Depreciation on assets	<u>323</u>	<u>748</u>	<u>876</u>	(56.8)
Total expenses	<u>1,715</u>	<u>2,171</u>	2,299	(21.0)
Changes in net assets	580	612	242	(5.2)
Net assets, beginning of year	25,994	25,382	25,140	2.4
Net assets, end of year	\$ <u>26,574</u>	\$ <u>25,994</u>	\$ <u>25,382</u>	2.2 %

Governmental Activities

The following chart depicts revenues of the governmental activities, as a percent, for the fiscal years ended June 30, 2012 and 2011:



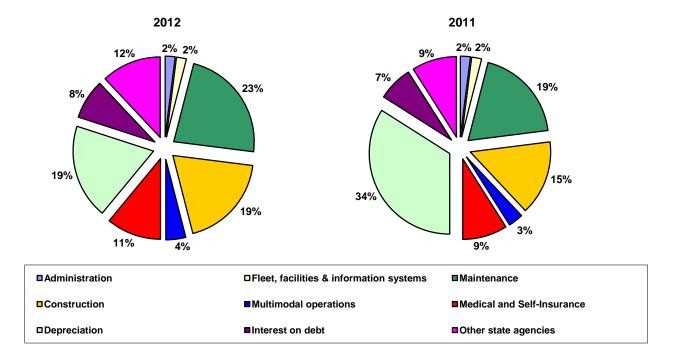
Revenues for the year decreased \$488.0 million compared to an increase of \$242.0 million in 2011 from 2010. Federal grants revenue, including American Recovery and Reinvestment Act (ARRA), operating grants and contributions, and capital grants and contributions, decreased \$501.0 million from 2011. Federal reimbursement has varied from year to year as a result of continuing resolutions passed by Congress since the September 30, 2009 expiration of SAFETEA-LU. In addition, although some ARRA projects are still in progress, most are completed resulting in decreased reimbursement. The following three revenue sources provided \$2.1 billion, or 91.5 percent, of the Department's revenues:

- Charges for services, including licenses, fees, permits and cost reimbursements: \$452.0 million
- Sales, use and fuel taxes: \$788.0 million
- Federal Highway Administration capital grants: \$861.0 million

In 2011, these same revenue sources provided \$2.5 billion, or 88.2 percent, of the Department's revenues.

While motor fuel taxes declined, motor vehicle and drivers' licenses, fees and permits, and motor vehicle sales and use taxes have grown in 2012. Overall, state transportation funding remains relatively flat because of the weakened housing and credit markets, fluctuating fuel prices and slower employment.

The following chart depicts expenses of the governmental activities for the fiscal years ended June 30, 2012 and 2011.



Expenses for the year decreased \$456.0 million, or 21.0 percent. Depreciation on assets, primarily infrastructure, has decreased \$425.0 million. As the aging infrastructure becomes fully depreciated, the depreciation decreases resulting in reduced depreciation expense. The amount of fully depreciated assets compared to the additions of infrastructure assets also contributed to the decrease. With the implementation of the Department's Bolder Five-Year Direction, a decrease in the fleet, facilities and information systems program, \$8.0 million, and in the maintenance program, \$22.0 million provided funds to be redistributed to construction. Construction activities remained level with the redistribution, \$321.0 million in fiscal year 2012 compared to \$319.0 million in fiscal year 2011.

The Department's expenses for construction and maintenance of the state's highway system totaled \$711.0 million and \$731.0 million in 2012 and 2011, respectively. This represents 41.5 percent and 33.7 percent of the total expenses for 2012 and 2011, respectively.

FUND FINANCIAL ANALYSIS

As previously mentioned, the Department uses fund accounting to ensure and demonstrate compliance with budgetary and legal requirements. The following is a brief discussion of highlights from the fund financial statements. The purpose of the Department's governmental fund financial statements is to provide information on near-term inflows, outflows and balances of spendable resources.

Governmental Funds

At the end of the fiscal year, the fund balances of the governmental funds totaled \$1.3 billion, a decrease of \$321.9 million from the previous year. This compares to an increase of \$1.0 million in 2011 from 2010. Revenues from the federal government decreased \$355.1 million from 2011 because continuing resolutions caused the reimbursement pattern to vary from year to year. The Department spent \$152.0 million less in 2012. This change is a combination of decreases in capital outlays, \$137.0 million; debt service, \$30.7 million; maintenance, \$9.7 million; administration and fleet, facilities and information systems, \$10.2 million; and a combination of increases from construction, \$15.8 million; other state agencies, \$16.4 million; and multimodal, \$3.4 million. These changes reflect the implementation of the Bolder Five-Year Direction and the completion of ARRA projects. Other financing sources decreased \$5.5 million primarily because no capital leases were issued and many were paid in full in 2012.

State Highways and Transportation Department Fund: The Highway Fund was established by statute to receive revenues derived from the use of state highways. The fund pays the costs incurred to collect revenues received and to administer and enforce state motor vehicle laws and traffic regulations. As shown on the Balance Sheets, the fund ended the fiscal year with assets of \$122.0 million, liabilities of \$11.8 million and a restricted fund balance of \$110.1 million. Amendment 3 included not only a change in revenue allocation, but also changed the Department's expenditure funding. As a result of Amendment 3, the Department's expenditures, with the exception of Motor Carrier Services refunds, are paid from the Road Fund. The Constitution requires the balance of funds remaining after other state agency expenditures be transferred to the Road Fund.

As shown on the Statements of Revenues, Expenditures and Changes in Fund Balances of the governmental funds, the Highway Fund had \$739.3 million in revenues, an increase of \$4.4 million from 2011. In 2011, revenues were \$3.8 million less than 2010. As can be seen by the slight increase, the effects of the recession still linger.

State Road Fund: The Road Fund was constitutionally established to receive monies from the motor vehicle sales tax, the federal government and other revenues. This is the primary operating fund of the Department and pays to construct, improve and maintain the state highway system and to administer the Commission and the Department. The fund ended the year with assets of \$1.3 billion, a decrease of \$336.3 million from 2011. This compares to a decrease in 2011 of \$0.8 million from 2010. Liabilities totaled \$171.8 million, a decrease of \$4.9 million from 2011; and fund balances totaled \$1.1 billion, a decrease of \$331.5 million from 2011 compared to a decrease of \$4.8 million in 2011 from 2010.

State Road Bond Fund: The Bond Fund was constitutionally established to receive monies from the state's motor vehicle sales tax. Monies are used to fund the repayment of bonds issued by the Commission. The fund was established in fiscal year 2006 as a debt service fund. At the end of this fiscal year, total assets were \$42.4 million, compared to \$35.1 million in 2011. The Bond Fund reflects the increase in motor vehicle sales tax revenue. The ARRA revenue represents the federal government subsidy received for the Build America Bonds issued in 2010. Expenditures of the Bond Fund were \$107.3 million in 2012 compared to \$97.9 million in 2011, as revenues were used to repay bonds.

Proprietary Funds

The Department's internal service funds consist of the MHTC Self-Insurance Fund (workers' compensation, fleet liability and general liability) and the MoDOT and MSHP Medical and Life Insurance Plan. The self-insurance fund receives premiums from the Department for fleet and general liability claims, and from the Department, MSHP and MoDOT and Patrol Employees' Retirement System (MPERS) for workers' compensation claims. The Department, MSHP, MPERS and employees of those agencies pay premiums to the medical and life insurance fund.

As shown on the Statements of Net Assets – Proprietary Funds, the total assets increased \$8.6 million in 2012 compared to an increase of \$9.7 million in 2011. Total current liabilities of the proprietary funds at 2012 were \$45.4 million, a decrease of \$1.2 million from 2011. In 2011, total current liabilities of the proprietary funds increased \$5.3 million from 2010. Total pending self-insurance claims and incurred but not reported claims decreased \$2.1 million compared to an \$8.0 million increase in 2011 from 2010.

Total net assets of the internal service funds increased \$12.2 million at the end of the current fiscal year to \$23.7 million compared to an increase of \$0.6 million in 2011 from 2010. Highway general liability expenses decreased \$13.5 million. Fiscal year 2011 included vehicle accidents including a fatality and four serious injuries as well as two motorcycle accidents with serious injuries.

The largest operating expenses of the proprietary funds, medical and prescription drug benefits, totaled \$105.7 million compared to \$103.3 million in 2011. This accounts for 79.6 percent of the total operating expenses, compared to 70.6 percent in 2011. This \$2.4 million increase compares to a \$3.4 million increase in 2011 from 2010. The medical benefits plan actuaries projected the growth rate at approximately 7.6 percent; however, the actual was approximately 3.0 percent.

Fiduciary Funds

The Department's agency funds are used to account for monies held on behalf of various political subdivisions and other interested parties. These funds act as clearing accounts and thus do not have net assets.

SIGNIFICANT EVENTS FOR THE YEAR ENDED JUNE 30, 2012

Faced with a possible severe decline in funding for transportation and the inability to match federal funds in the future, the Commission in June 2011 adopted a plan that expands on the original Five-Year Direction outlined in March 2010. This new bolder plan includes reducing the size of the Department's staff by 1,200, closing 131 facilities, including three district offices and reducing the equipment it owns by more than 740 pieces. By 2015, the plan will save \$512.0 million that will be used for vital road and bridge projects.

As of June 30, 2012, significant progress has been made in the implementation of the Bolder Five-Year Direction. The Department's total number of salaried employees as of June 30, 2012 was 5,104, a total reduction of 1,198 employees since February 28, 2010. As of June 30, 2012, the commission has conveyed 26 facilities, terminated five leases and vacated 120 facilities and has 265 fewer pieces of equipment. The plan projected savings of \$169.0 million as of June 30, 2012 and the Department has realized \$218.0 million savings as of this date. The savings have been invested in minor road improvements and in the STIP. In addition to monetary savings, the Department continues to explore ways to do things differently to maximize the limited resources the Department has available.

The Safe & Sound Bridge Improvement Program is a two-pronged program to improve 802 of the state's lowest rated bridges. Of the 802 total, 248 bridges were identified for rehabilitation and the remaining 554 for full replacement through a design-build contract. As of June 30 2012, 755 bridges have been replaced or rehabilitated. The project is scheduled for completion by October 2012, over one year ahead of schedule.

On February 28, 2008 the Department entered into an Agreement with the state of Illinois, through the Illinois Department of Transportation, to design and construct a new 4-lane Mississippi River bridge and approaches in Illinois and Missouri. The project, identified as the New Mississippi River Bridge, includes the main span, as well as Missouri and Illinois approaches, interchanges in both Missouri and Illinois, relocation of Illinois Route 3 and a tri-level in Illinois. The total estimated cost of the project at June 30, 2012 is \$694.8 million, with Missouri and Illinois participating in the main span and approaches at 32.5 percent and 67.5 percent, respectively. The main span and approaches are under contract. All projects, except Illinois Route 3, are planned for completion by early calendar year 2014.

Additional federal revenues became available to all states when the President signed ARRA into law. As of June 30, 2012, on a cash basis, the Department has expended \$611.6 million of the \$639.2 million allocated for Missouri's highway infrastructure, on the job training, ferry boat and forest highway projects. In addition, the Department has also expended \$38.1 million for other transportation modes, such as aviation and transit.

The Department, like other entities, has been impacted by increased costs of petroleum products utilized in daily maintenance operations. However, construction project bid amounts and subsequent awards have been at less than programmed amounts. The Department has successfully used a variety of innovations, which focus on getting the most value for each tax dollar, better, faster and cheaper than ever before. Innovations include:

- practical design, governed by three ground rules safety, communication and quality delivers "good" projects everywhere, instead of "perfect" projects somewhere;
- value engineering, a systematic process to review and provide recommendations to improve value while addressing the project's purpose and need;
- alternate bidding of materials on specific projects;
- · alternate technical concepts allowing the bidder to propose designs with bid submittal; and
- · packaging of bids to increase competition among bidders.

As a result of approaching projects using innovative concepts, projects totaling \$977.9 million were completed in 2012 at 10.43 percent under the programmed cost. The Department is recognized nationally by other departments of transportation for the Department's performance management system and practical design efforts.

For the sixth year in a row, Missouri reduced its highway fatalities. The calendar year 2011 number, 785, is the lowest since the late 1940s. This is a huge accomplishment considering the dramatic differences between now and the late 1940s; increased population, number of miles traveled and number of registered vehicles. These lives have been saved because the agencies trying to save lives are working together. The Department has made significant safety improvements through its construction program and also administers the State's federal highway safety grant program, working closely with other safety advocates to make roads and work zones safer and change driver behavior.

CAPITAL ASSETS AND DEBT ADMINISTRATION

Capital Assets

The Department's investment in capital assets for its governmental activities as of June 30, 2012, totals \$51.8 billion, with accumulated depreciation of \$23.1 billion and a net value of \$28.7 billion. The net value represents an increase of \$775.7 million from fiscal year 2011, compared to an increase of \$488.3 million in 2011 from 2010. Depreciation charges totaled \$323.2 million in fiscal year 2012, compared to \$747.7 million in 2011. As the aging infrastructure becomes fully depreciated, the depreciation decreases resulting in reduced depreciation expense. The amount of fully depreciated assets compared to the additions of infrastructure assets also contributed to the decrease. These assets are summarized in the table below. Additional information about the Department's capital assets is presented in the Notes to the Financial Statements.

(Amounts in millions)				Percent
	2012	2011	2010	Change 2012-2011
Land and permanent easements	\$ 2,477	\$ 2,477	\$ 2,448	%
Software in progress	1	1	1	
Construction in progress	152	126	164	20.6
Infrastructure in progress	3,006	3,157	2,726	4.8
Land improvements	15	15	7	
Buildings	164	168	152	(2.4)
Software	5	4	4	25.0
Vehicles and equipment	173	188	190	(8.0)
Temporary easements	2	3	5	(33.3)
Infrastructure	22,717	21,798	21,752	` 4.2 [´]
Total	\$ <u>28,712</u>	\$ <u>27,937</u>	\$ <u>27,449</u>	2.8 %

As provided by generally accepted accounting principles (GAAP), the Department records its infrastructure assets at actual or estimated historical cost. Included in infrastructure are more than 33,500 miles of highways and 10,000 bridges that the Department is responsible for maintaining.

The STIP sets the specific construction projects the Department will undertake in the next five years. It covers highways and bridges, transit, aviation, rail, waterways, enhancements and other projects. The program, updated annually, is dynamic with adjustments made to project plans during the life of the STIP based on needs and goals of the Department. The Commission approves amendments during the fiscal year as circumstances require.

Debt Administration

The following table presents a summary of the Department's long-term obligations for governmental activities. Additional information about the Department's long-term obligations is presented in the Notes to the Financial Statements.

	2012	<u>2011</u>	2010	Percent Change 2012-2011
State road bonds	\$3,072	\$3,205	\$3,353	(4.1)%
Premium on bonds and deferred refunding Advances from other entities and	82	96	98	(14.6)
State of Missouri component units	28	24	33	16.7
Capital lease obligations	2	8	14	(75.0)
Compensated absences	33	37	38	(10.8)
Other liabilities	3	10	4	(70.0)
Total obligations	3,220	3,380	3,540	(4.7)
Current portion of obligations	<u> 187</u>	<u>168</u>	<u>179</u>	(11.3)
Total noncurrent obligations	\$ <u>3,033</u>	\$ <u>3,212</u>	\$ <u>3,361</u>	(5.6)%

The Department's total obligations, excluding pending self-insurance claims and incurred but unreported claims, decreased \$160.0 million from 2011, compared to a decrease of \$160.0 million in 2011 from 2010. At the end of the current fiscal year, state road bonds total \$3.1 billion, or 95.4 percent, of the total obligations. Revenues collected under Article IV, Section 30(a) and (b) of the Missouri Constitution and revenues collected from federal highway reimbursements secure the bonds. These revenues are state highway user fees, including fuel taxes, sales and use taxes, licenses and fees and federal highway reimbursements.

The advances from other entities and state of Missouri component units are related to construction projects accelerated to meet the needs of the users. Principal payments are due on various dates through fiscal year 2033.

The Department has entered into various capital lease obligations. The lease-purchase agreements provide a means of financing office and heavy equipment. In addition to equipment lease-purchase agreements, the Department entered into an agreement for an office facility to accommodate the consolidation of motor carrier services in fiscal year 2005. Capital lease payments mature on various dates through fiscal year 2020.

RECENT EVENTS AND FUTURE BUDGETS

The Department's fiscal year 2013 budget for all funds was approved by the Legislature in May 2012 and signed into law by the Governor in June 2012. The fund level is the legal level of control for the Road Fund, with approval of the Road Fund budget by the Commission. The Commission approved the budget for all funds in June 2012, with a total spending plan of \$2.22 billion. The fiscal year 2013 budget is the smallest since fiscal year 2006. With the completion of projects built with Amendment 3 bond proceeds and federal stimulus funds, the construction program continues to decline. Program funds will focus on taking care of the existing transportation system as revenues are insufficient to do more.

After more than two and a half years of extensions, ten in total, to the federal highway act, Safe Accountable Flexible Efficient Transportation Equity Act – A Legacy for Users (SAFETEA-LU), Congress reached an agreement for a new transportation bill on June 29, 2012. Congress passed Moving Ahead for Progress in the 21st Century (MAP-21), a two-year, \$105.0 billion transportation bill for the nation's transportation projects. The president signed the bill into law on July 6, 2012. While states now have federal transportation funding for a full 27-months, federal gas tax receipts are insufficient to fund the bill. General Fund transfers of \$18.8 billion to the Highway Trust Fund are necessary to fund the bill through September 30, 2014. The Congressional Budget Office (CBO) estimates the Highway Trust Fund's Highway and Transit Accounts will face deficits in federal fiscal year 2015. The impact to Missouri's transportation funding remains uncertain; however, we estimate at least a \$70.0 million reduction annually.

The I-64 Daniel Boone Bridge Design-Build project costing \$125.0 million was awarded in early July 2012. The project is needed to maintain the existing system by constructing a new westbound bridge over the Missouri River between St. Louis and St. Charles counties to replace an aging structure. The current westbound bridge was built in the mid-1930s and was not designed for interstate level traffic. The project is expected to be completed by December 31, 2015.

The STIP identifies transportation projects planned for 2013 through 2017. Due to stagnant state revenues, uncertain federal funding at the time of STIP preparation and no more bond proceeds from the Amendment 3 bonds, the new five-year transportation construction program approved by the Commission in July 2012 reflects a continued smaller investment in highway and bridge construction. For the 2013-2017 STIP, the awards average will be \$699.9 million a year compared to a \$1.2 billion program just a few years ago. The reduced amount of funding in MAP-21 results in less highway and bridge construction.

The measures taken with the Bolder Five-Year Direction will not fix Missouri's transportation funding problem. The Department cannot cut its way to an improved transportation system. Missourians need to decide what kind of transportation system they want and how they will pay for it.

ECONOMIC CONDITIONS

The current economic environment presents government entities, including state transportation departments, with unusual circumstances and challenges. The past year has been marked by only a slight improvement in the Missouri economy. Consumer sentiment indices have shown some improvement in consumer confidence, but consumers are expected to remain cautious with spending, as the economic recovery continues to be slow. This may negatively impact the various sources that fund the Department and other government entities, resulting in delays in collection of receivables and availability of future funding. Such changes affecting funding sources could have a significant impact on the operations, including future highway projects, of the Department. For the past five fiscal years, the Department has experienced a favorable bidding environment for construction projects. During this time, 2,107 highway and bridge construction projects estimated at \$5.6 billion were awarded for \$5.0 billion, an 11.2 percent difference.

CONTACTING THE DEPARTMENT'S FINANCIAL MANAGEMENT

This financial report is designed to provide the Missouri Department of Transportation's interested parties, including citizens, taxpayers, customers, investors and creditors, with a general overview of the Department's finances and to demonstrate the Department's accountability for the money it receives. Questions about this report or requests for additional financial information should be addressed to the Missouri Department of Transportation, Financial Services Division, P.O. Box 270, Jefferson City, MO 65102. This report is also included in the Report to the Joint Committee on Transportation Oversight and is available on the Department's web site at www.modot.mo.gov.



This page intentionally left blank

Government-wide Financial Statements

Statements of Net Assets

June 30, 2012 and 2011

	Governmental Activities	
	2012	2011
Assets		
Current assets		
Cash and cash equivalents	\$ 1,137,812,467	\$ 1,471,248,467
Investments	9,491,838	19,416,026
Restricted cash and investments	70,021,550	58,757,725
State taxes and fees receivables	137,250,331	131,775,001
Federal government receivables	64,134,654	67,608,974
Miscellaneous receivables, net	40,725,246	39,114,897
Loans receivable	430,082	443,022
Inventories	<u>45,789,400</u>	46,730,728
Total current assets	<u>1,505,655,568</u>	1,835,094,840
Noncurrent assets		
Investments	101,892,379	84,586,362
Restricted cash and investments		200,000
Miscellaneous receivables, net	13,805,122	12,722,258
Loans receivable	2,086,883	2,505,792
Bond issue costs, net	12,811,685	14,453,428
Bond issue costs, swap termination payment Capital assets	6,750,606	7,681,616
Assets not being depreciated	5,635,721,457	5,761,209,936
Assets being depreciated, net	<u>23,076,569,926</u>	22,175,364,927
Total noncurrent assets	28,849,638,058	28,058,724,319
Total assets	30,355,293,626	29,893,819,159
Liabilities		
Current liabilities		
	126 757 000	122 222 620
Accounts payable Accrued payroll	126,757,099 22,446,745	132,323,630 24,070,168
Accrued interest payable	31,579,184	32,750,632
Unearned revenue	12,054,072	15,296,500
Pending self-insurance claims	18,490,000	17,817,000
Incurred but not reported claims	16,791,000	17,064,000
Financing and other obligations	186,588,696	<u>168,110,335</u>
Total current liabilities	414,706,796	407,432,265
Noncurrent liabilities	<u> </u>	
Pending self-insurance claims	49,796,049	50,460,640
Incurred but not reported claims	14,248,000	16,042,000
Other post-employment benefit obligations	268,544,583	214,407,085
Financing and other obligations	<u>3,033,762,958</u>	3,211,394,146
Total noncurrent liabilities	3,366,351,590	3,492,303,871
Total liabilities	3,781,058,386	3,899,736,136
No. Accord		
Net Assets		
Invested in capital assets, net of related debt	25,527,562,407	24,603,719,930
Restricted for:		
Internal service fund requirements	300,000	300,000
Highways and transportation	1,046,372,833	1,390,063,093
Total net assets	\$ <u>26,574,235,240</u>	\$ <u>25,994,083,023</u>

Statements of Activities

Years Ended June 30, 2012 and 2011

	Governmental Activities	
	2012	2011
Transportation Program Expenses		
Administration	\$ 30,039,600	\$ 33,168,388
Fleet, facilities and information systems	37,267,601	44,866,107
Maintenance	389,803,160	412,469,420
Construction	321,047,659	318,551,060
Multimodal operations	68,282,094	64,872,796
Interest	143,283,093	147,720,202
Other state agencies	214,696,433	198,813,934
Self-insurance	13,894,305	29,222,219
Medical and life insurance	97,136,669	94,471,954
Other post-employment benefits	75,896,217	79,024,650
Depreciation	<u>323,238,383</u>	<u>747,673,561</u>
Total transportation program expenses	1,714,585,214	2,170,854,291
Transportation Program Revenues		
Charges for services		
Licenses, fees and permits	284,676,676	274,673,348
Intergovernmental/cost reimbursements/miscellaneous	131,226,893	150,660,974
Interest	144,478	210,399
Employee insurance premiums	35,635,943	32,591,031
Total charges for services	451,683,990	458,135,752
Federal government		
American Recovery and Reinvestment Act	99,266,014	248,893,755
Operating	73,929,574	57,952,727
Capital	<u>860,754,276</u>	<u>1,228,181,119</u>
_ Total federal government	<u>1,033,949,864</u>	<u>1,535,027,601</u>
Total transportation program revenues	1,485,633,854	<u>1,993,163,353</u>
Net expense of transportation program	(228,951,360)	(177,690,938)
General Revenues		
Fuel taxes	496,608,092	499,416,187
Sales and use taxes	291,279,169	269,336,453
Unrestricted investment earnings	13,308,467	13,950,170
State appropriations	11,130,409	11,131,957
Gain (loss) on sale of capital assets	(3,222,560)	(4,460,281)
Total general revenues	809,103,577	<u>789,374,486</u>
Changes in Net Assets	580,152,217	611,683,548
Net Assets, beginning of year	25,994,083,023	25,382,399,475
Net Assets, end of year	\$ <u>26,574,235,240</u>	\$ <u>25,994,083,023</u>



This page intentionally left blank

Fund Financial Statements

Balance Sheets

Governmental Funds June 30, 2012 and 2011

			2012		
	State Highways and Transportation Department Fund	State Road Fund	State Road Bond Fund	Nonmajor Governmental <u>Funds</u>	Total Governmental Funds
Assets					
Cash and cash equivalents	\$ 10,304,282	\$1,053,181,877	\$31,683,152	\$23,029,706	\$1,118,199,017
State taxes and fees receivable	108,448,095	17,426,227	10,624,173	751,836	137,250,331
Federal government receivable		49,687,809		14,446,845	64,134,654
Miscellaneous receivables, net	3,230,488	47,337,826	47,613	2,085,359	52,701,286
Loans receivable				2,516,965	2,516,965
Due from other funds		6,638,409			6,638,409
Inventories		45,789,400			45,789,400
Restricted cash and investments		69,721,550			69,721,550
Total assets	\$ <u>121,982,865</u>	\$ <u>1,289,783,098</u>	\$ <u>42,354,938</u>	\$ <u>42,830,711</u>	\$ <u>1,496,951,612</u>
Liabilities and Fund Balances					
Liabilities					
Accounts payable	\$ 1,723,979	\$ 112,196,533	\$ 21,710	\$10,490,122	\$ 124,432,344
Accrued payroll	6,951,422	15,400,023		95,300	22,446,745
Deferred revenue	3,170,852	44,217,888		4,191,360	51,580,100
Due to other funds				6,638,409	6,638,409
Total liabilities	11,846,253	171,814,444	21,710	21,415,191	205,097,598
Fund balances					
Nonspendable – inventories		45,789,400			45,789,400
Unassigned				(2,898,764)	(2,898,764)
Restricted – highways and transportation	<u>110,136,612</u>	1,072,179,254	42,333,228	24,314,284	1,248,963,378
Total fund balances	110,136,612	1,117,968,654	42,333,228	21,415,520	1,291,854,014
Total liabilities and fund balances	\$ <u>121,982,865</u>	\$ <u>1,289,783,098</u>	\$ <u>42,354,938</u>	\$ <u>42,830,711</u>	\$ <u>1,496,951,612</u>

20	۱1	1

State Highways and Transportation Department Fund	State Road Fund	State Road Bond Fund	Nonmajor Governmental Funds	Total Governmental Funds
\$ 8,999,512 107,920,285 3,165,731 \$ 120,085,528	\$1,400,259,346 14,946,758 61,067,644 43,749,293 708,810 46,730,728 58,657,725 \$1,626,120,304	\$26,887,422 8,145,413 32,448 \$35,065,283	\$18,269,783 762,545 6,541,071 1,479,826 2,948,814 \$30,002,039	\$1,454,416,063 131,775,001 67,608,715 48,427,298 2,948,814 708,810 46,730,728 58,657,725 \$1,811,273,154
\$ 2,566,054 6,595,603 3,104,907 12,266,564 107,818,964 107,818,964 \$120,085,528	\$ 118,487,102 17,377,086 40,827,754 176,691,942 46,730,728 1,402,697,634 1,449,428,362 \$1,626,120,304	\$ 25,120 25,120 35,040,163 35,040,163 \$35,065,283	\$ 7,497,145 97,479 250,191 708,810 8,553,625 21,448,414 21,448,414 \$ 30,002,039	\$ 128,575,421 24,070,168 44,182,852 708,810 197,537,251 46,730,728 1,567,005,175 1,613,735,903 \$1,811,273,154



This page intentionally left blank

Reconciliation of the Governmental Funds Balance Sheets to the Statements of Net Assets

Governmental Funds June 30, 2012 and 2011

	Total	
	2012	2011
Fund balances – total governmental funds	\$ 1,291,854,014	\$ 1,613,735,903
Amounts reported for governmental activities in the statements of net assets are different because:		
Capital assets, net of accumulated depreciation of \$23,116,420,369 and \$22,883,162,710 in 2012 and 2011, respectively, used in governmental activities are not financial resources and therefore are not reported in the funds.	28,712,291,383	27,936,574,863
Deferred assets are not available to pay for current period expenditures and therefore are not reported in the funds.	47,320,384	36,834,494
Internal service funds are used by management to charge the costs of certain activities to individual funds. The assets and liabilities of the internal service funds are included only in the statements of net assets.		
Medical and life insurance plan Self-insurance plan	32,125,059 (8,442,470)	29,763,431 (18,298,514)
Certain liabilities, including bonds payable, are not due and payable in the current period and therefore are not reported in the funds.		
Financing and other obligations	(3,220,351,654)	(3,379,504,481)
Other post-employment benefits obligations	(268,544,583)	(214,407,085)
Accrued interest payable Bond issue costs	(31,579,184) <u>19,562,291</u>	(32,750,632) 22,135,044
Total net assets – governmental activities	\$ <u>26,574,235,240</u>	\$ <u>25,994,083,023</u>

Statements of Revenues, Expenditures and Changes in Fund Balances

Governmental Funds

Years Ended June 30, 2012 and 2011

			2012		
Revenues	State Highways and Transportation Department Fund	State Road Fund	State Road Bond Fund	Nonmajor Governmental Funds	Total Governmental Funds
Fuel taxes	\$ 496,148,454	\$ 148,356	\$	\$ 311,282	\$ 496,608,092
Sales and use taxes	54,574,874	119,376,944	108,929,749	8,397,602	291,279,169
Licenses, fees and permits	183,119,951	99,060,982	100,020,740	2,433,313	284,614,246
Intergovernmental/cost	100,110,001	33,000,302		2,400,010	204,014,240
reimbursements/miscellaneous	5,094,989	131,822,490		1,711,202	138,628,681
Investment earnings	319,794	10,169,400	333,942	188,218	11,011,354
American Recovery and Reinvestment Act		90,545,508	5,337,921	3,381,548	99,264,977
State government				11,130,409	11,130,409
Federal government		858,009,602		70,708,058	928,717,660
Total revenues	739,258,062	1,309,133,282	114,601,612	98,261,632	2,261,254,588
Expenditures Current					
Administration		46,636,384			46,636,384
Fleet, facilities and information systems		41,132,987			41,132,987
Maintenance		409,562,668		30,794,049	440,356,717
Construction		354,258,611			354,258,611
Multimodal operations		980,139		67,500,477	68,480,616
Capital outlay		1,112,768,600			1,112,768,600
Debt service		191,807,948	107,308,547		299,116,495
Other state agencies	240,085,954				240,085,954
Total expenditures	<u>240,085,954</u>	<u>2,157,147,337</u>	107,308,547	<u>98,294,526</u>	2,602,836,364
Excess of revenues over (under) expenditures	499,172,108	<u>(848,014,055</u>)	7,293,065	(32,894)	(341,581,776)
Other Financing Sources (Uses)					
Notes issued		9,097,003			9,097,003
Refunding bonds issued					
Refunding bonds escrow payment					
Premium on bonds					
Capital leases issued		11,747			11,747
Capital asset sales		10,591,137			10,591,137
Transfers in		496,854,460			496,854,460
Transfers out	<u>(496,854,460</u>)				<u>(496,854,460</u>)
Total other financing sources (uses)	<u>(496,854,460</u>)	516,554,347			19,699,887
Net Changes in Fund Balances	2,317,648	(331,459,708)	7,293,065	(32,894)	(321,881,889)
Fund Balances, beginning of year	107,818,964	1,449,428,362	35,040,163	21,448,414	1,613,735,903
Fund Balances, end of year	\$ <u>110,136,612</u>	\$ <u>1,117,968,654</u>	\$ <u>42,333,228</u>	\$ <u>21,415,520</u>	\$ <u>1,291,854,014</u>

		2011		
State Highways and				
Transportation Department Fund	State Road Fund	State Road Bond Fund	Nonmajor Governmental Funds	Total Governmental Funds
\$499,033,246 51,011,271 179,253,147	\$ 133,520 110,286,871 93,232,466	\$ 100,534,982 	\$ 249,421 7,503,329 2,223,118	\$ 499,416,187 269,336,453 274,708,731
5,227,900 366,990 	125,028,282 10,775,458 241,148,358	265,138 5,337,921	1,552,488 140,609 2,347,962 11,131,957	131,808,670 11,548,195 248,834,241 11,131,957
734,892,554	1,225,856,164 1,806,461,119	106,138,041	57,981,322 83,130,206	1,283,837,486 2,730,621,920
 	48,832,938 49,109,522	 	 	48,832,938 49,109,522
 	432,731,056 338,482,090 851,624	 	17,372,134 64,260,822	450,103,190 338,482,090 65,112,446
 223,667,287	1,249,787,015 231,847,091	97,917,581		1,249,787,015 329,764,672 223,667,287
223,667,287	2,351,641,336	97,917,581	81,632,956	2,754,859,160
<u>511,225,267</u>	_(545,180,217)	<u>8,220,460</u>	<u>1,497,250</u>	<u>(24,237,240</u>)
 	10,095,569 130,390,000 (150,476,975)	 	 	10,095,569 130,390,000 (150,476,975)
 	20,972,009 4,868,805 9,352,136	 	 5,958	20,972,009 4,868,805 9,358,094
(515,180,883) (515,180,883)	515,180,883 540,382,427		5,958	515,180,883 (515,180,883) 25,207,502
(3,955,616)	(4,797,790)	8,220,460	1,503,208	970,262

26,819,703

\$<u>35,040,163</u>

19,945,206

\$<u>21,448,414</u>

1,612,765,641

\$<u>1,613,735,903</u>

111,774,580

\$<u>107,818,964</u>

1,454,226,152

\$<u>1,449,428,362</u>



This page intentionally left blank

Reconciliation of the Governmental Funds Statements of Revenues, Expenditures and Changes in Fund Balances to the Statements of Activities Years Ended June 30, 2012 and 2011

	2012	2011
Net changes in fund balances – total governmental funds	\$(321,881,889)	\$ 970,262
Amounts reported for governmental activities in the statements of activities are different because:		
Governmental funds report capital outlays as expenditures. However, in the statements of activities, the costs of those assets are allocated over their estimated useful lives and reported as depreciation expense. These are the amounts by which capital outlays and donated assets (\$1,112,768,600 and \$1,249,787,015 for 2012 and 2011, respectively) exceeded depreciation (\$323,238,383 and \$747,673,561 for 2012 and 2011, respectively).	789,530,217	502,113,454
In the statements of activities, only the gains on the sale of the capital assets are reported, whereas in the governmental funds, the proceeds from the sale increase financial resources. Thus, the changes in net assets differ from the changes in fund balances by the book value of the assets sold.	(13,813,697)	(13,818,375)
Deferred revenues in the statements of activities that do not provide current financial resources are not reported as revenues in the governmental funds.	10,485,890	16,682,572
Proceeds from the issuance of long-term debt provide current financial resources to governmental funds, but issuing debt increases long-term liabilities in the statements of net assets. Repayment of principal is an expenditure in the governmental funds, but the repayment reduces long-term liabilities in the statements of net assets. These are the net effects of the differences in the treatment of long-term debt obligations and related items.	134,473,608	151,003,989
Some expenses reported in the statements of activities do not require the use of current financial resources and, therefore, are not reported as expenditures in the governmental funds.		
Compensated absences Interest expense recognition Claims and judgments Other post-employment benefits Pollution remediation obligations	3,783,249 12,251,044 7,157,551 (54,137,498) 86,070	978,039 15,191,072 (5,514,374) (56,421,698) (122,380)
Internal service funds are used by management for the medical and life insurance plan and the self-insurance plan. The net revenues of internal service funds are reported with governmental activities.		
Medical and life insurance plan Self-insurance plan	2,361,628 9,856,044	7,529,137 (6,908,150)
Changes in net assets – governmental activities	\$ <u>580,152,217</u>	\$ <u>611,683,548</u>

Statements of Net Assets

Proprietary Funds June 30, 2012 and 2011

	Internal Se	vice Funds
	2012	2011
Assets		
Current assets		
Cash and cash equivalents	\$ 19,613,450	\$ 16,832,404
Investments	9,491,838	19,416,026
Restricted investments	300,000	100,000
Federal government receivable Miscellaneous receivables	1,829,082	259 3,409,857
Total current assets	31,234,370	39,758,546
Noncurrent assets	<u> </u>	33,730,340
Investments	101,892,379	84,586,362
Restricted investments		200,000
Total noncurrent assets	101,892,379	84,786,362
Total assets	<u>133,126,749</u>	<u>124,544,908</u>
Liabilities		
Current liabilities		
Accounts payable	2,324,755	3,748,209
Deferred revenue	7,794,356	7,948,142
Pending self-insurance claims	18,490,000	17,817,000
Incurred but not reported claims	<u>16,791,000</u>	17,064,000
Total current liabilities	<u>45,400,111</u>	46,577,351
Noncurrent liabilities	40 700 040	50 400 040
Pending self-insurance claims	49,796,049	50,460,640
Incurred but not reported claims Total noncurrent liabilities	<u>14,248,000</u> 64,044,049	<u>16,042,000</u> 66,502,640
Total liabilities	109,444,160	113,079,991
rotal natimitos	100,777,100	110,010,991
Net Assets		
Restricted net assets	300,000	300,000
Unrestricted net assets	23,382,589	11,164,917
Total net assets	\$ <u>23,682,589</u>	\$ <u>11,464,917</u>

46

47

Statements of Revenues, Expenses, and Changes in Net Assets

Proprietary Funds Years Ended June 30, 2012 and 2011

	Internal Service Funds		
	2012	2011	
Operating Revenues			
Self-insurance premiums			
Highway workers' compensation	\$ 6,500,000	\$ 6,150,000	
Highway patrol workers' compensation	3,000,000	3,000,000	
Highway fleet vehicle liability	1,400,000	1,500,000	
Highway general liability	11,100,000	9,800,000	
Medical insurance premiums			
State	78,752,433	82,864,054	
Member	35,635,943	32,591,031	
American Recovery and Reinvestment Act	1,037	59,514	
Other	6,233,201	<u>8,469,557</u>	
Total operating revenues	<u>142,622,614</u>	<u>144,434,156</u>	
Operating Expenses			
Self-insurance programs			
Highway workers' compensation	3,213,994	6,102,178	
Highway patrol workers' compensation	2,982,772	1,631,056	
Highway fleet vehicle liability	2,062,085	2,336,882	
Highway general liability	5,033,268	18,492,742	
Other	602,186	659,361	
Medical and life insurance program			
Insurance premiums	6,250,162	6,145,923	
Medical benefits	85,789,093	83,257,461	
Prescription drug benefits	19,886,667	19,976,807	
Professional fees	616,634	1,281,859	
Administrative services	6,352,832	6,392,444	
Other		20,412	
Total operating expenses	<u>132,789,693</u>	<u>146,297,125</u>	
Operating income (loss)	9,832,921	(1,862,969)	
Nonoperating Revenues			
Net appreciation and investment income	2,384,751	2,483,956	
Total nonoperating revenues	<u>2,384,751</u>	2,483,956	
Changes in Net Assets	12,217,672	620,987	
Net Assets, beginning of year	11,464,917	10,843,930	
Net Assets, end of year	\$ <u>23,682,589</u>	\$ <u>11,464,917</u>	

Statements of Cash Flows

Proprietary Funds Years Ended June 30, 2012 and 2011

	Internal Service Funds		
	2012	2011	
Cash Flows From Operating Activities			
Receipts from interfund services provided	\$ 144,063,753	\$ 143,323,961	
Payments for interfund services used	(127,430,417)	(129,676,737)	
Payments to suppliers	<u>(8,995,106</u>)	<u>(7,508,891</u>)	
Net cash provided by (used in) operating activities	7,638,230	6,138,333	
Cash Flows From Investing Activities			
Proceeds from sale and maturities of investments	88,268,701	101,012,696	
Purchases of investments	(96,171,418)	(108,198,262)	
Interest received	3,164,702	3,042,625	
Investment fees	<u>(119,169</u>)	(104,905)	
Net cash provided by (used in) investing activities	<u>(4,857,184</u>)	<u>(4,247,846</u>)	
Net increase (decrease) in cash and cash equivalents	2,781,046	1,890,487	
Cash and Cash Equivalents, beginning of year	16,832,404	14,941,917	
Cash and Cash Equivalents, end of year	\$ <u>19,613,450</u>	\$ <u>16,832,404</u>	
Reconciliation of Operating Income (Loss) to Net Cash Provided by			
(Used in) Operating Activities			
Operating income (loss)	\$ 9,832,921	\$ (1,862,969)	
Adjustments to reconcile operating income (loss) to net cash provided by			
(used in) operating activities		(, , , , , , , , , , , , , , , , , , ,	
Receivables	1,441,140	(1,110,195)	
Accounts and claims payable Deferred revenue	(3,482,045)	8,867,554 243,943	
Net cash provided by (used in) operating activities	(153,786) \$7.638.230	\$ 6.138.333	
not odon provided by (doed in) operating detivities	ψ <u>1,030,230</u>	ψ <u>υ, 130,333</u>	
Noncash Items Impacting Recorded Assets			
Increase in fair value of investments	\$ <u>45,357</u>	\$ <u>(297,224</u>)	

Statements of Assets and Liabilities

Fiduciary Funds – Agency June 30, 2012 and 2011

	Agency Funds		
	2012	2011	
Assets			
Restricted cash and cash equivalents	\$12,210,466	\$ 7,588,439	
Restricted investments	75,134,753	56,115,152	
Other	261,238	281,419	
Total assets	\$ <u>87,606,457</u>	\$ <u>63,985,010</u>	
Liabilities			
Due to other governments	\$ 4,262,605	\$ 5,420,982	
Advances from other governments	83,343,852	58,564,028	
Total liabilities	\$ <u>87,606,457</u>	\$63,985,010	



This page intentionally left blank

Notes to the Financial Statements



This page intentionally left blank

INDEX FOR THE NOTES TO THE FINANCIAL STATEMENTS

For the Years Ended June 30, 2012 and 2011

	Page
Note 1 - Summary of Significant Accounting Policies	54
(A) Financial Reporting Entity	
(B) Government-wide and Fund Financial Statements	
(C) Measurement Focus, Basis of Accounting and Financial Statement Presentation	
(D) Assets, Liabilities and Net Assets	
Note 2 - Deposits and Investments	58
Note 3 - Receivables	62
Note 4 - Capital Assets	64
Note 5 - Risk Management	66
(A) Workers' Compensation, Vehicle and General Liabilities	
(B) Other Claims	
Note 6 – Medical and Life Insurance Plan	66
Note 7 - Other Post-Employment Benefits (OPEB)	67
Note 8 - Financing and Other Obligations	69
(A) State Road Bonds	
(B) Notes Issued	
(C) Capital Lease Obligations	
(D) Pollution Remediation Obligations	
Note 9 - Tax Revenues	75
Note 10 – Interfund Transactions	76
Note 11 – Pension Plan	76
Note 12 – Commitments and Contingencies	77
(A) Unemployment Benefits	
(B) Construction Commitments	
(C) Operating Leases	
(D) Federal Funding	
Note 13 – Net Asset and Fund Balance Deficits	77
Note 14 – Accounting Pronouncements	78
(A) Deferrals and Net Position	
(B) Pension Plan Benefits Obligation	

Note 1: Summary of Significant Accounting Policies

The State Highway Department was created in 1913 to act as the agent of the state of Missouri (the State) for public roads. The State Highway Commission was created in 1921 with the passage of the Centennial Road Law and was charged with the administration of the network of connecting state highways, including their location, design, construction and maintenance.

In 1979, the voters of the State passed a constitutional amendment merging the State Highway Department with the Department of Transportation. By statute, the resulting department was named the Missouri Highways and Transportation Department. The constitutional amendment gave the Highways and Transportation Commission (the MHTC or Commission) the authority over all state transportation programs and facilities. The Commission is a bipartisan body of six members appointed by the Governor, with the consent of the Senate, for a term of six years. In 1996, by legislative action, the Missouri Highways and Transportation Department became the Missouri Department of Transportation (MoDOT or Department).

In 2002, several functions from other state agencies were combined with MoDOT. This was the result of legislative action and the Governor's Executive Order, which created the "One-Stop Shop" for motor carrier services (MCS), railroad operators and overdimension and overweight permitting. In 2003, by Governor's Executive Order, the Division of Highway Safety was transferred from the Department of Public Safety to MoDOT. This change was part of the Governor's Reorganization Plan of 2003, to merge both the Division of Highway Safety and MoDOT activities related to the state highway system and its safe operation. In 2006, the unit that audits motor carrier operators was transferred to MoDOT from the Department of Revenue. This unit is responsible for auditing International Fuel Tax Agreement tax returns and International Registration Plan applications.

(A) Financial Reporting Entity

Governmental Accounting Standards Board (GASB) Statement 14, *The Financial Reporting Entity*, establishes the criteria to be used for defining primary governments, component units and related organizations. The Department does not meet the GASB's criteria to be reported as its own primary government or other stand-alone government. It is part of the primary government of the State and, like other state agencies, is included in the financial statements of the State. These financial statements report the funds from which MoDOT spends. The nonmajor Multimodal Fund includes only MoDOT appropriations reported for the State's General and Federal Stabilization funds. The nonmajor MCS Federal Fund is the Motor Carrier Safety Assistance Program.

Certain legally separate organizations are involved in transportation-related projects, such as the Missouri Transportation Finance Corporation (MTFC) and other transportation corporations. Although these organizations cooperate with the Department to meet their objectives and are included in the financial statements of the State as blended or discretely presented component units, they are not part of the Department's defined reporting entity.

The State's Comprehensive Annual Financial Report may be obtained by writing to the state of Missouri, Office of Administration, Division of Accounting, P. O. Box 809, Jefferson City, MO 65102, or may be accessed online at www.oa.mo.gov/acct.

(B) Government-wide and Fund Financial Statements

1. Government-wide Statements

The government-wide statements of net assets and statements of activities report the overall financial activities of the Department, except for fiduciary activities. Eliminations have been made to minimize the double-counting of internal activities. The financial activities of the Department consist only of governmental activities, which are primarily supported by state taxes and intergovernmental revenues.

The Department administers a single program – Transportation. The statements of activities demonstrate the degree to which the direct expenses of that function are offset by program revenues. Direct expenses are those that are clearly identifiable with the function. Program revenues include (a) charges paid by the recipients of goods or services offered by the program and (b) grants and contributions that are restricted to meeting the operational or capital requirements of the program. Revenues that are not classified as program revenues, including all taxes, are presented as general revenues.

2. Fund Financial Statements

The fund financial statements provide information about the Department's funds, including its fiduciary funds. Separate statements for each fund category – governmental, proprietary and fiduciary – are presented. The emphasis of fund financial statements is on major governmental funds, each displayed in a separate column. All remaining governmental funds are aggregated and reported as nonmajor funds.

The Department reports the following major governmental funds:

State Highways and Transportation Department Fund (Highway Fund) – This fund was established by Section 226.200, Revised Statutes of Missouri (RSMo.) to receive revenues derived from the use of state highways. This fund pays the costs incurred to collect that revenue, to administer and enforce any state motor vehicle laws or traffic regulations and to provide other related functions.

State Road Fund (Road Fund) – This fund was constitutionally established to receive monies from the state's motor vehicle sales tax, the federal government, transfers from the Highway Fund and other related revenues. Disbursements consist of costs incurred to construct, improve and maintain the state highway system and for debt service payments.

State Road Bond Fund – This debt service fund was constitutionally established to receive monies from the state's motor vehicle sales tax. Monies are used for the repayment of bonds issued by the Commission to fund the construction and reconstruction of the state highway system or for refunding bonds.

The Department reports the following additional fund types:

Internal Service Funds – These proprietary funds account for the financing of services provided to other funds within the Department and other participating agencies on a cost-reimbursement basis. These funds are used to account for medical and life insurance coverage and self-insurance activities. Department activity comprises the majority of these funds. These funds are included in the government-wide statements by eliminating off-setting revenues and expenses.

Agency Funds – These fiduciary funds account for monies held on behalf of various political subdivisions and other interested parties and will be used to reimburse the Department for expenditures incurred by the Department on behalf of the previously mentioned parties and to collect and administer registration, license fees and fuel taxes payable to contiguous states and Canadian provinces. These funds are not included in the government-wide statements, because they are held on behalf of various political subdivisions and other interested parties and they are not available for Department use.

(C) Measurement Focus, Basis of Accounting and Financial Statement Presentation

1. Government-wide Financial Statements

The government-wide, proprietary and fiduciary fund financial statements are reported using the economic resources measurement focus and the accrual basis of accounting. Revenues are recorded when earned and expenses are recorded at the time liabilities are incurred, regardless of when the related cash flows take place. Nonexchange transactions in which the Department gives (or receives) value without directly receiving (or giving) equal value in exchange include fuel taxes, sales and use taxes, Medicare Part D gap coverage and Early Retirement Reinsurance Program federal subsidies, grants, entitlements and donations. On an accrual basis, revenues from fuel taxes and sales and use taxes are recognized in the fiscal year in which the underlying exchange transaction occurs. Revenues from Medicare Part D gap coverage and Early Retirement Reinsurance Program, based on the current funding levels from the federal government, are recognized in the fiscal year in which the revenue-generating transactions occur. Because potential retroactive adjustments to the federal subsidies are not measurable, revenue impacts are recognized in the fiscal period in which adjustments are made by the federal government. Revenues from grants, entitlements and donations are recognized in the fiscal year in which all eligibility requirements imposed by the provider have been met.

2. Fund Financial Statements

Governmental funds are reported using the current financial resources measurement focus and the modified accrual basis of accounting. Under this method, all revenue sources are recognized when measurable and available. Revenues are considered to be available when they are collectible within the current period or soon enough thereafter to pay liabilities of the current period. For this purpose, the Department, consistent with the state of Missouri, considers revenues to be available if they are collected within 60 days of the end of the current fiscal year. Expenditures are recorded when the related fund liability is incurred, except for principal and interest on general long-term debt, claims and judgments and compensated absences, which are recognized as expenditures to the extent they have matured. General capital asset acquisitions are reported as expenditures in governmental funds. Proceeds of general long-term debt and acquisitions under capital leases are recorded as other financing sources.

Proprietary funds distinguish operating revenues and expenses from nonoperating items. The Department's operating revenues and expenses generally result from providing services in connection with the internal service funds' principal ongoing operations. The principal operating revenues are charges for insurance premiums. Operating expenses include self-insurance claims, benefits claims, insurance premiums and administrative expenses. Investment income is reported as nonoperating revenue.

When both restricted and unrestricted resources are available for use, it is the Department's policy to use restricted resources first, then unrestricted resources as needed.

(D) Assets, Liabilities and Net Assets

1. Cash and Cash Equivalents and Investments

Cash and cash equivalents include:

- Cash
- · Repurchase agreements, which are investments with original maturities of three months or less
- Pooled monies, including pooled investments, with the State Treasurer's office

Investments are valued at fair value.

2. Inventories

Inventories, primarily consisting of maintenance and sign shop materials, are valued at cost using the weighted average method. Inventories are recorded in the governmental funds as expenditures when consumed rather than when purchased.

3. Interfund Transactions

The Department reports the following types of interfund transactions:

Interfund services provided and used – sales and purchases of goods and services between funds for a price approximating their external exchange value. Interfund services provided and used are reported as revenues in seller funds and as expenditures or expenses in purchaser funds. This internal activity is included in the government-wide statements by eliminating off-setting revenues and expenses.

Transfers – flows of assets (such as cash or goods) without equivalent flows of assets in return and without a requirement for repayment. In governmental funds, transfers are reported as other financing uses in the funds making transfers and as other financing sources in the funds receiving transfers.

4. Capital Assets

Capital assets, such as land, buildings, equipment and infrastructure assets, are reported at cost (or estimated historical cost) as governmental activities in the government-wide financial statements. Infrastructure assets are those assets that are normally immovable and of value to the citizens of the state of Missouri, such as roads, bridges, streets and sidewalks, drainage systems, lighting systems and similar items. The Department capitalizes assets with an expected useful life of more than one year with a cost greater than \$1,000 for equipment, \$5,000 for software and \$15,000 for buildings and land improvements. No dollar threshold is set for land, easements and infrastructure. Donated capital assets are recorded at their fair market value at the date of the donation.

Capital assets utilized in the governmental funds are recorded as expenditures in the governmental fund financial statements. Depreciation expense, including amortization of leased capital and intangible assets, is recorded in the government-wide financial statements.

Capital assets, excluding infrastructure, are depreciated or amortized on the straight-line method over the asset's estimated useful life. Infrastructure is depreciated using a method in which a depreciation rate is calculated annually using a weighted average of the current age of the depreciable infrastructure. There is no depreciation recorded for land, permanent easements, software in progress, construction in progress and infrastructure in progress. Generally, estimated useful lives are as follows:

Vehicles, machinery and equipment

Buildings and other improvements

Infrastructure

Software

Temporary Easements

1 to 20 years
10 to 50 years
7 to 50 years
5 years
3 years

5. Deferred Revenue

The Department has recorded deferred revenue in the Road Fund and Highway Fund relating to long-term cost reimbursement receivables and in nonmajor funds relating to local matches for pass-through funds and cost reimbursements. Deferred revenue in the internal service funds is employee and employer medical insurance premiums received and held for the subsequent month's coverage. These amounts are reported as deferred because they are unearned as of year-end.

6. Compensated Absences

Under the terms of the Department's personnel policy, Department employees are granted 10 to 14 hours of annual leave per month. Additionally, certain employees can accrue a maximum of 240 hours of compensatory time for unpaid overtime. Employees have accrued annual leave and compensatory time available amounting to \$33,147,572 and \$36,930,821 as of June 30, 2012 and 2011, respectively, recorded in the government-wide financial statements. Because employees are not paid for accumulated sick leave upon retirement or termination, no liability has been recorded for this leave.

7. Bond Premiums, Discounts and Issuance Costs

In the government-wide financial statements, bond premiums and discounts, including the deferred amount on refunding as well as issuance costs, are deferred and amortized over the life of the bonds using the effective interest method. Bonds payable are reported net of the applicable bond premium or discount and deferred amount on refunding.

In the fund financial statements, governmental fund types recognize bond premiums and discounts, as well as bond issuance costs, during the current period. The face amount of debt issued is reported as other financing sources. Premiums on debt issuances are reported as other financing uses. Issuance costs, whether or not withheld from the actual debt proceeds received, are reported as debt service expenditures.

8. Pollution Remediation Obligations

MoDOT estimates the components of expected pollution remediation activities and determines whether expected outlays for those components should be accrued as a liability and expensed or, if appropriate, capitalized. Pollution remediation obligations are measured at the current cost of future activities and are valued using the expected cash flow method, which measures the liability based on probability-weighted amounts. The determined liabilities could change over time due to changes in costs of goods and services, changes in remediation technology or changes in laws and regulations governing the remediation efforts.

9. Fund Balances

In the fund financial statements, fund balances are displayed as follows:

Nonspendable – This consists of State Road Fund balances of \$45,789,400 and \$46,730,728 at June 30, 2012 and 2011, respectively, representing inventories held.

Unassigned – This consists of a deficit fund balance. The Highway Safety Fund, a nonmajor fund, had a deficit fund balance at June 30, 2012 of \$2,898,764. The National Highway Traffic Safety Administration provides financing for the Highway Safety Fund. The Highway Safety Fund expenditures are recorded as incurred and, under the modified accrual basis, the corresponding revenue has been deferred due to the timing of receipts.

Restricted – This consists of fund balances that are legally restricted by outside parties or by law through constitutional provisions or enabling legislation. Total restricted fund balances of \$1,248,963,378 and \$1,567,005,175 at June 30, 2012 and 2011, respectively, were restricted by enabling legislation.

10. Net Assets

In the government-wide and proprietary fund financial statements, net assets are displayed as follows:

Invested in Capital Assets, Net of Related Debt – This consists of capital assets, net of accumulated depreciation, less the outstanding balances of any bonds, notes, or other borrowings that are attributable to the acquisition, construction or improvement of those assets.

Restricted – This consists of net assets that are legally restricted by outside parties or by law through constitutional provisions or enabling legislation. This also includes unexpended bond or lease proceeds less the related outstanding liability. Total restricted net assets at June 30, 2012 and 2011, \$1,046,672,833 and \$1,390,363,093, respectively, were restricted by enabling legislation or by outside parties.

11. Use of Estimates

The preparation of financial statements in conformity with accounting principles generally accepted in the United States of America (GAAP) requires management to make estimates and assumptions that affect the reported amounts of assets, liabilities and disclosures of contingent assets and liabilities at the date of the financial statements and the reported amounts of revenues, expenses or expenditures and other changes in net assets or fund balances during the reporting period. Actual results could differ from those estimates.

12. Reclassifications

Certain reclassifications have been made to the 2011 financial statements to conform to the 2012 financial statement presentation. This had no effect on net assets.

Note 2: Deposits and Investments

Cash and investments include amounts held by the State Treasurer's Office as required by the state constitution for all state funds of the primary government. Interest income earned on cash and investments in the State Treasury is allocated to the funds based on the respective investment and cash balances. In addition, cash and investments also include funds held in depository banks, as allowed by state statute.

By policy, investments may include linked deposits, certificates of deposit, commercial paper, bankers' acceptances, repurchase agreements and reverse repurchase agreements, U.S. Treasury obligations and federal agency securities. The Department's investments are reported at fair value. While the majority of the Department's investments are pooled in the State Treasury or with the Department of Revenue, a portion is held at banks outside those state agencies. At June 30, 2012 and 2011, the Department's portfolio of non-pooled funds had \$186,718,970 and \$160,317,540, respectively, of uninsured, unregistered investments held in the Commission's or State's name. Also at June 30, 2012 and 2011, the Department had book balances of \$27,553,247 and \$18,687,891, respectively, of repurchase agreements. Of the total repurchase agreements' bank balances of \$29,262,439 and \$19,084,172 at June 30, 2012 and 2011, respectively, securities were held by a financial institution's trust department in the Commission's or State's name.

Interest Rate Risk – The State Treasurer's Office policy states it will minimize the risk the market value of investments will fall due to changes in general interest rates by maintaining an effective duration of less than 2.5 years and holding at least 25.0 percent of the portfolio's total market value in securities with a maturity of 12 months or less. MoDOT's policy for the investment portfolios of non-pooled funds states they are to be structured so securities mature to meet cash requirements for ongoing operations, thereby avoiding the need to sell securities on the open market prior to maturity. Of the total non-pooled investments, \$186,502,577 is highly sensitive to interest rate changes, because the investments are callable or subject to prepayment. The effective maturities are disclosed based on assumptions provided by the Department's investment advisor.

Credit Risk – The State Treasurer's Office policy states it will minimize the risk of loss due to the failure of a security issuer or backer by pre-approving financial institutions, companies, brokers and dealers and conducting regular credit monitoring and due diligence. MoDOT's policy for the investment portfolios of non-pooled funds states they are to be limited to the safest types of securities, as described above. The policies for both portfolios require diversification so potential losses on individual securities will be minimized.

Concentration of Credit Risk – The policies of both the State Treasurer's Office and MoDOT state investments are to be diversified and limits are set to minimize the risk of loss resulting from excess concentration in a specific maturity, issuer or class of security. The asset allocation is periodically reviewed by the State Treasurer and the Department's investment advisor. At June 30, 2012 and 2011, no investments in any one organization (other than those issued or sponsored by the U.S. Government and those in pooled investments) represented 5.0 percent of total investments.

At June 30, 2012, the Department's cash and investments consisted of the following:

	Highw Transp Depa	rays and portation artment und	;	State Road Fund		Road Fund		major nds	S	nternal Service Funds		ency Inds
Cash and investments: Cash and investments pooled in the State												
Treasury	\$10,3	04,282	\$1	,053,181,877	\$31,6	83,152	\$23,0	29,706	\$		\$	
Cash deposited with												
banks										8,376		
U.S. agency obligations									11	1,367,824		
U.S. Treasury obligations										16,393		
Repurchase agreements	0400		Φ-		Φ04.0		000.0			9,605,074		
Total Restricted assets:	\$ <u>10,3</u>	04,282	\$ <u>1</u>	,053,181,877	\$ <u>31,6</u>	83,152	\$ <u>23,0</u>	29,706	\$ <u>130</u>	0,997,667	\$	
Cash and investments												
pooled in the State												
Treasury	\$		\$	69,721,550	\$		\$		\$		\$	
Cash and investments	Ψ		Ψ	00,721,000	Ψ		Ψ		Ψ		Ψ	
pooled with the Mo.												
Dept. of Revenue											4.2	262,200
Cash deposited with											-,-	,
banks												93
U.S. agency obligations											75,1	34,753
U.S. Treasury obligations										200,000	•	,
Certificate of deposit										100,000		
Repurchase agreements										·	7,9	948,173
Total	\$		\$	69,721,550	\$		\$		\$	300,000	\$ <u>87,3</u>	345,219

At June 30, 2011, the Department's cash and investments consisted of the following:

	State Highways and Transportation Department Fund	State Road Fund	State Road Bond Fund	Nonmajor Funds	Internal Service Funds	Agency Funds
Cash and investments: Cash and investments						
pooled in the State						
Treasury	\$8,999,512	\$1,400,259,346	\$26,887,422	\$18,269,783	\$	\$
Cash deposited with	ψο,σσσ,σ.Ξ	ψ.,.σσ,Ξσσ,σ.σ	Ψ=0,00.,.==	ψ.σ,2σσ,.σσ	•	•
banks					312,982	
U.S. agency obligations					103,984,114	
U.S. Treasury obligations					18,274	
Repurchase agreements					16,519,422	
Total	\$ <u>8,999,512</u>	\$ <u>1,400,259,346</u>	\$ <u>26,887,422</u>	\$ <u>18,269,783</u>	\$ <u>120,834,792</u>	\$ <u></u>
Restricted assets:						
Cash and investments						
pooled in the State	•	A 50.057.705	•	•	•	•
Treasury	\$	\$ 58,657,725	\$	\$	\$	\$
Cash and investments pooled with the Mo.						
Dept. of Revenue						5,419,961
Cash deposited with						0,410,001
banks						9
U.S. agency obligations						55,115,182
U.S. Treasury obligations					200,000	999,970
Certificate of deposit					100,000	·
Repurchase agreements						2,168,469
Total	\$	\$ <u>58,657,725</u>	\$	\$	\$ 300,000	\$ <u>63,703,591</u>

The maturities of mortgage-backed investments have been estimated based on the weighted average life of the investment type. Estimated maturities will differ from actual maturities because issuers may have the right to call or prepay obligations.

At June 30, 2012, the Department's investments had the following maturities:

		Investment Maturities (in years)					
Investment Type	Fair Value	Less than 1	1 to 5	6 to 10			
Repurchase agreements	\$ 27,553,247	\$ 27,553,247	\$	\$			
Certificate of deposit	100,000	100,000					
U.S. Treasury obligations	216,393	216,393					
U.S. agency obligations	186,502,577	44,921,904	140,480,464	<u>1,100,209</u>			
	\$ <u>214,372,217</u>	\$ <u>72,791,544</u>	\$ <u>140,480,464</u>	\$ <u>1,100,209</u>			

At June 30, 2011, the Department's investments had the following maturities:

		Investment Maturities (in years)				
Investment Type	Fair Value	Less than 1	1 to 5	6 to 10		
Repurchase agreements	\$ 18,687,891	\$18,687,891	\$	\$		
Certificate of deposit	100,000	100,000		·		
U.S. Treasury obligations	1,218,244	999,970	218,274			
U.S. agency obligations	159,099,296	51,329,815	107,769,481			
	\$ <u>179,105,431</u>	\$ <u>71,117,676</u>	\$ <u>107,987,755</u>	\$ ===		

At June 30, 2012, the Department's non-pooled investments were rated as shown below:

Investment Type	Moody's	Standard and Poor's	Fair Value
U.S. agency obligations	Aaa	AA+	\$186,502,577
U.S. Treasury obligations	Aaa	AA+	216,393
			\$186,718,970

At June 30, 2011, the Department's non-pooled investments were rated as shown below:

Investment Type	Moody's	Standard and Poor's	<u>Fair Value</u>
U.S. agency obligations U.S. agency obligations	Aaa 	AAA	\$110,067,090 49,032,206
U.S. Treasury obligations	Aaa		<u>1,218,244</u> \$ <u>160,317,540</u>



This page intentionally left blank

Note 3: Receivables

Reimbursement receivables consist of billings to outside entities for repayment of expenditures incurred by MoDOT. Also included are miscellaneous receivables from contractors and others. Reimbursement receivables are shown net of an allowance for doubtful accounts of \$4,342,368 and \$5,377,602 at June 30, 2012 and 2011, respectively. The Department provides an allowance based upon a review of the outstanding receivables, historical collection information and existing economic conditions.

Contributions receivable consists of amounts due from participating employers and members in the Department's insurance and risk management plans. The federal government receivable represents funds to be received on federally-participating projects. Loans receivables represent loans to cities and counties for nonhighway-related projects, such as airport improvements.

Receivables at June 30, 2012 for the government's individual major funds, nonmajor funds and internal service funds were as follows:

	State Highways and Transportation Department Fund	State Road Fund	State Road Bond Fund	Nonmajor Funds
State taxes and fees	\$108,448,095	\$ 17,426,227	\$10,624,173	\$ 751,836
Federal government		49,687,809		14,446,845
Miscellaneous:				
Reimbursements	3,172,109	45,753,634		2,058,482
Interest	58,379	1,584,192	47,613	26,877
Contributions				
Total miscellaneous	3,230,488	47,337,826	47,613	2,085,359
Loans				<u>2,516,965</u>
Total receivables	\$ <u>111,678,583</u>	\$ <u>114,451,862</u>	\$ <u>10,671,786</u>	\$ <u>19,801,005</u>

Receivables at June 30, 2011 for the government's individual major funds, nonmajor funds and internal service funds were as follows:

	State Highways and Transportation Department Fund	State Road Fund	State Road Bond Fund	Nonmajor <u>Funds</u>
State taxes and fees Federal government	\$107,920,285 	\$ 14,946,758 61,067,644	\$8,145,413 	\$ 762,545 6,541,071
Miscellaneous: Reimbursements	3.104.907	41.798.674		1,464,152
Interest	60,824	1,950,619	32,448	15,674
Contributions				
Total miscellaneous	<u>3,165,731</u>	43,749,293	32,448	1,479,826
Loans				2,948,814
Total receivables	\$ <u>111,086,016</u>	\$ <u>119,763,695</u>	\$ <u>8,177,861</u>	\$ <u>11,732,256</u>

Internal Service Funds		Total		ue Within One Year
\$	- \$1	37,250,331	\$1	37,250,331
	-	64,134,654		64,134,654
170,78	6	51,155,011		37,349,889
232,20	8	1,949,269		1,949,269
1,426,08	8	1,426,088	_	1,426,088
1,829,08	2	54,530,368		40,725,246
	_	2,516,965	_	430,082
\$1.829.08	2 \$2	258.432.318	\$2	42.540.313

Se	ternal ervice unds	Total	Due Within One Year
\$		\$131,775,001	\$131,775,001
	259	67,608,974	67,608,974
1,5	83,837	47,951,570	35,229,312
3	72,102	2,431,667	2,431,667
1,4	53,918	1,453,918	1,453,918
3,4	09,857	51,837,155	39,114,897
		2,948,814	443,022
\$3,4	10,116	\$254,169,944	\$238,941,894

Note 4: Capital Assets

Changes in capital assets for the year ended June 30, 2012 are summarized below:

	Beginning Balance	Additions	Deletions/ Retirements	Transfers	Ending Balance
Nondepreciable capital assets					
Land and permanent easements	\$ 2,476,703,872	\$ 678,294	\$ 11,371,066	\$ 11,410,692	\$ 2,477,421,792
Software in progress	1,497,526	480,295		(1,119,699)	858,122
Construction in progress	126,003,714	44,749,704		(19,071,011)	151,682,407
Infrastructure in progress	3,157,004,824	1,043,607,723		(1,194,853,411)	3,005,759,136
Total nondepreciable capital assets	5,761,209,936	1,089,516,016	11,371,066	(1,203,633,429)	5,635,721,457
Depreciable/amortizable capital assets					
Land improvements	24,095,878		143,997	1,851,883	25,803,764
Buildings .	264,786,204	199,998	5,358,191	5,808,436	265,436,447
Software	14,555,181	1,829,728		1,119,699	17,504,608
Equipment and vehicles	494,673,043	20,377,966	11,962,628		503,088,381
Temporary easements	5,028,257	844,892	2,868,981		3,004,168
Infrastructure	44,255,389,074		72,089,558	1,194,853,411	45,378,152,927
Total depreciable/amortizable					
capital assets	45,058,527,637	23,252,584	92,423,355	1,203,633,429	46,192,990,295
Accumulated depreciation/amortization					
Land improvements	9,089,739	980,476	60,580		10,009,635
Buildings	96,422,301	8,761,971	3,765,721		101,418,551
Software	10,482,063	1,572,520			12,054,583
Equipment and vehicles	306,789,542	34,846,237	11,195,884		330,439,895
Temporary easements	2,533,842	1,676,002	2,868,981		1,340,863
Infrastructure	22,457,845,223	275,401,177	72,089,558		22,661,156,842
Total accumulated					
depreciation/amortization	22,883,162,710	323,238,383	89,980,724		23,116,420,369
Total depreciable/amortizable capital					
assets, net	22,175,364,927	(299,985,799)	2,442,631	1,203,633,429	23,076,569,926
Total net capital assets	\$ <u>27,936,574,863</u>	\$ <u>789,530,217</u>	\$ <u>13,813,697</u>	\$	\$ <u>28,712,291,383</u>

Changes in capital assets for the year ended June 30, 2011 are summarized below:

Beginning Balance	Additions	Deletions/ Retirements	<u>Transfers</u>	Ending Balance
\$ 2,448,229,814 741,343 164,332,712 2,726,355,921 5,339,659,790	\$ 611,242 1,912,759 35,690,437 1,175,588,086 1,213,802,524	\$ 11,612,473 11,612,473	\$ 39,475,289 (1,156,576) (74,019,435) (744,939,183) (780,639,905)	\$ 2,476,703,872 1,497,526 126,003,714 3,157,004,824 5,761,209,936
15,318,312 240,529,416 11,983,790 494,672,417 6,494,688 43,589,497,956 44,358,496,579	1,414,815 34,274,215 295,461 35,984,491	16,200 1,493,592 34,273,589 1,761,892 79,048,065 116,593,338	8,793,766 25,750,380 1,156,576 744,939,183 780,639,905	24,095,878 264,786,204 14,555,181 494,673,043 5,028,257 44,255,389,074 45,058,527,637
8,538,880 89,024,292 7,699,510 303,478,586 2,130,921 21,839,004,396 22,249,876,585	567,059 8,444,471 2,782,553 35,825,773 2,164,813 697,888,892 747,673,561	16,200 1,046,462 32,514,817 1,761,892 79,048,065 114,387,436	 	9,089,739 96,422,301 10,482,063 306,789,542 2,533,842 22,457,845,223 22,883,162,710
22,108,619,994 \$27,448,279,784	_(711,689,070) \$_502,113,454	2,205,902 \$_13,818,375	<u>780,639,905</u> \$	22,175,364,927 \$27,936,574,863

Note 5: Risk Management

The Department is exposed to various risks of loss related to torts; theft of, damage to and destruction of assets; errors and omissions; injuries to employees; and natural disasters. In addition, various lawsuits against the Department arise incident to the Department's normal operations. These risks have been classified as workers' compensation, vehicle liability, general liability, condemnation and inverse condemnation, contractor suits, employment suits, environmental regulatory liability and levy and drainage district suits. It is the policy of the Department to manage its risks internally, with the exception of purchased earthquake and major building insurance policies. No insurance settlements exceeded coverage in the last three years. In addition, all State employees and officers are covered by the State's Legal Expense Fund.

(A) Workers' Compensation, Vehicle and General Liabilities

The Department sets aside assets for the settlement of workers' compensation, vehicle liability and general liability claims in an internal service fund, the MHTC Self-Insurance Fund. Section 537.610 RSMo. limits the liability of the State and its public entities on claims within the scope of Sections 537.600 to 537.650 RSMo., except for those claims governed by the provisions of the Missouri Workers' Compensation Law, Chapter 287 RSMo. The limits were \$2,618,230 and \$2,545,062 for all claims arising out of a single accident or occurrence, and \$392,734 and \$381,759 for any one person in a single accident or occurrence, at June 30, 2012 and 2011, respectively, as set by the Missouri Department of Insurance.

Estimated pending self-insurance claims represent the expected losses to be realized on known claims pending and include minor non-incremental claims adjustment expenses. Estimated unreported claims represent expected losses or claims incurred but not reported. Amounts are reported based on actuarial calculations. Liabilities for incurred losses related to workers' compensation and general and vehicle liability claims are reported at their discounted value, assuming an investment yield of 2.0 percent.

Changes in pending self-insurance claims and incurred but not reported claims for workers' compensation, vehicle and general liability during the past two years are:

		Current Claims			
	Beginning <u>Balance</u>	and Estimate Changes	Claim <u>Payments</u>	Ending Balance	
2012	\$89,983,640	\$13,292,119	\$15,450,710	\$87,825,049	
2011	\$81,561,271	\$28,562,858	\$20,140,489	\$89,983,640	

(B) Other Claims

Claims for condemnation and inverse condemnation, contractor suits, levy and drainage district suits, environmental regulatory liability and employment suits are paid from the State Road Fund. Liabilities are reported when it is probable that a loss has occurred and the amount of that loss can be reasonably estimated. As listed in the Financing and Other Obligations note disclosure, the Department has approximately \$2,424,143 and \$9,581,694 in claims and judgments payable at June 30, 2012 and 2011, respectively. The Department is involved in other such suits for which no liability has been recorded, as a probable loss has not occurred. The aggregate potential liability of all claims deemed probable or possible to result in a loss was estimated to be approximately \$8,087,646 and \$14,894,695 as of June 30, 2012 and 2011, respectively. These estimates are within a range of \$4,901,649 to \$18,153,142 and \$9,011,397 to \$30,128,128 as of June 30, 2012 and 2011, respectively.

Note 6: Medical and Life Insurance Plan

The MoDOT and Missouri State Highway Patrol (MSHP) Insurance Plan (the Medical and Life Insurance Plan) Internal Service Fund accounts for the medical coverage provided on a self-insured basis and life insurance and transplant insurance benefits underwritten by commercial insurance companies. These benefits are available to employees, retirees, certain disabled employees, spouses, certain dependents and survivors of deceased employees and retirees of the Department, the MSHP and the MoDOT and Patrol Employees' Retirement System (MPERS). Changes to plan benefits and funding are required to be approved by the Commission. Incurred but not reported claims of \$11,500,000 and \$11,400,000 were reported in the Medical and Life Insurance Plan as of June 30, 2012 and 2011, respectively.

Claims incurred but not reported represent estimated unreported claims. This liability is established from an actuarial report, which is based on data provided by the Department and claims administrators. Changes in the incurred but not reported claims liability during the past two years are:

	Roginning	Current Claims Beginning and Estimate Claim					
	<u>Balance</u>	<u>Changes</u>	<u>Payments</u>	Ending Balance			
2012	\$11,400,000	\$105,676,000	\$105,576,000	\$11,500,000			
2011	\$11,800,000	\$103,234,000	\$103,634,000	\$11,400,000			

Note 7: Other Post-Employment Benefits (OPEB)

The Department provides a portion of health care insurance through the Medical and Life Insurance Plan, as discussed in the prior Note, in accordance with Section 104.270 RSMo. For purposes of reporting OPEB costs and obligations in accordance with GASB Statement 45, the Insurance Plan is disclosed within the state of Missouri reporting entity as a single employer plan. However, it is disclosed for the Department's reporting purposes as an agent, multiple-employer plan, as it includes employees of MoDOT, MSHP and MPERS, and is not a separate legal entity. These other post-employment benefit costs are included in the Medical and Life Insurance Plan Internal Service Fund.

Eligible members are employees who retire from the Department participating in the Medical and Life Insurance Plan with a minimum of five years of creditable service if hired before January 1, 2011 or ten years of creditable service if hired on or after January 1, 2011. Premiums vary by coverage categories, which include retirees, certain disabled employees, spouses, certain dependents and survivors of deceased employees and retirees. Members' and the Department's required contribution rates average approximately 52.0 percent and 48.0 percent, respectively, of total premiums. Plan member contributions range from \$33 to \$714 per month. The medical insurance benefits, and employer and member contribution amounts, are recommended by the Medical and Life Insurance Plan's Board of Trustees and are approved by the Commission. The Insurance Plan is financed on a pay-as-you-go basis.

		Plan Total			Department Portion	<u> </u>
	<u>2012</u>	<u>2011</u>	2010	<u>2012</u>	2011	<u>2010</u>
Annual OPEB Cost Net OPEB obligations at year end Percentage of annual OPEB	\$105,844,626 377,530,018	\$109,284,533 300,262,255	\$110,385,424 221,323,950	\$ 75,896,217 268,544,583	\$ 79,024,650 214,407,085	\$ 83,132,045 157,985,387
cost contributed	n/a	n/a	n/a	29 %	29 %	27 %

The Department contributed \$21.8 and \$22.6 million, including implicit rate subsidies, during fiscal years 2012 and 2011, respectively. Payments for OPEB liabilities are made from the Road Fund. Although funding is not related to payroll amounts, an equivalent Annual Required Contribution (ARC) rate would be 33.8 percent and 31.5 percent of annual covered payroll of \$224,455,344 and \$251,164,672 for fiscal years 2012 and 2011, respectively. MoDOT's share of the changes in the Plan's net OPEB obligation at June 30, 2012 is as follows:

Normal cost	\$ 29,392,615
Amortization payment	46,057,394
Interest on net OPEB obligation	13,043,569
Adjustment to ARC	<u>(12,597,361</u>)
Annual OPEB cost	75,896,217
Contributions	<u>(21,758,719</u>)
Increase in net OPEB obligation	54,137,498
Net OPEB Obligation – beginning of year	<u>214,407,085</u>
Net OPEB Obligation – end of year	\$ <u>268,544,583</u>

Based on an actuarial valuation report as of July 1, 2011, the Plan's total actuarial accrued liability is \$1,082.7 million. Because the Plan is an internal service fund of the Department, the Plan's assets have not been set aside; therefore, there is no actuarial value of assets. The Department's portion of the actuarial accrued liability at year-end was as follows:

Actuarial accrued liability (AAL)	\$783,896,843
Actuarial value of assets	
Unfunded actuarial accrued liability (UAAL)	\$783,896,843
Funded ratio (actuarial value of plan assets/AAL)	0 %
Covered payroll	\$224,455,344
UAAL as a percentage of covered payroll	349 %

Actuarial valuations reflect a long-term perspective and involve estimates of the value of reported amounts and assumptions about the probability of events far into the future. These calculations are subject to continual revision as actual results are compared to past expectations and new estimates are made about the future. A Schedule of Funding Progress, presented as Required Supplementary Information, follows the Notes to the Financial Statements. As allowed by the GASB, this reporting requirement is being implemented prospectively, as data is not available for prior years. Over time, a Schedule of Funding Progress presents trend information about whether the actuarial value of plan assets is increasing or decreasing relative to the actuarial accrued liability for benefits. The actuarial calculations have been based on the substantive plan in place at the time of valuation and on the pattern of cost sharing between the employers and members at that point.

The actuarial methods and assumptions utilized in the valuation were as follows:

Actuarial cost method projected unit credit
UAAL amortization method level dollar amount
UAAL amortization period, closed/open 30 years, open
Investment return (discount) rate 4.5 %
Healthcare cost trend rate 8%, decreasing
to 5% in 2017

Note 8: Financing and Other Obligations

Changes in long-term obligations for the year ended June 30, 2012 were as follows:

Obligation	Beginning Balance	Additions	Reductions	Ending Balance	Due Within One Year
State road bonds	\$3,204,715,000	\$	\$133,190,000	\$3,071,525,000	\$153,525,000
Notes issued	23,678,011	9,097,003	4,370,429	28,404,585	9,227,039
Capital leases	8,476,373	11,747	6,021,931	2,466,189	306,499
Claims and judgments	9,581,694	1,181,253	8,338,804	2,424,143	1,684,143
Compensated absences	36,930,821	18,011,803	21,795,052	33,147,572	21,795,052
Pollution remediation	137,033	6,014	92,084	50,963	50,963
	\$ <u>3,283,518,932</u>	\$ 28,307,820	\$ <u>173,808,300</u>	\$ <u>3,138,018,452</u>	\$ <u>186,588,696</u>
Amortization of financing ac Deferred refunding	tivity:				
difference				(17,195,647)	
Discount				(102,939)	
Premium				<u>99,631,788</u>	
				\$3,220,351,654	

Changes in long-term obligations for the year ended June 30, 2011 were as follows:

Obligation	Beginning Balance	Additions	Reductions	Ending Balance	Due Within One Year
State road bonds Notes issued	\$3,352,640,000 20.537.068	\$130,390,000 10.095.569	\$278,315,000 6,954,626	\$3,204,715,000 23,678,011	\$133,190,000 4,370,430
Federal Highway	20,337,000	10,095,569	0,934,020	23,070,011	4,370,430
Administration loan	12,169,793		12,169,793		
Capital leases	14,321,546	4,868,805	10,713,978	8,476,373	2,994,321
Claims and judgments	4,067,320	8,914,849	3,400,475	9,581,694	4,321,693
Compensated absences	37,908,860	22,118,819	23,096,858	36,930,821	23,096,858
Pollution remediation	14,653	197,919	75,539	137,033	137,033
	\$ <u>3,441,659,240</u>	\$ <u>176,585,961</u>	\$ <u>334,726,269</u>	\$ <u>3,283,518,932</u>	\$ <u>168,110,335</u>
Amortization of financing act	ivity:			(00, 400, 040)	
difference				(20,429,813)	
Discount Premium				(117,136) 116,532,498	
Fremium				\$3.379.504.481	

Information related to claims and judgments and compensated absences can be found in the Summary of Significant Accounting Policies Note and the Risk Management Note.

Payments on state road bonds are made from the Road Fund and the Road Bond Fund. Compensated absences are made by the governmental funds from which the related salaries are paid. All other long-term obligation payments are liquidated from the Road Fund.

House Bill 1742, signed by the Governor on May 30, 2000, authorized the Department to issue bonds of \$2.25 billion through 2006, with no more than \$500.0 million issued in any one year. Under Constitutional Amendment 3, approved by Missouri voters on November 2, 2004, the authority of the Commission to issue State Road bonds is not subject to statutory provisions.

In December 2003, the Commission entered into a line-of-credit with the MTFC. The maximum amount available in the line-of-credit is the total uncommitted balance of the MTFC accounts. The primary purpose of the loan is to finance federally funded construction projects in the event of federal reimbursement delays for Road Fund projects. The Commission will make a lump-sum payment of principal and interest three months after the loan is advanced. At June 30, 2012 and 2011, no advances had been made to MoDOT on the line-of-credit agreement.

(A) State Road Bonds

1. Bonded Debt Detail:

	2012	2011
Series A 2001 State Road bonds, originally issued for \$200,000,000, to finance projects in conformity with the priorities established in the 1992 plan developed by the Department due in annual installments of \$7,110,000 to \$10,535,000 beginning February 1, 2003 through 2015; interest varying from 2.25 percent to 5.125 percent; secured by revenues collected under Article IV, Section 30(b) of the Missouri Constitution.	\$	\$ 10,125,000
Series A 2002 State Road bonds originally issued for \$203,000,000, to finance projects in conformity with the priorities established in the 1992 plan developed by the Department due in annual installments of \$7,435,000 to \$10,075,000 beginning February 1, 2004 through 2015; interest varying from 3.00 percent to 5.25 percent; secured by revenues collected under Article IV, Section 30(b) of the Missouri Constitution.		9,675,000
Series A 2003 State Road bonds, originally issued for \$254,000,000, to finance projects in conformity with the priorities established in the 1992 plan developed by the Department due in annual installments of \$8,125,000 to \$18,910,000 beginning February 1, 2005 through 2023; interest varying from 2.00 percent to 5.00 percent; secured by revenues collected under Article IV, Section 30(b) of the Missouri Constitution.		11,990,000
Series A 2005 State Road bonds, originally issued for \$278,660,000, to finance projects pursuant to the Smoother, Safer, Sooner road and bridge program, due in annual installments of \$23,835,000 to \$33,940,000 beginning May 1, 2006 through 2015; interest varying from 2.50 percent to 5.00 percent; secured by revenues collected under Article IV, Section 30(b) of the Missouri Constitution.	97,075,000	126,460,000
Series B 2005 State Road bonds, originally issued for \$72,000,000, to finance projects pursuant to the Smoother, Safer, Sooner road and bridge program, demand bonds due in 2015; variable interest rate determined weekly, not to exceed 10 percent or the maximum rate permitted by law; secured by revenues collected under Article IV, Section 30(b) of the Missouri Constitution. See Variable Rate Demand Bonds subsection.	45,095,000	58,920,000
Series A 2006 State Road bonds, originally issued for \$296,670,000, to finance projects pursuant to the Smoother, Safer, Sooner road and bridge program; due in annual installments of \$10,000,000 to \$49,085,000; beginning in 2009 through 2021; interest varying from 3.75 percent to 5.00 percent; secured by revenues collected under Article IV, Section 30(b) of the Missouri Constitution.	231,670,000	251,670,000
Series B 2006 State Road bonds, originally issued for \$503,330,000, to finance projects pursuant to the Smoother, Safer, Sooner road and bridge program due in annual installments of \$67,735,000 to \$121,210,000 beginning in 2022 through 2026; interest varying from 4.50 percent to 5.00 percent; secured by revenues collected under Article IV, Section 30(b) of the Missouri Constitution.	503,330,000	503,330,000
Series 2006 Refunding State Road bonds, originally issued for \$394,870,000, to advance refund certain portions of Series A 2000 through 2003 State Road bonds; due in annual installments of \$13,110,000 to \$61,200,000 beginning February 1, 2013 through 2022; interest varying from 4.00 percent to 5.00 percent; secured by revenues collected under Article IV, Section 30(b) of the Missouri Constitution.	394,870,000	394,870,000

Series A 2007 State Road bonds, originally issued for \$526,800,000, to finance projects pursuant to the Smoother, Safer, Sooner road and bridge program due in annual installments of \$1,600,000 to \$69,765,000 beginning in 2009 through 2027; interest varying from 4.00 percent to 5.25 percent; secured by revenues collected under Article IV, Section 30(b) of the Missouri Constitution.	504,680,000	510,145,000
Series A 2008 Federal Reimbursement State Road Bonds, originally issued for \$142,735,000, to finance federally-eligible projects, including the new I-64 project in St. Louis, due in annual installments of \$7,140,000 to \$12,870,000 beginning in 2011 through 2025; interest varying from 3.00 percent to 5.00 percent; secured by revenues collected from federal highway reimbursements.	128,240,000	135,595,000
Series A 2009 Federal Reimbursement State Road Bonds, originally issued for \$195,625,000, to finance federally-eligible projects, including the Safe and Sound bridge program, due in annual installments of \$14,505,000 to \$21,870,000 beginning in 2011 through 2021; interest varying from 2.00 percent to 5.00 percent; secured by revenues collected from federal highway reimbursements.	165,935,000	181,120,000
Series B 2009 Federal Reimbursement State Road Bonds, originally issued for \$404,375,000, to finance federally-eligible projects, including the Safe and Sound bridge program, due in annual installments of \$23,175,000 to \$43,250,000 beginning in 2022 through 2033; interest varying from 4.80 percent to 5.45 percent, exclusive of expected U.S. Treasury subsidy; secured by revenues collected from federal highway reimbursements.	404,375,000	404,375,000
Series C 2009 State Road bonds, originally issued for \$300,000,000, to finance projects pursuant to Amendment 3 due in annual installments of \$19,070,000 to \$28,015,000 beginning in 2017 through 2029; interest varying from 4.31 percent to 5.63 percent, exclusive of expected U.S. Treasury subsidy; secured by revenues collected under Article IV, Section 30(b) of the Missouri Constitution.	300,000,000	300,000,000
Series A 2010 Federal Reimbursement State Road Bonds, originally issued for \$128,865,000, to finance federally-eligible projects, including the new Mississippi River Bridge in St. Louis and the Safe and Sound bridge program, due in annual installments of \$2,745,000 to \$13,610,000 beginning in 2011 through 2022; interest varying from 1.50 percent to 5.00 percent; secured by revenues collected from federal highway reimbursements.	109,730,000	119,915,000
Series B 2010 Federal Reimbursement State Road Bonds, originally issued for \$56,135,000, to finance federally-eligible projects, including the new Mississippi River Bridge in St. Louis and the Safe and Sound bridge program, due in annual installments of \$11,290,000 to \$15,425,000 beginning in 2022 through 2025; interest varying from 4.72 percent to 5.02 percent, exclusive of expected U.S. Treasury subsidy; secured by revenues collected from federal highway reimbursements.	56,135,000	56,135,000
Series C 2010 Refunding State Road bonds, originally issued for \$130,390,000, to advance refund certain portions of Series A 2001 through 2003 State Road bonds; due in annual installments of \$1,205,000 to \$31,145,000 beginning February 1, 2013 through 2023; interest varying from 3.00 percent to 5.00 percent; secured by revenues collected under Article IV, Section 30(b) of the Missouri Constitution.		
	130,390,000	130,390,000
	\$ <u>3,071,525,000</u>	\$ <u>3,204,715,000</u>

2. Tax Status of Bonds

Tax-Exempt issuances: The Series Refunding Series 2006 and 2010 bonds are Senior Bonds and would take priority in payment over other bonds. The Series A 2005 and Series A and B 2006 bonds are First Lien bonds. The Series A 2007 bonds are Second Lien bonds. The Series B 2005 bonds are Third Lien bonds. The Series A 2008, A 2009 and A 2010 bonds are liens on federal highway reimbursement revenues. As tax-exempt issuances, these bonds are subject to federal arbitrage regulations.

Taxable issuances: The Series B 2009 and B 2010 bonds are liens on federal highway reimbursement revenues. The Series C 2009 bonds are Third Lien bonds. These bonds are taxable Build America Bonds as established under the American Recovery and Reinvestment Act.

3. Variable Rate Demand Bonds

The Series B 2005 State Road bonds were issued as variable rate instruments with weekly rate changes. The remarketing agents determine the interest rate as the lowest rate that will permit the bonds to be sold at par. During the year, interest rates ranged from 0.04 percent to 0.25 percent. Accrued interest is paid on a monthly basis. These bonds are demand obligations and are subject to tender. If the tendered bonds cannot be remarketed, the remarketing agents have agreed to purchase the bonds and hold them for a maximum of 180 days. The remarketing agents receive quarterly fees to provide the service. The fees are 7.5 basis points of amounts outstanding.

Under an irrevocable letter of credit issued by State Street Bank and Trust Company, the bank is obligated to pay the bond trustee the purchase price of bonds not remarketed. The original letter of credit expires July 21, 2012. The letter of credit was extended to match the final maturity of the bonds, May 1, 2015.

If monies are drawn on the letter of credit, the Commission may pay the purchase price of the bonds or obtain a liquidity advance, payable 60 days following the advance, with interest at the federal funds rate plus 0.5 percent. The Commission may enter into a term loan of up to three years bearing interest at a rate equal to the federal funds rate plus 1.5 percent. If the term loan were to be utilized because the outstanding amount of \$45,095,000 was not resold, the Commission would be required to pay approximately \$7,748,000 semi-annually for 3 years, assuming a 1.75 percent interest rate. The Department pays quarterly fees of 17 basis points to the bank. Under the extended letter of credit, the quarterly fees are 60 basis points.

4. Bond Debt Maturity

Annual debt service requirements to maturity are indicated in the following schedule. The interest amounts for the demand obligation bonds reflect the year-end rate of 0.18 percent and are based upon the current debt service schedule. The interest payments for the Build America Bonds are shown excluding the expected receipt of interest subsidy payments from the U.S. Treasury.

Fiscal Year	Principal Due	Interest Due	Total Due
2013	\$ 153,525,000	\$ 149,349,458	\$ 302,874,458
2014	162,050,000	143,401,648	305,451,648
2015	169,550,000	136,782,527	306,332,527
2016	168,470,000	129,749,440	298,219,440
2017	195,410,000	121,907,806	317,317,806
2018-2022	1,066,625,000	458,050,547	1,524,675,547
2023-2027	862,630,000	199,713,102	1,062,343,102
2028-2032	250,015,000	49,044,338	299,059,338
2033-2037	43,250,000	2,354,962	45,604,962
	\$ 3.071.525.000	\$1,390,353,828	\$4.461.878.828

(B) Notes Issued

1. Notes Issued Detail:

	2012	2011
City of Fulton; to make improvements at Business Route 54 and Second Street; principal due August 5, 2012; no interest will accrue.	981,014	981,014
Joplin Special Road District; to make improvements at Route 43 and Douglas Fir Road; principal due August 1, 2011; no interest will accrue.		175,332
City of Kansas City; to make improvements at Route 150 and Botts Road; principal due August 1, 2012 and August 1, 2013; no interest will accrue.	6,060,647	5,037,576
Kansas City Southern Railway; replace an at-grade intersection at Route 150 and Thunderbird Road; principal due August 15, 2012 and August 15, 2014; no interest will accrue.	390,481	
City of Kirksville; to improve access along Route 63; principal due August 1, 2012; no interest will accrue.	67,121	
City of Moberly; to make improvements to Routes 24 and DD; principal due August 1, 2011; no interest will accrue.		428,000
City of Oak Grove; to widen Route F; principal due August 1, 2012; no interest will accrue.	22,475	
City of O'Fallon; to accelerate a portion of the Route 364 (Page Avenue Extension) project, which consists of constructing a south outer road; principal due July 1, 2015; no interest will accrue.	8,835,335	8,835,335
City of Pacific; to make improvements to Route I-44; principal due August 1, 2011; no interest will accrue.		459,643
City of Poplar Bluff; to improve intersections at Route 67, Business Route 67, and Oak Grove Road; principal due August 1, 2014; no interest will accrue.	1,296,312	
City of Rogersville; to make improvements to Route 60; principal due August 1, 2012; no interest will accrue.	355,733	355,733
Show Me Ethanol; to make improvements to Route 24; principal due July 29, 2011; no interest will accrue.		112,496
City of Springfield; to make improvements on Route 60 (James River Freeway) and National Avenue; principal due August 1, 2011 and August 1, 2012; no interest will accrue.	2,028,216	3,256,077
County of St. Charles; to provide a location, needs and cost study of a river crossing on Highway 40 between St. Louis County and St. Charles County; principal due July 1, 2020; no interest will accrue.	644,498	644,498
County of St. Charles; to make improvements to Route 364; principal due August 1, 2012 and August 1, 2013; no interest will accrue.	7,340,753	1,992,867
City of Trenton; to make improvements to Route 65; principal due August 1, 2012; no interest will accrue.	382,000	382,000
City of Waynesville; to make improvements parallel to I-44; principal due August 1, 2011; no interest will accrue.		1,017,440
	\$ <u>28,404,585</u>	\$ <u>23,678,011</u>

2. Notes Issued Debt Maturity

Annual debt service requirements to maturity are indicated in the following schedule. The Commission is responsible for loan interest payments to make improvements to Highway 36, due in annual installments beginning in fiscal year 2011 through 2020, at an interest rate of 3.99 percent. The U.S. Highway 36 – Interstate 72 Corridor Transportation Development District is responsible for principal payments.

Fiscal Year	Principal Due	Interest Due	Total Due
2013	\$ 9,227,039	\$ 990,371	\$10,217,410
2014	7,340,754	868,876	8,209,630
2015	2,356,959	749,575	3,106,534
2016	8,835,335	627,680	9,463,015
2017		506,783	506,783
2018-2022	644,498	797,362	1,441,860
	\$28,404,585	\$4,540,647	\$32,945,232

(C) Capital Lease Obligations

The Department is committed under several capital leases to finance the acquisition of various vehicles and equipment, as well as a building. Lease-purchase agreements for equipment, vehicles and the building grant a security interest in the related capital assets. The assets acquired through these capital leases are included in capital assets as follows:

	<u>2012</u>	2011
Building	\$4,106,522	\$ 4,106,522
Equipment	269,248	415,791
Vehicles		8,079,361
Total capital leased assets	4,375,770	12,601,674
Accumulated depreciation	<u>1,069,322</u>	1,663,841
Capital leased assets, net	\$ <u>3,306,448</u>	\$ <u>10,937,833</u>

The following schedule presents the future minimum lease payments under the capital leases and the present value of the future minimum lease payments as of June 30, 2012:

2013	\$	426,368
2014		422,912
2015		403,564
2016		396,000
2017		396,000
2018-2022	_	957,000
Total minimum lease payments	3	3,001,844
Less: amount representing interest	_	535,655
Present value of minimum lease payments	\$2	,466,189

(D) Pollution Remediation Obligations

During 2012, MoDOT performed work related to Missouri Department of Natural Resources' requirements for lagoons and a fuel leak. MoDOT is currently involved in remediation activities in two instances related to buildings and grounds caused by chemical contamination as well as an additional lagoon issue. The potential for pollution remediation exists; however, any future remediation obligations are not yet estimable.

Note 9: Tax Revenues

Tax revenues for the fiscal years 2012 and 2011 were as follows:

	State Highways and Transportation Department Fund	State Road Fund	State Road Bond Fund	Nonmajor Funds	Total
Fuel taxes	\$496,148,454	\$ 148,356	\$	\$ 311,282	\$496,608,092
Sales and use taxes	_54,574,874	<u>119,376,944</u>	108,929,749	<u>8,397,602</u>	291,279,169
Total tax revenue	\$550,723,328	\$ <u>119,525,300</u>	\$108,929,749	\$ <u>8,708,884</u>	\$787,887,261
	State Highways and Transportation Department Fund	State Road Fund	State Road Bond Fund	Nonmajor Funds	Total 2011
Fuel taxes	\$499,033,246	\$ 133,520	\$	\$ 249,421	\$499,416,187
Sales and use taxes	<u>51,011,271</u>	<u>110,286,871</u>	<u>100,534,982</u>	<u>7,503,329</u>	<u>269,336,453</u>
Total tax revenue	\$ <u>550,044,517</u>	\$ <u>110,420,391</u>	\$ <u>100,534,982</u>	\$ <u>7,752,750</u>	\$ <u>768,752,640</u>

Taxes are remitted by the Missouri Department of Revenue to the Department subsequent to collection. The Department receives the following taxes:

- Fuel taxes are paid on the sale of gasoline, aviation fuel used in propelling aircraft with reciprocating engines and diesel fuel. The taxes are authorized by Sections 142.010 142.350, 155.080 and 155.090, and 142.362 142.621 RSMo., respectively. The tax rate on gasoline and diesel fuels is \$0.17 per gallon. The Department receives 75.0 percent of the first \$0.11 and 70.0 percent of the next \$0.06. The remaining tax is distributed to cities and counties. In addition, the Department receives the entire tax on aviation fuel of \$0.09 per gallon.
- Sales and use taxes are paid on the purchase of any new or used motor vehicle or trailer, on vehicles purchased out of state and titled in Missouri and on the sale of a vehicle between individuals within Missouri. The taxes are authorized by Sections 144.070 and 144.440 RSMo. The general sales tax rate is 3.0 percent and Proposition C tax (Section 144.701 RSMo.) is 1.0 percent, for a total of 4.0 percent. The Department receives 75.0 percent of the motor vehicle sales voter-approved Constitutional Amendment 3 tax. The remainder is distributed to cities, counties and school districts. The Department receives 100 percent of the 3.0 percent general use tax and 75.0 percent of the Proposition C use tax. The other 25.0 percent of the Proposition C use tax is distributed to cities and counties. In addition, the Department receives sales and use tax on aviation jet fuel, limited to a maximum of \$10.0 million in each calendar year.

Note 10: Interfund Transactions

State statute (226.200 RSMo.) requires the transfer of unspent monies in the Highway Fund to the State Road Fund on a monthly basis. Transfers for the years ended June 30, 2012 and 2011 were as follows:

	2012		20	2011	
	Transfers In	Transfers Out	Transfers In	Transfers Out	
State Highways and					
Transportation Department Fund	\$	\$496,854,460	\$	\$515,180,883	
State Road Fund	496,854,460		<u>515,180,883</u>		
Total transfers	\$ <u>496,854,460</u>	\$ <u>496,854,460</u>	\$ <u>515,180,883</u>	\$ <u>515,180,883</u>	

The due to/from amounts in the Road Fund and non-major funds represent interfund services provided and used. Amounts receivable/payable as of June 30, 2012 and 2011 were as follows:

	2012		20	2011	
	Receivable	<u>Payable</u>	Receivable	Payable	
State Road Fund	\$6,638,409	\$	\$708,810	\$	
Nonmajor Funds		<u>6,638,409</u>		<u>708,810</u>	
Total due to/from	\$ <u>6,638,409</u>	\$ <u>6,638,409</u>	\$ <u>708,810</u>	\$ <u>708,810</u>	

Note 11: Pension Plan

The MoDOT and Patrol Employees' Retirement System (MPERS) provides retirement, death, and disability benefits. MPERS was established in accordance with Section 104.020 RSMo., and is administered by an 11-member Board of Trustees. Employees eligible to be members of MPERS are those working in a position that normally requires the performance of duties for at least 1,040 hours annually. Employees accrue benefits (become vested in the system) after five years of creditable service for those hired before January 1, 2011, and after ten years for those hired on or after January 1, 2011.

Contributions paid to the system are determined by an actuary and are set by the Board. Contribution rates are calculated as a percentage of payroll. Employees hired prior to January 1, 2011 do not contribute to MPERS. New employees hired for the first time on or after January 1, 2011 contribute 4.0 percent. The annual contribution amount is designed to provide amounts to fund benefits designated by State statute to be funded in advance. Any amendments to the plan require changes in State statute. Contributions to MPERS for fiscal years 2012 and 2011 were 45.45 percent and 39.46 percent, respectively, of eligible (covered) payroll. The Department made 100 percent of its required contributions of \$102,014,954 in 2012, \$99,109,317 in 2011, and \$83,667,034 in 2010. The MPERS' funded status ratio was 46.0 percent and 43.3 percent as of June 30, 2012 and 2011, respectively.

For reporting purposes, MoDOT discloses the MPERS as a multiple-employer cost-sharing plan, because it includes employees of MoDOT, MSHP, and MPERS. However, the state of Missouri discloses MPERS as a single employer plan, since all employers are agencies within the state. As a separate legal entity, MPERS issues its own stand-alone financial report, which provides detailed information regarding actuarial assumptions and funding progress. Copies may be requested from the MoDOT and Patrol Employees' Retirement System, P.O. Box 1930, Jefferson City, Missouri 65102, or can be found online at www.mpers.org.

The following are disclosures related to actuary-specific criteria involved in determining the contribution rate:

The Plan's funding policy provides for actuarially-determined and board-approved employer contributions, using the entry-age normal cost method on a closed group basis. The fiscal year 2012 contribution rate was based on a 14-year closed amortization period for unfunded retiree liabilities and a 29-year closed amortization period for other unfunded liabilities.

Note 12: Commitments and Contingencies

(A) Unemployment Benefits

The Department is subject to the Missouri Employment Security Law. Department employees who qualify are entitled to benefit payments during periods of unemployment. The Department is required to reimburse the Division of Employment Security for benefit payments made to its former employees. The Department has identified no practical method of estimating the amount of future benefit payments that may be made to former employees for wage credits earned prior to June 30, 2012 and 2011. Consequently, this potential obligation is not included in the accompanying basic financial statements. Total reimbursements made by the Department were \$457,003 and \$639,398 for fiscal years 2012 and 2011, respectively.

(B) Construction Commitments

Construction awards outstanding for both state and federal participating projects at June 30, 2012 and 2011 amounted to approximately \$1,325,264,332 and \$1,113,953,632, respectively. The federal portion of this total was \$992,482,283 and \$795,777,356, or approximately 74.89 percent and 71.44 percent, for 2012 and 2011, respectively.

(C) Operating Leases

The Department is committed under operating leases for buildings, as well as various office and maintenance equipment. Lease expenditures for the years ended June 30, 2012 and 2011 amounted to \$2,300,102 and \$2,597,512, respectively. Future minimum lease payments for these leases are as follows:

	<u>2012</u>	<u> 2011</u>
Year ending:		
2012	\$	\$852,888
2013	457,123	38,456
2014	157,418	1,106
2015	150,804	300
2016	150,754	
2017	<u>95,866</u>	
	\$ <u>1,011,965</u>	\$ <u>892,750</u>

(D) Federal Funding

The Department receives federal grants that are subject to review and audit by federal grantor agencies. This could result in requests for reimbursement by the grantor agency for any expenditures disallowed under grant terms. The Department believes such disallowances, if any, would be immaterial.

Note 13: Net Asset and Fund Balance Deficits

The MHTC Self-Insurance Plan fund, an internal service fund, had a net asset deficit of \$8,442,470 at June 30, 2012. Funding is based on annual actuarial studies and budget availability. Increases in appropriations and claims management should eliminate the deficit over time.

The Highway Safety Fund, a nonmajor fund, had a deficit fund balance at June 30, 2012 of \$2,898,764. The National Highway Traffic Safety Administration provides financing for the Highway Safety Fund. The Highway Safety Fund expenditures are recorded as incurred and, under the modified accrual basis, the corresponding revenue has been deferred due to the timing of receipts.

Note 14: Accounting Pronouncements

(A) Deferrals and Net Position

MoDOT will implement GASB Statement 63, Financial Reporting of Deferred Outflows of Resources, Deferred Inflows of Resources, and Net Position, and Statement 65, Items Previously Reported as Assets and Liabilities, in fiscal years 2013 and 2014, respectively. As it relates to MoDOT, Statement 63 will change the Statement of Net Assets to the Statement of Net Position. Statement 65 will require deferred outflows and inflows be reclassified from assets and liabilities, with the residual amount being net position.

(B) Pension Plan Benefits Obligation

MoDOT will implement GASB Statement 68, *Accounting and Financial Reporting for Pensions*, in fiscal year 2015. Statement 68 will require the inclusion of long-term obligations for pension benefits as a liability and will expand required disclosures. The amount to be recorded as a liability will be based on an actuarial valuation.

Required Supplementary Information

Required Supplementary Information
Budgetary Comparison Schedules – State Highways
and Transportation Department Fund
Year Ended June 30, 2012
With Summarized Financial Information for 2011

	Budgeted Amounts			Final Budget and Actual		
	Original	<u>Final</u>	Actual	2012	2011	
Budgetary fund balance,						
beginning of year	\$ 8,995,693	\$ 8,995,693	\$ 8,995,693	\$	\$	
Resources (inflows)						
Fuel taxes	495,031,000	495,031,000	496,252,733	1,221,733	13,136,724	
License, fees and permits	185,477,718	185,477,718	183,747,589	(1,730,129)	827,566	
Vehicle sales and use taxes	45,709,718	45,709,718	53,322,523	7,612,805	7,349,640	
Interest	334,000	334,000	310,522	(23,478)	(348,539)	
Intergovernmental/cost						
reimbursements/miscellaneous	4,850,000	4,850,000	5,089,662	239,662	2,310,900	
Amount available for						
appropriation	740,398,129	740,398,129	747,718,722	7,320,593	23,276,291	
Charges to appropriations (outflows)						
Appropriations spent by other	000 470 000	200 200 255	040 570 000	40 704 047	04.007.700	
state agencies	<u>260,178,996</u>	<u>260,280,355</u>	240,576,038	<u>19,704,317</u>	<u>24,037,733</u>	
Total charges to appropriations	260,178,996	260,280,355	240,576,038	19,704,317	24,037,733	
Transfers to State Road Fund	(525,000,000)	(525,000,000)	(496,854,460)	28,145,540	9,819,117	
Budgetary fund balance,						
end of year	\$ <u>(44,780,867</u>)	\$ <u>(44,882,226</u>)	\$ <u>10,288,224</u>	\$ <u>55,170,450</u>	\$ <u>57,133,141</u>	

Variances Between

Variances Between

Required Supplementary Information

Budgetary Comparison Schedules – State Road Fund Year Ended June 30, 2012 With Summarized Financial Information for 2011

	Budgeted Amounts			Final Budget and Actual		
	Original	Final	Actual	2012	2011	
	<u> </u>	Tilla	Notadi			
Budgetary fund balance,						
beginning of year	\$1,458,848,996	\$1,458,848,996	\$1,458,848,996	\$	\$	
Resources (inflows)						
Fuel taxès	107,000	107,000	148,356	41,356	27,520	
License, fees and permits	86,823,000	86,823,000	99,271,707	12,448,707	9,530,179	
Vehicle sales and use taxes	108,290,000	108,290,000	116,649,154	8,359,154	11,177,332	
Interest	10,190,000	10,190,000	8,695,167	(1,494,833)	108,409	
Intergovernmental/cost				,		
reimbursements/miscellaneous	140,800,000	140,800,000	143,813,702	3,013,702	(11,187,684)	
Federal government	886,464,000	830,052,000	864,691,768	34,639,768	546,009,894	
American Recovery and						
Reinvestment Act	70,000,000	70,000,000	89,507,387	19,507,387	78,932,942	
Amount available for				<u> </u>	·	
appropriation	2,761,522,996	2,705,110,996	2,781,626,237	76,515,241	634,598,592	
Charges to appropriations (outflows)						
Administration						
Personal service	19,876,395	18,541,060	18,173,617	367,443	587,144	
Fringe benefits	27,578,700	26,585,189	25,500,299	1,084,890	1,157,957	
Expense and equipment	4,422,664	3,914,996	3,184,051	730,945	1,454,463	
Maintenance	4,422,004	3,914,990	3,104,031	730,943	1,454,405	
Personal service	148,090,101	134,293,722	128,761,432	5,532,290	3,449,353	
Fringe benefits	110,591,062	100,838,487	95,950,490	4,887,997	7,428,870	
Expense and equipment	199,851,402	207,163,793	205,349,578	1,814,215	14,926,139	
Construction	199,031,402	201,103,193	203,349,370	1,014,213	14,920,139	
Personal service	77,030,070	78,143,526	72,594,998	5,548,528	1,766,522	
	55,344,607	55,728,844	50,693,494	5,035,350		
Fringe benefits Expense and equipment	12,468,557	14,672,004	12,283,384	2,388,620	2,949,846 3,434,415	
Contracts	, ,	·	, ,	, ,		
	1,188,493,000	1,316,545,887	1,265,212,425	51,333,462	378,290,835	
Right of way purchase	15,000,000	40,000,000	36,600,614	3,399,386	(134,360)	
Program-bonds					(52,778,547)	
Fleet, facilities and						
information systems	44 504 004	40 404 400	40.050.504	204.074	075 050	
Personal service	14,561,301	13,161,498	12,859,524	301,974	375,252	
Fringe benefits	10,446,716	9,433,696	8,833,140	600,556	1,004,443	
Expense and equipment	59,859,520	60,370,085	48,417,486	11,952,599	5,252,799	
Multimodal operations	400 740	400 740	400.040	(50.400)	0.440	
Personal service	422,746	422,746	480,849	(58,103)	2,143	
Fringe benefits	314,813	314,813	273,791	41,022	65,853	
Expense and equipment	36,995	36,995	52,840	(15,845)	20,464	
Program	176,000	176,000	176,000	4 000	007.004	
Bond principal and interest payments Total charges to appropriations	<u>171,602,939</u> 2,116,167,588	171,602,939 2 251 046 280	171,601,617	<u>1,322</u> 94,946,651	<u>907,081</u> 370,160,672	
Total charges to appropriations	Z,110,107,308	2,251,946,280	2,156,999,629	94,940,00 I	310,100,012	
Transfers from Highway Fund	525,000,000	525,000,000	496,854,460	<u>(28,145,540</u>)	<u>(9,819,117</u>)	
Budgetary fund balance, end of year	\$ <u>1,170,355,408</u>	\$ <u>978,164,716</u>	\$ <u>1,121,481,068</u>	\$ <u>143,316,352</u>	\$ <u>994,940,147</u>	

Required Supplementary Information

Budget Basis to GAAP Reconciliations and Disclosure Years Ended June 30, 2012 and 2011

The following are reconciliations of the differences between the State's budgetary basis and accounting principles generally accepted in the United States of America (GAAP) basis for 2012:

	State Highways and Transportation <u>Department Fund</u>	State Road Fund
Fund balance, budgetary basis	\$ 10,288,224	\$1,121,481,068
Receivables	111,678,583	114,451,862
Due from other funds		6,638,409
Inventories		45,789,400
Payables	(8,675,401)	(127,596,556)
Deferred revenues	(3,170,852)	(44,217,888)
Change in fair value of investments	16,058	1,422,359
Fund balance, GAAP basis	\$ <u>110,136,612</u>	\$ <u>1,117,968,654</u>

The following are reconciliations of the differences between the State's budgetary basis and accounting principles GAAP basis for 2011:

	State Highways and Transportation Department Fund	State Road Fund
Fund balance, budgetary basis	\$ 8,995,693	\$1,458,848,996
Receivables	111,086,016	119,763,695
Due from other funds		708,810
Inventories		46,730,728
Payables	(9,161,657)	(135,864,188)
Deferred revenues	(3,104,907)	(40,827,754)
Change in fair value of investments	3,819	68,075
Fund balance, GAAP basis	\$_107.818.964	\$1.449.428.362

Budgetary Principles and Presentation

The budgetary comparison schedules are presented on the State's budgetary basis of accounting. Under this basis, revenues are recognized when cash is received. Expenditures are recognized for cash disbursements made during the fiscal year and for adjustments made in the lapse period, as defined by the Office of Administration.

All governmental funds reported by MoDOT have legally adopted annual budgets. The legal authority for approval of the Department's budget and amendments for the State Highways and Transportation Department Fund rests with the State Legislature. The Commission approves the State Road Fund budget and amendments. The fund level is the legal level of control for the State Road Fund. However, at any time, the Commission may approve the Department to spend more or less than the State Legislature or the fund level of the State Road Fund, which will drive the Department's budget to be higher or lower than the other legal limits.

The Department develops its budget through processes involving the districts and the central office divisions. Upon Commission approval, the legislative budget request is sent to the Office of Administration on October 1, and is forwarded to the Governor's Office. The Governor develops a recommendation regarding the budget and forwards both the budget request and the recommendation to the Legislature. The Legislature generally acts on budget matters between January and May. The Governor has veto authority and generally acts on those matters in June. Upon Commission approval in June, the Department then internally distributes available funds based on input and feedback from the districts and the central office divisions.

Required Supplementary Information

Schedule of Funding Progress Other Post-Employment Benefits

Actuarial Valuation Date	Actuarial Value of <u>Assets (a)</u>	Actuarial Accrued Liability (AAL) (b)	Unfunded AAL (UAAL) (b-a)	Funded Ratio (a/b)	Covered Payroll (c)	UAAL as a Percentage of Covered Payroll ((b-a)/c)
7/1/2007		\$686,992,459	\$686,992,459	0 %	\$262,657,307	262 %
7/1/2009		798,601,629	798,601,629	0	266,455,521	300
7/1/2011		783,896,843	783,896,843	0	224,455,344	349

Actuarial valuations are performed biennially. The Department is the majority employer participating in the MoDOT and MSHP Medical and Life Insurance Plan. The Insurance Plan's total actuarial accrued liability is \$1,082.7 million.

Because the Insurance Plan is an internal service fund of the Department, the net assets have not been set aside; therefore, there is no actuarial value of assets. This results in a calculated funded ratio of zero percent. The Insurance Plan is financed on a payas-you-go basis. The Plan's funding is not based on covered payroll; the required information is displayed for information purposes. Refer to the Medical and Life Insurance Plan and Other Post-Employee Benefits disclosures in the Notes to the Financial Statements for further information on the Insurance Plan.



This page intentionally left blank

Combining Financial Statements Nonmajor Governmental Funds

Combining Balance Sheets

Nonmajor Governmental Funds – Special Revenue June 30, 2012

With Summarized Financial Information for 2011

				State	
	Multimodal Federal <u>Fund</u>	State Transportation <u>Fund</u>	Aviation Trust Fund	Transportation Assistance <u>Revolving Fund</u>	MCS Federal Fund
Assets					
Cash and cash equivalents	\$1,954,289	\$ 825,207	\$12,613,814	\$1,269,824	\$189,697
State taxes and fees receivable		283,269	358,404		
Federal government receivable	5,985,719				365,163
Miscellaneous receivables, net	1,974,337		24,378	24,214	
Loans receivable				<u>2,516,965</u>	
Total assets	\$ <u>9,914,345</u>	\$ <u>1,108,476</u>	\$ <u>12,996,596</u>	\$ <u>3,811,003</u>	\$ <u>554,860</u>
Liabilities and Fund Balances					
Liabilities					
Accounts payable	\$8,093,039	\$ 146	\$ 232,689	\$	\$445,609
Accrued payroll	17,249	6,515	34,865		
Deferred revenue	907,414				60,782
Due to other funds	9,410	2,291	16,775		
Total liabilities	9,027,112	<u>8,952</u>	284,329		<u>506,391</u>
Fund Balances					
Unassigned					
Restricted – highways and transportation	887,233	1,099,524	12,712,267	3,811,003	48,469
Total fund balances	887,233	1,099,524	12,712,267	3,811,003	48,469
Total liabilities and fund balances	\$ <u>9,914,345</u>	\$ <u>1,108,476</u>	\$ <u>12,996,596</u>	\$ <u>3,811,003</u>	\$ <u>554,860</u>

Grade				To	otal
Crossing Safety Fund	Railroad Expense Fund	Highway <u>Safety Fund</u>	Motorcycle Safety Fund	2012	2011
\$5,233,717	\$622,194	\$ 230,156	\$ 90,808	\$23,029,706	\$18,269,783
110,163				751,836	762,545
		8,095,963		14,446,845	6,541,071
62,430				2,085,359	1,479,826
				2,516,965	2,948,814
\$ <u>5,406,310</u>	\$ <u>622,194</u>	\$ <u>8,326,119</u>	\$ <u>90,808</u>	\$ <u>42,830,711</u>	\$ <u>30,002,039</u>
\$ 262,833	\$ 3,765	\$ 1,452,041	\$	\$10,490,122	\$ 7,497,145
	23,726	12,945		95,300	97,479
62,430		3,160,734		4,191,360	250,191
	<u> 10,770</u>	6,599,163		6,638,409	708,810
<u>325,263</u>	<u>38,261</u>	11,224,883		<u>21,415,191</u>	<u>8,553,625</u>
		(2,898,764)		(2,898,764)	
<u>5,081,047</u>	<u>583,933</u>		90,808	24,314,284	<u>21,448,414</u>
<u>5,081,047</u>	<u>583,933</u>	(2,898,764)	90,808	21,415,520	21,448,414
\$ <u>5,406,310</u>	\$ <u>622,194</u>	\$ <u>8,326,119</u>	\$ <u>90,808</u>	\$ <u>42,830,711</u>	\$ <u>30,002,039</u>

Combining Statements of Revenues, Expenditures and Changes in Fund Balances

Nonmajor Governmental Funds – Special Revenue Year Ended June 30, 2012 With Summarized Financial Information for 2011

	Multimodal Federal Fund	State Transportation Fund	Aviation Trust Fund	State Transportation Assistance Revolving Fund	MCS Federal Fund
Revenues					
Fuel taxes	\$	\$	\$ 311,282	\$	\$
Sales and use taxes		2,904,226	5,493,376		
Licenses, fees and permits					
Intergovernmental/cost					
reimbursements/miscellaneous	1,643,055				80
Investment earnings			93,118	95,100	
American Recovery and Reinvestment Act	3,381,548				
State government	11,130,409				
Federal government	43,630,980				1,303,375
Total revenues	59,785,992	<u>2,904,226</u>	5,897,776	<u>95,100</u>	<u>1,303,455</u>
Expenditures					
Current					
Maintenance					1,364,418
Multimodal operations	59,929,529	2,418,011	2,413,295	373	
Capital outlay		_, ,	_, ,		
Other state agencies					
Total expenditures	59,929,529	2,418,011	2,413,295	373	1,364,418
Excess of revenues over (under)					
expenditures	(143,537)	486,215	3,484,481	94,727	(60,963)
Other Financing Sources (Uses)					
Capital asset sales					
Transfers out					
Total other financing sources (uses)					
Net Changes in Fund Balances	(143,537)	486,215	3,484,481	94,727	(60,963)
Fund Balances, beginning of year	1,030,770	613,309	9,227,786	<u>3,716,276</u>	109,432
Fund Balances, end of year	\$ <u>887,233</u>	\$ <u>1,099,524</u>	\$ <u>12,712,267</u>	\$ <u>3,811,003</u>	\$ <u>48,469</u>

Grade				Total		
Crossing Safety Fund	Railroad Expense Fund	Highway Safety Fund	Motorcycle Safety Fund	2012	2011	
\$ 1,231,394	\$ 820,331	\$ 	\$ 381,588	\$ 311,282 8,397,602 2,433,313	\$ 249,421 7,503,329 2,223,118	
45,337 1,276,731	 820,331	22,730 25,773,703 25,796,433	 381,588	1,711,202 188,218 3,381,548 11,130,409 70,708,058 98,261,632	1,552,488 140,609 2,347,962 11,131,957 57,981,322 83,130,206	
2,003,478 2,003,478	735,791 735,791	29,002,645 29,002,645	426,986 426,986	30,794,049 67,500,477 98,294,526	17,372,134 64,260,822 81,632,956	
<u>(726,747</u>)	84,540	(3,206,212)	<u>(45,398</u>)	(32,894)	1,497,250	
 	 	 	 	 	5,958 5,958	
(726,747)	84,540	(3,206,212)	(45,398)	(32,894)	1,503,208	
<u>5,807,794</u>	<u>499,393</u>	307,448	<u>136,206</u>	21,448,414	19,945,206	
\$ <u>5,081,047</u>	\$ <u>583,933</u>	\$ <u>(2,898,764</u>)	\$ <u>90,808</u>	\$ <u>21,415,520</u>	\$ <u>21,448,414</u>	



This page intentionally left blank

Combining Financial Statements Proprietary Funds

Combining Statements of Net Assets
Proprietary Funds – Internal Service
June 30, 2012

With Summarized Financial Information for 2011

	MoDOT & MSHP	MHTC	Total		
	Medical and Life Insurance Plan	Self Insurance Plan	2012	2011	
Assets					
Current assets					
Cash and cash equivalents	\$ 9,575,688	\$10,037,762	\$ 19,613,450	\$ 16,832,404	
Investments	2,090,056	7,401,782	9,491,838	19,416,026	
Restricted investments	100,000	200,000	300,000	100,000	
Federal government receivable				259	
Miscellaneous receivables	1,678,593	150,489	1,829,082	3,409,857	
Total current assets	<u>13,444,337</u>	<u>17,790,033</u>	<u>31,234,370</u>	39,758,546	
Noncurrent assets					
Investments	40,288,858	61,603,521	101,892,379	84,586,362	
Restricted investments				200,000	
Total noncurrent assets	40,288,858	61,603,521	101,892,379	84,786,362	
Total assets	<u>53,733,195</u>	<u>79,393,554</u>	<u>133,126,749</u>	<u>124,544,908</u>	
Liabilities					
Current liabilities					
Accounts payable	2,313,780	10,975	2,324,755	3,748,209	
Deferred revenue	7,794,356		7,794,356	7,948,142	
Pending self-insurance claims		18,490,000	18,490,000	17,817,000	
Incurred but not reported claims	<u>11,500,000</u>	5,291,000	16,791,000	17,064,000	
Total current liabilities	<u>21,608,136</u>	<u>23,791,975</u>	45,400,111	46,577,351	
Noncurrent liabilities					
Pending self-insurance claims		49,796,049	49,796,049	50,460,640	
Incurred but not reported claims		14,248,000	14,248,000	16,042,000	
Total noncurrent liabilities		<u>64,044,049</u>	64,044,049	66,502,640	
Total liabilities		<u>87,836,024</u>	<u>109,444,160</u>	<u>113,079,991</u>	
Net Assets					
Restricted net assets	100,000	200,000	300,000	300,000	
Unrestricted net assets	32,025,059	(8,642,470)	23,382,589	11,164,917	
Total net assets	\$ <u>32,125,059</u>	\$ <u>(8,442,470</u>)	\$ <u>23,682,589</u>	\$ <u>11,464,917</u>	

Combining Statements of Revenues, Expenses and Changes in Net Assets

Proprietary Funds – Internal Service Year Ended June 30, 2012 With Summarized Financial Information for 2011

	MoDOT & MSHP	MHTC	Total		
	Medical and Life Insurance Plan	Self Insurance Plan	2012	2011	
Operating Revenues					
Self-insurance premiums					
Highway workers' compensation	\$	\$ 6,500,000	\$ 6,500,000	\$ 6,150,000	
Highway patrol workers' compensation		3,000,000	3,000,000	3,000,000	
Highway fleet vehicle liability		1,400,000	1,400,000	1,500,000	
Highway general liability		11,100,000	11,100,000	9,800,000	
Medical insurance premiums					
State	78,752,433		78,752,433	82,864,054	
Member	35,635,943		35,635,943	32,591,031	
American Recovery and					
Reinvestment Act	1,037		1,037	59,514	
Other	6,003,926	229,275	6,233,201	8,469,557	
Total operating revenues	120,393,339	22,229,275	142,622,614	<u>144,434,156</u>	
Operating Expenses					
Self-insurance programs					
Highway workers' compensation		3,213,994	3,213,994	6,102,178	
Highway patrol workers' compensation		2,982,772	2,982,772	1,631,056	
Highway fleet vehicle liability		2,062,085	2,062,085	2,336,882	
Highway general liability		5,033,268	5,033,268	18,492,742	
Other		602,186	602,186	659,361	
Medical and life insurance program					
Insurance premiums	6,250,162		6,250,162	6,145,923	
Medical benefits	85,789,093		85,789,093	83,257,461	
Prescription drug benefits	19,886,667		19,886,667	19,976,807	
Professional fees	616,634		616,634	1,281,859	
Administrative services	6,352,832		6,352,832	6,392,444	
Other				20,412	
Total operating expenses	<u>118,895,388</u>	<u>13,894,305</u>	132,789,693	<u>146,297,125</u>	
Operating income (loss)	1,497,951	8,334,970	9,832,921	(1,862,969)	
Nonoperating Revenues					
Net appreciation and investment income	<u>863,677</u>	<u>1,521,074</u>	<u>2,384,751</u>	<u>2,483,956</u>	
Total nonoperating revenues	<u>863,677</u>	<u>1,521,074</u>	<u>2,384,751</u>	<u>2,483,956</u>	
Changes in Net Assets	2,361,628	9,856,044	12,217,672	620,987	
Net Assets, beginning of year	29,763,431	<u>(18,298,514</u>)	11,464,917	10,843,930	
Net Assets, end of year	\$ <u>32,125,059</u>	\$ <u>(8,442,470</u>)	\$ <u>23,682,589</u>	\$ <u>11,464,917</u>	

Combining Statements of Cash Flows

Proprietary Funds – Internal Service Year Ended June 30, 2012 With Summarized Financial Information for 2011

	MoDOT & MSHP	MHTC	Total	
	Medical and Life Insurance Plan	Self Insurance Plan	2012	2011
Cash Flows From Operating Activities				
Receipts from interfund services provided	\$ 121,834,478	\$ 22,229,275	\$144,063,753	\$143,323,961
Payments for interfund services used	(111,979,707)	(15,450,710)	(127,430,417)	(129,676,737)
Payments to suppliers	<u>(8,393,420</u>)	<u>(601,686</u>)	<u>(8,995,106</u>)	<u>(7,508,891</u>)
Net cash provided by (used in) operating activities	1 461 251	6,176,879	7,638,230	£ 120 222
activities	<u>1,461,351</u>	0,170,079	1,030,230	6,138,333
Cash Flows From Investing Activities				
Proceeds from sale and maturities of investments	37,163,657	51,105,044	88,268,701	101,012,696
Purchases of investments	(37,220,019)	(58,951,399)	(96,171,418)	(108,198,262)
Interest received Investment fees	1,222,682	1,942,020	3,164,702	3,042,625
Net cash provided by (used in)	(44,823)	<u>(74,346</u>)	(119,169)	(104,905)
investing activities	1,121,497	(5,978,681)	(4,857,184)	(4,247,846)
Net increase (decrease) in cash and cash				
equivalents	2,582,848	198,198	2,781,046	1,890,487
Cash and Cash Equivalents, beginning of year	6,992,840	9,839,564	16,832,404	14,941,917
Cash and Cash Equivalents, end of year	\$ <u>9,575,688</u>	\$ <u>10,037,762</u>	\$ <u>19,613,450</u>	\$ <u>16,832,404</u>
Reconciliation of Operating Income (Loss) to Net Cash Provided by (Used in) Operating Activities				
Operating income (loss) Adjustments to reconcile operating income (loss) to net cash provided by (used in) operating activities	\$ 1,497,951	\$ 8,334,970	\$ 9,832,921	\$ (1,862,969)
Receivables	1,441,140		1,441,140	(1,110,195)
Accounts and claims payable	(1,323,954)	(2,158,091)	(3,482,045)	8,867,554
Deferred revenue	<u>(153,786</u>)		(153,786)	243,943
Net cash provided by (used in) operating activities	\$ <u>1,461,351</u>	\$ <u>6,176,879</u>	\$ <u>7,638,230</u>	\$ <u>6,138,333</u>
Noncash Items Impacting Recorded Assets				
Increase in fair value of investments	\$ <u>(237,766</u>)	\$ <u>283,123</u>	\$ <u>45,357</u>	\$ <u>(297,224</u>)

Combining Financial Statements Fiduciary Funds



This page intentionally left blank

Combining Statements of Assets and Liabilities

Fiduciary Funds – Agency June 30, 2012 With Summarized Financial Information for 2011

			To	otal
	Local Fund	MCS Agency Fund	2012	2011
Assets				
Restricted cash and cash equivalents	\$ 7,948,266	\$4,262,200	\$12,210,466	\$ 7,588,439
Restricted investments .	75,134,753		75,134,753	56,115,152
Other	260,833	405	<u>261,238</u>	281,419
Total assets	\$ <u>83,343,852</u>	\$ <u>4,262,605</u>	\$ <u>87,606,457</u>	\$ <u>63,985,010</u>
Liabilities				
Due to other governments	\$	\$4,262,605	\$ 4,262,605	\$ 5,420,982
Advances from other governments	<u>83,343,852</u>		<u>83,343,852</u>	<u>58,564,028</u>
Total liabilities	\$ <u>83,343,852</u>	\$ <u>4,262,605</u>	\$ <u>87,606,457</u>	\$ <u>63,985,010</u>

Combining Statements of Changes in Assets and Liabilities

Fiduciary Funds – Agency Years ended June 30, 2012 and 2011

	2012			
	Beginning			Ending
	<u>Balance</u>	Additions	<u>Deductions</u>	<u>Balance</u>
Local Fund				
Assets	¢ 0.400.470	¢407.070.004	#404 000 400	Ф 7 040 000
Restricted cash and cash equivalents Restricted investments	\$ 2,168,478 56,115,152	\$187,672,924 131,353,994	\$181,893,136 112,334,393	\$ 7,948,266 75,134,753
Other	280,398	1,170,939	1,190,504	260,833
Total assets	\$ <u>58,564,028</u>	\$ <u>320,197,857</u>	\$ <u>295,418,033</u>	\$ <u>83,343,852</u>
Liabilities				
Advances from other governments	\$ <u>58,564,028</u>	\$ <u>74,148,027</u>	\$ <u>49,368,203</u>	\$ <u>83,343,852</u>
Total liabilities	\$ <u>58,564,028</u>	\$ <u>74,148,027</u>	\$ <u>49,368,203</u>	\$ <u>83,343,852</u>
MCS Agency Fund				
Assets				
Restricted cash and cash equivalents	\$ 5,419,961	\$191,698,948	\$192,856,709	\$ 4,262,200
Other	1,021	7,061	7,677	405
Total assets	\$ <u>5,420,982</u>	\$ <u>191,706,009</u>	\$ <u>192,864,386</u>	\$ <u>4,262,605</u>
Liabilities				
Due to other governments	\$ <u>5,420,982</u>	\$ <u>191,706,009</u>	\$ <u>192,864,386</u>	\$ <u>4,262,605</u>
Total liabilities	\$ <u>5,420,982</u>	\$ <u>191,706,009</u>	\$ <u>192,864,386</u>	\$ <u>4,262,605</u>
Totals				
Assets				
Restricted cash and cash equivalents	\$ 7,588,439	\$379,371,872	\$374,749,845	\$12,210,466
Restricted investments	56,115,152	131,353,994	112,334,393	75,134,753
Other	281,419	1,178,000	1,198,181	261,238
Total assets	\$ <u>63,985,010</u>	\$ <u>511,903,866</u>	\$ <u>488,282,419</u>	\$ <u>87,606,457</u>
Liabilities				
Due to other governments	\$ 5,420,982	\$191,706,009	\$192,864,386	\$ 4,262,605
Advances from other governments	<u>58,564,028</u>	74,148,027	49,368,203	83,343,852
Total liabilities	\$ <u>63,985,010</u>	\$ <u>265,854,036</u>	\$ <u>242,232,589</u>	\$ <u>87,606,457</u>

2011				
Beginning Balance	Additions	<u>Deductions</u>	Ending Balance	
\$ 3,690,183	\$195,214,812	\$196,736,517	\$ 2,168,478	
67,052,296	158,520,258	169,457,402	56,115,152	
277,063	1,268,249	1,264,914	280,398	
\$ <u>71,019,542</u>	\$ <u>355,003,319</u>	\$ <u>367,458,833</u>	\$ <u>58,564,028</u>	
\$71,019,542	\$ <u>24,492,496</u>	\$ <u>36,948,010</u>	\$ <u>58,564,028</u>	
\$ <u>71,019,542</u>	\$ <u>24,492,496</u>	\$ <u>36,948,010</u>	\$ <u>58,564,028</u>	
\$ 3,714,268 802 \$ 3,715,070	\$187,713,470 11,835 \$187,725,305	\$186,007,777	\$ 5,419,961 1,021 \$_5,420,982	
\$ <u>3,715,070</u>	\$ <u>187,725,305</u>	\$ <u>186,019,393</u>	\$ <u>5,420,982</u>	
\$ <u>3,715,070</u>	\$ <u>187,725,305</u>	\$ <u>186,019,393</u>	\$ <u>5,420,982</u>	
\$ 7,404,451 67,052,296 277,865 \$ <u>74,734,612</u>	\$382,928,282 158,520,258 1,280,084 \$ <u>542,728,624</u>	\$382,744,294 169,457,402 	\$ 7,588,439 56,115,152 <u>281,419</u> \$ <u>63,985,010</u>	
\$ 3,715,070	\$187,725,305	\$186,019,393	\$ 5,420,982	
71,019,542	24,492,496	<u>36,948,010</u>	58,564,028	
\$ <u>74,734,612</u>	\$212,217,801	\$222,967,403	\$63,985,010	



This page intentionally left blank

Budgetary Comparison Schedules and Reconciliations Debt Service and Nonmajor Governmental Funds

Debt Service – State Road Bond Fund Year Ended June 30, 2012 With Summarized Financial Information for 2011

	Final Budgeted		Final	s Between Budget Actual
	Amounts	<u>Actual</u>	2012	2011
Budgetary fund balance, beginning of year Resources (inflows)	\$ 26,884,103	\$ 26,884,103	\$	\$
Vehicle sales and use tax	99,446,000	106,450,989	7,004,989	9,738,179
Interest		282,655	282,655	<u>(114,008</u>)
Amount available for appropriation	<u>126,330,103</u>	133,617,747	<u>7,287,644</u>	9,624,171
Charges to appropriations (outflows)				
Bond principal and interest payments	104,151,034	101,974,036	2,176,998	3,407,835
Total charges to appropriations	104,151,034	101,974,036	2,176,998	3,407,835
Budgetary fund balance, end of year	\$ <u>22,179,069</u>	\$ <u>31,643,711</u>	\$ <u>9,464,642</u>	\$ <u>13,032,006</u>

The following reconciliation is the difference between the State's budgetary basis and accounting principles generally accepted in the United States of America (GAAP) basis:

Reconciliation to GAAP	Actual
Budgetary fund balance, end of year	\$31,643,711
Receivables	10,671,786
Payables	(21,710)
Change in fair value of investments	39,441
GAAP basis fund balance, end of year	\$ <u>42,333,228</u>

Nonmajor Governmental – Multimodal Federal Fund Year Ended June 30, 2012 With Summarized Financial Information for 2011

	Final Budgeted		Final	es Between Budget Actual	
	Amounts	Actual	2012	2011	
Budgetary fund balance, beginning of year Resources (inflows)	\$ 1,294,057	\$ 1,294,057	\$	\$	
State government Intergovernmental/cost	9,192,000	9,156,072	(35,928)	(6,682,985)	
reimbursement/miscellaneous		2,300,278	2,300,278	1,371,040	
American Recovery and Reinvestment Act	25,140,000	2,386,445	(22,753,555)	(31,512,946)	
Federal government	42,000,000	42,589,491	589,491	273,000	
Amount available for appropriation	77,626,057	57,726,343	(19,899,714)	(36,551,891)	
Charges to appropriations (outflows) Multimodal operations					
Personal service	486,452	328,870	157,582	156,837	
Fringe benefits	254,801	207,358	47,443	123,689	
Expense and equipment	483,500	419,455	64,045	266,404	
Program	171,716,141	54,816,371	116,899,770	99,236,135	
Total charges to appropriations	172,940,894	55,772,054	117,168,840	99,783,065	
Budgetary fund balance, end of year	\$ <u>(95,314,837</u>)	\$ <u>1,954,289</u>	\$ <u>97,269,126</u>	\$ <u>63,231,174</u>	

The following reconciliation is the difference between the State's budgetary basis and accounting principles generally accepted in the United States of America (GAAP) basis:

Reconciliation to GAAP	Actual 2012
Budgetary fund balance, end of year	\$ 1,954,289
Receivables	7,960,056
Payables	(8,110,288)
Deferred revenues	(907,414)
Due to other funds	(9,410)
GAAP basis fund balance, end of year	\$ <u>887,233</u>

Nonmajor Governmental - State Transportation Fund Year Ended June 30, 2012 With Summarized Financial Information for 2011

	Final Budgeted		Variances Final E and <i>A</i>	Budget
	Amounts	<u>Actual</u>	2012	2011
Budgetary fund balance, beginning of year Resources (inflows)	\$ 408,463	\$ 408,463	\$	\$
Sales and use taxes	2,500,000	<u>2,838,137</u>	<u>338,137</u>	<u>191,273</u>
Amount available for appropriation	2,908,463	3,246,600	338,137	191,273
Charges to appropriations (outflows)				
Multimodal operations				
Personal service	155,184	110,261	44,923	24,574
Fringe benefits	88,190	68,509	19,681	40,196
Expense and equipment	61,346	22,524	38,822	38,488
Program	2,220,100	2,220,099	1	1
Total charges to appropriations	2,524,820	2,421,393	103,427	103,259
Budgetary fund balance, end of year	\$ <u>383,643</u>	\$ <u>825,207</u>	\$ <u>441,564</u>	\$ <u>294,532</u>

The following reconciliation is the difference between the State's budgetary basis and accounting principles generally accepted in the United States of America (GAAP) basis:

Reconciliation to GAAP	Actual
Budgetary fund balance, end of year Receivables Payables Due to other funds	\$ 825,207 283,269 (6,661) (2,291)
GAAP basis fund balance, end of year	\$ <u>1,099,524</u>

Nonmajor Governmental - Aviation Trust Fund Year Ended June 30, 2012 With Summarized Financial Information for 2011

	Final Budgeted		Final	es Between Budget Actual
	Amounts	Actual	2012	2011
Budgetary fund balance, beginning of year Resources (inflows)	\$ 8,908,665	\$ 8,908,665	\$	\$
Fuel taxes	200,000	286,296	86,296	(1,909)
Sales and use taxes	4,300,000	5,600,265	1,300,265	(1,080,697)
Interest Intergovernmental/cost		57,733	57,733	64,435
reimbursements/miscellaneous				1,060
Amount available for appropriation	<u>13,408,665</u>	<u>14,852,959</u>	<u>1,444,294</u>	<u>(1,017,111</u>)
Charges to appropriations (outflows) Multimodal operations				
Personal service	478,560	429,268	49,292	14,143
Fringe benefits	334,951	288,366	46,585	24,205
Expense and equipment	206,543	190,465	16,078	18,550
Program	8,000,000	1,356,506	6,643,494	5,448,381
Total charges to appropriations	9,020,054	2,264,605	6,755,449	5,505,279
Transfers to General Revenue				2,314,363
Budgetary fund balance, end of year	\$ <u>4,388,611</u>	\$ <u>12,588,354</u>	\$ <u>8,199,743</u>	\$ <u>6,802,531</u>

The following reconciliation is the difference between the State's budgetary basis and accounting principles generally accepted in the United States of America (GAAP) basis:

Reconciliation to GAAP	Actual 2012
Budgetary fund balance, end of year	\$12,588,354
Receivables	382,782
Payables	(267,554)
Due to other funds	(16,775)
Change in fair value of investments	25,460
GAAP basis fund balance, end of year	\$ <u>12,712,267</u>

Nonmajor Governmental – State Transportation Assistance Revolving Fund Year Ended June 30, 2012

With Summarized Financial Information for 2011

	Final Budgeted			s Between Budget <u>Actual</u>	
	Amounts	Actual	2012	2011	
Budgetary fund balance, beginning of year Resources (inflows)	\$ 742,943	\$ 742,943	\$	\$	
Interest Intergovernmental/cost	54,593	92,842	38,249	22,821	
reimbursements/miscellaneous Amount available for appropriation	913,900 1,711,436	431,849 1,267,634	(482,051) (443,802)	42,938 65,759	
Charges to appropriations (outflows) Multimodal operations					
Expense and equipment	9,423	373	9,050		
Program	<u>550,000</u>	070	<u>550,000</u>		
Total charges to appropriations	<u>559,423</u>	<u>373</u>	<u>559,050</u>		
Budgetary fund balance, end of year	\$ <u>1,152,013</u>	\$ <u>1,267,261</u>	\$ <u>115,248</u>	\$ <u>65,759</u>	

The following reconciliation is the difference between the State's budgetary basis and accounting principles generally accepted in the United States of America (GAAP) basis:

Reconciliation to GAAP	Actual <u>2012</u>
Budgetary fund balance, end of year Receivables Change in fair value of investments	\$1,267,261 2,541,179 <u>2,563</u>
GAAP basis fund balance, end of year	\$ <u>3,811,003</u>

Nonmajor Governmental – MCS Federal Fund Year Ended June 30, 2012 With Summarized Financial Information for 2011

	Final Budgeted	Variances Between Final Budget and Actual		
	Amounts	<u>Actual</u>	2012	2011
Budgetary fund balance, beginning of year Resources (inflows) Intergovernmental/cost	\$ 106,800	\$ 106,800	\$	\$
reimbursements/miscellaneous		85	85	165
Federal government	2,000,000	1,301,844	<u>(698,156</u>)	(1,092,835)
Amount available for appropriation	<u>2,106,800</u>	1,408,729	<u>(698,071</u>)	<u>(1,092,670</u>)
Charges to appropriations (outflows) Maintenance				
Program	2,000,000	1,219,032	780,968	1,090,961
Total charges to appropriations	2,000,000	1,219,032	780,968	1,090,961
Budgetary fund balance, end of year	\$ <u>106,800</u>	\$ <u>189,697</u>	\$ <u>82,897</u>	\$ <u>(1,709)</u>

The following reconciliation is the difference between the State's budgetary basis and accounting principles generally accepted in the United States of America (GAAP) basis:

Reconciliation to GAAP	Actual
Budgetary fund balance, end of year Receivables Payables Deferred revenue	\$ 189,697 365,163 (445,609) (60,782)
GAAP basis fund balance, end of year	\$ <u>48,469</u>

Nonmajor Governmental – Grade Crossing Safety Fund Year Ended June 30, 2012 With Summarized Financial Information for 2011

	Final Budgeted		Variances Final E and A	
	Amounts	<u>Actual</u>	2012	2011
Budgetary fund balance, beginning of year Resources (inflows)	\$5,870,583	\$5,870,583	\$	\$
License, fees and permits Intergovernmental/cost	1,300,000	1,273,362	(26,638)	(14,343)
reimbursements/miscellaneous		5,663	<u>5,663</u>	
Amount available for appropriation	<u>7,170,583</u>	<u>7,149,608</u>	<u>(20,975</u>)	<u>(14,343</u>)
Charges to appropriations (outflows) Multimodal operations				
Expense and equipment	23,587	12,044	11,543	
Program	<u>5,529,568</u>	<u>1,903,847</u>	<u>3,625,721</u>	<u>3,516,835</u>
Total charges to appropriations	5,553,155	1,915,891	3,637,264	3,516,835
Transfers to Railroad Expense Fund	<u>(100,000</u>)		100,000	100,000
Budgetary fund balance, end of year	\$ <u>1,517,428</u>	\$ <u>5,233,717</u>	\$ <u>3,716,289</u>	\$ <u>3,602,492</u>

The following reconciliation is the difference between the State's budgetary basis and accounting principles generally accepted in the United States of America (GAAP) basis:

Reconciliation to GAAP	Actual
Budgetary fund balance, end of year	\$5,233,717
Receivables	172,593
Payables	(262,833)
Deferred Revenue	(62,430)
GAAP basis fund balance, end of year	\$ <u>5,081,047</u>

Tion Financial Section

Nonmajor Governmental – Railroad Expense Fund Year Ended June 30, 2012 With Summarized Financial Information for 2011

	Final Budgeted		Variances Between Final Budget and Actual	
	Amounts	<u>Actual</u>	2012	2011
Budgetary fund balance, beginning of year Resources (inflows)	\$ 536,861	\$ 536,861	\$	\$
License, fees and permits Amount available for appropriation	686,288 1,223,149	820,331 1,357,192	134,043 134,043	(184,700) (184,700)
Charges to appropriations (outflows) Multimodal operations				
Personal service	433,616	346,228	87,388	105,182
Fringe benefits Expense and equipment	302,321 264,085	217,557 171,213	84,764 92,872	134,516 173,175
Total charges to appropriations	1,000,022	734,998	265,024	412,873
Transfers from Grade Crossing Safety Fund				<u>(100,000</u>)
Budgetary fund balance, end of year	\$ <u>223,127</u>	\$ <u>622,194</u>	\$ <u>399,067</u>	\$ <u>128,173</u>

The following reconciliation is the difference between the State's budgetary basis and accounting principles generally accepted in the United States of America (GAAP) basis:

Reconciliation to GAAP	Actual
Budgetary fund balance, end of year Payables Due to other funds	\$622,194 (27,491) <u>(10,770</u>)
GAAP basis fund balance, end of year	\$ <u>583,933</u>

Nonmajor Governmental – Highway Safety Fund Year Ended June 30, 2012 With Summarized Financial Information for 2011

	Final Budgeted		Variances Between Final Budget and Actual		
	Amounts	<u>Actual</u>	2012	2011	
Budgetary fund balance, beginning of year Resources (inflows) Intergovernmental/cost	\$ 277,812	\$ 277,812	\$	\$	
reimbursements/miscellaneous		22,730	22,730	12,849	
Federal government	24,000,000	23,127,566	<u>(872,434</u>)	(14,180,087)	
Amount available for appropriation	24,277,812	23,428,108	(849,704)	(14,167,238)	
Charges to appropriations (outflows) Maintenance					
Personal service	299,948	257,780	42,168	60,289	
Fringe benefits	249,841	148,516	101,325	129,076	
Expense and equipment	55,000	50,578	4,422	2,769	
Program	30,000,000	22,757,191	7,242,809	14,692,407	
Total charges to appropriations	30,604,789	23,214,065	7,390,724	14,884,541	
Budgetary fund balance, end of year	\$ <u>(6,326,977</u>)	\$ <u>214,043</u>	\$ <u>6,541,020</u>	\$ <u>717,303</u>	

The following reconciliation is the difference between the State's budgetary basis and accounting principles generally accepted in the United States of America (GAAP) basis:

Reconciliation to GAAP	Actual
Budgetary fund balance, end of year	\$ 214,043
Receivables	8,095,963
Payables	(1,448,873)
Deferred Revenue	(3,160,734)
Due to other funds	(6,599,163)
GAAP basis fund balance, end of year	\$ <u>(2,898,764</u>)

Nonmajor Governmental – Motorcycle Safety Fund Year Ended June 30, 2012 With Summarized Financial Information for 2011

	Final Budgeted			Final E	s Between Budget Actual
	Amounts	<u>Actual</u>	2012	2011	
Budgetary fund balance, beginning of year Resources (inflows)	\$136,206	\$136,206	\$	\$	
License, fees and permits Amount available for appropriation	<u>425,000</u> <u>561,206</u>	381,588 517,794	(43,412) (43,412)	(58,317) (58,317)	
Charges to appropriations (outflows) Maintenance					
Expense and equipment Program Total charges to appropriations	5,399 <u>425,000</u> <u>430,399</u>	5,399 <u>421,587</u> <u>426,986</u>	3,413 3,413	7,886 7,886	
Budgetary fund balance, end of year	\$ <u>130,807</u>	\$ <u>90,808</u>	\$ <u>(39,999</u>)	\$ <u>(50,431</u>)	

The following reconciliation is the difference between the State's budgetary basis and accounting principles generally accepted in the United States of America (GAAP) basis:

Reconciliation to GAAP	Actual
Budgetary fund balance, end of year	\$ <u>90,808</u>
GAAP basis fund balance, end of year	\$ <u>90,808</u>



This page intentionally left blank



This page intentionally left blank

Index and Overview Statistical Section

Financial Trends These schedules are intended to assist in understanding and assessing the Department's financial performance over time.	<u>Page</u>
Net Assets – Government-wide	117
Changes in Net Assets – Government-wide	118
Changes in Fund Balances – Governmental Funds	120
Fund Balances – Governmental Funds	122
Expenditures of Federal Awards	123
Revenue Capacity	
These schedules are intended to assist in understanding and assessing the factors affecting	
Missouri's fuel tax, the Department's largest source of income.	
Revenue Base – State Motor Fuel Taxes	124
Revenue Rates – State Motor Fuel Taxes	125
Principal Revenue Suppliers – State Motor Fuel Taxes	126
Debt Capacity	
These schedules are intended to assist in understanding and assessing the Department's	
current burden and the Department's ability to issue additional debt in the future.	
Legal Debt Limit	127
Ratios of Outstanding Debt	128
Pledged Revenue Coverage Related to Revenue Bonds	130
Demographic and Economic Information	
These schedules are intended to assist in understanding the environment in which the	
Department's financial activities take place.	
Population, Personal Income and Unemployment Rate	132
Employment Sectors	133
Licensed Drivers with Population Data	134
Vehicle Registrations with Fuel Tax Receipts	135
Operating Information	
These schedules are intended to provide information about the Department's services	
and infrastructure.	
Demand and Level of Service Indicators	136
Capital Asset Indicators	140
Employee Full-Time Equivalents (FTE)	142

Sources:

Unless otherwise stated, information in the following tables is derived from the Missouri Department of Transportation (MoDOT) annual financial reports for the years shown.

Note:

The objective of this statistical section is to provide users with historical perspective by presenting information for multiple years. Schedules originate with the year that the Department began tracking the information, the tracking process or data collection system changed, or it became administratively feasible to report retroactively.



This page intentionally left blank

Financial Trends Net Assets – Government-wide

Years Ended June 30

(Amounts in Thousands)

	Invested in capital assets,		
<u>Year</u>	net of related debt	Restricted	Total
2012	\$25,527,562	\$1,046,673	\$26,574,235
2011	24,603,720	1,390,363	25,994,083
2010	24,396,695	985,705	25,382,400
2009	24,461,090	678,643	25,139,733
2008	23,945,040	1,061,821	25,006,861
2007	24,016,417	788,665	24,805,082
2006	24,341,909	401,282	24,743,191
2005	24,234,053	387,012	24,621,065
2004	23,952,946	511,414	24,464,360
2003	23,937,412	457,734	24,395,146

Note:

Amounts for 2009 include the restatement of beginning balances due to implementation of GASB 51, *Accounting and Financial Reporting for Intangible Assets*.

Amounts for 2003 and 2004 include the restatement of beginning balances due to transfers of Motor Carriers and Highway Safety functions from other state agencies.

Financial Trends Changes in Net Assets – Government-wide

Years Ended June 30

(Amounts in Thousands)

	2012	2011	2010	2009
Transportation Program Expenses				
Administration	\$ 30,040	\$ 33,168	\$ 33,648	\$ 34,834
Fleet, facilities and information systems	37,268	44,866	55,543	54,464
Maintenance	389,803	412,469	433,729	424,327
Construction	321,048	318,551	268,009	257,943
Multimodal operations	68,282	64,873	110,151	85,999
Interest	143,283	147,720	138,106	106,538
Other state agencies	214,696	198,814	177,646	174,587
Missouri Constitution Article X refunds				
Self-insurance	13,894	29,222	31,967	19,210
Medical and life insurance	97,137	94,472	90,644	89,774
Other post-employment benefits	75,896	79,025	83,132	65,804
Depreciation	323,238	747,674	876,501	751,246
Total transportation program expenses	1,714,585	2,170,854	2,299,076	2,064,726
Transportation Program Revenues				
Charges for services				
Licenses, fees and permits	284,677	274,673	284,337	290,399
Employee insurance premiums	35,636	32,591	30,868	29,047
Other	131,371	150,871	108,214	160,013
Total charges for services	451,684	458,135	423,419	479,459
Federal government				
American Recovery and Reinvestment Act	99,266	248,894	298,421	28,279
Operating	73,930	57,953	84,212	76,569
Capital	860,754	1,228,181	974,391	833,839
Total federal government	<u>1,033,950</u>	<u>1,535,028</u>	<u>1,357,024</u>	938,687
Total transportation program revenues	<u>1,485,634</u>	<u>1,993,163</u>	<u>1,780,443</u>	<u>1,418,146</u>
Net expense of transportation program	(228,951)	<u>(177,691</u>)	_(518,633)	<u>(646,580</u>)
General Revenues				
Fuel taxes	496,608	499,416	503,488	499,506
Sales and use taxes	291,279	269,336	250,432	233,810
Unrestricted investment earnings	13,309	13,950	12,123	27,607
State appropriations	11,130	11,132	12,111	16,634
Donated assets				
Gain (loss) on sale of capital assets	(3,223)	<u>(4,460</u>)	<u>(16,854</u>)	(1,928)
Total general revenues	809,103	<u>789,374</u>	<u>761,300</u>	775,629
Changes in Net Assets	\$ <u>580,152</u>	\$ <u>611,683</u>	\$ <u>242,667</u>	\$ <u>129,049</u>

Note:

Government-wide financial statements are prepared on a full accrual basis and include transactions related to capital assets and long-term obligations. These statements also include the effects of eliminating off-setting revenues and expenses related to the Department's internal service funds.

2008	2007	2006	2005	2004	2003
\$ 33,645	\$ 38,887	\$ 30,838	\$ 29,703	\$ 29,318	\$ 37,040
56,721	54,400	53,222	55,976	43,603	53,789
406,374	378,902	362,163	375,323	314,965	271,003
240,821	273,086	165,494	210,298	197,761	223,029
74,128	71,268	60,530	52,978	46,880	46,607
102,344	75,228	53,543	43,465	39,276	33,366
178,319	169,906	146,969	178,506	166,271	165,215
					133
32,103	7,854	27,387	21,998	15,916	15,502
87,710	102,642	92,952	82,474	68,194	64,209
69,731					
746,456	849,957	<u>829,556</u>	689,699	<u>771,756</u>	913,227
2,028,352	2,022,130	<u>1,822,654</u>	1,740,420	<u>1,693,940</u>	<u>1,823,120</u>
291,843	259,086	299,892	282,058	268,830	272,755
26,534	25,369	26,216	26,024	23,909	21,504
86,719	67,816	46,165	41,838	74,598	80,109
405,096	352,271	372,273	349,920	367,337	374,368
	 70.500				
62,179	78,588	61,630	57,497	43,050	24,569
907,956	<u>797,196</u>	<u>768,173</u>	<u>770,568</u>	<u>660,350</u>	<u>742,415</u>
970,135	<u>875,784</u>	<u>829,803</u>	<u>828,065</u>	703,400	<u>766,984</u>
<u>1,375,231</u>	<u>1,228,055</u>	<u>1,202,076</u>	<u>1,177,985</u>	<u>1,070,737</u>	<u>1,141,352</u>
<u>(653,121</u>)	<u>(794,075</u>)	(620,578)	(562,435)	(623,203)	(681,768)
514,908	517,648	522,896	518,990	515,048	497,781
272,039	275,259	182,465	181,462	180,213	178,057
51,581	49,301	24,450	5,352	(12,846)	16,865
13,257	12,283	11,453	11,769	11,299	10,389
,	441	4	, 	162	13,277
3,115	1,034	1,436	1,567	(2,238)	(3,117)
854,900	855,966	742,704	719,140	691,638	713,252
\$ <u>201,779</u>	\$ <u>61,891</u>	\$ <u>122,126</u>	\$ <u>156,705</u>	\$ <u>68,435</u>	\$ <u>31,484</u>

Financial Trends Changes in Fund Balances – Governmental Funds

Years Ended June 30

(Amounts in Thousands)

_	2012	2011	2010	2009
Revenues	A 400 000	Ф. 400 440	Ф 500 400	Ф. 400 F00
Fuel taxes	\$ 496,608	\$ 499,416	\$ 503,488	\$ 499,506
Sales and use taxes	291,279	269,336	251,343	234,599
Licenses, fees and permits	284,614	274,709	284,909	290,925
Intergovernmental/cost reimbursements/miscellaneous	138,629	131,809	128,160	139,105
Investment earnings	11,011	11,548	8,957	23,417
American Recovery and Reinvestment Act	99,265	248,834	298,333	28,279
State government	11,131	11,132	12,111	16,634
Federal government	928,718	<u>1,283,838</u>	1,059,348	909,634
Total revenues	2,261,255	2,730,622	2,546,649	2,142,099
Expenditures	40.000	40.000		
Administration	46,636	48,833	49,247	49,224
Fleet, facilities and information systems	41,133	49,110	59,586	56,986
Maintenance	440,357	450,103	471,740	466,143
Construction	354,259	338,482	293,021	273,099
Multimodal operations	68,481	65,112	110,412	86,202
Capital outlay	1,112,769	1,249,787	1,405,741	1,307,318
Debt service - principal	143,582	166,854	102,261	103,123
Debt service - interest	155,534	162,911	146,006	115,468
Missouri Constitution Article X refunds				407.040
Other state agencies	240,086	223,667	201,472	<u>197,248</u>
Total expenditures	2,602,837	2,754,859	2,839,486	2,654,811
Excess of revenues over (under) expenditures	(341,582)	(24,237)	(292,837)	(512,712)
Other Financing Sources (Uses)				
Notes issued	9,097	10,095	10,910	1,856
Bonds issued			1,085,000	142,735
Refunding bonds issued		130,390		
Refunding bonds escrow payment		(150,477)		
Bond interest rate swap				
Premium on bonds		20,972	30,631	2,835
Discount on bonds				
Capital leases issued	12	4,869	3,284	581
Refinancing capital leases issued				
Capital lease termination payment				
Capital asset sales	10,591	9,358	7,252	6,830
Transfers in	496,854	515,181	536,864	527,110
Transfers out	<u>(496,854</u>)	<u>(515,181</u>)	<u>(536,864</u>)	<u>(527,110</u>)
Total other financing sources (uses)	19,700	25,207	1,137,077	154,837
Net Changes in Fund Balances	\$ <u>(321,882</u>)	\$ <u>970</u>	\$ <u>844,240</u>	\$ <u>(357,875</u>)
Debt service as a percentage of noncapital				
expenditures	20 %	22 %	17 %	16 %
Debt service as a percentage of total revenues	13 %	12 %	10 %	10 %

Notes:

Some amounts have been recategorized for comparability and implementation of GASB 54 Fund Balance Reporting and Governmental Fund Type Definitions.

Governmental fund financial statements are prepared on a modified accrual basis to report changes in net current financial resources. These statements differ from cash-based budget reports primarily because revenues are recognized if they are collected within 60 days of the end of the fiscal year and expenditures are recorded when the related liability is incurred, except that certain long-term obligations are recognized to the extent they have matured.

2008	2007	2006	2005	2004	2003
\$ 514,908	\$ 517,648	\$ 522,896	\$ 518,990	\$ 515,048	\$ 497,781
270,339	275,259	182,465	181,462	180,213	178,057
290,709	259,086	299,892	282,058	268,830	272,755
80,668	89,997	53,652	53,254	73,892	75,533
46,890	44,388	22,256	3,230	(12,812)	17,204
40.057	40.000	44.450	44.700	44.000	40.000
13,257 970,135	12,283 877,795	11,453	11,769 <u>828,065</u>	11,299	10,389
	2,076,456	<u>827,791</u> 1,920,405	1,878,828	<u>703,400</u> 1,739,870	766,984
2,186,906	2,070,430	1,920,403	1,070,020	1,739,670	1,818,703
46,822	45,797	42,843	41,088	40,352	46,428
58,933	58,759	68,753	67,791	56,791	69,386
433,653	436,796	411,847	406,185	339,673	292,536
264,693	300,579	190,713	228,985	219,217	227,374
74,303	71,485	60,676	53,092	46,989	46,689
1,143,496	1,248,304	1,252,825	918,733	1,038,713	1,076,363
88,097	105,630	73,919	56,094	40,330	31,833
109,730	89,997	57,776	45,096	33,214	28,961
					133
199,237	189,409	169,726	194,682	180,851	177,369
2,418,964	2,546,756	2,329,078	2,011,746	1,996,130	1,997,072
(232,058)	(470,300)	(408,673)	(132,918)	(256,260)	(178,369)
4,539	406	1,787	17,122	2,277	23,230
526,800	800,000	350,660	17,122	254,000	23,230
320,000	394,870	330,000		234,000	
	(432,408)				
(11,118)	(432,400)				
27,808	73,180	21,336		9,559	22
(170)	70,100				
763	1.355	2.646	44.468	3,312	5,362
22,985		-,			
(22,559)					
8,705	8,679	6,669	5,941	3,341	2,598
574,864	523,744	570,592	136,487	166,206	185,502
(574,864)	(523,744)	(570,592)	(136,487)	(166,206)	(185,502)
557,753	846,082	383,098	67,531	272,489	31,212
\$ <u>325,695</u>	\$ <u>375,782</u>	\$ <u>(25,575</u>)	\$ <u>(65,387</u>)	\$ <u>16,229</u>	\$ <u>(147,157</u>)
16 % 9 %	15 % 9 %	12 % 7 %	9 % 5 %	8 % 4 %	7 % 3 %

Financial Trends Fund Balances – Governmental Funds

Years Ended June 30

(Amounts in Thousands)

<u>Year</u>	Nonspendable - Inventories	Restricted - Highways and <u>Transportation</u>	<u>Unassigned</u>	Total
2012	\$45,790	\$1,248,963	\$ (2,899)	\$1,291,854
2011	46,731	1,567,005		1,613,736
2010	43,711	1,569,055		1,612,766
2009	47,693	1,210,523	(489,690)	768,526
2008	42,443	1,083,957		1,126,400
2007	40,366	760,339		800,705
2006	37,673	388,576	(1,326)	424,923
2005	35,119	415,394	(15)	450,498
2004	30,577	485,308		515,885
2003	25,869	472,996		498,865

Notes:

Amounts were reclassified in fiscal year 2011 due to implementation of GASB 54 Fund Balance Reporting and Governmental Fund Type Definitions.

Amounts for 2003 and 2004 include restatement of beginning balances due to transfers of Motor Carriers and Highway Safety functions from other state agencies.

Financial Trends Expenditures of Federal Awards

Years Ended June 30

(Amounts in Thousands)

	Roads				
<u>Year</u>	and Bridges	<u>Multimodal</u>	Motor Carriers	Highway Safety	Total
2011	\$1,459,615	\$43,409	\$1,576	\$18,517	\$1,523,117
2010	1,244,642	69,158	1,701	21,925	1,337,426
2009	858,715	52,741	1,207	25,377	938,040
2008	909,643	46,440	1,410	17,208	974,701
2007	800,933	47,658	1,327	34,637	884,555
2006	764,803	45,148	1,434	28,596	839,981
2005	764,091	34,203	2,733	20,057	821,084
2004	660,692	28,588	2,458	13,132	704,870
2003	742,640	27,633	1,175		771,448
2002	809,262	21,567			830,829

Source:

MoDOT Schedule of Expenditures of Federal Awards prepared for inclusion in the State Auditor's single audit report for the state of Missouri

Notes:

Expenditures include State Emergency Management Agency amounts.

Fiscal year 2012 data is not yet available.

Motor Carriers and Highway Safety grants for fiscal years 2002 and 2002-2003, respectively, were reported with other state agencies.

Revenue Capacity Revenue Base - State Motor Fuel Taxes

Years Ended June 30

(Amounts in Thousands)

			Missouri		Distribution	
<u>Year</u>	Gallons	Net State Receipts	Constitution Article X Refunds	Cities	Counties	MoDOT
2012	3,976,007	\$676,601	\$	\$100,994	\$79,206	\$496,401
2011	4,033,033	685,447		103,065	80,851	501,531
2010	4,032,237	684,164		102,113	80,085	501,966
2009	4,002,068	680,862		101,685	79,750	499,427
2008	4,182,599	710,246		106,357	83,418	520,471
2007	4,141,906	704,071		105,875	83,036	515,160
2006	4,156,348	707,856		104,820	82,208	520,828
2005	4,182,914	710,343		106,890	83,831	519,622
2004	4,125,374	700,217		105,657	82,868	511,692
2003	4,005,507	679,397	437	101,791	79,832	497,337

Source:

MoDOT Financial Services Division

Notes:

Amounts are provided on a cash basis.

Dollar amounts are shown net of motor fuel tax refunds.

Revenue Capacity Revenue Rates - State Motor Fuel Taxes

Years Ended June 30

(Cents per Gallon)

	Total	Local	
<u>Year</u>	Fuel Tax Rate	Governments	<u>MoDOT</u>
2012	17.00	4.55	12.45
2011	17.00	4.55	12.45
2010	17.00	4.55	12.45
2009	17.00	4.55	12.45
2008	17.00	4.55	12.45
2007	17.00	4.55	12.45
2006	17.00	4.55	12.45
2005	17.00	4.55	12.45
2004	17.00	4.55	12.45
2003	17.00	4.55	12.45

Source:

MoDOT Financial Services Division

Note:

Motor fuel tax rates are established by Chapter 142 RSMo. Increases in these rates require a statutory change.

Revenue Capacity Principal Revenue Suppliers – State Motor Fuel Taxes

Year Ended June 30

(Amounts in Thousands)

	2012	2003
Gallons from top ten suppliers	3,403,280	3,136,500
Net revenue from top ten suppliers	\$ 578,558	\$ 533,205
Net revenue from all suppliers	\$ 676,601	\$ 713,462
Percentage from top ten suppliers	86 %	75 %

Sources:

Net revenue from top ten suppliers: Missouri Department of Revenue

Net revenue from all suppliers: MoDOT Financial Services Division

Remainder of information is extrapolated

Notes:

Top ten supplier information is released by the Department of Revenue only in the aggregate. Information on individual suppliers is not available. There are 119 total suppliers.

Debt Capacity Legal Debt Limit

Years Ended June 30

(Amounts in Thousands)

of Debt
%
40
40
29
1

Source:

MoDOT Financial Services Division

Notes:

Legal debt limitations apply only to road revenue bonds.

Sections 226.133 and 226.134 RSMo. authorized the issuance of road revenue bonds between 2001 and 2006, with a legal limit of \$2.25 billion.

n/a: Article IV of the Missouri Constitution, amended in 2005, authorized the issuance of road revenue bonds, not subject to any legal limitations.

Debt Capacity Ratios of Outstanding Debt

Years Ended June 30

(Amounts in Thousands Except Per Capita)

<u>Year</u>	Debt Outstanding at June 30					
	Road Bonds	Notes Issued	Capital Leases	<u>Total</u>		
2012	\$3,071,525	\$ 28,405	\$ 2,466	\$3,102,396		
2011	3,204,715	23,678	8,476	3,236,869		
2010	3,352,640	32,707	14,322	3,399,669		
2009	2,355,925	27,164	19,646	2,402,735		
2008	2,298,080	34,042	28,443	2,360,565		
2007	1,833,795	46,453	35,225	1,915,473		
2006	1,119,885	68,376	43,505	1,231,766		
2005	828,500	80,830	53,514	962,844		
2004	861,000	95,249	17,221	973,470		
2003	630.455	101.338	22.982	754,775		

Sources:

Personal Income: United States Department of Commerce, Bureau of Economic Analysis

Population: United States Department of Commerce, Census Bureau

Notes:

Personal income and population are reported on a calendar year basis within the applicable fiscal year.

Ratio of Deb	ot to Income	Ratio of Debt to Population			
Personal Income	Percentage of Personal <u>Income</u>	<u>Population</u>	Per Capita		
\$229,986,000	1.35 %	6,011	\$516		
217,486,000	1.49	6,012	538		
213,238,000	1.59	5,987	568		
205,288,000	1.17	5,912	406		
198,757,000	1.19	5,878	402		
188,399,000	1.02	5,838	328		
178,036,000	0.69	5,788	213		
170,392,000	0.57	5,745	168		
164,163,000	0.59	5,706	171		
160,014,000	0.47	5,676	133		

Debt Capacity Pledged Revenue Coverage Related to Revenue Bonds

Years Ended June 30

(Amounts in Thousands Except Coverage)

				Sei	Senior Lien Bonds		
	Senior Bond	Operating	Senior Net Pledged Revenues				
Year	Revenues (1)	Expenses (2)	Available	<u>Principal</u>	Interest	Coverage	
2012	\$ 935,399	\$342,240	\$593,159	\$31,790	\$26,868	10.11	
2011	929,143	324,416	604,727	56,795	28,443	7.09	
2010	916,929	281,320	635,609	41,280	32,386	8.63	
2009	906,977	279,971	627,006	39,540	34,339	8.49	
2008	965,169	279,823	685,346	38,005	36,118	9.25	
2007	959,049	269,210	689,839	36,740	38,899	9.12	
2006	946,991	245,217	701,774	35,440	40,537	9.25	
2005	904,978	545,048	359,930	32,500	43,788	4.72	
2004	893,734	501,226	392,508	23,455	31,086	7.20	
2003	867,255	476,193	391,062	15,935	28,041	8.90	

				Federal Reimbursement			
Voor	Federal Reimbursement	Expenses	Federal Reimbursement Bonds Net Pledged Revenues	Principal	Interest (6)	Coverage	
<u>Year</u>	Revenues (5)	Expenses					
2012	\$ 719,532		\$ 719,532	\$32,725	\$33,889	10.80	
2011	1,226,128		1,226,128	30,595	36,026	18.40	
2010	749,825		749,825		19,476	38.50	
2009	712,574		712,574		2,596	274.44	
2008							
2007							
2006							
2005							
2004							
2003							

Sources:

MoDOT Financial Services Division

Notes:

Data for 2008 through 2011 was revised to conform to the 2012 presentation.

- (1) Senior Bond Revenues consist of various percentages of the state motor fuel tax, sales and use taxes and motor vehicle fees, as set by the State's constitution and statutes. Revenues are reported net of refunds and exclude sales tax revenue deposited into the State Road Bond Fund.
- (2) Operating Expenses consist of retirement benefit costs, the cost of enforcement of motor vehicle laws and the cost of collection of sales taxes and fees. The cost of collection reflects actual expenditures and does not reflect any Missouri Department of Revenue refunds associated with spending over the three percent cap during previous years. Prior to fiscal year 2006, additional MoDOT operating expenses, principally personnel expenses and administrative costs, were paid from the Highway Fund.
- (3) First, Second, Third Lien Revenues consist of sales taxes deposited into the State Road Bond Fund.
- (4) First, Second, Third Lien Net Pledged Revenues consist of excess Senior Net Pledged Revenues and sales tax deposited into the State Road Bond Fund.
- (5) Federal Reimbursement Revenues exclude American Recovery and Reinvestment Act revenue and amounts passed through to other political entities. For debt service coverage calculation purposes, excess First, Second, Third Lien Net Revenues are not included.
- (6) Federal reimbursement interest is reported net of federal subsidies associated with Build America Bonds.

			First Lien		Second Lien		Third Lien			
First, Second, Third Lien	First, Second, Third Lien Net Pledged									
Revenues (3)	Revenues (4)	Principal	<u>Interest</u>	Coverage	<u>Principal</u>	<u>Interest</u>	<u>Coverage</u>	<u>Principal</u>	<u>Interest</u>	<u>Coverage</u>
\$106,451	\$640,952	\$49,385	\$43,432	6.91	\$ 5,465	\$26,024	5.16	\$13,825	\$ 9,989	4.33
100,945	620,434	48,025	45,721	6.62	1,600	26,088	5.11		10,048	4.72
93,744	655,687	41,725	47,609	7.34	5,280	26,299	5.42		4,785	5.22
91,013	644,140	35,575	49,140	7.60	9,775	26,690	5.32		668	5.29
84,476	695,699	24,510	50,204	9.31		16,978	7.59		1,654	7.45
65,738	679,938	23,530	40,651	10.60				13,080	2,339	8.55
26,096	651,893	23,835	10,392	19.05					2,047	17.98
	283,642									
	337,967									
	347,086									

Demographic and Economic Information Population, Personal Income and **Unemployment Rate** Years Ended December 31

(Amounts in Thousands)

<u>Year</u>	<u>Population</u>	Personal Income	Per Capita Personal Income	Unemployment Rate
2011	6,011	\$229,986,000	\$38	7.7 %
2010	6,012	217,486,000	36	9.2
2009	5,988	213,238,000	36	9.2
2008	5,912	205,288,000	35	6.0
2007	5,878	198,757,000	34	5.1
2006	5,838	188,399,000	32	5.2
2005	5,788	178,036,000	31	6.3
2004	5,745	170,392,000	30	5.9
2003	5,706	164,163,000	29	5.9
2002	5,676	160,014,000	28	5.7

Sources:

Population: United States Department of Commerce, Census Bureau

Personal Income, Per Capita Personal Income and Unemployment Rate: United States Department of Commerce, Bureau of Economic Analysis

Demographic and Economic Information Employment Sectors

Years Ended December 31

(Amounts in Thousands)

	2012			2003		
	Employees	Rank	<u>Percentage</u>	<u>Employees</u>	<u>Rank</u>	<u>Percentage</u>
Trade, transportation and utilities	519	1	20 %	554	1	21 %
Government	455	2	17	444	2	16
Education and health services	410	3	15	354	3	13
Professional and business services	323	4	12	307	5	11
Leisure and hospitality	260	5	10	253	6	9
Manufacturing	253	6	10	323	4	12
Financial activities	161	7	6	162	7	6
Other services	116	8	4	117	9	4
Construction, natural resources and mining	102	9	4	138	8	5
Information	54	10	2	68	10	3
Total	<u>2,653</u>		<u>100</u> %	2,720		<u>100</u> %

Source:

United States Department of Labor, Bureau of Labor Statistics

Note:

Information on employers is provided at the more general level of employment sectors, rather than the top ten specific employers of the state of Missouri. This data is more relevant to the mission of a transportation system.

Demographic and Economic Information Licensed Drivers with Population Data

Years Ended June 30

(Amounts in Thousands)

<u>Year</u>	Licensed Drivers	Change in <u>Licensed Drivers</u>	<u>Population</u>	Change in <u>Population</u>
2011	4,277	31	6,012	24
2010	4,246	28	5,988	76
2009	4,218	21	5,912	34
2008	4,197	35	5,878	40
2007	4,162	22	5,838	50
2006	4,140	5	5,788	43
2005	4,135	87	5,745	39
2004	4,048	82	5,706	30
2003	3,966	35	5,676	34
2002	3,931	69	5,642	36

Sources:

Licensed Drivers: Missouri Department of Revenue for federal reporting

Population: United States Department of Commerce, Census Bureau

Notes:

Fiscal year 2012 licensed drivers data is not yet available.

Population is reported on a calendar year basis within the applicable fiscal year.

Demographic and Economic Information Vehicle Registrations with Fuel Tax Receipts

Years Ended June 30

(Amounts in Thousands Except Fuel Tax Receipts per Registration)

Fiscal <u>Year</u>	Registrations	Percentage Change in <u>Registrations</u>	Net State Fuel Tax <u>Receipts</u>	Percentage Change in <u>Fuel Tax Receipts</u>	Fuel Tax Receipts per Registration
2011	6,124	(8.5) %	\$685,447	0.2 %	112
2010	6,691	10.5	684,164	0.5	102
2009	6,057	1.6	680,862	(4.1)	112
2008	5,961	(0.6)	710,246	0.9	119
2007	5,997	(0.7)	704,071	(0.5)	117
2006	6,040	7.7	707,856	(0.4)	117
2005	5,609	(1.9)	710,343	1.4	127
2004	5,715	14.9	700,217	3.1	123
2003	4,974	(7.2)	679,397	1.4	137
2002	5,362	11.3	669,724	2.5	125

Sources:

Registrations: Missouri Department of Revenue, Missouri State Highway Patrol and MoDOT for federal reporting

Fuel Tax Receipts: MoDOT Financial Services Division, cash basis

Note:

Fiscal year 2012 registrations data is not yet available.

Operating Information Demand and Level of Service Indicators

Years Ended December 31

Daily Vehicle Miles Traveled (Amounts in Thousands)

				Population	Average
<u>Year</u>	State <u>Highways</u>	Non-State <u>Highways</u>	Total Public <u>Highways</u>	(Amounts in Thousands)	Daily Miles <u>Per Capita</u>
2011	129,512	58,948	188,460	6,011	31.4
2010	130,628	62,879	193,507	6,012	32.2
2009	130,047	59,257	189,304	5,988	31.6
2008	130,703	55,834	186,537	5,912	31.6
2007	134,149	55,303	189,452	5,878	32.2
2006	132,758	55,828	188,586	5,838	32.3
2005	132,604	55,763	188,367	5,788	32.5
2004	132,635	56,390	189,025	5,745	32.9
2003	130,945	55,162	186,107	5,706	32.6
2002	131,130	55,618	186,748	5,676	32.9

Sources:

Daily Vehicle Miles Traveled: MoDOT Transportation Planning Division

Population: United States Department of Commerce, Census Bureau

Note:

Certain data was revised by source.



This page intentionally left blank

Operating Information Demand and Level of Service Indicators

Years Ended June 30

Freight Tonnage By Mode

	(Amounts In Thousands) (1) (2)				Travel Information by Mode				
<u>Year</u>	<u>Port</u>	Motor <u>Carrier</u>	<u>Aviation</u>	<u>Rail</u>	Number of Transit <u>Passengers</u>	Number of River Runner Rail <u>Passengers (3)</u>	Number of Business Capable <u>Airports (2)</u>		
2012	n/a-cy	n/a-cy	n/a-cy	n/a-cy	n/a-src	192,000	n/a-cy		
2011	25,000	400,000	197	449,000	58,600,000	191,000	34		
2010	25,000	398,000	182	441,000	56,300,000	165,000	34		
2009	24,000	368,000	190	416,000	68,400,000	153,000	34		
2008	26,000	361,000	240	412,000	68,600,000	138,000	32		
2007	29,000	470,000	260	410,000	64,800,000	144,312	30		
2006	35,000	399,000	267	441,000	71,100,000	174,513	29		
2005	28,000	418,000	278	400,000	66,000,000	171,410	29		
2004	32,800	419,000	282	405,000	64,600,000	162,446	29		
2003	34,100	385,000	290	395,000	65,100,000	167,245	27		

Source:

MoDOT Tracker - Measures of Departmental Performance

Notes:

- (1) Due to data reporting variability between the various modes and the private and public sectors, this measure represents generalized trends in freight development and movement, and should not be construed as absolute tons moved per year for each of the modes.
- (2) Measured on a calendar year basis.
- (3) Measurement was changed in 2012. The measurement currently includes only River Runner passengers, but previously included all Amtrak passengers.
- (4) Negative numbers mean final project cost was less than the amount budgeted for the project.
- (5) Prior years data may be updated for information received in subsequent years.

n/a-cy: not available - calendar year basis.

n/a-src: not available - external source provides data.

Road and Bridge Pro	ojects	Safety			
Percent of Programmed Project Cost As Compared To Final Project Cost (4)	Percent of Projects Completed on Time	Number of Fatalities from Traffic Crashes (2) (5)	Number of Disabling Injuries from <u>Traffic Crashes (2) (5)</u>	Percent of Stripes Meeting Expectations (2)	
(10.43)%	95%	n/a-cy	n/a-cy	n/a-cy	
(15.37)	96	784	5,645	82.0 %	
(11.48)	97	821	6,095	81.0	
0.31	93	878	6,539	74.2	
(2.27)	91	960	6,931	89.6	
(2.57)	88	992	7,744	78.3	
1.61	76	1,096	8,151	81.5	
(2.84)	73	1,257	8,624	n/a	
3.98	72	1,130	8,857	n/a	
1.73	71	1,232	8,730	n/a	

Operating Information Capital Asset Indicators (1)

Years Ended December 31

V	Centerline	Percentage of Major Highways	Number of
<u>Year</u>	Miles (2)	In Good Condition (3)	<u>Deficient Bridges</u>
2011	33,845	88.1 %	2,208
2010	33,702	85.8	2,486
2009	33,639	86.5	2,679
2008	33,676	83.4	2,838
2007	33,685	78.0	2,844
2006	33,681	74.0	2,836
2005	32,423	60.8	2,892
2004	32,403	47.4	2,907
2003	32,397	44.5	2,959
2002	32,340	45.0	3,029

Sources:

MoDOT Tracker - Measures of Departmental Performance

Centerline miles provided by Transportation Planning Division

Notes:

- (1) Assets of non-highway modes are not owned by the state. MoDOT administers funds to those entities, primarily through federal and state grants.
- (2) Beginning in 2006, outer roadways were included in the mileage report.
- (3) The Department's emphasis on Smooth Roads Initiative projects in 2005 and 2006 significantly increased the condition of major highways.
- (4) In the spring of 2009, the Safe and Sound Bridge Improvement program began rehabilitation of 248 bridges and replacement of 554.

Operating Information Capital Asset Indicators Years Ended December 31

	Total Public Centerline Miles									
Functional Classification	2011	2010	2009	2008	2007	2006	2005	2004	2003	2002
Rural										
Interstate	723	722	722	722	722	800	800	801	801	799
Freeway/Expressway	967	953	2	2				15		2
Principal Arterial	2,157	2,171	3,115	3,116	3,117	3,246	3,171	3,175	3,196	3,170
Minor Arterial	3,959	3,944	3,948	3,927	3,927	4,076	4,135	4,025	4,015	3,916
Collector	1	1	1	1	3	63	3	6	3	6
Major Collector	16,180	16,184	16,181	16,210	16,213	16,381	16,458	16,723	16,692	16,820
Minor Collector	5,954	5,944	5,948	5,961	5,966	5,995	5,949	5,771	5,775	5,740
Local	963	935	885	875	869	922	21	25	56	55
Urban										
Interstate	482	459	459	459	459	381	381	380	380	382
Freeway/Expressway	455	470	398	397	399	343	344	330	329	285
Principal Arterial	730	730	803	808	811	701	694	702	708	729
Minor Arterial	549	527	526	516	513	352	340	334	335	334
Collector	444	413	410	437	442	234	110	98	90	57
Major Collector	1	1				1	1	1		24
Minor Collector										
Local	280	248	241	245	244	186	16	17	<u> 17</u>	21
Total Centerline Miles	<u>33,845</u>	33,702	<u>33,639</u>	<u>33,676</u>	<u>33,685</u>	<u>33,681</u>	<u>32,423</u>	<u>32,403</u>	<u>32,397</u>	<u>32,340</u>
Statewide Composite										
Interstate .	1,206	1,181	1,181	1,181	1,181	1,181	1,181	1,181	1,181	1,181
Freeway/Expressway	1,421	1,423	400	399	399	343	344	345	329	287
Arterial Systems	7,394	7,372	8,392	8,367	8,368	8,375	8,340	8,236	8,254	8,149
Collector Systems	22,580	22,542	22,540	22,609	22,624	22,674	22,521	22,599	22,560	22,647
Local	1,244	1,184	1,126	1,120	1,113	1,108	37	42	73	76
Total Centerline Miles	33,845	33,702	33,639	33,676	33,685	33,681	32,423	32,403	32,397	32,340

Source:

MoDOT Transportation Planning Division

Beginning in 2006, outer roadways were included in the mileage report.

Operating Information Employee Full-Time Equivalents (FTE) Years Ended June 30

	<u>2012</u>	<u>2011</u>	<u>2010</u>	<u>2009</u>	<u>2008</u>	<u>2007</u>
District Offices Central Office	4,685 <u>886</u>	5,183 <u>1,028</u>	5,541 <u>1,096</u>	5,512 <u>1,124</u>	5,577 <u>1,189</u>	5,765 <u>1,233</u>
Total	<u>5,571</u>	<u>6,211</u>	<u>6,637</u>	<u>6,636</u>	<u>6,766</u>	6,998

Source:

State of Missouri payroll reporting system

Note:

The decreases in 2011 and 2012 are the result of staffing reductions called for in the department's implementation of its Bolder Five-Year Direction.

Other Information



This page intentionally left blank





Independent Accountants' Report on Internal Control Over Financial Reporting and on Compliance and Other Matters Based on an Audit of the Financial Statements Performed in Accordance with Government Auditing Standards

Missouri Highways and Transportation Commission Missouri Department of Transportation Jefferson City, Missouri

We have audited the financial statements of the governmental activities, each major fund and the aggregate remaining fund information of the Missouri Department of Transportation (Department) as of and for the year ended June 30, 2012 which collectively comprise its basic financial statements, and have issued our report thereon dated September 28, 2012. We conducted our audit in accordance with auditing standards generally accepted in the United States of America and the standards applicable to financial audits contained in *Government Auditing Standards*, issued by the Comptroller General of the United States.

Internal Control Over Financial Reporting

Management of the Organization is responsible for establishing and maintaining effective internal control over financial reporting. In planning and performing our audit, we considered the Department's internal control over financial reporting as a basis for designing our auditing procedures for the purpose of expressing our opinions on the financial statements, but not for the purpose of expressing an opinion on the effectiveness of the Department's internal control over financial reporting. Accordingly, we do not express an opinion on the effectiveness of the Department's internal control over financial reporting.

A deficiency in internal control exists when the design or operation of a control does not allow management or employees, in the normal course of performing their assigned functions, to prevent or detect and correct misstatements on a timely basis. A material weakness is a deficiency, or a combination of deficiencies, in internal control such that there is a reasonable possibility that a material misstatement of the Department's financial statements will not be prevented or detected and corrected on a timely basis.

Our consideration of internal control over financial reporting was for the limited purpose described in the first paragraph of this section and was not designed to identify all deficiencies in internal control that might be deficiencies, significant deficiencies or material weaknesses. We did not identify any deficiencies in internal control over financial reporting that we consider to be material weaknesses as defined above.







Missouri Highways and Transportation Commission Missouri Department of Transportation Page 2

Compliance and Other Matters

As part of obtaining reasonable assurance about whether the Department's financial statements are free of material misstatement, we performed tests of its compliance with certain provisions of laws, regulations, contracts and grant agreements, noncompliance with which could have a direct and material effect on the determination of financial statement amounts. However, providing an opinion on compliance with those provisions was not an objective of our audit and, accordingly, we do not express such an opinion. The results of our tests disclosed no instances of noncompliance or other matters that are required to be reported under *Government Auditing Standards*.

This report is intended solely for the information and use of the governing body, management and others within the Department and is not intended to be and should not be used by anyone other than these specified parties.

BKDup

September 28, 2012

Total State & Federal Revenue as proposed in the 1992 Plan RSMo 21.795.2(1)(d)

The information in this section is in accordance with the highlighted portion in the following section of the reporting statute. "2. The department of transportation shall submit a written report prior to November tenth of each year to the governor, lieutenant governor, and every member of the senate and house of representatives. The report shall be posted to the department's Internet website so that general assembly members may elect to access a copy of the report electronically. The written report shall contain the following:

- (1) A comprehensive financial report of all funds for the preceding state fiscal year which shall include a report by independent certified public accountants, selected by the commissioner of the office of administration, attesting that the financial statements present fairly the financial position of the department in conformity with generally accepted government accounting principles. This report shall include amounts of:
- (a) State revenues by sources, amounts of federal revenues by source;
- (b) Any other revenues available to the department by source;
- (c) Funds appropriated, the amount the department has budgeted and expended for the following: contracts, right-of-way purchases, preliminary and construction engineering, maintenance operations and administration;
- (d) Total state and federal revenue compared to the revenue estimate in the fifteen-year highway plan as adopted in 1992. All expenditures made by, or on behalf of, the department for personal services including fringe benefits, all categories of expense and equipment, real estate and capital improvements shall be assigned to the categories listed in this subdivision in conformity with generally accepted government accounting principles; ..." Section 21.795.2, RSMo 2009 (L. 2009 HB 683 merged with HB 752). (emphasis added).

SCHEDULE OF 2012 TOTAL STATE AND FEDERAL REVENUE	
This data is presented to provide financial information to comply with RSMo 21.795.2(1)(c)

Total State and Federal Revenue Comparison - RSMo 21.795.2(1)(d) Actual Revenue Comparison in Fifteen Year Plan Format (Dollars in Millions)

	Actual	FY 2010	Actual
	FY 2012	3/10/92 Plan	Less: 3/10/92
Current State Revenue ¹	\$1,051	\$864	\$187
From Funding Package	167	187	(20)
Total State Revenue	1,218	1,051	167
Estimated Federal Funds ²	809	583	226
Total Funds Available	\$2,027	\$1,634	\$393

Notes:

¹Incidental revenue was not included in current revenue in the 1992 Plan projections. Therefore, for a direct comparison, incidental revenue is excluded from the actual total.

²The federal funds variance is due to increased federal highway fund apportionments from the federal highway and transit programs legislation – the Safe, Accountable, Flexible, Efficient Transportation Equity Act: A Legacy for Users (SAFETEA-LU). The American Recovery and Reinvestment Act (ARRA) also provided additional federal highway funds.

Criteria for Project Prioritization RSMo 21.795.2(2)

Introduction

The information in this section is in accordance with the highlighted portion in the following section of the reporting statute. "(2) A detailed explanation of the methods or criteria employed to select construction projects, including a listing of any new or reprioritized projects not mentioned in a previous report, and an explanation as to how the new or reprioritized projects meet the selection methods or criteria;" Section 21.795.2(2), RSMo (A.L. 2009 H.B. 752)

The Five-Year Highway and Bridge Construction Schedule establishes work for 2013-2017. As each year of the plan is completed, a new year is added. Except for improvements specified in Sections 2B and 2C, schedules for 2013-2017 are the same as in last year's report.

The Missouri Highways and Transportation Commission endorsed the Planning Framework in March of 2004. The framework is an open and transparent process for project selection and prioritization that includes public participation.

Public involvement in project development and programming activities is a key element in gaining public acceptance critical to the success of any transportation improvement program. The recent multi-year federal transportation bills have emphasized the necessity of public involvement. In Missouri, the approach is primarily to seek involvement from four groups: metropolitan planning organizations, regional planning commissions, local officials and the general public. Through public involvement, Missourians have a say in how transportation dollars are spent.

Metropolitan planning organizations represent urbanized areas with populations over 50,000. They are responsible for transportation planning within their regions. Regional planning commissions represent multi-county rural regions and are charged with coordinating functions of local governments, including transportation planning. The public is involved in the planning process in two ways: 1) through election of the local officials who comprise the regional planning commission and metropolitan planning organization boards of directors; and 2) through direct contact with MoDOT, metropolitan planning organizations, regional planning commissions or local officials.

Public involvement for development of transportation improvements begins several years before the projects actually appear in the Statewide Transportation Improvement Program (STIP).

Transportation planning consists of a series of decisions that direct the use of current and future available resources to accomplish Missouri's transportation goals. The current transportation planning process can be summarized in the following steps.

- 1. Develop the state's transportation vision and a plan to accomplish it
- 2. Identify and prioritize needs
- 3. Develop solutions and design projects
- 4. Prioritize and select projects for the STIP's Highway and Construction Schedule

Develop the State's Transportation Vision and a Plan to Accomplish It

MoDOT's long-range transportation plan identifies the state's transportation vision. The plan also identifies what the public expects of the state transportation system, including high-priority statewide corridors and goals for taking care of the system. It identifies the values that guide needs and project prioritization for a 20-year planning horizon.

The vision is Missouri's ideal transportation system. However, Missouri cannot afford all the components of this ideal system. The long-range transportation plan also includes policies and goals, and a fiscally constrained strategy for achieving the highest-priority components of the transportation vision within an agreed-upon timeframe. This requires working with planning partners to determine where Missouri's transportation dollars should be spent.

MoDOT's current long-range plan, Missouri Advance Planning (MAP), was completed in April 2007. Information regarding the long-range plan can be found at www.modot.org/plansandprojects/index.htm. Projects identified in the STIP have been given priorities based on, and are consistent with, the long-range transportation plan.

Identify and Prioritize Needs

There are many transportation problems, often called needs, on Missouri's transportation system. Identifying these needs is a continuous process and crucial for successful planning. For example, one need might be redesigning a high-accident location, such as an intersection; another need might be a location improvement that helps a new business move products more efficiently. There are two levels of needs identification, regional and statewide, and they are classified in two groups – physical system condition needs and functional needs. Physical system condition needs target the state of repair of road and bridge components. Functional needs target how well the transportation system is operating.

Statewide needs are identified formally through the long-range transportation plan process, and public outreach is done in conjunction with the long-range transportation plan development. These needs typically cross several county lines, and involve interstates and major highways.

MoDOT districts work with planning partners – such as local and regional elected and community officials, and representatives of the metropolitan planning organizations and regional planning commissions – to identify regional transportation needs. Specific methods

and timeframes are discussed in the implementation section of MoDOT's planning framework for guiding transportation decisions and investments.

Prioritizing needs is the process of deciding which problems, from the list of identified needs, should be addressed first. This can be a difficult task given a wide variety of needs. Not only do needs have different subject matter – safety, maintenance or economic development – they have varying time horizons. A structurally deficient bridge might be a more immediate need than a resurfacing project. However, simply being an immediate need does not imply higher priority. These complicated decisions require a coordinated effort from many groups.

Needs prioritization is based on the goals in Missouri's long-range transportation plan. MoDOT districts work with planning partners to prioritize regional needs annually. Statewide needs are prioritized periodically as funds become available; however, emerging needs can be added to the needs priority list between updates. Both regional and statewide needs will be prioritized using the processes established in MoDOT's planning framework, which are based primarily on objective data. Information regarding the planning framework can be found at www.modot.org/plansandprojects/index.htm. Using the results of the prioritization process as a starting point, MoDOT districts work with planning partners to divide needs into three categories.

- High Resources are focused on addressing these needs first. They are the first to be selected for preliminary engineering.
- Medium These needs may be addressed as additional resources become available.
- Low No work is in progress to address these needs at this time.

The high-priority needs list is fiscally constrained to about 10 years of funding and is not a commitment to design or construct projects. Existing needs will be re-evaluated each time needs are prioritized. Some high-priority needs may never be designed or constructed due to prohibitive costs, changing priorities or other reasons. Needs from the high-priority list will be selected for preliminary project design.

Develop Solutions and Design Projects

When the high-priority needs have been identified, they are evaluated to find the best solution to the problem based on engineering expertise, public input and financial considerations. Environmental impact is another factor that influences the development and selection of a solution. There are a variety of environmental reviews that must occur for the proposed solutions. Some solutions may be less desirable or eliminated from consideration due to the extent of the environmental impacts. After a solution is agreed upon, design plans are started.

Determining the cause of a problem is often more complicated than might be expected. For instance, a high incidence of accidents at a given intersection might be due to poor sight distances, weather conditions, signal timing, roadway geometry or even reckless driving. Identifying the primary reason or combination of reasons for the problem is key to developing effective solutions.

When a problem is identified, the natural tendency for any problem-solver is to immediately offer the solution. Effective planning requires developing many possible solutions in order to capture the most efficient and effective solution. MoDOT engineers and planners are experts at generating good solutions to transportation problems. MoDOT staff is even more effective when working with local and regional officials to generate the solutions. This process reveals issues and concerns that may not have previously been evident.

The public's involvement in defining needs and determining the appropriate solutions will take several forms. The public may actually initiate the investigation of needs by contacting MoDOT or its planning partners. The public, through its local officials, has representation in determining the best solution for the transportation need. As MoDOT develops public involvement plans for specific projects, the public will have further opportunity to review concepts and provide input.

Prioritize and Select Projects for Construction

Deciding which projects to do and when to do them is a complicated and often controversial matter. Gathering and discerning public input is crucial to realizing the full benefit of available funds for Missouri's transportation system. MoDOT relies on local and regional planning agencies for this process.

The project prioritization processes are based primarily on data and serve as a starting place for determining the best candidates for funding. There are separate project prioritization processes for each category in MoDOT's funding distribution method.

MoDOT recognizes the need for a balance between taking care of the current transportation system and expanding the system to accommodate anticipated future demand. As a result, transportation funding is divided accordingly. The nature of this balance is adjusted through the level of funds in each category. The project prioritization processes include the following.

- Safety
- Taking care of the system
- Major projects and emerging needs (regional)
- Major projects and emerging needs (statewide)
- Interstates and major bridges

Projects are divided into three categories - high, medium and low - within each funding category. Each time projects are prioritized, existing projects not yet programmed for construction are re-evaluated.

Projects are prioritized against other projects in the same funding category. Larger projects of statewide significance are compared with one another. Smaller projects and those intended to take care of the existing system are compared with one another. MoDOT works with local and regional officials to determine the priority of the projects in each funding category. Projects on the high-priority project list are candidates for funding.

Additionally, each of Missouri's seven metropolitan planning organizations (MPO) located in Columbia (Columbia Area Transportation Study Organization - CATSO), Jefferson City (Capital Area Metropolitan Planning Organization - CAMPO), Joplin (Joplin Area Transportation Study Organization - JATSO), Kansas City (Mid-America Regional Council - MARC), St. Joseph (St. Joseph Area Transportation Study Organization - SJATSO), St. Louis (East-West Gateway Council of Governments - EWGCOG) and Springfield (Ozarks Transportation Organization - OTO) prepares a Transportation Improvement Program (TIP) and a long-range transportation plan (LRTP) for its MPO area. These TIPs are the accumulation of federally funded projects proposed by their local governments and MoDOT. These projects are consistent with the LRTP's goals and objectives. MoDOT uses public input received throughout the year to develop its submittal for the MPO's TIP. Each MPO has an approved public involvement plan for its respective area that allows for review and feedback from individual citizens, organizations, agencies and local area governments. Using public input as one of its decision factors, the MPO determines the projects in its area that will be programmed for construction.

These TIPs are incorporated by reference into the five-year STIP without modification.

Public Review Period

Comments from the public and the planning partners are considered throughout the year in an effort to maximize Missouri's resources. Based on public and engineering input, a draft of the STIP is published, followed by a 30-day public review period. During this public review period, the program is distributed to MoDOT districts for public access, and the Federal Highway Administration (FHWA) and Federal Transit Administration (FTA) for review. The STIP is also available on MoDOT's Web site at www.modot.org/plansandprojects/index.htm. Citizens have the opportunity to provide comments by mail, e-mail or telephone (by calling 1-888-ASK-MODOT) to district representatives during this time period. MoDOT responds to the comments received through an acknowledgement or by providing additional information, depending on the nature of the comment. Most answers or acknowledgements are sent within five business days of receiving the comment. Some comments require more time for research before an answer can be provided. Changes are made as appropriate in response to comments before a final STIP is developed and presented to the Missouri Highways and Transportation Commission (MHTC) for approval. Input from this part of the process will be used to measure the effectiveness of the program and to begin making improvements on next year's program. The STIP becomes effective when approved by the MHTC as well as the FHWA and FTA.

Program Amendments

Projects can be amended to the STIP and to a TIP. The public involvement process for STIP amendments occurs prior to incorporating the project in the program. Public involvement for projects inside a MPO area will be coordinated by the MPO according to its approved TIP amendment process.

A seven-day public comment period is provided for all proposed amendments and administrative amendments to the STIP. Administrative modifications do not require a seven-day public comment period. All projects, regardless of proposal time, follow the public involvement processes and policies defined in MoDOT's planning framework.

Introduction

The information in this section is in accordance with the highlighted portion in the following section of the reporting statute. "(2) A detailed explanation of the methods or criteria employed to select construction projects, including a listing of any new or reprioritized projects not mentioned in a previous report, and an explanation as to how the new or reprioritized projects meet the selection methods or criteria;" Section 21.795.2(2), RSMo (A.L. 2009 H.B. 752)

This section identifies projects in the 2012-2016 Highway and Bridge Construction Schedule reprioritized in the 2013-2017 schedule and in state fiscal year 2012.

Projects delayed, accelerated or removed are considered reprioritized. Reprioritization occurs when root projects are split into more specific projects; existing project contracts are extended; adjusting for unforeseen circumstances; and working with planning organizations and other outside agencies. Reprioritization is a normal aspect of the planning process and reflects an effort to efficiently and responsively manage the schedule.

An explanation for the date change is included with each project.

The total number of projects reprioritized (delayed, accelerated and/or removed) is 148, which represents 15 percent of the projects in the 2012-2016 Highway and Bridge Schedule. This amount is higher than last year's amount of 121, although the percentage remained constant at 15.

KEY

County location of project		Job number used to track project costs		State fiscal year in which project is now to be awarded	
County	Route	Job No.	2012-2016 STIP SFY	Current SFY or Award Date	Description of Location/Improvement
					Reason(s):
	Route location of project		State fiscal year in which project was to be awarded in the previous STIP		Details of project description, improvement and location of project

Reason projects were reprioritized from the 2012-2016 Highway and Construction Program

County	Route	Job No.	2012-2016 STIP SFY	Current SFY or Award Date	Description of Improvement / Location
Buchanan	59	1P1056	2012	2013	Payment to KDOT for bridge improvements over the Missouri River at Atchison, Kansas. KDOT performed bridge repairs in 2007. Estimate represents MoDOT share of costs, reimbursement in 2012. Reason(s): The project was delayed due to coordination with outside agencies.
Harrison	136	1P2225	2014	2015	Pavement resurfacing and shoulder improvements from east of I-35, in Bethany, to the Mercer County line. Reason(s): The project was delayed to accelerate a higher regional priority.
Holt	159	1P1981	2013	2014	Payment to Nebraska for removal of the existing bridge and approach spans over the Missouri River at Rulo, Nebraska. Reason(s): The project was delayed due to flooding.
Holt	Т	1S2222	2012	Removed	Grading and paving to raise roadbed and approach to railroad crossing 1.6 miles north of Rte. O, near Forest City. Reason(s): The project was removed due to property owner opposition and lack of local support.
Mercer	Р	2S2179	2015	2017	Replace bridge over Brushy Creek 5.7 miles south of Rte. B near Mercer. Reason(s): The project was delayed due to reprioritization of projects.

Route	Job No.	2012-2016 STIP SFY	Current SFY or Award Date	Description of Improvement / Location
СС	2S2180	2015	2017	Replace bridge over Shoal Creek 2.2 miles north of Rte. 129 near Unionville. Project involves bridge N0074. Reason(s): The project was delayed due to reprioritization of projects.
Various	1L1300	2013	Removed	Thin lift overlays on various minor routes in Northwest District. Reason(s): The project was removed due to being a root project, from which other projects were split. (1L1300B-E)
Various	1P1053	2012	2013	On-call work zone enforcement on various routes in the Northwest District.
YY	1S2193	2011	2012	Reason(s): The project is being delayed to SFY 2013 for renewal of an existing on-call work zone enforcement contract. Section 14 streambank protection project at the Middle Fork of the Grand River, near Worth.
				Reason(s): The project was delayed to SFY 2012 due to coordination with outside agencies.
15	3P0443	2013	Removed	Bridge improvements over South Fabius Creek 1.5 miles south of Rte. AA. Reason(s): The project was removed due to the work being incorporated into another project. (5B0800)
	CC Various Various	CC 2S2180 Various 1L1300 Various 1P1053 YY 1S2193	CC 2S2180 2015 Various 1L1300 2013 Various 1P1053 2012 YY 1S2193 2011	CC 2S2180 2015 2017 Various 1L1300 2013 Removed Various 1P1053 2012 2013 YY 1S2193 2011 2012

County	Route	Job No.	2012-2016 STIP SFY	Current SFY or Award Date	Description of Improvement / Location
Marion	168	3\$2225	2012	2013	Bridge improvements over South River and Rte. Z over North Fork North River. Reason(s): The project was delayed due to reprioritization of projects.
	70	000100	2042	2044	Developed improve organization of Organization of Data. This Mariner Countries Data. From d.N. in Dalla Countri
Marion	79	3P2193	2013	2014	Pavement improvements from 0.3 mile north of Rte. T in Marion County to Rtes. E and N in Ralls County. Reason(s): The project was delayed due to redesigns.
Montgomery	AA	3S2230	2012	2013	Pedestrian improvements on east side of road from West Street to 0.1 mile south of Polar Street in Wellsville. Reason(s): The project was delayed due to additional requirements after establishment of the award date.
					The project has assayed and to administrative and to administrative and the amain and
Shelby	К	3S2229	2012	2013	Pedestrian improvements on north and south sides of road from 0.3 to 0.2 mile west of Rte. 15 in Shelbyville.
					Reason(s): The project was delayed due to additional requirements after establishment of the award date.
Various	Various	212165	2013	Removed	On-call preventive maintenance and pavement repair on various interstate routes statewide.
					Reason(s): The project was removed due to being a root project, from which other projects were split. (2l2165B-V)

County	Route	Job No.	2012-2016 STIP SFY	Current SFY or Award Date	Description of Improvement / Location
Various	Various	2L1300	2013	Removed	Pavement improvements on various minor routes in the Northeast District. Reason(s): The project was removed due to being a root project, from which other projects were split. (2L1300C-G)
Various	Various	2P2224	2014	2013	Pedestrian improvements on both sides of the road from the city limits to Clinton Street in Clifton Hill. Reason(s): The project was accelerated due to conditions deteriorating faster than expected.
Various	Various	2P2225	2012	Removed	Job Order Contracting for guardrail repair at various locations in the Northeast District. Reason(s): The project was removed due to the work being incorporated into another project. (3P2223)
Various	Various	3L1300	2013	Removed	Thin lift overlay on various minor routes in the Northeast District. Reason(s): The project was removed due to being a root project, from which other projects were split. (3L1300B-H)
Various	Various	3P2210	2013	Removed	Pavement improvements on various major routes in the Northeast District. Reason(s): The project was removed due to being a root project, from which other projects were split. (3P2210C)

County	Route	Job No.	2012-2016 STIP SFY	Current SFY or Award Date	Description of Improvement / Location
Various	Various	3P2228	2013	Removed	Pavement improvements on various major routes and regionally significant minor routes in the Northeast District. Reason(s): The project was removed due to being a root project, from which other projects were split. (3P2228D-H)
Cass	71	4P2360	2012	2017	Bridge improvements over the South Grand River and Tennessee Creek.
					Reason(s): The project was delayed due to reprioritization of projects.
Jackson	435	412383	2013	2016	Replace bridges at Stadium Drive within Kansas City.
					Reason(s): The project was delayed to coordinate with results from current I-70 study.
Jackson	670	4P2316	2014	2013	Payback to Kansas City in SFY 2013 for the replacement of Wyandotte and Central bridges.
					Reason(s): The project was accelerated due to coordination with outside agencies.
Jackson	71	4P2332C	2013	2016	Pavement improvements from I-670 to Swope Parkway within Kansas City.
					Reason(s): The project was delayed due to better than expected pavement condition.

County	Route	Job No.	2012-2016 STIP SFY	Current SFY or Award Date	Description of Improvement / Location
Jackson	71	4P2375	2012	Removed	Rehabilitate bridge at Main Street in Grandview. Reason(s): The project was removed due to the work being incorporated into another project. (4P3004)
Jackson	F	4S2318	2014	Removed	Pavement and bridge improvements at I-70 in Oak Grove. Reason(s): The project was removed due to work being completed by MoDOT forces and 4P2321.
Platte	Е	4S2361	2012	2013	Replace bridge over I-29 near Camden Point. Reason(s): The project was delayed due to reprioritization of projects.
Ray	210	4P2284	2012	2015	Pavement improvements from Rte. O near Orrick to Rte. 10 just west of Richmond. Reason(s): The project was delayed due to better than expected pavement condition.
Various	Various	412370	2013	2012 Was Awarded: 2012	Repair slides along I-70 from Lee's Summit Road to Blue Ridge Cutoff, at I-29 and Davidson Road, at Rte. 210 and Searcy Creek Parkway, I-29/35 interchange and other various locations in urban Kansas City District. Reason(s): This project was accelerated to take advantage of a competitive bid environment.

Route	Job No.	2012-2016 STIP SFY	Current SFY or Award Date	Description of Improvement / Location
/arious	4Q1993B	2012	2013	Regional video integration project with the Kansas City Scout Traffic Management Center in the urban Kansas City District. Reason(s): The project was delayed due to coordination with outside agencies.
/arious	4S2365	2014	2015	Pavement improvements on various routes in the urban Kansas City District. Reason(s): The project was delayed due to better than expected pavement condition.
/arious	4\$2392	2013	2016	Pavement treatment on various routes in Clay County. Reason(s): The project was delayed due to better than expected pavement condition.
/arious	4S2393	2014	2016	Pavement improvements on various routes in the urban Kansas City District. Reason(s): The project was delayed due to better than expected pavement condition.
740	5S0842B	2014	2013	Construct additional lanes to reduce congestion and improve safety from I-70 Drive NE to Bernadette Drive. Includes the I-70 interchange ramps. Reason(s): The project was accelerated to be let in combination with 5S0842 and 5S0842C for cost savings.
/:	arious arious arious	arious 4S2365 arious 4S2392 arious 4S2393	arious 4Q1993B 2012 arious 4S2365 2014 arious 4S2392 2013 arious 4S2393 2014	Award Date arious 4Q1993B 2012 2013 arious 4S2365 2014 2015 arious 4S2392 2013 2016 arious 4S2393 2014 2016

County	Route	Job No.	2012-2016 STIP SFY	Current SFY or Award Date	Description of Improvement / Location
Callaway	70	2l2164J	2012	Removed	Job Order Contracting for pavement repair from Rte. YY (Williamsburg exit) to Rte. T in Foristell. Reason(s): The project was deleted because an existing project was extended for a second year.
Camden	5	5P2210	2014	2013	Pavement improvements from Rte. 135 in Laurie to the Niangua Bridge near Camdenton over Lake of the Ozarks. Reason(s): The project was accelerated to be let in combination with 5P2206 and 5P2209 for cost savings.
Camden	54	5P2206	2014	2013	Pavement improvements from 0.1 mile west of Old Rte. 5 to the Niangua Bridge 2.5 miles west of Camdenton.
					Reason(s): The project was accelerated to be let in combination with 5P2209 and 5P2210 for cost savings.
Cooper	70	2l2164H	2012	Removed	Job Order Contracting for pavement repair from Rte. F near Oak Grove to Rte. K in Cooper County. Reason(s): The project was deleted because an existing project was extended for a second year.
Cooper	70	2121641	2012	Removed	Job Order Contracting for pavement repair from Rte. K to Rte. YY (Williamsburg exit) in Callaway County. Reason(s): The project was deleted because an existing project was extended for a second year.

County	Route	Job No.	2012-2016 STIP SFY	Current SFY or Award Date	Description of Improvement / Location
Laclede	32	8P2162	2012	2013	Bridge improvements over the Gasconade River near Lebanon. Reason(s): The project was delayed due to redesigns.
Laclede	32	8P2163	2012	2013	Bridge improvements over Osage Branch near Lebanon.
Lacieue	32	01 2103	2012	2013	Reason(s): The project was delayed due to redesigns.
Laclede	5	8P2286	2013	Removed	Bridge improvement over the Osage Fork Overflow in Evergreen.
					Reason(s): The project was removed due to the work being incorporated into another project. (8P2285)
Morgan	5	5P2209	2014	2013	Pavement improvements from 0.2 mile south of Rte. TT north Junction to Rte. 135 in Laurie.
					Reason(s): The project was accelerated to be let in combination with 5P2206 and 5P2210 for cost savings.
Phelps	44	2I2164R	2012	Removed	Job Order Contracting for pavement repair from Rte. 63 in Phelps County to Rte. 30 in Franklin County.
					Reason(s): The project was deleted because an existing project was extended for a second year.

		SFY or Award Date	
8 9P220	5D 2013	2014	Pavement improvements near St. James from 0.2 mile west of Asher Creek to 1.0 mile east of Meramec River in Crawford County. Reason(s): The project was delayed due to redesigns.
rious 5L130	0 2013	Removed	Pavement improvements on various minor routes in the Central District. Reason(s): The project was removed due to being a root project, from which other projects were split. (5L1300B, D, E, F)
rious 5P22	7 2014	Removed	Pavement improvements on various major routes in the Central District. Reason(s): The project was removed due to being a root project, from which other projects were split. (5P2237B-D)
44 6S200	0 2012	Removed	Relocate outer road from 0.2 mile east of Church Road to 0.1 mile east of Acid Mine Road. Reason(s): The project was removed due to the fact that it was contingent on third party right of way donation. The property owner decided not to donate property.
47 6P213	9B 2012	2013	ADA compliance upgrades at East Main Street. Reason(s): The project was delayed due to coordination with outside agencies.
rio rrio	Dus 5L130 Dus 5P223	Dus 5L1300 2013 Dus 5P2237 2014 4 6S2000 2012	Dus 5L1300 2013 Removed Dus 5P2237 2014 Removed 4 6S2000 2012 Removed

County	Route	Job No.	2012-2016 STIP SFY	Current SFY or Award Date	Description of Improvement / Location
Jefferson	30	6P2373D	2013	2012 Was Awarded: 2012	Geometric improvements at Lower Byrnes Mill Road, Upper Byrnes Mill Road/Osage Executive Drive, and LaKenny Drive. Reason(s): The project was accelerated to be let in combination with 6P2007, 6P2373B and 6P2373E for cost savings.
Jefferson	30	6S1908	2012	2014	Bridge improvements on eastbound and westbound lanes over Saline Creek. Reason(s): The project was delayed due to redesigns.
Jefferson	30	6S2077	2014	2012 Was Awarded: 2012	Pavement improvements from Rte. PP to Rte. B. Reason(s): The project was accelerated to be let in combination with 6P2373B, 6P2373D and 6P2373E for cost savings.
Jefferson	ММ	6S2167	2013	2014	Pavement improvements on Rte. MM from Geerdes Road to Rte. 30 and Rte. W from Rte. 30 to 0.4 mile north of Rte. 30. Reason(s): The project was delayed in order to let in combination with 6S2027B.
St. Charles	С	6S2274	2012	2013	Construct the I-70 Reliever Rd. from Rte 370 to Rte. 79 from 1 mile north of Salt River Rd. to Salt River Rd. Reason(s): The project was delayed due to coordination with outside agencies.

County	Route	Job No.	2012-2016 STIP SFY	Current SFY or Award Date	Description of Improvement / Location
St. Charles	N	6S2101	2012	2014	Payment to the City of Cottleville for left turn lane and shoulders from Round Tower East Drive to Weiss Road. Reason(s): The project was delayed due to coordination with outside agencies.
St. Louis	170	612424	2012	2013	Payment to the City of Clayton for signal improvements at Ladue Road. Reason(s): The project was delayed due to coordination with outside agencies.
St. Louis	270	611896	2013	2015	Bridge improvements at the Rte. N interchange. Reason(s): The project was delayed in order to let in combination with 6l2233.
St. Louis	270	612233	2013	2015	Bridge improvements at Rte. AC. Reason(s): The project was delayed due to redesigns.
St. Louis	340	6P2349	2012	2013	Pavement improvements from Rte. 100 to I-64. Reason(s): The project was delayed due to better than expected pavement conditions.

County	Route	Job No.	2012-2016 STIP SFY	Current SFY or Award Date	Description of Improvement / Location
St. Louis	44	611967	2013	2012 Was Awarded: 2012	Pavement improvements from east of Williams Creek to the commuter parking lot entrance. Reason(s): The project was accelerated for better coordination of projects.
St. Louis	44	612168	2013	2014	Bridge improvements from Mraz overpass to Rte. 141. Reason(s): The project was delayed for better coordination with other projects.
St. Louis	Various	6l2415B	2013	2015	Create Bus Rapid Transit (BRT) and High Occupancy Vehicle (HOV) lanes on various routes in St. Louis County. Reason(s): The project was delayed due to coordination with outside agencies.
St. Louis City	64	611897	2012	2013	Bridge improvements at Jefferson Avenue. Reason(s): The project was delayed due to reprioritization of projects.
Various	Various	2l2164K	2012	Removed	Job Order Contracting for pavement repair at various interstate locations in the St. Louis metro area. Reason(s): The project was deleted because an existing project was extended for a second year.

County	Route	Job No.	2012-2016 STIP SFY	Current SFY or Award Date	Description of Improvement / Location
Various	Various	2l2164L	2012	Removed	Job Order Contracting for pavement repair at various interstate locations in Franklin and Jefferson Counties. Reason(s): The project was deleted because an existing project was extended for a second year.
Various	Various	2I2164M	2012	Removed	Job Order Contracting for pavement repair at various locations in St. Charles and St. Louis Counties and St. Louis City.
various	valious	212 TO4IVI	2012	Removed	Reason(s): The project was deleted because an existing project was extended for a second year.
Various	Various	6P2346	2012	Removed	On-call pavement improvements (non-interstate/asphalt) at various locations in the St. Louis District. Reason(s): The project was deleted because an existing project was extended for a second year.
Various	Various	6P2346B	2012	Removed	On-call pavement improvements (non-interstate/concrete) at various locations in the St. Louis District.
					Reason(s): The project was deleted because an existing project was extended for a second year.
Various	Various	6P2354	2012	2014	Job Order Contracting for bridge maintenance on various routes in the St. Louis District. Reason(s): The project is being delayed to SFY 2014 due to renewal of an existing on-call bridge maintenance contract.

County	Route	Job No.	2012-2016 STIP SFY	Current SFY or Award Date	Description of Improvement / Location
Various	Various	6P2369	2015	Removed	Pavement improvements on I-55, Rte. 67, I-70, Rte 100, Rte. 340, Rte. 370, Rte. K, Rte. M and Rte. MM. Reason(s): The project was removed due to being a root project, from which other projects were split. (6l3014,
Various	Various	6P2405	2012	Removed	6S3006, 6P1862, 6S1870, 6P2329, 6S2194, 6S1823, 6l2382, 6S3007) ITS improvements (Tactics Central Signal System) at various locations.
	74.1040	6. 2.00	20.2		Reason(s): The project was removed because new system would not produce results required of qualifying CMAQ projects.
Bates	71	7P0797	2012	2015	Various improvements from Cass County to I-44 as part of the upgrade to I-49. Reason(s): The project was delayed due to coordination with outside agencies.
Benton	65	5P0915	2013	2014	Pavement improvements on various sections of existing lanes from 3 miles north of Lincoln, south to the Osage River Bridge in Warsaw. Reason(s): The project was delayed due to reprioritization of projects.
Christian	14	8P2146	2012	2013	Roadway capacity and safety improvements on Third Street from the Finley River to north of Church Street in downtown Ozark. Reason(s): The project was delayed due to coordination with outside agencies.

County	Route	Job No.	2012-2016 STIP SFY	Current SFY or Award Date	Description of Improvement / Location
Christian	160	8P2438	2013	Removed	Turn lane improvements at Citydel Street and South Main Street, south of Nixa. Reason(s): The project was removed due to the work being incorporated into another project. (8S3000)
Christian	Т	8S2237	2013	2016	Pavement improvements on various sections from Rte. 125 to Rte. UU. Reason(s): The project was delayed due to reprioritization of projects.
Dallas	38	8S2439	2012	2017	Streambank stabilization on Rte. 38 at Greasy Creek in Dallas County. Reason(s): The project was delayed due to coordination with outside agencies.
Dallas	64	8L1300H	2013	2014	Pavement improvements on various sections from Rte. 65 to Niangua River. Reason(s): The project was delayed due to reprioritization of projects.
Dallas	D	8L1300M	2013	2015	Pavement improvements on various sections from Rte. 65 to Rte. 73. Reason(s): The project was delayed due to reprioritization of projects.

County	Route	Job No.	2012-2016 STIP SFY	Current SFY or Award Date	Description of Improvement / Location
Greene	125	8S2426	2013	2014	Turn-lane improvements at Washington Avenue in Strafford. Reason(s): The project was delayed due to coordination with outside agencies.
0	13	8P2390	2014	2017	Signal improvements on Kansas Expressway at Sunset Street and Walnut Lawn Street in Springfield.
Greene	13	6F2390	2014	2017	Reason(s): The project was delayed due to reprioritization of projects.
Greene	13	8P2422	2014	Removed	Turn-lane improvements at the Kansas Expressway and James River Freeway interchange in Springfield.
					Reason(s): The project was removed due to the work being incorporated into another project. (8P3012)
Greene	160	8P2389	2014	2017	Signal improvements at Rte. AB and Miller Road in Willard.
					Reason(s): The project was delayed due to reprioritization of projects.
Greene	44	8P2293	2014	2016	Replace Route 65 southbound bridge over I-44 in Springfield.
					Reason(s): The project was delayed due to reprioritization of projects.

County	Route	Job No.	2012-2016 STIP SFY	Current SFY or Award Date	Description of Improvement / Location
Greene	60	8P2381	2013	2017	Signal improvements at Rte. 125. Reason(s): The project was delayed due to reprioritization of projects.
Greene	65	802397	2012	2017	Bridge improvements over Rte. 65 on Evans Road in Springfield. Reason(s): The project was delayed due to reprioritization of projects.
Greene	65	8P0850	2011 RW 2012 CN	2012	Cost share project with Springfield and Greene County for interchange improvements at Rte. 65 / Bus. 65 (Chestnut Expressway). Reason(s): The right of way was delayed from SFY 2011 to 2012 due to coordination with outside agencies.
Greene	65	8P0850B	2012	2013	Relocate Eastgate Avenue (east outer road) intersection east of Rte. 65. Reason(s): The project was delayed due to coordination with outside agencies.
Greene	65	8P2158	2013	2015	Bridge improvements on northbound bridge over Lake Springfield, 0.6 mile south of Rte. 60. Reason(s): The project was delayed due to reprioritization of projects.

County	Route	Job No.	2012-2016 STIP SFY	Current SFY or Award Date	Description of Improvement / Location
Greene	744	8P2236	2012	2013	Provide continuous sidewalk on both sides of Kearney Street from Kansas Expressway (Rte. 13) to Glenstone Avenue (Loop 44) in Springfield. Reason(s): The project was delayed due to bids being rejected by the MHTC.
Greene	744	8P2250	2012	2013	Pavement improvements from Rte. 13 (Kansas Expressway) to Bus. 44 (Glenstone Avenue) in Springfield. Reason(s): The project was delayed due to bids being rejected by the MHTC.
Greene	744	8S2449	2013	2014	Safety improvements on Kearney Street at Mustard Way and Mulroy Road in Springfield. Reason(s): The project was delayed due to coordination with outside agencies.
Greene	В	8S2396	2013	2015	Bridge improvements over I-44 west of Springfield. Reason(s): The project was delayed due to reprioritization of projects.
Greene	N	8S2407	2013	2015	Bridge improvements over I-44 at Rtes. N/T interchange west of Springfield. Reason(s): The project was delayed due to reprioritization of projects.

County	Route	Job No.	2012-2016 STIP SFY	Current SFY or Award Date	Description of Improvement / Location
Greene	00	8P2265	2013	2014	Pavement improvements on various sections from Rte. 744 (Mulroy Road) to the Webster County line. Reason(s): The project was delayed due to a right of way condemnation process.
Greene	Various	8P2280	2012	2013	Payment for pedestrian accommodations at transit stops on state highways in Springfield. Reason(s): The project was delayed due to reprioritization of projects.
					Reason(s). The project was delayed due to reprioritization of projects.
Hickory	254	8L1300P	2013	2015	Pavement improvements on various sections from Rte. 83 to Rte. 64.
					Reason(s): The project was delayed due to reprioritization of projects.
Hickory	64B	8L1300B	2013	2015	Pavement improvements on various sections from Rte. 64 to end of route.
					Reason(s): The project was delayed due to reprioritization of projects.
Hickory	J	8L1300U	2013	2015	Pavement improvements on various sections from Rte. 64 to end of route near Pittsburg.
					Reason(s): The project was delayed due to reprioritization of projects.

County	Route	Job No.	2012-2016 STIP SFY	Current SFY or Award Date	Description of Improvement / Location
Hickory	RA	8L1300C	2013	2015	Pavement improvements on various sections from Rte. 64 to end of route near Pittsburg. Reason(s): The project was delayed due to reprioritization of projects.
Jasper	66	7S0594C	2013	2014	Various improvements on disconnected sections from Duquesne Road to Rte. 249. Reason(s): The project was delayed due to a right of way condemnation process.
		704000	2011	2040	ADA improvements as discourses and continue of Dusiness 74 and Dto EE in the India makes are 204 000 from
Jasper	71	7P2193C	2011	2012	ADA improvements on disconnected sections of Business 71 and Rte. FF in the Joplin metro area. \$91,000 from District Enhancement Funds. Reason(s): The project was delayed to SFY 2012 due to coordination with outside agencies.
D.II		00000	0040	0044	Decement improvements on various postions of Covingfield Ave. from Droke Street to Dtc. 42 in Deliver
Polk	83	8S2283	2013	2014	Pavement improvements on various sections of Springfield Ave. from Drake Street to Rte. 13 in Bolivar. Reason(s): The project was delayed due to redesigns.
Stone	13	8P2249	2015	2016	Bridge improvements over Table Rock Lake. Reason(s): The project was delayed due to reprioritization of projects.
					Treason(s). The project was delayed due to reprioritization of projects.

County	Route	Job No.	2012-2016 STIP SFY	Current SFY or Award Date	Description of Improvement / Location
Taney	165	8S2442	2014	2013	Pavement improvements on various sections from Table Rock Dam to Rte. 65 and on Rte. 165 from Rte. 76 to Rte. 265 in Branson. Reason(s): The project was accelerated in order to let in combination with 8P0813D, 8L1300L, 8L1300O and 8S2442 for cost savings.
Taney	76	802373	2012	2014	Pedestrian improvements and ADA accommodations along various segments of 76 Country Boulevard/Main St. from Route 376 to 2nd Street in Branson. Reason(s): The project was delayed due to coordination with outside agencies.
Taney	76	8P2226	2014	2017	Bridge improvements over Bull Shoals Lake. Reason(s): The project was delayed due to reprioritization of projects.
Taney	76	8P2402	2012	2014	Drainage improvements at Lakeshore Drive in Hollister. Reason(s): The project was delayed due to a right of way condemnation process.
Various	Various	7P2224	2013	2015	Bridge improvements over Stockton Lake (Sac River). Reason(s): The project was delayed due to reprioritization of projects.

County	Route	Job No.	2012-2016 STIP SFY	Current SFY or Award Date	Description of Improvement / Location
Various	Various	7P2225	2014	2015	Bridge improvements at various locations in the rural Southwest District. Reason(s): The project was delayed due to reprioritization of projects.
Various	Various	7\$2210	2013	2014	Pavement improvements on various minor routes in the rural Southwest District.
vanous	valious	732210	2013	2014	Reason(s): The project was delayed due to reprioritization of projects.
Various	Various	7\$2231	2013	2015	Pavement improvements on various minor routes in the rural Southwest District.
					Reason(s): The project was delayed due to reprioritization of projects.
Various	Various	7\$2232	2014	2017	Pavement improvements on various minor routes in the rural Southwest District.
					Reason(s): The project was delayed due to reprioritization of projects.
Various	Various	8P2238	2013	2012 Was Awarded:	Job Order Contracting for guardrail and guard cable repair throughout rural Southwest District.
				2012	Reason(s): The project was accelerated for better coordination of projects.

County	Route	Job No.	2012-2016 STIP SFY	Current SFY or Award Date	Description of Improvement / Location
Various	Various	8P2241	2013	2012 Was Awarded: 2012	Job Order Contracting for guardrail repair in urban Southwest District. Reason(s): The project was accelerated for better coordination of projects.
Various	Various	8P2254	2012	Removed	Job Order Contracting for asphalt pavement repair on major routes in Benton, Henry, Hickory and St. Clair counties. Reason(s): The project was deleted due to excessive bids. Work will be accomplished by location-specific
Various	Various	8P2254B	2012	Removed	Job Order Contracting for asphalt pavement repair on major routes in Christian, Dallas, Greene, Polk, Stone, Taney and Webster counties. Reason(s): The project was added in SFY 2012 due to splitting projects and deleted due to excessive bids. Work will
Various	Various	8P2255	2012	Removed	Dn-call asphalt pavement improvements on major routes in urban District 8. Reason(s): The project was removed due to work being accomplished by location-specific maintenance project.
Various	Various	8P2256	2013	Removed	Job Order Contracting for asphalt pavement repair on major routes in Benton, Henry, Hickory and St. Clair counties.
					Reason(s): The project was removed due to work being accomplished by location-specific maintenance project.

County	Route	Job No.	2012-2016 STIP SFY	Current SFY or Award Date	Description of Improvement / Location
Various	Various	8P2257	2013	Removed	Job Order Contracting for asphalt pavement improvements on major routes in the urban Southwest District. Reason(s): The project was removed due to work being accomplished by location-specific maintenance project.
Various	Various	8P2258	2014	Removed	Job Order Contracting for asphalt pavement repair on major routes throughout the rural Southwest District.
					Reason(s): The project was removed due to work being accomplished by location-specific maintenance project.
Various	Various	8P2259	2014	Removed	Job Order Contracting for asphalt pavement improvements on major routes in the urban Southwest District.
					Reason(s): The project was removed due to work being accomplished by location-specific maintenance project.
Various	Various	8P2260	2015	Removed	Job Order Contracting for asphalt pavement repair on major routes throughout the rural Southwest District.
					Reason(s): The project was removed due to work being accomplished by location-specific maintenance project.
Various	Various	8P2261	2015	Removed	Job Order Contracting for asphalt pavement improvements on major routes in the urban Southwest District.
					Reason(s): The project was removed due to work being accomplished by location-specific maintenance project.

County	Route	Job No.	2012-2016 STIP SFY	Current SFY or Award Date	Description of Improvement / Location
Various	Various	8P2270	2014	2013	Pavement improvements on various sections from 0.8 mile south of Rte. 176 to Rtes. 160, 13 and 248 Jct. north of Reeds Spring. Reason(s): The project was accelerated for better coordination with other projects.
Various	Various	8P2291	2015	2016	Pavement improvements on various major routes in the rural Southwest District. Reason(s): The project was delayed due to reprioritization of projects.
Various	Various	8P2383	2013	2017	Safety improvements on various routes in the urban Southwest District. Reason(s): The project was delayed due to reprioritization of projects.
Various	Various	8P2386	2014	2017	Safety improvements on various routes in the rural Southwest District. Reason(s): The project was delayed due to reprioritization of projects.
Various	Various	8S2463	2013	2014	Pavement improvements on various minor routes in the rural Southwest District. Reason(s): The project was delayed due to reprioritization of projects.

County	Route	Job No.	2012-2016 STIP SFY	Current SFY or Award Date	Description of Improvement / Location
Webster	38	8S2457	2013	2016	Pavement improvements on various sections from Route CC to Route A in Marshfield. Reason(s): The project was delayed due to reprioritization of projects.
Webster	A	8S2220	2013	2016	Pavement improvements, pedestrian improvements and ADA accommodations on various sections on Rte. A and Rte. 38 in downtown Marshfield. Reason(s): The project was delayed due to reprioritization of projects.
Webster	DD	8S2459	2013	2016	Pavement improvements on various sections from Rte. 38 to Elm Street in Marshfield. Reason(s): The project was delayed due to reprioritization of projects.
Webster	00	8S2340	2013	2014	Pavement improvements on various sections from the Greene County line to Rte. B in Northview. Reason(s): The project was delayed due to a right of way condemnation process.
Bollinger	34	0P0922	2012	2013	Grading, paving, drainage and build bridge 0.6 mile west of Rte. ZZ at Glen Allen to 1 mile east of Rte. ZZ. Project involves bridge F0747R. Reason(s): The project was delayed due to bids being rejected by the MHTC.

County	Route	Job No.	2012-2016 STIP SFY	Current SFY or Award Date	Description of Improvement / Location
Bollinger	34	0P2210	2012	2013	Safety improvements at various locations from Rte. MM to Rte. 51. Reason(s): The project was delayed due to bids being rejected by the MHTC.
Cape Girardeau	55	010767A	2012	2013	Payment to Cape Girardeau for the construction of outer road system from East Main Street interchange to County Road 618, 2.4 miles north of the Rtes. 61 & 34 interchange. Reason(s): The project was delayed due to coordination with outside agencies.
Cape Girardeau	61	0P2278	2014	Removed	Geometric improvements and new signalized intersection from 0.1 mile west of Donna Drive to 0.1 mile east of Donna Drive. City of Jackson is providing \$630,000. Reason(s): The project was removed due to inability of the city of Jackson to provide funding.
Cape Girardeau	74	0P2277	2012	2013	Improve bicycle-pedestrian facilities on Shawnee Parkway from the Bill Emerson Memorial Bridge to west of Cape Girardeau, and on Rte. K from Silver Springs Rd. to Kingshighway. Reason(s): The project was delayed due to reprioritization of projects and coordination with outside agencies.
Douglas	14	8S2437	2012	2013	Payment to Ava for pedestrian improvements on Bus. 5/MO 14 in Ava. Reason(s): The project was delayed due to coordination with outside agencies.

County	Route	Job No.	2012-2016 STIP SFY	Current SFY or Award Date	Description of Improvement / Location
Madison	E	0S2165	2012	2013	Bridge improvements, grading and paving 7.5 miles west of Rte. 67. Project involves bridge T0071. Reason(s): The project was delayed due to reprioritization of projects. Right of way was delayed from SFY 2011 to
					SFY 2012.
Reynolds	21	9P2211	2014	Removed	Pavement and safety improvements from 0.5 mile north of County Road 348 to 0.2 mile south of County Road 600.
					Reason(s): The project was removed since it was no longer deemed a priority by the public and replaced with a higher priority project.
Scott	55	2l2164U	2012	Removed	Job Order Contracting for pavement repair (concrete only) from Rte. 60 in Scott County to the Arkansas State line and all of I-155.
					Reason(s): The project was deleted because an existing project was extended for a second year.
Scott	55	2l2164V	2012	Removed	Job Order Contracting for pavement repair (asphalt only) from Rte. 60 in Scott County to the Arkansas State line and all of I-155.
					Reason(s): The project was deleted because an existing project was extended for a second year.
Shannon	19	9P0438	2014	Removed	Bridge improvements over Sinking Creek 3 miles south of Rte. EE. Project involves bridge H0079.
					Reason(s): The project was removed due to requiring an Environmental Impact Statement.

County	Route	Job No.	2012-2016 STIP SFY	Current SFY or Award Date	Description of Improvement / Location
St. Francois	OR 67	0S0966	2012	2013	Construct east outer road for Rte. 67 from Parkway Drive to Rte. 8 in Desloge. Reason(s): The project was delayed due to coordination with outside agencies.
Ste. Genevieve	55	2l2164S	2012	Removed	Job Order Contracting for pavement improvements (concrete only) from Rte. 32 in Ste. Genevieve County to Rte. 60 in Scott County, and all of I-57 in Mississippi County. Reason(s): The project was deleted because an existing project was extended for a second year.
Ste. Genevieve	55	2l2164T	2012	Removed	Job Order Contracting for pavement improvements (asphalt only) from Rte. 32 in Ste. Genevieve County to Rte. 60 in Scott County, and all of I-57 in Mississippi County. Reason(s): The project was deleted because an existing project was extended for a second year.

Introduction

The information in this section is in accordance with the highlighted portion in the following section of the reporting statute. "(2) A detailed explanation of the methods or criteria employed to select construction projects, including a listing of any new or reprioritized projects not mentioned in a previous report, and an explanation as to how the new or reprioritized projects meet the selection methods or criteria;" Section 21.795.2(2), RSMo (A.L. 2009 H.B. 752)

This section lists projects identified and added to state fiscal year 2012 after the 2012-2016 Highway and Bridge Construction Schedule was approved. It also includes projects added in the 2013-2017 schedule approved by the Commission in July 2012.

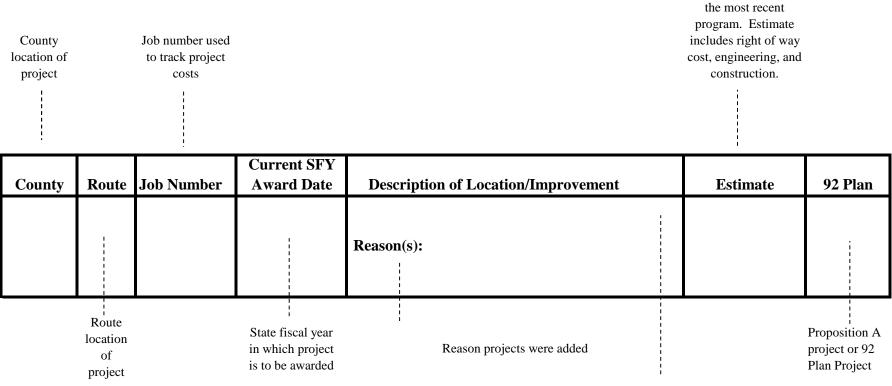
MoDOT does not fully program the five-year construction schedule, although funding is assigned to specific categories such as safety or major projects. This allows the department to effectively use its resources and react to evolving needs that cannot be predicted at the start of the five-year period.

The total number of projects added is 430, which is lower than last year's amount of 678. An explanation for the project changes is included with each project.

About 83 percent of the added projects are for taking care of the existing system.

RSMo 21.795.2(2)

Key



Details of project description, improvement and location of project

Project estimate from

RSMo 21.795.3(2)

				(2)	onars in Thous	arrao,
County	Route	Job Number	Current SFY Award Date	Description of Improvement / Location	Estimate	'92 Plan
Andrew	29	2l2165C	2013	Job Order Contracting for pavement repair from Rte. K in Andrew County to Rte. 92 in Platte County. Includes I-229 in Andrew and Buchanan counties. Reason(s): The project was added due to splitting projects. Split from project 2I2165.	\$270	No
Andrew	48	1S1051	2016	Replace bridge over the Platte River 0.6 miles east of Rte. D, near Whitesville. Involves bridge K0084. Reason(s): The project was added to replace the bridge.	\$2,394	No
Atchison	136	1P3001	2012	Repair damaged sections of roadway due to flooding from Rte. D to east of bridge over Drainage Ditch #3, near Phelps City. \$2,000,000 in Emergency Relief funds. Reason(s): The project was added to provide emergency repairs due to damage by flooding.	\$2,961	No
Atchison	136	1P3003	2012	Repair sections of roadway damaged due to flooding from 1 mile west of Rte. D to Rte. D. Reason(s): The project was added to provide emergency repairs due to damage by flooding.	\$3,960	No
Atchison	136	1P3021	2012	Road repair and resurfacing work due to flooding from near Missouri River bridge to G Avenue, near Phelps City. Reason(s): The project was added to provide emergency repairs and resurfacing due to damage by flooding.	\$1,037	No

RSMo 21.795.3(2)

			(1.00.0(2)	Donai's in Thous	,
Route	Job Number	Current SFY Award Date	Description of Improvement / Location	Estimate	'92 Plar
29	1 3014	2015	Replace bridge decks on bridges over Rock Creek 0.5 miles south of Rte. 111, near Rock Port. Involves bridge A2709. Reason(s): The project was added to improve the bridge condition.	\$1,782	No
29	2I2165B	2013	Job Order Contracting for pavement repair from the Iowa State line to Rte. K in Andrew County.	\$270	No
			Reason(s): The project was added due to splitting projects. Split from project 212165.		
В	1S0960	2014	Replace bridge deck over I-29, near Rock Port. Project involves bridge A2375.	\$700	No
			Reason(s): The project was added to improve the bridge condition.		
D	1\$3020	2012	Resurface roadways from damage due to flooding in Atchison County on Rte. D, Rte. E, and on Rte. U near the cities of Rock Port and Phelps City.	\$645	No
			Reason(s): The project was added to provide emergency repairs and resurfacing due to damage by flooding.		
N	1S0561	2015	Replace bridge over East Fork Tarkio Creek 3.4 miles south of Rte. 46 near Fairfax. Project involves bridge P0330.	\$803	Yes
			Reason(s): The project was added to replace the bridge.		
	29 29 B	29 113014 29 212165B B 1S0960 D 1S3020	Number Award Date 29 113014 2015 29 212165B 2013 B 1S0960 2014 D 1S3020 2012	Number Award Date Replace bridge decks on bridges over Rock Creek 0.5 miles south of Rte. 111, near Rock Port. Involves bridge A2709. Reason(s): The project was added to improve the bridge condition. 29 2l2165B 2013 Job Order Contracting for pavement repair from the Iowa State line to Rte. K in Andrew County. Reason(s): The project was added due to splitting projects. Split from project 212165. B 1S0960 2014 Replace bridge deck over I-29, near Rock Port. Project involves bridge A2375. Reason(s): The project was added to improve the bridge condition. D 1S3020 2012 Resurface roadways from damage due to flooding in Atchison County on Rte. D, Rte. E, and on Rte. U near the cities of Rock Port and Phelps City. Reason(s): The project was added to provide emergency repairs and resurfacing due to damage by flooding. N 1S0561 2015 Replace bridge over East Fork Tarkio Creek 3.4 miles south of Rte. 46 near Fairfax. Project involves bridge P0330. Reason(s):	Number Number Award Date 29 113014 2015 Replace bridge decks on bridges over Rock Creek 0.5 miles south of Rte. 111, near Rock Port. Involves bridge A2709. Reason(s): The project was added to improve the bridge condition. 29 212165B 2013 Job Order Contracting for pavement repair from the Iowa State line to Rte. K in Andrew County. Reason(s): The project was added due to splitting projects. Split from project 212165. B 1S0960 2014 Replace bridge deck over I-29, near Rock Port. Project involves bridge A2375. Reason(s): The project was added to improve the bridge condition. D 1S3020 2012 Resurface roadways from damage due to flooding in Atchison County on Rte. D, Rte. E, and on Rte. U near the cities of Rock Port and Phelps City. Reason(s): The project was added to provide emergency repairs and resurfacing due to damage by flooding. N 1S0561 2015 Replace bridge over East Fork Tarkio Creek 3.4 miles south of Rte. 46 near Fairfax. Project involves bridge \$803 Reason(s):

RSMo 21.795.3(2)

County	Route	Job Number	Current SFY Award Date	Description of Improvement / Location	Estimate	'92 Plan
Atchison	0	1S2165	2014	Replace bridge deck over Middle Fork Tarkio Creek, near Westboro. Project involves bridge A1863.	\$269	No
				Reason(s): The project was added to improve the bridge condition.		
Buchanan	169	1P2215	2014	Resurfacing and shoulder improvements from Rte. FF, in St. Joseph, to Clay County near Trimble.	\$3,689	No
				Reason(s): The project was added to improve the pavement.		
Buchanan	59	1P3000	2012	Repair damaged sections of roadway due to flooding from Rte. 45 to Winthrop. Emergency repair project.	\$1,259	No
				Reason(s): The project was added to provide emergency repairs due to damage by flooding.		
Buchanan	59	1P3002	2013	Reimbursement to KDOT to repair bridge deck on bridge over Missouri River at Atchison, Kansas. KDOT performed the repairs in 2011. Estimate represents MoDOT's share of costs, with reimbursement to KDOT in 2013. Project involves bridge K0697.	\$88	No
				Reason(s): Project was added to provide reimbursement for work on shared bridge.		
Chariton	139	2S2190	2014	Replace bridge over Stanley Lake 0.2 miles south of Sumner. Project involves bridge R0421.	\$2,710	No
				Reason(s): The project was added to replace the bridge.		

RSMo 21.795.3(2)

(Dollars in Thousands)						unus)
County	Route	Job Number	Current SFY Award Date	Description of Improvement / Location	Estimate	'92 Plan
Clinton	33	1L1300B	2013	Thin lift overlay from Rte. 116, in Lathrop, to Rte. PP near Holt. Reason(s): The project was added due to splitting projects. Split from project 1L1300.	\$462	No
Clinton	33	1P2219B	2014	Improvements to pedestrian ramps, crosswalks and sidewalks for ADA compliance along Rte. 33 within the city limits of Lathrop. Reason(s): The project was added due to splitting projects. Split from project 1P2219.	\$319	No
Daviess	35	110922	2014	Pavement improvements from Rte. 69 (north) to Clinton County line, near Cameron. Reason(s): The project was added to improve the pavement.	\$6,015	No
Daviess	35	2l2165E	2013	Job Order Contracting for pavement repair from Rte. 6 in Daviess County near Winston to Rte. 92 in Clay County near Kearney. Reason(s): The project was added due to splitting projects. Split from project 2l2165.	\$270	No
Daviess	CC	1\$2204	2014	Replace bridge deck over Marrowbone Creek near Hamilton. Project involves bridge R0423. Reason(s): The project was added to improve the bridge condition.	\$463	No

RSMo 21.795.3(2)

				(Do	mars in Thous	aiius
County	Route	Job Number	Current SFY Award Date	Description of Improvement / Location	Estimate	'92 Plan
Daviess	Р	1S2210	2014	Replace bridge deck over Little Muddy Creek, near Jameson. Project involves bridge A1925.	\$215	No
				Reason(s): The project was added to improve the bridge condition.		
Dekalb	36	1L1300C	2013	Thin lift overlay from Ensign Trace Road to Rte. 69 (Walnut Street) in Cameron.	\$64	No
				Reason(s): The project was added due to splitting projects. Split from project 1L1300.		
Harrison	Harrison 35 2l2165D	2013	Job Order Contracting for pavement repair from the Iowa State line to Rte. 6 in Daviess County near Winston.	\$270	No	
				Reason(s): The project was added due to splitting projects. Split from project 2I2165.		
Harrison	F	1S1052	2015	Replace bridge over Little Creek, 0.5 miles east of Rte. W, near Bethany. Involves bridge N0163.	\$1,300	No
				Reason(s): The project was added to replace the bridge.		
Harrison	N	1S3024	2013 Let By Others	Section 14 streambank protection at the bridge over Thompson River near Cainsville. Corps of Engineers to design, award and administer project. Costs represent MoDOT's share. Involves Bridge A1412. Payment to Corps in FY 2013.	\$330	No
				Reason(s): The project was added to allow payment for streambank stabilization and bridge protection.		

RSMo 21.795.3(2)

Route	Job Number	Current SFY Award Date	Description of Improvement / Location	Estimate	'92 Plar
Т	1L1205D	2012	Pavement treatment from Iowa State line to Rte. 136.	\$550	No
			Reason(s): The project was added to provide preventive maintenance and to extend life of the pavement.		
111	1S3019	2012	Grading to repair scour hole due to flooding from Rte. 118 west 0.5 mile, near Big Lake.	\$329	No
			Reason(s): The project was added to provide emergency repairs due to damage by flooding.		
111	1S3019B	2012	Roadway repair and resurfacing work due to flooding from Craig, south to Rte. 118 and from Rte. 159 south one mile.	\$1,800	No
			Reason(s): The project was added to provide emergency repairs and resurfacing due to damage by flooding.		
159	1S3004	2012	Repair damaged sections of roadway due to flooding 0.7 mile west of Rte. 111 N to 0.7 mile east of Rte. 111 N.	\$4,797	No
			Reason(s): The project was added to provide emergency repairs due to damage by flooding.		
29	113015	2015	Replace bridge decks on twin bridges 2.7 miles north of Oregon over Rte. 59. Involves bridges A1393.	\$1,443	No
			Reason(s): The project was added to improve the bridge condition.		
	T 111 159	Number T 1L1205D 111 1S3019 111 1S3019B 159 1S3004	Number Award Date T 1L1205D 2012 111 1S3019 2012 111 1S3019B 2012 159 1S3004 2012	Route Number Job Number Current SFY Award Date Description of Improvement / Location T 1L1205D 2012 Pavement treatment from lowa State line to Rte. 136. Reason(s): The project was added to provide preventive maintenance and to extend life of the pavement. 111 1S3019 2012 Grading to repair scour hole due to flooding from Rte. 118 west 0.5 mile, near Big Lake. Reason(s): The project was added to provide emergency repairs due to damage by flooding. 111 1S3019B 2012 Roadway repair and resurfacing work due to flooding from Craig, south to Rte. 118 and from Rte. 159 south one mile. Reason(s): The project was added to provide emergency repairs and resurfacing due to damage by flooding. 159 1S3004 2012 Repair damaged sections of roadway due to flooding 0.7 mile west of Rte. 111 N to 0.7 mile east of Rte. 111 N. Reason(s): The project was added to provide emergency repairs due to damage by flooding. 29 1I3015 2015 Replace bridge decks on twin bridges 2.7 miles north of Oregon over Rte. 59. Involves bridges A1393.	Route Job Number Current SFY Award Date Description of Improvement / Location Estimate T 1L1205D 2012 Pavement treatment from lowa State line to Rte. 136. \$550 The project was added to provide preventive maintenance and to extend life of the pavement. The project was added to provide preventive maintenance and to extend life of the pavement. \$329 111 1S3019 2012 Grading to repair scour hole due to flooding from Rte. 118 west 0.5 mile, near Big Lake. \$329 111 1S3019B 2012 Reason(s):

RSMo 21.795.3(2)

(Dollars III Thousands)						anus)
County	Route	Job Number	Current SFY Award Date	Description of Improvement / Location	Estimate	'92 Plan
Holt	Р	1\$3018	2012	Resurface sections of roadways due to flooding in Holt County on Rte. P (near Big Lake), Rte. 113 (near Mound City) and Rte. 159 (near Big Lake). Reason(s): The project was added to provide emergency repairs and resurfacing due to damage by flooding.	\$1,401	No
Linn	129	1L1300E	2013	Thin lift overlay from Rte. 11 to Rte. 36 near Bucklin. Reason(s): The project was added due to splitting projects. Split from project 1L1300.	\$789	No
Nodaway	71	1P2226	2015	Resurface roadway from Bus. 71 north intersection to south of Rte. V in Maryville. Reason(s): The project was added to improve the pavement.	\$3,571	No
Nodaway	С	1S0992	2014	Replace bridge deck over Mill Creek, 0.7 miles east of Rte. YY, near Elmo. Project involves bridge A1379. Reason(s): The project was added to improve the bridge condition.	\$415	No
Various	Various	1L1500	2015	Thin lift overlay on various routes in the Northwest District. Reason(s): The project was added to improve various pavements.	\$4,360	No

RSMo 21.795.3(2)

Route	Job Number	Current SFY Award Date	Description of Improvement / Location	Estimate	'92 Plan			
Various Various	1P3007	2014	Job Order Contracting for guard cable and guardrail repair on major routes in the Northwest District.	\$355	No			
			Reason(s): The project was added to provide guard cable and guardrail repair on various major routes.					
Various	1P3022	2013	Job Order Contracting for guard cable and guardrail repair on major routes in the Northwest District.	\$355	No			
			Reason(s): The project was added to provide guard cable and guardrail repair on various major routes.					
Various	1P3023	2015	Pavement improvements on various major routes in the Northwest District.	\$2,220	No			
			Reason(s): The project was added to improve various pavements.					
Various 1S3014	Various 1S301	Various	1S3014	1S3014 201	1S3014 2015 Bridge rehabilitation on various bridges throughout the Northwest District.	Bridge rehabilitation on various bridges throughout the Northwest District.	\$3,360	No
			Reason(s): The project was added to improve the condition of various bridges.					
Various	1S3025	2014	Section 14 streambank protection project with Corps of Engineers at a location within the Northwest District. Corps of Engineers to design and administer the project. Cost shown is MoDOT's share. Payment to Corps for design work in FY 2013 and 2014.	\$327	No			
		Let by Others	Reason(s): The project was added to allow payment for streambank stabilization and bridge protection.					
	Various Various Various	Various 1P3022 Various 1P3023 Various 1S3014	Number Award Date Various 1P3007 2014 Various 1P3022 2013 Various 1P3023 2015 Various 1S3014 2015	Number Award Date Various 1P3007 2014 Job Order Contracting for guard cable and guardrail repair on major routes in the Northwest District. Various 1P3022 2013 Job Order Contracting for guard cable and guardrail repair on various major routes. Various 1P3022 2013 Job Order Contracting for guard cable and guardrail repair on major routes in the Northwest District. Various 1P3023 2015 Pavement improvements on various major routes in the Northwest District. Various 1S3014 2015 Bridge rehabilitation on various bridges throughout the Northwest District. Various 1S3025 2014 Bridge rehabilitation on various bridges throughout the Northwest District. Various 1S3025 2014 Section 14 streambank protection project with Corps of Engineers at a location within the Northwest District. Corps of Engineers to design and administer the project. Cost shown is MoDOTs share. Payment to Corps for design work in FY 2013 and 2014. Reason(s):	Number Award Date Various 1P3007 2014 Job Order Contracting for guard cable and guardrail repair on major routes in the Northwest District. \$355 Various 1P3022 2013 Job Order Contracting for guard cable and guardrail repair on various major routes. \$355 Various 1P3022 2013 Job Order Contracting for guard cable and guardrail repair on major routes in the Northwest District. \$355 Various 1P3023 2015 Pavement improvements on various major routes in the Northwest District. \$2,220 Various 1S3014 2015 Bridge rehabilitation on various bridges throughout the Northwest District. \$3,360 Various 1S3025 2014 Section 14 streambank protection project with Corps of Engineers at a location within the Northwest District. Corps of Engineers to design and administer the project. Cost shown is MoDOT's share. Payment to Corps for design work in FY 2013 and 2014. \$327			

RSMo 21.795.3(2)

(Dollars in Thousand						
Route	Job Number	Current SFY Award Date	Description of Improvement / Location	Estimate	'92 Plar	
Various Various	1S3026	2015	Pavement improvements on various minor routes in the Northwest District.	\$2,220	No	
			Reason(s): The project was added to improve various pavements.			
Various	1S3027	2015	Improvements to pedestrian ramps, crosswalks, and sidewalks for ADA compliance in various communities in the Northwest District.	\$919	No	
			Reason(s): The project was added to improve pedestrian ramps, crosswalks, and sidewalks for ADA compliance.			
Various	9P2264D	2014	Improve guardrail on divided highway medians at various bridge locations within the Northwest District. Funded by Open Container Program Funds.	\$922	No	
			Reason(s): The project was added due to splitting projects. Split from project 9P2264.			
Various	9P2264K	2014	Signing and striping improvements at various intersections in the Northwest District. Funded by Open Container Program Funds.	\$82	No	
			Reason(s): The project was added due to splitting projects. Split from project 9P2264.			
С	1L1300D	2013	Thin lift overlay from Rte. 46, in Allendale, to Rte. 136 in Albany.	\$1,330	No	
			Reason(s): The project was added due to splitting projects. Split from project 1L1300.			
	Various Various Various	Various 1S3027 Various 1S3027 Various 9P2264D Various 9P2264K	Number Award Date Various 1S3026 2015 Various 1S3027 2015 Various 9P2264D 2014 Various 9P2264K 2014	Route Number Job Number Current SFY Award Date Description of Improvement / Location Various 1S3026 2015 Pavement improvements on various minor routes in the Northwest District. Various 1S3027 2015 Improvements to pedestrian ramps, crosswalks, and sidewalks for ADA compliance in various communities in the Northwest District. Reason(s): The project was added to improve pedestrian ramps, crosswalks, and sidewalks for ADA compliance. Various 9P2264D 2014 Improve guardrail on divided highway medians at various bridge locations within the Northwest District. Funded by Open Container Program Funds. Reason(s): The project was added due to splitting projects. Split from project 9P2264. Signing and striping improvements at various intersections in the Northwest District. Funded by Open Container Program Funds. Reason(s): The project was added due to splitting projects. Split from project 9P2264. Thin lift overlay from Rte. 46, in Allendale, to Rte. 136 in Albany. C 1L1300D 2013 Thin lift overlay from Rte. 46, in Allendale, to Rte. 136 in Albany.	Route Number Job Number Current SFY Award Date Description of Improvement / Location Estimate Various 1S3026 2015 Pavement improvements on various minor routes in the Northwest District. \$2,220 Various 1S3027 2015 Improvements to pedestrian ramps, crosswalks, and sidewalks for ADA compliance in various communities in the Northwest District. \$919 Various 9P2264D 2014 Improve guardrail on divided highway medians at various bridge locations within the Northwest District. \$922 Various 9P2264K 2014 Signing and striping improvements at various intersections in the Northwest District. Funded by Open Container Program Funds. \$82 Various 9P2264K 2014 Signing and striping improvements at various intersections in the Northwest District. Funded by Open Container Program Funds. \$82 C 1L1300D 2013 Thin lift overlay from Rte. 46, in Allendale, to Rte. 136 in Albany. \$1,330 Reason(s): Reason(s): \$1,330	

RSMo 21.795.3(2)

	2\$3003	2015	Pavement and shoulder improvements from Bus. Rte. 63 to Rte. 63 in Kirksville. Reason(s): The project was added to improve the pavement.	\$220	No
			e p.ejeet nae aaaea te mipioto die paromonii		
6 2L1300	2L1300D	2013	Pavement treatment from the Sullivan County line to the Chariton River near Novinger.	\$229	No
			Reason(s): The project was added due to splitting projects. Split from project 2L1300.		
63 2P2197	2P2197	2015	Pavement improvements from Rte. 6 west to Alternate Rte. 63 north intersection.	\$860	No
			Reason(s): The project was added to improve the pavement.		
63 2P2204	2P2204	2012	Drainage and sidewalk improvements in Kirksville. Cost share project with Kirksville.	\$753	No
			Reason(s): The project was added to implement a cost share/cost participation project.		
63 2P2204	2P2204Z	2013	Payback from the Cost Share program in SFY 2013 to Kirksville for the acceleration of 2P2204.	\$279	No
			Reason(s): The project was added to allow payback for an accelerated cost share project.		
6	3	3 2P2204	3 2P2204 2012	The project was added due to splitting projects. Split from project 2L1300. Pavement improvements from Rte. 6 west to Alternate Rte. 63 north intersection. Reason(s): The project was added to improve the pavement. Drainage and sidewalk improvements in Kirksville. Cost share project with Kirksville. Reason(s): The project was added to implement a cost share/cost participation project. Payback from the Cost Share program in SFY 2013 to Kirksville for the acceleration of 2P2204. Reason(s): Reason(s):	The project was added due to splitting projects. Split from project 2L1300. Pavement improvements from Rte. 6 west to Alternate Rte. 63 north intersection. Reason(s): The project was added to improve the pavement. Project was added to improve the pavement. Project with Kirksville. Reason(s): The project was added to implement a cost share project with Kirksville. Reason(s): The project was added to implement a cost share/cost participation project. Payback from the Cost Share program in SFY 2013 to Kirksville for the acceleration of 2P2204. Reason(s): Reason(s):

RSMo 21.795.3(2)

County	Route	Job Number	Current SFY Award Date	Description of Improvement / Location	Estimate	'92 Plan
Adair	Р	2S3002	2015	Pavement and shoulder improvements from Bus. Rte. 63 to Rte. 63 in Kirksville.	\$316	No
				Reason(s): The project was added to improve the pavement.		
Clark	136	3P2228H	2013	Pavement and shoulder improvements from 0.5 mile west of BNSF railroad near Medill to the Rte. 27 interchange at Wayland.	\$1,317	No
				Reason(s): The project was added due to splitting projects. Split from project 3P2228.		
Lincoln	47	3P2228G	2013	Pavement and shoulder improvements from Rte. 79 to 0.7 mile east of Rte. 61 near Troy. \$20,000 Open Container and \$923,000 Repeat Offender funds.	\$1,824	No
				Reason(s): The project was added due to splitting projects. Split from project 3P2228.		
Lincoln	79	2L1300C	2013	Pavement treatment from the Pike County line to Rte. 47 near Winfield.	\$390	No
				Reason(s): The project was added due to splitting projects. Split from project 2L1300.		
Lincoln	A	2L1205C	2012	Pavement treatment from Rte. DD in Lincoln County to I-70 near Pendleton in Warren County.	\$284	No
				Reason(s): The project was added to provide preventive maintenance and to extend life of the pavement.		

RSMo 21.795.3(2)

(Dollars III I							
County	Route	Job Number	Current SFY Award Date	Description of Improvement / Location	Estimate	'92 Plan	
Lincoln	Lincoln B	2L1205G	2012	Pavement treatment from Rte. 61 to Rte. 79 in Elsberry.	\$253	No	
			Reason(s): The project was added to provide preventive maintenance and to extend life of the pavement.				
Lincoln	E	3L1300E	2013	Thin lift overlay from Rte. UU in Silex to Rte. 61.	\$288	No	
				Reason(s): The project was added due to splitting projects. Split from project 3L1300.			
Lincoln	Н	3L1300F	2013	Thin lift overlay from Rte. E. south junction to Rte. 47 at Troy.	\$604	No	
				Reason(s): The project was added due to splitting projects. Split from project 3L1300.			
Lincoln	JJ	JJ 2L1205F	JJ 2L1205F	2L1205F 2012	Pavement treatment from Rte. W to Rte. 79 near Elsberry.	\$182	No
				Reason(s): The project was added to provide preventive maintenance and to extend life of the pavement.			
Lincoln	U	2S3001	2014	Pavement and shoulder improvements from Rte. J to 0.7 mile west of Rte. 61. \$1,000,000 transferred from the Operating Budget.	\$1,081	No	
				Reason(s): The project was added to improve the pavement.			

RSMo 21.795.3(2)

	(Dollars III Thousands						
County	Route	Job Number	Current SFY Award Date	Description of Improvement / Location	Estimate	'92 Plan	
Lincoln	Y	2L1300F	2013	Thin lift overlay from Rte. W to Rte. 79 near Foley. Reason(s): The project was added due to splitting projects. Split from project 2L1300.	\$413	No	
Macon	Adair St.	2L1200C	2012	Pavement improvements on old Rte. O in Bevier. Funded by operating budget transfer. Reason(s): The project was added to improve the pavement.	\$30	No	
Macon	С	2L1300E	2013	Pavement treatment from Macon Street in Bevier to the Randolph County line. Reason(s): The project was added due to splitting projects. Split from project 2L1300.	\$241	No	
Marion	24	2P3000	2013 Let By Others	Payment in SFY 2013 for deck sealing on Quincy Bayview Bridge. Cost represents Missouri's share. Illinois will award project in SFY 2012. Project involves bridge A4274. Reason(s): The project was added to provide payment to IDOT to improve the bridge condition.	\$52	No	
Marion	24	2P3001	2016 Let By Others	Payment to IDOT in SFY 2016 for preventive maintenance on Quincy Memorial Bridge. Cost represents Missouri's share. Project involves bridge L0099. Reason(s): The project was added to allow payback for a cost share/cost participation project.	\$252	No	

RSMo 21.795.3(2)

(Dollars II							
County	Route	Job Number	Current SFY Award Date	Description of Improvement / Location	Estimate	'92 Plan	
Marion	24	2P3002	2014 Let By Others	Payment to IDOT in SFY 2014 for bridge improvements on Quincy Bayview Bridge. Cost represents Missouri's share. Project involves bridge A4274. Reason(s): The project was added to allow payback for a cost share/cost participation project.	\$152	No	
Marion	24	2P3003	2016 Let By Others	Payment in SFY 2016 for deck sealing on Quincy Bayview Bridge. Cost represents Missouri's share. Project involves bridge A4274. Reason(s): The project was added to allow payback for a cost share/cost participation project.	\$52	No	
Marion	24	2P3004	2013	Intersection improvements at County Road 344 north of Palmyra. \$732,000 from Economic Development. Reason(s): The project was added to implement an economic development project.	\$820	No	
Marion	24	2P3012	2013	Pavement treatment on various lanes at Rtes. 24 and 61 interchange at Taylor. Reason(s): The project was added to improve the pavement.	\$225	No	
Marion	Z	3L1300H	2013	Thin lift overlay from Rte. C west junction in Marion County to Rte. 36 interchange at Monroe City in Ralls County. Reason(s): The project was added due to splitting projects. Split from project 3L1300.	\$374	No	

RSMo 21.795.3(2)

(D							
County	Route	Job Number	Current SFY Award Date	Description of Improvement / Location	Estimate	'92 Plan	
Montgomery	19	3P2198	2015	Grading, drainage, paving and bridge from 0.8 mile north of Rte. WW to 0.3 mile south of Rte. WW near New Florence. Involves a new bridge over Norfolk Southern railroad and existing bridge J0953. \$2,250,000 in Community Development Block Grant funds. Reason(s): The project was added to provide new bridge.	\$6,484	No	
Montgomery	70	312188	2015	Pavement improvements on westbound lanes from 1.1 miles east of Rte. F to the Callaway County line. Reason(s): The project was added to improve the pavement.	\$4,575	No	
Montgomery	70	312189	2015	Pavement improvements on eastbound lanes from 1.1 mile west of Rte. 161 to 2 miles east of Rte. F near Jonesburg. Reason(s): The project was added to improve the pavement.	\$5,156	No	
Montgomery	94	2L1205B	2012	Pavement treatment from Rte. 19 in Montgomery County to Rte. T, near Augusta, in St. Charles County (2 disconnected sections). Reason(s): The project was added to provide preventive maintenance and to extend life of the pavement.	\$727	No	
Pike	161	3L1300G	2013	Thin lift overlay from Rte. M in Pike County to Rte. 19 north junction in Montgomery City in Montgomery County. Reason(s): The project was added due to splitting projects. Split from project 3L1300.	\$968	No	

RSMo 21.795.3(2)

County	Route	Job Number	Current SFY Award Date	Description of Improvement / Location	Estimate	'92 Plan
Pike	Pike 54	2P3005	2012	Bridge repair on the Champ Clark Mississippi River bridge at Louisiana. Project involves bridge K0932.	\$228	No
				Reason(s): The project was added to repair damaged bridge.		
Pike	79	3P2200	2013	Replace bridge over Little Calumet Creek 2.3 miles north of Rte. N, near Clarksville. Project involves bridge K0315.	\$1,556	No
				Reason(s): The project was added to replace the bridge.		
Pike	Н	2L1205l	2012	Pavement treatment from Rte. W South junction to Rte. 79 in Annada.	\$89	No
				Reason(s): The project was added to provide preventive maintenance and to extend life of the pavement.		
Pike	Z	2L1205H	2012	Pavement treatment from Rte. 161 in Pike County to Rte. 61, near Whiteside, in Lincoln County.	\$369	No
				Reason(s): The project was added to provide preventive maintenance and to extend life of the pavement.		
Randolph	3	2P3010	2013	Pavement and shoulder improvements From Rte. 24 east junction to Rte. 129 in Roanoke. Funding from Operations Funds.	\$981	No
				Reason(s): The project was added to improve the pavement.		

RSMo 21.795.3(2)

	onars in Thousands)					
County	Route	Job Number	Current SFY Award Date	Description of Improvement / Location	Estimate	'92 Plan
Shelby	15	3P2210C	2013	Pavement and shoulder improvements from 0.2 mile south of Rte. 36 in Shelby County to Rte. 154 north junction in Monroe County at Paris. Reason(s): The project was added due to splitting projects. Split from project 3P2210.	\$1,409	No
Various	Various	2P3008	2016	Bridge improvements at various locations in the Northeast District. Reason(s): The project was added to improve the condition of various bridges.	\$2,260	No
Various	Various	2P3009	2013	On-call work zone enforcement at various locations in the Northeast District. Reason(s): The project was added to provide for safer work zones in the Northeast District.	\$25	No
Various	Various	2P3011	2015	Pavement improvements on various major routes in the Northeast District. Reason(s): The project was added to improve various pavements.	\$6,436	No
Various	Various	2S3006	2015	Pavement improvements on various major routes and/or regionally significant minor routes in the Northeast District. Reason(s): The project was added to improve various pavements.	\$5,357	No

RSMo 21.795.3(2)

(Dollars In Thousands)							
County	Route	Job Number	Current SFY Award Date	Description of Improvement / Location	Estimate	'92 Plan	
Various	Various	2\$3007	2015	Bridge improvements at various locations in the Northeast District. Reason(s): The project was added to replace bridges.	\$3,408	No	
Various	Various	3P2228B	2013	Job Order Contracting for pavement repair on various routes in Schuyler, Scotland, Clark, Adair, Knox and Lewis Counties. Reason(s): The project was added due to splitting projects. Split from project 3P2228.	\$130	No	
Various	Various	3P2228C	2013	Job Order Contracting for pavement repair on various routes in Macon, Shelby, Marion, Randolph, Monroe, Audrain and Ralls Counties. Reason(s): The project was added due to splitting projects. Split from project 3P2228.	\$195	No	
Various	Various	3P2228D	2013	Job Order Contracting for pavement repair on various routes in Schuyler, Scotland, Clark, Adair, Knox and Lewis Counties. Reason(s): The project was added due to splitting projects. Split from project 3P2228.	\$109	No	
Various	Various	3P2228E	2013	Job Order Contracting for pavement repair on various routes in Macon, Shelby, Marion, Randolph, Monroe, Audrain and Ralls Counties. Reason(s): The project was added due to splitting projects. Split from project 3P2228.	\$109	No	

RSMo 21.795.3(2)

(Di						
County	Route	Job Number	Current SFY Award Date	Description of Improvement / Location	Estimate	'92 Plan
Various	Various	3P2228F	2013	Job Order Contracting for pavement repair on various routes in Pike, Lincoln, Montgomery and Warren Counties. Reason(s): The project was added due to splitting projects. Split from project 3P2228.	\$109	No
Various	Various	9P2264E	2014	Improve guardrail on divided highway medians at various bridge locations within the Northeast District. Funded by Open Container Program Funds. Reason(s): The project was added due to splitting projects. Split from project 9P2264.	\$490	No
Various	Various	9P2264L	2014	Signing and striping improvements at various intersections in the Northeast District. Funding from Open Container funds. Reason(s): The project was added due to splitting projects. Split from project 9P2264.	\$150	No
Warren	47	3P2156	2014	Safety improvements from 1.4 miles south of Rte. CC to 0.7 mile north of Rte. N. Area is commonly known as Hopewell Hill. Reason(s): The project was added to address emerging safety needs.	\$2,383	No
Warren	47	3P2194	2014	Pavement and shoulder improvements from 0.1 mile south of Rtes. M and MM in Warrenton to Missouri River Bridge in Washington (two disconnected sections). Reason(s): The project was added to improve the pavement.	\$3,344	No

RSMo 21.795.3(2)

(Dollars III 17)							
County	Route	Job Number	Current SFY Award Date	Description of Improvement / Location	Estimate	'92 Plan	
Warren	70	3L1300B	2013	Thin lift overlay from Rte. 47 in Warrenton to the St. Charles county line.	\$547	No	
				Reason(s): The project was added due to splitting projects. Split from project 3L1300.			
Warren	70	3L1300C	2013	Thin lift overlay from 0.6 mile east of Rte. 47 in Warrenton to the St. Charles County line (two disconnected sections).	\$502	No	
				Reason(s): The project was added due to splitting projects. Split from project 3L1300.			
Warren	F	3L1300D	2013	Thin lift overlay from I-70 north outer road in Wright City to end of state maintenance in Innsbrook.	\$310	No	
				Reason(s): The project was added due to splitting projects. Split from project 3L1300.			
Warren	Н	2L1205D	2012	Pavement treatment from I-70 to Rte. M near Innsbrook.	\$92	No	
				Reason(s): The project was added to provide preventive maintenance and to extend life of the pavement.			
Warren	М	2L1300G	2013	Thin lift overlay from Rte. 47 in Warrenton to Rte. T.	\$692	No	
				Reason(s): The project was added due to splitting projects. Split from project 2L1300.			

RSMo 21.795.3(2)

				(D	onars in Thous	unus
County	Route	Job Number	Current SFY Award Date	Description of Improvement / Location	Estimate	'92 Plan
Warren	W	2L1205E	2012	Pavement treatment from Rte. A to Rte. 47 in Warrenton. Reason(s): The project was added to provide preventive maintenance and to extend life of the pavement.	\$227	No
Cass	71	4P1475	2014	Signal improvements, replace bridge, and capacity improvements at the Rte. 291 interchange. SFY 2015 Cost Share with the Highways 71/291 Partners in Progress TDD. MoDOT's maximum is \$5 million. TDD to provide design. Reason(s): The project was added to implement a cost share/cost participation project.	\$17,516	Yes
Cass	71	4P1475Z	2015	Payback from the Cost Share Program in SFY2015 to the Highway 71/291 Partners in Progress TDD for acceleration of 4P1475. Reason(s): The project was added to allow payback for a cost share/cost participation project.	\$3,700	Yes
Cass	Y	4S2391B	2012	Thin pavement treatments on various routes in Cass County. Reason(s): The project was added due to splitting projects. Split from project 4S2391.	\$1,448	No
Clay	10	4P3007	2015	Bridge improvements over the East Fork of the Fishing River and Marrietta Street in the city of Excelsior Springs. Involves bridges K0307 and K0363. Reason(s): The project was added to improve bridges.	\$5,629	No

RSMo 21.795.3(2)

(200						
County	Route	Job Number	Current SFY Award Date	Description of Improvement / Location	Estimate	'92 Plan
Clay	Clay 152	4S3002	2013	Intersection improvements, including sidewalk upgrades, at Church Road in Kansas City.	\$193	No
				Reason(s): The project was added to improve the intersection and provide sidewalk upgrades.		
Clay	169	4U1165	2012	Construction of a new interchange at NW 96th Street and connecting into city streets at North Oak and North Summit Streets within Kansas City. Project is fully funded with MARC STP-Urban and Kansas City funds.	\$13,070	Yes
				Reason(s): The project was added to provide interchange.		
Clay	169	4U1166	2012	Construction of a new interchange at NW 108th Street and city street connections to North Oak Street within Kansas City. Project is funded with MARC STP-Urban funds and Kansas City funds.	\$15,266	Yes
				Reason(s): The project was added to provide interchange.		
Clay	210	4I2370B	2012	Double box culvert repair and extention at the southeast corner of Route 210 and Searcy Creek Parkway.	\$513	No
				Reason(s): The project was added due to splitting projects. Split from project 4I2370.		
Clay	35	4I1690B	2012	Contract services for design of Flintlock Rd. connection over I-35 at Hughes Rd and Liberty Dr. to 76th Street in the city of Liberty.	\$195	No
				Reason(s): The project was added due to splitting projects. Split from project 4I1690.		
	1				1	

RSMo 21.795.3(2)

County	Route	Job Number	Current SFY Award Date	Description of Improvement / Location	Estimate	'92 Plan	
Clay	Clay 35	411773	2013	Interchange improvements at Rte. 291. MoDOT's maximum is \$5.55 million from the Cost Share Program. MARC STP funds in the amount of \$5.55 million maximum. City of Liberty and KC TIF Commission are responsible for 50% of project costs.	\$12,665	No	
				Reason(s): The project was added to implement a cost share/cost participation project.			
Clay	35	4l1773Z	2014	Payback from the Cost Share Program in SFY 2014 to the city of Liberty for the acceleration of 4I1773.	\$5,000	No	
				Reason(s): The project was added to allow payback for an accelerated cost share project.			
Clay	435	413007	2015	Pavement improvements from 108th Street to I-35 within the city of Kansas City.	\$6,466	No	
				Reason(s): The project was added to improve the pavement.			
Clay	435 413029	435 4	435 413029	2015	Pavement improvements from 108th Street to NW Cookingham Drive in the City of Kansas City.	\$7,633	No
				Reason(s): The project was added to provide preventive maintenance and to extend life of the pavement.			
Clay	Clay 69	4P3005	2015	Bridge improvements over the Fishing River. Involves bridge K0108.	\$2,647	No	
				Reason(s): The project was added to improve the bridge condition.			

RSMo 21.795.3(2)

(Doll						
County	Route	Job Number	Current SFY Award Date	Description of Improvement / Location	Estimate	'92 Plan
Clay	69	4S2392B	2013	Pavement repair and resurfacing on the northbound lanes at Heartland Drive and the northbound and southbound at Rte. 33. Reason(s): The project was added due to splitting projects. Split from project 4S2392.	\$165	No
Jackson	150	4O2397	2012	Construct a shared use path between Prospect Road and Thunderbird Road in Kansas City. \$469,000 from MARC Enhancement funds and \$169,000 from the city of Kansas City. Reason(s): The project was added to provide shared use path.	\$682	No
Jackson	150	4P2251B	2012	Construction of a new interchange at Thunderbird Road at Thunderbird Road in Kansas City. Cost Share project with the Kansas City Southern Railroad. Reason(s): The project was added to implement a cost share/cost participation project.	\$5,197	No
Jackson	150	4P2251Y	2013	Payback from the Cost Share program in SFY 2013 and SFY 2015 to KCS Railroad for the acceleration of 4P2251B. Reason(s): The project was added to allow payback for an accelerated cost share project.	\$2,741	No
Jackson	35	4 3014	2013	Bridge Asphalt Overlays on various routes in downtown Kansas City. Involves bridges A0298, A0806, A0246, A1129, A1128. Reason(s): The project was added to improve bridges.	\$1,114	No

RSMo 21.795.3(2)

	(Dollars III Thousa						
County	Route	Job Number	Current SFY Award Date	Description of Improvement / Location	Estimate	'92 Plan	
Jackson	35	413016	2013	Bridge improvements at 12th Street in downtown Kansas City. Involves bridge A1135. Reason(s):	\$2,666	No	
				The project was added to improve the bridge condition.			
Jackson 435	435	4 3001	2013	Construction of a separated trail crossing at Bannister Road in the city of Kansas City. \$500,000 in MARC TE funding. \$600,630 in funding from the Three Trails Community Improvement District. CID is providing project design. Reason(s):	\$1,373	No	
				The project was added to provide separated trail crossing.			
Jackson	470	4l3015	2013	Bridge improvements over Rte. 50/350 in the city of Lee's Summit. Project involves twin bridge A2444. Reason(s):	\$2,048	No	
				The project was added to improve the bridge condition.			
Jackson	70	411916	2014	Bridge improvements on I-70 at the Manchester Trafficway and replace bridge on Rte. 40 over the Blue River in Kansas City. Design/build project. Project involves bridges L0967 and J0526.	\$67,860	No	
				Reason(s): The project was added to improve bridges.			
Jackson 70	70	4 3012	2013	Preventive maintenance and repair on various bridges in the urban Kansas City District. Project involves bridges L0936, A1496, L0935 and A0248.	\$2,277	No	
				Reason(s): The project was added to improve bridges.			
	1	1					

RSMo 21.795.3(2)

	(Dollars III Thousan					
County	Route	Job Number	Current SFY Award Date	Description of Improvement / Location	Estimate	'92 Plan
Jackson	71	4P3004	2016	Bridge replacement on Main Street in the city of Grandview. Project involves bridge L0950.	\$3,194	No
				Reason(s): The project was added to improve the bridge condition.		
Jackson Grandvie Rd.	Grandview Rd.	4S3003	2013	Bridge improvements over Rte. W in Kansas City. Involves bridge A2353.	\$3,259	No
				Reason(s): The project was added to improve the bridge condition.		
Johnson 2	2	3S3001	2012	Pavement improvements from the Cass County line to the Henry County line.	\$1,394	No
				Reason(s): The project was added to improve the pavement.		
Lafayette	13	4P1103C	2012	Pave on-ramp from eastbound Rte. 224 to southbound Rte. 13 in Lexington, includes signing and striping modifications.	\$192	No
				Reason(s): The project was added to pave previously graded ramp.		
Platte 29	29	412018	2012 Let By Others	Payment to the Corps of Engineers for bridge improvements at the Platte River Bridge. Project involves bridge L0354 and the Platte River Emergency Streambank Stabilization Project. MoDOT share represents required right-of-way and a maximum payment of \$640,800.	\$829	No
				Reason(s): The project was added to allow payback for bridge improvements.		

RSMo 21.795.3(2)

(Dollars III Thousands)							
County	Route	Job Number	Current SFY Award Date	Description of Improvement / Location	Estimate	'92 Plan	
Platte	29	412168	2013	Pavement improvements from Rte. 273 to the Buchanan County Line. Reason(s): The project was added to provide preventive maintenance and to extend life of the pavement.	\$6,583	No	
Platte	29	412335	2013	Interchange improvements at Tiffany Springs Parkway in Kansas City. SFY 2015 Cost share with the Kansas City TIF Commission. MoDOT's maximum is \$4,727,356. TIF to provide design. Reason(s): The project was added to implement a cost share/cost participation project.	\$13,620	No	
Platte	29	4l2335Z	2015	Payback from the Cost Share Program in SFY 2015 to the TIF Commission of Kansas City for the acceleration of project 4l2335. Reason(s): The project was added to allow payback for an accelerated cost share project.	\$4,727	No	
Platte	92	4P3003	2012	Slope repair due to flood damage at the Platte River just south of Rte. 273 near the city of Tracy. Reason(s): The project was added to provide emergency repairs due to damage by flooding.	\$384	No	
Ray	13	3P3000	2014	Construct new sidewalks from Bus. 10 to south of Walton Way in the city of Richmond. \$294,000 Rural KC District Enhancement funds. Reason(s): The project was added to provide sidewalks.	\$438	No	

RSMo 21.795.3(2)

(Dollars III Thousan						
Route	Job Number	Current SFY Award Date	Description of Improvement / Location	Estimate	'92 Plan	
70	313003	2015	Pavement improvements from Rte. 65 to the Cooper County Line.	\$9,797	No	
			Reason(s): The project was added to improve the pavement.			
Various	2l2165F	2013	Job Order Contracting for asphalt repair at various interstate locations in the Kansas City urban District.	\$1,080	No	
			Reason(s): The project was added due to splitting projects. Split from project 2l2165.			
Various	2l2165G	2013	Job Order Contracting for preventive concrete pavement repair at various interstate locations in the Kansas City urban District.	\$1,080	No	
			Reason(s): The project was added due to splitting projects. Split from project 2l2165.			
Various	313004	2017	Job Order Contracting for guard cable and guardrail repair in the rural Kansas City District.	\$472	No	
			Reason(s): The project was added to provide guard cable and guardrail repair on various routes.			
Various	313005	2013	On-call work zone enforcement in the rural Kansas City District.	\$8	No	
			Reason(s): The project was added to provide for safer work zones in the rural Kansas City District.			
	70 Various Various	Number 70 3l3003 Various 2l2165F Various 2l2165G Various 3l3004	Number Award Date 70 3I3003 2015 Various 2I2165F 2013 Various 2I2165G 2013 Various 3I3004 2017	Route Number Job Number Current SFY Award Date Description of Improvement / Location 70 3I3003 2015 Pavement improvements from Rte. 65 to the Cooper County Line. Various 2I2165F 2013 Job Order Contracting for asphalt repair at various interstate locations in the Kansas City urban District. Various 2I2165G 2013 Job Order Contracting for preventive concrete pavement repair at various interstate locations in the Kansas City urban District. Various 2I2165G 2013 Job Order Contracting for preventive concrete pavement repair at various interstate locations in the Kansas City urban District. Reason(s):	Route Job Number Current SFY Award Date Description of Improvement / Location Estimate 70 3I3003 2015 Pavement improvements from Rte. 65 to the Cooper County Line. \$9,797 Various 2I2165F 2013 Job Order Contracting for asphalt repair at various interstate locations in the Kansas City urban District. \$1,080 Various 2I2165G 2013 Job Order Contracting for preventive concrete pavement repair at various interstate locations in the Kansas City urban District. \$1,080 Various 3I3004 2017 Job Order Contracting for preventive concrete pavement repair at various interstate locations in the Kansas City urban District. \$1,080 Various 3I3004 2017 Job Order Contracting for guard cable and guardrail repair in the rural Kansas City District. \$472 Reason(s): The project was added to provide guard cable and guardrail repair on various routes. \$8 Various 3I3005 2013 On-call work zone enforcement in the rural Kansas City District. \$8	

RSMo 21.795.3(2)

(Dollars in Thousands)							
County	Route	Job Number	Current SFY Award Date	Description of Improvement / Location	Estimate	'92 Plan	
Various	Various Various	313006	2014	On-call work zone enforcement in the rural Kansas City District.	\$8	No	
				Reason(s): The project was added to provide for safer work zones in the rural Kansas City District.			
Various	Various	413006	2014	On-call work zone enforcement in the urban Kansas City District.	\$194	No	
				Reason(s): The project was added to provide for safer work zones in the urban Kansas City District.			
Various	Various	413008	2015	On-call work zone enforcement in the rural Kansas City District.	\$8	No	
				Reason(s): The project was added to provide for safer work zones in the rural Kansas City District.			
Various	Various	Various 4I3009	4 3009 2013	On-call work zone enforcement in the urban Kansas City District.	\$194	No	
				Reason(s): The project was added to provide for safer work zones in the urban Kansas City District.			
Various	Various	413010	2017	Motorist Assist operations and staff in the urban Kansas City District. These funds will be transferred to the District Operations budget.	\$1,635	No	
				Reason(s): The project was added to improve traffic flow.			

RSMo 21.795.3(2)

	(Dollars III Thousa					
County	Route	Job Number	Current SFY Award Date	Description of Improvement / Location	Estimate	'92 Plar
Various	Various	4l3011	2017	Job Order Contracting for guard cable and guardrail repair at various locations in the urban Kansas City District.	\$1,995	No
				Reason(s): The project was added to provide guard cable and guardrail repair on various routes.		
Various Various	Various	4l3013	2015	On-call work zone enforcement in the urban Kansas City District.	\$194	No
				Reason(s): The project was added to provide for safer work zones in the urban Kansas City District.		
Various Vario	Various	413017	2014	Job order contract for repairs on various bridges in the urban Kansas City District.	\$2,153	No
				Reason(s): The project was added to improve the condition of various bridges.		
Various	Various	4l3019	2015	Job Order Contracting for repairs on various bridges at various locations in the urban Kansas City District.	\$2,154	No
				Reason(s): The project was added to improve the condition of various bridges.		
Various	Various	413020	2014	Repair slides on various routes at various locations in the urban Kansas City District.	\$840	No
				Reason(s): The project was added to repair slides at various locations.		

RSMo 21.795.3(2)

County	Route	Job Number	Current SFY Award Date	Description of Improvement / Location	Estimate	'92 Plan
		1.00	7			
Various	Various	4l3021	2015	Preventive maintenance and repair on various bridges in the urban Kansas City District.	\$2,173	No
				Reason(s): The project was added to improve the condition of various bridges.		
Various	Various	413027	2015	Operational and safety improvements at various interchanges in the urban Kansas City District.	\$10,980	No
				Reason(s): The project was added to provide operational and safety improvements.		
Various	Various	413028	2015	Bridge improvements at various locations in the Urban Kansas City District.	\$10,980	No
				Reason(s): The project was added to improve the condition of various bridges.		
Various	Various	4P2191B	2014	Preventive maintenance and repair on various bridges in the urban Kansas City District.	\$2,310	No
				Reason(s): The project was added due to splitting projects. Split from project 4P2191.		
Various	Various	4P2323B	2012	Pavement improvements on various routes in Platte and Cass County. \$62,346 transfer from Northwest District operating budget.	\$1,207	No
				Reason(s): The project was added due to splitting projects. Split from project 4P2323.		

RSMo 21.795.3(2)

1\(\text{ONIO 21.135.5(2)}\)							
County	Route	Job Number	Current SFY Award Date	Description of Improvement / Location	Estimate	'92 Plan	
Various	Various	4P3008	2015	Job Order Contracting for pavement repair on major routes at various locations in the urban Kansas City District. Reason(s): The project was added to improve various pavements.	\$381	No	
Various	Various	4Q1572F	2013	Operation Green Light integration with Kansas City Scout in Jackson, Cass, Clay and Platte Counties. Federal ITS Earmark ITS 0129(401) for \$326,000. Federal Fiber Credits for \$195,600. Reason(s): The project was added to improve traffic flow.	\$653	No	
Various	Various	4Q3000	2017	ITS operations, staffing and equipment for the KC Scout Intelligent Transportation System at the Traffic Management Center (TMC) in the urban Kansas City District. \$1.935 million will be transferred to MoDOT's operation budget. \$1.875 million funded by KDOT. Reason(s): The project was added to improve traffic flow.	\$4,275	No	
Various	Various	9P2264F	2014	Improve guardrail on divided highway medians at various bridge locations within the rural Kansas City District. Funded by Open Container Program Funds. Reason(s): The project was added due to splitting projects. Split from project 9P2264.	\$1,160	No	
Various	Various	9P2264I	2014	Improve guardrail on divided highway medians at various bridge locations within the Kansas City Urban District. Funded by Open Container Program Funds. Reason(s): The project was added due to splitting projects. Split from project 9P2264.	\$1,148	No	

RSMo 21.795.3(2)

	(Dollars III Thous						
County	Route	Job Number	Current SFY Award Date	Description of Improvement / Location	Estimate	'92 Plan	
Various	Various	9P2264M	2014	Signing and striping improvements at various intersections in the Kansas City Urban District. Funding from Open Container funds. Reason(s): The project was added due to splitting projects. Split from project 9P2264.	\$85	No	
Various	Various	9P2264N	2014	Signing and striping improvements at various intersections in the rural Kansas City District. Funding from Open Container funds. Reason(s): The project was added due to splitting projects. Split from project 9P2264.	\$65	No	
Boone	163	5\$3011	2014	Pavement improvements from Rte. 740 to Rte. K. Reason(s): The project was added to improve the pavement.	\$994	No	
Boone	63	5P0964	2013	Pavement improvements on northbound lanes from 0.5 mile north of Rte. 124 to Randolph County near Sturgeon. Reason(s): The project was added to improve the pavement.	\$2,441	No	
Boone	63	5P3008	2014	Pavement improvements from Rte. 54 to near Rte. WW in Columbia. Reason(s): The project was added to improve the pavement.	\$11,215	No	

RSMo 21.795.3(2)

	(\text{ONO } \text{Z 1.7 33.3(2)}						
County	Route	Job Number	Current SFY Award Date	Description of Improvement / Location	Estimate	'92 Plan	
Boone	70	512172	2015	Bridge improvements over West Blvd. in Columbia. Design/build project. Includes bridge L0845 over West Blvd. Reason(s): The project was added to improve the bridge condition.	\$4,853	No	
Boone	Bernadette Dr.	5S0842C	2013	Construct additional lanes and acquire R/W to reduce congestion and improve safety from I-70 Drive to Worley. Includes construction on Bernadette and Fairview on local system. Relates to Job No. 5S0842 & 5S0842B. \$1,000,000 from Cost Share for R/W along Rte. 740. Reason(s): The project was added to implement a cost share/cost participation project.	\$6,211	No	
Boone	E	5S2182	2015	Bridge improvements from 0.1 mile north of Perche Creek to 0.5 mile north of the Columbia city limits. Project involves bridges A0557 over Perche Creek and A0558 over Rocky Fork Creek. Reason(s): The project was added to improve bridges.	\$1,493	No	
Boone	00	5S2226	2015	Bridge improvements over Hinkson Creek 1.0 mile east of Hallsville. Project involves bridge N0842. Reason(s): The project was added to improve the bridge condition.	\$526	No	
Boone	UU	5\$2227	2015	Bridge improvements over Sugar Branch, 2.0 mile south of I-70. Project involves bridge N0984. Reason(s): The project was added to improve the bridge condition.	\$523	No	

RSMo 21.795.3(2)

				(E	Onars III Trious	
County	Route	Job Number	Current SFY Award Date	Description of Improvement / Location	Estimate	'92 Plan
Callaway	54	5P3011	2015	Pavement improvements on the eastbound lanes near Kingdom City from Bus. 54 North junction to east of County Road 147. Reason(s): The project was added to improve the pavement.	\$2,351	No
Callaway	54	5P3012	2015	Pavement improvements on the westbound lanes near Kingdom City from west of County Road 147 to north of Bus. 54. Reason(s): The project was added to improve the pavement.	\$2,135	No
Callaway	70	2l2165J	2013	Job Order Contracting for pavement repair from Rte. YY near Williamsburg to Rte. T at Foristell in St. Charles County. Reason(s): The project was added due to splitting projects. Split from project 2l2165.	\$547	No
Callaway	D	5L1205B	2012	Pavement improvements from I-70 to Rte. 94. Reason(s): The project was added to improve the pavement.	\$408	No
Callaway	К	5L1205C	2012	Pavement improvements from Rte. D to Montgomery County line. Reason(s): The project was added to improve the pavement.	\$119	No

RSMo 21.795.3(2)

		(10000 2111 0010(2)					
County	Route	Job Number	Current SFY Award Date	Description of Improvement / Location	Estimate	'92 Plan	
Camden	7	5P2211B	2014	Pavement improvement from Benton County to Route 5 near Sunrise Beach. Part of combination letting involving projects 5P2211 in Southwest District and 5P2211B. Reason(s): The project was added due to splitting projects. Split from project 5P2211.	\$2,131	No	
Camden	A	5\$2200	2015	Bridge improvements over Boer Creek, 3.5 miles west of Richland. Project involves bridge A2096. Reason(s): The project was added to improve the bridge condition.	\$370	No	
Cole	179	5P2237D	2014	Pavement improvements from near Missouri Boulevard to Rte. 54 in Jefferson City. Reason(s): The project was added due to splitting projects. Split from project 5P2237.	\$1,465	No	
Cole	50	5P3007	2015	Pavement improvements eastbound from east of Truman Boulevard to west of Liberty Road in Jefferson City, two disconnected sections, and westbound from Moreau River to west of Eastland Drive. Reason(s): The project was added to improve the pavement.	\$2,290	No	
Cole	50	5P3014	2015	Pavement improvements from west of Dix Road to east of Clark Avenue in Jefferson City. Reason(s): The project was added to improve the pavement.	\$1,324	No	

RSMo 21.795.3(2)

	(Dollars III Thous						
County	Route	Job Number	Current SFY Award Date	Description of Improvement / Location	Estimate	'92 Plan	
Cole	50	5S3005	2015	Pavement improvements from Stoneridge Parkway to near Rte. 50 in Jefferson City.	\$1,522	No	
				Reason(s): The project was added to improve the pavement.			
Cole	54	5P2237C	2014	Pavement improvements on the westbound lanes from 0.4 mile west of Rte. 17 near Eugene to the bridge over Old Tuscumbia Road near Eldon.	\$2,458	No	
			Reason(s): The project was added due to splitting projects. Split from project 5P2237.				
Cole	54	9P2263B	2013	Safety improvements at various median crossovers from Rte. 17 near Eugene to Buffalo Road near Jefferson City. Funded by Open Container Program Funds - \$1,000,000.	\$1,149	No	
				Reason(s): The project was added due to splitting projects. Split from project 9P2263.			
Cole	Dix Rd.	5P3015	2015	Bridge improvements at Dix Road and Clark Avenue Bridges over Rte. 50 in Jefferson City.	\$1,491	No	
				Reason(s): The project was added to improve the bridge condition.			
Cole	Cole M 5	5L1701C	2013	Pavement improvements from Route B in Wardsville to Route 50 near Taos.	\$408	No	
				Reason(s): The project was added due to splitting projects. Split from project 5L1701.			

RSMo 21.795.3(2)

				1\\0\\\0\\2\\1\\0\\1\\0\\1\\0\\1\\0\\1\\0\\1\\0\\1\\0\\1\\0\\1\\0\\1\\0\\1\\0\\1\\0\\1\\0\\1\\0\\1\\0\\1\\0\\1\\0\\1\\0\\1\\0\\0	(Donars in Thous	unus
County	Route	Job Number	Current SFY Award Date	Description of Improvement / Location	Estimate	'92 Plan
Cooper	70	2I2165H	2013	Job Order Contracting for pavement repair from Rte. F near Oak Grove in Jackson County to Rte. K in Cooper County near Blackwater. Reason(s): The project was added due to splitting projects. Split from project 2l2165.	\$269	No
Cooper	70	2 2165	2013	Job Order Contracting for pavement repair from Rte. K near Balckwater to Rte. YY near Williamsburg in Callaway County. Reason(s): The project was added due to splitting projects. Split from project 2l2165.	\$269	No
Cooper	70	513005	2015	Pavement improvements in the EB and WB lanes east of Boonville from Rte. 87 to Boone County. Reason(s): The project was added to improve the pavement.	\$1,783	No
Cooper	00	5\$3010	2013	Repair damaged bridge over Chouteau Creek 0.91 mile east of Route M. Project involves bridge G0365. Reason(s): The project was added to repair damaged bridge.	\$292	No
Crawford	19	5L1301	2013	Pavement and shoulder improvements from Cherryville to Salem. Reason(s): The project was added to improve the pavement.	\$3,181	No

RSMo 21.795.3(2)

	(Donars in Thousands)					
County	Route	Job Number	Current SFY Award Date	Description of Improvement / Location	Estimate	'92 Plan
Dent	32	5L1300B	2013	Pavement improvements from east of Salem to Rte. 72.	\$637	No
				Reason(s): The project was added due to splitting projects. Split from project 5L1300.		
Dent	32	5P3013	2013	Shoulder improvements from east of Salem to Rte. 72. Funded by Open Container Program Funds.	\$928	No
				Reason(s): The project was added to improve the pavement.		
Gasconade	В	5L1205G	2012	Pavement improvements from Rte. 28 to Phelps County.	\$221	No
				Reason(s): The project was added to improve the pavement.		
Gasconade	Р	5L1205I	2012	Pavement improvements from Rte. 50 to Rte. 28.	\$296	No
				Reason(s): The project was added to improve the pavement.		
Gasconade	V	5L1205H	2012	Pavement improvements from Rte. 19 to Rte. T.	\$116	No
				Reason(s): The project was added to improve the pavement.		

RSMo 21.795.3(2)

	(Dollars III Thou						
County	Route	Job Number	Current SFY Award Date	Description of Improvement / Location	Estimate	'92 Plan	
Gasconade	Y	5L1205F	2012	Pavement improvements from Rte. A to Rte. 28.	\$208	No	
				Reason(s): The project was added to improve the pavement.			
Howard 3	3	5L1300D	2013	Pavement and shoulder improvements near city of Howard from Randolph County to Rte. 240.	\$1,434	No	
				Reason(s): The project was added due to splitting projects. Split from project 5L1300.			
Howard	А	2S2206	2015	Bridge improvements over Moniteau Creek 0.1 mile north of Rte. CC near Fayette. Project involves bridge X0469.	\$740	No	
				Reason(s): The project was added to improve the bridge condition.			
Laclede	5	5P2237B	2014	Pavement improvements from south of Rte. 64 to 0.6 mile south of I-44 in Lebanon.	\$1,503	No	
				Reason(s): The project was added due to splitting projects. Split from project 5P2237.			
Maries	С	5L1205E	2012	Pavement improvements from Rte. 28 to Rte. B.	\$148	No	
				Reason(s): The project was added to improve the pavement.			

RSMo 21.795.3(2)

	(D						
County	Route	Job Number	Current SFY Award Date	Description of Improvement / Location	Estimate	'92 Plan	
Maries	Maries H	5L1205D	2012	Pavement improvements from Rte. C to Rte. 68.	\$235	No	
				Reason(s): The project was added to improve the pavement.			
Miller	17	5L1701E	2013	Pavement and shoulder improvements from Iberia to Waynesville.	\$3,115	No	
				Reason(s): The project was added due to splitting projects. Split from project 5L1701.			
Miller	42	5L1300F	2013	Shoulder improvements from Osage Beach to Iberia. \$1,000,000 transfer from Central District operating budget.	\$2,102	No	
				Reason(s): The project was added due to splitting projects. Split from project 5L1300.			
Moniteau	Old Rte. 50	5S2216	2012	Grade crossing improvements at Rte. PP and the Union Pacific railway crossing in McGirk. Fully funded by MoDOT Railroad Section.	\$96	No	
				Reason(s): The project was added to improve the intersection.			
Morgan	5	5P2160	2013	Pavement improvements from the Rte. 52 west junction in Versailles to 0.2 mile south of Rte. TT north junction.	\$1,404	No	
				Reason(s): The project was added to improve the pavement.			

RSMo 21.795.3(2)

	NOMO 21.7 33.3(2)						
County	Route	Job Number	Current SFY Award Date	Description of Improvement / Location	Estimate	'92 Plan	
Morgan	W	5L1300E	2013	Shoulder improvements from Rte. Y to Bus. 54 in city of Lakeview in Miller County.	\$636	No	
				Reason(s): The project was added due to splitting projects. Split from project 5L1300.			
Osage	133	5P2167B	2013	Roadway improvements from Rte. B to Rte. 52. To be let in combination with 5P2167.	\$137	No	
				Reason(s): The project was added due to splitting projects. Split from project 5P2167.			
Osage	50	5P3005	2015	Pavement improvements in Linn from 0.2 mile east of Rte. 100 to 0.3 mile east of Rte. 89.	\$697	No	
				Reason(s): The project was added to improve the pavement.			
Osage	E	5L1701D	2013	Pavement improvements near Rich Fountain from Rte. 63 to Rte. 89.	\$335	No	
				Reason(s): The project was added due to splitting projects. Split from project 5L1701.			
Osage	Y	5\$3001	2015	Bridge improvements over Third Creek 4.0 miles north of Belle. Project involves bridge R0259.	\$337	No	
				Reason(s): The project was added to improve the bridge condition.			

RSMo 21.795.3(2)

				(Donars III Thous	
Route	Job Number	Current SFY Award Date	Description of Improvement / Location	Estimate	'92 Plan
44	2l2165R	2013	Job Order Contracting for pavement repair from Rte. 63 in Phelps County to Rte. 30 in Franklin County.	\$220	No
			Reason(s): The project was added due to splitting projects. Split from project 2l2165.		
44	2l2165Q	2013	Job Order Contracting for pavement repair from Laclede County to Rte. 63 in Phelps County.	\$220	No
			Reason(s): The project was added due to splitting projects. Split from project 2l2165.		
7	5L1701B	2013	Pavement and shoulder improvements from Richland to I-44.	\$1,134	No
			Reason(s): The project was added due to splitting projects. Split from project 5L1701.		
Υ	9\$0588	2015	Pavement improvements near St. Robert from the end of state maintenance to I-44.	\$856	No
			Reason(s): The project was added to improve the pavement.		
Various	5L1700	2017	Pavement improvements on various minor routes in the Central District.	\$8,070	No
			Reason(s): The project was added to improve various pavements.		
	44 7 Y	Number 44 2l2165R 44 2l2165Q 7 5L1701B Y 9S0588	Number Award Date 44 2l2165R 2013 44 2l2165Q 2013 7 5L1701B 2013 Y 9S0588 2015	Route Number Job Number Current SFY Award Date Description of Improvement / Location 44 2I2165R 2013 Job Order Contracting for pavement repair from Rte. 63 in Phelps County to Rte. 30 in Franklin County. 44 2I2165Q 2013 Job Order Contracting for pavement repair from Laclede County to Rte. 63 in Phelps County. Reason(s): The project was added due to splitting projects. Split from project 2I2165. 7 5L1701B 2013 Pavement and shoulder improvements from Richland to I-44. Reason(s): The project was added due to splitting projects. Split from project 5L1701. Yeason(s): The project was added due to splitting projects. Split from the end of state maintenance to I-44. Various 5L1700 2017 Pavement improvements near St. Robert from the end of state maintenance to I-44. Various 5L1700 2017 Pavement improvements on various minor routes in the Central District.	Route Job Number Current SFY Award Date Description of Improvement / Location Estimate 44 2l2165R 2013 Job Order Contracting for pavement repair from Rte. 63 in Phelps County to Rte. 30 in Franklin County. \$220 44 2l2165Q 2013 Job Order Contracting for pavement repair from Laclede County to Rte. 63 in Phelps County. \$220 Reason(s): The project was added due to splitting projects. Split from project 2l2165. \$220 7 5L1701B 2013 Pavement and shoulder improvements from Richland to I-44. \$1,134 Reason(s): The project was added due to splitting projects. Split from project 5L1701. \$1,134 \$856 Y 9S0588 2015 Pavement improvements near St. Robert from the end of state maintenance to I-44. \$856 Reason(s): The project was added to improve the pavement. \$8,070

RSMo 21.795.3(2)

				1.0 MO 21.7 33.3(2)	(Dollars III Thous	sarius)
County	Route	Job Number	Current SFY Award Date	Description of Improvement / Location	Estimate	'92 Plan
Various	Various	5P3000	2012	Job Order Contracting for guard cable and guardrail repair in the northern portion of the Central District.	\$555	No
				Reason(s): The project was added to provide guard cable and guardrail repair on various routes.		
Various	Various	5P3001	2013	On-call work zone enforcement at various locations in the Central District.	\$21	No
				Reason(s): The project was added to provide for safer work zones in the Central District.		
Various	Various	5P3002	2014	Job Order Contracting for guard cable and guardrail repair in the northern portion of the Central District.	\$556	No
				Reason(s): The project was added to provide guard cable and guardrail repair on various routes.		
Various	Various	5P3003	2015	Job Order Contracting for guard cable and guardrail repair in the northern portion of the Central District.	\$549	No
				Reason(s): The project was added to provide guard cable and guardrail repair on various routes.		
Various	Various	5P3004	2015	Job Order Contracting for guard cable and guardrail repair in the southern portion of the Central District.	\$549	No
				Reason(s): The project was added to provide guard cable and guardrail repair on various routes.		
		1				

RSMo 21.795.3(2)

			NOMO 21.733.3(2)	(Dollars III Thous	
Route	Job Number	Current SFY Award Date	Description of Improvement / Location	Estimate	'92 Plar
Various	5P3010	2015	Pavement improvements on various major routes in the Central District.	\$10,100	No
			Reason(s): The project was added to improve various pavements.		
Various	5\$3006	2014	Pavement improvements on various minor routes in the Central District.	\$5,007	No
			Reason(s): The project was added to improve various pavements.		
Various	5S3007	2015	Pavement improvements on various minor routes in the Central District.	\$5,008	No
			Reason(s): The project was added to improve various pavements.		
Various	5S3008	2015	ADA facilities improvements at various locations in the Central District.	\$1,600	No
			Reason(s): The project was added to provide ADA improvements.		
Various	5S3009	2015	Preventive maintenance improvements on various minor routes in the Central District.	\$2,504	No
			Reason(s): The project was added to provide preventive maintenance and to extend life of various pavements.		
	Various Various Various	Various 5S3006 Various 5S3007 Various 5S3008	Number Award Date Various 5P3010 2015 Various 5S3006 2014 Various 5S3007 2015 Various 5S3008 2015	Route Number Job Number Current SFY Award Date Description of Improvement / Location Various 5P3010 2015 Pavement improvements on various major routes in the Central District. Various 5S3006 2014 Pavement improvements on various minor routes in the Central District. Various 5S3007 2015 Pavement improvements on various pavements. Various 5S3007 2015 Pavement improvements on various minor routes in the Central District. Various 5S3008 2015 ADA facilities improvements at various locations in the Central District. Various 5S3009 2015 ADA facilities improvements at various locations in the Central District. Various 5S3009 2015 Preventive maintenance improvements on various minor routes in the Central District.	Route Number Job Number Current SFY Award Date Description of Improvement / Location Estimate Various 5P3010 2015 Pavement improvements on various major routes in the Central District. \$10,100 Various 5S3006 2014 Pavement improvements on various minor routes in the Central District. \$5,007 Various 5S3007 2015 Pavement improvements on various minor routes in the Central District. \$5,008 Various 5S3008 2015 Pavement improvements on various minor routes in the Central District. \$5,008 Various 5S3008 2015 ADA facilities improvements at various locations in the Central District. \$1,600 Various 5S3009 2015 Preventive maintenance improvements on various minor routes in the Central District. \$2,504 Reason(s): Reason(s): \$2,504

RSMo 21.795.3(2)

				(De	mars in Thous	unus
County	Route	Job Number	Current SFY Award Date	Description of Improvement / Location	Estimate	'92 Plan
Various	Various	9P2264B	2014	Improve guardrail on divided highway medians at various bridge locations within the Central District. Funded by Open Container program. Reason(s): The project was added due to splitting projects. Split from project 9P2264.	\$751	No
Various	Various	9P2264O	2014	Signing and striping improvements at various intersections in the Central District. Funded by Open Container program. Reason(s): The project was added due to splitting projects. Split from project 9P2264.	\$192	No
Washington	32	5L1205K	2012	Pavement improvements from Rte. 21 to 0.8 miles east of the St. Francois County line. Reason(s): The project was added to improve the pavement.	\$194	No
Washington	С	5L1205J	2012	Pavement improvements from Rte. Y to Rte. DD. Reason(s): The project was added to improve the pavement.	\$317	No
Franklin	100	6S2227	2015	Intersection improvements at Rte. MM in Gray Summit. Reason(s): The project was added to improve the intersection.	\$470	No

RSMo 21.795.3(2)

				(1)	Donars III Tribus	arrao,
County	Route	Job Number	Current SFY Award Date	Description of Improvement / Location	Estimate	'92 Plan
Franklin	47	6P2321	2017	Replace bridge over the Missouri River from Rte. 94 to Fifth Street in Washington. \$800,000 enhancements from the City of Washington, Franklin County and Warren County. Project involves bridge K0969. Reason(s): The project was added to replace the bridge.	\$55,629	No
Franklin	47	6P2348	2015	Bridge improvements over Flat Creek. Project involves bridge A0499. Reason(s): The project was added to improve the bridge condition.	\$4,381	No
Franklin	А	6S2194	2014	Pavement, shoulder and curve improvements from Rte. 100 to Rte. 47. Curve and shoulder improvements funded with Open Container funds. Reason(s): The project was added due to splitting projects. Split from project 6P2369.	\$3,979	No
Franklin	AJ	6S2378	2016	Bridge improvements at St. John's Creek. Project involves bridge N0854. Reason(s): The project was added to improve the bridge condition.	\$568	No
Franklin	AT	6S2205	2015	Pavement improvements from Rte. 50 to Rte. 100. Project involves bridges A2860, H0205, A4487, and A4486. Reason(s): The project was added to improve the pavement and replace guardrail.	\$1,999	No

RSMo 21.795.3(2)

County	Route	Job Number	Current SFY Award Date	Description of Improvement / Location	Estimate	'92 Plan
Franklin	Т	6S2228	2015	Safety improvements at various locations on Rte. T, Rte. V and Rte. MM.	\$566	No
				Reason(s): The project was added to address emerging safety needs.		
Franklin	Various	613006	2012	On-call guardrail repair on various routes and at various locations throughout Franklin and Jefferson Counties.	\$372	No
				Reason(s): The project was added to provide timely repairs as needed for on-call projects.		
Franklin	YY	6S2320	2016	Bridge improvements over St. John's Creek and Whiskey Creek. Project involves bridges N0141 and N0142.	\$2,017	No
				Reason(s): The project was added to improve bridges.		
Jefferson	21	6P3004	2015	Pavement improvements from Rte. B to Rte. H.	\$1,286	No
				Reason(s): The project was added to improve the pavement.		
Jefferson	55	6l1010J	2015	Add a lane to northbound I-55 from the northbound on-ramp at Rte. Z to .8 mile north of Rte. Z. Project involves bridge A1036.	\$2,749	Yes
				Reason(s): The project was added to improve capacity.		

RSMo 21.795.3(2)

				(Do	mars in Thous	unuo,
County	Route	Job Number	Current SFY Award Date	Description of Improvement / Location	Estimate	'92 Plan
Jefferson	61	6S2093	2015	Bridge improvements over Glaize Creek south of Rte. M. Project involves bridge G0499.	\$993	No
				Reason(s): The project was added to improve the bridge condition.		
Jefferson 67	67	6P1862	2015	Pavement improvements Rte. 67 from Rte. A to Rte. JJ and Rte. 61 from the Rte. 61/67 split to Airport Road.	\$6,430	No
				Reason(s): The project was added due to splitting projects. Split from project 6P2369.		
Jefferson	С	6S3003	2015	Bridge improvements over Dry Creek. Project involves bridge R0465.	\$714	No
				Reason(s): The project was added to improve the bridge condition.		
Jefferson	FF	6S3011	2014	Pavement, shoulders and curve improvements from Rte. 109 to Rte. F. Curve improvements funds with Open Container funds.	\$1,420	No
				Reason(s): The project was added to address emerging safety needs.		
Jefferson	Н	6S3004	2015	Bridge improvements over Big River. Project involves bridge A1031.	\$1,463	No
				Reason(s): The project was added to improve the bridge condition.		

RSMo 21.795.3(2)

County	Route	Job	Current SFY	Description of Improvement / Location	Estimate	'92 Plan
		Number	Award Date			
Jefferson	NN	6S3005	2015	Bridge improvements over Dutch Creek. Project involves bridge N0612.	\$722	No
				Reason(s): The project was added to improve the bridge condition.		
Jefferson	Z	3S2009L	2015	Pavement, shoulder and curve improvements from Rte. 61/67 to Rte. A. Curve improvements funded from Open Container funds.	\$2,670	No
				Reason(s): The project was added due to splitting projects. Split from project 3S2009.		
St. Charles	364	6U1028	2013	Page Avenue extension from Mid Rivers Mall Drive to I-64 (Rte. 40/61). Design/Build project. Cost Share \$20 million, St. Charles County \$25 million, St. Louis District \$30 million and EW Gateway STP funds \$25 million.	\$105,341	No
				Reason(s): The project was added to implement a cost share/cost participation project.		
St. Charles	370	6P3006	2015	Lighting improvements at Truman Road interchange.	\$178	No
				Reason(s): The project was added to address emerging safety needs.		
St. Charles	67	6P3012	2014	Payment to IDOT for bridge improvements on the Clark Bridge. Project involves bridge A4278. Project will be let by IDOT.	\$150	No
			Let By Others	Reason(s): The project was added to provide payment to IDOT for preventative bridge maintenance and to extend the life of the bridge.		

RSMo 21.795.3(2)

				(De	onars in Trious	anusj
County	Route	Job Number	Current SFY Award Date	Description of Improvement / Location	Estimate	'92 Plan
St. Charles	70	612326	2015	Bridge improvements at Fairgrounds Road. Project involves bridge A-3440. Reason(s): The project was added to improve the bridge condition.	\$1,533	No
St. Charles	94	3S2009K	2015	Shoulder and curve improvements from Burlington Northern Railroad to Rte. H/J interchange. Curve improvements funded with Open Container funds. Reason(s): The project was added due to splitting projects. Split from project 3S2009.	\$916	No
St. Charles	94	6P2329	2015	Pavement, shoulder and curve improvements from Rte. 47 to Rte. D. Shoulder and curve improvements funded with Open Container funds. Reason(s): The project was added due to splitting projects. Split from project 6S2369.	\$8,034	No
St. Charles	94	6P2330	2015	Raise grade and add shoulders from 0.7 mile west of Terry Road to Terry Road. Reason(s): The project was added to address emerging safety needs.	\$1,431	No
St. Charles	D	6S2192C	2014	Pavement, shoulder and curve improvements from Rte. Z to Rte. 94. Curve improvements funded with Open Container funds. Reason(s): The project was added to address emerging safety needs.	\$1,146	No

RSMo 21.795.3(2)

		(Donars III Triousarius)				
County	Route	Job Number	Current SFY Award Date	Description of Improvement / Location	Estimate	'92 Plan
St. Charles	DD	6S2310B	2014	Pavement, shoulder and curve improvements from 2 miles north of Rte. D to Rte. 94. Curve improvements funded with Open Container funds and shoulder improvements funded with High Risk Rural Road funds. Reason(s): The project was added to address emerging safety needs.	\$1,891	No
St. Charles	Р	6S2088	2015	Replace culverts east and west of Parr Road intersection. Project involves bridges P0894 and R0841. Reason(s): The project was added to replace culverts.	\$1,598	No
St. Charles	Various	613007	2012	On-call guardrail repair on various routes and at various locations throughout St. Charles County. Reason(s): The project was added to provide timely repairs as needed for on-call projects.	\$234	No
St. Charles	Various	6l3011	2013	Job Order Contracting for guardrail repair on various routes and various locations throughout St. Charles County. Reason(s): The project was added to provide guard cable and guardrail repair on various routes.	\$288	No
St. Louis	109	6S2198B	2013	Slide repair .1 mile north of Hidden Forrest Drive. Reason(s): The project was added due to splitting projects. Split from project 6S2198.	\$1,176	No

RSMo 21.795.3(2)

(Dollars in Thousands					
Route	Job Number	Current SFY Award Date	Description of Improvement / Location	Estimate	'92 Plan
141	6P2360B	2014	Pavement improvements from north of Vance Road to south of I-44.	\$1,046	No
			Reason(s): The project was added due to splitting projects. Split from project 6P2360.		
141	6S3007	2015	Pavement improvements from Rte. HH to I-64 South Outer Road.	\$928	No
			Reason(s): The project was added due to splitting projects. Split from project 6P2369.		
170	612382	2015	Pavement improvements from I-270 to Rte. D.	\$6,101	No
			Reason(s): The project was added due to splitting projects. Split from project 6P2369.		
170	6l3014	2015	Pavement improvements from Rte. D to north of I-64.	\$3,229	No
			Reason(s): The project was added due to splitting projects. Split from project 6P2369.		
180	6S3009	2015	ADA/pedestrian access and pavement improvements near Rte. 67.	\$2,319	No
			Reason(s): The project was added to provide ADA improvements.		
	141 141 170	Number 141 6P2360B 141 6S3007 170 6I2382 170 6I3014	Number Award Date 141 6P2360B 2014 141 6S3007 2015 170 6I2382 2015 170 6I3014 2015	Route Job Number Current SFY Award Date Description of Improvement / Location 141 6P2360B 2014 Pavement improvements from north of Vance Road to south of I-44. Reason(s): The project was added due to splitting projects. Split from project 6P2360. 141 6S3007 2015 Pavement improvements from Rte. HH to I-64 South Outer Road. Reason(s): The project was added due to splitting projects. Split from project 6P2369. 170 6I2382 2015 Pavement improvements from I-270 to Rte. D. Reason(s): The project was added due to splitting projects. Split from project 6P2369. 170 6I3014 2015 Pavement improvements from Rte. D to north of I-64. Reason(s): The project was added due to splitting projects. Split from project 6P2369. 180 6S3009 2015 ADA/pedestrian access and pavement improvements near Rte. 67. Reason(s): Reason(s):	Route Joh Number Current SFY Award Date Description of Improvement / Location Estimate 141 6P2360B 2014 Pavement improvements from north of Vance Road to south of I-44. \$1,046 141 6S3007 2015 Pavement improvements from Rte. HH to I-64 South Outer Road. \$928 170 6I2382 2015 Pavement improvements from I-270 to Rte. D. \$6,101 170 6I3014 2015 Pavement improvements from I-270 to Rte. D. \$6,101 170 6I3014 2015 Pavement improvements from Rte. D to north of I-64. \$3,229 180 6S3009 2016 ADA/pedestrian access and pavement improvements near Rte. 67. \$2,319 180 Reason(s): Reason(s): \$2,319

RSMo 21.795.3(2)

	(Dollars in Th					
County	Route	Job Number	Current SFY Award Date	Description of Improvement / Location	Estimate	'92 Plan
St. Louis	231	6P2291	2015	Install lighting facilities at Fine Road.	\$85	No
				Reason(s): The project was added to address emerging safety needs.		
St. Louis 2	270	612316	2015	Bridge improvements at Big Bend Boulevard. Project involves bridge A0964.	\$1,701	No
				Reason(s): The project was added to improve the bridge condition.		
St. Louis	270	6l3013	2015	Pavement improvements from I-70 to I-170.	\$3,995	No
				Reason(s): The project was added to improve the pavement.		
St. Louis	30	6S1870	2015	Pavement improvements from St. Louis City limits to the Jefferson County line.	\$5,258	No
				Reason(s): The project was added to improve the pavement.		
St. Louis	340	6S1872	2015	Pavement improvements from Ballas Road to Rte. 67 (Lindbergh Blvd.)	\$3,848	No
				Reason(s): The project was added to improve the pavement.		

RSMo 21.795.3(2)

			(Dollars III Thousa					
Route	Job Number	Current SFY Award Date	Description of Improvement / Location	Estimate	'92 Plan			
364	6P3002	2015	Bridge improvements at the Creve Coeur Lake. Project involves bridge A5584.	\$2,364	No			
			Reason(s): The project was added to improve the bridge condition.					
St. Louis 44	611891	2015	Improvements on eastbound and westbound bridges over the Meramec River. \$124,000 from 2004 Interstate Maintenance Discretionary funds. Project involves bridges A2643 and L623R1.	\$3,017	No			
			Reason(s): The project was added to improve bridges.		No No			
44	612239	2012	Rehabilitate retaining wall from Big Bend Blvd. to west of Elm Avenue.	\$1,174	No			
			Reason(s): The project was added to address emerging safety needs.					
44	612417	2015	Pavement improvements from west of I-270 to west of Bowles Avenue.	\$1,523	No			
			Reason(s): The project was added to address emerging safety needs.					
44	6l3015	2015	Repair slide near Rock Hill Road.	\$819	No			
			Reason(s): The project was added to address emerging maintenance needs.					
	364 44 44	Number 364 6P3002 44 6l1891 44 6l2239 44 6l2417	Number Award Date 364 6P3002 2015 44 6l1891 2015 44 6l2239 2012 44 6l2417 2015	Number Award Date 364 6P3002 2015 Bridge improvements at the Creve Coeur Lake. Project involves bridge A5584. Reason(s): The project was added to improve the bridge condition. 44 6l1891 2015 Improvements on eastbound and westbound bridges over the Meramec River. \$124,000 from 2004 Interstate Maintenance Discretionary funds. Project involves bridges A2643 and L623R1. Reason(s): The project was added to improve bridges. 44 6l2239 2012 Rehabilitate retaining wall from Big Bend Blvd. to west of Elm Avenue. Reason(s): The project was added to address emerging safety needs. 44 6l2417 2015 Pavement improvements from west of I-270 to west of Bowles Avenue. Reason(s): The project was added to address emerging safety needs. 45 Reason(s): The project was added to address emerging safety needs.	Number Award Date 364 6P3002 2015 Bridge improvements at the Creve Coeur Lake. Project involves bridge A5584. \$2,364 Reason(s): The project was added to improve the bridge condition. 44 6I1891 2015 Improvements on eastbound and westbound bridges over the Meramec River. \$124,000 from 2004 Interstate Maintenance Discretionary funds. Project involves bridges A2643 and L623R1. Reason(s): The project was added to improve bridges. 44 6I2239 2012 Rehabilitate retaining wall from Big Bend Blvd. to west of Elm Avenue. \$1,174 Reason(s): The project was added to address emerging safety needs. 44 6I2417 2015 Pavement improvements from west of I-270 to west of Bowles Avenue. \$1,523 Reason(s): The project was added to address emerging safety needs. 44 6I3015 2015 Repair slide near Rock Hill Road. \$819 Reason(s):			

RSMo 21.795.3(2)

County	Route	Job Number	Current SFY Award Date	Description of Improvement / Location	Estimate	'92 Plan
St. Louis	St. Louis 44	6l3019	2015	Interchange improvements from northbound 141 to westbound I-44.	\$4,130	No
				Reason(s): The project was added to improve the interchange.		
St. Louis	44	6P2306B	2017	Removal of the remainder of the bridge over the Meramec River. Project involves bridge J0421.	\$350	No
				Reason(s): The project was added due to splitting projects. Split from project 6P2306.		
St. Louis	64	612381	2015	Pavement improvements from Rte. 340 to Rte. JJ.	\$4,788	No
				Reason(s): The project was added to improve the pavement.		
St. Louis	64	6Q3000C	2017	ITS operations, MoDOT staff, equipment maintenance and TMC operations at the Transportation Management Center (TMC) building.	\$830	No
				Reason(s): The project was added to improve traffic flow.		
St. Louis	64	6Q3000D	2017	ITS operations, contract staffing and professional services at the Transportation Management Center (TMC) building.	\$1,694	No
				Reason(s): The project was added to improve traffic flow.		
St. Louis	51	340000	2011	Reason(s):	Ψ1,	0 0-1

RSMo 21.795.3(2)

(Dollars III Thousan					
Route	Job Number	Current SFY Award Date	Description of Improvement / Location	Estimate	'92 Plar
St. Louis 64 6	6Q3000F	2017	ITS system preservation, repairs and upgrades at the Transportation Management Center (TMC) building.	\$765	No
			Reason(s): The project was added to improve traffic flow.		
67	6P2436	2012	Slide repairs on Rte. 67 between Missouri Bottom Rd. and Rte. B, and on Rte. 370 at I-270 interchange.	\$574	No
			Reason(s): The project was added to repair slides.		
67	6S1957	2015	Pavement improvements from I-270 to Norfolk Southern Railroad.	\$2,122	No
			Reason(s): The project was added to improve the pavement.		
70	612232	2015	Bridge improvements at the I-270 directional interchanges. Project includes bridges A3749, A3750, A3752, A3753, A3744, A3746, A3747, A0180N, A0180S, A3745, A3748, A3765, A3729 and A3787.	\$11,663	No
			Reason(s): The project was added to improve bridges.		
70	612383	2015	Pavement improvements from Fee Fee Road to east of I-170.	\$3,033	No
			Reason(s): The project was added to improve the pavement.		
	67	Number 64 6Q3000F 67 6P2436 67 6S1957 70 6I2232	Number Award Date 64 6Q3000F 2017 67 6P2436 2012 67 6S1957 2015 70 6I2232 2015	Route Job Number Current SFY Award Date Description of Improvement / Location 64 6Q3000F 2017 ITS system preservation, repairs and upgrades at the Transportation Management Center (TMC) building. 67 6P2436 2012 Slide repairs on Rte. 67 between Missouri Bottom Rd. and Rte. B, and on Rte. 370 at I-270 interchange. 67 6S1957 2015 Pavement improvements from I-270 to Norfolk Southern Railroad. 70 6I2332 2015 Bridge improvements at the I-270 directional interchanges. Project includes bridges A3749, A3750, A3752, A3743, A3744, A3746, A3747, A0180N, A0180S, A3745, A3748, A3765, A3729 and A3787. 70 6I2383 2015 Pavement improvements from Fee Fee Road to east of I-170. Reason(s): The project was added to improve bridges.	Route Job Number Current SFY Award Date Description of Improvement / Location Estimate 64 6Q3000F 2017 ITS system preservation, repairs and upgrades at the Transportation Management Center (TMC) building. \$765 67 6P2436 2012 Slide repairs on Rte. 67 between Missouri Bottom Rd. and Rte. B, and on Rte. 370 at I-270 interchange. \$574 67 6S1957 2015 Pavement improvements from I-270 to Norfolk Southern Railroad. \$2,122 70 6I2232 2015 Bridge improvements at the I-270 directional interchanges. Project includes bridges A3749, A3750, A3752, A3753, A3743, A3744, A3746, A3747, A0180N, A0180S, A3745, A3748, A3765, A3729 and A3787. \$11,663 70 6I2383 2015 Pavement improvements from Fee Fee Road to east of I-170. \$3,033 Reason(s): The project was added to improve bridges. \$3,033

RSMo 21.795.3(2)

	(\text{Nomo 21.733.5(2)}						
County	Route	Job Number	Current SFY Award Date	Description of Improvement / Location	Estimate	'92 Plan	
St. Louis	70	612435	2013	Payback to the University Place Transportation Development District for the acceleration of pedestrian and ADA improvements at North Hanley Road. Cost Share project with University Place TDD. Maximum cost share \$247,157. Reason(s): The project was added to allow payback for an accelerated project.	\$252	No	
St. Louis	D	6S3006	2015	Pavement improvements from Rte. 67 to I-170.	\$1,638	No	
				Reason(s): The project was added due to splitting projects. Split from project 6P2369.			
St. Louis	D	6S3008	2015	Add eastbound auxiliary lane from Schuetz Road to Ball Drive.	\$1,196	No	
				Reason(s): The project was added to improve capacity and traffic flow.			
St. Louis	Various	613008	2012	On-call guardrail repair on various routes and at various locations throughout St. Louis County and St. Louis City.	\$754	No	
				Reason(s): The project was added to provide timely repairs as needed for on-call projects.			
St. Louis City	100	6S1823	2015	Pavement and ADA facilities improvements from Spring Avenue east to I-55.	\$1,136	No	
				Reason(s): The project was added due to splitting projects. Split from project 6P2369.			
		1	I			1	

RSMo 21.795.3(2)

	NOMO 21.733.3(2)					
County	Route	Job Number	Current SFY Award Date	Description of Improvement / Location	Estimate	'92 Plan
St. Louis City	30	6P2289	2015	Signal, lighting and ADA facilities improvements at Morganford Road and Kingshighway Blvd. Reason(s): The project was added to improve intersections, traffic flow and ADA facilities.	\$1,241	No
St. Louis City	30	6P2290	2015	Signal, lighting and ADA facilities improvements at Arsenal Avenue and Chippewa Blvd. Reason(s): The project was added to improve intersections, traffic flow and ADA facilities.	\$803	No
St. Louis City	64	613016	2015	Bridge improvements from east of Sarah Street to east of Vandeventer Avenue (eastbound only). Project involves bridge L0667. Reason(s): The project was added to improve the bridge condition.	\$1,151	No
St. Louis City	70	6l2413B	2014	Rebuild I-70 ramps to/from Washington Ave. and city street improvements from Washington Ave. to MLK Bridge. Infrastructure improvements related to Jefferson National Expansion Memorial Park. Public Lands earmark funds up to \$2 M and TIGER Grant up to \$20 M. Reason(s): The project was added to implement a TIGER Grant project.	\$17,792	No
St. Louis City	799	6P3011	2016 Let By Others	Payment to IDOT for bridge improvements on the Martin Luther King bridge. Project involves bridge A4856. Project will be let by IDOT. Reason(s): The project was added to provide preventative bridge maintenance and to extend the life of the bridge.	\$85	No

RSMo 21.795.3(2)

Route	Job Number	Current SFY Award Date	Description of Improvement / Location	Estimate	'92 Plan
D	6S2212	2015	Safety and signal improvements at 14th Street, Jefferson Street, Martin Luther King Drive and Pendleton.	\$1,472	No
			Reason(s): The project was added to improve intersections and traffic flow.		
D	6S2213	2015	Signal, lighting and ADA facilities improvements at Hamilton Avenue, Goodfellow Blvd., and Whittier Street and Rte. 115 at Goodfellow Blvd.	\$1,472	No
			Reason(s): The project was added to improve intersections, traffic flow and ADA facilities.		
Various	2l2165K	2013	Job Order Contracting for pavement repair (concrete) at various interstate locations in the St. Louis metro area.	\$643	No
			Reason(s): The project was added due to splitting projects. Split from project 2l2165.		
Various	2l2165L	2013	Job Order Contracting for pavement repair (asphalt) at various interstate locations in Franklin and Jefferson Counties.	\$643	No
			Reason(s): The project was added due to splitting projects. Split from project 2l2165.		
Various	2I2165M	2013	Job Order Contracting for pavement repair (asphalt) at various locations in St. Charles and St. Louis Counties and St. Louis City.	\$857	No
			Reason(s): The project was added due to splitting projects. Split from project 2l2165.		
	D D Various	Number D 6S2212 D 6S2213 Various 2I2165K Various 2I2165L	Number Award Date D 6S2212 2015 D 6S2213 2015 Various 2I2165K 2013 Various 2I2165L 2013	Number Award Date D 6S2212 2015 Safety and signal improvements at 14th Street, Jefferson Street, Martin Luther King Drive and Pendleton. Reason(s): The project was added to improve intersections and traffic flow. D 6S2213 2015 Signal, lighting and ADA facilities improvements at Hamilton Avenue, Goodfellow Blvd., and Whittier Street and Rte. 115 at Goodfellow Blvd. Reason(s): The project was added to improve intersections, traffic flow and ADA facilities. Various 2l2165K 2013 Job Order Contracting for pavement repair (concrete) at various interstate locations in the St. Louis metro area. Reason(s): The project was added due to splitting projects. Split from project 2l2165. Various 2l2165L 2013 Job Order Contracting for pavement repair (asphalt) at various interstate locations in Franklin and Jefferson Counties. Reason(s): The project was added due to splitting projects. Split from project 2l2165. Various 2l2165M 2013 Job Order Contracting for pavement repair (asphalt) at various interstate locations in St. Charles and St. Louis Counties and St. Louis City. Reason(s): Reason(s): Reason(s):	Number Award Date D 6S2212 2015 Safety and signal improvements at 14th Street, Jefferson Street, Martin Luther King Drive and Pendleton. \$1,472 Reason(s): The project was added to improve intersections and traffic flow. D 6S2213 2015 Signal, lighting and ADA facilities improvements at Hamilton Avenue, Goodfellow Blvd., and Whittier Street and Rte. 115 at Goodfellow Blvd. Reason(s): The project was added to improve intersections, traffic flow and ADA facilities. Various 2I2165K 2013 Job Order Contracting for pavement repair (concrete) at various interstate locations in the St. Louis metro area. Reason(s): The project was added due to splitting projects. Split from project 2I2165. Various 2I2165L 2013 Job Order Contracting for pavement repair (asphalt) at various interstate locations in Franklin and Jefferson Counties. Reason(s): The project was added due to splitting projects. Split from project 2I2165. Various 2I2165M 2013 Job Order Contracting for pavement repair (asphalt) at various locations in St. Charles and St. Louis Counties and St. Louis City. Reason(s): Reason(s):

RSMo 21.795.3(2)

County	Route	Job Number	Current SFY Award Date	Description of Improvement / Location	Estimate	'92 Plan		
Various	Various Various	613002	2013	On-call work zone enforcement on various routes in the St. Louis District.	\$250	No		
				Reason(s): The project was added to provide for safer work zones in the St. Louis District.				
Various	Various	613003	2013	Job Order Contracting for guard cable repair on various routes and locations in the St. Louis District.	\$572	No		
				Reason(s): The project was added to provide guard cable and guardrail repair on various routes.				
Various	Various	613004	2013	Job Order Contracting for fence repair on various routes and locations in the St. Louis District.	\$415	No		
				Reason(s): The project was added to repair fence on various routes.				
Various	Various 6l3005	Various 6l3005	Various 6l3005	613005 20		Job Order Contracting for guardrail repair at various routes and various locations throughout Franklin and Jefferson Counties.	\$446	No
				Reason(s): The project was added to provide guard cable and guardrail repair on various routes.				
Various	Various	613009	2012	On-call guard cable repair on various routes and locations in the St. Louis District.	\$316	No		
				Reason(s): The project was added to provide timely repairs as needed for on-call projects.				

RSMo 21.795.3(2)

(Dollars I								
County	Route	Job Number	Current SFY Award Date	Description of Improvement / Location	Estimate	'92 Plan		
Various	Various Various	6l3010	2012	On-call fence repair at various routes and locations in the St. Louis District.	\$316	No		
				Reason(s): The project was added to provide timely repairs as needed for on-call projects.				
Various	Various	6l3012	2013	Job Order Contracting for guardrail repair on various routes and various locations throughout St. Louis County and St. Louis City.	\$887	No		
				Reason(s): The project was added to provide guardrail repair on various routes.				
Various	Various	6P3003	2015	Job Order Contracting for pavement improvements (non-interstate/asphalt) at various locations in the St. Louis District.	\$552	No		
				Reason(s): The project was added to improve various pavements.				
Various	Various	Various 6P3003B	Various 6P3003B	Various 6P3003B	/arious 6P3003B 2015	6P3003B 2015 Job Order Contracting for pavement improvements (non-interstate/concrete) at various locations in the St. Louis District.	\$552	No
				Reason(s): The project was added to improve various pavements.				
Various	Various	6P3013	2016	Job Order Contracting for bridge maintenance on various routes in the St. Louis District.	\$2,210	No		
				Reason(s): The project was added to provide preventative bridge maintenance and to extend the life of bridges.				

RSMo 21.795.3(2)

County	Route	Job Number	Current SFY Award Date	Description of Improvement / Location	Estimate	'92 Plar
Various	Various	6Q3000B	2017	Motorist Assist operations and staff.	\$2,085	No
			Reason(s): The project was added to improve traffic flow.			
Various Various	Various	6Q3000E	2017	ITS maintenance and operations at various locations.	\$920	No
				Reason(s): The project was added to improve traffic flow.		
Various Various	Various	6S3010	2015	Pavement improvements on minor routes in the St. Louis District.	\$5,465	No
				Reason(s): The project was added to improve various pavements.		
Various	Various	9P2264C	2014	Improve guardrail on divided highway medians at various bridge locations within the St. Louis District. Funded by Open Container Program Funds.	\$1,552	No
				Reason(s): The project was added due to splitting projects. Split from project 9P2264.		
Various	Various	9P2264P	2014	Signing and striping improvements at various intersections in the St. Louis District. Funding from Open Container funds.	\$209	No
				Reason(s): The project was added due to splitting projects. Split from project 9P2264.		

RSMo 21.795.3(2)

	(Cino 2111 0010(2)					
County	Route	Job Number	Current SFY Award Date	Description of Improvement / Location	Estimate	'92 Plan
Barton	71	7P0797T	2013	Roadway access improvements at 30th Road. Cost share with Barton County, City of Lamar and Village of Lamar Heights. Maximum costs share for 7P0797T and 7P0797U is \$488,000 in SFY 2013 and \$750,000 in SFY 2014. \$608,000 from Barton County. Reason(s): The project was added to implement a cost share/cost participation project.	\$1,747	No
Barton	71	7P0797U	2014	Construct 1st Street overpass over Route 71. Cost Share project with Barton County. Maximum costs share for 7P0797T and 7P0797U is \$488,000 in SFY 2013 and \$750,000 in SFY 2014. \$935,000 from Barton County. Reason(s): The project was added to implement a cost share/cost participation project.	\$2,418	No
Christian	14	8P3000	2014	Pavement improvements on various sections from Rte. M (Nicholas Road) in Nixa to Route W in Ozark. Reason(s): The project was added to improve the pavement.	\$1,771	No
Christian	160	7\$3007	2013	Pavement improvements on various sections from 0.4 mile north of the Finley River to 0.8 mile south of Route 176. Part of a combination letting involving projects 8S3000, 7S3007, 8P2270 and 7P3002. Reason(s): The project was added to improve pavements.	\$2,979	No
Christian	65	7P3006	2014	Pavement improvements on various sections of the southbound lanes from 1.0 mile south of Rte. F to 0.5 mile north of Route EE. Reason(s): The project was added to improve pavements.	\$2,384	No

RSMo 21.795.3(2)

(50						
County	Route	Job Number	Current SFY Award Date	Description of Improvement / Location	Estimate	'92 Plan
Christian	65	8P2356	2015	Interchange improvements at Rtes. CC and J in Ozark. Cost Share \$3.844 million with Christian County. County funds \$1.657 million and STP Urban funds \$2.3 million. Designed by Christian County. Reason(s): The project was added to implement a cost share/cost participation project.	\$8,346	No
Dallas	65	7P2212	2015	Pavement improvements on various sections of the northbound lanes from the Pomme de Terre River to Route EE. Reason(s): The project was added to improve pavements.	\$2,708	No
Dallas	65	7P2212B	2015	Pavement improvements on various sections on southbound lanes from Route EE to the Pomme de Terre River. Reason(s): The project was added to improve pavements.	\$2,720	No
Greene	13	8P2263B	2014	Pavement improvements on various sections from Route WW to I-44 in Springfield. Reason(s): The project was added due to splitting projects. Split from project 8P2263.	\$1,541	No
Greene	13	8P3005	2015	Pavement improvements on various sections on Kansas Expressway from I-44 to Rte. 60 (James River Freeway). Reason(s): The project was added to improve pavements.	\$2,249	No

RSMo 21.795.3(2)

(Dollars III Thousand						
County	Route	Job Number	Current SFY Award Date	Description of Improvement / Location	Estimate	'92 Plar
Greene	13	8P3012	2013	Interchange improvements at the Kansas Expressway and James River Freeway interchange in Springfield. \$1,637,000 Cost Share, \$2,055,000 City of Springfield, and \$500,000 Greene County. Reason(s): The project was added to implement a cost share/cost participation project.	\$5,111	No
Greene	160	8P2264D	2015	Pavement improvements on various sections on West Bypass from Rte. 413 (Sunshine Street) to Rte. 60 (James River Freeway) in Springfield. Reason(s): The project was added due to splitting projects. Split from project 8P2264.	\$656	No
Greene	160	8S3000	2013	Pavement improvements on various sections from north of Plainview in Springfield to 0.4 mile north of the Finley River. Includes turn lanes at Citydel Road and South Main St. Part of a combination letting involving projects 8S3000, 7S3007, 8P2270 and 7P3002. Reason(s): The project was added to improve pavements.	\$2,984	No
Greene	413	8S3003	2015	Pavement improvements on various sections of Sunshine Street from Rte. 360 (James River Freeway) to Rte. 13 (Kansas Expressway) in Springfield. Reason(s): The project was added to improve pavements.	\$1,583	No
Greene 44 2121	2l2165O	2013	Job Order Contracting for pavement repair in Greene County. Reason(s): The project was added due to splitting projects. Split from project 2l2165.	\$216	No	

RSMo 21.795.3(2)

				(200 and 2111 deleta)	maro III Tilloud	Tilousarius)		
County	Route	Job Number	Current SFY Award Date	Description of Improvement / Location	Estimate	'92 Plan		
Greene	44	8P2264B	2015	Pavement improvements on various sections of Chestnut Expressway from I-44 to Lullwood Street in Springfield. Reason(s): The project was added due to splitting projects. Split from project 8P2264.	\$231	No		
Greene	44	8P2264C	2015	Pavement improvements on various sections of Chestnut Expressway from College Street to Rte. 13 (Kansas Expressway) in Springfield. Reason(s): The project was added due to splitting projects. Split from project 8P2264.	\$717	No		
Greene	44	8P2280B	2013	Pedestrian accommodations on various sections of Glenstone Avenue from Evergreen Street to St. Louis Street. Reason(s): The project was added to provide pedestrian improvements.	\$847	No		
Greene	60	8P3004	2015	Pavement improvements on various sections on Route 60 from Route 174 to Rte. 60 (James River Freeway) in Republic. Reason(s): The project was added to improve pavements.	\$1,354	No		
Greene	60	8P3008	2013	Pavement improvements on various sections from Illinois Street to Rte. 174 in Republic and on Rte. FF from Rte 60 (James River Freeway) to south of Weaver Road in Battlefield. Part of a combination letting involving projects 8P2452 and 8P3008. Reason(s): The project was added to improve pavements.	\$1,415	No		

RSMo 21.795.3(2)

County	Route	Job Number	Current SFY Award Date	Description of Improvement / Location	Estimate	'92 Plan
Greene	65	7P2212C	2015	Pavement improvements on various sections of the southbound lanes from the Pomme de Terre River to Route KK. Reason(s): The project was added to improve pavements.	\$2,808	No
Greene	65	8P2263C	2014	Pavement improvements on various sections of the southbound lanes from Rte. 60 to 1.0 mile south of Rte. F. Reason(s): The project was added due to splitting projects. Split from project 8P2263.	\$1,005	No
Greene	65	8P3001	2014	Pavement improvements on various sections of Glenstone Ave. from south of Loop 44 (Chestnut Expressway) to Rte. 60 (James River Freeway) and on Bus. 65 (Chestnut Expressway) from Loop 44 (Glenstone Ave.) to Rte. 65. Reason(s): The project was added to improve pavements.	\$1,841	No
Greene	65	8P3006	2015	Pavement improvements on various sections on Route 65 from Route KK to I-44. Reason(s): The project was added to improve pavements.	\$2,744	No
Greene	744	8S3002	2015	Pavement improvements on various sections of Kearney Street from west of Loop 44 (Glenstone Ave.) in Springfield to Mulroy Road, and on Mulroy Road from Rte. OO to I-44. Reason(s): The project was added to improve pavements.	\$1,384	No

RSMo 21.795.3(2)

(I						
County	Route	Job Number	Current SFY Award Date	Description of Improvement / Location	Estimate	'92 Plan
Greene	CC	9P2261E	2013	Safety improvements on various sections from Rte. 13 to Sunset Street in Fair Grove. \$531,000 funded by the High Risk Rural Roads Program. Part of a combination letting involving projects 8L1300G, 9P2261E and 8L1300T. Reason(s): The project was added due to splitting projects. Split from project 9P2261.	\$680	No
Greene	00	8\$2470	2013	Turn-lane improvements on Routes 125 and OO, 1.26 miles west of I-44. \$634,281 from the Economic Development program. \$15,944 from the City of Strafford and \$63,755 of STP-Urban funds. Design and right-of-way acquisition by the City of Strafford. Reason(s): The project was added to implement an economic development project to improve intersection.	\$786	No
Henry	2	7\$3004	2012	Sidewalk improvements along Rtes. 2, 52, WW and connecting to the Katy Trail in the city of Windsor. \$118,775 in Rural Kansas City District Enhancement funding. Reason(s): The project was added to improve the sidewalks.	\$138	No
Hickory	64	9P2261B	2013	Safety improvements on various sections from Rtes. D/NN in Nemo to Rte. D in Polk County. \$351,000 funded by High Risk Rural Roads Program funds. Part of a combination letting involving projects 8P2269, 8L1300S and 9P2261B. Reason(s): The project was added due to splitting projects. Split from project 9P2261.	\$460	No
Newton	44	212165N	2013	Job Order Contracting for pavement repair from the Oklahoma State line to Greene County. Reason(s): The project was added due to splitting projects. Split from project 2l2165.	\$216	No

RSMo 21.795.3(2)

(\tag{\tau_0\tau_0\tau_1.795.5(2)}						
County	Route	Job Number	Current SFY Award Date	Description of Improvement / Location	Estimate	'92 Plan
Newton	60	7P2177	2013	Roadway improvements at Kodiak Road in Neosho. Cost Share with Neosho Transportation Development District. MTFC loan for SFY 2013 construction. Payback for 50% of project costs from Cost Share Program in SFY 2013. Reason(s): The project was added to implement a cost share/cost participation project.	\$1,017	No
Newton	60	7P2177Z	2013	Payback from Cost Share Program to Neosho TDD for projects 7P2177, 7P2178 and 7P2179, roadway and intersection improvements, frontage roads from Kodiak Rd to 0.3 mile east of Bus 71. Max Cost Share is \$705,000 in SFY 2013; \$1,721,000 in SFY 2014 for 7P2177Z and 7P2178. Reason(s): The project was added to allow payback for a cost share/cost participation project.	\$2,157	No
Newton	60	7P2178	2013	Roadway improvements and frontage roads 0.3 mile east of Kodiak Road in Neosho. Cost Share with the Neosho Transportation Development District. \$3,309,000 from TDD. \$269,000 from Cost Share. Reason(s): The project was added to implement a cost share/cost participation project.	\$4,452	No
Newton	60	7P2179	2013	Roadway improvements 0.3 mile east of Bus. 71 in Neosho. Cost Share with the Neosho Transportation Development District. \$1,174,000 from TDD. Reason(s): The project was added to implement a cost share/cost participation project.	\$1,432	No
Polk	13	7P3001	2014	Pavement improvements on various sections from County Road 1300 in St. Clair County to County Road 2 in Greene County. \$2,748,000 earmarked from SAFETEA-LU (MO166). Reason(s): The project was added to improve pavements.	\$9,968	No

RSMo 21.795.3(2)

County	Route	Job Number	Current SFY Award Date	Description of Improvement / Location	Estimate	'92 Plan	
Polk	Polk 13	7P3005	2014	Pavement improvements from Pinewood Drive to Route WW north of Springfield.	\$1,360	No	
				Reason(s): The project was added to improve the pavement.			
Polk	32	8P2270B	2014	Pavement improvements on various sections from Route 13 to Route D in Bolivar.	\$411	No	
				Reason(s): The project was added due to splitting projects. Split from project 8P2270.			
Polk	83	8P2270C	2014	Pavement improvements on various sections of Springfield Ave. from Route 32 to Drake Street in Bolivar. Part of a combination letting involving projects 8S2283 and 8P2270C.	\$128	No	
				Reason(s): The project was added due to splitting projects. Split from project 8P2270.			
Stone	13 7P3002	13	13 7P3002	2013	Pavement improvements on various sections from Routes 160, 13 and 248 Jct. to the Arkansas state line. Part of a combination letting involving projects 8S3000, 7S3007, 8P2270 and 7P3002.	\$2,921	No
				Reason(s): The project was added to improve pavements.			
Stone	76	7P3004	2014	Pavement improvements on various sections from Route 13 to Route 65 in Branson.	\$2,124	No	
				Reason(s): The project was added to improve pavements.			

RSMo 21.795.3(2)

County	Route	Job Number	Current SFY Award Date	Description of Improvement / Location	Estimate	'92 Plan	
		Number	Awaru Date				
Taney	Taney 65	7P3003	2013	Drainage improvements at Bee Creek Road.	\$75	No	
				Reason(s): The project was added to address drainage issues.			
Various	Various	7P3008	2013	Job Order Contracting for guard cable and guardrail repair throughout the rural Southwest District.	\$277	No	
				Reason(s): The project was added to provide guard cable and guardrail repair on various routes.			
Various	Various	7P3010	2014	Pavement improvements on various major routes in the rural Southwest District.	\$3,527	No	
				Reason(s): The project was added to improve various pavements.			
Various	Various 7Q3001	Various	Various 7Q3001		Operations and management of OzarksTraffic Intelligent Transportation System in the rural Southwest District.	\$43	No
				Reason(s): The project was added to improve traffic flow.			
Various	Various Various	7Q3002	2016	Operations and management of Ozarks Traffic Intelligent Transportation System in the rural Southwest District.	\$43	No	
				Reason(s): The project was added to improve traffic flow.			

RSMo 21.795.3(2)

			(Donard III 11				
Route	Job Number	Current SFY Award Date	Description of Improvement / Location	Estimate	'92 Plai		
Various Various	8P2175	2013	Replacement of nonstandard guardrail, installation of guardrail, guard cable and/or access restraint cable in the urban Southwest District.	\$59	No		
			The project was added to repair guard cable and guardrail on various routes.				
Various	8P3009	2013	Job Order Contracting for guard cable and guardrail repair throughout the urban Southwest District.	\$189	No		
			The project was added to provide guard cable and guardrail repair on various routes.				
Various	8P3010	2015	Pavement improvements on various major routes in the urban Southwest District.	\$2,004	No		
			Reason(s): The project was added to improve various pavements.				
Various	8P3011	2015	Pavement improvements on various major routes in the urban Southwest District.	\$2,004	No		
			Reason(s): The project was added to improve various pavements.				
Various Various 8	8Q3000	2016	Operations and management of OzarksTraffic Intelligent Transportation System in the urban Southwest District.	\$451	No		
			Reason(s): The project was added to improve traffic flow.				
	Various Various Various	Various 8P3009 Various 8P3010 Various 8P3011	Number Award Date Various 8P2175 2013 Various 8P3009 2013 Various 8P3010 2015 Various 8P3011 2015	Route Number Job Number Current SFY Award Date Description of Improvement / Location Various 8P2175 2013 Replacement of nonstandard guardrail, installation of guardrail, guard cable and/or access restraint cable in the urban Southwest District. Various 8P3009 2013 Job Order Contracting for guard cable and guardrail repair throughout the urban Southwest District. Various 8P3010 2015 Pavement improvements on various major routes in the urban Southwest District. Various 8P3011 2015 Pavement improvements on various major routes in the urban Southwest District. Various 8P3011 2015 Pavement improvements on various major routes in the urban Southwest District. Various 8P3011 2015 Pavement improvements on various major routes in the urban Southwest District. Various 8P3011 2015 Pavement improvements on various major routes in the urban Southwest District. Various 8P3010 2016 Operations and management of OzarksTraffic Intelligent Transportation System in the urban Southwest District. Reason(s): Reason(s): Reason(s):	Route Number Job Number Current SFY Award Date Description of Improvement / Location Estimate Various 8P2175 2013 Replacement of nonstandard guardrail, installation of guardrail, guard cable and/or access restraint cable in the urban Southwest District. \$59 Various 8P3009 2013 Job Order Contracting for guard cable and guardrail repair throughout the urban Southwest District. \$189 Various 8P3010 2015 Pavement improvements on various major routes in the urban Southwest District. \$2,004 Various 8P3011 2015 Pavement improvements on various major routes in the urban Southwest District. \$2,004 Various 8P3011 2015 Pavement improvements on various major routes in the urban Southwest District. \$2,004 Various 8P3011 2015 Pavement improvements on various major routes in the urban Southwest District. \$2,004 Various 8P3011 2016 Operations and management of OzarksTraffic Intelligent Transportation System in the urban Southwest District. \$451 Various Reason(s): Reason(s): Reason(s): \$451		

RSMo 21.795.3(2)

County	Route	Job Number	Current SFY Award Date	Description of Improvement / Location	Estimate	'92 Plan
Various	Various	8Q3001	2017	Operations and management of OzarksTraffic Intelligent Transportation System in the urban Southwest District. Reason(s): The project was added to improve traffic flow.	\$451	No
Various	Various	9P2264G	2014	Improve guardrail on divided highway medians at various bridge locations within the Southwest Rural District. Funded by Open Container Program Funds. Reason(s): The project was added due to splitting projects. Split from project 9P2264.	\$1,168	No
Various	Various	9P2264J	2014	Improve guardrail on divided highway medians at various bridge locations within the Southwest Urban District. \$142,000 from Open Container Program Funds. Reason(s): The project was added due to splitting projects. Split from project 9P2264.	\$162	No
Various	Various	9P2264Q	2014	Signing and striping improvements at various intersections in the urban Southwest District. Funding from Open Container funds. Reason(s): The project was added due to splitting projects. Split from project 9P2264.	\$126	No
Various	Various	9P2264R	2014	Signing and striping improvements at various intersections in the Southwest Rural District. Funding from Open Container funds. Reason(s): The project was added due to splitting projects. Split from project 9P2264.	\$480	No

RSMo 21.795.3(2)

	(Do						
County	Route	Job Number	Current SFY Award Date	Description of Improvement / Location	Estimate	'92 Plan	
Vernon	71	7P0797V	2013	Installation of warning devices at Business Route 71 in Nevada. Project is part of the upgrade to I-49. Reason(s): The project was added due to splitting projects. Split from project 7P0797.	\$90	No	
Webster	38	8S2457B	2013	Pavement improvements on various sections from Rte. A to Rte. C east of Marshfield and from Rte. M in Dallas County to Rte. E in Webster County. \$1.1 million Repeat Offender funds. Part of a combination letting involving projects 8S2457B, 8S2459B, 9P2261D and 8S2458. Reason(s): The project was added due to splitting projects. Split from project 8P2457.	\$2,421	No	
Webster	44	2l2165P	2013	Job Order Contracting for pavement repair in Webster and Laclede Counties. Reason(s): The project was added due to splitting projects. Split from project 2l2165.	\$214	No	
Webster	60	7P3007	2013	Pavement improvements on various sections from Rtes. VV/B in Rogersville to Route O in Wright County. Part of a combination letting involving projects 8P2441 and 7P3007. Reason(s): The project was added to improve pavements.	\$13,536	No	
Webster	DD	8S2459B	2013	Pavement improvements on various sections from Elm Street in Marshfield to end of route. Part of a combination letting involving projects 8S2457B, 8S2459B,9P2261D and 8S2458. Reason(s): The project was added due to splitting projects. Split from project 8S2459.	\$469	No	

RSMo 21.795.3(2)

	(Dollars III Thousan						
County	Route	Job Number	Current SFY Award Date	Description of Improvement / Location	Estimate	'92 Plan	
Webster	DD	9P2261D	2013	Safety improvements on various sections from Elm Street in Marshfield to end of route. Combination letting involving projects 8S2457B, 8S2459B,9P2261D and 8S2458. \$233,000 funded by the High Risk Rural Roads Program. Reason(s): The project was added due to splitting projects. Split from project 9P2261.	\$299	No	
Bollinger	51	9P3006	2015	Bridge improvements over Little Whitewater River. Project involves bridge G0688. Reason(s): The project was added to improve the bridge condition.	\$1,170	No	
Butler	Butler 142 9S3007 2	2015	Bridge improvement 3.1 Miles West of Route 67 (Hart Ditch). Project involves bridge S0235. Reason(s): The project was added to improve the bridge condition.	\$435	No		
Butler	158	9\$3008	2015	Bridge improvements 0.7 Miles West of Route BB (Drainage Ditch). Project involves bridge T0168. Reason(s): The project was added to improve the bridge condition.	\$407	No	
Butler	60	0P2274	2013	Intersection improvements at Oak Grove Road and Bus. Rte. 67 in Poplar Bluff. Cost Participation project with City of Poplar Bluff. Reason(s): The project was added to improve the intersection.	\$916	No	

RSMo 21.795.3(2)

				1101110 2111 0010(2)	mais ili Tilous	unus _j
County	Route	Job Number	Current SFY Award Date	Description of Improvement / Location	Estimate	'92 Plan
Butler	67	0P2273	2012	Construction of interchange at Rte. 67 and Oak Grove Road in Poplar Bluff. Economic Development project with city of Poplar Bluff. Reason(s): The project was added to provide interchange.	\$7,506	No
Butler	67	0P2273B	2013	Construction of bridge at intersection of Rte. 67 and Oak Grove Road in Poplar Bluff. Economic Development project with City of Poplar Bluff. Reason(s): The project was added to provide bridge.	\$1,402	No
Butler	67	0P2273Z	2015	Payback from Cost Share/Economic Development program for the acceleration of 0P2273 and 0P2273B, interchange and intersection improvements at Oak Grove Rd. in Poplar Bluff. Reason(s): The project was added to allow payback for an accelerated project.	\$4,594	No
Butler	67	9P3003	2015	Pavement improvements from 0.5 miles S of US Rte 60 East to 6.5 miles N of US Rte 60 East. Reason(s): The project was added to improve the pavement.	\$3,361	No
Cape Girardeau	61	9\$3005	2015	Bridge improvements over Hughes Creek. Project involves bridge G0028. Reason(s): The project was added to improve the bridge condition.	\$1,052	No

RSMo 21.795.3(2)

(Dollars III Thousan						
ation	Estimate	'92 Plan				
	\$468	No				
	\$448	No				
	\$256	No				
	\$206	No				
	\$275	No				

RSMo 21.795.3(2)

	(Bollar					
County	Route	Job Number	Current SFY Award Date	Description of Improvement / Location	Estimate	'92 Plan
Madison J	9L1205H	2012	Pavement improvements from Rte. 72 to Rte. 51.	\$396	No	
				Reason(s): The project was added to improve the pavement.		
Mississippi 102	102	9\$3002	2012	Pavement improvements from County Road 528 to Rte. A. FY 2011 Delta Region Discretionary Grant #11MO001.	\$607	No
				Reason(s): The project was added to improve pavement damage due to flooding.		
Mississippi 5	57	913002	2015	Payment to IDOT for bridge improvements over Mississippi River at Cairo. Project involves bridge A2000.	\$100	No
				Reason(s): The project was added due to coordination with outside agencies.		
Mississippi	57	913005	2015	Pavement improvements from 4 miles S of Route 105 to 2.5 miles N of Route 105.	\$1,585	No
				Reason(s): The project was added to improve the pavement.		
Mississippi 77	77	9\$3001	2012	Pavement improvements from US 60/62 to Dorena Ferry. FY 2011 Delta Region Discretionary Grant #11MO001.	\$644	No
				Reason(s): The project was added to improve pavement damage due to flooding.		

RSMo 21.795.3(2)

(D					(Donars III Thous	unuo,
County	Route	Job Number	Current SFY Award Date	Description of Improvement / Location	Estimate	'92 Plan
Mississippi	80	9\$3000	2012	Pavement improvements from 2 miles east of Rte. AA to 5.6 miles east of MO 77. FY 2011 Delta Region Discretionary Grant #11MO001. Reason(s): The project was added to improve pavement damage due to flooding.	\$286	No
Mississippi	С	9\$3004	2015	Bridge improvements 0.3 Miles West of Route 105 (Lateral Ditch #4). Project involves bridge X0057. Reason(s): The project was added to improve the bridge condition.	\$589	No
New Madrid	80	9L1205E	2012	Pavement improvements from Rte. 61 to Rte. B. Reason(s): The project was added to improve the pavement.	\$178	No
Pemiscot	55	913003	2015	Pavement improvement from Hayti to Matthews. Reason(s): The project was added to improve the pavement.	\$7,914	No
Pemiscot	84	9\$3009	2016	Pavement improvements from I-55 North bound lane On/Off ramps east to Route U in Caruthersville. Reason(s): The project was added to improve the pavement.	\$4,071	No

RSMo 21.795.3(2)

					III Tilousanus)		
Route	Job Number	Current SFY Award Date	Description of Improvement / Location	Estimate	'92 Plar		
J	9L1205D	2012	Pavement improvements from Rte. 412 to I-44.	\$144	No		
			Reason(s): The project was added to improve the pavement.				
21	9P0582	2014	Pavement improvements from Rte. 106 to Rte. 34. 1.6 million from Open Container Program Funds.	\$3,150	No		
			Reason(s): The project was added to improve the pavement.				
D	9L1205K	2012	Pavement improvements from Rte. 21 to Bus. Rte. 60.	\$263	No		
			Reason(s): The project was added to improve the pavement.				
55	2I2165U	2013	Job Order Contracting for pavement repair (concrete only) from Rte. 60 in Scott County to the Arkansas State line and all of I-155.	\$136	No		
			Reason(s): The project was added due to splitting projects. Split from project 2l2165.				
55	2I2165V	2013	Job Order Contracting for pavement repair (asphalt only) from Rte. 60 in Scott County to the Arkansas state line and all of I-155.	\$136	No		
			Reason(s): The project was added due to splitting projects. Split from project 2l2165.				
	21 D	Number J 9L1205D 21 9P0582 D 9L1205K 55 2I2165U	Number Award Date J 9L1205D 2012 21 9P0582 2014 D 9L1205K 2012 55 2l2165U 2013	Number Award Date J 9L1205D 2012 Pavement improvements from Rte. 412 to I-44. Reason(s): The project was added to improve the pavement. 21 9P0582 2014 Pavement improvements from Rte. 106 to Rte. 34. 1.6 million from Open Container Program Funds. Reason(s): The project was added to improve the pavement. D 9L1205K 2012 Pavement improvements from Rte. 21 to Bus. Rte. 60. Reason(s): The project was added to improve the pavement. 55 2l2165U 2013 Job Order Contracting for pavement repair (concrete only) from Rte. 60 in Scott County to the Arkansas State line and all of I-155. Reason(s): The project was added due to splitting projects. Split from project 2l2165. 55 2l2165V 2013 Job Order Contracting for pavement repair (asphalt only) from Rte. 60 in Scott County to the Arkansas state line and all of I-155. Reason(s):	Number Award Date J 9L1205D 2012 Pavement improvements from Rte. 412 to I-44. Reason(s): The project was added to improve the pavement. 21 9P0582 2014 Pavement improvements from Rte. 106 to Rte. 34. 1.6 million from Open Container Program Funds. Reason(s): The project was added to improve the pavement. D 9L1205K 2012 Pavement improvements from Rte. 21 to Bus. Rte. 60. Reason(s): The project was added to improve the pavement. 55 212165U 2013 Job Order Contracting for pavement repair (concrete only) from Rte. 60 in Scott County to the Arkansas State line and all of I-155. Reason(s): The project was added due to splitting projects. Split from project 2l2165. Season(s): The project was added due to splitting projects. Split from project 2l2165. Reason(s): The project was added due to splitting projects. Split from Rte. 60 in Scott County to the Arkansas state line and all of I-155. Reason(s): The project was added due to splitting projects. Split from project 2l2165. Reason(s): The project was added due to splitting projects. Split from Rte. 60 in Scott County to the Arkansas state line and all of I-155. Reason(s):		

RSMo 21.795.3(2)

(Do						arius)
County	Route	Job Number	Current SFY Award Date	Description of Improvement / Location	Estimate	'92 Plan
Scott	55	913004	2015	Pavement improvement from Scott City to Fruitland.	\$5,152	No
				Reason(s): The project was added to improve the pavement.		
Scott	М	9L1205F	2012	Pavement improvements from Rte. A to Rte. 61.	\$164	No
				Reason(s): The project was added to improve the pavement.		
St. Francois	Т	9L1205G	2012	Pavement improvements from Rte. OO to the Perry County line.	\$255	No
				Reason(s): The project was added to improve the pavement.		
Ste. Genevieve	55	2l2165S	2013	Job Order Contracting for pavement improvements (concrete only) from Rte. 32 in Ste. Genevieve County to Rte. 60 in Scott County, and all of I-57 in Mississippi County.	\$136	No
				Reason(s): The project was added due to splitting projects. Split from project 2l2165.		
Ste. Genevieve	55	2l2165T	2013	Job Order Contracting for pavement improvements (asphalt only) from Rte. 32 in Ste. Genevieve County to Rte. 60 in Scott County, and all of I-57 in Mississippi County.	\$136	No
				Reason(s): The project was added due to splitting projects. Split from project 2l2165.		

RSMo 21.795.3(2)

	(Do					unus
County	Route	Job Number	Current SFY Award Date	Description of Improvement / Location	Estimate	'92 Plan
Stoddard	60	0B0801L	2012	Bridge improvements westbound over Union Pacific railroad. Project involves bridge A0030. Funded by GARVEE. Part of the Safe and Sound program. Reason(s): The project was added to improve the bridge condition.	\$818	No
Texas	17	9L1205B	2012	Pavement improvements from Rte. U in Laclede County to Rte. 38. Reason(s): The project was added to improve the pavement.	\$601	No
Various	Various	013000	2015	Job Order Contracting for pavement repair on various interstate routes statewide. Reason(s): The project was added to repair various pavements.	\$8,015	No
Various	Various	0P3000	2015	Safety improvements at various statewide locations. Funded by Open Container Program funds. Reason(s): The project was added to address emerging safety needs.	\$15,321	No
Various	Various	0P3001	2013	Safety improvements at various statewide locations. Funded by Repeat Offender funds. Reason(s): The project was added to address emerging safety needs.	\$61,030	No

RSMo 21.795.3(2)

NOMO 21.793.3(2)						anus)
County	Route	Job Number	Current SFY Award Date	Description of Improvement / Location	Estimate	'92 Plan
Various	Various	0P3004	2013	Improvements at various statewide locations. Cost Share/Economic Development funds.	\$186,183	No
				Reason(s): The project was added to provide improvements at various statewide locations.		
Various	Various	0P3009	2015	Safety improvements at various statewide locations. Funded by High Risk Rural Roads funds.	\$2,337	No
				Reason(s): The project was added to provide safety improvements at various statewide locations.		
Various	Various	9P2261F	2013	Safety improvements at various statewide locations. Funded by High Risk Rural Roads Program funds.	\$100	No
				Reason(s): The project was added due to splitting projects. Split from project 9P2261.		
Various	Various	9P2263C	2013	Safety improvements at various statewide locations. Funded by Open Container Program funds.	\$377	No
				Reason(s): The project was added due to splitting projects. Split from project 9P2263.		
Various	Various	9P2264H	2014	Improve guardrail on divided highway medians at various bridge locations within the Southeast District. Funded by Open Container Program Funds.	\$1,138	No
				Reason(s): The project was added due to splitting projects. Split from project 9P2264.		

RSMo 21.795.3(2)

(Dollars III Thou					III IIIOUSaliūs)		
Route	Job Number	Current SFY Award Date	Description of Improvement / Location	Estimate	'92 Plan		
Various	9P2264S	2014	Signing and striping improvements at various intersections in the Southeast District. Funding from Open Container funds. Reason(s): The project was added due to splitting projects. Split from project 9P2264.	\$311	No		
Various	9P3001	2013	On-call work zone enforcement at various locations in Southeast District.	\$25	No		
			Reason(s): The project was added to provide for safer work zones in the Southeast District.				
Various	9P3009	2013	Job Order Contracting for guard cable and guardrail repair throughout the Southeast District.	\$539	No		
			Reason(s): The project was added to provide guard cable and guardrail repair on various routes.				
Various	9\$3010	2015	Intersection improvements at various locations.	\$5,106	No		
			Reason(s): The project was added to provide intersection improvements at various locations.				
Various	9S3014	2015	Pavement improvements on various routes in various counties in the Southeast District.	\$13,907	No		
			Reason(s): The project was added to improve various pavements.				
	Various Various Various	Various 9P3001 Various 9P3009 Various 9S3010	Number Award Date Various 9P2264S 2014 Various 9P3001 2013 Various 9P3009 2013 Various 9S3010 2015	Route Number Job Number Current SFY Award Date Description of Improvement / Location Various 9P2264S 2014 Signing and striping improvements at various intersections in the Southeast District. Funding from Open Container funds. Various 9P3001 2013 On-call work zone enforcement at various locations in Southeast District. Various 9P3009 2013 Job Order Contracting for guard cable and guardrail repair throughout the Southeast District. Various 9P3009 2013 Job Order Contracting for guard cable and guardrail repair throughout the Southeast District. Various 9S3010 2015 Intersection improvements at various locations. Various 9S3014 2015 Intersection improvements at various routes in various counties in the Southeast District. Various 9S3014 2015 Pavement improvements on various routes in various counties in the Southeast District.	Route Number Job Number Current SFY Award Date Description of Improvement / Location Estimate Various 9P2264S 2014 Signing and striping improvements at various intersections in the Southeast District. Funding from Open Container funds. \$311 Various 9P3001 2013 On-call work zone enforcement at various locations in Southeast District. \$25 Various 9P3009 2013 Job Order Contracting for guard cable and guardrail repair throughout the Southeast District. \$539 Various 9S3010 2015 Intersection improvements at various locations. \$5,106 Various 9S3014 2015 Pavement improvements on various routes in various counties in the Southeast District. \$13,907 Various 9S3014 2015 Pavement improvements on various routes in various counties in the Southeast District. \$13,907		

RSMo 21.795.3(2)

NOMO 21.7 93.3(2)						arius)
County	Route	Job Number	Current SFY Award Date	Description of Improvement / Location	Estimate	'92 Plan
Wayne	67	9P3000	2012	Repair slides in various locations from Frazier Creek in Wayne County to Rte. O in Butler County.	\$2,241	No
				Reason(s): The project was added to repair several landslides.		
Wayne	Т	9\$3003	2012	Reconstruct roadway from 0.5 mile south of Lake Wappapello Dam.	\$2,005	No
				Reason(s): The project was added to improve pavement damage due to flooding.		
Wayne	Z	9S3013	2015	Bridge improvements over McGee Creek. Project involves Bridge R0418.	\$618	No
				Reason(s): The project was added to improve the bridge condition.		
Wright	60	9P3004	2015	Pavement improvements from Webster County to Route 95.	\$12,391	No
				Reason(s): The project was added to improve the pavement.		
Wright	F	9L1205C	2012	Pavement improvements from Rte. V to Rte. EE.	\$217	No
				Reason(s): The project was added to improve the pavement.		

RSMo 21.795.3(2)

(Dollars in Thousands)

County		Job Current SFY umber Award Date	Description of Improvement / Location	Estimate	'92 Plan
--------	--	----------------------------------	---------------------------------------	----------	----------

Count of Projects: 430 \$1,302,354

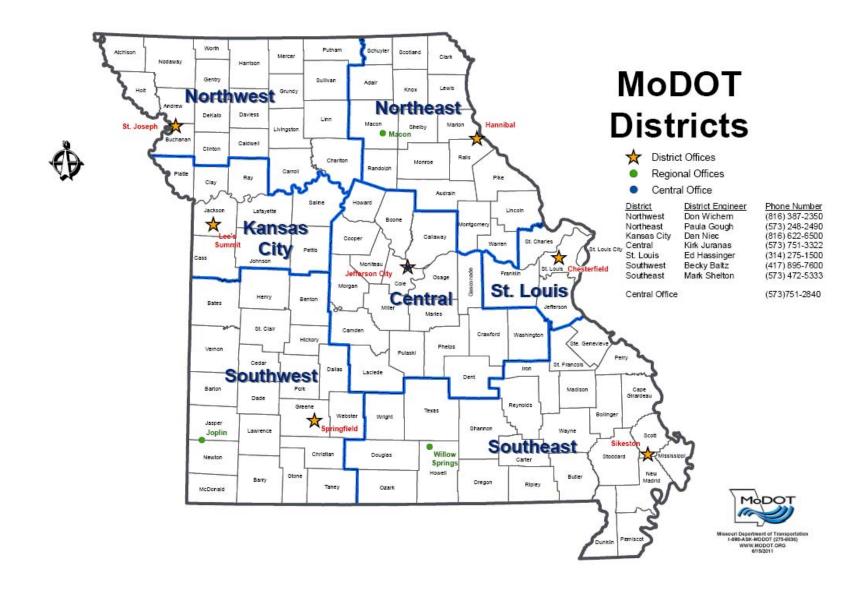
Highway and Bridge Construction Schedule RSMo 21.795.2(3)

Introduction

The information in this section is in accordance with the highlighted portion in the following section of the reporting statute. "(3) The proposed allocation and expenditure of moneys and the proposed work plan for the current fiscal year, at least the next four years, and for any period of time expressed in any public transportation plan approved by either the general assembly or by the voters of Missouri. This proposed allocation and expenditure of moneys shall include the amounts of proposed allocation and expenditure of moneys in each of the categories listed in subdivision (1) of this subsection;" Section 21.795.2(3), RSMo (A.L. 2009 H.B. 752)

MoDOT has proposed a specific plan for highway construction covering the next five years. The plan relies only on currently anticipated revenues, and it specifies projects assumed to be placed under contract or authorized for right-of-way acquisition in the state fiscal years 2013 through 2017. As each year of the plan is completed, a new year is added. This plan also includes other modes of transportation.

The 2013–2017 STIP incorporates new projects in 2017. This happens each year – as one year of projects is completed, another year is added. The construction schedule identifies all projects located on the state system.



Missouri Department of Transportation Contact Information

Central Office

Mr. Kevin Keith, Director P.O. Box 270 Jefferson City, MO 65102-0270 Tel.: 1-888-ASK-MoDOT

Fax: 573-751-6555 www.modot.org

Northeast District

Ms. Paula Gough, District Engineer 1711 South Highway 61 P.O. Box 1067 Hannibal, MO 63401-1067

Tel.: 573-248-2490 Fax: 573-248-2467

St. Louis District

Mr. Ed Hassinger, District Engineer 1590 Woodlake Drive Chesterfield, MO 63017-5712

Tel.: 314-275-1500 Fax: 314-340-4119

Transportation Planning

Ms. Machelle Watkins, Trans. Planning Director P.O. Box 270 Jefferson City, MO 65102-0270

Tel.: 573-526-1374 Fax: 573-526-8052

Kansas City District

Mr. Dan Niec, District Engineer 600 Northeast Colbern Road Lee's Summit. MO 64086-4712

Tel.: 816-622-6500 Fax: 816-622-0699

Southwest District

Ms. Becky Baltz, District Engineer 3025 East Kearney Street P.O. Box 868 Springfield, MO 65801-0868

Tel.: 417-895-7600 Fax: 417-895-7711

Northwest District

Mr. Don Wichern, District Engineer 3602 North Belt Highway St. Joseph, MO 64506-1399

Tel.: 816-387-2350 Fax: 816-387-2359

Central District

Mr. David Silvester, District Engineer 1511 Missouri Boulevard P.O. Box 718 Jefferson City, MO 65102-0718

Tel.: 573-751-3322 Fax: 573-522-1059

Southeast District

Mr. Mark Shelton, District Engineer 2675 North Main Street P.O. Box 160 Sikeston, MO 63801-0160

Tel.: 573-472-5333 Fax: 573-472-5351

Regional Planning Commissions and Metropolitan Planning Organizations Contact Information

Boonslick Regional Planning Commission

Mr. Steve Etcher Executive Director 111 Steinhagen P.O. Box 429

Warrenton, MO 63383-0429

Tel.: 636-456-3473 Fax: 636-456-2329

Email: etcher@boonslick.org

Columbia Area Transportation Study Organization

Mr. Tim Teddy Director of Planning and Development City of Columbia

701 East Broadway, City Building P.O. Box 6015

Columbia, MO 65205-6015

Tel.: 573-874-7239 Fax: 573-874-7546

Email: ttteddy@gocolumbiamo.org

Harry S Truman Coordinating Council

Mr. Harry Rogers Executive Director 800 E. Pennell

Carl Junction, MO 64834-9502

Tel.: 417-649-6400 Fax: 417-649-6409

Email: hrogers@hstcc.org

Bootheel Regional Planning and Economic Development Commission

Mr. Stephen Duke Executive Director 105 E. North Main Dexter, MO 63841-1770 Tel.: 573-614-5178

Fax: 573-614-5182

Email: sduke@newwavecomm.net

East-West Gateway Council of Governments

Mr. Ed Hillhouse Executive Director

One Memorial Drive, Suite 1600

St. Louis, MO 63102-2451

Tel.: 314-421-4220 Fax: 314-421-6120

Email: Ed.Hillhouse@ewgateway.org

Joplin Area Transportation Study Organization

Mr. Troy Bolander Planning & Community Development

Manager City of Joplin 602 South Main Street Joplin, MO 64801-2316 Tel.: 417-624-0820, ext. 510

Fax: 417-625-4738

Email: tbolande@joplinmo.org

Capital Area Metropolitan Planning Organization

Ms. Janice McMillan

Director of Planning & Protective Services

City of Jefferson

320 East McCarty Street

Jefferson City, MO 65101-3198

Tel.: 573-634-6410 Fax: 573-634-6457

Email: jmcmillan@jeffcitymo.org

Green Hills Regional Planning Commission

Mr. Randy Railsback Executive Director 1104 Main Street P.O. Box 28

Trenton, MO 64683-0028

Tel.: 660-359-5636 Fax: 660-359-3096

Email: randy@ghrpc.org

Kaysinger Basin Regional Planning

Commission
Mr. Avistin M

Mr. Austin Mount Executive Director 908 North 2nd Street Clinton, MO 64735-1453

Tel.: 660-885-3393 Fax: 660-885-4166

Email: austin@kaysinger.com

Regional Planning Commissions and Metropolitan Planning Organizations Contact Information

Lake of the Ozarks Council of Local Governments

Ms. Deborah K. Rathert Executive Director P.O. Box 3553

Camdenton, MO 65020-3553

Tel.: 573-346-5692 Fax: 573-346-9686

Email: Debbie.rathert@loclg.org

Mid-America Regional Council

Mr. David Warm Executive Director 600 Broadway, Suite 200 Kansas City, MO 64105-1659

Tel.: 816-474-4240 Fax: 816-421-7758

Email: dwarm@marc.org

Northeast Missouri Regional Planning Commission

Mr. David Davison Executive Director 326 E. Jefferson Street

P.O. Box 248

Memphis, MO 63555-0248

Tel.: 660-465-7281 Fax: 660-465-7163

Email: davedavison@nemorpc.org

Mark Twain Regional Council of Governments

Ms. Robin Fitzgerald Executive Director 42494 Delaware Lane Perry, MO 63462-2129 Tel.: 573-565-2203 Fax: 573-565-2205

Email: fitzgeraldcog@rallstech.com

Mid-Missouri Regional Planning Commission

Mr. Edward Siegmund Executive Director 206 E. Broadway P.O. Box 140

Ashland, MO 65010-0140

Tel.: 573-657-9779 Fax: 573-657-2829

Email: edwardsiegmund@mmrpc.org

Northwest Missouri Regional Council of Governments

Mr. Tye Parsons Executive Director 114 West 3rd Street

Maryville, MO 64468-2237

Tel.: 660-582-5121 Fax: 660-582-7264

Email: tye@nwmorcog.org

Meramec Regional Planning

Commission

Ms. Bonnie Prigge Executive Director 4 Industrial Drive

St. James, MO 65559-1689

Tel.: 573-265-2993 Fax: 573-265-3550

Email: BPrigge@meramecregion.org

Mo-Kan Regional Council

Mr. Tom Bliss Executive Director 224 N. 7th St.

St. Joseph, MO 64501-2309

Tel.: 816-233-3144 Fax: 816-233-8498 Email: tom@mo-kan.org

Ozark Foothills Regional Planning

Commission

Ms. Felicity Brady Executive Director 3019 Fair Street

Poplar Bluff, MO 63901-7044

Tel.: 573-785-6402 Fax: 573-686-5467

Email: felicity@ofrpc.org

Regional Planning Commissions and Metropolitan Planning Organizations Contact Information

Ozarks Transportation Organization

Mrs. Sara Fields Executive Director 205 Park Central East, Suite 205 Springfield, MO 65806-1308

Tel.: 417-865-3042 Fax: 417-862-6013

Email:sfields@ozarkstransportation.org

South Central Ozark Council of Governments

Mr. Johnny Murrell Executive Director 4407 County Road 2340 P.O. Box 100

Pomona, MO 65789-0100

Tel.: 417-256-4226 Fax: 417-256-6188

Email: jmurrell@scocog.org

Pioneer Trails Regional Planning Commission

Mr. Randy White Executive Director 802 S. Gordon St., Room 102

P.O. Box 123

Concordia, MO 64020-0123

Tel.: 660-463-7934 Fax: 660-463-7944

Email: randy@trailsrpc.org

Southeast Missouri Regional Planning and Economic Development Commission

Mr. Chauncey Buchheit Executive Director 1 West St. Joseph Street

P.O. Box 366

Perryville, MO 63775-0366

Tel.: 573-547-8357 Fax: 573-547-7283

Email: cbuchheit@semorpc.org

St. Joseph Area Transportation Study Organization

Mr. Andy Clements

Asst. Director of Public Works &

Transportation

City of St. Joseph, City Hall 1100 Frederick Avenue St. Joseph, MO 64501-2377

Tel.: 816-271-4653 Fax: 816-271-5355

Email: aclements@ci.st-joseph.mo.us

Southwest Missouri Council of Governments

Ms. Diane May Executive Director 901 S. National Avenue Springfield, MO 65897-0027

Tel.: 417-836-6900 Fax: 417-836-4146

Email: dianemay@missouristate.edu

Glossary of Acronyms

Document Acronyms

TEA-21 Transportation Efficiency Act for the Twenty-first Century

MPO Metropolitan Planning Organization
TMA Transportation Management Area

STIP Statewide Transportation Improvement Program

STP Surface Transportation Program
TIP Transportation Improvement Program
LRTP Long-Range Transportation Plan

SFY State Fiscal Year (ex. July 2000 - June 2001)

FFY Federal Fiscal Year (ex. October 2000 - September 2001)

ITS Intelligent Transportation System FHWA Federal Highway Association

DEMO Demonstration R/W Right of Way

PE Preliminary Engineering

DED Department of Economic Development

CE Construction Engineering

Federal Funding Category Acronyms

NHS National Highway System STP Surface Transportation Program

MPO Acronyms

CATSO Columbia Area Transportation Study Organization

EWGCC East-West Gateway Coordinating Council
JATSO Joplin Area Transportation Study Organization

MARC Mid-America Regional Council

SATSO Springfield Area Transportation Study Organization SJATS St. Joseph Area Transportation Study Organization





					YEAR PROJECT	
				Prior Prog.	7/2012- 6/2013	7/2013- 6/2017
County: Buchanan Route: US 169 Anticipated Federal Category:	Job No: N.H.S.	1U0752	Scoping for congestion and pavement improvements from I-29 south interchange to Rte. AC in St. Joseph. AC-State State Local 12 3 0 Future Cost: $5,001 - 10,000$	32	5	10
County: Buchanan Route: IS 29 Anticipated Federal Category:	Job No: N.H.S.	112203	Scoping for interchange improvements at Rte. 169 (Belt Hwy.) South, in St. Joseph. AC-State State Local 12 3 0 Future Cost: 10,001 - 15,000	11	5	10
County: Buchanan Route: US 36 Anticipated Federal Category:	Job No: N.H.S.	1P0862	Scoping for pavement improvements from Missouri River bridge to 0.75 mile east of Rte. AC in St. Joseph. AC-State State Local 4 1 0 Future Cost: 2,001 - 5,000	10	5	0
County: Buchanan Route: RT AC Anticipated Federal Category:	Job No: S.T.P.	153030	Scoping for interchange improvements at intersection with US 36 in St. Joseph. AC-State State Local 8 2 0 Future Cost: 2,001 - 5,000	0	5	5
County: Buchanan Route: RT DD Anticipated Federal Category:	Job No: Bridge	152192	Scoping for bridge improvements over I-29, 1 mile east of Rte. 371, near Faucett. Fed State Local 4 1 0 Future Cost: 2,001 - 5,000	1	5	0
County: Carroll Route: US 24 Anticipated Federal Category:	Job No: S.T.P.	2P2211	Scoping for pavement improvements from 1.9 miles east of Rte. 41 near Dewitt to Rte. 5 in Keytesville. AC-State State Local 4 1 0 Future Cost: 2,001 - 5,000	21	5	0
County: Chariton Route: US 24 Anticipated Federal Category:	Job No: S.T.P.	1P3005	Scoping for pavement improvements from Rte. 5 in Keytesville to Randolph County line. AC-State State Local 4 1 0 Future Cost: 1,001 - 2,000	0	5	0
County: Chariton Route: US 24 Anticipated Federal Category:	Job No: Bridge	2P2183	Scoping for bridge improvements over Middle Fork Chariton River and the overflow 1.5 miles east of Rte. 129 near Salisbury. Fed State Local 4 1 0 Future Cost: 2,001 - 5,000	20	5	0
County: Chariton Route: RT PP Anticipated Federal Category:	Job No: Bridge	2S2205	Scoping for bridge improvements over Middle Fork Chariton River 1.4 miles east of Salisbury. Fed State Local 4 1 0 Future Cost: 301 - 1,000	64	5	0



		STATE FISCAL	YEAR PROJEC	
		Prior Prog.	7/2012- 6/2013	7/2013- 6/2017
County: Clinton Route: IS 35 Job No: 1I301 Anticipated Federal Category: I/M	Scoping for pavement improvements from north of Rte. 116 to Clay County line near Holt. AC-State State Local 4 1 0 Future Cost: 5,001 - 10,000	0	5	0
County: Dekalb Route: US 36 Job No: 1P08 ; Anticipated Federal Category: Bridge	Scoping for bridge improvements and interchange revisions at intersection with I-35 in Cameron. Fed State Local 8 2 0 Future Cost: 2,001 - 5,000	16	5	5
County: Dekalb Route: US 36 Job No: 1P09 1 Anticipated Federal Category: N.H.S.	Scoping for pavement improvements from Rte. C to Caldwell County line in Cameron. AC-State State Local 4 1 0 Future Cost: 2,001 - 5,000	5	5	0
County: Gentry Route: US 136 Job No: 1P30(Anticipated Federal Category: S.T.P.	Scoping for pavement improvements from 1.1 miles east of Rte. 169 to 0.5 miles west of Rte. C in Albany. AC-State State Local 4 1 0 Future Cost: 301 - 1,000	0	5	0
County: Holt Route: IS 29 Job No: 1I301 Anticipated Federal Category: I/M	Scoping for pavement improvements from Rte. 118 to Rte. 159 near Mound City. AC-State State Local 4 1 0 Future Cost: 2,001 - 5,000	0	5	0
County: Holt Route: IS 29 Job No: 1I302 Anticipated Federal Category: I/M	Scoping for bridge improvements over the Nodaway River in the southbound lane, 0.8 miles south of Rte. 59, near Oregon. AC-State State Local 4 1 0 Future Cost: 1.001 - 2.000	0	5	0
County: Various Route: Various Job No: 1S30 3 Anticipated Federal Category: State	Surveying to sell excess right of way parcels at various locations in the Northwest District. Fed State Local 0 50 0 Future Cost: 0	0	50	0
County: Worth Route: MO 246 Job No: 1S10 4 Anticipated Federal Category: Bridge	Scoping for bridge improvements over the Platte River, 1 mile east of Rte. 46, near Sheridan. Fed State Local 4 1 0 Future Cost: 1,001 - 2,000	11	5	0
County: Worth Route: MO 46 Job No: 15222 Anticipated Federal Category: Bridge	Scoping for bridge improvements over Middle Fork of the Grand River, 0.2 mile west of Rte. A near Sheridan. Fed State Local 4 1 0 Future Cost: 1,001 - 2,000	5	5	0
	AC-State Fed State Local 64 28 73 0 District Engineering Total:	196	135	30



Transportation Planning

2013 - 2017 Scoping and Design Projects

		2013	2014	2015	2016	2017
	State	67	6	0	0	0
	AC-State	44	20	0	0	0
	Local	0	0	0	0	0
	Sub-total State	111	26	0	0	0
Federal						
	Sub-total Federal	24	4	0	0	0
	Grand Total	135	30	0	0	0





			YEAR PROJECT	
		Prior Prog.	7/2012- 6/2013	7/2013- 6/2017
County: Adair Route: BU 63 Job No: 2P2215 Anticipated Federal Category: S.T.P.	Scoping for pavement improvements from Rte. 6 West junction to Rte. 6 East junction in Kirksville.	10	2	0
County: Audrain Route: MO 22 Job No: 3P2207 Anticipated Federal Category: S.T.P.	Scoping for pavement improvements 0.1 mile west of Rte. E in Audrain County, near Mexico to 0.3 mile east of Rte. 63 in Randolph County. AC-State State Local 0 0 Future Cost: 2,001 - 5,000	69	2	0
County: Audrain Route: US 54 Job No: 3P2205 Anticipated Federal Category: N.H.S.	Scoping for pavement improvements from Rte. J, in Mexico, to Rte. 19 North junction, near Laddonia. AC-State State Local 2 0 0 Future Cost: 301 - 1,000	11	2	0
County: Audrain Route: RT J Job No: 253004 Anticipated Federal Category: Bridge	Scoping for bridge replacement over Littleby Creek 0.2 mile west of Rte. O near Rush Hill. Fed State Local 2 0 0 Future Cost: 301 - 1,000	0	2	0
County: Clark Route: RTY Job No: 352220 Anticipated Federal Category: Bridge	Scoping for bridge improvements over Honey Creek 1.3 miles west of Rte. 81 near Kahoka. Fed State Local 2 0 0 Future Cost: 301 - 1,000	0	2	0
County: Knox Route: MO 6 Job No: 3P2151 Anticipated Federal Category: S.T.P.	Scoping for pavement and shoulder treatment from Rte. 15 north junction in Knox County east to Rte. 61 in Marion County. AC-State State Local 2 0 0 Future Cost: 2,001 - 5,000	26	2	0
County: Lincoln Route: US 61 Job No: 3P0596B Anticipated Federal Category: N.H.S.	Scoping for corridor improvements from Rte. KK South junction in Lincoln County, south to Rte. A in St. Charles County. AC-State State Local 2 0 0 Future Cost: 50,001 - 75,000	85	2	0
County: Lincoln Route: US 61 Job No: 3P2213 Anticipated Federal Category: Bridge	Scoping for bridge improvements on northbound and southbound lanes over Cuivre River 1.7 miles north of Rte. 47, near Troy. Potential design/build project. Fed State Local 2 0 0 Future Cost: 10,001 - 15,000	225	2	0





				STATE FISCAL	YEAR PROJECT	
				Prior Prog.	7/2012- 6/2013	7/2013- 6/2017
County: Lincoln Route: RT CC Anticipated Federal Category:	Job No: Bridge	352183	Scoping for bridge improvements over Bryant's Creek 3.6 miles west of Rte. 79. Fed State Local 1 0 0	13	0	1
County: Lincoln			Future Cost: 301 - 1,000 Scoping for bridge replacement over King's Lake 1.9 miles east of Rte. 79 near Elsberry.	0	2	0
Route: RT M Anticipated Federal Category:	•	253005	Fed State Local 2 0 0 Future Cost: 301 - 1,000			
County: Lincoln Route: RT MM Anticipated Federal Category:	Job No: Bridge	3S2184	Scoping for bridge improvements over Crooked Creek 1.5 miles south of Rte. C. Fed State Local 2 0 0 Future Cost: 301 - 1,000	32	2	0
County: Macon Route: US 63 Anticipated Federal Category:	•	2P2216	Scoping for pavement improvements on Rte. 63 and Bus. 36 in Macon. AC-State State Local 2 0 0 Future Cost: 1,001 - 2,000	12	2	0
County: Marion Route: MO 168 Anticipated Federal Category:	-	352216	Scoping for bridge improvements over Clear Creek 1.7 miles west of Rte. 61 near Hannibal. Fed State Local 2 0 0 Future Cost: 301 - 1,000	73	2	0
County: Marion Route: US 24 Anticipated Federal Category:		3P2215	Scoping for access improvements from Rte. 168 to Bus. 61 at Palmyra. AC-State State Local 2 0 0 Future Cost: 2,001 - 5,000	25	2	0
County: Marion Route: US 61 Anticipated Federal Category:	•	3P2226	Scoping for pavement improvements from 0.4 mile north of Rte. 168 to just north of Warren Barrett Drive in Hannibal. AC-State State Local 2 0 0 Future Cost: 1,001 - 2,000	23	2	0
County: Marion Route: US 61 Anticipated Federal Category:	•	3P0426	Scoping for Hannibal Expressway from Rte. F in Marion County to south of Rte. M in Ralls County. AC-State State Local 8 2 0 Future Cost: 25,001 - 50,000	281	10	0
County: Montgomery Route: MO 161 Anticipated Federal Category:	Job No: Bridge	352217	Scoping for bridge improvements over I-70 near Mineola. Fed State Local 2 0 0 Future Cost: 301 - 1,000	0	2	0

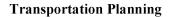




P.O. Box 270 Jefferson City, MO 65102

STATE FISCAL YEAR PROJECT BUDGETING

			(ENGINEERING	
		Prior Prog.	7/2012- 6/2013	7/2013- 6/2017
County: Pike Route: US 54 Job No: 3P2209	Environmental Impact Statement and Location Study for Champ Clark bridge over Mississippi River at Louisiana. Potential design/build project.	5	125	125
Anticipated Federal Category: Bridge	Fed State Local 200 50 0 Future Cost: 1 - 300			
County: Pike Route: MO 79 Job No: 3P2201 Anticipated Federal Category: Bridge	Scoping for bridge improvements over Big Calumet Creek 0.6 mile south of Rte. N, near Clarksville. Fed State Local 2 0 0 Future Cost: 1,001 - 2,000	129	2	0
County: Pike Route: RT C Job No: 352219 Anticipated Federal Category: Bridge	Scoping for bridge improvements over Crooked Branch 2.4 miles west of Rte. E near Frankford. Fed State Local 2 0 0 Future Cost: 301 - 1,000	0	2	0
County: Ralls Route: US 61 Job No: 3P2206 Anticipated Federal Category: N.H.S.	Scoping for pavement improvements on northbound and southbound lanes from Warren Barrett Drive in Hannibal to 0.5 mile south of Rte. 19 near New London. AC-State State Local 2 0 0 Future Cost: 2,001 - 5,000	83	2	0
County: Ralls Route: US 61 Job No: 3P2234 Anticipated Federal Category: Bridge	Scoping for bridge improvements on northbound lanes over Salt River 0.1 mile south of Rte. O, near New London. Fed State Local 1 0 0 Future Cost: 1,001 - 2,000	70	0	1
County: Randolph Route: US 63 Job No: 2P2201 Anticipated Federal Category: N.H.S.	Scoping for a new median opening at the County Road 1635 and Rte. 63 north of Cairo 0.5 miles. AC-State State Local 2 0 0 Future Cost: 1 - 300	14	2	0
County: Randolph Route: US 63 Job No: 2P2213 Anticipated Federal Category: N.H.S.	Scoping for pavement improvements from the Boone County line to Moberly. AC-State State Local 2 0 0 Future Cost: 2,001 - 5,000	35	2	0
County: Randolph Route: BU 63 Job No: 2P2214 Anticipated Federal Category: S.T.P.	Scoping for pavement improvements from south of Rte. 63 to south of Rte. EE in Moberly. AC-State State Local 2 0 0 Future Cost: 301 - 1,000	7	2	0





							STATE FISCAL	YEAR PROJEC	
							Prior Prog.	7/2012- 6/2013	7/2013- 6/2017
County: Schuyler Route: US 63 Job No: 2P219	Scoping for bridge improve Lancaster.	ments ove	er North For	k Middle Fabit	ıs River 1.6 miles no	rth of Rte. 136 near	10	2	0
Anticipated Federal Category: Bridge			Fed 2		State 0	Local 0			
					v	Future Cost: 301 - 1,000			
County: Schuyler	Scoping for pavement impr	ovements				Υ 1	4	2	0
Route: US 63 Job No: 2P221 Anticipated Federal Category: N.H.S.	2		AC-Sta	te	State 0	Local 0			
which pared rederal editegory. 14.11.5.						Future Cost: 1,001 - 2,000			
County: Schuyler Route: RT M Job No: 2S220	Scoping for bridge improve involves bridge P0398.	ments ove	er South For	k North Fabius	River 4 miles north	of Glenwood. Project	50	2	0
Anticipated Federal Category: Bridge	,		Fed		State	Local			
			2		0	0 Future Cost: 301 - 1,000			
County: Scotland	Scoping for bridge improve	ments ove	er South Wy	aconda River 2	.4 miles west of Rte	•	62	2	0
Route: RT C Job No: 3S218	6		Fed 2		State	Local			
Anticipated Federal Category: Bridge			2		U	Future Cost: 301 - 1,000			
County: Various	Surveying to sell excess righ	nt of way p		Northeast Di			0	25	0
Route: Various Job No: 2P300	7		Fed 0		State 25	Local 0			
Anticipated Federal Category: State			Ů			Future Cost: 0			
County: Various	Scoping for statewide analy	sis of drin		nd waste wate		Local	152	0	1
Route: Various Job No: 3022 Anticipated Federal Category: State	12		Fed 0		State 1	Local 0			
· · · · · · · · · · · · · · · · · · ·						Future Cost: 0			
County: Warren Route: MO 94 lob No: 2520 0	Scoping for bridge replacer	nent. over	Koch's Cree Fed	ek 0.3 mile sou	th of Rte. N near Ma State	arthasville. Local	0	2	0
Route: MO 94 JOD NO: 25200 Anticipated Federal Category: Bridge	0		2		0	0			
						Future Cost: 301 - 1,000			
County: Warren Route: MO 94	Scoping for bridge improve	ments ove	er Lost Creel Fed	c 3.2 miles east	of Rte. B. State	Local	5	2	0
Anticipated Federal Category: Bridge			2		0	0			
,	A.C. State	F- J	C4-4-	T1		Future Cost: 301 - 1,000			
	AC-State 34	Fed 230	State 78	Local 0	District	Engineering Total:	1,511	214	128



Transportation Planning

2013 - 2017 Scoping and Design Projects

		2013	2014	2015	2016	2017
	State	52	25	0	1	0
	AC-State	34	0	0	0	0
	Local	0	0	0	0	0
	Sub-total State	86	25	0	1	0
Federal						
	Sub-total Federal	128	100	0	2	0
	Grand Total	214	125	0	3	0



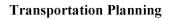


			YEAR PROJECT	
		Prior Prog.	7/2012- 6/2013	7/2013- 6/2017
County: Lafayette Route: MO 13 Job No: 4P2333 Anticipated Federal Category: N.H.S.	Scoping for roadway improvements from I-70 to the Warrensburg north loop. AC-State State Local 8 2 0 Future Cost: 25,001 - 50,000	16	10	0
County: Lafayette Route: IS 70 Job No: 3I3010 Anticipated Federal Category: Bridge	Scoping for bridge improvements at Rte. E. Involves bridge A0077. Fed State Local 8 2 0 Future Cost: 1,001 - 2,000	0	10	0
County: Lafayette Route: IS 70 Job No: 4I2001 Anticipated Federal Category: I/M	Scoping for pavement improvements from Rte. 13 to just east of Rte. Y. AC-State State Local 15 2 0 Future Cost: 10,001 - 15,000	0	17	0
County: Pettis Route: US 50 Job No: 5P0626 Anticipated Federal Category: N.H.S.	Scoping for future corridor improvements from the city of Sedalia to west of Syracuse. $\begin{array}{cccc} AC\text{-State} & State & Local \\ 20 & 5 & 0 \\ & & & & \text{Future Cost: } \textbf{25,001 - 50,000} \end{array}$	125	25	0
County: Saline Route: IS 70 Job No: 3I3007 Anticipated Federal Category: Bridge	Scoping for bridge improvements over the Blackwater River. Involves bridges A0207 and G0518. Fed State Local 4 1 0 Future Cost: 2,001 - 5,000	0	5	0
County: Saline Route: IS 70 Job No: 313009 Anticipated Federal Category: Bridge	Scoping for bridge improvements at Rte. 65. Involves bridge A0203. Fed State Local 4 1 0 Future Cost: 1,001 - 2,000	0	5	0
County: Saline Route: RT YY Job No: 3S3003 Anticipated Federal Category: Bridge	Scoping for bridge improvements over Crooked Creek and the west fork of Finney Creek. Involves bridges N0045 and N0046. Fed State Local 4 1 0 Future Cost: 1,001 - 2,000	0	5	0
County: Various Route: Various Anticipated Federal Category: State	Surveying to sell excess right-of-way parcels in the rural Kansas City District. Fed State Local 0 25 Future Cost: 0	100	25	0
	AC-State Fed State Local 43 20 39 0 District Engineering Total:	241	102	0




Transportation Planning

		2013	2014	2015	2016	2017
	State	39	0	0	0	0
	AC-State	43	0	0	0	0
	Local	0	0	0	0	0
	Sub-total State	82	0	0	0	0
Federal						
	Sub-total Federal	20	0	0	0	0
	Grand Total	102	0	0	0	0



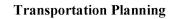


			YEAR PROJECT	
		Prior Prog.	7/2012- 6/2013	7/2013- 6/2017
County: Cass Route: US 71 Job No: 4I2291 Anticipated Federal Category: N.H.S.	Scoping for capacity improvements from 155th Street to North Cass Parkway in Belton. AC-State State Local 10 2 0 Future Cost: 15,001 - 25,000	30	12	0
County: Cass Route: US 71 Job No: 4P2247 Anticipated Federal Category: N.H.S.	Scoping for interchange improvements at 211th Street from Rte. Y to Rte. J in Peculiar. Fed State Local 960 240 0 Future Cost: 10,001 - 15,000	10	1,200	0
County: Cass Route: RT E Job No: 452280 Anticipated Federal Category: S.T.P.	Scoping for railroad crossing improvements at Union Pacific Railroad in Strasburg.	923	12	0
County: Clay Route: US 169 Job No: 4P2254 Anticipated Federal Category: State	Scoping for consultant engineering investigation/inspection of mine under roadway. Fed State Local 0 2 0 Future Cost: 2,001 - 5,000	72	2	0
County: Clay Route: MO 210 Job No: 4U1114 Anticipated Federal Category: S.T.P.	Scoping for capacity improvements from west of Eldon Road to east of Rte. 291. AC-State State Local 4 1 0 Future Cost: 15,001 - 25,000	791	5	0
County: Clay Route: IS 35 Job No: 4I2006 Anticipated Federal Category: I/M	Scoping to determine need for interchange south of Rte. 92 at 19th Street. AC-State State Local 4 1 0 Future Cost: 10,001 - 15,000	5	5	0
County: Clay Route: IS 35 Job No: 4I3005 Anticipated Federal Category: I/M	Scoping for interchange, ramp and auxiliary lane improvements from the I-435 interchange to the Pleasant Valley Road/South Liberty Parkway/US 69 interchange. Potential design/build project. AC-State State Local 22 3 0 Future Cost: 15,001 - 25,000	0	25	0
County: Clay Route: IS 35 Job No: 4I3005B Anticipated Federal Category: I/M	Scoping for interchange and ramp improvements at the Pleasant Valley Road/South Liberty Parkway/US 69 interchange. AC-State State Local 13 2 0 Future Cost: 15,001 - 25,000	12	15	0
County: Clay Route: IS 35 Job No: 4I3023 Anticipated Federal Category: Bridge	Scoping for bridge improvements over Poe Street in the city of Claycomo. Involves twin bridges L0759. Fed State Local 4 1 0 Future Cost: 2,001 - 5,000	0	5	0



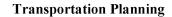


			1	YEAR PROJECT	T BUDGETING
			Prior Prog.	7/2012- 6/2013	7/2013- 6/2017
County: Clay Route: IS 35 Job No: 4I3026 Anticipated Federal Category: Bridge	Scoping for bridge improvements at US 69 in the city of Liberty. Involv Fed 4	es twin bridges A0677. State Local 1 0 Future Cost: 1,001 - 2,00	0	5	0
County: Clay Route: IS 435 Job No: 4I1980 Anticipated Federal Category: N.H.S.	Scoping for ramp improvements at Rte. 210. AC-State 7	State Local 2 0 Future Cost: 1 - 30	11	9	0
County: Jackson Route: US 24 Job No: 4P3015 Anticipated Federal Category: Bridge	Scoping for bridge improvements at various locations. Fed 8	State Local 2 0 Future Cost: 2,001 - 5,00	0	10	0
County: Jackson Route: IS 435 Job No: 412337 Anticipated Federal Category: I/M	Scoping for corridor improvements from the Manchester Interchange a within the limits of Kansas City. AC-State 10	at 103rd Street to just west of Rte. 71 State Local 1 0 Future Cost: 10,001 - 15,00	17	10	1
County: Jackson Route: IS 435 Job No: 4I3018 Anticipated Federal Category: I/M	Scoping for interchange improvements at 63rd Street within Kansas Cit AC-State 10	y. State Local 1 0 Future Cost: 10,001 - 15,00	0	11	0
County: Jackson Route: US 50 Job No: 4P2233 Anticipated Federal Category: S.T.P.	Scoping for intersection and outer road improvements at Todd George in Lee's Summit. AC-State 21	Road, Blackwell Road, and Smart Road State Local 5 0 Future Cost: 15,001 - 25,00	25	25	1
County: Jackson Route: US 50 Job No: 4P2292 Anticipated Federal Category: N.H.S.	Scoping for interchange improvements at Rte. 291 South junction. Invo AC-State 4	olves bridge A1483. State Local 1 0 Future Cost: 5,001 - 10,00	25	4	1
County: Jackson Route: US 50 Job No: 4P3009 Anticipated Federal Category: Bridge	Scoping for bridge improvements at Chipman Road in the city of Lee's Fed 4	Summit. State Local 1 0 Future Cost: 1,001 - 2,00	0	5	0
County: Jackson Route: IS 670 Job No: 4!1710B Anticipated Federal Category: I/M	Lighting study at Bartle Hall. Involves bridges A2482 and A3262. AC-State 5	State Local 0 0 Future Cost: 1 - 30	52	4	1





			STATE FISCAL	YEAR PROJECT	
			Prior Prog.	7/2012- 6/2013	7/2013- 6/2017
County: Jackson	2nd tier environmental impact statement from the downtown loop in Kar	nsas City to west of the I-435	1,800	400	261
Route: IS 70 Job No: 4I1486C					
Anticipated Federal Category: I/M	AC-State Sta				
	595 66	•			
		Future Cost: > 100,000			
County: Jackson	Scoping for capacity improvements from Rte. 7 in Blue Springs to Rte. F in		30	10	0
Route: IS 70 Job No: 4I2293	AC-State Sta				
Anticipated Federal Category: I/M	9 1				
		Future Cost: 50,001 - 75,000			
County: Jackson	Scoping for bridge improvements on overhead structures at various location		0	20	0
Route: IS 70 Job No: 4I3024	Fed Sta				
Anticipated Federal Category: Bridge	16 4	v			
		Future Cost: 15,001 - 25,000			
County: Platte	Scoping for bridge improvements over the Missouri River. Involves bridge		55	7	0
Route: US 69 Job No: 4P2279	Fed Sta				
Anticipated Federal Category: Bridge	6 1	· ·			
		Future Cost: 25,001 - 50,000			
County: Platte	Environmental study for bridge improvements to Fairfax bridge over the N	Missouri River. Involves bridge A0450.	0	1,000	0
Route: US 69 Job No: 4P2279B	KDOT to provide 50% of cost.				
Anticipated Federal Category: Bridge	Fed Sta				
	800 20	· ·			
		Future Cost: 301 - 1,000			
County: Platte	Scoping for roadway improvements due to flood mitigation near Route Kl		10	10	0
Route: RT B Job No: 4P3000	AC-State Sta				
Anticipated Federal Category: S.T.P.	8 2				
		Future Cost: 301 - 1,000			
County: Platte	Scoping for slide repairs near NW Bluffs Dale Drive in the city of Parkville.		0	9	0
Route: RT FF Job No: 4S3004	AC-State Sta				
Anticipated Federal Category: S.T.P.	7 2				
		Future Cost: 301 - 1,000			
County: Platte	Scoping for bridge improvements at Bee Creek. Involves bridge H0917.		8	5	0
Route: RT Z Job No: 4S2219	Fed Sta				
Anticipated Federal Category: Bridge	4 1	*			
		Future Cost: 301 - 1,000			
County: Various	Scoping for bridge improvements in Jackson and Clay Counties.		0	20	0
Route: IS 435 Job No: 4I3022	Fed Sta				
Anticipated Federal Category: Bridge	16 4	v			
		Future Cost: 15,001 - 25,000			





							STATE FISCAL YEAR PROJECT BUDGETING (ENGINEERING)		
							Prior Prog.	7/2012- 6/2013	7/2013- 6/2017
County: Various	Scoping for the Missour	Scoping for the Missouri River Bed Degradation Feasibility Study in Missouri and Kansas.					67	33	0
Route: Various Job No: 4P2343			AC-Sta	ite	State	Local			
Anticipated Federal Category: N.H.S.			26		7	0			
						Future Cost: 1 - 300			
County: Various	Surveying to sell excess	Surveying to sell excess right-of-way parcels in the urban Kansas City District.				0	25	0	
Route: Various Job No: 4P3010			Fed		State	Local			
Anticipated Federal Category: State			0		25	0			
Three pared rederat eategory.						Future Cost: 0			
	AC-State 765	Fed 1,822	State 581	Local 0	District Engi	neering Total:	3,943	2,903	265



Transportation Planning

2013 - 2017 Scoping and Design Projects

		2013	2014	2015	2016	2017
	State	555	26	0	0	0
	AC-State	526	234	0	5	0
	Local	0	0	0	0	0
	Sub-total State	1,081	260	0	5	0
Federal						
	Sub-total Federal	1,822	0	0	0	0
	Grand Total	2,903	260	0	5	0





		1	YEAR PROJECT	
		Prior Prog.	7/2012- 6/2013	7/2013- 6/2017
County: Boone Route: US 63 Job No: 5P2233 Anticipated Federal Category: N.H.S.	Scoping for safety improvements at various median crossovers from the Rte. 124 north intersection to Rte. 763. AC-State State Local 9 2 0 Future Cost: 2,001 - 5,000	10	10	1
County: Boone Route: IS 70 Job No: 512223 Anticipated Federal Category: I/M	Scoping for bridge improvements over Garth Blvd. and Rte. 763 in Columbia. Includes bridge L0846. AC-State State Local 5 1 0 Future Cost: 2,001 - 5,000	100	5	1
County: Boone Route: MO 740 Job No: 550636 Anticipated Federal Category: S.T.P.	Scoping for extension of corridor from Rte. 63 to I–70 at Lake of the Woods in Columbia. AC-State State Local 25 6 0 Future Cost: $50,001$ – $75,000$	1,528	30	1
County: Boone Route: RTZ Job No: 5S3004 Anticipated Federal Category: S.T.P.	Scoping for capacity improvements from St. Charles Road to I-70. AC-State State Local 5 1 0 Future Cost: 1,001 - 2,000	0	5	1
County: Callaway Route: IS 70 Job No: 510972 Anticipated Federal Category: I/M	Scoping for pavement improvements on the westbound lanes from the Rte. D overpass, 2 miles west of Williamsburg, to Auxvasse Creek. AC-State State Local 5 1 0 Future Cost: 2,001 - 5,000	52	5	1
County: Callaway Route: US 54 Job No: 5P2161 Anticipated Federal Category: S.T.P.	Environmental and location study for new corridor southwest of Fulton. Led and Funded by Ameren UE. AC-State State Local 9 2 0 Future Cost: 25,001 - 50,000	25	10	1
County: Cole Route: RT B Job No: 5S2234 Anticipated Federal Category: Safety	Scoping for safety improvements at the intersection of Rte. M and Rte. W in Wardsville. Fed State Local 10 1 0 Future Cost: 301 - 1,000	15	10	1
County: Cooper Route: IS 70 Job No: 513000 Anticipated Federal Category: Bridge	Scoping for bridge improvements over the Missouri River. Project involves bridge L0962. Fed State Local 37 9 0 Future Cost: 5,001 - 10,000	0	45	1
County: Cooper Route: RT A Job No: 5S2201 Anticipated Federal Category: Bridge	Scoping for bridge improvements over Long Branch, 0.4 mile north of Rte. BB, in Otterville. Project involves bridge G0731. Fed State Local 31 8 0 Future Cost: 301 - 1,000	0	30	9



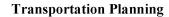


		1	STATE FISCAL YEAR PROJECT BUDGETING (ENGINEERING)		
		Prior Prog.	7/2012- 6/2013	7/2013- 6/2017	
County: Cooper Route: RT AA Job No: 5S22 Anticipated Federal Category: Bridge	Scoping for bridge improvements over Smiley Creek 4.0 miles north of Tipton. Project involves bridge A2488. Fed State Local 1 0 0 Future Cost: 301 - 1,000	15	0	1	
County: Dent Route: RT J Job No: 9S22 Anticipated Federal Category: S.T.P.	Scoping for roadway improvements from Rte. 32 North to Rte. 32 South. 18 AC-State State Local 5 1 0 Future Cost: 301 - 1,000	4	5	1	
County: Gasconade Route: MO 19 Job No: 5P30 Anticipated Federal Category: S.T.P.	Scoping for capacity improvements from Krausetown Road to Rte. 19 north junction in Owensville. AC-State State Local 5 1 0 Future Cost: 301 - 1,000	0	5	1	
County: Howard Route: RT E Job No: 2504 Anticipated Federal Category: Bridge	Scoping for bridge improvements over Adams Fork 0.6 mile west of Rte. 5. Project involves bridge T-116. Fed State Local 5 1 0 Future Cost: 301 - 1,000	0	5	1	
County: Laclede Route: RT F Job No: 8S23 Anticipated Federal Category: S.T.P.	Scoping for railroad crossing improvements in Sleeper. AC-State State Local 4 1 0 Future Cost: 301 - 1,000	36	5	0	
County: Miller Route: MO 87 Job No: 5530 Anticipated Federal Category: Bridge	Scoping for bridge improvements over Moreau Creek. Project involves bridge A0957. Fed State Local 5 1 0 Future Cost: 301 - 1,000	0	5	1	
County: Moniteau Route: US 50 Job No: 5P06 Anticipated Federal Category: N.H.S.	Scoping for four-lane roadway from west of Tipton to east of Tipton. AC-State State Local 1,247 310 0 Future Cost: 15,001 - 25,000	0	311	1,246	
County: Moniteau Route: US 50 Job No: 5P06 Anticipated Federal Category: N.H.S.	Scoping for four-lane roadway from east of Tipton to west of California. AC-State State Local 1,182 295 0 Future Cost: 15,001 - 25,000	0	295	1,182	
County: Morgan Route: US 50 Job No: 5P06 Anticipated Federal Category: N.H.S.	Scoping for four-lane roadway from west of Syracuse to west of Tipton. AC-State State Local 970 243 0 Future Cost: 15,001 - 25,000	1	242	971	





				STATE FISCAL	YEAR PROJECT	
					7/2012-	7/2013-
				Prior Prog.	6/2013	6/2017
County: Osage			Scoping for future four-lane highway from County Road 604 west of Linn to Rte. 89 North east of Linn.	15	15	1
Route: US 50	•	5P0639	AC-State State Local 13 3 0			
Anticipated Federal Category:	N.H.S.		Future Cost: 25.001 - 50.000	,		
County: Osage			Scoping for future four-lane highway from Rte. 50 to south of Westphalia.	115	20	1
Route: US 63	Joh No:	5P0950B	AC-State State Local	113	20	'
Anticipated Federal Category:	•	2103300	17 4 0			
Anticipated Federal Category.	и.п.э.		Future Cost: 25,001 - 50,000			
County: Phelps			Scoping for pavement improvements on eastbound lanes from 0.5 mile east of Rte. 63 to 1.0 mile west of Rte.	1,914	2	1
Route: IS 44	Job No:	910576	U.	","	_	
Anticipated Federal Category:	•		AC-State State Local			
			3 0 0			
			Future Cost: 2,001 - 5,000			
County: Phelps			Scoping for pavement improvements on eastbound lanes from Rte. 68 at St. James to 1.2 miles east of Rte. F.	9	2	1
Route: IS 44	Job No:	912230	AC-State State Local			
Anticipated Federal Category:	I/M		3 0 0			
1 0 3			Future Cost: 2,001 - 5,000			
County: Phelps			Scoping for roadway improvements from Rte. CC in Phelps County at Rolla to Rte. 60 in Texas County at Cabool.	. 29	10	0
Route: US 63	Job No:	9P2210	AC-State State Local			
Anticipated Federal Category:	N.H.S.		8 2 0			
			Future Cost: 5,001 - 10,000			
County: Phelps			Scoping for intersection improvements at Rte. B in St. James.	9	10	1
Route: MO 68	•	9P2251	AC-State State Local 9 2 0			
Anticipated Federal Category:	S.T.P.		Future Cost: 301 - 1,000			
C . Bl. L.			·		4.0	15
County: Phelps			Scoping for pavement and capacity improvements from west of Rte. 68 to near Crawford County. AC-State State Local	0	16	16
Route: MO 8	•	5P3009	AC-State State Local 26 6 0			
Anticipated Federal Category:	N.H.S.		Future Cost: 301 - 1,000	,		
County: Phelps			Scoping for new interchange on I-44 west of Kingshighway to Rte. CC.	164	5	1
Route: IS 44	Job No:	012104	AC-State State Local	104	3	'
	•	312104	5 1 0			
Anticipated Federal Category:	I/ IVI		Future Cost: 10,001 - 15,000			
County: Various			Surveying to sell excess right of way parcels in the Central District.	0	50	0
Route: Various	lob No.	553000	Fed State Local	•		
Anticipated Federal Category:	•		0 50 0			
and a pacea i cacial category.			Future Cost: 0			





								STATE FISCAL YEAR PROJECT BUDGETIN (ENGINEERING)		
								Prior Prog.	7/2012- 6/2013	7/2013- 6/2017
County: Washington Scoping for intersection improvements at Rte. A and Rte. H.					9	5	1			
Route: MO 47	Job No: 9P2250		AC-State		State	Local				
Anticipated Federal Category: S.T.P.			5		1	0				
, ,							Future Cost: 301 - 1,000			
		AC-State 3,560	Fed 89	State 953	Local 0	District Er	gineering Total:	4,050	1,158	3,444



Transportation Planning

2013 - 2017 Scoping and Design Projects

	State	269	173	171	170	170
	AC-State	812	692	679	694	683
	Local	0	0	0	0	0
	Sub-total State	1,081	865	850	864	853
Federal						
	Sub-total Federal	77	2	2	5	3
	Grand Total	1,158	867	852	869	856





			YEAR PROJEC	T BUDGETING
		Prior Prog.	7/2012- 6/2013	7/2013- 6/2017
County: Franklin Route: IS 44 Job No: 6I2011B Anticipated Federal Category: I/M	Scoping for pavement improvements from Pin Oak Creek to Rte. 100 West. AC-State State Local 9 1 0 Future Cost: 15,001 - 25,000	3	10	0
County: Franklin Route: IS 44 Job No: 6I2073 Anticipated Federal Category: N.H.S.	Scoping for interchange improvements from Pin Oak Creek/Rte. O to 2.8 miles west of Rte. 50. $\begin{array}{cccc} AC\text{-State} & \text{State} & \text{Local} \\ \textbf{20} & \textbf{5} & \textbf{0} \\ & & & & & & & & & & & & & & & & & & $	221	25	0
County: Franklin Route: US 50 Job No: 6P2350 Anticipated Federal Category: S.T.P.	Scoping for improvements at the Rte. AT intersection from Birch Creek to I-44. AC-State State Local 20 5 0 Future Cost: 10,001 - 15,000	10	25	0
County: Jefferson Route: MO 21 Job No: 6P2345 Anticipated Federal Category: Safety	Scoping for intersection improvements at Rte. 110. Fed State Local 18 2 0 Future Cost: 1,001 - 2,000	130	20	0
County: St. Charles Route: 364 Job No: 6P3014 Anticipated Federal Category: Bridge	Consultant contract for load rating calculations for bridges over Creve Coeur Lake and the Missouri River. Project involves bridges A5584 and A5585. Fed State Local 281 70 0 Future Cost: 0	0	351	0
County: St. Charles Route: MO 370 Job No: 6P2325 Anticipated Federal Category: S.T.P.	Scoping for bridge improvements at Rte. 94. AC-State State Local 1 0 0 Future Cost: 1,001 - 2,000	50	1	0
County: St. Charles Route: IS 64 Job No: 612384 Anticipated Federal Category: I/M	Scoping for pavement improvements from Rte. 94 to the Missouri River (eastbound lanes only). AC-State State Local 2 0 0 Future Cost: 301 - 1,000	32	2	0
County: St. Charles Route: US 67 Job No: 6P2433 Anticipated Federal Category: S.T.P.	Scoping for pavement improvements and relocate southbound Rte. 67 to the east from the Mississippi River to Riverlands Way. AC-State State Local 8 2 0 Future Cost: 1,001 - 2,000	170	10	0
County: St. Charles Route: OR 70 Job No: 612240 Anticipated Federal Category: S.T.P.	Scoping for pavement improvements from Rte. 79 to Rte. 94. AC-State State Local 1 0 0 Future Cost: 2,001 - 5,000	160	1	0





				1	YEAR PROJECT	
				Prior Prog.	7/2012- 6/2013	7/2013- 6/2017
County: St. Charles Route: OR 70 Job No: 6I2241 Anticipated Federal Category: S.T.P.	Scoping for pavement improvements from the Warren County line to AC-State 1	Lake Saint Lo State 0	ouis Boulevard. Local 0 Future Cost: 2,001 - 5,000	240	1	0
County: St. Charles Route: IS 70 Job No: 6I2412D Anticipated Federal Category: S.T.P.	Scoping for interchange improvements at Rte. 79. AC-State 52	State 13	Local 0 Future Cost: 1,001 - 2,000	0	65	0
County: St. Charles Route: IS 70 Job No: 6I2418 Anticipated Federal Category: N.H.S.	Scoping for interchange improvements at Rte. K. Fed 8	State 2	Local 0 Future Cost: 5,001 - 10,000	70	10	0
County: St. Charles Route: MO 79 Job No: 6P2327 Anticipated Federal Category: S.T.P.	Scoping for bridge improvements on North Outer Road at Norfolk an AC-State	nd Western Ra State 0	ilroad and at Salt River Road. Local 0 Future Cost: 1,001 - 2,000	50	1	0
County: St. Charles Route: RT N Job No: 6S2328 Anticipated Federal Category: S.T.P.	Scoping for pavement improvements from Rte. Z to Sommers Road. $ \begin{array}{c} AC\text{-State} \\ \textbf{2} \end{array} $	State 0	Local 0 Future Cost: 10,001 - 15,000	80	2	0
County: St. Louis Route: MO 141 Job No: 6U0807 0 Anticipated Federal Category: N.H.S.	Scoping to add auxiliary lanes and turn lanes from Rte. 40/I-64 to St. I $AC ext{-State}$ 24	Luke's Hospita State 6	al Drive. Local 0 Future Cost: 5,001 - 10,000	0	10	20
County: St. Louis Route: IS 170 Job No: 6I2339 Anticipated Federal Category: S.T.P.	Scoping to acquire access easement for St. Louis County Water north AC-State 4	of Clayton Ro State 1	Local 0 Future Cost: 1 - 300	40	5	0
County: St. Louis Route: IS 270 Job No: 6I2090 Anticipated Federal Category: Bridge	Scoping for bridge improvements over Conway Road. Fed 4	State 1	Local 0 Future Cost: 1,001 - 2,000	199	5	0
County: St. Louis Route: IS 270 Job No: 6I3020 Anticipated Federal Category: S.T.P.	Environmental study from I-70 to west of the Mississippi River. AC-State 2,000	State 500	Local 0 Future Cost: 0	0	2,500	0






							1	YEAR PROJECT	T BUDGETING
							Prior Prog.	7/2012- 6/2013	7/2013- 6/2017
County: St. Louis Route: IS 70 Job No: 6I2104 Anticipated Federal Category: Bridge	Scoping for bridge impr	ovements at	the I-170 into Fed 8	erchange.	State 2	Local 0 Future Cost: 5,001 - 10,000	270	10	0
County: St. Louis City Route: IS 55 Job No: 6I2332 Anticipated Federal Category: N.H.S.	Scoping for bridge impr	ovements at	the 3rd Stree AC-Sta 4		State 1	Local 0 Future Cost: 2,001 - 5,000	200	5	0
County: St. Louis City Route: IS 55 Job No: 6I3017 Anticipated Federal Category: I/M	Scoping for pavement in	nprovements	s from 4500 E AC-Sta 44		Veber Road. State 6	Local 0 Future Cost: 1,001 - 2,000	0	25	25
County: St. Louis City Route: IS 64 Job No: 612223 Anticipated Federal Category: I/M	Scoping for bridge impr	ovements on	the westbou AC-Sta 4		mp at 14th Street. State 1	Local 0 Future Cost: 301 - 1,00 0	35	5	0
County: St. Louis City Route: IS 70 Job No: 612340 Anticipated Federal Category: N.H.S.	Scoping to construct ad connecting street impro			th Street, 10th	Street, and Cass Ave State 2	ver Bridge WB, along with nue. Local 0 uture Cost: 10,001 - 15,000	992	10	0
County: Various Route: Various Job No: 6I3018 Anticipated Federal Category: State	Surveying to sell excess		Fed 0		State 50	Local 0 Future Cost: 0	0	50	0
	AC-State 2,205	Fed 319	State 670	Local 0	District E	Engineering Total:	2,952	3,149	45



Transportation Planning


2013 - 2017 Scoping and Design Projects

		2013	2014	2015	2016	2017
	State	663	7	0	0	0
	AC-State	2,167	38	0	0	0
	Local	0	0	0	0	0
	Sub-total State	2,830	45	0	0	0
Federal						
	Sub-total Federal	319	0	0	0	0
	Grand Total	3,149	45	0	0	0





			YEAR PROJEC	T BUDGETING
		Prior Prog.	7/2012- 6/2013	7/2013- 6/2017
County: Barry Route: US 60 Job No: 7P0730 Anticipated Federal Category: Earmark	Scoping from Monett to Marionville on Rte. 60 and from Monett to the Arkansas state line on Rte. 37. AC-State State Local 8 2 0 Future Cost: 1,001 - 2,00	3,254	10	0
County: Barton Route: US 71 Job No: 7P2186 Anticipated Federal Category: N.H.S.	Scoping for roadway improvements at Rte. 160. AC-State State Local 6 0 0 Future Cost: 301 - 1,00	5	2	4
County: Bates Route: MO 18 Anticipated Federal Category: S.T.P.	Scoping for drainage and pedestrian improvements on Main Street from East Lexington Ave. to Kentucky Ave Adrian. $ \begin{array}{ccccccccccccccccccccccccccccccccccc$		2	2
County: Benton Route: MO 7 Job No: 5P0933 Anticipated Federal Category: Bridge	Scoping for bridge improvements over the Osage River 1.4 miles west of Rte. 65 north junction. Project involve bridge A3017. Fed State Local 10 0 0 Future Cost: 1,001 - 2,00		2	8
County: Greene Route: US 60 Job No: 8P0683 Anticipated Federal Category: N.H.S.	Environmental document and location study for roadway improvements from County Road 247 to east of Rogersville. AC-State State Local 10 0 0 Future Cost: 25,001 - 50,00	1,998	2	8
County: Henry Route: MO 13 Job No: 4P1117 Anticipated Federal Category: N.H.S.	Scoping for corridor improvements from Johnson County to 1.7 miles north of Clinton. AC-State State Local 10 0 0 Future Cost: 25,001 - 50,00	14	2	8
County: Jasper Route: MO 171 Job No: 7S2230 Anticipated Federal Category: S.T.P.	Scoping for roadway improvements at Rte. YY in Carl Junction. AC-State State Local 7 0 0 Future Cost: 301 - 1,00	25	2	5
County: Jasper Route: IS 44 Job No: 712181 Anticipated Federal Category: Earmark	Scoping for roadway and bridge improvements from east of Rte. 249 to Rte. 66. AC-State State Local 16 4 0 Future Cost: 5,001 - 10,00	460	5	15
County: Jasper Route: IS 44 Job No: 7I2216 Anticipated Federal Category: I/M	Scoping for pavement improvements from 1.5 miles east of Rte. 37 to 3 miles east of Loop 44 (east) at Sarcoxi AC-State State Local 4 0 0 Future Cost: 1,001 - 2,00		1	3





		1	YEAR PROJEC	T BUDGETING
		Prior Prog.	7/2012- 6/2013	7/2013- 6/2017
County: Jasper Route: MO 66 Job No: 7S2185 Anticipated Federal Category: S.T.P.	Scoping for roadway improvements from 0.5 mile west of Rte. P to 0.1 mile west of Bus. 71 in Joplin. AC-State State Local 80 20 0 Future Cost: 15,001 - 25,000	210	20	80
County: Jasper Route: BU 71 Job No: 7P0752 Anticipated Federal Category: S.T.P.	Scoping for roadway improvements from Rte. 171 (MacArthur Blvd.) to 13th Street in Webb City. $ \begin{array}{cccc} AC\text{-State} & State & Local \\ 8 & 0 & 0 \\ & & Future Cost: \ \textbf{2,001 - 5,000} \end{array} $	181	2	6
County: Jasper Route: US 71 Job No: 7P0797N Anticipated Federal Category: N.H.S.	Scoping for roadway improvements from Rte. V to I-44 (west). AC-State State Local 16 4 0 Future Cost: 25,001 - 50,000	125	5	15
County: Jasper Route: RT TT Job No: 7P2193E Anticipated Federal Category: S.T.P.	Scoping for pedestrian improvements and ADA accommodations from west of Bus. 71 to Duquesne Road in Joplin. AC-State State Local 16 4 0 Future Cost: 1 - 300	25	5	15
County: Jasper Route: Various Job No: 7P0847 Anticipated Federal Category: Earmark	Location study/environmental document for new north/south corridor on west side of Joplin metropolitan area FFY 2006 Appropriations Bill, Sec. 112two separate earmarks (MO 181 and MO 198) of \$118,800. AC-State State Local 100 25 0 Future Cost: 1 - 300		25	100
County: Jasper Route: RT Z Job No: 7S2183 Anticipated Federal Category: S.T.P.	Scoping for pedestrian improvements and ADA accommodations from Harley Street to Karen Drive in Carl Junction. AC-State State Local 4 0 0 Future Cost: 1,001 - 2,000	15	2	2
County: Lawrence Route: MO 39 Job No: 753008 Anticipated Federal Category: S.T.P.	Scoping for intersection improvements at the Elliott Avenue and Bus. 60 (Church Street) intersection in Aurora. AC-State State Local 6 3 0 Future Cost: 1 - 300	0	3	6
County: Lawrence Route: IS 44 Job No: 7I2217 Anticipated Federal Category: I/M	Scoping for pavement improvements from 0.8 mile west of Rte. 97 to 0.4 mile east of Rte. 39. AC-State State Local 1 0 0 Future Cost: 2,001 - 5,000	157	0	1
County: Lawrence Route: IS 44 Job No: 7I2218 Anticipated Federal Category: I/M	Scoping for pavement improvements from 0.4 mile east of Rte. 39 to 1.6 miles east of Rte. 96. AC-State State Local 1 0 0 Future Cost: 2,001 - 5,000	180	0	1





County: Lawrence Route: BU 60 Job No: 753000 Anticipated Federal Category: Bridge County: Newton Route: IS 44 Job No: 712215 Anticipated Federal Category: I/M County: Newton	Scoping for bridge improvements of Scoping for pavement improvement Scoping for interchange modification	AC-State 10 ts from Bus. 71 to 0.9 mil AC-State 1	State 0	Local 0 Future Cost: 2,001 - 5,000 Local	Prior Prog. 408	7/2012- 6/2013 2	7/2013- 6/2017 8
Route: BU 60 Job No: 753000 Anticipated Federal Category: Bridge County: Newton Route: IS 44 Job No: 712215 Anticipated Federal Category: I/M	Scoping for pavement improvemen	AC-State 10 ts from Bus. 71 to 0.9 mil AC-State 1	State 0 le east of Rte. 249. State	0 Future Cost: 2,001 - 5,000 Local			Ţ.
Anticipated Federal Category: Bridge County: Newton Route: IS 44 Job No: 712215 Anticipated Federal Category: I/M		ts from Bus. 71 to 0.9 mil AC-State 1	0 le east of Rte. 249. State	0 Future Cost: 2,001 - 5,000 Local	49	0	
County: Newton Route: IS 44 Job No: 7I2215 Anticipated Federal Category: I/M		ts from Bus. 71 to 0.9 mil AC-State 1	le east of Rte. 249. State	Future Cost: 2,001 - 5,000 Local	49	0	
Route: IS 44 Job No: 712215 Anticipated Federal Category: I/M		AC-State 1	State	Local	49	0	
Route: IS 44 Job No: 712215 Anticipated Federal Category: I/M		AC-State 1	State		49	0	
Anticipated Federal Category: I/M	Scoping for interchange modification	1			l .		1
	Scoping for interchange modification		U	U !			
County: Newton	Scoping for interchange modification			Future Cost: 1,001 - 2,000			
County: Newton	Scoping for interchange monification	I DI - 1CC		Tuture Cost. 1,001 - 2,000	50		
Route: IS 44 Job No: 7l2233		Fed	State	Local	50	2	0
		0	2	0			
Anticipated Federal Category: State		,	_	Future Cost: 2,001 - 5,000			
County: Newton	Scoping for intersection and outer	road improvements on Ra	ange Line Road at 36th 9	· · · ·	0	2	2
Route: BU 71 lob No: 753006	scoping for intersection and outer	AC-State	State	Local		-	_
Anticipated Federal Category: S.T.P.		4	0	0			
and cipated rederat category. 3.1.1.				Future Cost: 0			
County: Polk	Scoping for outer road improvemen	nts at Route 32 interchan	ge in Bolivar.		0	5	10
Route: MO 13 Job No: 7P3009	, -	AC-State	State	Local			
Anticipated Federal Category: S.T.P.		12	3	0			
				Future Cost: 1,001 - 2,000			
County: St. Clair	Scoping for safety improvements at	intersections with Rte. V	and County Road SE 25	0.	31	2	8
Route: MO 13 Job No: 7P2149		Fed	State	Local			
Anticipated Federal Category: Safety		10	0	0			
				Future Cost: 301 - 1,000			
County: Stone	Scoping to improve capacity from F				5	25	100
Route: MO 76 Job No: 8P2360		AC-State	State	Local			
Anticipated Federal Category: S.T.P.		100	25	v			
				uture Cost: 25,001 - 50,000			
County: Various	Scoping for SFY 2014 pavement imp				27	1	0
Route: Various Job No: 7P2175		AC-State	State 0	Local 0			
Anticipated Federal Category: S.T.P.		1	U	Future Cost: 301 - 1.000			
County Various	Scoping for podestrian impressers	ats and ADA assommends	tions along various rout	•	260	2	8
County: Various Route: Various lob No: 7P2193	Scoping for pedestrian improvement District.	its and ADA accommoda	tions along various rout	es in the rural southwest	200	2	ō
,	DISTRICT.	AC-State	State	Local			
Anticipated Federal Category: S.T.P.		10	0	0			
		- •	v	Future Cost: 2,001 - 5,000			





			YEAR PROJECT (ENGINEERING)	
		Prior Prog.	7/2012- 6/2013	7/2013- 6/2017
County: Various Route: Various Anticipated Federal Category: S.T.P.	Scoping for SFY 2016 pavement improvements on major roadways in Southwest District. AC-State State Local 0 0 Future Cost: 301 - 1,000	50	0	1
County: Various Route: Various Job No: 7P2226 Anticipated Federal Category: Safety	Scoping for safety improvements at various locations in the rural Southwest District. Fed State Local 10 0 0 Future Cost: 301 - 1,000	100	2	8
County: Various Route: Various Anticipated Federal Category: Bridge	Scoping for bridge improvements at various locations in the rural Southwest District. Fed State Local 5 0 0 Future Cost: 301 - 1,000	100	2	3
County: Various Route: Various Job No: 7P2229 Anticipated Federal Category: Bridge	Scoping for bridge preventive maintenance improvements at various locations in the rural Southwest District. Fed State Local $7 0 0 0$ Future Cost: $301 - 1,000$	50	2	5
County: Various Route: Various Job No: 7P3011 Anticipated Federal Category: State	Surveying to sell excess right of way on various routes in Southwest District. Fed State Local 0 25 0 Future Cost: 0	415	25	0
County: Various Route: Various Anticipated Federal Category: S.T.P.	Scoping for pavement improvements on minor roadways in Southwest District. AC-State State Local 1 0 0 Future Cost: 301 - 1,000	100	0	1
County: Webster Route: IS 44 Job No: 810445 Anticipated Federal Category: I/M	Scoping for new interchange in Marshfield AC-State State Local 2 0 0 Future Cost: 5,001 - 10,000	155	2	0
	AC-State Fed State Local 439 42 117 0 District Engineering Total:	10,452	164	434



Transportation Planning

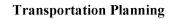
2013 - 2017 Scoping and Design Projects

		2013	2014	2015	2016	2017
	State	48	19	19	17	14
	AC-State	106	95	89	85	64
	Local	0	0	0	0	0
	Sub-total State	154	114	108	102	78
Federal						
	Sub-total Federal	10	10	8	8	6
-	Grand Total	164	124	116	110	84





			YEAR PROJECT ENGINEERING)	
		Prior Prog.	7/2012- 6/2013	7/2013- 6/2017
County: Christian Route: MO 14 Job No: 8P2219 Anticipated Federal Category: S.T.P.	Scoping to improve the Rte. 160 (Massey Boulevard) and Rte. 14 (Mount Vernon Street) intersection in Nixa. AC-State State Local 6 0 0 Future Cost: 2,001 - 5,000	20	2	4
County: Christian Route: US 65 Job No: 8P0605 Anticipated Federal Category: N.H.S.	Scoping to improve system efficiency and capacity from Valley Water Mill Road in Springfield to Rte. F in Ozark. AC-State State Local 10 0 Future Cost: 50,001 - 75,000	2,048	2	8
County: Christian Route: RT CC Job No: 850736 Anticipated Federal Category: S.T.P.	Scoping for capacity and safety improvements from Main Street in Nixa to Pheasant Road in Ozark.	70	2	4
County: Greene Route: US 160 Job No: 850690 Anticipated Federal Category: N.H.S.	Scoping for intersection improvements on Campbell Avenue at Plainview Road. AC-State State Local 8 2 0 Future Cost: 2,001 - 5,000	103	5	5
County: Greene Route: IS 44 Job No: 813000 Anticipated Federal Category: I/M	Design for an alternate pavement treatment project from Rte. 266 (Chestnut Expressway) to west of Rte. 13 (Kansas Expressway) in Springfield. AC-State State Local 6 0 0 Future Cost: 2,001 - 5,000	0	2	4
County: Greene Route: US 60 Job No: 8P0683D Anticipated Federal Category: N.H.S.	Environmental document and location study for improvements for Rtes. 60/J/NN interchange with corresponding outer roads from west of Highland Springs Road to east of County Road 213. AC-State State Local 10 0 0 Future Cost: 25,001 - 50,000	290	2	8
County: Greene Route: US 60 Job No: 8P0683E Anticipated Federal Category: N.H.S.	Environmental document and location study for improvements for interchange at Rte. 125 and outer roads from Farm Road 213 to Farm Road 247. AC-State State Local 10 0 0 Future Cost: 2,001 - 5,000	290	2	8
County: Greene Route: US 60 Job No: 8P3003 Anticipated Federal Category: S.T.P.	Scoping to improve Republic Road bridges over Route 60 (James River Freeway) 0.6 mile east of Route 13 (Kansas Expressway) and 0.5 mile east of Route 160 (Campbell Avenue). AC-State State Local 160 40 0 Future Cost: 2,001 - 5,000	100	100	100





							STATE FISCAL	YEAR PROJECT	
							Prior Prog.	7/2012- 6/2013	7/2013- 6/2017
County: Greene Route: BU 65 Job No: 8P2196	Design for a railroad cro Rte. 65.	ssing grade s	separation at	Chestnut Exp	ressway and the BNSF	railway 0.2 mile west of	500	2	32
Anticipated Federal Category: S.T.P.			AC-Sta 28	ate	State 6	Local 0			
						Future Cost: 5,001 - 10,000			
County: Greene Route: US 65 Job No: 8U0500	Design for bridge and in	terchange in	AC-Sta	ate	State	e in Springfield. Local	1,252	25	102
Anticipated Federal Category: N.H.S.			102		25 F	uture Cost: 15,001 - 25,000			
County: Various Route: Various Job No: 8P3007	Scoping for pedestrian in Transportation Organiza	•	s and ADA a	ccommodatio	ons along various route	es in the Ozarks	0	25	100
Anticipated Federal Category: S.T.P.			AC-Sta 100		State 25	Local 0			
						Future Cost: 1,001 - 2,000			
County: Various	Surveying to sell excess r	right of way		outes in the So		Local	0	25	0
Route: Various Job No: 8P3014 Anticipated Federal Category: State			Fed 0		State 25	Local 0			
	AC-State	Fed	State	Local		Future Cost: 0			<u> </u>
	446	0	123	0	District E	ngineering Total:	4,673	194	375



Transportation Planning

	2013	2014	2015	2016	2017
St	ate 56	52	5	5	5
AC-St	ate 138	220	36	26	26
Lo	cal 0	0	0	0	0
Sub-total St	ate 194	272	41	31	31
Federal					
Sub-total Fede	eral 0	0	0	0	0
Grand To	tal 194	272	41	31	31





								1	YEAR PROJECT	T BUDGETING
								Prior Prog.	7/2012- 6/2013	7/2013- 6/2017
County: Carter		Scoping for roadway imp	rovements		-			0	10	0
-	: 953012			AC-Sta	te	State	Local			
Anticipated Federal Category: S.T.P.				o		2	Future Cost: 1,001 - 2,000			
County: Howell		Scoping for intersection i	mproveme	nts at Howell	Avenue in Wes	t Plains.	· · · · · ·	9	0	1
Route: BU 63 Job No	: 9P2252			AC-Sta	te	State	Local			
Anticipated Federal Category: S.T.P.				1		0	0			
							Future Cost: 301 - 1,000			
County: Iron	000000	Scoping for roadway imp	rovements.	from Rte. 49 AC-Sta		l9 North. State	Local	49	0	1
	: 9P0590			AC-Sta 1	te	0	Local			
Anticipated Federal Category: S.T.P.				•		v	Future Cost: 2,001 - 5,000			
County: Iron		Scoping for roadway imp	rovements	from Ironton	to Glover.			0	10	0
Route: MO 21 Job No	: 9P3007			AC-Sta	te	State	Local			
Anticipated Federal Category: S.T.P.				8		2	0			
							Future Cost: 1,001 - 2,000			
County: Ozark		Scoping for roadway imp	rovements				r 1	0	10	0
-	: 9P3008			AC-Sta	te	State 2	Local			
Anticipated Federal Category: N.H.S.				0		2	Future Cost: 1,001 - 2,000			
County: Scott		Environmental document	and location	on study for i	nterchange imi	provements south		340	10	0
Route: IS 55 Job No	: 010956			AC-Sta		State	Local			
Anticipated Federal Category: N.H.S.				8		2	0			
							Future Cost: 301 - 1,000			
County: Shannon		Environmental study for I	bridge impr	ovements ov	er Sinking Cree	k 3 miles south of	Rte. EE. Project involves	241	1	1
,	: 9P0438	bridge H0079.		Fed		C+-+-	T1			
Anticipated Federal Category: Bridge				2		State 0	Local 0			
				-		v	Future Cost: 2,001 - 5,000			
County: Various	Surveying to sell excess ri	ight of way	parcels in Soi	utheast District		, ,,,,,,,,,,,,,,,,,,,,,,,,,,,,,,,,,,,,,	0	70	0	
-	: 9P3002	, 0		Fed		State	Local			
Anticipated Federal Category: State				0		70	0			
							Future Cost: 0			
		AC-State 34	Fed 2	State 78	Local	District	Engineering Total:	639	111	3
		J4	4	70	U	District			•••	



Transportation Planning

2013 - 2017 Scoping and Design Projects

		2013	2014	2015	2016	2017
	State	78	0	0	0	0
	AC-State	32	0	0	2	0
	Local	0	0	0	0	0
	Sub-total State	110	0	0	2	0
Federal						
	Sub-total Federal	1	1	0	0	0
	Grand Total	111	1	0	2	0





P.O. Box 270 Jefferson City, MO 65102

STATE FISCAL YEAR PROJECT BUDGETING (ENGINEERING)

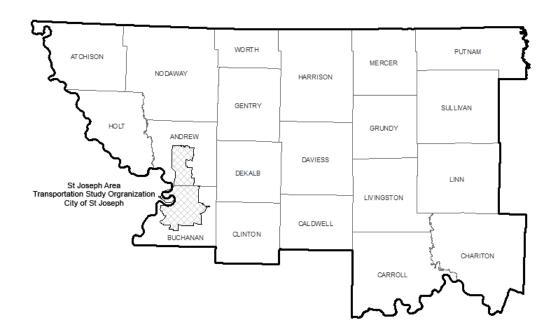
DISTRICT	Prior Prog.	AC-State	Fed	State	Local	7/2012- 6/2013	7/2013- 6/2017
Northwest	196	64	28	73	0	135	30
Northeast	1,511	34	230	78	0	214	128
Kansas City (Non-TMA)	241	43	20	39	0	102	0
Kansas City (TMA)	3,943	765	1,822	581	0	2,903	265
Central	4,050	3,560	89	953	0	1,158	3,444
St. Louis	2,952	2,205	319	670	0	3,149	45
Southwest (Non-TMA)	10,452	439	42	117	0	164	434
Southwest (TMA)	4,673	446	0	123	0	194	375
Southeast	639	34	2	78	0	111	3
Summary	28,657	7,590	2,552	2,712	0	8,130	4,724



Transportation Planning

		2013	2014	2015	2016	2017
	State	1,827	308	195	193	189
	AC-State	3,902	1,299	804	812	773
	Local	0	0	0	0	0
	Sub-total State	5,729	1,607	999	1,005	962
Federal						
	Sub-total Federal	2,401	117	10	15	9
	Grand Total	8,130	1,724	1,009	1,020	971





MoDOT's Northwest District



P.O. Box 270 Jefferson City, MO 65102

Construction contingency applied to construction cost in the year the project is awarded. Three percent project growth factor compounded annually is applied to right-of-way and construction costs in program years 2, 3, 4, and 5. STATE FISCAL YEAR PROJECT BUDGETING No inflation is applied to the Funding From Other Sources (FFOS) or Payments. 7/2012- 7/2013- 7/2014- 7/2015- 7/2016-Engineering includes PE costs, CE costs and R/W incidentals. 6/2013 6/2015 6/2016 6/2017 Prior Prog. 6/2014 County: Andrew Replace bridge decks and approach slabs on twin structures over Rte. DD, 1.5 miles south Engineering: 108 5 189 Route: IS 29 of I-229 near St. Joseph. Project involves bridge A1294 in both northbound and Job No.: 112156 southbound lanes. R/W: Length: 0.10 MPO: Y Construction: 2,761 0 Fund Cat: Statewide Interstate And Major Bridge Fed: **2.364** State: **591** Local: FFOS: 0 0 0 Awd Date: Summer 13 Anticipated Fed Cat: Rehab And Reconst Payments: 0 TIP #: **BR-41** Future Cost: Estimate Total 3,063 Pavement and shoulder improvements from Bus. 71 interchange, north of St. Joseph, to County: Andrew 110 184 701 0 Engineering: IS 29 Route: 1.5 miles south of Rte. O. 112213 R/W: 0 0 0 Job No.: 13.80 MPO: Y Length: Construction: 0 9,696 Fund Cat: Statewide Interstate And Major Bridge AC-State: 9.622 State: 1.069 Local: FFOS: 0 Federal Oversight **Rehab And Reconst** Awd Date: 2015 Anticipated Fed Cat: Sec Cat: Payments: 0 TIP#: **HRR-65** Future Cost: Estimate Total 10.691 County: Andrew Job Order Contracting for pavement repair from Rte. K in Andrew County to Rte. 92 in 0 20 0 0 Engineering: IS 29 Platte County. Includes I-229 in Andrew and Buchanan counties. Route: Job No.: 2I2165C R/W: 41.91 MPO: N Length: 250 0 Construction: Fund Cat: Statewide Interstate And Major Bridge Fed: State: **270** Local: 0 0 0 FFOS: Sec Cat: Preventive Maint Awd Date: Spring 13 Anticipated Fed Cat: State Payments: 0 TIP#: Future Cost: Estimate Total Andrew Replace bridge over the One Hundred Two River near Rosendale. Project involves bridge County: Engineering: 523 22 281 0 0 MO 48 J0201. Route: Job No.: 180553 R/W· 35 Length: 0.64 MPO: N Construction: 3,953 Fund Cat: Major Projects & Emerging Needs Fed: **3,433** State: **858** Local: FFOS: 0 0 0 Sec Cat: Rehab And Reconst Awd Date: Fall 13 Anticipated Fed Cat: Bridge Payments: 0 TIP#: Future Cost: Estimate Total: 4.814 Andrew Replace bridge over the Platte River 0.6 miles east of Rte. D, near Whitesville. Involves County: 15 5 71 138 184 Engineering: Route: MO 48 bridge K0084. 1S1051 R/W: 0 3 Job No.: Length: 0.10 MPO: N Construction: 2,161 Fund Cat: Major Projects & Emerging Needs Fed: 2.049 State: 513 Local: FFOS: 0 0 0 **Rehab And Reconst** 2016 Anticipated Fed Cat: Sec Cat: Awd Date: Bridge 0 Payments: TIP#: Future Cost: Estimate Total 2.57

Jun-25-2012 Section 4 - 1 District Northwest Dollars in Thousands

^{*} Subject to the approval of the Transportation Improvement Plan by the governing Metropolitan Planning Organization.



P.O. Box 270 Jefferson City, MO 65102

Construction contingency applied to construction cost in the year the project is awarded. Three percent project growth factor compounded annually is applied to right-of-way and construction costs in program years 2, 3, 4, and 5. STATE FISCAL YEAR PROJECT BUDGETING No inflation is applied to the Funding From Other Sources (FFOS) or Payments. 7/2012- 7/2013- 7/2014- 7/2015- 7/2016-Engineering includes PE costs, CE costs and R/W incidentals. Prior Prog. 6/2013 6/2014 6/2015 6/2016 6/2017 County: Andrew Resurface roadway and shoulder improvements from Loop 29 at Country Club Village to Engineering: 20 5 37 0 Route: US 59 County Line Road in St. Joseph. Project also includes reconstruction of the intersection at Job No.: 1P2216 Loop 29. R/W: MPO: Y Length: 1.58 Construction: 634 0 Fund Cat: Taking Care Of System AC-State: **541** State: **135** Local: FFOS: 0 0 0 Thin Lift Overlay S.T.P. Awd Date: Summer 13 Anticipated Fed Cat: Payments: 0 TIP #: Future Cost: Estimate Total Andrew Resurface roadway and shoulders on northbound lanes from north of Rte. 59 interchange, County: Engineering: 134 227 0 0 0 **US 71** near Savannah, to the I-29/229 interchange north of St. Joseph. Route: 1P1039 Job No.: R/W: 5.77 MPO: Y Length: Construction: 3,436 Fund Cat: Taking Care Of System AC-State: 2,930 State: 733 Local: FFOS: N.H.S. Sec Cat: Rehab And Reconst Awd Date: Summer 12 Anticipated Fed Cat: Payments: TIP#: **HRR-63** Future Cost: Estimate Total 3.797 County: Atchison Resurface roadway and improve shoulders from Tarkio to Rte. M. 100 128 0 5 0 Engineering: **US 136** Route: Job No.: 1P2224 R/W: 0 MPO: N Length: 6.16 2,027 0 Construction: State: Fund Cat: Taking Care Of System AC-State: 1,728 **432** Local: 0 0 FFOS: 0 Sec Cat: Rehab And Reconst Awd Date: 2014 Anticipated Fed Cat: S.T.P. Payments: TIP#: Future Cost: 2,260 Estimate Total Atchison County: Pavement improvements on the southbound lane 0.6 miles south of Rte. B to 1.6 miles 91 Engineering: 5 161 0 0 IS 29 north of Rte. 136, near Rock Port. Route: Job No.: 1I2180 R/W· 0 Length: 2.99 MPO: N Construction: 2,345 Fund Cat: Statewide Interstate And Major Bridge AC-State: 2,258 State: 253 Local: FFOS: 0 0 Sec Cat: Rehab And Reconst Awd Date: Fall 13 Anticipated Fed Cat: Payments: 0 TIP#: Future Cost: Estimate Total: 2,602 County: Atchison Pavement and shoulder improvements from Rte. 111 to Rte. W near Corning. 120 283 0 0 0 Engineering: Route: IS 29 112207 R/W: Job No.: 8.52 Length: MPO: N Construction: 4,111 Fund Cat: Statewide Interstate And Major Bridge AC-State: **3.955** State: 439 Local: FFOS: 0 0 0 Rehab And Reconst Sec Cat: Awd Date: Winter 13 Anticipated Fed Cat: I/M 0 Payments: TIP#: Future Cost: Estimate Total 4,514

Jun-25-2012 Section 4 - 2 District Northwest Dollars in Thousands

 $^{{}^*\} Subject\ to\ the\ approval\ of\ the\ Transportation\ Improvement\ Plan\ by\ the\ governing\ Metropolitan\ Planning\ Organization.$



P.O. Box 270 Jefferson City, MO 65102

Construction contingency applied to construction cost in the year the project is awarded. Three percent project growth factor compounded annually is applied to right-of-way and construction costs in program years 2, 3, 4, and 5. STATE FISCAL YEAR PROJECT BUDGETING No inflation is applied to the Funding From Other Sources (FFOS) or Payments. 7/2012- 7/2013- 7/2014- 7/2015- 7/2016-Engineering includes PE costs, CE costs and R/W incidentals. 6/2013 Prior Prog. 6/2014 6/2015 6/2016 6/2017 County: Atchison Replace bridge decks on bridges over Rock Creek 0.5 miles south of Rte. 111, near Rock 50 75 130 Engineering: Route: IS 29 Port. Involves bridge A2709. Job No.: 1I3014 R/W: Length: 0.10 MPO: N Construction: 0 1,620 0 Fund Cat: Statewide Interstate And Major Bridge AC-State: **1.686** State: 189 Local: FFOS: 0 A 0 I/M Rehab And Reconst Awd Date: 2015 Anticipated Fed Cat: Payments: 1.875 TIP #: Future Cost: Estimate Total Atchison Job Order Contracting for pavement repair from the Iowa State line to Rte. K in Andrew County: 20 0 0 0 Engineering: IS 29 Route: County. 2I2165B R/W: Job No.: 63.97 Length: MPO: N 250 Construction: 0 Fund Cat: Statewide Interstate And Major Bridge Fed: State: 270 Local: FFOS: Sec Cat: Preventive Maint **Spring 13** Anticipated Fed Cat: State Awd Date: Payments: 0 TIP#: Future Cost: Estimate Total County: Atchison Replace bridge deck over I-29, near Rock Port. Project involves bridge A2375. 21 48 0 5 0 Engineering: RT B Route: Job No.: 1S0960 R/W: 0 0.09 MPO: N Length: 645 0 Construction: Fund Cat: Taking Care Of System Fed: 558 State: **140** Local: 0 0 FFOS: 0 Sec Cat: Rehab And Reconst Awd Date: Fall 13 Anticipated Fed Cat: **Bridge** Payments: 0 719 TIP#: Future Cost: Estimate Total Atchison Replace bridge over East Fork Tarkio Creek 3.4 miles south of Rte. 46 near Fairfax. County: 43 Engineering: 26 62 0 RT N Project involves bridge P0330. Route: Job No.: 180561 R/W· 10 0 Length: 0.50 MPO: N Construction: 0 701 Fund Cat: Major Projects & Emerging Needs Fed: 674 State: 168 Local: FFOS: 0 0 Sec Cat: Rehab And Reconst Awd Date: 2015 Anticipated Fed Cat: **Bridge** Payments: 0 TIP#: Future Cost: Estimate Total: Atchison Replace bridge deck over Middle Fork Tarkio Creek, near Westboro. Project involves County: 16 5 21 0 0 Engineering: Route: RT O bridge A1863. 1S2165 R/W: 0 Job No.: Length: 0.10 MPO: N Construction: 234 Fund Cat: Taking Care Of System 208 State: 52 Local: FFOS: 0 0 0 Rehab And Reconst Sec Cat: Awd Date: **Fall 13** Anticipated Fed Cat: **Bridge** 0 Payments: TIP#: Future Cost: Estimate Total 276

Jun-25-2012 Section 4 - 3 District Northwest Dollars in Thousands

^{*} Subject to the approval of the Transportation Improvement Plan by the governing Metropolitan Planning Organization.



P.O. Box 270 Jefferson City, MO 65102

Construction contingency applied to construction cost in the year the project is awarded. Three percent project growth factor compounded annually is applied to right-of-way and construction costs in program years 2, 3, 4, and 5. STATE FISCAL YEAR PROJECT BUDGETING No inflation is applied to the Funding From Other Sources (FFOS) or Payments. 7/2012- 7/2013- 7/2014- 7/2015- 7/2016-Engineering includes PE costs, CE costs and R/W incidentals. 6/2013 Prior Prog. 6/2014 6/2015 6/2016 6/2017 County: Buchanan Resurfacing and shoulder improvements from Rte. FF, in St. Joseph, to Clay County near Engineering: 66 324 0 Route: **US 169** Job No.: 1P2215 R/W: Length: 23.78 MPO: N Construction: 3,397 0 Fund Cat: Taking Care Of System AC-State: **3.030** State: 757 Local: FFOS: 0 0 0 Thin Lift Overlay Sec Cat: Awd Date: **2014** Anticipated Fed Cat: S.T.P. Payments: 0 TIP #: 3,788 Future Cost: Estimate Total Buchanan Pavement and shoulder improvements on the eastbound lanes east of St. Joseph from 0.8 County: 173 306 0 0 0 Engineering: **US 36** miles east of Rte. AC to 0.7 miles east of Rte. 31 in Dekalb County. Route: 1P2195 R/W: Job No.: 10.82 MPO: Y Length: Construction: 4,417 0 Fund Cat: Taking Care Of System AC-State: 3,778 State: 945 Local: FFOS: Rehab And Reconst Awd Date: Winter 13 Anticipated Fed Cat: N.H.S. Sec Cat: Payments: 0 TIP#: **HRR-61** Future Cost: Estimate Total 4.896 County: Buchanan Replace bridge deck on westbound lane bridge, and replace expansion joints on eastbound 162 5 286 5 0 Engineering: **US 36** lane bridge over the Platte River, 2.3 miles east of Rte. AC near St. Joseph. Project Route: Job No.: 1P2206 involves bridges A0782 and A0923. R/W: 0 0 Length: 0.23 MPO: Y 4,403 0 0 Construction: State: Fund Cat: Statewide Interstate And Major Bridge Fed: **3.759 940** Local: 0 0 FFOS: 0 Sec Cat: Rehab And Reconst Awd Date: 2015 Anticipated Fed Cat: **Bridge** Payments: TIP#: **BR-42** Future Cost: 4.861 Estimate Total Buchanan Replace bridge over BNSF Railroad 4.4 miles south of Rte. 752 near St. Joseph. Project County: 1.139 Engineering: 31 419 0 0 **US 59** involves bridge K0590. Route: Job No.: 1P0565 R/W· 127 Length: 0.91 MPO: Y Construction: 6,149 Fund Cat: Taking Care Of System Fed: 5,381 State: 1,345 Local: FFOS: 0 0 0 0 Sec Cat: Rehab And Reconst Awd Date: 2014 Anticipated Fed Cat: **Bridge** Payments: 0 TIP#: **BR-40** Future Cost: Estimate Total: 7.865 Chariton Replace bridge over Stanley Lake 0.2 miles south of Sumner. Project involves bridge County: 20 228 208 0 0 Engineering: Route: MO 139 R0421. 2S2190 R/W: 10 0 Job No.: Length: 0.20 MPO: N Construction: 2.311 Fund Cat: Major Projects & Emerging Needs Fed: 2.205 State: **552** Local: FFOS: 0 0 0 **Rehab And Reconst** Awd Date: Summer 13 Anticipated Fed Cat: Sec Cat: **Bridge** 0 Payments: TIP#: Future Cost: Estimate Total 2.77

Jun-25-2012 Section 4 - 4 District Northwest Dollars in Thousands

^{*} Subject to the approval of the Transportation Improvement Plan by the governing Metropolitan Planning Organization.



TIP#:

2013-2017 Highway and Bridge Construction Schedule

P.O. Box 270 Jefferson City, MO 65102

Construction contingency applied to construction cost in the year the project is awarded. Three percent project growth factor compounded annually is applied to right-of-way and construction costs in program years 2, 3, 4, and 5. STATE FISCAL YEAR PROJECT BUDGETING No inflation is applied to the Funding From Other Sources (FFOS) or Payments. 7/2012- 7/2013- 7/2014- 7/2015- 7/2016-Engineering includes PE costs, CE costs and R/W incidentals. 6/2013 6/2015 6/2016 6/2017 Prior Prog. 6/2014 County: Clinton Thin lift overlay from Rte. 116, in Lathrop, to Rte. PP near Holt. 33 0 Engineering: Route: MO 33 Job No.: 1L1300B R/W: Length: 6.92 MPO: N Construction: 429 0 0 Fund Cat: Taking Care Of System AC-State: 369 State: 93 Local: FFOS: 0 0 0 0 Fall 12 Anticipated Fed Cat: S.T.P. Low Type Resurfacing Awd Date: Payments: 0 TIP #: Future Cost: Estimate Total Clinton Improvements to pedestrian ramps, crosswalks and sidewalks for ADA compliance along County: 75 19 0 0 Engineering: MO 33 Rte. 33 within the city limits of Lathrop. Route: 1P2219B R/W: Job No.: 25 0 0.99 MPO: N Length: Construction: 0 206 Fund Cat: Taking Care Of System 260 State: 65 Local: FFOS: 0 S.T.P. Sec Cat: Rehab And Reconst Awd Date: Summer 13 Anticipated Fed Cat: Payments: 0 TIP#: Future Cost: Estimate Total County: Clinton Replace bridge decks on twin structures over 232nd Street (county road) 2.9 miles south 28 0 5 51 0 Engineering: IS 35 of Rte. 116 near Lathron. Project involves bridge A0997 in the northbound and Route: Job No.: 112158 southbound lanes. R/W: 0 0.10 MPO: N Length: 684 0 Construction: Fund Cat: Statewide Interstate And Major Bridge Fed: 592 State: **148** Local: 0 0 FFOS: 0 Sec Cat: Rehab And Reconst Awd Date: Summer 13 Anticipated Fed Cat: **Bridge** Payments: 0 TIP#: Estimate Total: Future Cost: Clinton Resurface driving lanes and shoulders from Rte. 69 South intersection to I-35 in Cameron. County: 31 0 Engineering: 41 0 0 LP 35 Route: Job No.: 182153 R/W· Length: 0.78 MPO: N Construction: 505 Fund Cat: Taking Care Of System AC-State: 437 State: 109 Local: FFOS: 0 0 Sec Cat: Rehab And Reconst Awd Date: Winter 13 Anticipated Fed Cat: S.T.P. Payments: 0 TIP#: Future Cost: Estimate Total: County: **Daviess** Pavement improvements from Rte. 69 (north) to Clinton County line, near Cameron. 158 475 0 0 Engineering: IS 35 Route: 110922 R/W: 0 0 Job No.: 14.92 MPO: N Length: Construction: 5.538 AC-State: 5,553 State: 618 Local: Fund Cat: Statewide Interstate And Major Bridge FFOS: 0 0 0 I/M Federal Oversight Sec Cat: Rehab And Reconst Awd Date: **2014** Anticipated Fed Cat: 0

Future Cost:

Jun-25-2012 Section 4 - 5 **District Northwest Dollars in Thousands**

Estimate Total

Payments:

6,176

^{*} Subject to the approval of the Transportation Improvement Plan by the governing Metropolitan Planning Organization.



P.O. Box 270 Jefferson City, MO 65102

Construction contingency applied to construction cost in the year the project is awarded. Three percent project growth factor compounded annually is applied to right-of-way and construction costs in program years 2, 3, 4, and 5. STATE FISCAL YEAR PROJECT BUDGETING No inflation is applied to the Funding From Other Sources (FFOS) or Payments. 7/2012- 7/2013- 7/2014- 7/2015- 7/2016-Engineering includes PE costs, CE costs and R/W incidentals. **Prior Prog** 6/2013 6/2014 6/2015 6/2016 6/2017 County: **Daviess** Pavement rehabilitation from Rte. C near Pattonsburg to south of the Rte. 69 intersection. 100 344 0 Engineering: Route: IS 35 Job No.: 112221 R/W: Length: 9.40 MPO: N Construction: 5,000 0 0 Fund Cat: Statewide Interstate And Major Bridge AC-State: 4.810 State: 534 Local: FFOS: 0 0 0 I/M Federal Oversight Preventive Maint Awd Date: Winter 13 Anticipated Fed Cat: Payments: 0 TIP #: Future Cost: Estimate Total 5,444 **Daviess** Job Order Contracting for pavement repair from Rte. 6 in Daviess County near Winston County: 20 0 0 0 Engineering: **IS 35** to Rte. 92 in Clay County near Kearney. Route: 2I2165E Job No.: R/W: 38.78 Length: MPO: N 250 Construction: 0 Fund Cat: Statewide Interstate And Major Bridge Fed: State: 270 Local: FFOS: 0 Sec Cat: Preventive Maint State Awd Date: **Spring 13** Anticipated Fed Cat: Payments: 0 TIP#: Future Cost: Estimate Total County: **Daviess** Replace bridge deck over Marrowbone Creek near Hamilton. Project involves bridge 0 10 34 0 Engineering: RT CC R0423. Route: Job No.: 1S2204 R/W: 0 0.12 MPO: N Length: 431 0 Construction: Fund Cat: Taking Care Of System Fed: 380 State: 95 Local: 0 0 FFOS: 0 Sec Cat: Rehab And Reconst Awd Date: Fall 13 Anticipated Fed Cat: **Bridge** Payments: 0 476 TIP#: Future Cost: Estimate Total **Daviess** Replace bridge deck over Little Muddy Creek, near Jameson. Project involves bridge County: Engineering: 5 16 0 0 RT P A1925. Route: Job No.: 1S2210 R/W· 0 Length: 0.10 MPO: N Construction: 200 Fund Cat: Taking Care Of System Fed: 176 State: 45 Local: FFOS: 0 0 Sec Cat: Rehab And Reconst Awd Date: Fall 13 Anticipated Fed Cat: Bridge Payments: 0 TIP#: 221 Future Cost: Estimate Total: County: Dekalb Thin lift overlay from Ensign Trace Road to Rte. 69 (Walnut Street) in Cameron. 5 0 0 0 Engineering: Route: **BU 36** 1L1300C R/W: Job No.: 0.98 Length: MPO: N Construction: 59 AC-State: Fund Cat: Taking Care Of System 51 State: 13 Local: FFOS: 0 0 0 Sec Cat: Low Type Resurfacing Awd Date: Winter 13 Anticipated Fed Cat: S.T.P. 0 Payments: TIP#: Future Cost: Estimate Total

Jun-25-2012 Section 4 - 6 District Northwest Dollars in Thousands

^{*} Subject to the approval of the Transportation Improvement Plan by the governing Metropolitan Planning Organization.



P.O. Box 270 Jefferson City, MO 65102

Construction contingency applied to construction cost in the year the project is awarded. Three percent project growth factor compounded annually is applied to right-of-way and construction costs in program years 2, 3, 4, and 5. STATE FISCAL YEAR PROJECT BUDGETING No inflation is applied to the Funding From Other Sources (FFOS) or Payments. 7/2012- 7/2013- 7/2014- 7/2015- 7/2016-Engineering includes PE costs, CE costs and R/W incidentals. Prior Prog. 6/2013 6/2014 6/2015 6/2016 6/2017 County: Dekalb Resurface roadway from Pence Road to Loop 35 South intersection in Cameron. 50 92 0 0 Engineering: Route: US 69 Job No.: 1P2214 R/W: Length: 2.00 MPO: N Construction: 970 0 0 Fund Cat: Taking Care Of System AC-State: 850 State: 212 Local: FFOS: 0 0 0 Thin Lift Overlay S.T.P. Awd Date: Winter 13 Anticipated Fed Cat: Payments: 0 TIP #: Future Cost: Estimate Total: 1.112 Gentry Resurface roadway through Albany from Rte. 136 on the west side to Rte. 136 on the County: 25 242 0 0 0 Engineering: BU 136 north side. Project also includes work on sidewalks for ADA compliance. Route: 1S2198 R/W: Job No.: 1.74 MPO: N Length: Construction: 605 0 Fund Cat: Taking Care Of System 681 State: 170 Local: FFOS: Sec Cat: Low Type Resurfacing Awd Date: Fall 12 Anticipated Fed Cat: S.T.P. Payments: 0 TIP#: Future Cost: Estimate Total County: Gentry Pavement reconstruction with curbs, gutters and sidewalks from Bus. 136, in downtown 100 0 0 72 0 Engineering: MO 85 Route: Albany, to the bridge over Town Branch south of the business district. Job No.: 1S0877 R/W: 15 1.54 MPO: N Length: 1,184 0 Construction: Fund Cat: Major Projects & Emerging Needs AC-State: 1.005 State: **251** Local: 0 0 0 FFOS: Sec Cat: Rehab And Reconst Awd Date: Fall 12 Anticipated Fed Cat: S.T.P. Payments: 0 1.371 TIP#: Future Cost: Estimate Total: Gentry Thin lift overlay from Rte. 169, in King City, to Rte. 69 in Daviess County. Project also County: 15 0 Engineering: 158 0 0 RTZincludes coldmilling, curb reconstruction, and work for ADA compliance on sidewalks in Route: Job No.: 1L1301 King City. R/W· 5 Length: 21.04 MPO: N Construction: 1,500 Fund Cat: Taking Care Of System AC-State: 1,330 State: 333 Local: FFOS: 0 0 Sec Cat: Low Type Resurfacing Awd Date: Fall 12 Anticipated Fed Cat: S.T.P. Payments: 0 TIP#: Future Cost: Estimate Total: 1,678 County: Grundy Resurfacing and shoulder improvements from Trenton to Rte. 5, south of Milan. 29 36 299 0 0 Engineering: Route: MO 6 2P0782 R/W: 0 0 Job No.: 25.44 Length: MPO: N Construction: 4.267 Fund Cat: Taking Care Of System AC-State: 3.682 State: **920** Local: FFOS: 0 0 0 Sec Cat: Thin Lift Overlay Awd Date: Fall 13 Anticipated Fed Cat: S.T.P. 0 Payments: TIP#: Future Cost: Estimate Total 4.631

Jun-25-2012 Section 4 - 7 District Northwest Dollars in Thousands

 $^{{}^*\} Subject\ to\ the\ approval\ of\ the\ Transportation\ Improvement\ Plan\ by\ the\ governing\ Metropolitan\ Planning\ Organization.$



P.O. Box 270 Jefferson City, MO 65102

Construction contingency applied to construction cost in the year the project is awarded. Three percent project growth factor compounded annually is applied to right-of-way and construction costs in program years 2, 3, 4, and 5. STATE FISCAL YEAR PROJECT BUDGETING No inflation is applied to the Funding From Other Sources (FFOS) or Payments. 7/2012- 7/2013- 7/2014- 7/2015- 7/2016-Engineering includes PE costs, CE costs and R/W incidentals. 6/2013 Prior Prog. 6/2014 6/2015 6/2016 6/2017 County: Harrison Pavement resurfacing and shoulder improvements from east of I-35, in Bethany, to the 125 5 5 179 Engineering: Route: **US 136** Mercer County line. Job No.: 1P2225 R/W: Length: 15.69 MPO: N Construction: 0 2,730 0 Fund Cat: Taking Care Of System AC-State: **2.335** State: **584** Local: FFOS: 0 A 0 Thin Lift Overlay S.T.P. Awd Date: 2015 Anticipated Fed Cat: Payments: 0 TIP #: Future Cost: Estimate Total 3.044 Harrison Job Order Contracting for payement repair from the Iowa State line to Rte. 6 in Daviess County: 20 0 0 0 Engineering: **IS 35** Route: County near Winston. 2I2165D R/W: Job No.: 49.20 MPO: N Length: 250 Construction: 0 0 Fund Cat: Statewide Interstate And Major Bridge Fed: State: 270 Local: FFOS: **Spring 13** Anticipated Fed Cat: State Sec Cat: Preventive Maint Awd Date: Payments: 0 TIP#: Future Cost: Estimate Total County: Harrison Replace bridge over Little Creek, 0.5 miles east of Rte. W, near Bethany. Involves bridge 11 74 97 42 0 Engineering: RT F Route: N0163. Job No.: 1S1052 R/W: 5 0 0.10 MPO: N Length: 0 1,136 0 Construction: Fund Cat: Major Projects & Emerging Needs Fed: 1.083 State: 271 Local: 0 0 FFOS: 0 Sec Cat: Rehab And Reconst Awd Date: 2015 Anticipated Fed Cat: **Bridge** Payments: TIP#: Future Cost: Estimate Total 1.365 Harrison Replace bridge deck on bridge over East Fork Big Creek, 0.7 miles west of Rte. 69 near County: 10 5 0 Engineering: 33 0 RT W Bethany. Involves bridge A1370. Route: Job No.: 1P2231 R/W· 0 Length: 0.10 MPO: N Construction: 420 92 Local: Fund Cat: Taking Care Of System Fed: 366 State: FFOS: 0 0 0 Sec Cat: Rehab And Reconst Awd Date: Fall 13 Anticipated Fed Cat: Bridge Payments: 0 TIP#: Future Cost: Estimate Total: Pavement and shoulder improvements from Rte. 59, south of Oregon, to the Bus. 71 County: Holt 136 5 472 0 0 Engineering: IS 29 interchange north of St. Joseph. Route: 1I2212 R/W: 0 Job No.: 13.84 MPO: Y Length: Construction: 7,004 Fund Cat: Statewide Interstate And Major Bridge AC-State: 6,732 State: 749 Local: FFOS: 0 0 0 I/M Federal Oversight Sec Cat: Rehab And Reconst Awd Date: **2014** Anticipated Fed Cat: 0 Payments: TIP#: HRR-62 Future Cost: Estimate Total 7,61

Jun-25-2012 Section 4 - 8 District Northwest Dollars in Thousands

^{*} Subject to the approval of the Transportation Improvement Plan by the governing Metropolitan Planning Organization.



P.O. Box 270 Jefferson City, MO 65102

Construction contingency applied to construction cost in the year the project is awarded. Three percent project growth factor compounded annually is applied to right-of-way and construction costs in program years 2, 3, 4, and 5. STATE FISCAL YEAR PROJECT BUDGETING No inflation is applied to the Funding From Other Sources (FFOS) or Payments. 7/2012- 7/2013- 7/2014- 7/2015- 7/2016-Engineering includes PE costs, CE costs and R/W incidentals. 6/2013 Prior Prog. 6/2014 6/2015 6/2016 6/2017 County: Holt Replace bridge decks on twin bridges 2.7 miles north of Oregon over Rte. 59. Involves 21 53 117 Engineering: Route: IS 29 bridges A1393. Job No.: 113015 R/W: Length: 0.10 MPO: N Construction: 0 1,328 0 Fund Cat: Statewide Interstate And Major Bridge AC-State: **1.367** State: 152 Local: FFOS: 0 A 0 I/M Rehab And Reconst Awd Date: 2015 Anticipated Fed Cat: Payments: TIP #: Estimate Total 1,519 Future Cost: Linn Thin lift overlay from Rte. 11 to Rte. 36 near Bucklin. County: 58 0 0 0 Engineering: MO 129 Route: R/W: Job No.: 1L1300E 14.80 Length: MPO: N Construction: 731 0 0 Fund Cat: Taking Care Of System 631 State: 158 Local: FFOS: Sec Cat: Low Type Resurfacing Awd Date: Fall 12 Anticipated Fed Cat: S.T.P. Payments: 0 TIP#: Future Cost: Estimate Total County: Linn Replace bridge over Clark Branch, 0.8 miles west of Rte. ZZ, near Marceline. Project 25 49 0 14 0 Engineering: RT WW Route: involves bridge T0806. Job No.: 2S2158 R/W: 0 0.20 MPO: N Length: 625 0 Construction: Fund Cat: Taking Care Of System Fed: 552 State: **137** Local: 0 0 FFOS: 0 Sec Cat: Rehab And Reconst Awd Date: Fall 13 Anticipated Fed Cat: **Bridge** Payments: 0 714 TIP#: Future Cost: Estimate Total: Livingston Cost share project with the city of Chillicothe for bridge improvements over IMLR County: 530 0 Engineering: 116 0 0 RT V railroad 0.5 mile north of Chillicothe. Project involves bridge Y0570. \$1,500,000 from the Route: Job No.: 2S0787 city of Chillicothe, \$1,334,000 from Cost Share funds. R/W· 1,060 Length: 0.20 MPO: N Construction: 1,990 Fund Cat: Taking Care Of System Fed: 1,648 State: 23 Local: 435 FFOS: 1,065 0 0 0 1,769 Sec Cat: Rehab And Reconst Awd Date: Summer 12 Anticipated Fed Cat: **Bridge** Payments: 0 TIP#: Future Cost: Estimate Total: 3,696 Mercer Replace bridge over Brushy Creek 5.7 miles south of Rte. B near Mercer. Project involves County: 20 1 1 13 24 41 Engineering: Route: RT P bridge P0670. 2S2179 R/W: 0 0 Job No.: 1 Length: 0.20 MPO: N Construction: 548 Fund Cat: Taking Care Of System 503 State: **126** Local: FFOS: 0 0 0 Rehab And Reconst 2017 Anticipated Fed Cat: Sec Cat: Awd Date: Bridge 0 Payments: TIP#: Future Cost: Estimate Total

Jun-25-2012 Section 4 - 9 District Northwest Dollars in Thousands

 $^{{}^*\} Subject\ to\ the\ approval\ of\ the\ Transportation\ Improvement\ Plan\ by\ the\ governing\ Metropolitan\ Planning\ Organization.$



P.O. Box 270 Jefferson City, MO 65102

Construction contingency applied to construction cost in the year the project is awarded. Three percent project growth factor compounded annually is applied to right-of-way and construction costs in program years 2, 3, 4, and 5. STATE FISCAL YEAR PROJECT BUDGETING No inflation is applied to the Funding From Other Sources (FFOS) or Payments. 7/2012- 7/2013- 7/2014- 7/2015- 7/2016-Engineering includes PE costs, CE costs and R/W incidentals. 6/2013 Prior Prog. 6/2014 6/2015 6/2016 6/2017 County: Nodaway Resurface roadway from Bus. 71 north intersection to south of Rte. V in Maryville. 38 63 200 Engineering: Route: **US 71** Job No.: 1P2226 R/W: Length: 5.79 MPO: N Construction: 0 3,464 0 Fund Cat: Taking Care Of System AC-State: 3.011 State: 754 Local: FFOS: 0 A 0 Thin Lift Overlay Awd Date: 2015 Anticipated Fed Cat: N.H.S. Payments: 0 TIP #: 3,770 Future Cost: Estimate Total Nodaway Replace bridge deck over Mill Creek, 0.7 miles east of Rte. YY, near Elmo. Project County: 16 5 30 0 0 Engineering: RT C involves bridge A1379. Route: 1S0992 R/W: 0 Job No.: 0.10 MPO: N Length: Construction: 375 0 Fund Cat: Taking Care Of System 328 State: 82 Local: FFOS: 0 Awd Date: Fall 13 Anticipated Fed Cat: Sec Cat: Rehab And Reconst Bridge Payments: 0 TIP#: Future Cost: Estimate Total 426 County: Putnam Replace bridge over Shoal Creek 2.2 miles north of Rte. 129 near Unionville. Project 20 10 1 21 Engineering: RT CC Route: involves bridge N0074. Job No.: 2S2180 R/W: 0 0.20 MPO: N Length: 482 0 Construction: Fund Cat: Taking Care Of System Fed: 446 State: 110 Local: 0 0 0 FFOS: Sec Cat: Rehab And Reconst Awd Date: 2017 Anticipated Fed Cat: **Bridge** Payments: 0 576 TIP#: Future Cost: Estimate Total Sullivan Resurfacing and shoulder improvements from Rte. 5, north of Milan, to to Rte. 129 in County: Engineering: 15 113 0 **MO 6** Route: Green City. Job No.: 2P0782B R/W· 0 Length: 24.19 MPO: N Construction: 1,627 Fund Cat: Taking Care Of System AC-State: 1,407 State: 352 Local: FFOS: 0 0 Sec Cat: Thin Lift Overlay Awd Date: 2015 Anticipated Fed Cat: S.T.P. Payments: 0 TIP#: Future Cost: Estimate Total: 1,762 County: Various Thin lift overlays on various minor routes in the Northwest District. 80 5 280 0 0 Engineering: Route: Various 1L1400 R/W: 0 Job No.: 0.00 Length: MPO: N Construction: 4.120 Fund Cat: Taking Care Of System AC-State: **3.524** State: 881 Local: FFOS: 0 0 0 Fall 13 Anticipated Fed Cat: S.T.P. Sec Cat: Low Type Resurfacing Awd Date: 0 Payments: TIP#: Future Cost: Estimate Total 4,485

Jun-25-2012 Section 4 - 10 District Northwest Dollars in Thousands

^{*} Subject to the approval of the Transportation Improvement Plan by the governing Metropolitan Planning Organization.



P.O. Box 270 Jefferson City, MO 65102

Construction contingency applied to construction cost in the year the project is awarded. Three percent project growth factor compounded annually is applied to right-of-way and construction costs in program years 2, 3, 4, and 5. STATE FISCAL YEAR PROJECT BUDGETING No inflation is applied to the Funding From Other Sources (FFOS) or Payments. 7/2012- 7/2013- 7/2014- 7/2015- 7/2016-Engineering includes PE costs, CE costs and R/W incidentals. 6/2013 Prior Prog. 6/2014 6/2015 6/2016 6/2017 County: Various Thin lift overlay on various routes in the Northwest District. 24 40 296 Engineering: Route: Various Job No.: 1L1500 R/W: Length: 0.00 MPO: N Construction: 0 4,244 0 Fund Cat: Taking Care Of System AC-State: **3.683** State: **921** Local: FFOS: 0 0 0 S.T.P. Low Type Resurfacing Awd Date: 2015 Anticipated Fed Cat: Payments: 0 4,604 TIP #: Future Cost: Estimate Total Various Improvements to pedestrian ramps, crosswalks and sidewalks for ADA compliance in County: Engineering: 120 5 60 0 0 Various various communities in the Northwest District. Route: 1P2219 R/W: 75 Job No.: 0 0.00 MPO: Y Length: Construction: 0 618 0 Fund Cat: Taking Care Of System AC-State: State: 152 Local: FFOS: 0 Rehab And Reconst S.T.P. Sec Cat: Awd Date: Summer 13 Anticipated Fed Cat: Payments: 0 TIP#: **HRR-64** Future Cost: Estimate Total County: Various Job Order Contracting for guard cable and guardrail repair on major routes in the 3 0 2 0 Engineering: Route: Various Northwest District. Job No.: 1P3007 R/W: 0 0.00MPO: Y Length: 361 0 Construction: Fund Cat: Safety Fed: State: **366** Local: 0 0 FFOS: 0 Sec Cat: Safety Awd Date: 2014 Anticipated Fed Cat: State Payments: 0 0 366 TIP#: Future Cost: Estimate Total Various Job Order Contracting for guard cable and guardrail repair on major routes in the County: 5 0 Engineering: 0 0 Various Northwest District. Route: Job No.: 1P3022 R/W· Length: 0.00 MPO: Y Construction: 350 Fund Cat: Safety Fed: State: 355 Local: FFOS: 0 0 0 0 Sec Cat: Safety Awd Date: **Spring 13** Anticipated Fed Cat: State Payments: 0 TIP#: Future Cost: 355 Estimate Total: Various County: Pavement improvements on various major routes in the Northwest District. 10 40 170 0 Engineering: Route: Various 1P3023 R/W: 0 0 Job No.: 0.00 Length: MPO: N Construction: 2,122 Fund Cat: Taking Care Of System AC-State: 1.874 State: **468** Local: FFOS: 0 0 0 Thin Lift Overlay Sec Cat: Awd Date: 2015 Anticipated Fed Cat: S.T.P. 0 Payments: TIP#: Future Cost: Estimate Total 2.342

Jun-25-2012 Section 4 - 11 District Northwest Dollars in Thousands

^{*} Subject to the approval of the Transportation Improvement Plan by the governing Metropolitan Planning Organization.



P.O. Box 270 Jefferson City, MO 65102

Construction contingency applied to construction cost in the year the project is awarded. Three percent project growth factor compounded annually is applied to right-of-way and construction costs in program years 2, 3, 4, and 5. STATE FISCAL YEAR PROJECT BUDGETING No inflation is applied to the Funding From Other Sources (FFOS) or Payments. 7/2012- 7/2013- 7/2014- 7/2015- 7/2016-Engineering includes PE costs, CE costs and R/W incidentals. 6/2013 Prior Prog. 6/2014 6/2015 6/2016 6/2017 County: Various Bridge rehabilitation on various bridges throughout the Northwest District. 60 75 225 Engineering: Route: Various Job No.: 1S3014 R/W: Length: 0.00 MPO: N Construction: 0 3,183 0 Fund Cat: Taking Care Of System Fed: **2.834** State: **709** Local: FFOS: 0 A 0 Rehab And Reconst Awd Date: 2015 Anticipated Fed Cat: Bridge Payments: 0 TIP #: 3,543 Future Cost: Estimate Total Various Pavement improvements on various minor routes in the Northwest District. County: 10 40 170 0 Engineering: Various Route: 1S3026 R/W: Job No.: 0 0 0 0.00 Length: MPO: N Construction: 0 2,122 0 Fund Cat: Taking Care Of System AC-State: 1,874 State: 468 Local: FFOS: Sec Cat: Thin Lift Overlay Awd Date: S.T.P. 2015 Anticipated Fed Cat: Payments: 0 TIP#: Future Cost: Estimate Total 2,342 County: Various Improvements to pedestrian ramps, crosswalks, and sidewalks for ADA compliance in 70 14 35 0 Engineering: Route: Various various communities in the Northwest District. Job No.: 1S3027 R/W: 103 0 0.00MPO: N Length: 0 743 0 Construction: State: Fund Cat: Taking Care Of System AC-State: 771 **194** Local: 0 0 0 FFOS: Sec Cat: Rehab And Reconst Awd Date: 2015 Anticipated Fed Cat: S.T.P. Payments: TIP#: Future Cost: Estimate Total Improve guardrail on divided highway medians at various bridge locations within the Various County: 40 0 Engineering: 79 0 Various Northwest District. Funded by Open Container Program Funds. Route: Job No.: 9P2264D R/W· Length: 0.00 MPO: N Construction: 827 Fund Cat: Safety Fed: 851 State: 95 Local: FFOS: 0 803 0 0 Sec Cat: Safety Awd Date: 2014 Anticipated Fed Cat: Safety Payments: 0 TIP#: Future Cost: Estimate Total: County: Various Signing and striping improvements at various intersections in the Northwest District. 5 10 0 0 Engineering: Route: Various Funded by Open Container Program Funds. 9P2264K R/W: 0 Job No.: 0.00 Length: MPO: N Construction: Fund Cat: Safety Fed: 74 State: 10 Local: FFOS: 0 67 0 2014 Anticipated Fed Cat: Sec Cat: Safety Awd Date: Safety 0 Payments: TIP#: Future Cost: Estimate Total

Jun-25-2012 Section 4 - 12 District Northwest Dollars in Thousands

^{*} Subject to the approval of the Transportation Improvement Plan by the governing Metropolitan Planning Organization.





P.O. Box 270 Jefferson City, MO 65102

Construction contingency applied to construction cost in the year the project is awarded. Three percent project growth factor compounded annually is applied to right-of-way and construction costs in program years 2, 3, 4, and 5. STATE FISCAL YEAR PROJECT BUDGETING No inflation is applied to the Funding From Other Sources (FFOS) or Payments. 7/2012- 7/2013- 7/2014- 7/2015- 7/2016-Engineering includes PE costs, CE costs and R/W incidentals. Prior Prog. 6/2013 6/2014 6/2015 6/2016 6/2017 Worth Thin lift overlay from Rte. 46, in Allendale, to Rte. 136 in Albany. County: Engineering: 97 0 0 Route: RT C Job No.: 1L1300D R/W: Length: 17.36 MPO: N Construction: 1,233 0 0 Fund Cat: Taking Care Of System AC-State: 1,064 State: 266 Local: FFOS: 0 0 0 0 Low Type Resurfacing Fall 12 Anticipated Fed Cat: S.T.P. Sec Cat: Awd Date: Payments: 0 TIP #: Future Cost: Estimate Total: 1,330

Dollars in Thousands

^{*} Subject to the approval of the Transportation Improvement Plan by the governing Metropolitan Planning Organization.

Jun-25-2012 Section 4 - 13 District Northwest





P.O. Box 270 Jefferson City, MO 65102

Construction contingency applied to construction cost in the year the project is awarded. Three percent project growth factor compounded annually is applied to right-of-way and construction costs in program years 2, 3, 4, and 5.

No inflation is applied to the Funding From Other Sources (FFOS) or Payments. Engineering includes PE costs, CE costs and R/W incidentals.

	STA	STATE FISCAL YEAR PROJECT BUDGETING							
	Prior	7/2012-	7/2013-	7/2014-	7/2015-	7/2016-			
	Prog.	6/2013	6/2014	6/2015	6/2016	6/2017			
FFOS:	1,065	1,769	870	0	0	0			
Total R/W:	1,075	282	118	3	2	0			
Total Construction:	0	27,520	50,201	39,119	2,161	1,030			
Paybacks:	0	0	0	0	0	0			
Sub-Total:	1,075	27,802	50,319	39,122	2,163	1,030			
Total Engineering:	4,129	3,337	4,546	2,977	229	81			
Grand Total:	5,204	31,139	54,865	42,099	2,392	1,111			
		2013	2014	2015	2016	2017			
	State	5,967	9,541	7,064	477	223			
	AC-State	22,525	28,079	26,831	0	0			
	Local	435	0	0	0	0			
Su	b-total State	28,927	37,620	33,895	477	223			
Federal									
Sub-t	total Federal	2,212	17,245	8,204	1,915	888			
G	Frand Total	31,139	54,865	42,099	2,392	1,111			

Project Count: 61

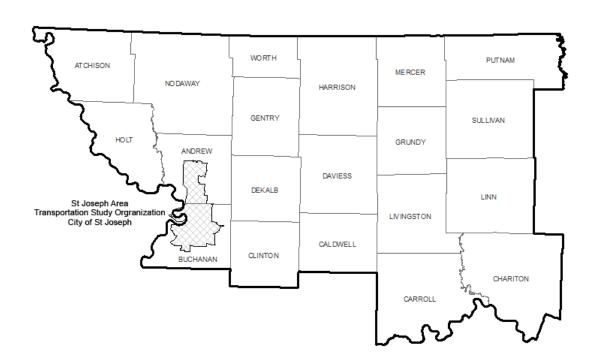
Dollars in Thousands

^{*} Subject to the approval of the Transportation Improvement Plan by the governing Metropolitan Planning Organization.

Jun-25-2012 Section 4 - 1 District Northwest

PAYMENT PROJECTS







P.O. Box 270 Jefferson City, MO 65102

Construction contingency applied to construction cost in the year the project is awarded. Three percent project growth factor compounded annually is applied to right-of-way and construction costs in program years 2, 3, 4, and 5. STATE FISCAL YEAR PROJECT BUDGETING No inflation is applied to the Funding From Other Sources (FFOS) or Payments. 7/2012- 7/2013- 7/2014- 7/2015- 7/2016-Engineering includes PE costs, CE costs and R/W incidentals. 6/2013 6/2014 Prior Prog. 6/2015 6/2016 6/2017 County: Buchanan Payment to KDOT for bridge improvements over the Missouri River at Atchison, Kansas. Engineering: 0 0 Route: US 59 KDOT performed bridge repairs in 2007. Estimate represents MoDOT share of costs, Job No.: 1P1056 reimbursement in 2012. Project involves bridge K0697. R/W: Length: 0.26 MPO: N Construction: 0 0 Fund Cat: Statewide Interstate And Major Bridge Fed: State: 270 Local: FFOS: 0 0 0 State Preventive Maint Awd Date: N/A Anticipated Fed Cat: Payments: 270 O TIP#: Estimate Total: 270 Future Cost: Buchanan Reimbursement to KDOT to repair bridge deck on bridge over Missouri River at County: 0 0 0 0 Engineering: **US 59** Atchison, Kansas, KDOT performed the repairs in 2011. Estimate represents MoDOT's Route: 1P3002 share of costs, with reimbursement to KDOT in 2013. Project involves bridge K0697. R/W: Job No.: 0.25 Length: MPO: N Construction: 0 0 Fund Cat: Statewide Interstate And Major Bridge Fed: 70 State: 18 Local: FFOS: Sec Cat: Awd Date: Rehab And Reconst N/A Anticipated Fed Cat: **Bridge** Payments: 88 O TIP#: Future Cost: Estimate Total County: Grundy Payback in SFY 2013 from the Cost Share program to the City of Trenton for MTFC loan 0 0 0 Engineering: US 65 Route: to accelerate 2P2187. Project in association with 2P0777. Job No.: 2P2187Z R/W: 0.20 MPO: N Length: 0 0 Construction: 382 Local: Fund Cat: Major Projects & Emerging Needs Fed: State: 382 0 0 0 FFOS: Sec Cat: **Systems Operations** Awd Date: N/A Anticipated Fed Cat: State 382 Payments: 0 382 TIP#: Future Cost: Estimate Total: Harrison Section 14 streambank protection at the bridge over Thompson River near Cainsville. County: 0 Engineering: 10 0 0 RT N Corps of Engineers to design, award and administer project. Costs represent MoDOT's Route: Job No.: 1S3024 share. Involves Bridge A1412. Payment to Corps in FY 2013. R/W· 20 Length: 0.10 MPO: N Construction: Fund Cat: Major Projects & Emerging Needs AC-State: 264 State: 66 Local: FFOS: 0 0 0 0 Sec Cat: Rehab And Reconst Awd Date: N/A Anticipated Fed Cat: S.T.P. Payments: 300 0 TIP#: Future Cost: Estimate Total: Payment to Nebraska for removal of the existing bridge and approach spans over the Holt County: 0 0 0 0 Engineering: Missouri River at Rulo, Nebraska. Nebraska is the lead state and will award project. Cost **US 159** Route: represents Missouri's share. Estimated cost is \$1.643 million. Project involves bridge R/W: Job No.: 1P1981 L0097. Construction: Length: 0.21 MPO: N Fund Cat: Statewide Interstate And Major Bridge State: 182 Local: Fed: 727 FFOS: 0 0 0 Sec Cat: Rehab And Reconst Awd Date: N/A Anticipated Fed Cat: **Bridge** 909 Payments: 909 TIP #: Future Cost: Estimate Total

Jun-25-2012 Section 4 - 1 District Northwest Dollars in Thousands

^{*} Subject to the approval of the Transportation Improvement Plan by the governing Metropolitan Planning Organization.



P.O. Box 270 Jefferson City, MO 65102

Construction contingency applied to construction cost in the year the project is awarded. Three percent project growth factor compounded annually is applied to right-of-way and construction costs in program years 2, 3, 4, and 5. STATE FISCAL YEAR PROJECT BUDGETING No inflation is applied to the Funding From Other Sources (FFOS) or Payments. 7/2012- 7/2013- 7/2014- 7/2015- 7/2016-Engineering includes PE costs, CE costs and R/W incidentals. 6/2013 Prior Prog. 6/2014 6/2015 6/2016 6/2017 County: Various Payment for 3M tape installation warranty. Northwest District share. Funding by 0 0 Engineering: Route: Various operations funds. Job No.: 1P0145 R/W: Length: 0.00 MPO: Y Construction: 0 0 Fund Cat: Taking Care Of System Fed: State: 12 Local: FFOS: 115 12 0 0 0 State **Systems Operations** Awd Date: N/A Anticipated Fed Cat: Payments: 115 12 0 127 TIP #: Future Cost: Estimate Total Various On-call work zone enforcement on various routes in the Northwest District. County: 0 0 0 Engineering: Various Route: 1P1053 R/W: Job No.: 0.00 Length: MPO: Y Construction: 0 0 Fund Cat: Safety Fed: State: 11 Local: FFOS: N/A Anticipated Fed Cat: State Sec Cat: Safety Awd Date: Payments: 11 0 TIP#: HE-18 Future Cost: Estimate Total Section 14 streambank protection project with Corps of Engineers at a location within the County: Various 5 2 0 Engineering: 0 Northwest District, Corps of Engineers to design and administer the project, Cost shown Route: Various Job No.: 1S3025 is MoDOT's share. Payment to Corps for design work in FY 2013 and 2014. R/W: 20 0.00MPO: N Length: 0 0 Construction: Fund Cat: Major Projects & Emerging Needs AC-State: 262 State: 65 Local: 0 0 0 FFOS: Sec Cat: Rehab And Reconst Awd Date: N/A Anticipated Fed Cat: S.T.P. 40 Payments: 260 TIP#: Future Cost: Estimate Total Various Payback beginning in SFY 2008 for Safe and Sound bridge improvements in the County: 0 Engineering: 0 0 0 Various Northwest District. Formerly District 1 SAS payments. Funding for right of way in 2009 Route: Job No.: 5B0800O from contractor. R/W: 169 Length: 0.00 MPO: Y Construction: Fund Cat: Taking Care Of System Fed: State: 35,970 Local FFOS: 169 0 0 0 Sec Cat: Rehab And Reconst Awd Date: N/A Anticipated Fed Cat: State A F 7,194 Payments: 14,880 7,194 7,194 7,194 7,194 TIP#: **BR-33** Future Cost: Estimate Total: 51.019 Payback beginning in SFY 2008 for Safe and Sound bridge improvements in the Various County: 0 0 0 0 Engineering: Northwest District. Previously District 2 SAS payments. Funding for right of way in Route: Various 2009 from contractor. Partially funded by Northeast, Kansas City Rural and Central R/W: 78 Job No.: 5B0800P districts. Construction: Length: 0.00 MPO: N Fund Cat: Taking Care Of System Fed: State: 16,675 Local FFOS: **78** 0 0 Rehab And Reconst N/A Anticipated Fed Cat: State Sec Cat: Awd Date: A F 6,896 3.335 3.335 3.335 3,335 3,335 Payments: U 23,64 TIP #: Future Cost: Estimate Total:

Jun-25-2012 Section 4 - 2 District Northwest Dollars in Thousands

^{*} Subject to the approval of the Transportation Improvement Plan by the governing Metropolitan Planning Organization.





P.O. Box 270 Jefferson City, MO 65102

STATE FISCAL VEAR PROJECT RUDGETING

Construction contingency applied to construction cost in the year the project is awarded. Three percent project growth factor compounded annually is applied to right-of-way and construction costs in program years 2, 3, 4, and 5.

No inflation is applied to the Funding From Other Sources (FFOS) or Payments. Engineering includes PE costs, CE costs and R/W incidentals.

			COJECT B	ob GETI.	
Prior	7/2012-	7/2013-	7/2014-	7/2015-	7/2016-
Prog.	6/2013	6/2014	6/2015	6/2016	6/2017
362	394	0	0	0	0
247	40	0	0	0	0
0	0	0	0	0	0
1,891	11,632	11,698	10,529	10,529	10,529
2,138	11,672	11,698	10,529	10,529	10,529
2	15	2	0	0	0
2,140	11,687	11,700	10,529	10,529	10,529
	2013	2014	2015	2016	2017
State	11,301	10,763	10,529	10,529	10,529
C-State	316	210	0	0	0
Local	0	0	0	0	0
l State	11,617	10,973	10,529	10,529	10,529
ederal	70	727	0	0	0
Total	11,687	11,700	10,529	10,529	10,529
	362 247 0 1,891 22,138 2 22,140 State C-State	Prog. 6/2013 362 394 247 40 0 0 21,891 11,632 12,138 11,672 2 15 11,687 2013 State 11,301 C-State 316 Local 0 all State 11,617 Federal 70	Prog. 6/2013 6/2014 362 394 0 247 40 0 0 0 0 11,891 11,632 11,698 12,138 11,672 11,698 2 15 2 12,140 11,687 11,700 State 11,301 10,763 C-State 316 210 Local 0 0 al State 11,617 10,973	Prog. 6/2013 6/2014 6/2015 362 394 0 0 247 40 0 0 0 0 0 0 0,1,891 11,632 11,698 10,529 12,138 11,672 11,698 10,529 2 15 2 0 12,140 11,687 11,700 10,529 State 11,301 10,763 10,529 C-State 316 210 0 Local 0 0 0 all State 11,617 10,973 10,529	Prog. 6/2013 6/2014 6/2015 6/2016 362 394 0 0 0 247 40 0 0 0 0 0 0 0 0 0,1,891 11,632 11,698 10,529 10,529 12,138 11,672 11,698 10,529 10,529 2 15 2 0 0 0 12,140 11,687 11,700 10,529 10,529 10,529 State 11,301 10,763 10,529 10,529 10,529 C-State 316 210 0 0 0 Local 0 0 0 0 0 Il State 11,617 10,973 10,529 10,529

Project Count: 10

Dollars in Thousands

^{*} Subject to the approval of the Transportation Improvement Plan by the governing Metropolitan Planning Organization.

Jun-25-2012 Section 4 - 1 District Northwest



Transportation Planning

P.O. Box 270 Jefferson City, MO 65102

Construction contingency applied to construction cost in the year the project is awarded. Three percent inflation compounded annually is applied to right-of-way and construction costs in program years 2, 3, 4, and 5. No inflation is applied to the Funding From Other Sources (FFOS) or Payments. Engineering includes PE costs, CE costs and R/W incidentals.

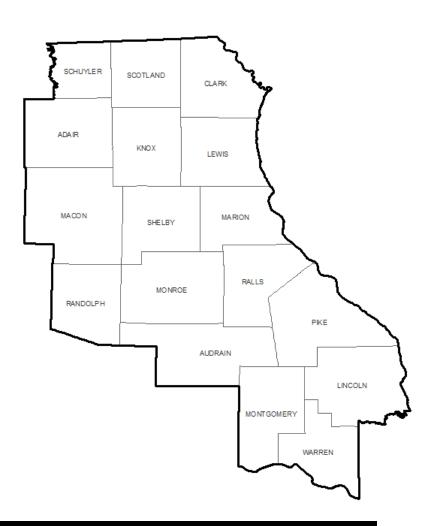
	STA	TE FISCA	L YEAR PI	ROJECT B	UDGETING	G
	Prior	7/2012-	7/2013-	7/2014-	7/2015-	7/2016-
	Prog.	6/2013	6/2014	6/2015	6/2016	6/2017
FFOS:	1,427	2,163	870	0	0	0
Total R/W:	1,322	322	118	3	2	0
Total Construction:	0	27,520	50,201	39,119	2,161	1,030
Paybacks:	21,891	11,632	11,698	10,529	10,529	10,529
Sub-Total:	23,213	39,474	62,017	49,651	12,692	11,559
Total Engineering:	4,131	3,352	4,548	2,977	229	81
Grand Total:	27,344	42,826	66,565	52,628	12,921	11,640
	_	2013	2014	2015	2016	2017
	State	17,268	20,304	17,593	11,006	10,752
	AC-State	22,841	28,289	26,831	0	(
	Local	435	0	0	0	(
Su	b-total State	40,544	48,593	44,424	11,006	10,752
Federal						
Sub-t	total Federal	2,282	17,972	8,204	1,915	888
	Grand Total	42,826	66,565	52,628	12,921	11,640

Project Count: 71

^{*} Subject to the approval of the Transportation Improvement Plan by the governing Metropolitan Planning Organization.

Jun-25-2012 Section 4 - 1





MoDOT's Northeast District



P.O. Box 270 Jefferson City, MO 65102

Construction contingency applied to construction cost in the year the project is awarded. Three percent project growth factor compounded annually is applied to right-of-way and construction costs in program years 2, 3, 4, and 5. STATE FISCAL YEAR PROJECT BUDGETING No inflation is applied to the Funding From Other Sources (FFOS) or Payments. 7/2012- 7/2013- 7/2014- 7/2015- 7/2016-Engineering includes PE costs, CE costs and R/W incidentals. 6/2013 Prior Prog. 6/2014 6/2015 6/2016 6/2017 County: Adair Replace bridge over Mussell Fork drainage ditch 0.2 mile east of Sullivan County line. 50 45 154 Engineering: Route: MO 11 Project involves bridge K0305. Job No.: 2S0412B R/W: Length: 0.20 MPO: N Construction: 0 1,468 0 Fund Cat: Taking Care Of System Fed: 1.339 State: 336 Local: FFOS: 0 0 0 Rehab And Reconst Awd Date: 2015 Anticipated Fed Cat: Bridge Payments: 0 TIP #: 1,725 Future Cost: Estimate Total Adair Pavement and shoulder improvements from Bus, Rte. 63 to Rte. 63 in Kirksville. 0 County: 2 2 16 Engineering: MO 11 Route: 2S3003 R/W: Job No.: 0 0 MPO: N Length: 1.00 Construction: 0 212 0 Fund Cat: Major Projects & Emerging Needs 187 State: 45 Local: FFOS: Sec Cat: Low Type Resurfacing 2015 Anticipated Fed Cat: S.T.P. Awd Date: Payments: 0 TIP#: Future Cost: Estimate Total County: Adair Pavement treatment from the Sullivan County line to the Chariton River near Novinger. 0 17 0 0 Engineering: **MO 6** Route: Job No.: 2L1300D R/W: 9.91 MPO: N Length: 212 0 Construction: Fund Cat: Taking Care Of System AC-State: 184 State: 45 Local: 0 0 0 FFOS: 0 Sec Cat: Preventive Maint Awd Date: Fall 12 Anticipated Fed Cat: S.T.P. Payments: 0 229 TIP#: Future Cost: Estimate Total Adair Pavement improvements and upgrade shoulders from east of Rte. 149 at the Chariton County: Engineering: 4 186 0 **MO 6** River to Bus. Rte. 63 in Kirksville. Route: Job No.: 2P0782C R/W· 0 Length: 6.06 MPO: N Construction: 2,250 Fund Cat: Taking Care Of System AC-State: 1,955 State: 489 Local: FFOS: 0 0 Sec Cat: Thin Lift Overlay Awd Date: 2015 Anticipated Fed Cat: S.T.P. Payments: 0 TIP#: Future Cost: Estimate Total: 2,448 County: Adair Pavement improvements from Rte. 6 west to Alternate Rte. 63 north intersection. 97 2 2 51 0 Engineering: Route: BU 63 2P2197 0 R/W: 0 Job No.: Length: 1.16 MPO: N Construction: 751 Fund Cat: Taking Care Of System AC-State: 646 State: 160 Local: FFOS: 0 0 0 Rehab And Reconst Sec Cat: Awd Date: 2015 Anticipated Fed Cat: N.H.S. 0 Payments: TIP#: Future Cost: Estimate Total 903

Jun-25-2012 Section 4 - 1 District Northeast Dollars in Thousands

^{*} Subject to the approval of the Transportation Improvement Plan by the governing Metropolitan Planning Organization.



P.O. Box 270 Jefferson City, MO 65102

Construction contingency applied to construction cost in the year the project is awarded. Three percent project growth factor compounded annually is applied to right-of-way and construction costs in program years 2, 3, 4, and 5. STATE FISCAL YEAR PROJECT BUDGETING No inflation is applied to the Funding From Other Sources (FFOS) or Payments. 7/2012- 7/2013- 7/2014- 7/2015- 7/2016-Engineering includes PE costs, CE costs and R/W incidentals. 6/2013 Prior Prog. 6/2014 6/2015 6/2016 6/2017 County: Adair Pavement and shoulder improvements from Bus. Rte. 63 to Rte. 63 in Kirksville. 2 2 22 Engineering: Route: RT P Job No.: 2S3002 R/W: Length: 1.56 MPO: N Construction: 0 308 0 State: Fund Cat: Major Projects & Emerging Needs AC-State: 268 66 Local: FFOS: 0 0 0 S.T.P. Low Type Resurfacing Awd Date: 2015 Anticipated Fed Cat: Payments: 0 TIP #: Future Cost: Estimate Total Clark Pavement and shoulder improvements from 0.5 mile west of BNSF railroad near Medill to County: Engineering: 89 0 0 0 **US 136** the Rte. 27 interchange at Wayland. Route: 3P2228H Job No.: R/W: 12.96 MPO: N Length: Construction: 1,228 0 Fund Cat: Taking Care Of System AC-State: 1,053 State: 264 Local: FFOS: Awd Date: Winter 13 Anticipated Fed Cat: S.T.P. Sec Cat: Low Type Resurfacing Payments: 0 TIP#: Future Cost: Estimate Total 1,317 County: Clark Bridge improvements over Honey Creek and Buck Run Creek 0.9 mile north and 1.5 43 0 2 62 0 Engineering: US 61 miles south of Rte. Z. Project involves bridges A2828 and A2829. Route: Job No.: 3P2181 R/W: 0 0.06 MPO: N Length: 860 0 Construction: AC-State: 740 Fund Cat: Taking Care Of System State: **184** Local: 0 0 FFOS: 0 Sec Cat: Rehab And Reconst Awd Date: 2014 Anticipated Fed Cat: N.H.S. Payments: 0 TIP#: Future Cost: Estimate Total Knox Replace bridge over Salt River 2 miles east of Macon County line. Project involves bridge County: 87 0 Engineering: 114 0 0 MO 156 X0905. Route: Job No.: 3S0445 R/W· Length: 0.21 MPO: N 1,026 Construction: Fund Cat: Taking Care Of System Fed: 912 State: 228 Local: FFOS: 0 0 Sec Cat: Rehab And Reconst Awd Date: Spring 13 Anticipated Fed Cat: **Bridge** Payments: 0 TIP#: 1,227 Future Cost: Estimate Total: Lewis Replace bridge over Wyaconda River 1.1 miles north of Bus. 61 in LaGrange. Project County: 69 110 0 0 0 Engineering: Route: RT B involves bridge J0982. 3S2160 R/W: 0 Job No.: 0.19 Length: MPO: N Construction: 920 Fund Cat: Taking Care Of System 824 State: **206** Local: FFOS: 0 0 0 0 Rehab And Reconst Sec Cat: Awd Date: **Spring 13** Anticipated Fed Cat: **Bridge** 0 Payments: TIP#: Future Cost: Estimate Total 1,105

Jun-25-2012 Section 4 - 2 District Northeast Dollars in Thousands

 $^{{}^*\} Subject\ to\ the\ approval\ of\ the\ Transportation\ Improvement\ Plan\ by\ the\ governing\ Metropolitan\ Planning\ Organization.$

0



TIP#:

2013-2017 Highway and Bridge Construction Schedule

P.O. Box 270 Jefferson City, MO 65102

Construction contingency applied to construction cost in the year the project is awarded. Three percent project growth factor compounded annually is applied to right-of-way and construction costs in program years 2, 3, 4, and 5. STATE FISCAL YEAR PROJECT BUDGETING No inflation is applied to the Funding From Other Sources (FFOS) or Payments. 7/2012- 7/2013- 7/2014- 7/2015- 7/2016-Engineering includes PE costs, CE costs and R/W incidentals. 6/2013 Prior Prog. 6/2014 6/2015 6/2016 6/2017 County: Lincoln Pavement and shoulder improvements from Rte. 79 to 0.7 mile east of Rte. 61 near Troy. Engineering: 122 0 Route: MO 47 \$20,000 Open Container and \$923,000 Repeat Offender funds. Job No.: 3P2228G R/W: Length: 12.75 MPO: N Construction: 1,702 0 0 Fund Cat: Taking Care Of System AC-State: **1.460** State: **364** Local: FFOS: 943 0 0 0 S.T.P. Low Type Resurfacing Awd Date: Summer 12 Anticipated Fed Cat: Payments: 0 Future Cost: 1.824 TIP #: Estimate Total Lincoln Construct interchange at South Lincoln Drive in Troy. Amendment 3 new major project. County: 490 361 0 0 0 Engineering: US 61 Route: 3P0749 R/W: 4.100 Job No.: MPO: N 0.65 Length: Construction: 5,410 Fund Cat: Amendment 3 FFOS: N.H.S. **Summer 12** Anticipated Fed Cat: Sec Cat: **System Expansion** Payments: 0 TIP#: Future Cost: 0 Estimate Total 10.361 County: Lincoln Pavement treatment from the Pike County line to Rte. 47 near Winfield. 0 27 0 0 Engineering: MO 79 Route: Job No.: 2L1300C R/W: MPO: N Length: 16.94 363 0 Construction: Fund Cat: Taking Care Of System AC-State: **312** State: 78 Local: 0 0 0 FFOS: 0 Sec Cat: Preventive Maint Awd Date: Fall 12 Anticipated Fed Cat: S.T.P. Payments: 0 390 TIP#: Future Cost: Estimate Total Lincoln Bridge improvements over Lost Creek at south city limits of Elsberry. Project involves County: 271 88 0 Engineering: 0 0 MO 79 bridge K0334. Route: Job No.: 3P0459 R/W· Length: 0.13 MPO: N Construction: 991 Fund Cat: Taking Care Of System Fed: 863 State: **216** Local: FFOS: 0 0 0 Sec Cat: Rehab And Reconst Awd Date: Winter 13 Anticipated Fed Cat: **Bridge** Payments: 0 TIP#: 1.354 Future Cost: Estimate Total: County: Lincoln Thin lift overlay from Rte. UU in Silex to Rte. 61. 20 0 0 0 Engineering: Route: RT E 3L1300E R/W: Job No.: 5.25 Length: MPO: N Construction: 268 Fund Cat: Taking Care Of System AC-State: 230 State: 58 Local: FFOS: 0 0 0 0 Fall 12 Anticipated Fed Cat: S.T.P. Sec Cat: Low Type Resurfacing Awd Date:

Future Cost:

Estimate Total

Payments:

 $^{{}^*\} Subject\ to\ the\ approval\ of\ the\ Transportation\ Improvement\ Plan\ by\ the\ governing\ Metropolitan\ Planning\ Organization.$



P.O. Box 270 Jefferson City, MO 65102

Construction contingency applied to construction cost in the year the project is awarded. Three percent project growth factor compounded annually is applied to right-of-way and construction costs in program years 2, 3, 4, and 5. STATE FISCAL YEAR PROJECT BUDGETING No inflation is applied to the Funding From Other Sources (FFOS) or Payments. 7/2012- 7/2013- 7/2014- 7/2015- 7/2016-Engineering includes PE costs, CE costs and R/W incidentals. 6/2013 6/2015 6/2016 6/2017 Prior Prog. 6/2014 County: Lincoln Thin lift overlay from Rte. E. south junction to Rte. 47 at Troy. 41 0 Engineering: Route: RT H Job No.: 3L1300F R/W: Length: 11.03 MPO: N Construction: 563 0 0 Fund Cat: Taking Care Of System AC-State: **483** State: **121** Local: FFOS: 0 0 0 0 Fall 12 Anticipated Fed Cat: S.T.P. Low Type Resurfacing Awd Date: Payments: 0 Estimate Total TIP #: Future Cost: Lincoln Pavement and shoulder improvements from Rte. J to 0.7 mile west of Rte. 61. \$1,000,000 County: Engineering: 10 71 0 0 RT U transferred from the Operating Budget. Route: 2S3001 R/W: Job No.: 0 4.26 MPO: N Length: Construction: 1.030 0 Fund Cat: Taking Care Of System 889 State: 222 Local: FFOS: 1,000 Awd Date: S.T.P. Sec Cat: Low Type Resurfacing **2014** Anticipated Fed Cat: Payments: 0 TIP#: Future Cost: Estimate Total 1,111 County: Lincoln Thin lift overlay from Rte. W to Rte. 79 near Foley. 0 28 0 0 Engineering: RT Y Route: Job No.: 2L1300F R/W: 7.54 MPO: N Length: 385 0 0 Construction: Fund Cat: Taking Care Of System AC-State: 331 State: 82 Local: 0 0 0 FFOS: 0 Sec Cat: Low Type Resurfacing Awd Date: Fall 12 Anticipated Fed Cat: S.T.P. Payments: 0 TIP#: Future Cost: Estimate Total Lincoln Streambank stabilization to protect bridge over Sulphur Creek 1.4 miles west of Rte. HH. County: 43 0 Engineering: 14 0 0 RTZNear bridge number A2595. Route: Job No.: 3S0788 R/W· 10 Length: 0.03 MPO: N Construction: 180 40 Local: Fund Cat: Taking Care Of System AC-State: 164 State: FFOS: 0 0 Sec Cat: Rehab And Reconst Awd Date: Spring 13 Anticipated Fed Cat: S.T.P. Payments: 0 TIP#: Future Cost: Estimate Total: County: Macon Pavement improvements on southbound lanes from south of Rte. M south junction, near 5 5 84 0 Engineering: Route: US 63 Atlanta, to Rte. DD, near Macon. 2P2218 0 R/W: 0 Job No.: Length: 5.41 MPO: N Construction: 990 Fund Cat: Taking Care Of System AC-State: 867 State: 217 Local: FFOS: 0 0 0 Sec Cat: Thin Lift Overlay Awd Date: 2015 Anticipated Fed Cat: N.H.S. 0 Payments: TIP#: Future Cost: Estimate Total 1.091

Jun-25-2012 Section 4 - 4 District Northeast Dollars in Thousands

 $^{{}^*\} Subject\ to\ the\ approval\ of\ the\ Transportation\ Improvement\ Plan\ by\ the\ governing\ Metropolitan\ Planning\ Organization.$



TIP#:

2013-2017 Highway and Bridge Construction Schedule

P.O. Box 270 Jefferson City, MO 65102

0

Construction contingency applied to construction cost in the year the project is awarded. Three percent project growth factor compounded annually is applied to right-of-way and construction costs in program years 2, 3, 4, and 5. STATE FISCAL YEAR PROJECT BUDGETING No inflation is applied to the Funding From Other Sources (FFOS) or Payments. 7/2012- 7/2013- 7/2014- 7/2015- 7/2016-Engineering includes PE costs, CE costs and R/W incidentals. 6/2013 6/2014 Prior Prog. 6/2015 6/2016 6/2017 County: Macon Pavement treatment from Macon Street in Bevier to the Randolph County line. 17 0 Engineering: Route: RT C Job No.: 2L1300E R/W: Length: 10.50 MPO: N Construction: 224 0 0 Fund Cat: Taking Care Of System AC-State: 193 State: 48 Local: FFOS: 0 0 0 Fall 12 Anticipated Fed Cat: S.T.P. Preventive Maint Awd Date: Payments: 0 TIP #: Future Cost: Estimate Total 241 Macon Replace deck on bridge over Brush Creek 1.4 miles west of Rte. 129. Project involves County: 20 10 56 0 0 Engineering: RT WW Route: bridge N0972. 2S2181 R/W: 0 0 Job No.: 0.03 Length: MPO: N Construction: 274 Fund Cat: Taking Care Of System **271** State: 69 Local: FFOS: 0 Awd Date: 2014 Anticipated Fed Cat: Sec Cat: Rehab And Reconst Bridge Payments: 0 TIP#: Future Cost: Estimate Total County: Marion Bridge improvements over South River and Rte. Z over North Fork North River. Project 0 0 13 0 Engineering: MO 168 involves bridges A2127 and R0529. Route: Job No.: 3S2225 R/W: 0.08 MPO: N Length: 156 0 Construction: Fund Cat: Taking Care Of System Fed: 136 State: 33 Local: 0 0 0 FFOS: 0 Sec Cat: Preventive Maint Awd Date: Winter 13 Anticipated Fed Cat: **Bridge** Payments: 0 171 TIP#: Future Cost: Estimate Total Marion Intersection improvements at County Road 344 north of Palmyra. \$732,000 from County: 0 Engineering: 88 0 0 **US 24 Economic Development.** Route: Job No.: 2P3004 R/W· Length: 0.41 MPO: N Construction: 732 Fund Cat: Major Projects & Emerging Needs AC-State: 656 State: **164** Local: FFOS: 732 0 0 Sec Cat: Regional Awd Date: Summer 12 Anticipated Fed Cat: N.H.S. Payments: 0 TIP#: 820 Future Cost: Estimate Total: County: Marion Pavement treatment on various lanes at Rtes. 24 and 61 interchange at Taylor. 16 0 0 0 Engineering: Route: **US 24** 2P3012 R/W: 0 Job No.: 0.07 Length: MPO: N Construction: 209 Fund Cat: Safety 203 State: 22 Local: FFOS: 0 0 0 Sec Cat: Safety Awd Date: Summer 12 Anticipated Fed Cat:

Future Cost:

Jun-25-2012 Section 4 - 5 District Northeast Dollars in Thousands

Estimate Total

Payments:

^{*} Subject to the approval of the Transportation Improvement Plan by the governing Metropolitan Planning Organization.



P.O. Box 270 Jefferson City, MO 65102

Construction contingency applied to construction cost in the year the project is awarded. Three percent project growth factor compounded annually is applied to right-of-way and construction costs in program years 2, 3, 4, and 5. STATE FISCAL YEAR PROJECT BUDGETING No inflation is applied to the Funding From Other Sources (FFOS) or Payments. 7/2012- 7/2013- 7/2014- 7/2015- 7/2016-Engineering includes PE costs, CE costs and R/W incidentals. 6/2013 Prior Prog. 6/2014 6/2015 6/2016 6/2017 County: Marion Pavement improvements from 0.3 mile north of Rte. T in Marion County to Rtes. E and N Engineering: 25 15 218 0 Route: MO 79 in Ralls County. Funded by Open Container Program Funds - \$151,000. Job No.: 3P2193 R/W: Length: 8.01 MPO: N Construction: 3,203 0 Fund Cat: Taking Care Of System Fed: 3.092 State: 344 Local: FFOS: A 151 0 0 Rehab And Reconst Awd Date: **2014** Anticipated Fed Cat: Safety Payments: 0 TIP#: Future Cost: Estimate Total 3,461 Marion Thin lift overlay from Rte. C west junction in Marion County to Rte. 36 interchange at County: 26 0 0 0 Engineering: RTZMonroe City in Ralls County. Route: 3L1300H R/W: Job No.: 6.82 MPO: N Length: Construction: 348 0 Fund Cat: Taking Care Of System 299 State: 75 Local: FFOS: Awd Date: Fall 12 Anticipated Fed Cat: S.T.P. Sec Cat: Low Type Resurfacing Payments: O TIP#: Future Cost: Estimate Total Monroe County: Bridge improvements on Rte. 154 over Elk Fork Salt River and over South Fork Salt 135 0 0 208 0 Engineering: MO 154 Route: River in Monroe County and on Rte. J over Cannon Dam Reservoir and over Lick Creek Job No.: 3S2190C in Ralls County. Project involves bridges A3731, A3732, A3670 and A3762. R/W: 0.68 MPO: N Length: 2,955 0 Construction: Fund Cat: Taking Care Of System AC-State: 2,530 State: 633 Local: 0 0 0 FFOS: Sec Cat: Preventive Maint Awd Date: Winter 13 Anticipated Fed Cat: S.T.P. Payments: 0 3,298 TIP#: Future Cost: Estimate Total Monroe Bridge improvements over Long Branch 2.8 miles south of Rte. D in Monroe County and County: Engineering: 56 0 20 103 0 RTZover Young Creek 2 miles north of Rte. ZZ in Audrain County. Project involves bridges Route: Job No.: 3S2163 A2457 and A2456. R/W· 0 Length: 0.09 MPO: N Construction: 942 Fund Cat: Taking Care Of System Fed: 852 State: 213 Local: FFOS: 0 0 0 0 Sec Cat: Rehab And Reconst Awd Date: 2014 Anticipated Fed Cat: Bridge Payments: 0 TIP#: Future Cost: Estimate Total: 1,121 Grading, drainage, paving and bridge from 0.8 mile north of Rte. WW to 0.3 mile south of Montgomery County: Engineering: 130 71 155 451 0 Rte. WW near New Florence. Project involves a new bridge over Norfolk Southern MO 19 Route: railroad and existing bridge J0953. \$2,250,000 in Community Development Block Grant 0 0 R/W: 474 Job No.: 3P2198 funds. Construction: 5,535 Length: 1.08 MPO: N Fund Cat: Major Projects & Emerging Needs AC-State: 5,349 State: 1,337 Local: FFOS: 2,250 0 0 Sec Cat: System Expansion Awd Date: 2015 Anticipated Fed Cat: S.T.P. 0 Payments: 6,816 TIP #: Future Cost: Estimate Total

Jun-25-2012 Section 4 - 6 District Northeast Dollars in Thousands

 $^{{}^*\} Subject\ to\ the\ approval\ of\ the\ Transportation\ Improvement\ Plan\ by\ the\ governing\ Metropolitan\ Planning\ Organization.$



P.O. Box 270 Jefferson City, MO 65102

Construction contingency applied to construction cost in the year the project is awarded. Three percent project growth factor compounded annually is applied to right-of-way and construction costs in program years 2, 3, 4, and 5. STATE FISCAL YEAR PROJECT BUDGETING No inflation is applied to the Funding From Other Sources (FFOS) or Payments. 7/2012- 7/2013- 7/2014- 7/2015- 7/2016-Engineering includes PE costs, CE costs and R/W incidentals. 6/2013 Prior Prog. 6/2014 6/2015 6/2016 6/2017 County: Montgomery Pavement improvements on eastbound lanes from 1.9 miles west of Rtes. E and Y Engineering: 51 2 76 0 Route: IS 70 interchange in Montgomery County to 0.5 mile west of Rte. 47 in Warren County. Job No.: 312176 R/W: Length: 11.39 MPO: N Construction: 1,107 0 Fund Cat: Taking Care Of System AC-State: 1.067 State: 118 Local: FFOS: 0 0 0 Preventive Maint Fall 13 Anticipated Fed Cat: Awd Date: Payments: 0 TIP#: 1.236 Future Cost: Estimate Total Montgomery Pavement improvements on westbound lanes from 1.1 miles east of Rte. F to the Callaway County: 84 Engineering: 2 2 290 0 IS 70 Route: County line. 312188 R/W: Job No.: 0 0 16.13 Length: MPO: N Construction: 0 4,453 Fund Cat: Statewide Interstate And Major Bridge AC-State: **4.273** State: 474 Local: FFOS: I/M Sec Cat: Rehab And Reconst Awd Date: 2015 Anticipated Fed Cat: Payments: 0 TIP#: Future Cost: Estimate Total County: Montgomery Pavement improvements on eastbound lanes from 1.1 mile west of Rte. 161 to 2 miles east 108 2 2 326 0 Engineering: IS 70 Route: of Rte. F near Jonesburg. 312189 Job No.: R/W: 0 0 12.54 MPO: N Length: 0 5,005 0 Construction: Fund Cat: Statewide Interstate And Major Bridge AC-State: 4,802 State: 533 Local: 0 FFOS: 0 0 Sec Cat: Rehab And Reconst Awd Date: 2015 Anticipated Fed Cat: Federal Oversight Payments: TIP #: Future Cost: Estimate Total: 5,443 Montgomery Bridge improvements over Loutre River 2.2 miles west of Rte. 161. Project involves bridge County: Engineering: 74 2 0 109 0 IS 70 Route: A0971. Job No.: 312195 R/W· 0 Length: 0.11 MPO: N Construction: 1,558 Fund Cat: Statewide Interstate And Major Bridge AC-State: 1,502 State: 167 Local: FFOS: 0 0 Sec Cat: Rehab And Reconst Awd Date: 2014 Anticipated Fed Cat: I/M Payments: 0 TIP#: Future Cost: Estimate Total: 1,743 County: Montgomery Pedestrian improvements on east side of road from West Street to 0.1 mile south of Polar 8 0 0 0 Engineering: Street in Wellsville, District Transportation Enhancement funds - \$52,000. Route: RT AA 3S2230 Job No.: R/W: 3 0.19 Length: MPO: N Construction: 65 Fund Cat: Taking Care Of System 61 State: 15 Local: FFOS: 0 0 52 0 **Systems Operations** S.T.P. Sec Cat: Awd Date: Winter 13 Anticipated Fed Cat: 0 Payments: TIP#: Future Cost: Estimate Total

Jun-25-2012 Section 4 - 7 District Northeast Dollars in Thousands

^{*} Subject to the approval of the Transportation Improvement Plan by the governing Metropolitan Planning Organization.



P.O. Box 270 Jefferson City, MO 65102

Construction contingency applied to construction cost in the year the project is awarded. Three percent project growth factor compounded annually is applied to right-of-way and construction costs in program years 2, 3, 4, and 5. STATE FISCAL YEAR PROJECT BUDGETING No inflation is applied to the Funding From Other Sources (FFOS) or Payments. 7/2012- 7/2013- 7/2014- 7/2015- 7/2016-Engineering includes PE costs, CE costs and R/W incidentals. 6/2013 Prior Prog. 6/2014 6/2015 6/2016 6/2017 County: Pike Thin lift overlay from Rte. M in Pike County to Rte. 19 north junction in Montgomery 0 0 Engineering: Route: MO 161 City in Montgomery County. Job No.: 3L1300G R/W: Length: 17.72 MPO: N Construction: 904 0 0 Fund Cat: Taking Care Of System AC-State: 775 State: 193 Local: FFOS: 0 0 0 Fall 12 Anticipated Fed Cat: S.T.P. Low Type Resurfacing Awd Date: Payments: 0 Estimate Total TIP #: Future Cost: Pike Pavement improvements on northbound and southbound lanes from 0.5 mile south of Rte. County: Engineering: 20 119 0 0 0 **US 61** 19 in Ralls County south to 0.7 mile south of Rte. UU in Pike County (3 disconnected Route: 3P0777 R/W: Job No.: sections). Length: 11.92 MPO: N Construction: 1,567 0 Fund Cat: Taking Care Of System AC-State: 1,349 State: 337 Local: FFOS: Fall 12 Anticipated Fed Cat: N.H.S. Sec Cat: Preventive Maint Awd Date: Payments: 0 TIP#: Future Cost: Estimate Total 1,706 County: Pike Replace bridge over Little Calumet Creek 2.3 miles north of Rte. N, near Clarksville. 113 0 142 0 0 Engineering: MO 79 Project involves bridge K0315. Route: Job No.: 3P2200 R/W: Length: 0.05 MPO: N 1,301 0 Construction: Fund Cat: Taking Care Of System Fed: 1.154 State: 289 Local: 0 0 0 FFOS: Sec Cat: Rehab And Reconst Awd Date: Winter 13 Anticipated Fed Cat: **Bridge** Payments: TIP#: Future Cost: Estimate Total Ralls County: Pavement improvements on various sections of Rte. 61 in Ralls and Pike counties and Rte. 23 2 Engineering: 128 0 0 **US 61** 54 in Audrain County (7 disconnected sections). Route: Job No.: 3P0778B R/W· 0 Length: 29.36 MPO: N Construction: 1,789 Fund Cat: Taking Care Of System AC-State: 1,535 State: 384 Local: FFOS: 0 0 0 Sec Cat: **Preventive Maint** Awd Date: 2014 Anticipated Fed Cat: N.H.S. Payments: 0 TIP#: Future Cost: Estimate Total: 1,942 County: Randolph Pedestrian improvements on both sides of the road from the city limits to Clinton Street in 23 29 0 0 0 Engineering: MO₃ Route: Clifton Hill. District Transportation Enhancement funds - \$240,000. 2P2224 Job No.: R/W: 18 0.56 Length: MPO: N Construction: 346 Fund Cat: Safety AC-State: 315 State: 78 Local: FFOS: 0 0 240 0 S.T.P. Sec Cat: Safety Awd Date: **Spring 13** Anticipated Fed Cat: 0 0 Payments: TIP#: Future Cost: Estimate Total

Jun-25-2012 Section 4 - 8 District Northeast Dollars in Thousands

 $^{{}^*\} Subject\ to\ the\ approval\ of\ the\ Transportation\ Improvement\ Plan\ by\ the\ governing\ Metropolitan\ Planning\ Organization.$



P.O. Box 270 Jefferson City, MO 65102

Construction contingency applied to construction cost in the year the project is awarded. Three percent project growth factor compounded annually is applied to right-of-way and construction costs in program years 2, 3, 4, and 5. STATE FISCAL YEAR PROJECT BUDGETING No inflation is applied to the Funding From Other Sources (FFOS) or Payments. 7/2012- 7/2013- 7/2014- 7/2015- 7/2016-Engineering includes PE costs, CE costs and R/W incidentals. 6/2013 6/2014 Prior Prog. 6/2015 6/2016 6/2017 County: Randolph Pavement and shoulder improvements From Rte. 24 east junction to Rte. 129 in Roanoke. Engineering: 71 0 Route: MO₃ Funding from Operations Funds. Job No.: 2P3010 R/W: Length: 9.08 MPO: N Construction: 910 0 0 Fund Cat: Taking Care Of System AC-State: 785 State: 196 Local: FFOS: 910 0 0 0 S.T.P. Low Type Resurfacing Awd Date: Winter 13 Anticipated Fed Cat: Payments: 0 981 TIP #: Future Cost: Estimate Total Schuvler Replace bridge over South Fork of North Fabius River 0.7 mile west of Rte. CC near County: 25 13 50 0 0 Engineering: RT C Lancaster. Project involves bridge P0234. Route: 2S2174 R/W: Job No.: 0 0 0.20 MPO: N Length: Construction: 0 547 0 Fund Cat: Taking Care Of System Fed: 488 State: 122 Local: FFOS: 0 Awd Date: 2014 Anticipated Fed Cat: Sec Cat: Rehab And Reconst Bridge Payments: 0 TIP#: Future Cost: Estimate Total County: Shelby Pavement and shoulder improvements from 0.2 mile south of Rte. 36 in Shelby County to 0 0 95 0 Engineering: MO 15 Route: Rte. 154 north junction in Monroe County at Paris. Job No.: 3P2210C R/W: 18.10 MPO: N Length: 1,314 0 Construction: Fund Cat: Taking Care Of System AC-State: 1.127 State: **282** Local: 0 0 0 FFOS: Sec Cat: Low Type Resurfacing Awd Date: Winter 13 Anticipated Fed Cat: S.T.P. Payments: 0 TIP#: 1,409 Future Cost: Estimate Total Shelby Lighting improvements at Rte. 151 interchange in Clarence. County: 0 Engineering: 0 0 **US 36** Route: Job No.: 3P2235 R/W· Length: 0.52 MPO: N Construction: 88 19 Local: Fund Cat: Taking Care Of System AC-State: 77 State: FFOS: 0 0 Sec Cat: **Systems Operations** Awd Date: Summer 12 Anticipated Fed Cat: N.H.S. Payments: 0 TIP#: Future Cost: Estimate Total: County: Shelby Pedestrian improvements on north and south sides of road from 0.3 to 0.2 mile west of 10 0 0 0 Engineering: Route: RT K Rte. 15 in Shelbyville. District Transportation Enhancement funds \$65,000 (\$35,000 of this 3S2229 amount is from TEA-21). R/W: Job No.: 0.13 Length: MPO: N Construction: 81 Fund Cat: Taking Care Of System AC-State: 73 State: 18 Local: FFOS: 0 0 65 0 S.T.P. Sec Cat: **Systems Operations** Awd Date: Winter 13 Anticipated Fed Cat: 0 Payments: TIP#: Future Cost: Estimate Total

Jun-25-2012 Section 4 - 9 District Northeast Dollars in Thousands

^{*} Subject to the approval of the Transportation Improvement Plan by the governing Metropolitan Planning Organization.



P.O. Box 270 Jefferson City, MO 65102

Construction contingency applied to construction cost in the year the project is awarded. Three percent project growth factor compounded annually is applied to right-of-way and construction costs in program years 2, 3, 4, and 5. STATE FISCAL YEAR PROJECT BUDGETING No inflation is applied to the Funding From Other Sources (FFOS) or Payments. 7/2012- 7/2013- 7/2014- 7/2015- 7/2016-Engineering includes PE costs, CE costs and R/W incidentals. 6/2013 Prior Prog. 6/2014 6/2015 6/2016 6/2017 County: Various Pavement improvements on various minor routes in the Northeast District. 141 Engineering: Route: Various Job No.: 2L1400 R/W: Length: 0.00 MPO: N Construction: 2,101 0 Fund Cat: Taking Care Of System AC-State: 1.795 State: 448 Local: FFOS: 0 0 0 Fall 13 Anticipated Fed Cat: S.T.P. Low Type Resurfacing Awd Date: Payments: 0 Future Cost: 2,249 TIP #: Estimate Total: Various Pavement improvements on various minor routes in the Northeast District. County: 0 141 0 Engineering: Various Route: 2L1500 R/W: 0 0 Job No.: 0.00 MPO: N Length: Construction: 0 2,164 Fund Cat: Taking Care Of System AC-State: 1,844 State: 461 Local: FFOS: Awd Date: S.T.P. Sec Cat: Low Type Resurfacing 2015 Anticipated Fed Cat: Payments: 0 TIP#: Estimate Total 2,311 Future Cost: County: Various Pavement improvements on various minor routes in the Northeast District. 0 141 0 Engineering: Various Route: Job No.: 2L1600 R/W: 0 0 Length: 0.00MPO: N 2,229 0 Construction: State: Fund Cat: Taking Care Of System AC-State: 1,896 474 Local: 0 0 FFOS: 0 Sec Cat: Low Type Resurfacing Awd Date: 2016 Anticipated Fed Cat: S.T.P. Payments: 0 2.376 TIP#: Future Cost: Estimate Total Various County: Pavement improvements on various major routes in the Northeast District. 0 Engineering: 36 0 Various Route: Job No.: 2P2219 R/W· 0 Length: 0.00 MPO: N Construction: 525 Fund Cat: Taking Care Of System AC-State: 450 State: 112 Local: FFOS: 0 0 0 Sec Cat: **Preventive Maint** Awd Date: 2014 Anticipated Fed Cat: S.T.P. Payments: 0 TIP#: Estimate Total: 566 Future Cost: County: Various Bridge improvements at various locations in the Northeast District. 35 5 50 0 Engineering: Route: Various 2P2220 R/W: 0 0 Job No.: 0.00 Length: MPO: N Construction: 541 Fund Cat: Taking Care Of System AC-State: 478 State: 119 Local: FFOS: 0 0 0 Rehab And Reconst Sec Cat: Awd Date: 2015 Anticipated Fed Cat: S.T.P. 0 Payments: TIP#: Future Cost: Estimate Total 632

Jun-25-2012 Section 4 - 10 District Northeast Dollars in Thousands

 $^{{}^*\} Subject\ to\ the\ approval\ of\ the\ Transportation\ Improvement\ Plan\ by\ the\ governing\ Metropolitan\ Planning\ Organization.$



P.O. Box 270 Jefferson City, MO 65102

Construction contingency applied to construction cost in the year the project is awarded. Three percent project growth factor compounded annually is applied to right-of-way and construction costs in program years 2, 3, 4, and 5. STATE FISCAL YEAR PROJECT BUDGETING No inflation is applied to the Funding From Other Sources (FFOS) or Payments. 7/2012- 7/2013- 7/2014- 7/2015- 7/2016-Engineering includes PE costs, CE costs and R/W incidentals. 6/2013 6/2015 6/2016 6/2017 Prior Prog. 6/2014 County: Various Bridge improvements at various locations in the Northeast District. 35 2 2 2 55 Engineering: Route: Various Job No.: 2P2221 R/W: Length: 0.00 MPO: N Construction: 0 557 Fund Cat: Taking Care Of System AC-State: 496 State: 122 Local: FFOS: 0 0 0 Rehab And Reconst S.T.P. Awd Date: **2016** Anticipated Fed Cat: Payments: 0 TIP #: Estimate Total Future Cost: Various Intersection improvements at various locations on major routes in the Northeast District. County: Engineering: 25 108 0 0 Various Route: 2P2226 R/W: Job No.: 0 0 0.00 MPO: N Length: Construction: 1.030 0 Fund Cat: Taking Care Of System 930 State: 233 Local: FFOS: 0 Awd Date: 2014 Anticipated Fed Cat: S.T.P. Sec Cat: Rehab And Reconst Payments: 0 TIP#: Future Cost: Estimate Total 1,168 County: Various Bridge improvements at various locations in the Northeast District. 2 2 2 214 Engineering: Various Route: Job No.: 2P3008 R/W: 0 0 0.00MPO: N Length: 2,229 0 Construction: Fund Cat: Major Projects & Emerging Needs AC-State: 1,960 State: 489 Local: 0 0 FFOS: 0 Sec Cat: Rehab And Reconst Awd Date: 2016 Anticipated Fed Cat: S.T.P. Payments: 0 TIP#: Future Cost: 2,449 Estimate Total Various County: Pavement improvements on various major routes in the Northeast District. 2 2 432 Engineering: 0 Various Route: Job No.: 2P3011 R/W· 0 Length: 0.00 MPO: N Construction: 6,365 Fund Cat: Major Projects & Emerging Needs AC-State: 5,442 State: 1,359 Local: FFOS: 0 0 Sec Cat: Thin Lift Overlay Awd Date: 2015 Anticipated Fed Cat: S.T.P. Payments: 0 TIP#: Future Cost: 6.801 Estimate Total: County: Various Pavement improvements on various major routes and/or regionally significant minor 2 2 353 0 Engineering: Route: Various routes in the Northeast District. 2S3006 0 R/W: 0 Job No.: Length: 0.00 MPO: N Construction: 5,305 Fund Cat: Major Projects & Emerging Needs AC-State: 4,530 State: 1.132 Local: FFOS: 0 0 0 S.T.P. Sec Cat: Low Type Resurfacing Awd Date: 2015 Anticipated Fed Cat: Payments: TIP#: Future Cost: Estimate Total 5,662

Jun-25-2012 Section 4 - 11 District Northeast Dollars in Thousands

 $^{{}^*\} Subject\ to\ the\ approval\ of\ the\ Transportation\ Improvement\ Plan\ by\ the\ governing\ Metropolitan\ Planning\ Organization.$



Sec Cat: Preventive Maint

TIP#:

2013-2017 Highway and Bridge Construction Schedule

P.O. Box 270 Jefferson City, MO 65102

Construction contingency applied to construction cost in the year the project is awarded. Three percent project growth factor compounded annually is applied to right-of-way and construction costs in program years 2, 3, 4, and 5. STATE FISCAL YEAR PROJECT BUDGETING No inflation is applied to the Funding From Other Sources (FFOS) or Payments. 7/2012- 7/2013- 7/2014- 7/2015- 7/2016-Engineering includes PE costs, CE costs and R/W incidentals. 6/2013 Prior Prog. 6/2014 6/2015 6/2016 6/2017 County: Various Bridge improvements at various locations in the Northeast District. 2 100 306 Engineering: Route: Various Job No.: 2S3007 R/W: Length: 0.40 MPO: N Construction: 0 3,183 0 Fund Cat: Major Projects & Emerging Needs Fed: **2.873** State: 718 Local: FFOS: 0 A 0 Rehab And Reconst Awd Date: 2015 Anticipated Fed Cat: Bridge Payments: TIP #: 3,591 Future Cost: Estimate Total Various Thin lift overlay on various minor routes in the Northeast District. County: 2 194 0 0 Engineering: Various Route: 3L1400 R/W: Job No.: 0 56.00 Length: MPO: N Construction: 2,884 Fund Cat: Taking Care Of System AC-State: **2,465** State: 615 Local: FFOS: 0 Awd Date: S.T.P. Sec Cat: Low Type Resurfacing Fall 13 Anticipated Fed Cat: Payments: 0 TIP#: Future Cost: Estimate Total 3.083 County: Various Thin lift overlay on various minor routes in the Northeast District. 2 139 0 Engineering: Route: Various Job No.: 3L1500 R/W: 0 0 Length: 40.00 MPO: N 2,122 0 0 Construction: Fund Cat: Taking Care Of System AC-State: 1,813 State: **451** Local: 0 0 FFOS: 0 Sec Cat: Low Type Resurfacing Awd Date: 2015 Anticipated Fed Cat: S.T.P. Payments: 0 TIP#: Future Cost: 2,266 Estimate Total Various County: Job Order Contracting for pavement repair on various routes in Schuyler, Scotland, 0 Engineering: 10 0 0 Various Clark, Adair, Knox and Lewis Counties. Route: Job No.: 3P2228B R/W· Length: 0.00 MPO: N Construction: 120 Fund Cat: Taking Care Of System Fed: State: 130 Local: FFOS: 0 0 0 Sec Cat: **Preventive Maint** Awd Date: Summer 12 Anticipated Fed Cat: State Payments: 0 TIP#: Future Cost: Estimate Total: County: Various Job Order Contracting for pavement repair on various routes in Macon, Shelby, Marion, 15 0 0 0 Engineering: Route: Various Randolph, Monroe, Audrain and Ralls Counties. 3P2228C 0 R/W: Job No.: 0.00 Length: MPO: N Construction: 180 Fund Cat: Taking Care Of System State: 195 Local:

Future Cost:

Anticipated Fed Cat:

Awd Date: Summer 12

Jun-25-2012 Section 4 - 12 District Northeast Dollars in Thousands

Estimate Total

State

FFOS:

Payments:

195

0

0

0

0

^{*} Subject to the approval of the Transportation Improvement Plan by the governing Metropolitan Planning Organization.



0.40

Fund Cat: Taking Care Of System

Rehab And Reconst

MPO: N

Awd Date:

Length:

Sec Cat:

TIP#:

2013-2017 Highway and Bridge Construction Schedule

P.O. Box 270 Jefferson City, MO 65102

Construction contingency applied to construction cost in the year the project is awarded. Three percent project growth factor compounded annually is applied to right-of-way and construction costs in program years 2, 3, 4, and 5. STATE FISCAL YEAR PROJECT BUDGETING No inflation is applied to the Funding From Other Sources (FFOS) or Payments. 7/2012- 7/2013- 7/2014- 7/2015- 7/2016-Engineering includes PE costs, CE costs and R/W incidentals. 6/2013 6/2014 6/2015 6/2016 6/2017 Prior Prog. County: Various Job Order Contracting for pavement repair on various routes in Schuyler, Scotland, 0 Engineering: Route: Various Clark, Adair, Knox and Lewis Counties. Job No.: 3P2228D R/W: Length: 0.00 MPO: N Construction: 100 0 0 Fund Cat: Taking Care Of System Fed: State: 109 Local: FFOS: 0 0 0 0 Preventive Maint Awd Date: **Spring 13** Anticipated Fed Cat: Payments: 0 TIP #: Future Cost: Estimate Total Various Job Order Contracting for pavement repair on various routes in Macon, Shelby, Marion, County: Engineering: 9 0 0 0 Various Randolph, Monroe, Audrain and Ralls Counties. Route: 3P2228E Job No.: R/W: 0.00 MPO: N Length: Construction: 100 0 0 Fund Cat: Taking Care Of System Fed: State: 109 Local: FFOS: State Sec Cat: Preventive Maint Awd Date: Spring 13 Anticipated Fed Cat: Payments: 0 TIP#: Future Cost: Estimate Total County: Various Job Order Contracting for pavement repair on various routes in Pike, Lincoln, 0 0 0 Engineering: Route: Various Montgomery and Warren Counties. Job No.: 3P2228F R/W: 0.00MPO: N Length: 100 0 Construction: Fund Cat: Taking Care Of System Fed: State: 109 Local: 0 0 0 FFOS: Sec Cat: Preventive Maint Awd Date: **Spring 13** Anticipated Fed Cat: State Payments: TIP#: Future Cost: Estimate Total Various County: Pavement improvements on various major routes and regionally significant minor routes 80 2 Engineering: 276 0 0 Various in the Northeast District. Route: Job No.: 3P2232 R/W· 0 Length: 0.00 MPO: N Construction: 2,268 Fund Cat: Taking Care Of System AC-State: 2,037 State: 509 Local: FFOS: 0 0 Sec Cat: Thin Lift Overlay Awd Date: 2014 Anticipated Fed Cat: S.T.P. Payments: 0 TIP#: Future Cost: Estimate Total: 2,626 County: Various Bridge improvements at various locations in the Northeast District. 200 2 139 0 0 Engineering: Route: Various 3P2233 R/W: 0 Job No.:

Future Cost:

2014 Anticipated Fed Cat:

Jun-25-2012 Section 4 - 13 District Northeast Dollars in Thousands

Estimate Total

439

Local:

2,401

AC-State: 1,762 State:

S.T.P.

Construction:

FFOS:

Payments:

2,060

0

0

0

^{*} Subject to the approval of the Transportation Improvement Plan by the governing Metropolitan Planning Organization.



Length:

TIP#:

21.48

Sec Cat: Thin Lift Overlay

Fund Cat: Taking Care Of System

MPO: N

Awd Date:

2013-2017 Highway and Bridge Construction Schedule

P.O. Box 270 Jefferson City, MO 65102

Construction contingency applied to construction cost in the year the project is awarded. Three percent project growth factor compounded annually is applied to right-of-way and construction costs in program years 2, 3, 4, and 5. STATE FISCAL YEAR PROJECT BUDGETING No inflation is applied to the Funding From Other Sources (FFOS) or Payments. 7/2012- 7/2013- 7/2014- 7/2015- 7/2016-Engineering includes PE costs, CE costs and R/W incidentals. 6/2013 6/2015 6/2016 6/2017 Prior Prog. 6/2014 County: Various Improve guardrail on divided highway medians at various bridge locations within the Engineering: 2 45 Route: Various Northeast District. Funded by Open Container Program Funds. Job No.: 9P2264E R/W: Length: 0.00 MPO: N Construction: 456 0 Fund Cat: Safety Fed: 452 State: 51 Local: FFOS: 443 0 0 2014 Anticipated Fed Cat: Sec Cat: Safety Awd Date: Safety Payments: 0 TIP #: Future Cost: Estimate Total Various Signing and striping improvements at various intersections in the Northeast District. County: Engineering: 2 19 0 0 Various Funding from Open Container funds. Route: 9P2264L R/W: Job No.: 0 0.00 Length: MPO: N Construction: 133 0 Fund Cat: Safety Fed: 139 State: 15 Local: FFOS: 129 2014 Anticipated Fed Cat: Sec Cat: Safety Awd Date: Safety Payments: 0 TIP#: Future Cost: Estimate Total County: Warren Safety improvements from 1.4 miles south of Rte. CC to 0.7 mile north of Rte. N. Area is 134 110 0 48 0 Engineering: MO 47 Route: commonly known as Hopewell Hill. Job No.: 3P2156 R/W: 506 0 0.48 MPO: N Length: 1,633 0 Construction: Fed: **2,066** Fund Cat: Safety State: 231 Local: 0 0 FFOS: 0 Sec Cat: Safety Awd Date: 2014 Anticipated Fed Cat: Safety Payments: TIP#: Future Cost: 2,431 Estimate Total Warren Bridge improvements over Lake Creek 0.1 mile south of Rte. 94 South junction. Project County: 0 Engineering: 114 5 114 0 MO 47 involves bridge K0094. Route: Job No.: 3P2167 R/W· Length: 0.16 MPO: N Construction: 1,234 Fund Cat: Taking Care Of System Fed: 1,083 State: 270 Local: FFOS: 0 0 0 Sec Cat: Rehab And Reconst Awd Date: 2014 Anticipated Fed Cat: **Bridge** Payments: 0 TIP#: Future Cost: Estimate Total: 1,467 Warren County: Pavement and shoulder improvements from 0.1 mile south of Rtes. M and MM in 84 13 210 0 0 Engineering: Warrenton to Missouri River Bridge in Washington (two disconnected sections). MO 47 Route: 3P2194 0 R/W: 0 Job No.:

Future Cost:

2014 Anticipated Fed Cat:

Jun-25-2012 Section 4 - 14 District Northeast Dollars in Thousands

Estimate Total

State:

S.T.P.

671 Local:

3,435

AC-State: 2,680

Construction:

FFOS:

Payments:

3.128

0

0

0

^{*} Subject to the approval of the Transportation Improvement Plan by the governing Metropolitan Planning Organization.





P.O. Box 270 Jefferson City, MO 65102

Construction contingency applied to construction cost in the year the project is awarded. Three percent project growth factor compounded annually is applied to right-of-way and construction costs in program years 2, 3, 4, and 5. STATE FISCAL YEAR PROJECT BUDGETING No inflation is applied to the Funding From Other Sources (FFOS) or Payments. 7/2012- 7/2013- 7/2014- 7/2015- 7/2016-Engineering includes PE costs, CE costs and R/W incidentals. 6/2013 6/2015 6/2016 6/2017 Prior Prog. 6/2014 County: Warren Thin lift overlay from Rte. 47 in Warrenton to the St. Charles county line. Engineering: 37 0 Route: OR 70 Job No.: 3L1300B R/W: Length: 10.01 MPO: N Construction: 510 0 0 AC-State: Fund Cat: Taking Care Of System 438 State: 109 Local: FFOS: 0 0 0 0 Fall 12 Anticipated Fed Cat: S.T.P. Low Type Resurfacing Awd Date: Payments: 0 Estimate Total TIP #: Future Cost: Warren Thin lift overlay from 0.6 mile east of Rte. 47 in Warrenton to the St. Charles County line County: Engineering: 34 0 0 0 OR 70 (two disconnected sections). Route: 3L1300C R/W: Job No.: 9.17 MPO: N Length: Construction: 468 0 0 Fund Cat: Taking Care Of System **402** State: 100 Local: FFOS: 0 Awd Date: Fall 12 Anticipated Fed Cat: S.T.P. Sec Cat: Low Type Resurfacing Payments: 0 TIP #: Future Cost: Estimate Total County: Warren Thin lift overlay from I-70 north outer road in Wright City to end of state maintenance in 0 0 22 0 Engineering: RT F Route: Innsbrook. Job No.: 3L1300D R/W: 5.64 MPO: N Length: 288 0 0 Construction: AC-State: Fund Cat: Taking Care Of System 248 State: 62 Local: 0 0 0 FFOS: 0 Sec Cat: Low Type Resurfacing Awd Date: Fall 12 Anticipated Fed Cat: S.T.P. Payments: 0 0 310 TIP#: Future Cost: Estimate Total Warren Thin lift overlay from Rte. 47 in Warrenton to Rte. T. County: 0 Engineering: 46 0 0 RT M Route: Job No.: 2L1300G R/W· Length: 12.66 MPO: N Construction: 646 Fund Cat: Taking Care Of System AC-State: 554 State: 138 Local: FFOS: 0 0 0 0 Sec Cat: Low Type Resurfacing Awd Date: Fall 12 Anticipated Fed Cat: S.T.P. Payments: 0 TIP#: Future Cost: Estimate Total: 692

^{*} Subject to the approval of the Transportation Improvement Plan by the governing Metropolitan Planning Organization.

Jun-25-2012 Section 4 - 15 District Northeast





P.O. Box 270 Jefferson City, MO 65102

Construction contingency applied to construction cost in the year the project is awarded. Three percent project growth factor compounded annually is applied to right-of-way and construction costs in program years 2, 3, 4, and 5.

No inflation is applied to the Funding From Other Sources (FFOS) or Payments. Engineering includes PE costs, CE costs and R/W incidentals.

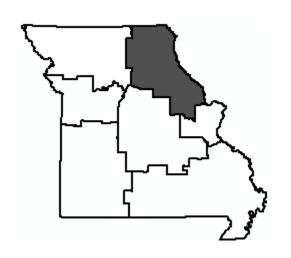
	STA	STATE FISCAL YEAR PROJECT BUDGETING						
	Prior Prog.	7/2012- 6/2013	7/2013- 6/2014	7/2014- 6/2015	7/2015- 6/2016	7/2016- 6/2017		
FFOS:	0	2,942	1,723	2,250	0	0		
Total R/W:	4,110	537	474	0	0	0		
Total Construction:	0	26,960	28,762	40,652	5,015	0		
Paybacks:	0	0	0	0	0	0		
Sub-Total:	4,110	27,497	29,236	40,652	5,015	0		
Total Engineering:	2,775	2,425	2,599	3,005	410	0		
Grand Total:	6,885	29,922	31,835	43,657	5,425	0		
	_	2013	2014	2015	2016	2017		
	State	6,415	5,497	7,721	1,085	0		
	AC-State	18,793	18,332	31,848	4,340	0		
	Local	0	0	0	0	0		
Sui	b-total State	25,208	23,829	39,569	5,425	0		
Federal								
Sub-t	otal Federal	4,714	8,006	4,088	0	0		
G	rand Total	29,922	31,835	43,657	5,425	0		

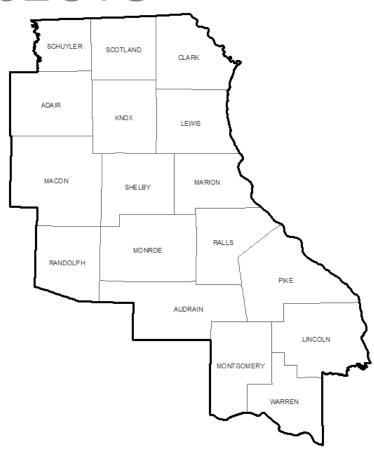
Project Count: 74

^{*} Subject to the approval of the Transportation Improvement Plan by the governing Metropolitan Planning Organization.

Jun-25-2012 Section 4 - 1 District Northeast

PAYMENT PROJECTS





MoDOT's Northeast District



Job No.:

Length:

Sec Cat:

TIP#:

County:

Job No.:

Length:

Sec Cat:

TIP#:

Route:

2P3002

Marion

US 24

2P3003

0.46

MPO: N

MPO: N

Awd Date:

Awd Date:

Fund Cat: Statewide Interstate And Major Bridge

Fund Cat: Statewide Interstate And Major Bridge

Preventive Maint

Preventive Maint

0.46

2013-2017 Highway and Bridge Construction Schedule

Fed:

122

Bridge

42

Bridge

State:

State:

Estimate Total:

Estimate Total

P.O. Box 270 Jefferson City, MO 65102

Three percent project growth factor compounded annually is applied to right-of-way and construction costs in program years 2, 3, 4, and 5. STATE FISCAL YEAR PROJECT BUDGETING No inflation is applied to the Funding From Other Sources (FFOS) or Payments. 7/2012- 7/2013- 7/2014- 7/2015- 7/2016-Engineering includes PE costs, CE costs and R/W incidentals. 6/2013 Prior Prog. 6/2014 6/2015 6/2016 6/2017 County: Adair Payback from the Cost Share program in SFY 2013 to Kirksville for the acceleration of Engineering: 0 Route: BU 63 Job No.: 2P2204Z R/W: Length: 0.20 MPO: N Construction: 0 0 Fund Cat: Taking Care Of System Fed: State: **279** Local: FFOS: 279 0 0 0 State **Systems Operations** Awd Date: N/A Anticipated Fed Cat: Payments: 279 0 279 TIP #: Future Cost: Estimate Total Marion Payment in SFY 2013 for deck sealing on Quincy Bayview Bridge. Cost represents County: 2 0 0 0 Engineering: **US 24** Missouri's share. Illinois will award project in SFY 2012. Project involves bridge A4274. Route: 2P3000 R/W: Job No.: MPO: N Length: 0.46 Construction: 0 0 Fund Cat: Statewide Interstate And Major Bridge Fed: State: 52 Local: FFOS: Sec Cat: Preventive Maint State Awd Date: N/A Anticipated Fed Cat: Payments: 50 0 TIP#: Future Cost: Estimate Total County: Marion Payment to IDOT in SFY 2016 for preventive maintenance on Quincy Memorial Bridge. 0 0 2 Engineering: **US 24** Route: Cost represents Missouri's share. Project involves bridge L0099. Job No.: 2P3001 R/W: Length: 0.43 MPO: N 0 0 Construction: Fund Cat: Statewide Interstate And Major Bridge Fed: 202 State: 50 Local: 0 0 0 FFOS: Sec Cat: Preventive Maint Awd Date: N/A Anticipated Fed Cat: **Bridge** 250 Payments: 0 TIP#: Future Cost: Estimate Total Marion Payment to IDOT in SFY 2014 for bridge improvements on Quincy Bayview Bridge. Cost County: 0 2 Engineering: 0 0 **US 24** represents Missouri's share. Project involves bridge A4274. Route:

30 Local:

10 Local:

152

R/W·

FFOS:

R/W:

FFOS:

Payments:

Payments:

Engineering:

Construction:

Construction:

 ${}^*\ Subject\ to\ the\ approval\ of\ the\ Transportation\ Improvement\ Plan\ by\ the\ governing\ Metropolitan\ Planning\ Organization.$

Future Cost:

N/A Anticipated Fed Cat:

N/A Anticipated Fed Cat:

Payment in SFY 2016 for deck sealing on Quincy Bayview Bridge. Cost represents

Future Cost:

Missouri's share. Project involves bridge A4274.

0

2

0

50

0

0

0

0

0

150

0

0





P.O. Box 270 Jefferson City, MO 65102

Construction contingency applied to construction cost in the year the project is awarded. Three percent project growth factor compounded annually is applied to right-of-way and construction costs in program years 2, 3, 4, and 5. STATE FISCAL YEAR PROJECT BUDGETING No inflation is applied to the Funding From Other Sources (FFOS) or Payments. 7/2012- 7/2013- 7/2014- 7/2015- 7/2016-Engineering includes PE costs, CE costs and R/W incidentals. 6/2013 6/2015 6/2016 6/2017 Prior Prog. 6/2014 Payment beginning in SFY 2011 for 3M tape installation warranty. Northeast District County: Various Engineering: 0 Route: Various share. Funding by operations funds. Job No.: 2P0145 R/W: Length: 0.00 MPO: N Construction: 0 0 Fund Cat: Taking Care Of System Fed: State: 2 Local: FFOS: 14 2 0 0 0 State **Systems Operations** Awd Date: N/A Anticipated Fed Cat: Payments: 14 2 0 TIP #: Future Cost: Estimate Total Various On-call work zone enforcement at various locations in the Northeast District. County: 0 0 0 0 Engineering: Various Route: 2P3009 R/W: Job No.: 0.00 Length: MPO: N Construction: 0 0 Fund Cat: Safety Fed: State: 25 Local: FFOS: N/A Anticipated Fed Cat: State Sec Cat: Safety Awd Date: Payments: 25 0 TIP#: Future Cost: Estimate Total County: Various Payment beginning in SFY 2011 for 3M tape installation warranty. Funding by 0 0 0 Engineering: Route: Various operations funds. Job No.: 3P0145 R/W: 0.00MPO: N Length: 0 0 Construction: Fund Cat: Taking Care Of System Fed: State: 6 Local: 54 0 0 0 FFOS: Sec Cat: **Systems Operations** Awd Date: N/A Anticipated Fed Cat: State Payments: 0 0 TIP#: Future Cost: Estimate Total Various Payback beginning in SFY 2008 for Safe and Sound bridges in the Northeast District. County: Engineering: 0 0 0 0 Route: Various Previously District 3 SAS payments. Funding for right of way in 2009 from contractor. 5B0800Q Job No.: R/W: 96 0.00 MPO: N Length: Construction: Fund Cat: Taking Care Of System Fed: State: 20,515 Local: Rehab And Reconst Awd Date: N/A Anticipated Fed Cat: State Sec Cat: FFOS: 96 0 0 0 0 50,001 -TIP #: Future Cost: Estimate Total: Payments: 8,486 4,103 4,103 4,103 4,103 75,000

^{*} Subject to the approval of the Transportation Improvement Plan by the governing Metropolitan Planning Organization.

Jun-25-2012 Section 4 - 2 District Northeast





P.O. Box 270 Jefferson City, MO 65102

Construction contingency applied to construction cost in the year the project is awarded. Three percent project growth factor compounded annually is applied to right-of-way and construction costs in program years 2, 3, 4, and 5.

No inflation is applied to the Funding From Other Sources (FFOS) or Payments. Engineering includes PE costs, CE costs and R/W incidentals.

	STA	STATE FISCAL YEAR PROJECT BUDGETING						
	Prior Prog.	7/2012- 6/2013	7/2013- 6/2014	7/2014- 6/2015	7/2015- 6/2016	7/2016- 6/2017		
	riog.	0/2013	0/2014	0/2013	0/2010	0/2017		
FFOS:	164	287	0	0	0	0		
Total R/W:	96	0	0	0	0	0		
Total Construction:	0	0	0	0	0	0		
Paybacks:	8,554	4,465	4,253	4,103	4,403	4,103		
Sub-Total:	8,650	4,465	4,253	4,103	4,403	4,103		
Total Engineering:	0	2	2	0	4	0		
Grand Total:	8,650	4,467	4,255	4,103	4,407	4,103		
	_	2013	2014	2015	2016	2017		
	State	4,467	4,133	4,103	4,163	4,103		
	AC-State	0	0	0	0	0		
	Local	0	0	0	0	0		
Su	b-total State	4,467	4,133	4,103	4,163	4,103		
Federal								
Sub-t	otal Federal	0	122	0	244	0		
G	rand Total	4,467	4,255	4,103	4,407	4,103		

Project Count: 9

^{*} Subject to the approval of the Transportation Improvement Plan by the governing Metropolitan Planning Organization.

Jun-25-2012 Section 4 - 1 District Northeast



Transportation Planning

P.O. Box 270 Jefferson City, MO 65102

Construction contingency applied to construction cost in the year the project is awarded. Three percent inflation compounded annually is applied to right-of-way and construction costs in program years 2, 3, 4, and 5. No inflation is applied to the Funding From Other Sources (FFOS) or Payments. Engineering includes PE costs, CE costs and R/W incidentals.

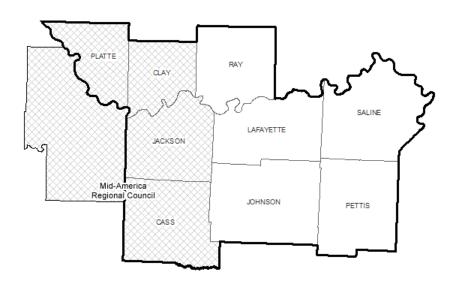
	STA	TE FISCA	L YEAR PI	ROJECT B	UDGETING	Ĵ	
	Prior	7/2012-	7/2013-	7/2014-	7/2015-	7/2016-	
	Prog.	6/2013	6/2014	6/2015	6/2016	6/2017	
FFOS:	164	3,229	1,723	2,250	0	0	
Total R/W:	4,206	537	474	0	0	0	
Total Construction:	0	26,960	28,762	40,652	5,015	0	
Paybacks:	8,554	4,465	4,253	4,103	4,403	4,103	
Sub-Total:	12,760	31,962	33,489	44,755	9,418	4,103	
Total Engineering:	2,775	2,427	2,601	3,005	414	0	
Grand Total:	15,535	34,389	36,090	47,760	9,832	4,103	
	_	2013	2014	2015	2016	2017	
	State	10,882	9,630	11,824	5,248	4,103	
	AC-State	18,793	18,332	31,848	4,340	0	
	Local	0	0	0	0	0	
Su	b-total State	29,675	27,962	43,672	9,588	4,103	
Federal							
Sub-t	total Federal	4,714	8,128	4,088	244	0	
	Grand Total	34,389	36,090	47,760	9,832	4,103	

Project Count: 83

^{*} Subject to the approval of the Transportation Improvement Plan by the governing Metropolitan Planning Organization.

Jun-25-2012 Section 4 - 1





MoDOT's Kansas City District

(Note: The following MoDOT projects are located outside of the Kansas City Metropolitan Planning area boundary.)



P.O. Box 270 Jefferson City, MO 65102

Construction contingency applied to construction cost in the year the project is awarded. Three percent project growth factor compounded annually is applied to right-of-way and construction costs in program years 2, 3, 4, and 5. STATE FISCAL YEAR PROJECT BUDGETING No inflation is applied to the Funding From Other Sources (FFOS) or Payments. 7/2012- 7/2013- 7/2014- 7/2015- 7/2016-Engineering includes PE costs, CE costs and R/W incidentals. 6/2013 6/2015 6/2016 6/2017 Prior Prog. 6/2014 County: Johnson Pavement improvements on Rte. 23 from 15th Street to just north of Rte. 50, North Outer Engineering: 159 0 Route: MO 23 Road of I-70 from Rte. 131 to Rte. 13, Rte. FF from Rte. O and Rte. 13 in Lafayette Job No.: 4P2400 County. R/W: Length: 6.52 MPO: N 1,972 Construction: 0 0 Fund Cat: Taking Care Of System AC-State: 1.705 State: 426 Local: FFOS: 0 0 0 N.H.S. Thin Lift Overlay Awd Date: Fall 12 Anticipated Fed Cat: Payments: 0 TIP #: Future Cost: Estimate Total: 2,131 Lafavette Pavement improvements from Johnson Drive in Odessa to Rte. 13. County: 30 191 0 0 0 Engineering: **IS 70** Route: 412352 R/W: Job No.: 10.74 MPO: N Length: Construction: 2,773 0 Fund Cat: Statewide Interstate And Major Bridge Fed: 2.668 State: 296 Local: FFOS: I/M Sec Cat: Rehab And Reconst Awd Date: **Fall 12** Anticipated Fed Cat: Payments: TIP#: Future Cost: Estimate Total 2,994 Pettis County: Pavement improvements from 0.13 mile east of Rte. 65 to the Union Pacific Railroad 168 198 0 25 0 Engineering: **US 50** Route: Job No.: 5P2205 R/W: 27 0 6.00 MPO: N Length: 2,519 0 Construction: Fund Cat: Taking Care Of System AC-State: **2,215** State: 554 Local: 0 0 FFOS: 0 Sec Cat: Rehab And Reconst Awd Date: Fall 13 Anticipated Fed Cat: N.H.S. Payments: 0 2.937 TIP#: Future Cost: Estimate Total Pettis Bridge improvements over Flat Creek, 2.6 miles south of Rte. 50. Project involves bridge County: 80 5 0 Engineering: 67 0 RT U A2124. Route: Job No.: 5S2150 R/W· 0 Length: 0.09 MPO: N Construction: 924 Fund Cat: Taking Care Of System Fed: 797 State: 199 Local: FFOS: 0 0 Sec Cat: Rehab And Reconst Awd Date: 2014 Anticipated Fed Cat: Bridge Payments: 0 TIP#: Future Cost: 1.076 Estimate Total: Construct new sidewalks from Bus. 10 to south of Walton Way in the city of Richmond. County: Rav 9 37 0 0 Engineering: MO 13 Route: \$294,000 Rural KC District Enhancement funds. 3P3000 R/W: 0 Job No.: Length: 3.17 MPO: N Construction: 403 Fund Cat: Major Projects & Emerging Needs AC-State: 359 State: 90 Local: FFOS: 294 0 0 S.T.P. Sec Cat: System Expansion Awd Date: **2014** Anticipated Fed Cat: 0 Payments: TIP#: Future Cost: Estimate Total 450

Jun-25-2012 Section 4 - 1 District Kansas City Dollars in Thousands

^{*} Subject to the approval of the Transportation Improvement Plan by the governing Metropolitan Planning Organization.



P.O. Box 270 Jefferson City, MO 65102

Construction contingency applied to construction cost in the year the project is awarded. Three percent project growth factor compounded annually is applied to right-of-way and construction costs in program years 2, 3, 4, and 5. STATE FISCAL YEAR PROJECT BUDGETING No inflation is applied to the Funding From Other Sources (FFOS) or Payments. 7/2012- 7/2013- 7/2014- 7/2015- 7/2016-Engineering includes PE costs, CE costs and R/W incidentals. 6/2013 Prior Prog. 6/2014 6/2015 6/2016 6/2017 County: Pavement improvements from Rte. O near Orrick to Rte. 10 just west of Richmond. 22 3 3 93 Engineering: Route: MO 210 Job No.: 4P2284 R/W: Length: 7.00 MPO: N Construction: 0 1,300 0 Fund Cat: Taking Care Of System AC-State: 1.118 State: 281 Local: FFOS: 0 A 0 Low Type Resurfacing Awd Date: 2015 Anticipated Fed Cat: S.T.P. Payments: Estimate Total 1,421 TIP #: Future Cost: Pavement improvements from Rte. 65 to the Cooper County Line. County: Saline 10 156 764 0 Engineering: IS 70 Route: 313003 R/W: 0 0 0 Job No.: MPO: N 8.55 Length: Construction: 0 0 9,407 0 Fund Cat: Statewide Interstate And Major Bridge AC-State: 9.302 State: 1.035 Local: FFOS: 0 Federal Oversight Awd Date: 2015 Anticipated Fed Cat: Sec Cat: Rehab And Reconst Payments: 0 TIP #: Future Cost: Estimate Total 10.337 County: Various Job Order Contracting for guard cable and guardrail repair in the rural Kansas City 0 38 0 0 Engineering: Various Route: District. Job No.: 313004 R/W: 0.00MPO: N Length: 488 0 Construction: Fund Cat: Taking Care Of System Fed: State: **526** Local: 0 0 0 FFOS: Sec Cat: **Routine Maintenance** Awd Date: 2017 Anticipated Fed Cat: State Payments: 0 0 526 TIP#: Estimate Total Future Cost: Various Job Order Contracting for guard cable and guardrail repair in the rural Kansas City County: 12 0 0 Engineering: 0 38 Various District. Route: Job No.: 412367 R/W· Length: 0.00 MPO: N Construction: 474 Fund Cat: Taking Care Of System Fed: State: 512 Local: FFOS: 0 0 0 Sec Cat: **Routine Maintenance** Awd Date: 2016 Anticipated Fed Cat: State Payments: 0 TIP#: Future Cost: Estimate Total: Various Job Order Contracting for guard cable and guardrail repair in the rural Kansas City County: 26 0 0 0 Engineering: Route: Various District. 4P2238 0 R/W: Job No.: 0.00 Length: MPO: N Construction: 378 Fund Cat: Taking Care Of System State: **404** Local: FFOS: 0 0 0 0 **Routine Maintenance** Sec Cat: Awd Date: **Spring 13** Anticipated Fed Cat: State 0 Payments: TIP#: Future Cost: Estimate Total 411

^{*} Subject to the approval of the Transportation Improvement Plan by the governing Metropolitan Planning Organization.



P.O. Box 270 Jefferson City, MO 65102

Construction contingency applied to construction cost in the year the project is awarded. Three percent project growth factor compounded annually is applied to right-of-way and construction costs in program years 2, 3, 4, and 5. STATE FISCAL YEAR PROJECT BUDGETING No inflation is applied to the Funding From Other Sources (FFOS) or Payments. 7/2012- 7/2013- 7/2014- 7/2015- 7/2016-Engineering includes PE costs, CE costs and R/W incidentals. 6/2013 Prior Prog. 6/2014 6/2015 6/2016 6/2017 County: Various Job Order Contracting for guard cable and guardrail repair in the rural Kansas City 34 Engineering: Route: Various Job No.: 4P2310 R/W: Length: 0.00 MPO: N Construction: 389 0 Fund Cat: Taking Care Of System Fed: State: **424** Local: FFOS: 0 0 0 2014 Anticipated Fed Cat: **Routine Maintenance** Awd Date: State Payments: 0 TIP #: Future Cost: Estimate Total Various Job Order Contracting for guard cable and guardrail repair in the rural Kansas City County: 0 33 0 Engineering: Various Route: District. 4P2312 R/W: Job No.: 0 0 0.00 MPO: N Length: Construction: 0 438 0 Fund Cat: Taking Care Of System Fed: State: 471 Local: FFOS: **Routine Maintenance** Awd Date: 2015 Anticipated Fed Cat: Sec Cat: State Payments: TIP#: Future Cost: Estimate Total County: Various Pavement treatments on various routes in the rural Kansas City District. 189 0 10 0 Engineering: Route: Various Job No.: 4P2395 R/W: 0 0.00MPO: N Length: 2,627 0 Construction: Fund Cat: Taking Care Of System AC-State: 2,261 State: **565** Local: 0 0 FFOS: 0 Sec Cat: Thin Lift Overlay Awd Date: Fall 13 Anticipated Fed Cat: S.T.P. Payments: 0 TIP#: Future Cost: Estimate Total 2.826 Improve guardrail on divided highway medians at various bridge locations within the Various County: 97 0 Engineering: 10 0 Various rural Kansas City District. Funded by Open Container Program Funds. Route: Job No.: 9P2264F R/W· Length: 0.00 MPO: N Construction: 1.085 Fund Cat: Safety Fed: 1.072 State: 120 Local: FFOS: 1,053 0 Sec Cat: Safety Awd Date: Summer 13 Anticipated Fed Cat: Safety Payments: 0 TIP#: 1,192 Future Cost: Estimate Total: County: Various Signing and striping improvements at various intersections in the rural Kansas City 2 8 0 0 Engineering: Route: Various District. Funding from Open Container funds. 9P2264N R/W: 0 Job No.: 0.00 Length: MPO: N Construction: 57 Fund Cat: Safety 61 State: 6 Local: FFOS: 0 55 0 Sec Cat: Safety Awd Date: Summer 13 Anticipated Fed Cat: 0 Payments: TIP#: Future Cost: Estimate Total

^{*} Subject to the approval of the Transportation Improvement Plan by the governing Metropolitan Planning Organization.





P.O. Box 270 Jefferson City, MO 65102

Construction contingency applied to construction cost in the year the project is awarded. Three percent project growth factor compounded annually is applied to right-of-way and construction costs in program years 2, 3, 4, and 5.

No inflation is applied to the Funding From Other Sources (FFOS) or Payments. Engineering includes PE costs, CE costs and R/W incidentals.

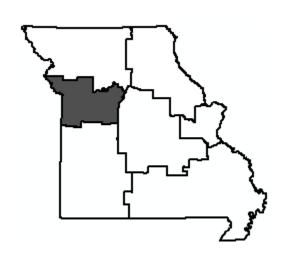
STATE FISCAL YEAR PROJECT BUDGETING						
Prior Prog.	7/2012- 6/2013	7/2013- 6/2014	7/2014- 6/2015	7/2015- 6/2016	7/2016- 6/2017	
0	0	1,402	0	0	0	
0	27	0	0	0	0	
0	5,123	8,004	11,145	474	488	
0	0	0	0	0	0	
0	5,150	8,004	11,145	474	488	
337	451	789	890	38	38	
337	5,601	8,793	12,035	512	526	
_	2013	2014	2015	2016	2017	
State	1,145	1,958	1,768	512	526	
AC-State	1,773	4,920	10,267	0	0	
Local	0	0	0	0	0	
b-total State	2,918	6,878	12,035	512	526	
total Federal	2,683	1,915	0	0	0	
Frand Total	5,601	8,793	12,035	512	526	
	Prior Prog. 0 0 0 0 337 337 State AC-State Local b-total State	Prior 7/2012- Prog. 6/2013 0 0 0 0 27 0 5,123 0 0 0 5,150 337 451 337 5,601 State 1,145 AC-State 1,773 Local 0 b-total State 2,918 otal Federal 2,683	Prior Prog. 7/2012- 7/2013- 6/2014 0 0 1,402 0 27 0 0 5,123 8,004 0 0 0 0 5,150 8,004 337 451 789 337 5,601 8,793 2013 2014 State 1,145 1,958 AC-State 1,773 4,920 Local 0 0 b-total State 2,918 6,878 otal Federal 2,683 1,915	Prior Prog. 7/2012- 7/2013- 7/2014- 6/2015 7/2014- 6/2015 0 0 1,402 0 0 27 0 0 0 5,123 8,004 11,145 0 0 0 0 0 5,150 8,004 11,145 337 451 789 890 337 5,601 8,793 12,035 2013 2014 2015 State 1,145 1,958 1,768 AC-State 1,773 4,920 10,267 Local 0 0 0 b-total State 2,918 6,878 12,035	Prior Prog. 7/2012- 7/2013- 7/2014- 7/2015- 6/2016 7/2014- 6/2015 6/2016 0 0 1,402 0 0 0 27 0 0 0 0 5,123 8,004 11,145 474 0 0 0 0 0 0 5,150 8,004 11,145 474 337 451 789 890 38 337 5,601 8,793 12,035 512 2013 2014 2015 2016 State 1,145 1,958 1,768 512 AC-State 1,773 4,920 10,267 0 Local 0 0 0 0 0 b-total State 2,918 6,878 12,035 512	

Project Count: 15

^{*} Subject to the approval of the Transportation Improvement Plan by the governing Metropolitan Planning Organization.

Jun-25-2012 Section 4 - 1 District Kansas City

PAYMENT PROJECTS





MoDOT's Kansas City District

(Note: The following MoDOT projects are located outside of the Kansas City Metropolitan Planning area boundary.)



P.O. Box 270 Jefferson City, MO 65102

Construction contingency applied to construction cost in the year the project is awarded. Three percent project growth factor compounded annually is applied to right-of-way and construction costs in program years 2, 3, 4, and 5. STATE FISCAL YEAR PROJECT BUDGETING No inflation is applied to the Funding From Other Sources (FFOS) or Payments. 7/2012- 7/2013- 7/2014- 7/2015- 7/2016-Engineering includes PE costs, CE costs and R/W incidentals. 6/2013 Prior Prog. 6/2014 6/2015 6/2016 6/2017 County: Various On-call work zone enforcement in the rural Kansas City District. 2 0 Engineering: Route: Various Job No.: 313005 R/W: Length: 0.00 MPO: N Construction: 0 0 Fund Cat: Safety Fed: State: 8 Local: FFOS: 0 0 0 N/A Anticipated Fed Cat: State Sec Cat: Safety Awd Date: Payments: 0 Estimate Total TIP #: Future Cost: Various On-call work zone enforcement in the rural Kansas City District. County: 2 0 0 Engineering: Various Route: 313006 R/W: 0 Job No.: 0.00 Length: MPO: N Construction: 0 0 Fund Cat: Safety Fed: State: 8 Local: FFOS: 0 N/A Anticipated Fed Cat: State Sec Cat: Safety Awd Date: Payments: 6 TIP#: Future Cost: Estimate Total County: Various On-call work zone enforcement in the rural Kansas City District. 0 2 0 Engineering: Route: Various Job No.: 413008 R/W: Length: 0.00MPO: N 0 0 Construction: Fund Cat: Safety Fed: State: 8 Local: 0 0 0 FFOS: Sec Cat: Safety Awd Date: N/A Anticipated Fed Cat: State Payments: 0 0 TIP#: Future Cost: Estimate Total Various Payment beginning in SFY 2011 for 3M tape installation warranty. Kansas City District County: 0 0 Engineering: 0 0 Various rural share. Funding by operations funds. Route: Job No.: 4P0145 R/W· Length: 0.00 MPO: N Construction: 7 Local: Fund Cat: Taking Care Of System Fed: State: FFOS: 118 7 0 0 0 Sec Cat: **Systems Operations** Awd Date: N/A Anticipated Fed Cat: State 7 Payments: 118 0 TIP#: Future Cost: Estimate Total: 125 Various Payback beginning in SFY 2011 for Safe and Sound bridges for rural Kansas City County: 0 0 0 Engineering: Various District. Formerly District 4 SAS payments. Funding for right of way in 2009 from Route: Job No.: 5B0800R contractor. Partially funded by Southwest Rural District. R/W: 150 0 Length: 0.00MPO: N Construction: 0 Fund Cat: Taking Care Of System Fed: State: 26,195 Local: Awd Date: Rehab And Reconst State Sec Cat: N/A Anticipated Fed Cat: FFOS: 150 0 0 75,001 -TIP#: Future Cost: Estimate Total: Payments: 10,953 5,239 5,239 5,239 5,239 5,239 100,000

^{*} Subject to the approval of the Transportation Improvement Plan by the governing Metropolitan Planning Organization.





P.O. Box 270 Jefferson City, MO 65102

Construction contingency applied to construction cost in the year the project is awarded. Three percent project growth factor compounded annually is applied to right-of-way and construction costs in program years 2, 3, 4, and 5.

No inflation is applied to the Funding From Other Sources (FFOS) or Payments.

Engineering includes PE costs, CE costs and R/W incidentals.

	STATE FISCAL YEAR PROJECT BUDGETING							
	Prior	7/2012-	7/2013-	7/2014-	7/2015-	7/2016-		
	Prog.	6/2013	6/2014	6/2015	6/2016	6/2017		
FFOS:	268	7	0	0	0	0		
Total R/W:	150	0	0	0	0	0		
Total Construction:	0	0	0	0	0	0		
Paybacks:	11,071	5,252	5,245	5,245	5,239	5,239		
Sub-Total:	11,221	5,252	5,245	5,245	5,239	5,239		
Total Engineering:	0	2	2	2	0	0		
Grand Total:	11,221	5,254	5,247	5,247	5,239	5,239		
	_	2013	2014	2015	2016	2017		
	State	5,254	5,247	5,247	5,239	5,239		
	AC-State	0	0	0	0	0		
	Local	0	0	0	0	0		
Sul	b-total State	5,254	5,247	5,247	5,239	5,239		
Federal								
Sub-t	otal Federal	0	0	0	0	0		
G	rand Total	5,254	5,247	5,247	5,239	5,239		

Project Count: 5

^{*} Subject to the approval of the Transportation Improvement Plan by the governing Metropolitan Planning Organization.

Jun-25-2012 Section 4 - 1 District Kansas City



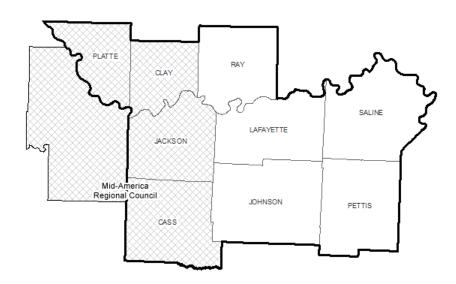
Transportation Planning

P.O. Box 270 Jefferson City, MO 65102

Construction contingency applied to construction cost in the year the project is awarded. Three percent inflation compounded annually is applied to right-of-way and construction costs in program years 2, 3, 4, and 5.			STATE FISCAL YEAR PROJECT BUDGETING							
No inflation is applied to the Funding From Other Sources (FFOS) or Payments.			7/2012- og. 6/2013	7/2013- 6/2014	7/2014- 6/2015	7/2015- 6/2016	7/2016- 6/2017			
Engineering includes PE costs, CE costs and R/W incidentals.		Prior Pr	og. 0/2013	0/2014	0/2013	0/2010	0/2017			
	FFOS:	268	7	1,402	0	0	0			
	Total R/W:	150	27	0	0	0	0			
	Total Construction:	0	5,123	8,004	11,145	474	488			
	Paybacks:	11,071	5,252	5,245	5,245	5,239	5,239			
	Sub-Total:	11,221	10,402	13,249	16,390	5,713	5,727			
	Total Engineering:	337	453	791	892	38	38			
Project Count: 20	Grand Total:	11,558	10,855	14,040	17,282	5,751	5,765			

 $^{{\}bf *} \ Subject \ to \ the \ approval \ of \ the \ Transportation \ Improvement \ Plan \ by \ the \ governing \ Metropolitan \ Planning \ Organization.$





TMA

MoDOT's Kansas City District

Mid-Americal Regional Council

(Note: The following MoDOT projects are located inside the Kansas City Metropolitan Planning area boundary.)



TIP#:

2013-2017 Highway and Bridge Construction Schedule

P.O. Box 270 Jefferson City, MO 65102

0

Construction contingency applied to construction cost in the year the project is awarded. Three percent project growth factor compounded annually is applied to right-of-way and construction costs in program years 2, 3, 4, and 5. STATE FISCAL YEAR PROJECT BUDGETING No inflation is applied to the Funding From Other Sources (FFOS) or Payments. 7/2012- 7/2013- 7/2014- 7/2015- 7/2016-Engineering includes PE costs, CE costs and R/W incidentals. **Prior Prog** 6/2013 6/2014 6/2015 6/2016 6/2017 County: Pavement improvements from Rte. 71 to Rte. B near Creighton. 213 753 0 Engineering: Route: **MO** 7 Job No.: 4P2359 R/W: Length: 17.92 MPO: Y Construction: 10,833 0 0 Fund Cat: Taking Care Of System AC-State: 9.268 State: 2.318 Local: FFOS: 0 0 0 N.H.S. Rehab And Reconst Awd Date: Fall 12 Anticipated Fed Cat: Payments: TIP #: Estimate Total 11,799 Future Cost: Cass County: Signal improvements, replace bridge, and capacity improvements at the Rte. 291 325 351 1,201 0 0 Engineering: **US 71** interchange. SFY 2015 Cost Share with the Highways 71/291 Partners in Progress TDD. Route: 4P1475 MoDOT's maximum is \$5 million. TDD to provide design. R/W: 1,014 Job No.: MPO: Y 0.10 Length: Construction: 15,064 0 Fund Cat: Major Projects & Emerging Needs State: 513 Local: 9.625 Fed: 7,492 FFOS: 1,014 13,325 Federal Oversight Sec Cat: System Expansion Awd Date: **2014** Anticipated Fed Cat: Bridge Payments: 0 TIP#: Future Cost: Estimate Total 17,955 County: Cass Bridge improvements over the South Grand River and Tennessee Creek. Project involves 70 441 121 3 70 Engineering: **US 71** Route: bridges A2069, A2641 and A2642. 4P2360 Job No.: R/W: 0 0 0 0.02 MPO: Y Length: 6,079 0 0 Construction: Fund Cat: Taking Care Of System AC-State: 5,331 State: 1,333 Local: 0 0 0 FFOS: Sec Cat: Rehab And Reconst Awd Date: 2017 Anticipated Fed Cat: N.H.S. Federal Oversight Payments: 0 TIP #: Future Cost: Estimate Total: 6,785 Cass County: Interchange improvements at Rte. 58 in Belton. 95 44 0 Engineering: 0 0 **US 71** Route: Job No.: 4P2389 R/W· 0.22 Length: MPO: Y Construction: 610 State: Fund Cat: Safety Fed: 65 Local: FFOS: 0 0 0 0 Winter 13 Anticipated Fed Cat: Safety Federal Oversight Sec Cat: **Urban Safety** Awd Date: Payments: 0 TIP#: Estimate Total: Future Cost: Bridge improvements over the East Fork of the Fishing River and Marrietta Street in the County: Clay 5 15 411 0 Engineering: MO 10 Route: city of Excelsior Springs. Involves bridges K0307 and K0363. 4P3007 0 R/W: 0 Job No.: Length: 0.07 MPO: Y Construction: 5,515 Fund Cat: Taking Care Of System Fed: **4.757** State: **1.189** Local: FFOS: 0 0 0 2015 Anticipated Fed Cat: Sec Cat: Rehab And Reconst Awd Date: Bridge

Future Cost:

Estimate Total

Payments:

5.946

^{*} Subject to the approval of the Transportation Improvement Plan by the governing Metropolitan Planning Organization.



P.O. Box 270 Jefferson City, MO 65102

Construction contingency applied to construction cost in the year the project is awarded. Three percent project growth factor compounded annually is applied to right-of-way and construction costs in program years 2, 3, 4, and 5. STATE FISCAL YEAR PROJECT BUDGETING No inflation is applied to the Funding From Other Sources (FFOS) or Payments. 7/2012- 7/2013- 7/2014- 7/2015- 7/2016-Engineering includes PE costs, CE costs and R/W incidentals. 6/2013 Prior Prog. 6/2014 6/2015 6/2016 6/2017 County: Clav Intersection improvements, including sidewalk upgrades, at Church Road in Kansas City. Engineering: 26 0 0 Route: MO 152 Job No.: 4S3002 R/W: Length: 0.10 MPO: Y Construction: 167 0 0 38 Local: Fund Cat: Major Projects & Emerging Needs AC-State: 155 State: FFOS: 0 0 0 0 N.H.S. **Systems Operations** Awd Date: Winter 13 Anticipated Fed Cat: Payments: 0 TIP#: Future Cost: Estimate Total 193 Clay Retaining wall and ditch improvements at Rte. 152. County: 98 60 0 0 0 Engineering: **US 169** Route: 4P2396 R/W: Job No.: 0.12 MPO: Y Length: 802 Construction: 0 0 Fund Cat: Taking Care Of System AC-State: State: 172 Local: FFOS: Awd Date: Summer 12 Anticipated Fed Cat: N.H.S. Sec Cat: Rehab And Reconst Payments: O TIP#: Future Cost: Estimate Total Construct a new overpass for Flintlock Rd connection over I-35 at Hughes Rd and Liberty Clay County: 0 0 1,416 1,020 0 Engineering: Dr to 76th St in the city of Liberty. SAFETEA-LU Earmark Demo IDs 111 and 156 up to IS 35 Route: \$19.2 m. KCMO funding \$1.8 m. City of Liberty will reimburse MoDOT for \$2.542 m in R/W: 1,850 Job No.: 4I1690 project costs. 15,381 0 0 Construction: Length: 1.09 MPO: Y State: 2,433 Local: 847 Fund Cat: Major Projects & Emerging Needs Fed: 13.121 0 0 0 847 FFOS: 1.800 Sec Cat: **System Expansion** Awd Date: **Summer 12** Anticipated Fed Cat: Earmark Federal Oversight Payments: 0 TIP #: 520041 Future Cost: Estimate Total Clay Interchange improvements at Rte. 291, MoDOT's maximum is \$5.55 million from the Cost County: 673 0 Engineering: 794 0 0 IS 35 Share Program. MARC STP funds in the amount of \$5.55 million maximum. City of Route: Job No.: 4I1773 Liberty and KC TIF Commission are responsible for 50% of project costs. R/W· 55 Length: 1.85 MPO: Y Construction: 11,143 Fund Cat: Major Projects & Emerging Needs AC-State: **6.761** State: 85 Local: 5,146 FFOS: 11,198 0 0 0 Fall 12 Anticipated Fed Cat: I/M Federal Oversight Sec Cat: Rehab And Reconst Awd Date: Payments: 0 TIP#: 4I1773 Future Cost: Estimate Total: 12,665 County: Clay Planning study to provide a new interchange south of Rte. 92 at 19th Street within the city 10 1 0 0 0 Engineering: IS 35 of Kearney. SAFETEA-LU Earmark Demo ID 128 and \$270,000 from the City of Route: 4I2006B Job No.: R/W: Kearney. 0.31 MPO: Y Length: Construction: 625 704 State: Fund Cat: Major Projects & Emerging Needs 560 0 Local: 145 FFOS: 125 0 0 145 0 Federal Oversight **Earmark** Sec Cat: Systems Operations Awd Date: N/A Anticipated Fed Cat: 0 0 Payments: TIP#: 590168 Future Cost: 0 Estimate Total 1,340

^{*} Subject to the approval of the Transportation Improvement Plan by the governing Metropolitan Planning Organization.



P.O. Box 270 Jefferson City, MO 65102

Construction contingency applied to construction cost in the year the project is awarded. Three percent project growth factor compounded annually is applied to right-of-way and construction costs in program years 2, 3, 4, and 5. STATE FISCAL YEAR PROJECT BUDGETING No inflation is applied to the Funding From Other Sources (FFOS) or Payments. 7/2012- 7/2013- 7/2014- 7/2015- 7/2016-Engineering includes PE costs, CE costs and R/W incidentals. 6/2015 6/2016 6/2017 **Prior Prog** 6/2013 6/2014 County: Clav Pavement improvements from Liberty Drive to Parvin Road. 170 20 315 0 Engineering: Route: IS 35 Job No.: 412354 R/W: Length: 5.92 MPO: Y Construction: 4,428 0 Fund Cat: Taking Care Of System Fed: **4.286** State: 477 Local: FFOS: 0 0 0 Fall 13 Anticipated Fed Cat: I/M Preventive Maint Awd Date: Payments: 0 TIP #: 4,933 Future Cost: Estimate Total Clay Bridge improvements on I-35 at Pleasant Valley Road and on Rte. 69 at Spur 69 just south County: 98 Engineering: 91 0 0 0 **IS 35** of I-35. Project involves bridges A0496 and L0656. Route: 412384 R/W: Job No.: 0.01 MPO: Y Length: Construction: 1.186 0 Fund Cat: Taking Care Of System Fed: 1,022 State: 255 Local: FFOS: Awd Date: Winter 13 Anticipated Fed Cat: **Bridge** Sec Cat: Rehab And Reconst Payments: 0 TIP#: Future Cost: Estimate Total 1.375 County: Clay Bridge improvements at various locations within the I-35/Rte. 69 interchange. Involves 560 0 0 267 0 Engineering: IS 435 bridges A1579-A1583, A3374, A3375, A3377, A3378, A3386-A3390 and A3416. Route: Job No.: 412381 R/W: 0.05 MPO: Y Length: 3,607 0 Construction: Fund Cat: Taking Care Of System AC-State: 3.486 State: **388** Local: 0 0 0 FFOS: Sec Cat: Rehab And Reconst Awd Date: Winter 13 Anticipated Fed Cat: I/M Payments: 0 0 TIP#: 4,434 Future Cost: Estimate Total Clay Pavement improvements from 108th Street to I-35 within the city of Kansas City. County: Engineering: 5 115 514 0 IS 435 Route: Job No.: 413007 R/W· 0 Length: 5.54 MPO: Y Construction: 6,187 **683** Local: Fund Cat: Statewide Interstate And Major Bridge AC-State: **6.138** State: FFOS: 0 0 2015 Anticipated Fed Cat: I/M Federal Oversight Sec Cat: Preventive Maint Awd Date: Payments: 0 TIP#: Future Cost: 6.821 Estimate Total: Pavement improvements from 108th Street to NW Cookingham Drive in the City of County: Clay 20 50 598 0 Engineering: IS 435 Route: Kansas City. 413029 Job No.: R/W: 0 0 6.74 MPO: Y Length: Construction: 7.389 AC-State: 7,251 State: 806 Local: Fund Cat: Statewide Interstate And Major Bridge FFOS: 0 0 0 I/M Federal Oversight Sec Cat: Preventive Maint Awd Date: 2015 Anticipated Fed Cat: 0 Payments: TIP#: Future Cost: Estimate Total 8.05

^{*} Subject to the approval of the Transportation Improvement Plan by the governing Metropolitan Planning Organization.



P.O. Box 270 Jefferson City, MO 65102

Construction contingency applied to construction cost in the year the project is awarded. Three percent project growth factor compounded annually is applied to right-of-way and construction costs in program years 2, 3, 4, and 5. STATE FISCAL YEAR PROJECT BUDGETING No inflation is applied to the Funding From Other Sources (FFOS) or Payments. 7/2012- 7/2013- 7/2014- 7/2015- 7/2016-

Engineering includes PE costs, CE costs and R/W incidentals.	ering includes PE costs, CE costs and R/W incidentals.				6/2015	6/2016	6/2017
County: Clay Bridge improvements over the Fishing River. Involves bridge K0108. Route: US 69	Engineering:	0	3	200	335	0	
Job No.: 4P3005	R/W:	0	0	0	0	0	
Length: 0.00 MPO: Y	Construction:	0	0	0	2,237	0	
Fund Cat: Taking Care Of System Fed: 2,220 State: 555 Local:	0 FFOS:	0	0	0	0	0	
See Cat: Rehab And Reconst Awd Date: 2015 Anticipated Fed Cat: Bridge		ľ		-			
TIP #: Future Cost: 0 Estimate Total: 2,	Payments:	0	0	0	0	0	
County: Clay Pavement repair and resurfacing on the northbound lanes at Heartland Drive and the northbound and southbound at Rte. 33.	Engineering:	0	15	0	0	0	
Job No.: 4S2392B	R/W:	0	0	0	0	0	
Length: 0.20 MPO: Y	Construction:	0	150	0	0	0	
Fund Cat: Taking Care Of System Fed: 0 State: 165 Local:	FFOS:	0	0	0	0	0	
Sec Cat: Thin Lift Overlay Awd Date: Summer 12 Anticipated Fed Cat: State TIP #: Future Cost: 0 Estimate Total:	Payments:		0	0	0	0	
	100	<u> </u>	•				
County: Clay Congestion relief from Nations Road to east of I-35. SAFETEA-LU HP Demo ID MO09 totaling \$4,800,000.	Engineering:	468	324	0	0	0	
Job No.: 4P1748	R/W:	896	0	0	0	0	
Length: 0.81 MPO: Y	Construction:	0	5,417	0	0	0	
Fund Cat: Major Projects & Emerging Needs Fed: 4,593 State: 1,148 Local:	0 FFOS:	0	0	0	0	0	
See Cat: Rehab And Reconst Awd Date: Winter 13 Anticipated Fed Cat: N.H.S.	Fros.	ľ			U	U	
TIP #: Future Cost: 0 Estimate Total: 7,	105 Payments:	0	0	0	0	0	
County: Clay Replace bridge over Fishing River 6 miles south of Excelsior Springs. Project involves Route: RT N bridge K0647.	Engineering:	382	5	124	0	0	
Job No.: 4S1473	R/W:	0	0	0	0	0	
Length: 0.12 MPO: Y	Construction:	0	0	1,712	0	0	
Fund Cat: Taking Care Of System Fed: 1,473 State: 368 Local:	0 FFOS:	0	0	0	0	0	
Sec Cat: Rehab And Reconst Awd Date: Fall 13 Anticipated Fed Cat: Bridge		Ĭ					
TIP #: 590118 Future Cost: 0 Estimate Total: 2,	Payments:	0	0	0	0	0	
County: Clay Pavement treatment on various routes in Clay County.	Engineering:	24	25	0	0	0	
Route: Various Job No.: 482392	R/W:	0	0	0	0	0	
Length: 0.00 MPO: N	Construction:	0	0	0	0	2,065	
Fund Cat: Taking Care Of System AC-State: 1,672 State: 418 Local:	0 FFOS:	0	0	0	0	0	
Sec Cat: Thin Lift Overlay Awd Date: 2016 Anticipated Fed Cat: S.T.P.					v		
TIP #: Future Cost: 0 Estimate Total: 2.	114 Payments:	0	0	0	0	0	

^{*} Subject to the approval of the Transportation Improvement Plan by the governing Metropolitan Planning Organization.

Jun-25-2012 Section 4 - 4 **District Kansas City TMA Dollars in Thousands**



P.O. Box 270 Jefferson City, MO 65102

Construction contingency applied to construction cost in the year the project is awarded. Three percent project growth factor compounded annually is applied to right-of-way and construction costs in program years 2, 3, 4, and 5. STATE FISCAL YEAR PROJECT BUDGETING No inflation is applied to the Funding From Other Sources (FFOS) or Payments. 7/2012- 7/2013- 7/2014- 7/2015- 7/2016-Engineering includes PE costs, CE costs and R/W incidentals. **Prior Prog** 6/2013 6/2014 6/2015 6/2016 6/2017 County: Jackson Bridge improvements over 23rd Street Trafficway. Project involves bridge L0232. 1,419 941 0 Engineering: Route: IS 35 Job No.: 412012 R/W: 0.12 Length: MPO: Y Construction: 13,746 0 0 Fund Cat: Statewide Interstate And Major Bridge AC-State: 13,218 State: 1,469 Local: FFOS: 0 0 0 I/M Federal Oversight **Preventive Maint** Awd Date: Spring 13 Anticipated Fed Cat: Payments: 0 TIP #: 690227 16,106 Future Cost: Estimate Total: Bridge improvements at Southwest Boulevard, BNSF Railroad, Jarboe and 27th Street in County: Jackson Engineering: 240 744 0 0 0 **IS 35** Kansas City. Project involves bridges A1701, A1702, A1703, A1705 and A1708. Route: 412277 R/W: Job No.: 0.04 MPO: Y Length: Construction: 6,955 0 Fund Cat: Taking Care Of System Fed: 6.159 State: 1.540 Local: FFOS: Rehab And Reconst Awd Date: Spring 13 Anticipated Fed Cat: Federal Oversight Sec Cat: Bridge Payments: 0 TIP#: 690353 Estimate Total 7,939 Future Cost: Jackson County: Rehabilitate bridge over Charlotte Street in Kansas City. Project involves bridge L0781. 0 0 198 0 Engineering: IS 35 Route: Job No.: 412371 R/W: 0.01 MPO: Y Length: 1,606 0 0 Construction: Fund Cat: Taking Care Of System AC-State: 1.623 State: **181** Local: 0 0 0 FFOS: Sec Cat: Rehab And Reconst Awd Date: Winter 13 Anticipated Fed Cat: I/M Payments: 0 TIP#: Future Cost: 1.804 Estimate Total Jackson Bridge Asphalt Overlays on various routes in downtown Kansas City. Involves bridges County: 90 0 Engineering: 0 0 IS 35 A0298, A0806, A0246, A1129, A1128. Route: Job No.: 413014 R/W· Length: 0.00 MPO: Y Construction: 1,024 Fund Cat: Taking Care Of System Fed: 891 State: 223 Local: FFOS: 0 0 0 Sec Cat: Rehab And Reconst Awd Date: Winter 13 Anticipated Fed Cat: **Bridge** Payments: 0 TIP#: Future Cost: Estimate Total: 1.114 County: Jackson Bridge improvements at 12th Street in downtown Kansas City. Involves bridge A1135. 542 0 0 0 Engineering: Route: IS 35 4I3016 R/W: Job No.: 0.06 Length: MPO: Y Construction: 2,124 Fund Cat: Taking Care Of System Fed: **2.133** State: 533 Local: FFOS: 0 0 0 Rehab And Reconst Sec Cat: Awd Date: Winter 13 Anticipated Fed Cat: 0 Payments: TIP#: Future Cost: Estimate Total 2,666

^{*} Subject to the approval of the Transportation Improvement Plan by the governing Metropolitan Planning Organization.



P.O. Box 270 Jefferson City, MO 65102

Construction contingency applied to construction cost in the year the project is awarded. Three percent project growth factor compounded annually is applied to right-of-way and construction costs in program years 2, 3, 4, and 5. STATE FISCAL YEAR PROJECT BUDGETING No inflation is applied to the Funding From Other Sources (FFOS) or Payments. 7/2012- 7/2013- 7/2014- 7/2015- 7/2016-Engineering includes PE costs, CE costs and R/W incidentals. 6/2013 Prior Prog. 6/2014 6/2015 6/2016 6/2017 County: Jackson Intersection improvements at Lee's Summit Road. Project includes \$983,450 in STP-U 50 177 99 0 Engineering: Route: **US 40** funds through MARC. Job No.: 4P2387 R/W: 103 Length: 0.30 MPO: Y Construction: 1,437 0 Fund Cat: Major Projects & Emerging Needs Fed: 1.454 State: 362 Local: FFOS: 0 983 0 0 S.T.P. System Expansion Awd Date: Summer 13 Anticipated Fed Cat: Payments: 0 Future Cost: 1.866 TIP #: Estimate Total Jackson Installation of permanent slope protection from the Missouri River to the Big Blue River County: 53 Engineering: 142 0 0 0 IS 435 Route: within Kansas City. 412380 R/W: Job No.: 2.29 MPO: Y Length: Construction: 1,454 0 Fund Cat: Taking Care Of System AC-State: 1,277 State: 319 Local: FFOS: Awd Date: Winter 13 Anticipated Fed Cat: N.H.S. Sec Cat: **Systems Operations** Payments: 0 TIP#: Future Cost: Estimate Total County: Jackson Replace bridges at Stadium Drive within Kansas City. Project involves bridges A0994 and 435 255 1 25 55 Engineering: IS 435 Route: A2851. Job No.: 412383 R/W: 0 0.10 MPO: Y Length: 3,259 0 Construction: Fund Cat: Taking Care Of System Fed: **2.876** State: 719 Local: 0 0 FFOS: 0 Sec Cat: Rehab And Reconst Awd Date: 2016 Anticipated Fed Cat: **Bridge** Payments: 0 4.030 TIP#: Future Cost: Estimate Total: Jackson Construction of a separated trail crossing at Bannister Road in the city of Kansas City. County: 0 Engineering: 270 0 0 IS 435 \$500,000 in MARC TE funding. \$600,630 in funding from the Three Trails Community Route: Job No.: 413001 Improvement District. CID is providing project design. R/W· Length: 0.00 MPO: Y Construction: 1,101 Fund Cat: Major Projects & Emerging Needs AC-State: **716** State: 54 Local: 601 FFOS: 1,101 0 0 0 Sec Cat: **System Expansion** Awd Date: Fall 12 Anticipated Fed Cat: S.T.P. Payments: 0 TIP#: Future Cost: Estimate Total: Bridge improvements over Rte. 50/350 in the city of Lee's Summit. Project involves twin County: Jackson 263 0 0 0 Engineering: Route: IS 470 bridge A2444. 4I3015 R/W: Job No.: Length: 0.10 MPO: Y Construction: 1,785 Fund Cat: Taking Care Of System Fed: 1.638 State: **410** Local: FFOS: 0 0 0 Sec Cat: Rehab And Reconst Awd Date: Winter 13 Anticipated Fed Cat: 0 Payments: TIP#: Future Cost: Estimate Total 2.048

Jun-25-2012 Section 4 - 6 District Kansas City TMA Dollars in Thousands

^{*} Subject to the approval of the Transportation Improvement Plan by the governing Metropolitan Planning Organization.



7.98

Fund Cat: Taking Care Of System

Systems Operations

MPO: Y

Awd Date:

Length:

Sec Cat:

TIP#:

2013-2017 Highway and Bridge Construction Schedule

P.O. Box 270 Jefferson City, MO 65102

Construction contingency applied to construction cost in the year the project is awarded. Three percent project growth factor compounded annually is applied to right-of-way and construction costs in program years 2, 3, 4, and 5. STATE FISCAL YEAR PROJECT BUDGETING No inflation is applied to the Funding From Other Sources (FFOS) or Payments. 7/2012- 7/2013- 7/2014- 7/2015- 7/2016-Engineering includes PE costs, CE costs and R/W incidentals. **Prior Prog** 6/2013 6/2014 6/2015 6/2016 6/2017 County: Jackson Bridge improvements at Charlotte and Holmes bridges in downtown Kansas City. Project 420 226 733 0 Engineering: Route: IS 670 involves bridges A0825 and A0807. Job No.: 412023 R/W: Length: 1.20 MPO: Y Construction: 7,608 0 Fund Cat: Taking Care Of System Fed: 6.854 State: 1,713 Local: FFOS: 0 0 0 Federal Oversight Preventive Maint Awd Date: 2014 Anticipated Fed Cat: Bridge Payments: 0 TIP#: 8,987 Future Cost: Estimate Total Jackson Pavement improvements from Colbern Road to Rte. 50 and from Cass County Line to the County: 12 224 0 0 0 Engineering: **MO 7** Route: city of Harrisonville. 4P2315 R/W: Job No.: 20.70 MPO: Y Length: Construction: 2,611 0 Fund Cat: Taking Care Of System AC-State: 2,268 State: 567 Local: FFOS: Awd Date: Winter 13 Anticipated Fed Cat: S.T.P. Sec Cat: Thin Lift Overlay Payments: 0 TIP#: Future Cost: Estimate Total 2.847 County: Jackson Pavement improvements (eastbound and westbound lanes) from Rte. 7 to the Lafayette 226 0 841 0 0 Engineering: IS 70 Route: County line. 4I1404 Job No.: R/W: Length: 4.20 MPO: Y 6,723 0 Construction: Fund Cat: Statewide Interstate And Major Bridge AC-State: 6,808 State: **756** Local: 0 0 0 FFOS: Sec Cat: Rehab And Reconst Awd Date: Fall 12 Anticipated Fed Cat: I/M Federal Oversight Payments: TIP #: 690360 Future Cost: Estimate Total: Jackson Bridge improvements on I-70 at the Manchester Trafficway and replace bridge on Rte. 40 County: Engineering: 22 350 6,498 2,226 0 IS 70 over the Blue River in Kansas City. Design/build project. Project involves bridges L0967 Route: Job No.: 4I1916 and J0526. R/W· 50 0.53 Length: MPO: Y Construction: 15,729 46,089 Fund Cat: Statewide Interstate And Major Bridge Fed: 56,754 State: **14.188** Local: FFOS: 0 0 Federal Oversight Sec Cat: Rehab And Reconst Awd Date: 2014 Anticipated Fed Cat: Bridge Payments: 0 TIP#: 70,964 Future Cost: Estimate Total: County: Jackson Relocation and upgrade of existing guard cable from Rte. 7 to Rte. F in Oak Grove. 83 117 0 0 0 Engineering: Route: IS 70 412379 Job No.: R/W:

Future Cost:

Fall 12 Anticipated Fed Cat:

Jun-25-2012 Section 4 - 7 District Kansas City TMA Dollars in Thousands

Estimate Total

State:

138 Local:

1,464

AC-State: **1.243**

Construction:

FFOS:

Payments:

1,264

0

0

0

0

^{*} Subject to the approval of the Transportation Improvement Plan by the governing Metropolitan Planning Organization.



P.O. Box 270 Jefferson City, MO 65102

Construction contingency applied to construction cost in the year the project is awarded. Three percent project growth factor compounded annually is applied to right-of-way and construction costs in program years 2, 3, 4, and 5. STATE FISCAL YEAR PROJECT BUDGETING No inflation is applied to the Funding From Other Sources (FFOS) or Payments. 7/2012- 7/2013- 7/2014- 7/2015- 7/2016-Engineering includes PE costs, CE costs and R/W incidentals. 6/2013 6/2014 6/2015 6/2016 6/2017 Prior Prog. County: Jackson Preventive maintenance and repair on various bridges in the urban Kansas City District. Engineering: 277 0 0 Route: IS 70 Project involves bridges L0936, A1496, L0935 and A0248. Job No.: 413012 R/W: Length: 0.10 MPO: Y Construction: 2,000 0 Fund Cat: Taking Care Of System Fed: 1.822 State: 455 Local: FFOS: 0 0 0 Preventive Maint Awd Date: Winter 13 Anticipated Fed Cat: Payments: 0 TIP #: Future Cost: 2,27 Estimate Total: Jackson Pavement improvements from I-670 to Swope Parkway within Kansas City. County: 26 1 5 114 Engineering: **US 71** Route: 4P2332C R/W: Job No.: 0 3.76 MPO: Y Length: Construction: 0 1,412 Fund Cat: Taking Care Of System AC-State: 1,227 State: 306 Local: FFOS: 0 Sec Cat: Thin Lift Overlay Awd Date: 2016 Anticipated Fed Cat: N.H.S. Payments: 0 TIP#: Future Cost: Estimate Total 1.559 County: Jackson Bridge replacement on Main Street in the city of Grandview. Project involves bridge 8 100 478 Engineering: US 71 Route: L0950. 4P3004 Job No.: R/W: 0 0 0.19 MPO: Y Length: 2,842 0 Construction: Fund Cat: Taking Care Of System Fed: **2,748** State: **687** Local: 0 0 0 FFOS: Sec Cat: Rehab And Reconst Awd Date: 2016 Anticipated Fed Cat: Bridge Federal Oversight Payments: 0 TIP #: Future Cost: Estimate Total: 3,435 Pavement, bridge and sidewalk improvements from I-435 to Rte. 291, Rte. 12 sidewalk Jackson County: 334 0 Engineering: 364 0 0 improvements at Winner Road and Rte. 24 geometric revisions at Manchester Rd. in the Route: MO 78 city of Independence. Project involves bridge A1647. \$598,000 from Statewide R/W· 4S1620 Job No.: Enhancement funds. Construction: 5,151 7.18 MPO: Y Length: Fund Cat: Taking Care Of System AC-State: 4,412 State: 1,103 Local: FFOS: 598 0 0 Low Type Resurfacing Awd Date: Winter 13 Anticipated Fed Cat: S.T.P. Sec Cat: Payments: 0 TIP#: Future Cost: Estimate Total Cost share project with Oak Grove to improve the corridor from 13th Street to city limits County: Jackson Engineering: 712 485 0 0 0 of Oak Grove, Cost share maximum is \$4.504.500. City of Oak Grove is responsible for Route: RT F 4P2267 50% of project costs (\$4,563,000) and all costs in excess of \$9,009,000. 1,992 Job No.: R/W: Length: 1.55 MPO: Y Construction: 7.076 Fund Cat: Major Projects & Emerging Needs AC-State: 4.892 State: 97 Local: 2.572 FFOS: 1,992 0 0 7,076 0 **Systems Operations** Sec Cat: Awd Date: Winter 13 Anticipated Fed Cat: S.T.P. 0 Payments: TIP#: Future Cost: Estimate Total 10.265

^{*} Subject to the approval of the Transportation Improvement Plan by the governing Metropolitan Planning Organization.



P.O. Box 270 Jefferson City, MO 65102

Construction contingency applied to construction cost in the year the project is awarded. Three percent project growth factor compounded annually is applied to right-of-way and construction costs in program years 2, 3, 4, and 5. STATE FISCAL YEAR PROJECT BUDGETING No inflation is applied to the Funding From Other Sources (FFOS) or Payments. 7/2012- 7/2013- 7/2014- 7/2015- 7/2016-Engineering includes PE costs, CE costs and R/W incidentals. Prior Prog. 6/2013 6/2014 6/2015 6/2016 6/2017 Bridge improvements over Rte. W in Kansas City. Involves bridge A2353. County: Jackson 662 0 Engineering: CST GRANDVIEW Route: RD R/W: Job No.: 4S3003 Construction: 2,597 0 0 0.01 MPO: Y Length: Fund Cat: Taking Care Of System Fed: **2,607** State: 652 Local: FFOS: 0 0 0 Sec Cat: Rehab And Reconst Awd Date: Winter 13 Anticipated Fed Cat: Bridge Payments: 0 TIP# Estimate Total: 3,259 Future Cost: **Platte** Pavement improvements from Rte. 273 to the Buchanan County Line. County: 618 0 0 0 Engineering: IS 29 Route: 4I2168 R/W: Job No.: 1.54 MPO: Y Length: Construction: 5,960 0 Fund Cat: Statewide Interstate And Major Bridge AC-State: 5,920 State: 658 Local: FFOS: I/M Federal Oversight Awd Date: Winter 13 Anticipated Fed Cat: Sec Cat: Preventive Maint Payments: 0 TIP#: Future Cost: Estimate Total County: Platte Interchange improvements at Tiffany Springs Parkway in Kansas City. SFY 2015 Cost 69 0 0 957 0 Engineering: IS 29 share with the Kansas City TIF Commission. MoDOT's maximum is \$4,727,356. TIF to Route: 412335 Job No.: provide design. R/W: 1,047 0.20 MPO: Y Length: 11,547 0 Construction: Fund Cat: Major Projects & Emerging Needs AC-State: State: 96 Local: 11,547 861 0 0 0 FFOS: 1.047 11,547 Sec Cat: **System Expansion** Awd Date: Winter 13 Anticipated Fed Cat: I/M Federal Oversight Payments: TIP #: Future Cost: Estimate Total: 13,620 Platte Rehabilitate bridges at various locations on I-29 and I-635 in Platte County, Project County: 9 0 Engineering: 306 388 0 IS 29 involves bridges A2282, A1746, A2283, A1747, A1595, A1159, A1688, A1687, A2437, Route: Job No.: 412374 A2438, A2576, A2484, A2436, A2435. R/W· 0 Length: 7.64 MPO: Y Construction: 5,688 Fund Cat: Taking Care Of System AC-State: **5.476** State: 609 Local: FFOS: 0 0 0 I/M Federal Oversight Sec Cat: Rehab And Reconst Awd Date: **2014** Anticipated Fed Cat: Payments: 0 TIP#: 6.391 Future Cost: Estimate Total: County: Platte Pavement improvements from the Kansas State line to I-29. 101 10 487 0 0 Engineering: IS 435 Route: 412356 R/W: 0 0 Job No.: 10.92 MPO: Y Construction: 7,141 Fed: **6.874** State: 764 Local: Fund Cat: Statewide Interstate And Major Bridge FFOS: 0 0 0 I/M Federal Oversight Sec Cat: Rehab And Reconst Awd Date: **Fall 13** Anticipated Fed Cat: 0 Payments: TIP#: Future Cost: Estimate Total 7,739

Jun-25-2012 Section 4 - 9 District Kansas City TMA Dollars in Thousands

^{*} Subject to the approval of the Transportation Improvement Plan by the governing Metropolitan Planning Organization.

0



Rehab And Reconst

Sec Cat:

TIP#:

2013-2017 Highway and Bridge Construction Schedule

P.O. Box 270 Jefferson City, MO 65102

Construction contingency applied to construction cost in the year the project is awarded. Three percent project growth factor compounded annually is applied to right-of-way and construction costs in program years 2, 3, 4, and 5. STATE FISCAL YEAR PROJECT BUDGETING No inflation is applied to the Funding From Other Sources (FFOS) or Payments. 7/2012- 7/2013- 7/2014- 7/2015- 7/2016-Engineering includes PE costs, CE costs and R/W incidentals. Prior Prog. 6/2013 6/2014 6/2015 6/2016 6/2017 County: Platte Rehabilitate various bridges on I-435, I-635 and I-29 in Platte County. Project involves 84 285 0 Engineering: Route: IS 435 bridges A3431, A3456, A3441, A2281, A2433, A2434, A2439. Job No.: 412373 R/W: Length: 0.09 MPO: Y Construction: 3,114 0 0 Fund Cat: Taking Care Of System AC-State: **3.060** State: 339 Local: FFOS: 0 0 0 Rehab And Reconst Awd Date: Winter 13 Anticipated Fed Cat: I/M Payments: 0 TIP #: 3,483 Future Cost: Estimate Total: Platte Pavement improvements from Cosby Road to Roanridge Road in Kansas City. County: 32 61 0 0 0 Engineering: MO 45 Route: 4P2332B Job No.: R/W: Length: 2.28 MPO: Y Construction: 786 Fund Cat: Taking Care Of System 678 State: 169 Local: FFOS: Awd Date: Fall 12 Anticipated Fed Cat: S.T.P. Sec Cat: Thin Lift Overlay Payments: 0 TIP#: Future Cost: Estimate Total County: Platte Pavement improvements from the Kansas State line to I-29. 42 119 0 5 0 Engineering: IS 635 Route: Job No.: 412353 R/W: 0 3.39 MPO: Y Length: 1,254 0 Construction: Fund Cat: Statewide Interstate And Major Bridge Fed: 1.240 State: 138 Local: 0 0 FFOS: 0 Sec Cat: Rehab And Reconst Awd Date: Fall 13 Anticipated Fed Cat: I/M Payments: 1,420 TIP#: Future Cost: Estimate Total: Platte Bridge improvements over Rte. 45 in Beverly. Project involves bridge K0754. County: 61 Engineering: 294 527 0 0 MO 92 Route: Job No.: 4P2152 R/W· Length: 0.10 MPO: Y Construction: 3,576 Fund Cat: Taking Care Of System Fed: 3.517 State: **880** Local: FFOS: 0 0 Sec Cat: Rehab And Reconst Awd Date: Summer 13 Anticipated Fed Cat: **Bridge** Payments: 0 TIP#: Future Cost: Estimate Total: 4,458 **Platte** Replace bridge over I-29 near Camden Point. Project involves bridge A0106. County: 98 187 0 0 0 Engineering: Route: RT E 4S2361 R/W: Job No.: 0.01 Length: MPO: Y Construction: 1,283 Fund Cat: Taking Care Of System Fed: 1.175 State: 295 Local: FFOS: 0 0 0

Awd Date: Spring 13 Anticipated Fed Cat:

Future Cost:

Jun-25-2012 Section 4 - 10 District Kansas City TMA Dollars in Thousands

Estimate Total

Payments:

1.568

Bridge

^{*} Subject to the approval of the Transportation Improvement Plan by the governing Metropolitan Planning Organization.



P.O. Box 270 Jefferson City, MO 65102

Construction contingency applied to construction cost in the year the project is awarded. Three percent project growth factor compounded annually is applied to right-of-way and construction costs in program years 2, 3, 4, and 5.

STATE FISCAL YEAR PROJECT BUDGETING

	is applied to the Funding From Other Sources (FFOS) or Payments. includes PE costs, CE costs and R/W incidentals.	Prior Prog.	7/2012- 6/2013	7/2013- 6/2014	7/2014- 6/2015	7/2015- 6/2016	7/2016- 6/2017
County: Route:	Various Job Order Contracting for asphalt repair at various interstate locations in the Kansas Engineering Various City urban District.	: 0	80	0	0	0	(
Job No.:	212165F	: 0	0	0	0	0	
Length:	0.00 MPO: Y Construction	. 0	1,000	0	0	0	
Fund Cat:	Statewide Interstate And Major Bridge Fed: 0 State: 1,080 Local: 0 FFOS		0	0	0	0	
Sec Cat:	Preventive Maint Awd Date: Spring 13 Anticipated Fed Cat: State				-		
TIP#:	Future Cost: 0 Estimate Total: 1,080 Payments	: 0	0	0	0	0	
County: Route:	Various Job Order Contracting for preventive concrete pavement repair at various interstate Engineering Various locations in the Kansas City urban District.	: 0	80	0	0	0	
Job No.:	212165G R/W	: 0	0	0	0	0	
Length:	0.00 MPO: Y	. 0	1,000	0	0	0	
Fund Cat:	Statewide Interstate And Major Bridge Fed: 0 State: 1,080 Local: 0 FFOS		0	0	0	0	
Sec Cat:	Preventive Maint Awd Date: Spring 13 Anticipated Fed Cat: State		,	•	v		
TIP#:	Future Cost: 0 Estimate Total: 1,080 Payments	: 0	0	0	0	0	
County: Route:	Various Job Order Contracting for guard cable and guardrail repair at various locations in the Engineering Various urban Kansas City District.	53	0	0	0	130	
Job No.:	412366 R/W	. 0	0	0	0	0	
Length:	0.00 MPO: Y	. 0	0	0	0	2,062	
Fund Cat:	Taking Care Of System Fed: 0 State: 2,192 Local: 0	-	0	0	0	0	
Sec Cat:	Routine Maintenance Awd Date: 2016 Anticipated Fed Cat: State						
TIP #:	Future Cost: 0 Estimate Total: 2,245 Payments	: 0	0	0	0	0	
County: Route:	Various Job Order Contracting for guard cable and guardrail repair at various locations in the Various urban Kansas City District.	: 0	0	0	0	0	15
Job No.:	4I3011 R/W	: 0	0	0	0	0	
Length:	0.00 MPO: Y	. 0	0	0	0	0	2,00
Fund Cat:	Taking Care Of System Fed: 0 State: 2,225 Local: 0		0	0	0	0	
Sec Cat:	Routine Maintenance Awd Date: 2017 Anticipated Fed Cat: State			•	-		
TIP#:	Future Cost: 0 Estimate Total: 2,225 Payments	: 0	0	0	0	0	
County:	Various Job order contract for repairs on various bridges in the urban Kansas City District. Engineering	. 0	1	152	0	0	
Route: Job No.:	Various 4I3017 R/W	. 0	0	0	0	0	
Length:	0.00 MPO: Y	.	0	2,060	0	0	
Fund Cat:	Taking Care Of System Fed: 0 State: 2,213 Local: 0						
Sec Cat:	Preventive Maint Awd Date: 2014 Anticipated Fed Cat: State FFOS	. 0	0	0	0	0	
TIP#:	Future Cost: 0 Estimate Total: 2,213 Payments	: 0	0	0	0	0	

^{*} Subject to the approval of the Transportation Improvement Plan by the governing Metropolitan Planning Organization.

Jun-25-2012 Section 4 - 11 **District Kansas City TMA Dollars in Thousands**



TIP#:

2013-2017 Highway and Bridge Construction Schedule

P.O. Box 270 Jefferson City, MO 65102

Construction contingency applied to construction cost in the year the project is awarded. Three percent project growth factor compounded annually is applied to right-of-way and construction costs in program years 2, 3, 4, and 5. STATE FISCAL YEAR PROJECT BUDGETING No inflation is applied to the Funding From Other Sources (FFOS) or Payments. 7/2012- 7/2013- 7/2014- 7/2015- 7/2016-Engineering includes PE costs, CE costs and R/W incidentals. 6/2013 Prior Prog. 6/2014 6/2015 6/2016 6/2017 County: Various Job Order Contracting for repairs on various bridges at various locations in the urban Engineering: 0 154 Route: Various Kansas City District. Job No.: 413019 R/W: Length: 0.00 MPO: Y Construction: 0 2,122 0 Fund Cat: Taking Care Of System Fed: State: 2.276 Local: FFOS: 0 A 0 2015 Anticipated Fed Cat: Rehab And Reconst Awd Date: State Payments: 0 TIP #: 2,276 Future Cost: Estimate Total Various Repair slides on various routes at various locations in the urban Kansas City District. County: 10 65 0 0 Engineering: Various Route: 413020 R/W: Job No.: 0 0 0.00 MPO: Y Length: Construction: 0 788 0 Fund Cat: Taking Care Of System State: 86 Local: FFOS: 0 Awd Date: I/M Sec Cat: Rehab And Reconst **Fall 13** Anticipated Fed Cat: Payments: 0 TIP#: Future Cost: Estimate Total Preventive maintenance and repair on various bridges in the urban Kansas City District. County: Various 10 162 0 Engineering: Various Route: Job No.: 4I3021 R/W: 0 0 0.00MPO: Y Length: 2,122 0 0 Construction: Fund Cat: Taking Care Of System Fed: **1.837** State: **458** Local: 0 0 0 FFOS: Sec Cat: Rehab And Reconst Awd Date: 2015 Anticipated Fed Cat: **Bridge** Payments: TIP#: 2,295 Future Cost: Estimate Total Various County: Operational and safety improvements at various interchanges in the urban Kansas City 50 880 Engineering: 50 0 Various District. Route: Job No.: 413027 R/W· 0 Length: 0.00 MPO: Y Construction: 10,609 Fund Cat: Major Projects & Emerging Needs AC-State: 10,430 State: 1,159 Local: FFOS: 0 0 Sec Cat: **System Expansion** Awd Date: 2015 Anticipated Fed Cat: I/M Payments: 0 TIP#: Future Cost: 11,589 Estimate Total: County: Various Bridge improvements at various locations in the Urban Kansas City District. 50 50 880 0 Engineering: Route: Various 413028 R/W: 0 0 0 Job No.: 0.00 Length: MPO: Y Construction: 10,609 Fund Cat: Taking Care Of System Fed: **9.271** State: 2,318 Local: FFOS: 0 0 0 Sec Cat: Rehab And Reconst Awd Date: 2015 Anticipated Fed Cat: Bridge 0 Payments:

Future Cost:

Jun-25-2012 Section 4 - 12 **District Kansas City TMA Dollars in Thousands**

Estimate Total

11,589

^{*} Subject to the approval of the Transportation Improvement Plan by the governing Metropolitan Planning Organization.

Jefferson City, MO 65102

STATE FISCAL YEAR PROJECT BUDGETING



2013-2017 Highway and Bridge Construction Schedule

P.O. Box 270

Construction contingency applied to construction cost in the year the project is awarded.

Three percent project growth factor compounded annually is applied to right-of-way and construction costs in program years 2, 3, 4, and 5.

No inflation is applied to the Funding From Other Sources (FFOS) or Payments.

inter percent project growth factor compounded annually is applied to right-of-way and construction costs in program years 2, 3, 4, and 3.		STATE	ISCAL I	LANTING	DECT DO	DOGETH	10	
No inflation is applied to the Funding From Other Sources (FFOS) or Payments. Engineering includes PE costs, CE costs and R/W incidentals.			Prior Prog.	7/2012- 6/2013	7/2013- 6/2014	7/2014- 6/2015	7/2015- 6/2016	7/2016- 6/2017
County: Various Bridge improvements on various bridges in the urban Kansas City District. Route: Various		Engineering:	146	12	670	0	0	(
Job No.: 4P2191		R/W:	0	0	0	0	0	(
Length: 0.00 MPO: Y		Construction:	0	0	6,304	0	0	(
Fund Cat: Taking Care Of System Fed: 5,589 State: 1,397 Local:	0	FFOS:	0	0	0	0	0	
Sec Cat: Preventive Maint Awd Date: 2014 Anticipated Fed Cat: Bridge TIP #: Future Cost: 0 Estimate Total:	7,132	Payments:	0	0	0	0	0	(
	_		ا م					
County: Various Preventive maintenance and repair on various bridges in the urban Kansas City Distriction Various Vari	rict.	Engineering:	0	10	260	0	0	(
Job No.: 4P2191B		R/W:	0	0	0	0	0	(
Length: 0.00 MPO: Y		Construction:	0	0	2,101	0	0	(
Fund Cat: Taking Care Of System Fed: 1,897 State: 474 Local:	ď	FFOS:	0	0	0	0	0	
Sec Cat: Preventive Maint Awd Date: 2014 Anticipated Fed Cat: Bridge TIP #: Future Cost: 0 Estimate Total:	2,371	Payments:	0	0	0	0	0	
County: Various Job Order Contracting for guard cable and guardrail repair at various locations in the		·	22	110				
Route: Various urban Kansas City District.	ic	Engineering:	32	118	0	0	0	(
Job No.: 4P2240		R/W:	0	0	0	0	0	(
Length: 0.00 MPO: Y Fund Cat: Taking Care Of System Fed: 0 State: 1,820 Local:		Construction:	0	1,702	0	0	0	(
Sec Cat: Routine Maintenance Awd Date: Spring 13 Anticipated Fed Cat: State	ď	FFOS:	0	0	0	0	0	
	1,852	Payments:	0	0	0	0	0	(
County: Various Job Order Contracting for guard cable and guardrail repair at various locations in the	ne	Engineering:	30	1	134	0	0	
Route: Various urban Kansas City District. Job No.: 4P2309		R/W:	0	0	0	0	0	
Length: 0.00 MPO: Y			0	0	-	0	•	Ì
Fund Cat: Taking Care Of System Fed: 0 State: 1,889 Local:	0	Construction:	<u>_</u>	0	1,754	0	0	
Sec Cat: Routine Maintenance Awd Date: 2014 Anticipated Fed Cat: State		FFOS:	0	0	0	0	0	(
TIP #: Future Cost: 0 Estimate Total:	1,919	Payments:	0	0	0	0	0	(
County: Various Job Order Contracting for guard cable and guardrail repair at various locations in the	ne	Engineering:	33	0	0	143	0	(
Route: Various urban Kansas City District. Job No.: 4P2311		R/W:	0	0	0	0	0	(
Length: 0.00 MPO: Y		Construction:	0	0	0	1,948	0	
Fund Cat: Taking Care Of System Fed: 0 State: 2,091 Local:	0	FFOS:	0	0	0	0	0	
Sec Cat: Routine Maintenance Awd Date: 2015 Anticipated Fed Cat: State			ĭ		v	Ů	v	,
TIP #: Future Cost: 0 Estimate Total:	2,124	Payments:	0	0	0	0	0	(

^{*} Subject to the approval of the Transportation Improvement Plan by the governing Metropolitan Planning Organization.



P.O. Box 270 Jefferson City, MO 65102

Construction contingency applied to construction cost in the year the project is awarded. Three percent project growth factor compounded annually is applied to right-of-way and construction costs in program years 2, 3, 4, and 5. STATE FISCAL YEAR PROJECT BUDGETING No inflation is applied to the Funding From Other Sources (FFOS) or Payments. 7/2012- 7/2013- 7/2014- 7/2015- 7/2016-Engineering includes PE costs, CE costs and R/W incidentals. 6/2013 Prior Prog. 6/2014 6/2015 6/2016 6/2017 County: Various Job order contract for repairs on various bridges in the urban Kansas City District. 54 141 0 Engineering: Route: Various Job No.: 4P2314 R/W: Length: 0.00 MPO: Y Construction: 2,000 0 0 Fund Cat: Taking Care Of System Fed: State: 2.141 Local: FFOS: 0 0 0 Preventive Maint Anticipated Fed Cat: Awd Date: Winter 13 Payments: 0 TIP #: Future Cost: Estimate Total 2,195 Various Job Order Contracting for pavement repair on major routes at various locations in the County: 10 35 0 0 0 Engineering: Various urban Kansas City District. Route: 4P2362 R/W: Job No.: 0.00 MPO: Y Length: Construction: 500 0 0 Fund Cat: Taking Care Of System Fed: State: 535 Local: FFOS: **Spring 13** Anticipated Fed Cat: State Sec Cat: Preventive Maint Awd Date: Payments: 0 TIP#: Future Cost: Estimate Total County: Various Job Order Contracting for payement repair on major routes at various locations in the 10 34 0 1 0 Engineering: Route: Various urban Kansas City District. Job No.: 4P2363 R/W: 0 0.00MPO: Y Length: 361 0 Construction: Fund Cat: Taking Care Of System Fed: State: **396** Local: 0 0 FFOS: 0 Sec Cat: Preventive Maint Awd Date: 2014 Anticipated Fed Cat: State Payments: 0 406 TIP#: Future Cost: Estimate Total Various County: Pavement improvements on various routes in the urban Kansas City District. 280 0 Engineering: 10 742 0 Various Route: Job No.: 4P2364 R/W· Length: 0.00 MPO: Y Construction: 10.310 Fund Cat: Taking Care Of System AC-State: 8,850 State: 2,212 Local: FFOS: 0 0 0 Sec Cat: Thin Lift Overlay Awd Date: Fall 13 Anticipated Fed Cat: N.H.S. Payments: 0 TIP#: Future Cost: Estimate Total: 11,342 Various Job Order Contracting for pavement repair on major routes at various locations in the County: 0 31 0 Engineering: Route: Various urban Kansas City District. 4P3008 0 R/W: 0 Job No.: Length: 0.00 MPO: Y Construction: 371 Fund Cat: Taking Care Of System Fed: State: **402** Local: FFOS: 0 0 0 Sec Cat: Preventive Maint Awd Date: 2015 Anticipated Fed Cat: State 0 Payments: TIP#: Future Cost: Estimate Total

Jun-25-2012 Section 4 - 14 District Kansas City TMA Dollars in Thousands

^{*} Subject to the approval of the Transportation Improvement Plan by the governing Metropolitan Planning Organization.

Jefferson City, MO 65102

STATE FISCAL YEAR PROJECT BUDGETING



2013-2017 Highway and Bridge Construction Schedule

P.O. Box 270

Construction contingency applied to construction cost in the year the project is awarded. Three percent project growth factor compounded annually is applied to right-of-way and construction costs in program years 2, 3, 4, and 5.

No inflation is applied to the Funding From Other Sources (FFOS) or Payments

	is applied to the Funding From Other Sources (FFOS) or Payments. includes PE costs, CE costs and R/W incidentals.	Prior Prog.	7/2012- 6/2013	7/2013- 6/2014	7/2014- 6/2015	7/2015- 6/2016	
County: Route: Job No.:	Various Operation Green Light integration with Kansas City Scout in Jackson, Cass, Clay and Various Platte Counties. Federal ITS Earmark ITS 0129(401) for \$326,000. Federal Fiber Credits for \$195,600.	gineering: 0 R/W: 0	1	0	0	0	0
Length:	0.00 MDO: V		v	0	0	0	0
_	Major Projects & Emerging Needs AC-State: 523 State: 130 Local: 0	struction: 0	652	0	0	0	
Sec Cat:	Systems Operations Awd Date: N/A Anticipated Fed Cat: Earmark	FFOS: 0	522	0	0	0	0
TIP#:	Future Cost: 0 Estimate Total: 653 P	Payments: 0	0	0	0	0	0
County:	Various Pavement improvements on various routes in the urban Kansas City District.	gineering: 120	1	1	687	0	0
Route: Job No.:	Various 482365	R/W: 0	0	0	0	0	0
Length:	0.00 MPO: Y	struction: 0	0	0	10,609	0	0
Fund Cat:	Taking Care Of System AC-State: 9,039 State: 2,259 Local: 0	FFOS: 0	0	0	0	0	
Sec Cat:	Low Type Resurfacing Awd Date: 2015 Anticipated Fed Cat: S.T.P.		0	0	0	0	0
TIP #:	Tuture Cost. V Estimate Total. 11,410	Payments: 0	U	U	U	- 0	
County: Route:	Various Pavement improvements on various routes in the urban Kansas City District. Eng	gineering: 24	1	1	1	141	0
Job No.:	4S2393	R/W: 0	0	0	0	0	0
Length:		struction: 0	0	0	0	2,229	0
Fund Cat:	Taking Care Of System AC-State: 1,899 State: 474 Local: 0	FFOS: 0	0	0	0	0	
Sec Cat: TIP #:	Low Type Resurfacing Awd Date: 2016 Anticipated Fed Cat: S.T.P. Future Cost: 0 Estimate Total: 2.397	Payments: 0	0	0	0	0	0
	Y Y Y Y Y Y Y Y Y Y Y Y Y Y Y Y Y Y Y	<u>, </u>		-			
County: Route:	Various Improve guardrail on divided highway medians at various bridge locations within the Various Kansas City Urban District. Funded by Open Container Program Funds.	gineering: 0	5	89	0	0	0
Job No.:	9P2264I	R/W: 0	0	0	0	0	0
Length:		struction: 0	0	1,086	0	0	0
Fund Cat: Sec Cat:	Safety Fed: 1,061 State: 119 Local: 0 Safety Awd Date: Summer 13 Anticipated Fed Cat: Safety	FFOS: 0	0	1,054	0	0	0
TIP #:	·	Payments: 0	0	0	0	0	0
County:	Y. I. S. I.	<u> </u>		10			
Route:	Various District. Funding from Open Container funds.	gineering: 0	1	10	0	0	U
Job No.:	9P2264M	R/W: 0	0	0	0	0	0
Length:		struction: 0	0	76	0	0	0
Fund Cat: Sec Cat:	Safety Fed: 77 State: 10 Local: 0 Safety Awd Date: Summer 13 Anticipated Fed Cat: Safety	FFOS: 0	0	74	0	0	0
TIP #:	·	Payments: 0	0	0	0	0	0
111 //.	rutare Cost. 6 Estimate Total. 67	<u> </u>					

^{*} Subject to the approval of the Transportation Improvement Plan by the governing Metropolitan Planning Organization.

Jun-25-2012 Section 4 - 15 **District Kansas City TMA Dollars in Thousands**





P.O. Box 270 Jefferson City, MO 65102

Construction contingency applied to construction cost in the year the project is awarded. Three percent project growth factor compounded annually is applied to right-of-way and construction costs in program years 2, 3, 4, and 5.

No inflation is applied to the Funding From Other Sources (FFOS) or Payments. Engineering includes PE costs, CE costs and R/W incidentals.

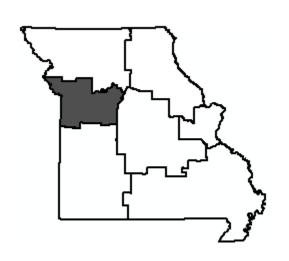
	STATE FISCAL YEAR PROJECT BUDGETING								
	Prior	7/2012-	7/2013-	7/2014-	7/2015-	7/2016-			
	Prog.	6/2013	6/2014	6/2015	6/2016	6/2017			
FFOS:	5,978	32,187	15,436	0	0	847			
Total R/W:	5,790	1,222	0	0	0	0			
Total Construction:	625	136,761	88,477	105,807	13,869	8,145			
Paybacks:	0	0	0	0	0	0			
Sub-Total:	6,415	137,983	88,477	105,807	13,869	8,145			
Total Engineering:	10,277	13,787	13,176	7,252	1,188	600			
Grand Total:	16,692	151,770	101,653	113,059	15,057	8,745			
	_	2013	2014	2015	2016	2017			
	State	24,463	18,700	23,808	4,765	3,529			
	AC-State	67,975	15,276	32,657	4,825	5,216			
	Local	20,858	9,625	0	0	0			
Su	b-total State	113,296	43,601	56,465	9,590	8,745			
Federal									
Sub-t	otal Federal	38,474	58,052	56,594	5,467	0			
G	Frand Total	151,770	101,653	113,059	15,057	8,745			

Project Count: 75

^{*} Subject to the approval of the Transportation Improvement Plan by the governing Metropolitan Planning Organization.

Jun-25-2012 Section 4 - 1 District Kansas City

PAYMENT PROJECTS





TMA

MoDOT's Kansas City District

Mid-Americal Regional Council

(Note: The following MoDOT projects are located inside the Kansas City Metropolitan Planning area boundary.)



Fund Cat: Major Projects & Emerging Needs

Fund Cat: Major Projects & Emerging Needs

690342

System Expansion

MPO: Y

System Expansion

Jackson

MO 350 4P2250

2.54

Sec Cat:

TIP#:

County:

Job No.: Length:

Sec Cat:

TIP#:

Route:

2013-2017 Highway and Bridge Construction Schedule

P.O. Box 270 Jefferson City, MO 65102

Three percent project growth factor compounded annually is applied to right-of-way and construction costs in program years 2, 3, 4, and 5. STATE FISCAL YEAR PROJECT BUDGETING No inflation is applied to the Funding From Other Sources (FFOS) or Payments. 7/2012- 7/2013- 7/2014- 7/2015- 7/2016-Engineering includes PE costs, CE costs and R/W incidentals. 6/2013 6/2014 6/2015 6/2016 6/2017 Prior Prog. Payback from the Cost Share Program in SFY2015 to the Highway 71/291 Partners in County: Cass Engineering: 0 0 Route: **US 71** Progress TDD for acceleration of 4P1475. Job No.: 4P1475Z R/W: Length: 0.10 MPO: Y Construction: 0 0 Fund Cat: Major Projects & Emerging Needs Fed: State: 3,700 Local: FFOS: 0 3,700 0 State **System Expansion** Awd Date: N/A Anticipated Fed Cat: Payments: 0 3,700 TIP #: 3,700 Future Cost: Estimate Total Clay Payback from the Cost Share Program in SFY 2014 to the city of Liberty for the County: 0 0 0 Engineering: IS 35 acceleration of 4I1773. Route: 4I1773Z R/W: Job No.: 2.03 MPO: Y Length: Construction: 0 0 Fund Cat: Major Projects & Emerging Needs AC-State: 4.000 State: 1.000 Local: FFOS: 5,000 **System Expansion** S.T.P. Sec Cat: Awd Date: N/A Anticipated Fed Cat: Payments: 5,000 TIP#: Future Cost: Estimate Total 5,000 County: Jackson Payback from the Cost Share program in SFY 2013 and SFY 2015 to KCS Railroad for 0 0 0 0 Engineering: MO 150 the acceleration of 4P2251B. Route: Job No.: 4P2251Y R/W: 0.20 MPO: Y Length: 0 0 Construction: Fund Cat: Major Projects & Emerging Needs Fed: State: 2,741 Local: 0 273 0 FFOS: 2,468 Sec Cat: **System Expansion** Awd Date: N/A Anticipated Fed Cat: State 2,468 273 Payments: 0 TIP#: Future Cost: Estimate Total: 2,741 Jackson Payback from the Cost Share Program in SFY 2014 and 2015 to the city of Kansas City County: Engineering: 0 0 0 MO 150 for the acceleration of project 4P2251. Route: Job No.: 4P2251Z R/W· Length: 0.10 MPO: Y Construction:

* Subject to the approval of the Transportation Improvement Plan by	the governing Metropolitan P	lanning Organization.

Future Cost:

N/A Anticipated Fed Cat:

N/A Anticipated Fed Cat:

Future Cost:

Awd Date:

from City of Raytown.

Awd Date:

Jun-25-2012 Section 4 - 1 District Kansas City TMA Dollars in Thousands

Estimate Total

State:

State: 9,727 Local:

0 Local: 140

910

Estimate Total:

FFOS:

R/W:

FFOS:

Payments:

Payments:

Engineering:

Construction:

5,000

5,000

0

0

0

0

2

140

700

40

200

4,727

4,727

0

0

0

0

Fed:

Planning and design work for access management improvements from I-435 to I-470

within the city of Raytown, SAFETEA-LU Earmark Demo ID 096 for \$720,000. \$180,000

0

State

562

Earmark



P.O. Box 270 Jefferson City, MO 65102

Construction contingency applied to construction cost in the year the project is awarded. Three percent project growth factor compounded annually is applied to right-of-way and construction costs in program years 2, 3, 4, and 5. STATE FISCAL YEAR PROJECT BUDGETING No inflation is applied to the Funding From Other Sources (FFOS) or Payments. 7/2012- 7/2013- 7/2014- 7/2015- 7/2016-Engineering includes PE costs, CE costs and R/W incidentals. 6/2013 6/2015 6/2016 6/2017 Prior Prog. 6/2014 Payback to Kansas City in SFY 2013 for the replacement of Wyandotte and Central County: Jackson 0 Engineering: Route: IS 670 bridges. Project involves bridges A1121 and BH002. Job No.: 4P2316 R/W: Length: 0.08 MPO: Y Construction: 0 0 Fund Cat: Taking Care Of System Fed: State: 7.500 Local: FFOS: 0 0 0 State Rehab And Reconst Awd Date: N/A Anticipated Fed Cat: 7,500 Payments: TIP #: 7,503 Future Cost: Estimate Total: Jackson Payment to Sugar Creek for outer road improvements from Courtney Road to Kentucky County: Engineering: 68 7 114 0 0 OR 291 Road. MoDOT's share represents earmark MO088 with a maximum of \$1,439,839. Route: 4S1940 R/W: Job No.: 0 MPO: Y Length: 2.20 Construction: 0 0 Fund Cat: Major Projects & Emerging Needs Fed: 1,248 State: 312 Local: FFOS: Awd Date: N/A Anticipated Fed Cat: **Earmark** Sec Cat: System Expansion Payments: 1,439 TIP#: Future Cost: Estimate Total 1.628 County: Platte Payback from the Cost Share Program in SFY 2015 to the TIF Commission of Kansas 0 0 0 Engineering: IS 29 Route: City for the acceleration of project 4I2335. Job No.: 4I2335Z R/W: 0.20 MPO: Y Length: 0 0 Construction: Fund Cat: Major Projects & Emerging Needs Fed: State: 4.727 Local: 0 4,727 0 FFOS: Sec Cat: **System Expansion** Awd Date: N/A Anticipated Fed Cat: State 4,727 Payments: 4.727 TIP#: Future Cost: Estimate Total Various County: On-call work zone enforcement in the urban Kansas City District. 0 Engineering: 14 0 Various Route: Job No.: 413006 R/W· Length: 0.00 MPO: Y Construction: Fund Cat: Safety Fed: State: **194** Local: FFOS: 0 0 0 Sec Cat: Safety Awd Date: N/A Anticipated Fed Cat: State 180 Payments: TIP#: Future Cost: Estimate Total: County: Various On-call work zone enforcement in the urban Kansas City District. 14 0 0 0 Engineering: Route: Various 413009 R/W: 0 Job No.: 0.00 Length: MPO: Y Construction: Fund Cat: Safety Fed: State: 194 Local: FFOS: 0 0 0 Sec Cat: Urban Safety Awd Date: N/A Anticipated Fed Cat: State 180 0 Payments: TIP#: Future Cost: Estimate Total 194

Jun-25-2012 Section 4 - 2 District Kansas City TMA Dollars in Thousands

^{*} Subject to the approval of the Transportation Improvement Plan by the governing Metropolitan Planning Organization.



Fund Cat: Major Projects & Emerging Needs

Fund Cat: Major Projects & Emerging Needs

990130

Systems Operations

MPO: Y

Systems Operations

Various

Various

4Q2239

0.00

Sec Cat:

TIP#:

County:

Job No.:

Length:

Sec Cat:

TIP#:

Route:

2013-2017 Highway and Bridge Construction Schedule

P.O. Box 270 Jefferson City, MO 65102

Construction contingency applied to construction cost in the year the project is awarded. Three percent project growth factor compounded annually is applied to right-of-way and construction costs in program years 2, 3, 4, and 5. STATE FISCAL YEAR PROJECT BUDGETING No inflation is applied to the Funding From Other Sources (FFOS) or Payments. 7/2012- 7/2013- 7/2014- 7/2015- 7/2016-Engineering includes PE costs, CE costs and R/W incidentals. 6/2013 Prior Prog. 6/2014 6/2015 6/2016 6/2017 County: Various Motorist Assist operations and staff in the urban Kansas City District. These funds will be Engineering: 0 Route: Various transferred to the District Operations budget. Job No.: 413010 R/W: Length: 0.00 MPO: Y Construction: 0 0 State: 1,635 Local: Fund Cat: Major Projects & Emerging Needs Fed: FFOS: 0 0 0 State **Systems Operations** Awd Date: N/A Anticipated Fed Cat: Payments: 0 0 1,635 Estimate Total 1.635 TIP #: Future Cost: Various On-call work zone enforcement in the urban Kansas City District. County: 0 14 0 Engineering: Various Route: 4I3013 R/W: Job No.: 0.00 Length: MPO: Y Construction: 0 0 Fund Cat: Safety Fed: State: 194 Local: FFOS: N/A Anticipated Fed Cat: State Sec Cat: Safety Awd Date: Payments: 0 180 TIP#: Future Cost: Estimate Total County: Various Payment beginning in SFY 2011 for 3M tape installation warranty. Urban Kansas City 0 0 0 Engineering: District share. Funding by operations funds. Route: Various Job No.: 4P0145B R/W: 0.00MPO: Y Length: 0 0 Construction: Fund Cat: Taking Care Of System Fed: State: 4 Local: 86 0 0 0 FFOS: Sec Cat: **Systems Operations** Awd Date: N/A Anticipated Fed Cat: State 86 Payments: 0 0 TIP#: Future Cost: Estimate Total Various Regional video integration project with the Kansas City Scout Traffic Management County: 0 0 Engineering: 0 0 Various Center in urban District 4. \$250,000 from Special ITS Integration Earmark Route: Job No.: 4O1993B ITS-0129(401). R/W· Length: 0.00 MPO: Y Construction:

* Subject to the approval of the Transportation Improvement Plan by t	the governing Metropolitan	Planning Organization.	

Future Cost:

N/A Anticipated Fed Cat:

N/A Anticipated Fed Cat:

Future Cost:

be transferred to the District Operations budget.

Awd Date:

Awd Date:

Jun-25-2012 Section 4 - 3 District Kansas City TMA Dollars in Thousands

Estimate Total

AC-State:

Fed:

Motorist Assist operations and staff in the urban Kansas City District. These funds will

280

N.H.S.

State

State:

Estimate Total:

State: 1.590 Local:

1.590

70 Local:

FFOS:

R/W:

FFOS:

Payments:

Payments:

Engineering:

Construction:

250

350

1,590

0

0

0

0

0

0

0

0

0

0

0



TIP#:

2013-2017 Highway and Bridge Construction Schedule

P.O. Box 270 Jefferson City, MO 65102

Construction contingency applied to construction cost in the year the project is awarded. Three percent project growth factor compounded annually is applied to right-of-way and construction costs in program years 2, 3, 4, and 5. STATE FISCAL YEAR PROJECT BUDGETING No inflation is applied to the Funding From Other Sources (FFOS) or Payments. 7/2012- 7/2013- 7/2014- 7/2015- 7/2016-Engineering includes PE costs, CE costs and R/W incidentals. 6/2013 6/2014 6/2015 6/2016 6/2017 Prior Prog. ITS operations, staffing and equipment for the KC Scout Intelligent Transportation Various County: Engineering: 0 0 System at the Traffic Management Center (TMC) building in the urban Kansas City Route: Various District, \$1.935 million will be transferred to MoDOT's operation budget, \$1.875 million R/W: 402242 Job No.: funded by KDOT. Construction: 0 0 Length: 0.00 MPO: Y Fund Cat: Major Projects & Emerging Needs AC-State: 2,291 State: 0 Local: 1,875 FFOS: 1.875 0 0 0 Sec Cat: **Systems Operations** Awd Date: N/A Anticipated Fed Cat: S.T.P. Payments: 4,166 O TIP#-990124 Future Cost: Estimate Total 4.166 Various Motorist Assist operations and staff in the urban Kansas City District. These funds will be County: Engineering: 0 0 0 Various transferred to the District Operations budget. Route: 4Q2268 R/W: Job No.: 0.00 MPO: Y Length: Construction: 0 0 Fund Cat: Major Projects & Emerging Needs Fed: State: **1,606** Local: FFOS: N/A Anticipated Fed Cat: State Sec Cat: **Systems Operations** Awd Date: Payments: 1,606 TIP#: Future Cost: Estimate Total 1.606 ITS operations, staffing and equipment for the KC Scout Intelligent Transportation Various County: 0 0 0 Engineering: System based at the Traffic Management Center (TMC) building in urban Kansas City Various Route: District. \$1.935 million to be transferred to MoDOT's operations budget. \$1.875 million R/W: Job No.: 402269 funded by KDOT. 0 0 Construction: Length: 0.00 MPO: Y Fund Cat: Major Projects & Emerging Needs State: 0 Local: 1.875 AC-State: 2,261 0 1.875 0 0 FFOS: Sec Cat: **Systems Operations** Awd Date: N/A Anticipated Fed Cat: S.T.P. Payments: 4.136 0 TIP #: Future Cost: Estimate Total: ITS operations, staffing and equipment for the KC Scout Intelligent Transportation Various County: Engineering: 0 0 0 System based at the Traffic Management Center (TMC) building in the urban Kansas Route: Various City District. \$1,935 million to be transferred to MoDOT's operations budget. \$1.875 R/W· 402306 Job No.: million from KDOT. Construction: Length: 0.00 MPO: Y 0 Local: 1,875 Fund Cat: Major Projects & Emerging Needs AC-State: 2,400 State: FFOS: 0 1,875 **Systems Operations** Awd Date: N/A Anticipated Fed Cat: S.T.P. Sec Cat: 4,275 Payments: 0 TIP#: Future Cost: Estimate Total Various Motorist Assist operations and staff in the urban Kansas City District, These funds will be County: Engineering: 0 0 0 transferred to the District Operations budget. Route: Various 4Q2307 Job No.: R/W: 0.00 Length: MPO: Y Construction: 0 Fund Cat: Major Projects & Emerging Needs Fed: State: 1.635 Local: FFOS: 0 0 0 **Systems Operations** Sec Cat: Awd Date: N/A Anticipated Fed Cat: State 0 1,635 Payments:

Future Cost:

District Kansas City Jun-25-2012 Section 4 - 4 **TMA Dollars in Thousands**

Estimate Total

1,635

^{*} Subject to the approval of the Transportation Improvement Plan by the governing Metropolitan Planning Organization.





P.O. Box 270 Jefferson City, MO 65102

Construction contingency applied to construction cost in the year the project is awarded. Three percent project growth factor compounded annually is applied to right-of-way and construction costs in program years 2, 3, 4, and 5. STATE FISCAL YEAR PROJECT BUDGETING No inflation is applied to the Funding From Other Sources (FFOS) or Payments. 7/2012- 7/2013- 7/2014- 7/2015- 7/2016-Engineering includes PE costs, CE costs and R/W incidentals. 6/2013 6/2014 6/2015 6/2016 6/2017 Prior Prog. County: Various Motorist Assist operations and staff in the urban Kansas City District. These funds will be Engineering: 0 Route: Various transferred to the District Operations budget. Job No.: 402350 R/W: Length: 0.00 MPO: Y Construction: 0 0 Fund Cat: Major Projects & Emerging Needs Fed: State: 1.840 Local: FFOS: 0 0 0 State **Systems Operations** Awd Date: N/A Anticipated Fed Cat: Payments: 0 1,840 TIP #: 1.840 Future Cost: Estimate Total: ITS operations, staffing and equipment for the KC Scout Intelligent Transportation Various County: 0 0 0 Engineering: System based at the Traffic Management Center in the urban Kansas City District. \$1.935 Route: Various million will be transferred to MoDOT's operations budget, \$1.875 million funded by R/W: Job No.: 402351 KDOT. Construction: 0 0.00 Length: MPO: Y Fund Cat: Major Projects & Emerging Needs AC-State: 2,400 State: 0 Local: 1.875 FFOS: 0 1,875 Sec Cat: **Systems Operations** N/A Anticipated Fed Cat: S.T.P. Awd Date: Payments: 0 4,275 4,275 TIP #: Future Cost: Estimate Total ITS operations, staffing and equipment for the KC Scout Intelligent Transportation Various County: 0 0 0 Engineering: System at the Traffic Management Center (TMC) in the urban Kansas City District. Various Route: \$1.935 million will be transferred to MoDOT's operation budget. \$1.875 million funded by R/W: 0 Job No.: 403000 KDOT. 0 Construction: 0 Length: 0.00 MPO: Y AC-State: 2,400 State: Fund Cat: Major Projects & Emerging Needs 0 Local: 1.875 0 1.875 0 0 FFOS: Sec Cat: **Systems Operations** Awd Date: N/A Anticipated Fed Cat: S.T.P. 4,275 Payments: 0 TIP #: Future Cost: Estimate Total: 4,275 Various Payback beginning in SFY 2008 for Safe and Sound bridges for urban Kansas City County: 0 0 Engineering: 0 0 Route: Various District. Formerly District 4 SAS payments. Funding for right of way in 2009 from 5B0800S Job No.: contractor. R/W: 61 0.00 Length: MPO: Y Construction: Fund Cat: Taking Care Of System Fed: State: 18,795 Local: Rehab And Reconst Awd Date: N/A Anticipated Fed Cat: State Sec Cat: FFOS: 61 0 0 0 0 50,001 -990107 TIP #: Future Cost: Estimate Total: 3,759 Payments: 7,706 3,759 3,759 3,759 75,000

^{*} Subject to the approval of the Transportation Improvement Plan by the governing Metropolitan Planning Organization.





P.O. Box 270 Jefferson City, MO 65102

Construction contingency applied to construction cost in the year the project is awarded. Three percent project growth factor compounded annually is applied to right-of-way and construction costs in program years 2, 3, 4, and 5.

No inflation is applied to the Funding From Other Sources (FFOS) or Payments.

Engineering includes PE costs, CE costs and R/W incidentals.

	STATE FISCAL YEAR PROJECT BUDGETING					
	Prior	7/2012-	7/2013-	7/2014-	7/2015-	7/2016-
	Prog.	6/2013	6/2014	6/2015	6/2016	6/2017
FFOS:	187	4,737	11,875	15,302	1,875	1,875
Total R/W:	61	0	0	0	0	0
Total Construction:	0	0	0	0	0	0
Paybacks:	7,992	20,717	21,120	23,276	9,874	9,669
Sub-Total:	8,053	20,717	21,120	23,276	9,874	9,669
Total Engineering:	79	23	128	14	0	0
Grand Total:	8,132	20,740	21,248	23,290	9,874	9,669
	_	2013	2014	2015	2016	2017
	State	15,586	11,870	19,015	5,599	5,394
	AC-State	2,571	6,261	2,400	2,400	2,400
	Local	2,015	1,875	1,875	1,875	1,875
Sui	b-total State	20,172	20,006	23,290	9,874	9,669
Federal						
Sub-t	otal Federal	568	1,242	0	0	0
G	rand Total	20,740	21,248	23,290	9,874	9,669

Project Count: 24

^{*} Subject to the approval of the Transportation Improvement Plan by the governing Metropolitan Planning Organization.

Jun-25-2012 Section 4 - 1 District Kansas City

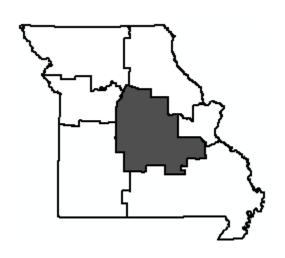


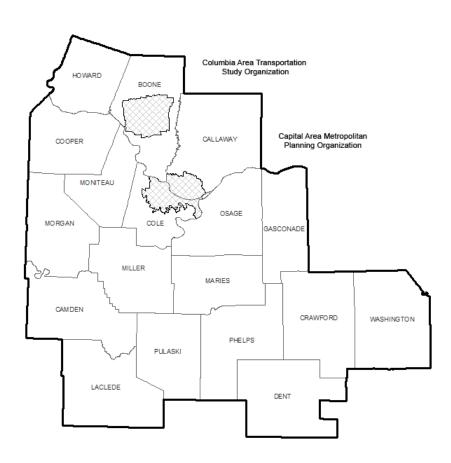
Transportation Planning

P.O. Box 270 Jefferson City, MO 65102

Construction contingency applied to construction cost in the year the project is awarded. Three percent inflation compounded annually is applied to right-of-way and construction costs in program years 2, 3, 4, and 5.		STA	ATE FISCAL YEAR PROJECT BUDGETING				
No inflation is applied to the Funding From Other Sources (FFOS) or Payments. Engineering includes PE costs, CE costs and R/W incidentals.			7/201			7/2015-	7/2016-
			rog. 6/201	13 6/2014	6/2015	6/2016	6/2017
	FFOS:	6,165	36,924	27,311	15,302	1,875	2,722
	Total R/W:	5,851	1,222	0	0	0	0
	Total Construction:	625	136,761	88,477	105,807	13,869	8,145
	Paybacks:	7,992	20,717	21,120	23,276	9,874	9,669
	Sub-Total:	14,468	158,700	109,597	129,083	23,743	17,814
	Total Engineering:	10,009	13,810	13,304	7,266	1,188	600
Project Count: 99	Grand Total:	24,477	172,510	122,901	136,349	24,931	18,414

 $^{{}^{\}star}\,Subject\ to\ the\ approval\ of\ the\ Transportation\ Improvement\ Plan\ by\ the\ governing\ Metropolitan\ Planning\ Organization.$





MoDOT's Central District



P.O. Box 270 Jefferson City, MO 65102

Construction contingency applied to construction cost in the year the project is awarded. Three percent project growth factor compounded annually is applied to right-of-way and construction costs in program years 2, 3, 4, and 5. STATE FISCAL YEAR PROJECT BUDGETING No inflation is applied to the Funding From Other Sources (FFOS) or Payments. 7/2012- 7/2013- 7/2014- 7/2015- 7/2016-Engineering includes PE costs, CE costs and R/W incidentals. 6/2013 6/2015 6/2016 6/2017 Prior Prog. 6/2014 County: **Boone** Pavement improvements from I-70 to Rte. 740 in Columbia. 10 2 72 Engineering: Route: MO 163 Job No.: 5S2230 R/W: Length: 2.21 MPO: Y Construction: 1,055 0 Fund Cat: Taking Care Of System AC-State: 904 State: 225 Local: FFOS: 0 0 0 Thin Lift Overlay N.H.S. Sec Cat: Awd Date: **2014** Anticipated Fed Cat: Payments: 0 2012-1 Estimate Total: 1.139 TIP #: Future Cost: **Boone** Pavement improvements from Rte. 740 to Rte. K. County: 22 58 0 0 Engineering: MO 163 Route: 5S3011 R/W: 0 0 Job No.: MPO: Y Length: 2.86 Construction: 941 0 Fund Cat: Taking Care Of System 818 State: 203 Local: FFOS: 0 Awd Date: S.T.P. Sec Cat: Thin Lift Overlay **2014** Anticipated Fed Cat: Payments: 0 TIP#: Future Cost: Estimate Total 1.021 County: Boone Pavement improvements on northbound lanes from 0.5 mile north of Rte. 124 to 10 0 0 207 0 Engineering: US 63 Route: Randolph County near Sturgeon. Job No.: 5P0964 R/W: MPO: N Length: 7.66 2,224 0 Construction: Fund Cat: Taking Care Of System AC-State: 1.944 State: 487 Local: 0 0 0 FFOS: Sec Cat: Rehab And Reconst Awd Date: Winter 13 Anticipated Fed Cat: N.H.S. Payments: 0 TIP#: 2,441 Future Cost: Estimate Total Boone Pavement improvements from Rte. 54 to near Rte. WW in Columbia. County: Engineering: 154 807 0 0 **US 63** Route: Job No.: 5P3008 R/W· Length: 26.80 MPO: Y Construction: 10,562 Fund Cat: Taking Care Of System AC-State: 9,218 State: 2,305 Local: FFOS: 0 0 Sec Cat: Thin Lift Overlay Awd Date: 2014 Anticipated Fed Cat: N.H.S. Payments: 0 TIP#: Future Cost: Estimate Total: 11,523 **Boone** Bridge improvements over West Blvd. in Columbia. Design/build project. Includes bridge County: 265 50 100 329 0 Engineering: Route: IS 70 L0845 over West Blvd. 512172 0 R/W: 0 Job No.: 0.07 MPO: Y Length: Construction: 4,359 Fund Cat: Statewide Interstate And Major Bridge Fed: **3.870** State: 968 Local: FFOS: 0 0 0 2015 Anticipated Fed Cat: Sec Cat: Rehab And Reconst Awd Date: Bridge Payments: TIP#: 2010-21 Future Cost: Estimate Total 5,103

^{*} Subject to the approval of the Transportation Improvement Plan by the governing Metropolitan Planning Organization.



P.O. Box 270 Jefferson City, MO 65102

Construction contingency applied to construction cost in the year the project is awarded. Three percent project growth factor compounded annually is applied to right-of-way and construction costs in program years 2, 3, 4, and 5. STATE FISCAL YEAR PROJECT BUDGETING No inflation is applied to the Funding From Other Sources (FFOS) or Payments. 7/2012- 7/2013- 7/2014- 7/2015- 7/2016-Engineering includes PE costs, CE costs and R/W incidentals. 6/2013 6/2014 6/2015 6/2016 6/2017 Prior Prog. County: **Boone** Pavement improvements on eastbound lanes from the Lake of the Woods interchange to Engineering: 71 2 201 0 Route: IS 70 the bridge over Cedar Creek. Job No.: 512176 R/W: Length: 5.72 MPO: Y Construction: 2,990 0 Fund Cat: Statewide Interstate And Major Bridge AC-State: 2.874 State: 319 Local: FFOS: 0 0 0 I/M Rehab And Reconst Awd Date: 2014 Anticipated Fed Cat: Payments: 0 TIP#: 2010-22 3,264 Future Cost: Estimate Total **Boone** Pavement and bridge improvements on the westbound lanes from St. Charles Road to County: 95 Engineering: 235 0 0 0 IS 70 Hominy Creek east of Columbia. Project involves bridge L0947. Route: 512192 R/W: 21 Job No.: 0 0.83 MPO: Y Length: Construction: 1,177 0 Fund Cat: Statewide Interstate And Major Bridge AC-State: 1,271 State: 141 Local: FFOS: Awd Date: Fall 12 Anticipated Fed Cat: I/M Sec Cat: Rehab And Reconst Payments: 0 TIP#: 2011-4 Future Cost: Estimate Total 1.528 County: Boone Pavement improvements from Creasy Springs Road to I-70 in Columbia. 10 0 69 0 Engineering: LP 70 Route: Job No.: 5S2231 R/W: 0 2.80 MPO: Y Length: 1,162 0 Construction: Fund Cat: Taking Care Of System AC-State: 988 State: **247** Local: 0 0 FFOS: 0 Sec Cat: Thin Lift Overlay Awd Date: 2014 Anticipated Fed Cat: S.T.P. Payments: 0 TIP#: 2012-3 Future Cost: Estimate Total: 1.245 Boone Construct additional lanes to reduce congestion and improve safety from Bernadette County: 440 0 Engineering: 679 0 0 MO 740 Drive to Rte. TT (Broadway) in Columbia. Relates to Job No. 5S0842B & 5S0842C. Cost Route: Job No.: 5S0842 Share project with the city of Columbia. R/W· 200 63 Length: 0.90 MPO: Y Construction: 4,760 Fund Cat: Major Projects & Emerging Needs AC-State: 4,402 State: 1,100 Local: FFOS: 200 4,823 0 0 0 Sec Cat: **System Expansion** Awd Date: Fall 12 Anticipated Fed Cat: N.H.S. Payments: 0 TIP#: 2011-5 Future Cost: Estimate Total: 6,142 County: **Boone** Construct additional lanes to reduce congestion and improve safety from I-70 Drive NE to Engineering: 125 293 0 0 0 Route: MO 740 Bernadette Drive. Includes the I-70 interchange ramps. Relates to Job No. 5S0842 & 5S0842B 28 5S0842C. Cost Share project with the city of Columbia. R/W: Job No.: Length: 1.30 MPO: Y Construction: 3,731 Fund Cat: Major Projects & Emerging Needs AC-State: **3.220** State: 804 Local: FFOS: 28 0 0 3,731 0 System Expansion N.H.S. Sec Cat: Awd Date: **Fall 12** Anticipated Fed Cat: 0 Payments: TIP#: 2011-6 Future Cost: Estimate Total 4.177

Jun-25-2012 Section 4 - 2 District Central Dollars in Thousands

^{*} Subject to the approval of the Transportation Improvement Plan by the governing Metropolitan Planning Organization.



P.O. Box 270 Jefferson City, MO 65102

Construction contingency applied to construction cost in the year the project is awarded. Three percent project growth factor compounded annually is applied to right-of-way and construction costs in program years 2, 3, 4, and 5. STATE FISCAL YEAR PROJECT BUDGETING No inflation is applied to the Funding From Other Sources (FFOS) or Payments. 7/2012- 7/2013- 7/2014- 7/2015- 7/2016-Engineering includes PE costs, CE costs and R/W incidentals. 6/2015 6/2016 6/2017 Prior Prog. 6/2013 6/2014 Construct additional lanes and acquire R/W to reduce congestion and improve safety Boone County: 10 528 0 Engineering: from I-70 Drive to Worley. Includes construction on Bernadette and Fairview on local Route: MO 740 system. Relates to Job No. 5S0842 & 5S0842B. \$1,000,000 from Cost Share for R/W along R/W: 1,000 5S0842C Job No.: Rte. 740. Construction: 4,673 0 0 Length: 0.29 MPO: Y Fund Cat: Major Projects & Emerging Needs AC-State: 4,160 State: 1,041 Local: FFOS: 1,000 4,673 0 0 0 Sec Cat: **System Expansion** Awd Date: Fall 12 Anticipated Fed Cat: S.T.P. Payments: 0 TIP#-2011-2 Future Cost: 6.211 Estimate Total: **Boone** Pavement improvements from Big Bear Blvd. to Bus. 70 in Columbia. County: 2 31 0 0 Engineering: MO 763 Route: 5S2232 R/W: Job No.: 0 0.97 MPO: Y Length: Construction: 441 0 Fund Cat: Taking Care Of System 380 State: 94 Local: FFOS: 0 Awd Date: S.T.P. Sec Cat: Thin Lift Overlay **2014** Anticipated Fed Cat: Payments: 0 TIP#: 2012-2 Future Cost: Estimate Total County: Boone Bridge improvements over Bus. 70, 0.3 mile south of I-70 in Columbia. Project involves 60 0 20 77 0 Engineering: RT B Route: bridge A0087. Job No.: 5S2186 R/W: 0 0.10 MPO: Y Length: 589 0 Construction: Fund Cat: Taking Care Of System Fed: 549 State: 137 Local: 0 0 FFOS: 0 Sec Cat: Rehab And Reconst Awd Date: 2014 Anticipated Fed Cat: **Bridge** Payments: 746 TIP#: 2011-9 Future Cost: Estimate Total Boone Bridge improvements from 0.1 mile north of Perche Creek to 0.5 mile north of the County: 35 Engineering: 30 50 168 0 RT E Columbia city limits. Project involves bridges A0557 over Perche Creek and A0558 over Route: Job No.: 5S2182 Rocky Fork Creek. R/W· 0 0 1.00 Length: MPO: Y Construction: 1,284 Fund Cat: Taking Care Of System Fed: 1,225 State: 307 Local: FFOS: 0 0 Sec Cat: Rehab And Reconst Awd Date: 2015 Anticipated Fed Cat: **Bridge** Payments: 0 TIP#: 2010-25 Future Cost: Estimate Total: 1,567 **Boone** Bridge improvements over Hinkson Creek 1.0 mile east of Hallsville. Project involves County: 10 15 20 43 0 Engineering: Route: RT OO bridge N0842. 5S2226 0 R/W: 0 Job No.: Length: 0.10 MPO: N Construction: 454 Fund Cat: Taking Care Of System 426 State: **106** Local: FFOS: 0 0 0 Rehab And Reconst Sec Cat: Awd Date: 2015 Anticipated Fed Cat: Bridge 0 Payments: TIP#: Future Cost: Estimate Total

Jun-25-2012 Section 4 - 3 District Central Dollars in Thousands

 $^{{}^*\} Subject\ to\ the\ approval\ of\ the\ Transportation\ Improvement\ Plan\ by\ the\ governing\ Metropolitan\ Planning\ Organization.$



P.O. Box 270 Jefferson City, MO 65102

Construction contingency applied to construction cost in the year the project is awarded. Three percent project growth factor compounded annually is applied to right-of-way and construction costs in program years 2, 3, 4, and 5. STATE FISCAL YEAR PROJECT BUDGETING No inflation is applied to the Funding From Other Sources (FFOS) or Payments. 7/2012- 7/2013- 7/2014- 7/2015- 7/2016-Engineering includes PE costs, CE costs and R/W incidentals. 6/2013 Prior Prog. 6/2014 6/2015 6/2016 6/2017 County: **Boone** Bridge improvements over Sugar Branch, 2.0 mile south of I-70. Project involves bridge 20 38 Engineering: Route: RT UU Job No.: 5S2227 R/W: Length: 0.10 MPO: Y Construction: 0 480 0 Fund Cat: Taking Care Of System 434 State: 109 Local: FFOS: 0 0 0 Rehab And Reconst Awd Date: 2015 Anticipated Fed Cat: Bridge Payments: 0 TIP #: 2012-9 551 Future Cost: Estimate Total **Boone** Bridge improvements over I-70 east of Columbia. Project involves bridge L0909. County: 35 47 0 0 0 Engineering: RTZRoute: 5S2194 R/W: Job No.: 0.10 MPO: Y Length: Construction: 670 0 Fund Cat: Taking Care Of System **574** State: 143 Local: FFOS: Awd Date: Winter 13 Anticipated Fed Cat: **Bridge** Sec Cat: Rehab And Reconst Payments: 0 TIP#: 2010-23 Future Cost: Estimate Total County: Callaway Pavement improvements on westbound lanes near Auxvasse from Audrain County line to 54 0 2 151 0 Engineering: **US 54** Route: crossover at Old Rte. 54. Job No.: 5P0958 R/W: 0 7.00 MPO: N Length: 2,241 0 Construction: Fund Cat: Taking Care Of System AC-State: 1,916 State: **478** Local: 0 0 FFOS: 0 Sec Cat: Rehab And Reconst Awd Date: Fall 13 Anticipated Fed Cat: N.H.S. Payments: TIP#: Future Cost: 2,448 Estimate Total Callaway County: Pavement improvements on eastbound lanes near Auxvasse from the crossover at Old 53 2 Engineering: 150 0 0 **US 54** Rte. 54 to the Audrain County line. Route: Job No.: 5P0959 R/W· Length: 7.02 MPO: N Construction: 2,224 Fund Cat: Taking Care Of System AC-State: 1,901 State: 475 Local: FFOS: 0 0 0 Sec Cat: Rehab And Reconst Awd Date: Fall 13 Anticipated Fed Cat: N.H.S. Payments: 0 TIP#: Future Cost: Estimate Total: County: Callaway Pavement improvements on the eastbound lanes near Kingdom City from Bus. 54 North 12 20 165 0 Engineering: Route: **US 54** junction to east of County Road 147. 5P3011 R/W: 0 0 Job No.: Length: 6.20 MPO: N Construction: 2,285 Fund Cat: Taking Care Of System AC-State: 1.986 State: **496** Local: FFOS: 0 0 0 Sec Cat: Thin Lift Overlay Awd Date: 2015 Anticipated Fed Cat: N.H.S. Payments: TIP#: Future Cost: Estimate Total 2,482

Jun-25-2012 Section 4 - 4 District Central Dollars in Thousands

^{*} Subject to the approval of the Transportation Improvement Plan by the governing Metropolitan Planning Organization.



TIP#:

County:

Job No.: Length:

Sec Cat:

TIP#:

Route:

Camden

US 54

2.48

5P2206

Fund Cat: Taking Care Of System

Rehab And Reconst

2013-2017 Highway and Bridge Construction Schedule

P.O. Box 270 Jefferson City, MO 65102

0

0

0

0

0

0

0

0

Construction contingency applied to construction cost in the year the project is awarded. Three percent project growth factor compounded annually is applied to right-of-way and construction costs in program years 2, 3, 4, and 5. STATE FISCAL YEAR PROJECT BUDGETING No inflation is applied to the Funding From Other Sources (FFOS) or Payments. 7/2012- 7/2013- 7/2014- 7/2015- 7/2016-Engineering includes PE costs, CE costs and R/W incidentals. 6/2013 6/2014 Prior Prog. 6/2015 6/2016 6/2017 County: Callaway Pavement improvements on the westbound lanes near Kingdom City from west of County Engineering: 20 152 Route: **US 54** Road 147 to north of Bus. 54. Job No.: 5P3012 R/W: Length: 6.12 MPO: N Construction: 0 2,075 0 AC-State: 1.804 Fund Cat: Taking Care Of System State: 450 Local: FFOS: 0 A 0 Thin Lift Overlay N.H.S. Awd Date: 2015 Anticipated Fed Cat: Payments: 0 TIP #: 2,254 Future Cost: Estimate Total Callaway Job Order Contracting for pavement repair from Rte. YY near Williamsburg to Rte. T at County: Engineering: 37 0 0 0 **IS 70** Foristell in St. Charles County. Route: 2I2165J R/W: Job No.: 42.44 MPO: N Length: Construction: 510 0 0 Fund Cat: Statewide Interstate And Major Bridge Fed: State: 547 Local: FFOS: **Spring 13** Anticipated Fed Cat: State Sec Cat: Preventive Maint Awd Date: Payments: 0 TIP#: Future Cost: Estimate Total County: Camden Capacity improvements from Lake Road 5-36 to Jet Ski Road, 0.3 mile north of the 99 91 0 1 0 Engineering: **MO 5** Hurricane Deck School, Cost share project with City of Sunrise Beach, Maximum Cost Route: Job No.: 5P2187 Share funds \$554,681. R/W: 162 1.00 MPO: N Length: 1,363 0 Construction: Fund Cat: Major Projects & Emerging Needs AC-State: 852 State: **50** Local: **715** 0 0 FFOS: 1,270 Sec Cat: **System Expansion** Awd Date: Summer 13 Anticipated Fed Cat: N.H.S. Payments: 0 TIP#: Future Cost: 1,716 Estimate Total Camden Pavement improvements from Rte. 135 in Laurie to the Niangua Bridge near Camdenton County: 23 0 Engineering: 258 0 0 **MO 5** over Lake of the Ozarks. Route: Job No.: 5P2210 R/W· Length: 12.92 MPO: N Construction: 2,816 Fund Cat: Taking Care Of System AC-State: 2,459 State: 615 Local: FFOS: 0 0 Sec Cat: Rehab And Reconst Awd Date: Fall 12 Anticipated Fed Cat: N.H.S.

Future Cost:

Fall 12 Anticipated Fed Cat:

Future Cost:

west of Camdenton.

Awd Date:

MPO: N

Pavement improvements from 0.1 mile west of Old Rte. 5 to the Niangua Bridge 2.5 miles

AC-State:

943

N.H.S.

Jun-25-2012 Section 4 - 5 District Central Dollars in Thousands

Estimate Total

State:

Estimate Total:

235

Local:

Payments:

Engineering:

Construction:

R/W:

FFOS:

Payments:

27

97

1,081

3.09

1.205

 $^{{}^*\} Subject\ to\ the\ approval\ of\ the\ Transportation\ Improvement\ Plan\ by\ the\ governing\ Metropolitan\ Planning\ Organization.$



P.O. Box 270 Jefferson City, MO 65102

Construction contingency applied to construction cost in the year the project is awarded. Three percent project growth factor compounded annually is applied to right-of-way and construction costs in program years 2, 3, 4, and 5. STATE FISCAL YEAR PROJECT BUDGETING No inflation is applied to the Funding From Other Sources (FFOS) or Payments. 7/2012- 7/2013- 7/2014- 7/2015- 7/2016-Engineering includes PE costs, CE costs and R/W incidentals. 6/2013 6/2015 6/2016 6/2017 Prior Prog. 6/2014 County: Camden Pavement improvement from Benton County to Route 5 near Sunrise Beach, Part of Engineering: 10 137 0 Route: **MO** 7 combination letting involving projects 5P2211 in Southwest District and 5P2211B. Job No.: 5P2211B R/W: Length: 14.95 MPO: N Construction: 2,044 0 Fund Cat: Taking Care Of System AC-State: 1.753 State: 438 Local: FFOS: 0 0 0 Thin Lift Overlay N.H.S. Awd Date: 2014 Anticipated Fed Cat: Payments: 0 TIP #: 2,191 Future Cost: Estimate Total Camden Bridge improvements over Boer Creek, 3.5 miles west of Richland. Project involves County: 5 25 39 0 Engineering: RT A Route: bridge A2096. 5S2200 R/W: Job No.: 0 0 0.10 MPO: N Length: Construction: 0 319 0 Fund Cat: Taking Care Of System 310 State: 78 Local: FFOS: Awd Date: 2015 Anticipated Fed Cat: Sec Cat: Rehab And Reconst Bridge Payments: TIP#: Future Cost: Estimate Total 388 County: Cole Pavement improvements from near Missouri Boulevard to Rte. 54 in Jefferson City. 0 16 105 0 Engineering: MO 179 Route: Job No.: 5P2237D R/W: 0 3.50 MPO: Y Length: 1,384 0 Construction: Fund Cat: Taking Care Of System AC-State: 1,204 State: **301** Local: 0 0 FFOS: 0 Sec Cat: Thin Lift Overlay Awd Date: 2014 Anticipated Fed Cat: S.T.P. Payments: 1.505 TIP#: Future Cost: Estimate Total: Cole Interchange at Lafayette Street and capacity improvements from Monroe Street to Clark County: 2 Engineering: 1,224 170 1,001 0 **US 50** Avenue in Jefferson City. \$999,829 from FY2010 Appropriations Bill Earmark Demo Route: Job No.: 5P0820D ID#MO237. R/W· 1.826 Length: 0.87 MPO: Y Construction: 16,115 Fund Cat: Major Projects & Emerging Needs AC-State: 15,292 State: 3,822 Local: FFOS: 1,000 0 Sec Cat: **Systems Operations** Awd Date: 2015 Anticipated Fed Cat: Earmark Payments: 0 0 TIP#: 2011-07 Future Cost: Estimate Total: 20,338 Cole Pavement improvements on the westbound lanes from Bus. 50 west in Jefferson City to County: 32 43 0 0 0 Engineering: Route: US 50 0.6 mile west of Rte. D in St. Martins. 5P0965 R/W: 0 Job No.: Length: 4.91 MPO: Y Construction: 481 Fund Cat: Taking Care Of System AC-State: 420 State: 104 Local: FFOS: 0 0 0 0 Rehab And Reconst N.H.S. Sec Cat: Awd Date: **Fall 12** Anticipated Fed Cat: 0 Payments: TIP#: 2010-11 Future Cost: Estimate Total

Jun-25-2012 Section 4 - 6 District Central Dollars in Thousands

 $^{{}^*\} Subject\ to\ the\ approval\ of\ the\ Transportation\ Improvement\ Plan\ by\ the\ governing\ Metropolitan\ Planning\ Organization.$



P.O. Box 270 Jefferson City, MO 65102

Construction contingency applied to construction cost in the year the project is awarded. Three percent project growth factor compounded annually is applied to right-of-way and construction costs in program years 2, 3, 4, and 5. STATE FISCAL YEAR PROJECT BUDGETING No inflation is applied to the Funding From Other Sources (FFOS) or Payments. 7/2012- 7/2013- 7/2014- 7/2015- 7/2016-Engineering includes PE costs, CE costs and R/W incidentals. 6/2013 6/2015 6/2016 6/2017 Prior Prog. 6/2014 County: Cole Pavement improvements on the eastbound lanes from 0.6 mile west of Rte. D in St. 70 68 0 0 Engineering: Route: **US 50** Martins to Truman Boulevard in Jefferson City. Job No.: 5P0966 R/W: Length: 4.83 MPO: Y Construction: 752 0 Fund Cat: Taking Care Of System AC-State: 656 State: 164 Local: FFOS: 0 0 0 Rehab And Reconst Fall 12 Anticipated Fed Cat: N.H.S. Awd Date: Payments: 0 TIP #: 2010-12 Estimate Total Future Cost: Cole Pavement improvements eastbound from east of Truman Boulevard to west of Liberty County: Engineering: 3 47 139 0 **US 50** Road in Jefferson City, two disconnected sections, and westbound from Moreau River to Route: 5P3007 R/W: Job No.: west of Eastland Drive. 0 0 0 Length: 5.84 MPO: Y Construction: 0 2,229 Fund Cat: Taking Care Of System AC-State: 1,934 State: 484 Local: FFOS: Sec Cat: Thin Lift Overlay Awd Date: N.H.S. 2015 Anticipated Fed Cat: Payments: 0 TIP#: Future Cost: Estimate Total 2,418 County: Cole Pavement improvements from west of Dix Road to east of Clark Avenue in Jefferson City. 80 2 27 0 Engineering: **US 50** Route: Job No.: 5P3014 R/W: 0 0 3.79 MPO: Y Length: 1,289 0 0 Construction: State: 1.398 Local: Fund Cat: Taking Care Of System Fed: 0 0 FFOS: 0 Sec Cat: Preventive Maint Awd Date: 2015 Anticipated Fed Cat: State Payments: 1.398 TIP#: Future Cost: Estimate Total Cole Pavement improvements from Stoneridge Parkway to near Rte. 50 in Jefferson City. County: 2 Engineering: 15 108 0 **BU 50** Route: Job No.: 5S3005 R/W· 0 Length: 2.44 MPO: Y Construction: 1,482 Fund Cat: Taking Care Of System AC-State: 1,287 State: **320** Local: FFOS: 0 0 Sec Cat: Thin Lift Overlay Awd Date: 2015 Anticipated Fed Cat: S.T.P. 1,607 Payments: 0 TIP#: Future Cost: Estimate Total: County: Cole Pavement improvements on the westbound lanes from 0.4 mile west of Rte. 17 near 30 173 0 0 Engineering: Route: **US 54** Eugene to the bridge over Old Tuscumbia Road near Eldon. 5P2237C 0 R/W: 0 Job No.: Length: 11.16 MPO: N Construction: 2.323 Fund Cat: Taking Care Of System AC-State: **2.020** State: **506** Local: FFOS: 0 0 0 Sec Cat: Thin Lift Overlay 2014 Anticipated Fed Cat: Awd Date: N.H.S. 0 Payments: TIP#: Future Cost: Estimate Total 2.526

^{*} Subject to the approval of the Transportation Improvement Plan by the governing Metropolitan Planning Organization.



P.O. Box 270 Jefferson City, MO 65102

Construction contingency applied to construction cost in the year the project is awarded. Three percent project growth factor compounded annually is applied to right-of-way and construction costs in program years 2, 3, 4, and 5. STATE FISCAL YEAR PROJECT BUDGETING No inflation is applied to the Funding From Other Sources (FFOS) or Payments. 7/2012- 7/2013- 7/2014- 7/2015- 7/2016-Engineering includes PE costs, CE costs and R/W incidentals. 6/2013 Prior Prog. 6/2014 6/2015 6/2016 6/2017 County: Cole Safety improvements at various median crossovers from Rte. 17 near Eugene to Buffalo Engineering: 10 139 0 Route: **US 54** Road near Jefferson City. Funded by Open Container Program Funds - \$1,000,000. Job No.: 9P2263B R/W: Length: 11.90 MPO: N Construction: 1,000 0 0 Fed: 1,025 State: 114 Local: Fund Cat: Safety FFOS: 1,000 0 0 0 Sec Cat: Safety Awd Date: Summer 12 Anticipated Fed Cat: Payments: 0 TIP #: Future Cost: Estimate Total 1.149 Cole Bridge improvements over the Osage River north of St. Thomas. Project involves bridge County: 185 340 0 0 0 Engineering: RT B Route: 5S0902 R/W: Job No.: Length: 0.21 MPO: N Construction: 2,848 0 Fund Cat: Statewide Interstate And Major Bridge Fed: **2,550** State: **638** Local: FFOS: Winter 13 Anticipated Fed Cat: Sec Cat: Preventive Maint Awd Date: **Bridge** Payments: 0 TIP#: Future Cost: Estimate Total 3.373 County: Cole Bridge improvements over the Moreau River, 2.5 miles south of Rte. C south of Lohman. 52 74 0 5 0 Engineering: RT D Route: Project involves bridge P0969. Job No.: 5S2199 R/W: 0 0.10 MPO: N Length: 1,037 0 Construction: Fund Cat: Taking Care Of System Fed: 893 State: 223 Local: 0 0 FFOS: 0 Sec Cat: Rehab And Reconst Awd Date: 2014 Anticipated Fed Cat: **Bridge** Payments: TIP#: Estimate Total 1,168 Future Cost: Cole Bridge improvements at Dix Road and Clark Avenue Bridges over Rte. 50 in Jefferson County: 2 46 142 Engineering: 0 CST DIX RD Route: City. Job No.: 5P3015 R/W· 0 Length: 0.17 MPO: Y Construction: 1.380 Fund Cat: Taking Care Of System Fed: 1,257 State: 313 Local: FFOS: 0 0 Sec Cat: Rehab And Reconst Awd Date: 2015 Anticipated Fed Cat: **Bridge** Payments: 0 TIP#: 1,570 Future Cost: Estimate Total: County: Cole Pavement improvements from Route B in Wardsville to Route 50 near Taos. 28 0 0 0 Engineering: Route: RT M 5L1701C R/W: 0 Job No.: Length: 8.12 MPO: Y Construction: 380 Fund Cat: Taking Care Of System AC-State: 327 State: 81 Local: FFOS: 0 0 0 Sec Cat: Low Type Resurfacing Awd Date: Winter 13 Anticipated Fed Cat: S.T.P. 0 Payments: TIP#: Future Cost: Estimate Total

Jun-25-2012 Section 4 - 8 District Central Dollars in Thousands

^{*} Subject to the approval of the Transportation Improvement Plan by the governing Metropolitan Planning Organization.



P.O. Box 270 Jefferson City, MO 65102

Construction contingency applied to construction cost in the year the project is awarded. Three percent project growth factor compounded annually is applied to right-of-way and construction costs in program years 2, 3, 4, and 5. STATE FISCAL YEAR PROJECT BUDGETING No inflation is applied to the Funding From Other Sources (FFOS) or Payments. 7/2012- 7/2013- 7/2014- 7/2015- 7/2016-Engineering includes PE costs, CE costs and R/W incidentals. 6/2013 6/2015 6/2016 6/2017 **Prior Prog** 6/2014 County: Cooper Bridge improvements over the Lamine River, 1.5 miles north of I-70 near Boonville. 152 200 427 0 Engineering: Route: MO 41 Project involves bridge K0236. Job No.: 5S2197 R/W: Length: 0.14 MPO: N Construction: 3,681 0 Fund Cat: Taking Care Of System Fed: **3.447** State: **861** Local: FFOS: 0 0 0 Awd Date: Summer 13 Anticipated Fed Cat: Rehab And Reconst Payments: 0 TIP #: 4,460 Future Cost: Estimate Total Cooper Job Order Contracting for pavement repair from Rte. F near Oak Grove in Jackson County: Engineering: 19 0 0 0 IS 70 County to Rte. K in Cooper County near Blackwater. Route: 2I2165H R/W: Job No.: 61.76 MPO: N Length: 250 Construction: 0 0 Fund Cat: Statewide Interstate And Major Bridge Fed: State: 269 Local: FFOS: **Spring 13** Anticipated Fed Cat: State Sec Cat: Preventive Maint Awd Date: Payments: 0 TIP#: Future Cost: Estimate Total County: Cooper Job Order Contracting for pavement repair from Rte. K near Balckwater to Rte. YY near 0 0 Engineering: 19 0 IS 70 Williamsburg in Callaway County. Route: Job No.: 2I2165I R/W: 71.39 MPO: Y Length: 250 0 0 Construction: Fund Cat: Statewide Interstate And Major Bridge Fed: State: 269 Local: 0 0 0 FFOS: 0 Sec Cat: Preventive Maint Awd Date: Spring 13 Anticipated Fed Cat: State Payments: 0 269 TIP#: Future Cost: Estimate Total Cooper Pavement improvements on eastbound lanes from 1.2 miles east of the Lamine River to County: 126 0 Engineering: 323 0 0 IS 70 0.4 mile west of Rte. 87 near Boonville. Route: Job No.: **5I2169** R/W· Length: 12.00 MPO: N Construction: 4,697 Fund Cat: Statewide Interstate And Major Bridge AC-State: 4,518 State: 502 Local: FFOS: 0 0 0 Sec Cat: Rehab And Reconst Awd Date: Fall 12 Anticipated Fed Cat: I/M Payments: 0 TIP#: Future Cost: Estimate Total: 5,146 Pavement improvements in the EB and WB lanes east of Boonville from Rte. 87 to Boone County: Cooper 10 29 113 0 Engineering: IS 70 Route: County. 513005 0 R/W: 0 Job No.: Length: 6.68 MPO: N Construction: 1,730 Fund Cat: Statewide Interstate And Major Bridge AC-State: 1.694 State: 188 Local: FFOS: 0 0 0 Sec Cat: Preventive Maint I/M Awd Date: 2015 Anticipated Fed Cat: Payments: TIP#: Future Cost: Estimate Total 1.882

Jun-25-2012 Section 4 - 9 District Central Dollars in Thousands

^{*} Subject to the approval of the Transportation Improvement Plan by the governing Metropolitan Planning Organization.



P.O. Box 270 Jefferson City, MO 65102

Construction contingency applied to construction cost in the year the project is awarded. Three percent project growth factor compounded annually is applied to right-of-way and construction costs in program years 2, 3, 4, and 5. STATE FISCAL YEAR PROJECT BUDGETING No inflation is applied to the Funding From Other Sources (FFOS) or Payments. 7/2012- 7/2013- 7/2014- 7/2015- 7/2016-Engineering includes PE costs, CE costs and R/W incidentals. 6/2013 6/2015 6/2016 6/2017 Prior Prog. 6/2014 County: Cooper Repair damaged bridge over Chouteau Creek 0.91 mile east of Route M. Project involves Engineering: 18 23 0 RT OO Route: bridge G0365. Job No.: 5S3010 R/W: Length: 0.10 MPO: N Construction: 251 0 0 Fund Cat: Taking Care Of System 220 State: 54 Local: FFOS: 0 0 0 Awd Date: Summer 12 Anticipated Fed Cat: Rehab And Reconst Payments: 0 TIP #: Estimate Total 292 Future Cost: Crawford Pavement and shoulder improvements from Cherryville to Salem. County: 208 0 0 0 Engineering: MO 19 Route: 5L1301 R/W: Job No.: 22.00 MPO: N Length: 2,973 Construction: 0 Fund Cat: Taking Care Of System AC-State: 2.544 State: **637** Local: FFOS: Awd Date: S.T.P. Sec Cat: Low Type Resurfacing Fall 12 Anticipated Fed Cat: Payments: 0 TIP#: Future Cost: Estimate Total 3,181 County: Crawford Pavement improvements on eastbound lanes from Rte. J in Bourbon to Franklin County 0 2 85 0 Engineering: IS 44 Route: line in Sullivan. Job No.: 912229 R/W: 0 5.17 MPO: N Length: 1,246 0 Construction: Fund Cat: Statewide Interstate And Major Bridge AC-State: 1,200 State: **133** Local: 0 0 FFOS: 0 Sec Cat: Preventive Maint Awd Date: 2014 Anticipated Fed Cat: I/M Payments: 0 1.339 TIP#: Future Cost: Estimate Total: Dent County: Pavement improvements from east of Salem to Rte. 72. 0 Engineering: 55 0 0 MO 32 Route: Job No.: 5L1300B R/W· Length: 11.29 MPO: N Construction: 582 Fund Cat: Taking Care Of System Fed: 573 State: 64 Local: FFOS: 0 0 Sec Cat: Low Type Resurfacing Awd Date: Fall 12 Anticipated Fed Cat: Safety Payments: 0 TIP#: Future Cost: Estimate Total: County: Dent Shoulder improvements from east of Salem to Rte. 72. Funded by Open Container 74 0 0 0 Engineering: Route: MO 32 Program Funds. 5P3013 R/W: Job No.: 11.30 Length: MPO: N Construction: 854 Fund Cat: Safety 835 State: 93 Local: FFOS: 0 0 854 0 Sec Cat: Safety Awd Date: Fall 12 Anticipated Fed Cat: Safety 0 0 Payments: TIP#: Future Cost: Estimate Total 928

Jun-25-2012 Section 4 - 10 District Central Dollars in Thousands

^{*} Subject to the approval of the Transportation Improvement Plan by the governing Metropolitan Planning Organization.



RT A

0.11

2S2206

Laclede

MO 32

8P2162

Fund Cat: Taking Care Of System

Rehab And Reconst

0.20

Fund Cat: Taking Care Of System

Rehab And Reconst

MPO: N

MPO: N

Route: Job No.:

Length:

Sec Cat:

TIP#:

County:

Job No.:

Length:

Sec Cat:

TIP#:

Route:

2013-2017 Highway and Bridge Construction Schedule

P.O. Box 270 Jefferson City, MO 65102

59

253

10

515

2,556

40

0

0

0

0

0

0

57

0

0

0

0

609

0

0

0

Engineering:

Construction:

R/W·

FFOS:

R/W:

FFOS:

Payments:

Payments:

Engineering:

Construction:

Three percent project growth factor compounded annually is applied to right-of-way and construction costs in program years 2, 3, 4, and 5. STATE FISCAL YEAR PROJECT BUDGETING No inflation is applied to the Funding From Other Sources (FFOS) or Payments. 7/2012- 7/2013- 7/2014- 7/2015- 7/2016-Engineering includes PE costs, CE costs and R/W incidentals. 6/2013 Prior Prog. 6/2014 6/2015 6/2016 6/2017 County: Dent Pavement improvements from County Road 209 to Rte. 32 near Salem. 15 2 91 0 Engineering: Route: **MO 72** Job No.: **9S2242** R/W: Length: 8.99 MPO: N Construction: 1,531 0 Fund Cat: Taking Care Of System AC-State: 1.300 State: **324** Local: FFOS: 0 0 0 Thin Lift Overlay S.T.P. Awd Date: **2014** Anticipated Fed Cat: Payments: 0 TIP #: Estimate Total 1.639 Future Cost: Gasconade Bridge improvements near Herman over Little Berger Creek and over Fork Creek, 1.3 County: Engineering: 148 2 87 0 0 RT H miles north of Rte. Z and 1.5 miles south of Rte. Z. Project involves bridges N0680 and Route: 5S2203 N0681. R/W: Job No.: 0 0.10 MPO: N Length: Construction: 1,270 0 Fund Cat: Taking Care Of System Fed: 1.088 State: 271 Local: FFOS: 0 Awd Date: 2014 Anticipated Fed Cat: Sec Cat: Rehab And Reconst Bridge Payments: 0 TIP#: Future Cost: Estimate Total 1.507 County: Howard Pavement and shoulder improvements near city of Howard from Randolph County to 0 0 141 0 Engineering: MO₃ Route: Rte. 240. Job No.: 5L1300D R/W: 8.18 MPO: N Length: 1,293 0 Construction: Fund Cat: Taking Care Of System AC-State: 1.147 State: 287 Local: 0 0 0 FFOS: Sec Cat: Low Type Resurfacing Awd Date: Winter 13 Anticipated Fed Cat: S.T.P. Payments: TIP#: Future Cost: 1,434 Estimate Total Howard Bridge improvements over Moniteau Creek 0.1 mile north of Rte. CC near Fayette. County:

Awd Date: Winter 13 Anticipated Fed Cat:

Future Cost:

2015 Anticipated Fed Cat:

Future Cost:

S0327. To be let in combination with project 8P2163.

Project involves bridge X0469.

Awd Date:

Jun-25-2012 Section 4 - 11 **District Central Dollars in Thousands**

Estimate Total

Fed:

Bridge improvements over the Gasconade River near Lebanon. Project involves bridge

573

Fed: **2.457**

Bridge

State:

State:

Estimate Total:

143 Local:

614 Local:

3.325

^{*} Subject to the approval of the Transportation Improvement Plan by the governing Metropolitan Planning Organization.



Job No.:

Length:

Sec Cat:

TIP#:

County:

Job No.: Length:

Sec Cat:

TIP#:

Route:

8P2278

39.36

Laclede

MO 5

0.06

8P2285

Fund Cat: Taking Care Of System

Rehab And Reconst

Fund Cat: Taking Care Of System

Thin Lift Overlay

MPO: N

MPO: N

2013-2017 Highway and Bridge Construction Schedule

P.O. Box 270 Jefferson City, MO 65102

Three percent project growth factor compounded annually is applied to right-of-way and construction costs in program years 2, 3, 4, and 5. STATE FISCAL YEAR PROJECT BUDGETING No inflation is applied to the Funding From Other Sources (FFOS) or Payments. 7/2012- 7/2013- 7/2014- 7/2015- 7/2016-Engineering includes PE costs, CE costs and R/W incidentals. **Prior Prog** 6/2013 6/2014 6/2015 6/2016 6/2017 County: Laclede Bridge improvements over Osage Branch near Lebanon. Project involves bridge S0326. 164 352 0 Engineering: Route: MO 32 To be let in combination with project 8P2162. Job No.: 8P2163 R/W: Length: 0.20 MPO: N Construction: 1,749 0 0 Fund Cat: Taking Care Of System Fed: 1.681 State: 420 Local: FFOS: 0 0 0 Rehab And Reconst Awd Date: Winter 13 Anticipated Fed Cat: Payments: 0 TIP #: Future Cost: 2,266 Estimate Total Laclede Pavement improvements from Rte. Y north 0.4 mile in Conway. County: 3 0 0 0 Engineering: OR 44 Route: 8L1300N R/W: Job No.: 0.39 Length: MPO: N Construction: 34 0 0 Fund Cat: Taking Care Of System Fed: State: 37 Local: FFOS: Awd Date: Winter 13 Anticipated Fed Cat: Sec Cat: Thin Lift Overlay State Payments: 0 TIP#: Future Cost: Estimate Total Laclede County: Pavement improvements from south of Rte. 64 to 0.6 mile south of I-44 in Lebanon. 108 0 16 0 Engineering: **MO 5** Route: Job No.: 5P2237B R/W: 0 2.26 MPO: N Length: 1,420 0 Construction: State: Fund Cat: Taking Care Of System AC-State: 1,236 308 Local: 0 0 FFOS: 0 Sec Cat: Thin Lift Overlay Awd Date: 2014 Anticipated Fed Cat: N.H.S. Payments: 0 TIP#: 1.544 Future Cost: Estimate Total Laclede Pavement improvements from Rte. C to 6 miles south of Lebanon to Rte. 60 near County: 35 0 Engineering: 193 0 0 **MO 5** Mansfield. Route:

R/W·

FFOS:

R/W:

FFOS:

Payments:

Payments:

Engineering:

Construction:

2,321

631

61

3,137

0

0

0

0

0

0

0

0

0

0

Construction:

Future Cost:

Awd Date: Winter 13 Anticipated Fed Cat:

Spring 13 Anticipated Fed Cat:

Future Cost:

bridges J0881 and K0180.

Awd Date:

Jun-25-2012 Section 4 - 12 District Central Dollars in Thousands

Estimate Total

State:

Bridge

503

Estimate Total:

Local:

765 Local:

2,549

3.893

AC-State: 2,011 State:

Fed: **3.064**

Bridge improvements over the Osage Fork and overflow in Evergreen. Project involves

S.T.P.

 $^{{}^*\} Subject\ to\ the\ approval\ of\ the\ Transportation\ Improvement\ Plan\ by\ the\ governing\ Metropolitan\ Planning\ Organization.$



P.O. Box 270 Jefferson City, MO 65102

Construction contingency applied to construction cost in the year the project is awarded. Three percent project growth factor compounded annually is applied to right-of-way and construction costs in program years 2, 3, 4, and 5. STATE FISCAL YEAR PROJECT BUDGETING No inflation is applied to the Funding From Other Sources (FFOS) or Payments. 7/2012- 7/2013- 7/2014- 7/2015- 7/2016-Engineering includes PE costs, CE costs and R/W incidentals. 6/2013 Prior Prog. 6/2014 6/2015 6/2016 6/2017 County: Laclede Bridge improvements over the Osage Fork east of Lebanon. Project involves bridge 12 88 Engineering: Route: RT AC Job No.: 8S2406 R/W: Length: 0.07 MPO: N Construction: 695 0 Fund Cat: Taking Care Of System 636 State: 159 Local: FFOS: 0 0 0 Rehab And Reconst Awd Date: **2014** Anticipated Fed Cat: Bridge Payments: 0 TIP #: 795 Future Cost: Estimate Total: Laclede Bridge improvements over I-44 near Sleeper. Project involves bridge A2741. County: 114 0 0 0 Engineering: RT F Route: 8S2403 R/W: Job No.: 0.24 MPO: N Length: Construction: 515 0 0 Fund Cat: Taking Care Of System State: 125 Local: FFOS: Awd Date: Spring 13 Anticipated Fed Cat: Sec Cat: Rehab And Reconst **Bridge** Payments: 0 TIP#: Future Cost: Estimate Total County: Laclede Bridge improvements over I-44 at Rtes. N/T interchange east of Lebanon. Project involves 0 0 91 0 Engineering: RT N Route: bridge A2743. Job No.: 8S2404 R/W: 0.04 MPO: N Length: 624 0 Construction: Fund Cat: Taking Care Of System Fed: 572 State: 143 Local: 0 0 0 FFOS: 0 Sec Cat: Rehab And Reconst Awd Date: Spring 13 Anticipated Fed Cat: **Bridge** Payments: 0 TIP#: Future Cost: Estimate Total Maries Bridge improvements over Peavine Creek 5.5 miles southeast of Belle. Project involves County: 23 2 Engineering: 31 0 0 RT C bridge P0163. Route: Job No.: 5S2225 R/W· 0 Length: 0.10 MPO: N Construction: 437 93 Local: Fund Cat: Taking Care Of System Fed: 377 State: FFOS: 0 0 Sec Cat: Rehab And Reconst Awd Date: 2014 Anticipated Fed Cat: Bridge Payments: 0 TIP#: Estimate Total: Future Cost: County: Miller Pavement and shoulder improvements from Iberia to Wavnesville. 167 0 0 0 Engineering: Route: MO 17 5L1701E R/W: Job No.: Length: 21.33 MPO: N Construction: 2,948 Fund Cat: Taking Care Of System AC-State: 2.491 State: **624** Local: FFOS: 0 0 0 Sec Cat: Low Type Resurfacing Awd Date: Winter 13 Anticipated Fed Cat: S.T.P. 0 Payments: TIP#: Future Cost: Estimate Total 3,115

Jun-25-2012 Section 4 - 13 District Central Dollars in Thousands

 $^{{}^*\} Subject\ to\ the\ approval\ of\ the\ Transportation\ Improvement\ Plan\ by\ the\ governing\ Metropolitan\ Planning\ Organization.$



P.O. Box 270 Jefferson City, MO 65102

Construction contingency applied to construction cost in the year the project is awarded. Three percent project growth factor compounded annually is applied to right-of-way and construction costs in program years 2, 3, 4, and 5. STATE FISCAL YEAR PROJECT BUDGETING No inflation is applied to the Funding From Other Sources (FFOS) or Payments. 7/2012- 7/2013- 7/2014- 7/2015- 7/2016-Engineering includes PE costs, CE costs and R/W incidentals. 6/2013 Prior Prog. 6/2014 6/2015 6/2016 6/2017 County: Miller Shoulder improvements from Osage Beach to Iberia. \$1,000,000 transfer from Central Engineering: 275 0 Route: MO 42 District operating budget. Job No.: 5L1300F R/W: Length: 20.70 MPO: N Construction: 1,827 0 0 Fund Cat: Taking Care Of System AC-State: 1.682 State: 420 Local: FFOS: 1,000 0 0 0 S.T.P. Low Type Resurfacing Awd Date: Summer 12 Anticipated Fed Cat: Payments: 0 TIP #: Future Cost: Estimate Total 2,102 Miller Bridge improvements on the westbound lanes over Osage River near city of Lake Ozark, 2 County: 44 Engineering: 126 0 0 0 **US 54** miles west of Bus. 54. Project involves bridge A1479. Route: 5P2196 R/W: Job No.: 0.22 MPO: N Length: Construction: 1.144 0 Fund Cat: Taking Care Of System Fed: 1,016 State: 254 Local: FFOS: Awd Date: Winter 13 Anticipated Fed Cat: Sec Cat: Rehab And Reconst **Bridge** Payments: 0 TIP#: Future Cost: Estimate Total 1.314 County: Moniteau Pavement improvements from the east city limit of Tipton to 4.2 miles west of Rte. 87 near 43 122 0 2 0 Engineering: **US 50** Route: California. Job No.: 5P2229 R/W: 0 7.80 MPO: N Length: 1,800 0 Construction: Fund Cat: Taking Care Of System AC-State: 1.540 State: **384** Local: 0 0 FFOS: 0 Sec Cat: Thin Lift Overlay Awd Date: Fall 13 Anticipated Fed Cat: N.H.S. Payments: 0 TIP#: Future Cost: Estimate Total 1.967 Pavement improvements from the Rte. 52 west junction in Versailles to 0.2 mile south of Morgan County: 25 0 Engineering: 116 0 0 MO 5 Rte. TT north junction. Route: Job No.: 5P2160 R/W· Length: 7.97 MPO: N Construction: 1,263 Fund Cat: Taking Care Of System AC-State: 1,103 State: 276 Local: FFOS: 0 0 Sec Cat: Rehab And Reconst Awd Date: Fall 12 Anticipated Fed Cat: N.H.S. Payments: 0 TIP#: Future Cost: Estimate Total: 1,404 County: Morgan Pavement improvements from 0.2 mile south of Rte. TT north Junction to Rte. 135 in 26 304 0 0 0 Engineering: MO 5 Route: Laurie. 5P2209 R/W: Job No.: Length: 11.16 MPO: N Construction: 3,322 Fund Cat: Taking Care Of System AC-State: 2.901 State: **725** Local: FFOS: 0 0 0 Fall 12 Anticipated Fed Cat: S.T.P. Sec Cat: Rehab And Reconst Awd Date: 0 Payments: TIP#: Future Cost: Estimate Total 3,652

Jun-25-2012 Section 4 - 14 District Central Dollars in Thousands

^{*} Subject to the approval of the Transportation Improvement Plan by the governing Metropolitan Planning Organization.



P.O. Box 270 Jefferson City, MO 65102

Construction contingency applied to construction cost in the year the project is awarded. Three percent project growth factor compounded annually is applied to right-of-way and construction costs in program years 2, 3, 4, and 5. STATE FISCAL YEAR PROJECT BUDGETING No inflation is applied to the Funding From Other Sources (FFOS) or Payments. 7/2012- 7/2013- 7/2014- 7/2015- 7/2016-Engineering includes PE costs, CE costs and R/W incidentals. Prior Prog. 6/2013 6/2014 6/2015 6/2016 6/2017 County: Morgan Bridge improvements over the Lamine River and Union Pacific railroad, 4.2 miles west of 60 140 0 Engineering: Route: US 50 Syracuse. Project involves bridges A1193 and A1297. Job No.: 5P2198 R/W: Length: 0.30 MPO: N Construction: 2,328 0 0 Fund Cat: Taking Care Of System Fed: 1.974 State: 494 Local: FFOS: 0 0 0 Rehab And Reconst Awd Date: Winter 13 Anticipated Fed Cat: Payments: 0 TIP #: 2,528 Future Cost: Estimate Total Morgan Shoulder improvements from Rte. Y to Bus. 54 in city of Lakeview in Miller County. County: 63 0 0 0 Engineering: RT W Route: 5L1300E Job No.: R/W: 7.28 Length: MPO: N Construction: 573 0 Fund Cat: Taking Care Of System AC-State: State: 127 Local: FFOS: S.T.P. Sec Cat: Low Type Resurfacing Awd Date: Summer 12 Anticipated Fed Cat: Payments: 0 TIP#: Future Cost: Estimate Total County: Osage Roadway improvements from 0.5 mile south of Rte. B to 0.9 mile south of Rte. B near 40 0 0 56 0 Engineering: MO 133 Route: Meta. To be let in combination with 5P2167B. Job No.: 5P2167 R/W: 23 0 0.38 MPO: N Length: 842 0 0 Construction: Fund Cat: Taking Care Of System AC-State: 719 State: 179 Local: 0 0 0 FFOS: 0 Sec Cat: Rehab And Reconst Awd Date: Summer 12 Anticipated Fed Cat: S.T.P. Payments: 0 TIP#: 961 Future Cost: Estimate Total Osage Roadway improvements from Rte. B to Rte. 52. To be let in combination with 5P2167. County: 9 0 Engineering: 0 0 MO 133 Route: Job No.: 5P2167B R/W· Length: 2.24 MPO: N Construction: 128 Fund Cat: Taking Care Of System AC-State: 109 State: 28 Local: FFOS: 0 0 Sec Cat: Rehab And Reconst Awd Date: Summer 12 Anticipated Fed Cat: S.T.P. Payments: 0 TIP#: Future Cost: Estimate Total: County: Osage Grading, bridges, paving and right of way acquisition for four-lane roadway from Rte. 63 2,319 2,083 0 0 0 Engineering: **US 50** junction to County Road 604 west of Linn. Amendment 3 new major project. Route: 5P0951B 4,850 Job No.: R/W: MPO: N 6.63 Length: Construction: 31,732 AC-State: 27.053 State: 6.736 Local: Fund Cat: Amendment 3 FFOS: 0 0 26 0 Awd Date: Summer 12 Anticipated Fed Cat: N.H.S. | Federal Oversight Sec Cat: System Expansion 0 Payments: TIP#: Future Cost: Estimate Total: 40.984

 $^{{}^*\} Subject\ to\ the\ approval\ of\ the\ Transportation\ Improvement\ Plan\ by\ the\ governing\ Metropolitan\ Planning\ Organization.$



P.O. Box 270 Jefferson City, MO 65102

Construction contingency applied to construction cost in the year the project is awarded. Three percent project growth factor compounded annually is applied to right-of-way and construction costs in program years 2, 3, 4, and 5. STATE FISCAL YEAR PROJECT BUDGETING No inflation is applied to the Funding From Other Sources (FFOS) or Payments. 7/2012- 7/2013- 7/2014- 7/2015- 7/2016-Engineering includes PE costs, CE costs and R/W incidentals. 6/2013 Prior Prog. 6/2014 6/2015 6/2016 6/2017 County: Osage Pavement improvements from east of the Maries River to County Road 604 west of Linn. Engineering: 10 77 Route: US 50 Project to be completed for relinquishment of existing route to Osage County. Job No.: 5P2214 R/W: Length: 6.04 MPO: N Construction: 0 1,085 0 Fund Cat: Taking Care Of System AC-State: 942 State: 235 Local: FFOS: 0 0 0 N.H.S. Low Type Resurfacing Awd Date: 2015 Anticipated Fed Cat: Payments: 0 TIP #: Future Cost: Estimate Total 1.182 Osage Pavement improvements in Linn from 0.2 mile east of Rte. 100 to 0.3 mile east of Rte. 89. County: 2 2 37 0 Engineering: **US 50** Route: 5P3005 R/W: Job No.: 0 0 Length: 1.95 MPO: N Construction: 0 696 Fund Cat: Taking Care Of System 591 State: 146 Local: FFOS: Awd Date: 2015 Anticipated Fed Cat: N.H.S. Sec Cat: Thin Lift Overlay Payments: 0 TIP#: Future Cost: Estimate Total County: Osage Pavement improvements near Rich Fountain from Rte. 63 to Rte. 89. 0 0 23 0 Engineering: RT E Route: Job No.: 5L1701D R/W: 6.24 MPO: N Length: 312 0 Construction: Fund Cat: Taking Care Of System AC-State: 269 State: 66 Local: 0 0 0 FFOS: 0 Sec Cat: Low Type Resurfacing Awd Date: Winter 13 Anticipated Fed Cat: S.T.P. Payments: 0 TIP#: Future Cost: Estimate Total Osage Bridge improvements over Third Creek 4.0 miles north of Belle. Project involves bridge County: 2 Engineering: 5 36 0 RT Y R0259. Route: Job No.: 583001 R/W· 0 0 Length: 0.14 MPO: N Construction: 312 70 Local: Fund Cat: Taking Care Of System Fed: 285 State: FFOS: 0 0 Sec Cat: Rehab And Reconst Awd Date: 2015 Anticipated Fed Cat: Bridge Payments: 0 TIP#: Future Cost: Estimate Total: **Phelps** County: Job Order Contracting for payement repair from Rte, 63 in Phelps County to Rte, 30 in 16 0 0 0 Engineering: IS 44 Route: Franklin County. 2I2165R R/W: 0 Job No.: 52.18 MPO: N Length: Construction: 204 Fund Cat: Statewide Interstate And Major Bridge State: **220** Local: FFOS: 0 0 0 0 **Spring 13** Anticipated Fed Cat: Sec Cat: Preventive Maint Awd Date: State 0 Payments: TIP#: Future Cost: Estimate Total 220

Jun-25-2012 Section 4 - 16 District Central Dollars in Thousands

^{*} Subject to the approval of the Transportation Improvement Plan by the governing Metropolitan Planning Organization.



P.O. Box 270 Jefferson City, MO 65102

Construction contingency applied to construction cost in the year the project is awarded. Three percent project growth factor compounded annually is applied to right-of-way and construction costs in program years 2, 3, 4, and 5. STATE FISCAL YEAR PROJECT BUDGETING No inflation is applied to the Funding From Other Sources (FFOS) or Payments. 7/2012- 7/2013- 7/2014- 7/2015- 7/2016-Engineering includes PE costs, CE costs and R/W incidentals. Prior Prog. 6/2013 6/2014 6/2015 6/2016 6/2017 County: Phelps Pavement improvements near Rolla from Rte. 63 South to County Road 5220. 50 162 0 Engineering: Route: MO 72 Job No.: 9P2208 R/W: Length: 7.45 MPO: N Construction: 2,348 0 0 Fund Cat: Taking Care Of System AC-State: **2.008** State: 502 Local: FFOS: 0 0 0 Thin Lift Overlay Awd Date: Winter 13 Anticipated Fed Cat: S.T.P. Payments: 0 TIP #: 2,560 Future Cost: Estimate Total **Phelps** Pavement improvements near St. James from 0.2 mile west of Asher Creek to 1.0 mile east County: 5 30 0 0 Engineering: **MO8** of Meramec River in Crawford County. Route: 9P2205D Job No.: R/W: 0 MPO: N Length: 2.04 Construction: 416 Fund Cat: Taking Care Of System 361 State: 90 Local: FFOS: 0 Sec Cat: Thin Lift Overlay Awd Date: 2014 Anticipated Fed Cat: N.H.S. Payments: 0 TIP#: Future Cost: Estimate Total 451 County: **Phelps** Bridge improvements over the Dry Fork Creek near St. James. Project involves bridge 40 0 11 113 0 Engineering: MO8 L0188. Route: Job No.: 9P2221 R/W: 0 0.07 MPO: N Length: 872 0 Construction: Fund Cat: Taking Care Of System Fed: 797 State: 199 Local: 0 0 FFOS: 0 Sec Cat: Rehab And Reconst Awd Date: 2014 Anticipated Fed Cat: **Bridge** Payments: 0 TIP#: 1.036 Future Cost: Estimate Total **Phelps** Bridge improvements over the Gasconade River near Jerome. Project involves bridge County: 30 0 Engineering: 58 0 0 RT D Route: A5215. Job No.: 9S2219 R/W· Length: 0.10 MPO: N Construction: 522 Fund Cat: Taking Care Of System Fed: 465 State: 115 Local: FFOS: 0 0 0 Sec Cat: Rehab And Reconst Awd Date: Winter 13 Anticipated Fed Cat: **Bridge** Payments: 0 TIP#: Future Cost: Estimate Total: County: **Phelps** Bridge improvements over the BNSF Railroad near Jerome. Project involves bridge 55 20 106 0 0 Engineering: Route: RT D X0637. **9S2220** R/W: 0 0 Job No.: 0.03 Length: MPO: N Construction: 631 Fund Cat: Taking Care Of System 606 State: 151 Local: FFOS: 0 0 0 2014 Anticipated Fed Cat: Sec Cat: Rehab And Reconst Awd Date: Bridge 0 Payments: TIP#: Future Cost: Estimate Total 812

 $^{{}^*\} Subject\ to\ the\ approval\ of\ the\ Transportation\ Improvement\ Plan\ by\ the\ governing\ Metropolitan\ Planning\ Organization.$



P.O. Box 270 Jefferson City, MO 65102

Construction contingency applied to construction cost in the year the project is awarded. Three percent project growth factor compounded annually is applied to right-of-way and construction costs in program years 2, 3, 4, and 5. STATE FISCAL YEAR PROJECT BUDGETING No inflation is applied to the Funding From Other Sources (FFOS) or Payments. 7/2012- 7/2013- 7/2014- 7/2015- 7/2016-Engineering includes PE costs, CE costs and R/W incidentals. 6/2013 6/2015 6/2016 6/2017 Prior Prog. 6/2014 County: Pulaski Intersection improvements at Rte. 7 North in Richland. 10 2 9 Engineering: Route: MO 133 Job No.: **9S2247** R/W: Length: 0.20 MPO: N Construction: 107 0 Fund Cat: Taking Care Of System AC-State: 96 State: 22 Local: FFOS: 0 0 0 S.T.P. **Routine Maintenance** Awd Date: **2014** Anticipated Fed Cat: Payments: 0 Estimate Total 128 TIP #: Future Cost: Pulaski Job Order Contracting for pavement repair from Laclede County to Rte. 63 in Phelps County: 16 0 0 0 Engineering: **IS 44** Route: County. 2I2165Q R/W: Job No.: 40.93 MPO: N Length: Construction: 204 0 0 Fund Cat: Statewide Interstate And Major Bridge Fed: State: 220 Local: FFOS: **Spring 13** Anticipated Fed Cat: State Sec Cat: Preventive Maint Awd Date: Payments: 0 TIP#: Future Cost: Estimate Total 220 County: Pulaski Intersection improvements at Rte. 28 near St. Robert. 0 20 50 0 Engineering: IS 44 Route: Job No.: 912246 R/W: 0 0.33 MPO: N Length: 727 0 Construction: Fund Cat: Taking Care Of System AC-State: 638 State: 159 Local: 0 0 FFOS: 0 Sec Cat: **Systems Operations** Awd Date: 2014 Anticipated Fed Cat: S.T.P. Payments: 0 797 TIP#: Future Cost: Estimate Total Pulaski County: Pavement and shoulder improvements from Richland to I-44. 63 0 Engineering: 0 0 **MO** 7 Route: Job No.: 5L1701B R/W· Length: 7.78 MPO: N Construction: 1,071 Fund Cat: Taking Care Of System AC-State: 907 State: 227 Local: FFOS: 0 0 0 Sec Cat: Low Type Resurfacing Awd Date: Winter 13 Anticipated Fed Cat: S.T.P. Payments: 0 TIP#: Future Cost: Estimate Total: 1.134 Pulaski Pavement improvements near St. Robert from the end of state maintenance to I-44. County: 85 41 0 Engineering: Route: RT Y 9S0588 0 R/W: 0 Job No.: Length: 6.70 MPO: N Construction: 769 AC-State: Fund Cat: Taking Care Of System 652 State: 163 Local: FFOS: 0 0 0 S.T.P. Sec Cat: Low Type Resurfacing Awd Date: 2015 Anticipated Fed Cat: 0 Payments: TIP#: Future Cost: Estimate Total 900

Jun-25-2012 Section 4 - 18 District Central Dollars in Thousands

 $^{{}^*\} Subject\ to\ the\ approval\ of\ the\ Transportation\ Improvement\ Plan\ by\ the\ governing\ Metropolitan\ Planning\ Organization.$



P.O. Box 270 Jefferson City, MO 65102

Construction contingency applied to construction cost in the year the project is awarded. Three percent project growth factor compounded annually is applied to right-of-way and construction costs in program years 2, 3, 4, and 5. STATE FISCAL YEAR PROJECT BUDGETING No inflation is applied to the Funding From Other Sources (FFOS) or Payments. 7/2012- 7/2013- 7/2014- 7/2015- 7/2016-Engineering includes PE costs, CE costs and R/W incidentals. 6/2013 Prior Prog. 6/2014 6/2015 6/2016 6/2017 County: Various Pavement improvements on various minor routes in the Central District. 47 Engineering: Route: Various Job No.: 5L1400 R/W: Length: 0.00 MPO: N Construction: 5,464 0 Fund Cat: Taking Care Of System AC-State: **4.376** State: **1.094** Local: FFOS: 0 0 0 S.T.P. Low Type Resurfacing Awd Date: **2014** Anticipated Fed Cat: Payments: 0 Estimate Total: 5.51 TIP #: Future Cost: Various Pavement improvements on various minor routes in the Central District. County: 43 5 1 376 0 Engineering: Various Route: 5L1500 R/W: 0 0 Job No.: 0.00 MPO: N Length: Construction: 0 5,797 0 Fund Cat: Taking Care Of System AC-State: 4,944 State: 1,235 Local: FFOS: Awd Date: 2015 Anticipated Fed Cat: S.T.P. Sec Cat: Low Type Resurfacing Payments: 0 TIP#: Future Cost: Estimate Total 6.222 County: Various Pavement improvements on various minor routes in the Central District. 42 344 1 1 Engineering: Various Route: Job No.: 5L1600 R/W: 0 0 0.00MPO: N Length: 8,195 0 Construction: Fund Cat: Taking Care Of System AC-State: **6,834** State: 1,708 Local: 0 0 FFOS: 0 Sec Cat: Low Type Resurfacing Awd Date: 2016 Anticipated Fed Cat: S.T.P. 0 Payments: 8,584 TIP#: Future Cost: Estimate Total: Various County: Pavement improvements on various minor routes in the Central District. 2 516 Engineering: 1 1 50 Various Route: Job No.: 5L1700 R/W· 0 Length: 0.00 MPO: N Construction: 8,441 Fund Cat: Taking Care Of System AC-State: 7,210 State: 1,801 Local: FFOS: 0 0 0 Sec Cat: Low Type Resurfacing Awd Date: 2017 Anticipated Fed Cat: S.T.P. Payments: 0 TIP#: 9.011 Future Cost: Estimate Total: County: Various Safety improvements at various locations in the Central District. 203 1 207 0 0 Engineering: Route: Various 5P2235 R/W: 0 Job No.: 0.00 Length: MPO: N Construction: 3.090 Fund Cat: Safety Fed: **2.968** State: **330** Local: FFOS: 0 0 0 Sec Cat: Safety Awd Date: **2014** Anticipated Fed Cat: Safety 0 Payments: TIP#: Future Cost: Estimate Total 3,501

Jun-25-2012 Section 4 - 19 District Central Dollars in Thousands

 $^{{}^*\} Subject\ to\ the\ approval\ of\ the\ Transportation\ Improvement\ Plan\ by\ the\ governing\ Metropolitan\ Planning\ Organization.$



TIP#:

2013-2017 Highway and Bridge Construction Schedule

P.O. Box 270 Jefferson City, MO 65102

0

Construction contingency applied to construction cost in the year the project is awarded. Three percent project growth factor compounded annually is applied to right-of-way and construction costs in program years 2, 3, 4, and 5. STATE FISCAL YEAR PROJECT BUDGETING No inflation is applied to the Funding From Other Sources (FFOS) or Payments. 7/2012- 7/2013- 7/2014- 7/2015- 7/2016-Engineering includes PE costs, CE costs and R/W incidentals. 6/2013 Prior Prog. 6/2014 6/2015 6/2016 6/2017 County: Various Preventive maintenance on various bridges in the Central District. 58 142 0 Engineering: Route: Various Job No.: 5P2236 R/W: Length: 0.00 MPO: N Construction: 2,060 0 Fund Cat: Taking Care Of System AC-State: **1.766** State: 441 Local: FFOS: 0 0 0 Preventive Maint S.T.P. Awd Date: **2014** Anticipated Fed Cat: Payments: 0 TIP #: 2,265 Future Cost: Estimate Total Various Job Order Contracting for guard cable and guardrail repair in the northern portion of County: 10 36 0 0 Engineering: Various Route: the Central District. 5P3002 R/W: Job No.: 0 0 0.00 MPO: N Length: Construction: 0 525 0 Fund Cat: Taking Care Of System Fed: State: 571 Local: FFOS: 0 **Routine Maintenance** State Sec Cat: Awd Date: Summer 13 Anticipated Fed Cat: Payments: 0 TIP#: Future Cost: Estimate Total County: Various Job Order Contracting for guard cable and guardrail repair in the northern portion of 36 2 1 0 Engineering: Various Route: the Central District. Job No.: 5P3003 R/W: 0 0 0.00MPO: N Length: 541 0 0 Construction: Fund Cat: Taking Care Of System Fed: State: **580** Local: 0 0 0 FFOS: Sec Cat: **Routine Maintenance** Awd Date: 2015 Anticipated Fed Cat: State Payments: 0 580 TIP#: Future Cost: Estimate Total Various Job Order Contracting for guard cable and guardrail repair in the southern portion of County: 2 Engineering: 1 36 0 Various the Central District. Route: Job No.: 5P3004 R/W· 0 0 Length: 0.00 MPO: N Construction: 541 Fund Cat: Taking Care Of System Fed: State: 580 Local: FFOS: 0 0 Sec Cat: **Routine Maintenance** Awd Date: 2015 Anticipated Fed Cat: State Payments: 0 TIP#: 580 Future Cost: Estimate Total: County: Various Pavement improvements on various major routes in the Central District. 10 40 50 0 Engineering: Route: Various 5P3010 R/W: 0 0 Job No.: Length: 0.00 MPO: N Construction: 10,609 Fund Cat: Taking Care Of System AC-State: **8.567** State: 2,142 Local: FFOS: 0 0 0 Thin Lift Overlay Sec Cat: Awd Date: 2015 Anticipated Fed Cat: S.T.P.

Future Cost:

Jun-25-2012 Section 4 - 20 District Central Dollars in Thousands

Estimate Total

Payments:

10,709

 $^{{}^*\} Subject\ to\ the\ approval\ of\ the\ Transportation\ Improvement\ Plan\ by\ the\ governing\ Metropolitan\ Planning\ Organization.$



P.O. Box 270 Jefferson City, MO 65102

Construction contingency applied to construction cost in the year the project is awarded. Three percent project growth factor compounded annually is applied to right-of-way and construction costs in program years 2, 3, 4, and 5. STATE FISCAL YEAR PROJECT BUDGETING No inflation is applied to the Funding From Other Sources (FFOS) or Payments. 7/2012- 7/2013- 7/2014- 7/2015- 7/2016-Engineering includes PE costs, CE costs and R/W incidentals. 6/2013 Prior Prog. 6/2014 6/2015 6/2016 6/2017 County: Various Pavement improvements on various minor routes in the Central District. 2 5 Engineering: Route: Various Job No.: 5S3006 R/W: Length: 0.00 MPO: N Construction: 5,150 0 Fund Cat: Taking Care Of System AC-State: **4.126** State: **1.031** Local: FFOS: 0 0 0 S.T.P. Low Type Resurfacing Awd Date: **2014** Anticipated Fed Cat: Payments: 0 Estimate Total: 5.157 TIP #: Future Cost: Various Pavement improvements on various minor routes in the Central District. County: 2 1 5 0 Engineering: Various Route: 5S3007 R/W: Job No.: 0 0.00 MPO: N Length: Construction: 0 5,305 0 Fund Cat: Taking Care Of System AC-State: 4,251 State: 1,062 Local: FFOS: Awd Date: 2015 Anticipated Fed Cat: S.T.P. Sec Cat: Low Type Resurfacing Payments: TIP#: Future Cost: Estimate Total 5,313 County: Various ADA facilities improvements at various locations in the Central District. 40 20 40 0 Engineering: Route: Various Job No.: 5S3008 R/W: 0 0 0.00MPO: N Length: 1,591 0 0 Construction: Fund Cat: Major Projects & Emerging Needs AC-State: 1,353 State: **338** Local: 0 FFOS: 0 0 Sec Cat: Regional Awd Date: 2015 Anticipated Fed Cat: S.T.P. Payments: 0 TIP#: 1.691 Future Cost: Estimate Total Various County: Preventive maintenance improvements on various minor routes in the Central District. 2 Engineering: 1 1 0 Various Route: Job No.: 5S3009 R/W· 0 Length: 0.00 MPO: N Construction: 2,652 530 Local: Fund Cat: Taking Care Of System AC-State: 2,126 State: FFOS: 0 0 Sec Cat: **Preventive Maint** Awd Date: 2015 Anticipated Fed Cat: S.T.P. Payments: 0 TIP#: Future Cost: Estimate Total: 2,656 County: Various Job Order Contracting for guard cable and guardrail repair in the southern portion of 45 0 0 0 Engineering: Route: Various the Central District. 9P2238 0 R/W: Job No.: 0.00 Length: MPO: N Construction: 510 Fund Cat: Taking Care Of System State: 555 Local: FFOS: 0 0 0 0 Awd Date: Summer 12 Sec Cat: **Routine Maintenance** Anticipated Fed Cat: State 0 Payments: TIP#: Future Cost: Estimate Total

 $^{{}^*\} Subject\ to\ the\ approval\ of\ the\ Transportation\ Improvement\ Plan\ by\ the\ governing\ Metropolitan\ Planning\ Organization.$





P.O. Box 270 Jefferson City, MO 65102

Construction contingency applied to construction cost in the year the project is awarded. Three percent project growth factor compounded annually is applied to right-of-way and construction costs in program years 2, 3, 4, and 5. STATE FISCAL YEAR PROJECT BUDGETING No inflation is applied to the Funding From Other Sources (FFOS) or Payments. 7/2012- 7/2013- 7/2014- 7/2015- 7/2016-Engineering includes PE costs, CE costs and R/W incidentals. 6/2013 6/2015 6/2016 6/2017 Prior Prog. 6/2014 County: Various Job Order Contracting for guard cable and guardrail repair in the southern portion of Engineering: 2 45 0 Route: Various the Central District. 9P2239 Job No.: R/W: Length: 0.00MPO: N Construction: 525 0 Fund Cat: Taking Care Of System Fed: State: 572 Local: FFOS: 0 0 0 0 **Routine Maintenance** 2014 Anticipated Fed Cat: State Awd Date: Payments: 0 0 TIP #: Estimate Total 572 Future Cost: Various Improve guardrail on divided highway medians at various bridge locations within the County: Engineering: 27 47 0 0 Various Central District. Funded by Open Container program. Route: 9P2264B R/W: 0 Job No.: 0 0.00 MPO: N Length: Construction: 0 697 0 Fund Cat: Safety Fed: 693 State: 78 Local: FFOS: 677 Awd Date: 2014 Anticipated Fed Cat: Safety Sec Cat: Safety Payments: 0 TIP #: Future Cost: Estimate Total 771 County: Various Signing and striping improvements at various intersections in the Central District. 12 0 0 15 Engineering: Various Funded by Open Container program. Route: 9P2264O Job No.: R/W: 0 0.00MPO: N Length: 170 0 Construction: 20 Local: Fund Cat: Safety Fed: 177 State: 0 165 0 0 FFOS: Sec Cat: Safety Awd Date: 2014 Anticipated Fed Cat: Safety Payments: 0 0 197 TIP#: Future Cost: Estimate Total

^{*} Subject to the approval of the Transportation Improvement Plan by the governing Metropolitan Planning Organization. **Section 4 - 22 District Central**





P.O. Box 270 Jefferson City, MO 65102

STATE FISCAL VEAR PROJECT RUDGETING

Construction contingency applied to construction cost in the year the project is awarded. Three percent project growth factor compounded annually is applied to right-of-way and construction costs in program years 2, 3, 4, and 5.

No inflation is applied to the Funding From Other Sources (FFOS) or Payments. Engineering includes PE costs, CE costs and R/W incidentals.

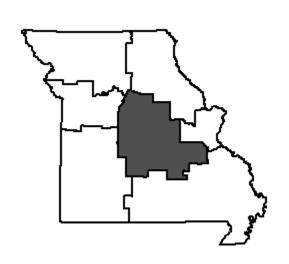
	STATE FISCAL YEAR PROJECT BUDGETING					
	Prior	7/2012-	7/2013-	7/2014-	7/2015-	7/2016-
	Prog.	6/2013	6/2014	6/2015	6/2016	6/2017
FFOS:	1,228	16,107	2,112	1,000	0	0
Total R/W:	6,124	124	1,988	0	0	0
Total Construction:	0	100,467	62,870	65,988	8,195	8,441
Paybacks:	0	0	0	0	0	0
Sub-Total:	6,124	100,591	64,858	65,988	8,195	8,441
Total Engineering:	7,310	10,328	4,775	3,311	394	516
Grand Total:	13,434	110,919	69,633	69,299	8,589	8,957
	_	2013	2014	2015	2016	2017
	State	22,933	13,696	15,690	1,718	1,791
	AC-State	70,097	43,003	45,570	6,871	7,166
	Local	26	715	0	0	0
Su	b-total State	93,056	57,414	61,260	8,589	8,957
Federal						
Sub-t	total Federal	17,863	12,219	8,039	0	0
G	Frand Total	110,919	69,633	69,299	8,589	8,957

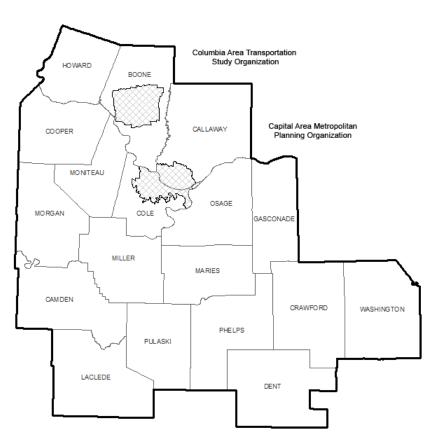
Project Count: 108

 ${}^*\ Subject\ to\ the\ approval\ of\ the\ Transportation\ Improvement\ Plan\ by\ the\ governing\ Metropolitan\ Planning\ Organization.$

Jun-25-2012 Section 4 - 1 District Central Dollars in Thousands

PAYMENT PROJECTS





MoDOT's Central District



P.O. Box 270 Jefferson City, MO 65102

Construction contingency applied to construction cost in the year the project is awarded. Three percent project growth factor compounded annually is applied to right-of-way and construction costs in program years 2, 3, 4, and 5. STATE FISCAL YEAR PROJECT BUDGETING No inflation is applied to the Funding From Other Sources (FFOS) or Payments. 7/2012- 7/2013- 7/2014- 7/2015- 7/2016-Engineering includes PE costs, CE costs and R/W incidentals. 6/2013 Prior Prog. 6/2014 6/2015 6/2016 6/2017 County: Callaway Payback from the Cost Share Program to the city of Fulton in SFY 2013 for the 0 Engineering: Route: RT C acceleration of project 5S0927. Job No.: 5S0927Z R/W: Length: 0.00 MPO: N Construction: 0 0 981 Local: Fund Cat: Taking Care Of System Fed: State: FFOS: 981 0 0 0 State Rehab And Reconst Awd Date: N/A Anticipated Fed Cat: Payments: 981 0 981 TIP #: Future Cost: Estimate Total County: Various Payback beginning in SFY 2008 for Safe and Sound bridges in the Central District. 0 0 0 0 Engineering: Various Funding for right of way in 2009 from contractor. Formerly District 5 SAS payments. Route: Job No.: 5B0800T Partially funded by Kansas City Rural and Southwest Rural districts. R/W: 107 0.00MPO: Y Length: Construction: 0 0 Fund Cat: Taking Care Of System Fed: State: 22,840 Local: State Sec Cat: Rehab And Reconst Awd Date: N/A Anticipated Fed Cat: FFOS: 107 50,001 -TIP #: Future Cost: Estimate Total: 32,409 Payments: 9,462 4,568 4,568 4,568 4,568 4,568 75,000 Various Payment beginning in SFY 2011 for 3M tape installation warranty. Central District County: 0 0 0 0 Engineering: share. Funding by operations funds. Route: Various Job No.: 5P0145 R/W: Length: 0.00MPO: N 0 0 Construction: Fund Cat: Taking Care Of System Fed: State: 19 Local: 188 19 0 0 0 FFOS: Sec Cat: **Systems Operations** Awd Date: N/A Anticipated Fed Cat: State 188 19 Payments: 0 0 207 TIP#: Future Cost: Estimate Total Various County: On-call work zone enforcement at various locations in the Central District. 0 Engineering: 1 0 0 Various Route: Job No.: 5P3001 R/W· Length: 0.00 MPO: N Construction: 21 Local: Fund Cat: Safety Fed: State: FFOS: 0 0 0 Sec Cat: Safety Awd Date: N/A Anticipated Fed Cat: State Payments: 20 0 TIP#: Future Cost: Estimate Total: County: Various Payment beginning in SFY 2011 for 3M tape installation warranty. Central District 0 0 0 0 Engineering: Route: Various share. Funding from operations funds. 9P0145 R/W: Job No.: Length: 0.00 MPO: N Construction: Fund Cat: Taking Care Of System Fed: State: 10 Local: FFOS: 90 10 0 0 0 Sec Cat: **Systems Operations** Awd Date: N/A Anticipated Fed Cat: State 90 10 0 Payments: TIP#: Future Cost: Estimate Total 100

 $^{{}^*\} Subject\ to\ the\ approval\ of\ the\ Transportation\ Improvement\ Plan\ by\ the\ governing\ Metropolitan\ Planning\ Organization.$





P.O. Box 270 Jefferson City, MO 65102

Construction contingency applied to construction cost in the year the project is awarded. Three percent project growth factor compounded annually is applied to right-of-way and construction costs in program years 2, 3, 4, and 5.

No inflation is applied to the Funding From Other Sources (FFOS) or Payments.

Engineering includes PE costs, CE costs and R/W incidentals.

	STATE FISCAL YEAR PROJECT BUDGETING					
	Prior Prog.	7/2012- 6/2013	7/2013- 6/2014	7/2014- 6/2015	7/2015- 6/2016	7/2016- 6/2017
FFOS:	385	1,010	0	0	0	0
Total R/W:	107	0	0	0	0	0
Total Construction:	0	0	0	0	0	0
Paybacks:	9,740	5,598	4,568	4,568	4,568	4,568
Sub-Total:	9,847	5,598	4,568	4,568	4,568	4,568
Total Engineering:	0	1	0	0	0	0
Grand Total:	9,847	5,599	4,568	4,568	4,568	4,568
	_	2013	2014	2015	2016	2017
	State	5,599	4,568	4,568	4,568	4,568
	AC-State	0	0	0	0	0
	Local	0	0	0	0	0
Su	b-total State	5,599	4,568	4,568	4,568	4,568
Federal	[
Sub-t	total Federal	0	0	0	0	0
	Grand Total	5,599	4,568	4,568	4,568	4,568

Project Count: 5

Dollars in Thousands

^{*} Subject to the approval of the Transportation Improvement Plan by the governing Metropolitan Planning Organization.

Jun-25-2012 Section 4 - 1 District Central



Transportation Planning

P.O. Box 270 Jefferson City, MO 65102

Construction contingency applied to construction cost in the year the project is awarded. Three percent inflation compounded annually is applied to right-of-way and construction costs in program years 2, 3, 4, and 5. No inflation is applied to the Funding From Other Sources (FFOS) or Payments. Engineering includes PE costs, CE costs and R/W incidentals.

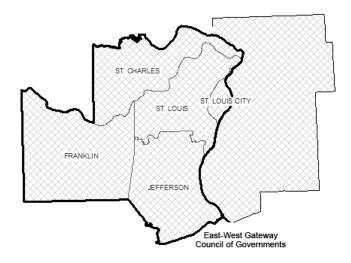
	STATE FISCAL YEAR PROJECT BUDGETING					
	Prior	7/2012-	7/2013-	7/2014-	7/2015-	7/2016-
	Prog.	6/2013	6/2014	6/2015	6/2016	6/2017
FFOS:	1,613	17,117	2,112	1,000	0	0
Total R/W:	6,231	124	1,988	0	0	0
Total Construction:	0	100,467	62,870	65,988	8,195	8,441
Paybacks:	9,740	5,598	4,568	4,568	4,568	4,568
Sub-Total:	15,971	106,189	69,426	70,556	12,763	13,009
Total Engineering:	7,310	10,329	4,775	3,311	394	516
Grand Total:	23,281	116,518	74,201	73,867	13,157	13,525
		2013	2014	2015	2016	2017
	State	28,532	18,264	20,258	6,286	6,359
	AC-State	70,097	43,003	45,570	6,871	7,166
	Local	26	715	0	0	0
Su	b-total State	98,655	61,982	65,828	13,157	13,525
Federal						
Sub-t	total Federal	17,863	12,219	8,039	0	0
	Grand Total	116,518	74,201	73,867	13,157	13,525

Project Count: 113

Jun-25-2012 Section 4 - 1 Dollars in Thousands

^{*} Subject to the approval of the Transportation Improvement Plan by the governing Metropolitan Planning Organization.





TMA

MoDOT's St Louis District

East-West Gateway Council of Governments

(Note: The following MoDOT projects are located inside the St Louis Metropolitan planning area boundary.)



P.O. Box 270 Jefferson City, MO 65102

Construction contingency applied to construction cost in the year the project is awarded. Three percent project growth factor compounded annually is applied to right-of-way and construction costs in program years 2, 3, 4, and 5. STATE FISCAL YEAR PROJECT BUDGETING No inflation is applied to the Funding From Other Sources (FFOS) or Payments. 7/2012- 7/2013- 7/2014- 7/2015- 7/2016-Engineering includes PE costs, CE costs and R/W incidentals. 6/2015 6/2016 6/2017 **Prior Prog** 6/2013 6/2014 Widen two lanes to five lanes from west of High Street to west of Rte, 47, Cost Share Franklin County: Engineering: 1,055 524 0 0 project with city of Washington. Maximum Cost Share funds \$4,398,769, SL District Route: MO 100 \$1,642,682 (PE, CE and r/w incidentals) and CMAO funds \$950,000, remaining cost city R/W: 1.875 6P1994 Job No.: of Washingtion. Construction: 7,345 0 0 Length: 1.41 MPO: Y Fund Cat: Major Projects & Emerging Needs Fed: **5,471** State: 105 Local: 2,293 FFOS: 1,875 7,345 0 0 0 Sec Cat: **System Expansion** Awd Date: Winter 13 Anticipated Fed Cat: C.M.A.O. Payments: 0 TIP# 4546-08 Future Cost: Estimate Total 10.799 Franklin Intersection improvements at Rte. MM in Gray Summit. County: 19 5 10 33 0 Engineering: MO 100 Route: 6S2227 R/W: Job No.: 0 0 0 0.21 Length: MPO: Y Construction: 0 428 0 Fund Cat: Safety 427 State: 21 Local: FFOS: 0 28 Sec Cat: Urban Safety 2015 Anticipated Fed Cat: Safety Awd Date: Payments: 0 0 TIP#: 4424G-10 Future Cost: Estimate Total County: Franklin ADA compliance upgrades at East Main Street. Payment to the City of Union -0 0 0 Engineering: MO 47 STP-6200(603) EW Gateway STP funds \$980.974. Route: Job No.: 6P2139B R/W: 0.19 MPO: Y Length: 1,002 0 Construction: State: Fund Cat: Taking Care Of System Fed: 981 21 Local: 981 0 0 0 FFOS: Sec Cat: Preventive Maint Awd Date: Let by Others Anticipated Fed Cat: S.T.P. 0 Payments: 0 TIP#: 4795A-12 Future Cost: Estimate Total: 1.002 Franklin Replace bridge over the Missouri River from Rte. 94 to Fifth Street in Washington. County: 3,356 Engineering: 3,000 110 25 25 MO 47 \$800,000 enhancements from the City of Washington, Franklin County and Warren Route: Job No.: 6P2321 County. Project involves bridge K0969. R/W· 490 Length: 3.50 MPO: Y Construction: 54,741 Fund Cat: Statewide Interstate And Major Bridge AC-State: 49.398 State: 11.549 Local: FFOS: 0 0 0 800 Federal Oversight Sec Cat: Rehab And Reconst Awd Date: 2017 Anticipated Fed Cat: Bridge Payments: 0 TIP#: Estimate Total: 61,747 Future Cost: County: Franklin Bridge improvements over Flat Creek. Project involves bridge A0499. 15 50 125 230 0 Engineering: Route: MO 47 6P2348 0 R/W: 0 757 Job No.: 0.45 Length: MPO: Y Construction: 3,422 Fund Cat: Taking Care Of System Fed: **3.668** State: **916** Local: FFOS: 0 0 0 2015 Anticipated Fed Cat: Sec Cat: Rehab And Reconst Awd Date: Bridge 0 Payments: TIP#: 5306C-11 Future Cost: Estimate Total 4,599

Jun-25-2012 Section 4 - 1 District St. Louis TMA Dollars in Thousands

^{*} Subject to the approval of the Transportation Improvement Plan by the governing Metropolitan Planning Organization.



P.O. Box 270 Jefferson City, MO 65102

Construction contingency applied to construction cost in the year the project is awarded. Three percent project growth factor compounded annually is applied to right-of-way and construction costs in program years 2, 3, 4, and 5. STATE FISCAL YEAR PROJECT BUDGETING No inflation is applied to the Funding From Other Sources (FFOS) or Payments. 7/2012- 7/2013- 7/2014- 7/2015- 7/2016-Engineering includes PE costs, CE costs and R/W incidentals. **Prior Prog** 6/2013 6/2014 6/2015 6/2016 6/2017 County: Franklin Pavement, shoulder and curve improvements from Rte. 100 to Rte. 47. Curve and 117 25 292 Engineering: Route: RT A shoulder improvements funded with Open Container funds. Job No.: 6S2194 R/W: Length: 7.23 MPO: Y Construction: 3,651 0 Fund Cat: Taking Care Of System AC-State: 3.175 State: 793 Local: FFOS: 0 1,462 0 0 Rehab And Reconst Awd Date: **2014** Anticipated Fed Cat: S.T.P. Payments: 0 TIP #: 4411M-11 Estimate Total: 4,085 Future Cost: Franklin Bridge improvements at St. John's Creek. Project involves bridge N0854. County: 39 5 10 10 37 Engineering: RT AJ Route: 6S2378 R/W: Job No.: 0 0 0 0.12 MPO: Y Length: Construction: 0 0 510 Fund Cat: Taking Care Of System 458 State: 114 Local: FFOS: 0 0 Awd Date: 2016 Anticipated Fed Cat: Sec Cat: Rehab And Reconst Bridge Payments: 0 TIP#: 5530-11 Future Cost: Estimate Total County: Franklin Pavement improvements from Rte. 50 to Rte. 100. Project involves bridges A2860, H0205, 85 131 10 15 0 Engineering: RT AT Route: A4487, and A4486. Job No.: 6S2205 R/W: 0 0 Length: 4.77 MPO: Y 0 1,865 0 Construction: State: Fund Cat: Taking Care Of System AC-State: 1,617 **404** Local: 0 0 FFOS: 0 Sec Cat: Rehab And Reconst Awd Date: 2015 Anticipated Fed Cat: S.T.P. Payments: TIP#: 4411P-11 Estimate Total: 2,106 Future Cost: Franklin County: Safety improvements at various locations on Rte. T, Rte. V and Rte. MM. 19 Engineering: 10 10 38 0 RT T Route: Job No.: 6S2228 R/W· 0 0 Length: 20.08 MPO: Y Construction: 519 Fund Cat: Safety Fed: 519 State: 58 Local: FFOS: 0 0 Sec Cat: Safety Awd Date: 2015 Anticipated Fed Cat: Safety Payments: 0 0 TIP#: 4760B-11 Future Cost: Estimate Total: Bridge improvements over St. John's Creek and Whiskey Creek. Project involves bridges Franklin County: 27 50 50 20 122 Engineering: N0141 and N0142. Route: RT YY 6S2320 80 R/W: 0 Job No.: Length: 0.91 MPO: Y Construction: 0 1,828 Fund Cat: Taking Care Of System Fed: 1.720 State: **430** Local: FFOS: 0 0 0 2016 Anticipated Fed Cat: Sec Cat: Rehab And Reconst Awd Date: Bridge 0 Payments: TIP#: 5305C-11 Future Cost: Estimate Total 2.177

Jun-25-2012 Section 4 - 2 District St. Louis TMA Dollars in Thousands

^{*} Subject to the approval of the Transportation Improvement Plan by the governing Metropolitan Planning Organization.



P.O. Box 270 Jefferson City, MO 65102

STATE FISCAL YEAR PROJECT BUDGETING

Construction contingency applied to construction cost in the year the project is awarded.

Three percent project growth factor compounded annually is applied to right-of-way and construction costs in program years 2, 3, 4, and 5.

No inflation is applied to the Funding From Other Sources (FFOS) or Payments.

Engineering includes PE costs and P/W incidentals.

7/2012- 7/2013- 7/2014- 7/2015- 7/2016-Engineering includes PE costs, CE costs and R/W incidentals. 6/2013 Prior Prog. 6/2014 6/2015 6/2016 6/2017 County: Jefferson Pavement improvements south of I-55 to Rte. 61/67 and on Rte. 141 Outer Road at Old 92 57 0 Engineering: Route: MO 141 Lemay Ferry Road. Job No.: 6P2360 R/W: Length: 0.68 MPO: Y Construction: 397 0 0 Fund Cat: Taking Care Of System AC-State: 364 State: 90 Local: FFOS: 0 0 0 0 Preventive Maint N.H.S. Awd Date: Winter 13 Anticipated Fed Cat: Payments: 0 TIP #: 5376-13 Estimate Total 546 Future Cost: Jefferson Pavement improvements from Rte. B to Rte. H. County: 35 30 97 0 Engineering: MO 21 Route: 6P3004 R/W: 0 0 0 Job No.: MPO: Y Length: 6.64 Construction: 0 1.192 0 Fund Cat: Taking Care Of System AC-State: 1,084 State: 270 Local: FFOS: Awd Date: 2015 Anticipated Fed Cat: N.H.S. Sec Cat: Preventive Maint Payments: 0 TIP#: Future Cost: Estimate Total 1.354 County: Jefferson Geometric improvements at Dillion Road, Caroline Drive and Delores Drive. Funded by 50 0 81 0 0 Engineering: MO 30 Route: Open Container Program Funds. Job No.: 6P2373C R/W: 0.58 MPO: Y Length: 1,108 0 Construction: Fund Cat: Safety Fed: 1.069 State: **120** Local: 0 0 0 FFOS: 1.108 Sec Cat: Urban Safety Awd Date: Summer 12 Anticipated Fed Cat: Safety Payments: 0 0 5523C-12 1.239 TIP#: Estimate Total Future Cost: Jefferson Signing and guardrail from Rte. 141 to Rte. B. Funded with Open Container funds. County: 25 0 Engineering: 36 0 0 **MO 30** Route: Job No.: 6P2373F R/W· Length: 17.32 MPO: Y Construction: 304 Fund Cat: Safety Fed: 306 State: 34 Local: FFOS: 304 0 0 0 Sec Cat: Safety Awd Date: Summer 12 Anticipated Fed Cat: Safety Payments: 0 0 TIP#: 5523F-12 Future Cost: Estimate Total: County: Jefferson Safety improvements including signal upgrades and advanced warning systems from Rte. 50 73 0 0 0 Engineering: Route: MO 30 141 to Rte. B. Funded by Open Container Program Funds. 6P2373G R/W: Job No.: Length: 17.32 MPO: Y Construction: 1,105 Fund Cat: Safety Fed: 1.060 State: 118 Local: FFOS: 0 0 1,105 0 Sec Cat: Urban Safety Awd Date: Fall 12 Anticipated Fed Cat: Safety 0 Payments: TIP#: 5523G-13 Future Cost: Estimate Total 1.228

Jun-25-2012 Section 4 - 3 District St. Louis TMA Dollars in Thousands

^{*} Subject to the approval of the Transportation Improvement Plan by the governing Metropolitan Planning Organization.



P.O. Box 270 Jefferson City, MO 65102

Construction contingency applied to construction cost in the year the project is awarded. Three percent project growth factor compounded annually is applied to right-of-way and construction costs in program years 2, 3, 4, and 5. STATE FISCAL YEAR PROJECT BUDGETING No inflation is applied to the Funding From Other Sources (FFOS) or Payments. 7/2012- 7/2013- 7/2014- 7/2015- 7/2016-Engineering includes PE costs, CE costs and R/W incidentals. 6/2013 6/2015 6/2016 6/2017 **Prior Prog** 6/2014 County: Jefferson Bridge improvements on eastbound and westbound lanes over Saline Creek. Project Engineering: 125 50 110 0 Route: MO 30 involves bridge A2380. Job No.: 6S1908 R/W: Length: 0.10 MPO: Y Construction: 1,283 0 Fund Cat: Taking Care Of System AC-State: 1.154 State: 289 Local: FFOS: 0 0 0 Rehab And Reconst N.H.S. Awd Date: 2014 Anticipated Fed Cat: Payments: 0 TIP #: 4405G-09 Estimate Total 1,568 Future Cost: Jefferson Add a lane to northbound I-55 from the northbound on-ramp at Rte. Z to .8 mile north of County: Engineering: 75 75 214 0 **IS 55** Rte. Z. Project involves bridge A1036. Route: 6I1010J R/W: Job No.: 0 0 0 0.80 MPO: Y Length: 2,530 Construction: 0 0 Fund Cat: Major Projects & Emerging Needs AC-State: 2,315 State: 579 Local: FFOS: 2015 Anticipated Fed Cat: N.H.S. Sec Cat: System Expansion Awd Date: Payments: 0 TIP#: Future Cost: Estimate Total County: Jefferson ITS device installations on I-55 from Rte. M to Rte. 67 and add Dynamic Message Signs 520 0 0 245 0 Engineering: Route: IS 55 on I-44, I-70, and I-64 at various locations. Job No.: 6Q2038 R/W: 7.18 MPO: Y Length: 3,430 0 0 Construction: Fund Cat: Taking Care Of System AC-State: 2,940 State: **735** Local: 0 0 0 FFOS: Sec Cat: **Systems Operations** Awd Date: Spring 13 Anticipated Fed Cat: S.T.P. Payments: 0 4425-10 TIP#: 4.195 Future Cost: Estimate Total Jefferson Bridge improvements over Glaize Creek south of Rte. M. Project involves bridge G0499. County: 65 63 Engineering: 10 10 0 **US 61** Route: Job No.: 6S2093 R/W· 0 0 Length: 0.20 MPO: Y Construction: 896 Fund Cat: Taking Care Of System Fed: 783 State: **196** Local: FFOS: 0 0 Sec Cat: Rehab And Reconst Awd Date: 2015 Anticipated Fed Cat: **Bridge** Payments: 0 TIP#: 4414D-12 Future Cost: Estimate Total: 1.044 County: Jefferson Pavement improvements Rte. 67 from Rte. A to Rte. JJ and Rte. 61 from the Rte. 61/67 75 75 450 0 Engineering: Route: **US 67** split to Airport Road. 6P1862 0 R/W: 0 Job No.: Length: 16.37 MPO: Y Construction: 6,185 Fund Cat: Taking Care Of System AC-State: 5,428 State: 1.357 Local: FFOS: 0 0 0 Sec Cat: Preventive Maint Awd Date: 2015 Anticipated Fed Cat: N.H.S. 0 Payments: TIP#: Future Cost: Estimate Total 6.785

Jun-25-2012 Section 4 - 4 District St. Louis TMA Dollars in Thousands

^{*} Subject to the approval of the Transportation Improvement Plan by the governing Metropolitan Planning Organization.



P.O. Box 270 Jefferson City, MO 65102

Construction contingency applied to construction cost in the year the project is awarded. Three percent project growth factor compounded annually is applied to right-of-way and construction costs in program years 2, 3, 4, and 5. STATE FISCAL YEAR PROJECT BUDGETING No inflation is applied to the Funding From Other Sources (FFOS) or Payments. 7/2012- 7/2013- 7/2014- 7/2015- 7/2016-Engineering includes PE costs, CE costs and R/W incidentals. Prior Prog. 6/2013 6/2014 6/2015 6/2016 6/2017 County: Jefferson Bridge improvements over Dry Creek. Project involves bridge R0465. 50 10 20 45 Engineering: Route: RT C Job No.: 683003 R/W: Length: 0.10 MPO: Y Construction: 0 625 0 Fund Cat: Taking Care Of System Fed: 560 State: 140 Local: FFOS: 0 0 0 Rehab And Reconst Awd Date: 2015 Anticipated Fed Cat: Bridge Payments: 0 TIP #: 750 Future Cost: Estimate Total: Jefferson Pavement, shoulders and curve improvements from Rte. 109 to Rte. F. Curve County: 95 91 0 0 Engineering: RT FF improvements funds with Open Container funds. Route: 6S3011 R/W: 50 Job No.: 0 4.55 MPO: Y Length: Construction: 1,220 Fund Cat: Taking Care Of System AC-State: 1,165 State: 291 Local: FFOS: 190 S.T.P. Sec Cat: Rehab And Reconst Awd Date: Summer 13 Anticipated Fed Cat: Payments: 0 TIP#: Future Cost: Estimate Total 1.456 County: Jefferson Bridge improvements over Big River. Project involves bridge A1031. 105 10 10 95 0 Engineering: RT H Route: Job No.: 6S3004 R/W: 0 0 0.10 MPO: Y Length: 1,319 0 0 Construction: Fund Cat: Taking Care Of System Fed: **1.147** State: 287 Local: 0 0 FFOS: 0 Sec Cat: Rehab And Reconst Awd Date: 2015 Anticipated Fed Cat: **Bridge** Payments: 1.539 TIP#: Future Cost: Estimate Total Jefferson Add turn lanes at Rtes. 30/MM/W, relocate Dulin Creek Road intersection to the east, and County: Engineering: 700 40 0 134 0 RT MM construct a new connection to Rte. 30 at Raetta/Wild Cherry Rd. Funded with SAFETEA-Route: Job No.: 6S2027B LU earmark MO 109 and MO 152. Involves new bridge over Dulin Creek. R/W· 1.000 Length: 0.14 MPO: Y Construction: 1,888 Fund Cat: Major Projects & Emerging Needs Fed: **2,449** State: 613 Local: FFOS: 0 0 0 Sec Cat: Safety Awd Date: 2014 Anticipated Fed Cat: Earmark Payments: 0 TIP#: 4540B-10 Future Cost: Estimate Total: 3,762 County: Jefferson Pavement improvements on Rte. MM from Geerdes Road to Rte. 30 and Rte. W from Rte. 20 30 0 0 Engineering: Route: RT MM 30 to 0.4 mile north of Rte. 30. 6S2167 0 R/W: 0 Job No.: Length: 1.23 MPO: Y Construction: 375 Fund Cat: Taking Care Of System AC-State: 340 State: 85 Local: FFOS: 0 0 0 Sec Cat: Preventive Maint Awd Date: **2014** Anticipated Fed Cat: N.H.S. 0 Payments: TIP#: 4410P-10 Future Cost: Estimate Total 465

Jun-25-2012 Section 4 - 5 District St. Louis TMA Dollars in Thousands

^{*} Subject to the approval of the Transportation Improvement Plan by the governing Metropolitan Planning Organization.



P.O. Box 270 Jefferson City, MO 65102

Construction contingency applied to construction cost in the year the project is awarded. Three percent project growth factor compounded annually is applied to right-of-way and construction costs in program years 2, 3, 4, and 5. No inflation is applied to the Funding From Other Sources (FFOS) or Payments. Engineering includes PE costs, CE costs and R/W incidentals.

STATE FISCAL YEAR PROJECT BUDGETING 7/2012- 7/2013- 7/2014- 7/2015- 7/2016-

Engineering includes PE costs, CE costs and R/W incidentals.	Prior Prog.	6/2013	6/2014	6/2015	6/2016	6/2017	
County: Jefferson Bridge improvements over Dutch Creek. Project involves bridge N0612. Route: RT NN	Engineering:	55	10	5	47	0	(
Job No.: 683005	R/W:	0	0	0	0	0	(
Length: 0.10 MPO: Y	Construction:	0	0	0	642	0	(
Fund Cat: Taking Care Of System Fed: 564 State: 140 Local:	o FFOS:	0	0	0	0	0	
Sec Cat: Rehab And Reconst Awd Date: 2015 Anticipated Fed Cat: Bridge							
TIP #: Future Cost: 0 Estimate Total:	Payments:	0	0	0	0	0	
County: Jefferson Replace culverts on Rte. TT from south of Rte. 61 intersection to 5.4 miles south of Rte. RT TT AA and on Rte. AA 0.4 mile east of the Rte AA/TT intersection.	Engineering:	36	49	0	0	0	0
Job No.: 682086	R/W:	7	0	0	0	0	0
Length: 6.68 MPO: Y	Construction:		526	0	0	0	0
Fund Cat: Taking Care Of System AC-State: 460 State: 115 Local:	0						
Sec Cat: Rehab And Reconst Awd Date: Summer 12 Anticipated Fed Cat: S.T.P.	FFOS:	"	0	0	0	0	U
TIP #: 4414C-10 Future Cost: 0 Estimate Total:	Payments:	0	0	0	0	0	0
County: Jefferson Pavement improvements on Rte. W from 0.4 mile north of Rte. 30 to Rte. FF/109 and of		435	346	0	0	0	0
Route: RT W Rte. 109 from Rte. W/FF to the Meramec River, realign curve at LaFarge Rd. and add southbound left-turn lane at Twin Rivers Rd.	R/W:	725	0	0	0	0	0
Length: 7.65 MPO: Y	Construction:		5,117	0	0	0	0
Fund Cat: Taking Care Of System AC-State: 4,371 State: 1,092 Local:	0						
Sec Cat: Rehab And Reconst Awd Date: Winter 13 Anticipated Fed Cat: N.H.S.	FFOS:	0	0	0	0	0	0
TIP #: 4411R-09 Future Cost: 0 Estimate Total: 6,	Payments:	0	0	0	0	0	0
County: Jefferson Pavement, shoulder and curve improvements from Rte. 61/67 to Rte. A. Curve	Engineering:	95	75	75	165	0	0
Route: RT Z improvements funded from Open Container funds. Job No.: 382009L	R/W:		0	0	0	0	0
Length: 6.10 MPO: Y						•	0
Fund Cat: Taking Care Of System AC-State: 2,170 State: 543 Local:	Construction:	0	0	0	2,398	0	
Sec Cat: Low Type Resurfacing Awd Date: 2015 Anticipated Fed Cat: S.T.P.	FFOS:	0	0	0	60	0	0
TIP #: 4411N-11 Future Cost: 0 Estimate Total: 2,	Payments:	0	0	0	0	0	0
County: St. Charles Pavement improvements from I-70 to Elm Point Industrial Drive.	Engineering:	180	40	0	0	0	0
Route: MO 370 Job No.: 6P2126		0		0	0	0	0
Job No.: 6P2126 Length: 5.81 MPO: Y	R/W:		0	0	U	ŭ	U
Fund Cat: Taking Care Of System AC-State: 380 State: 95 Local:	Construction:	0	435	0	0	0	0
Sec Cat: Preventive Maint Awd Date: Winter 13 Anticipated Fed Cat: N.H.S.	FFOS:	0	0	0	0	0	0
	Payments:	0	0	0	0	0	0
Tatal Cook Control Country Cou							

^{*} Subject to the approval of the Transportation Improvement Plan by the governing Metropolitan Planning Organization.

Jun-25-2012 Section 4 - 6 **District St. Louis TMA Dollars in Thousands**



P.O. Box 270 Jefferson City, MO 65102

Construction contingency applied to construction cost in the year the project is awarded. Three percent project growth factor compounded annually is applied to right-of-way and construction costs in program years 2, 3, 4, and 5. STATE FISCAL YEAR PROJECT BUDGETING No inflation is applied to the Funding From Other Sources (FFOS) or Payments. 7/2012- 7/2013- 7/2014- 7/2015- 7/2016-Engineering includes PE costs, CE costs and R/W incidentals. 6/2013 Prior Prog. 6/2014 6/2015 6/2016 6/2017 County: St. Charles Lighting improvements at Truman Road interchange. 8 13 Engineering: Route: MO 370 Job No.: 6P3006 R/W: Length: 0.44 MPO: Y Construction: 0 162 0 Fund Cat: Major Projects & Emerging Needs AC-State: 150 State: 37 Local: FFOS: 0 0 0 N.H.S. Rehab And Reconst Awd Date: 2015 Anticipated Fed Cat: Payments: 0 TIP #: Estimate Total 187 Future Cost: St. Charles Pavement improvements from I-70 to the Lincoln County line. County: 70 5 102 0 0 Engineering: US 61 Route: 6P2416 R/W: Job No.: 0 7.65 MPO: Y Length: Construction: 1,457 Fund Cat: Taking Care Of System AC-State: 1,252 State: 312 Local: FFOS: 0 **Preventive Maint** N.H.S. Sec Cat: Awd Date: Summer 13 Anticipated Fed Cat: Payments: 0 TIP#: 5520-13 Future Cost: Estimate Total 1.634 County: St. Charles Pavement improvements (westbound lanes only) from east of Rte. DD to west of Rte. N. 20 0 10 23 0 Engineering: IS 64 Route: Job No.: 6P2275 R/W: 0 Length: 3.02 MPO: Y 273 0 Construction: Fund Cat: Statewide Interstate And Major Bridge AC-State: 275 State: 31 Local: 0 0 FFOS: 0 Sec Cat: **Preventive Maint** Awd Date: Summer 13 Anticipated Fed Cat: I/M Payments: 0 326 TIP#: 5179H-13 Estimate Total Future Cost: St. Charles Bridge painting on the Lewis Bridge over the Missouri River. Project involves bridge County: 425 292 Engineering: 10 10 0 **US 67** A3047. Route: Job No.: 6P2031 R/W· 0 Length: 0.56 MPO: Y Construction: 4,363 Fund Cat: Statewide Interstate And Major Bridge AC-State: **3,740** State: 935 Local: FFOS: 0 0 Sec Cat: **Preventive Maint** Awd Date: 2015 Anticipated Fed Cat: N.H.S. Payments: 0 TIP#: 4538-08 5,100 Future Cost: Estimate Total: St. Charles Pavement improvements from Rte. K to Rte. C. County: 10 105 0 0 Engineering: IS 70 Route: 612276 R/W: 0 0 Job No.: 4.90 MPO: Y Length: Construction: 1,426 Fund Cat: Statewide Interstate And Major Bridge AC-State: 1.386 State: 155 Local: FFOS: 0 0 0 2014 Anticipated Fed Cat: I/M Sec Cat: Preventive Maint Awd Date: 0 Payments: TIP#: 5179C-13 Future Cost: Estimate Total 1.581

Jun-25-2012 Section 4 - 7 District St. Louis TMA Dollars in Thousands

^{*} Subject to the approval of the Transportation Improvement Plan by the governing Metropolitan Planning Organization.



P.O. Box 270 Jefferson City, MO 65102

Construction contingency applied to construction cost in the year the project is awarded. Three percent project growth factor compounded annually is applied to right-of-way and construction costs in program years 2, 3, 4, and 5. STATE FISCAL YEAR PROJECT BUDGETING No inflation is applied to the Funding From Other Sources (FFOS) or Payments. 7/2012- 7/2013- 7/2014- 7/2015- 7/2016-Engineering includes PE costs, CE costs and R/W incidentals. 6/2013 Prior Prog. 6/2014 6/2015 6/2016 6/2017 County: St. Charles Bridge improvements at Fairgrounds Road. Project involves bridge A-3440. 50 25 50 90 Engineering: Route: IS 70 Job No.: 612326 R/W: Length: 0.01 MPO: Y Construction: 0 1,398 0 Fund Cat: Taking Care Of System Fed: 1.250 State: 313 Local: FFOS: 0 A 0 Rehab And Reconst Awd Date: 2015 Anticipated Fed Cat: Bridge Payments: TIP #: 5305I-11 Future Cost: Estimate Total: 1.613 St. Charles Interchange improvements at Mid Rivers Mall Drive and Rte. 79. Funds from St. Charles County: Engineering: 875 602 0 0 0 IS 70 County and maximum CMAO funds \$7 million. Route: 612412 R/W: 500 Job No.: 1.19 MPO: Y Length: Construction: 8,984 0 0 Fund Cat: Major Projects & Emerging Needs Fed: 7.482 State: 120 Local: 1.984 FFOS: 500 8,984 Awd Date: Fall 12 Anticipated Fed Cat: C.M.A.Q. Federal Oversight Sec Cat: **Systems Operations** Payments: 0 TIP#: 5441-11 Future Cost: Estimate Total St. Charles County: Construct a fifth lane on westbound I-70 from Mid Rivers Mall Drive to Rte. 79. Project 305 0 0 314 0 Engineering: IS 70 involves bridge L481R. Cost Share project. \$5,036,000 from MTFC Loan for St. Charles Route: 6I2412B Job No.: County. R/W: 500 1.30 MPO: Y Length: 4,536 0 0 Construction: Fund Cat: Major Projects & Emerging Needs AC-State: 3,880 State: 970 Local: 500 0 0 0 FFOS: 4,536 Sec Cat: **Systems Operations** Awd Date: Fall 12 Anticipated Fed Cat: N.H.S. Federal Oversight Payments: 0 0 TIP #: 5441B-12 Future Cost: Estimate Total: Construct the I-70 Reliever Rd. from Rte 370 to Rte. 79 from 1 mile north of Salt River St. Charles County: Engineering: 11 0 1 0 0 Rd. to Salt River Rd. Cost share project with St. Charles County in 2012. Cost share is Route: **OR 70** \$618,000 and EW Gateway STP funds of \$1,884,000. Let by St. Charles County R/W· 6S2274 Job No.: STP-7303(605). Construction: 2,502 0.10 MPO: Y Length: Fund Cat: Major Projects & Emerging Needs AC-State: 2,003 State: 500 Local: FFOS: 2,502 0 0 0 **System Expansion** Awd Date: Let by Others Anticipated Fed Cat: S.T.P. Sec Cat: Payments: 0 TIP#: 4961A-10 Future Cost: Estimate Total 2.514 St. Charles Shoulder and curve improvements from Burlington Northern Railroad to Rte. H/J County: 95 25 25 62 0 Engineering: interchange. Curve improvements funded with Open Container funds. MO 94 Route: 3S2009K 0 0 R/W: Job No.: Length: 6.70 MPO: Y Construction: 752 Fund Cat: Taking Care Of System AC-State: 691 State: 173 Local: FFOS: 0 60 0 Awd Date: 2015 Anticipated Fed Cat: S.T.P. Sec Cat: Low Type Resurfacing 0 0 Payments: TIP#: 4411AE-11 Future Cost: Estimate Total 959

Jun-25-2012 Section 4 - 8 District St. Louis TMA Dollars in Thousands

^{*} Subject to the approval of the Transportation Improvement Plan by the governing Metropolitan Planning Organization.



TIP#:

6006-96

2013-2017 Highway and Bridge Construction Schedule

P.O. Box 270 Jefferson City, MO 65102

STATE FISCAL YEAR PROJECT BUDGETING

0

Construction contingency applied to construction cost in the year the project is awarded.

Three percent project growth factor compounded annually is applied to right-of-way and construction costs in program years 2, 3, 4, and 5.

No inflation is applied to the Funding From Other Sources (FFOS) or Payments.

No inflation is applied to the Funding From Other Sources (FFOS) or Payments. 7/2012- 7/2013- 7/2014- 7/2015- 7/2016-Engineering includes PE costs, CE costs and R/W incidentals. 6/2013 **Prior Prog** 6/2014 6/2015 6/2016 6/2017 St. Charles Pavement, shoulder and curve improvements from Rte. 47 to Rte. D. Shoulder and curve 150 150 150 581 Engineering: Route: MO 94 improvements funded with Open Container funds. Job No.: 6P2329 R/W: Length: 23,44 MPO: Y Construction: 0 7,429 0 Fund Cat: Taking Care Of System AC-State: **6.648** State: **1.662** Local: FFOS: 0 3,770 0 Rehab And Reconst S.T.P. Awd Date: 2015 Anticipated Fed Cat: Payments: TIP#: 5306J-11 Future Cost: Estimate Total: 8,460 St. Charles Raise grade and add shoulders from 0.7 mile west of Terry Road to Terry Road. County: 105 20 30 110 0 Engineering: MO 94 Route: 6P2330 R/W: Job No.: 0 0 0 0.70 MPO: Y Length: Construction: 0 1,237 0 Fund Cat: Major Projects & Emerging Needs AC-State: 1,118 State: 279 Local: FFOS: S.T.P. Sec Cat: Safety Awd Date: 2015 Anticipated Fed Cat: Payments: 0 TIP#: 5307I-11 Future Cost: Estimate Total County: St. Charles Pavement, shoulder and curve improvements from Rte. Z to Rte. 94. Curve improvements 40 0 10 89 0 Engineering: RT D Route: funded with Open Container funds. Job No.: 6S2192C R/W: 0 10.44 MPO: Y Length: 1,037 0 Construction: Fund Cat: Taking Care Of System AC-State: 909 State: 227 Local: 420 0 0 FFOS: Sec Cat: Rehab And Reconst Awd Date: 2014 Anticipated Fed Cat: S.T.P. Payments: 0 TIP#: 5544C-11 Future Cost: Estimate Total 1.176 St. Charles County: Pavement, shoulder and curve improvements from 2 miles north of Rte. D to Rte. 94. 160 0 Engineering: 25 156 0 RT DD Curve improvements funded with Open Container funds and shoulder improvements Route: Job No.: 6S2310B funded with High Risk Rural Road funds. R/W· 0 Length: 5.52 MPO: Y Construction: 1,597 Fund Cat: Taking Care Of System AC-State: 1,423 State: 355 Local: FFOS: 0 562 0 0 Sec Cat: Rehab And Reconst Awd Date: 2014 Anticipated Fed Cat: S.T.P. Payments: 0 TIP#: 5306G-11 Future Cost: 1.938 Estimate Total: Page Avenue extension from Mid Rivers Mall Drive to I-64 (Rte. 40/61). Design/Build County: St. Charles 3,478 201 0 0 0 Engineering: MO 364 project. Cost Share \$20 million, St. Charles County \$25 million, St. Louis District \$30 Route: 6U1028 million and EW Gateway STP funds \$25 million. R/W: 35,662 Job No.: 2.10 MPO: Y Length: Construction: 66,000 0 Fund Cat: Major Projects & Emerging Needs AC-State: 41.161 State: 40 Local: 25,000 FFOS: 38,500 18,973 5,000 5,000 2,527 Sec Cat: System Expansion Winter 13 Anticipated Fed Cat: **N.H.S.** Federal Oversight Awd Date:

Future Cost:

Jun-25-2012 Section 4 - 9 District St. Louis TMA Dollars in Thousands

Estimate Total:

Payments:

105,341

^{*} Subject to the approval of the Transportation Improvement Plan by the governing Metropolitan Planning Organization.



P.O. Box 270 Jefferson City, MO 65102

Construction contingency applied to construction cost in the year the project is awarded. Three percent project growth factor compounded annually is applied to right-of-way and construction costs in program years 2, 3, 4, and 5. STATE FISCAL YEAR PROJECT BUDGETING No inflation is applied to the Funding From Other Sources (FFOS) or Payments. 7/2012- 7/2013- 7/2014- 7/2015- 7/2016-Engineering includes PE costs, CE costs and R/W incidentals. 6/2013 6/2015 6/2016 6/2017 Prior Prog. 6/2014 Payment to the City of Cottleville for left turn lane and shoulders from Round Tower East County: St. Charles Engineering: 190 5 5 Route: RT N Drive to Weiss Road. MoDOT maximum \$1 million. STP funds \$1,672,000. Job No.: 6S2101 R/W: Length: 0.58 MPO: Y Construction: 200 2,546 0 Fund Cat: Safety AC-State: **2.205** State: **551** Local: FFOS: 1,672 0 N/A Anticipated Fed Cat: S.T.P. Sec Cat: Safety Awd Date: Payments: 0 TIP#: 4424D-12 2,946 Future Cost: Estimate Total St. Charles Replace culverts east and west of Parr Road intersection. Project involves bridges P0894 County: Engineering: 182 10 40 101 0 RT P Route: 6S2088 R/W: 72 Job No.: 0 0 0.20 MPO: Y Length: Construction: 0 1,268 Fund Cat: Taking Care Of System AC-State: 1,193 State: 298 Local: FFOS: 0 Awd Date: S.T.P. Sec Cat: Rehab And Reconst 2015 Anticipated Fed Cat: Payments: 0 TIP#: 4414F-12 Future Cost: Estimate Total 1.673 County: St. Charles Job Order Contracting for guardrail repair on various routes and various locations 0 23 0 0 Engineering: Various Route: throughout St. Charles County. Job No.: 6I3011 R/W: 0.00MPO: Y Length: 265 0 Construction: 288 Fund Cat: Taking Care Of System Fed: State: Local: 0 0 0 FFOS: 0 Sec Cat: **Routine Maintenance** Awd Date: **Spring 13** Anticipated Fed Cat: State Payments: 0 288 TIP#: Future Cost: Estimate Total St. Charles Pavement and shoulder improvements from I-70 to Rte. D. Shoulders funded by Open County: 80 91 0 Engineering: 20 0 RTZContainer funds. Route: Job No.: 6S2322 R/W· Length: 7.33 MPO: Y Construction: 1,292 280 Local: Fund Cat: Taking Care Of System AC-State: 1,123 State: FFOS: 0 597 0 Sec Cat: Thin Lift Overlay Awd Date: Summer 13 Anticipated Fed Cat: S.T.P. Payments: 0 TIP#: 5306K-11 Future Cost: Estimate Total: 1,483 ITS operation and expansion on Rte. 100 from Rte. 109 to McKnight Road and Rte. M to County: St. Louis 21 200 10 228 0 Engineering: South Point Road and Rte. 50 from Rte. 44 to Rte. 47 East. Route: MO 100 6Q2246 0 R/W: 0 Job No.: 26.98 Length: MPO: Y Construction: 3,363 Fund Cat: Taking Care Of System AC-State: **3.040** State: **761** Local: FFOS: 0 0 0 Awd Date: Sec Cat: **Systems Operations** 2015 Anticipated Fed Cat: S.T.P. Payments: TIP#: 4763-12 Future Cost: Estimate Total 3.822

 $^{{}^*\} Subject\ to\ the\ approval\ of\ the\ Transportation\ Improvement\ Plan\ by\ the\ governing\ Metropolitan\ Planning\ Organization.$



P.O. Box 270 Jefferson City, MO 65102

Construction contingency applied to construction cost in the year the project is awarded. Three percent project growth factor compounded annually is applied to right-of-way and construction costs in program years 2, 3, 4, and 5. STATE FISCAL YEAR PROJECT BUDGETING No inflation is applied to the Funding From Other Sources (FFOS) or Payments. 7/2012- 7/2013- 7/2014- 7/2015- 7/2016-Engineering includes PE costs, CE costs and R/W incidentals. Prior Prog. 6/2013 6/2014 6/2015 6/2016 6/2017 Right of way for ADA and drainage improvements from Rte. 61 (Lindbergh Blvd.) to Big County: St. Louis 1,499 50 0 Engineering: Route: MO 100 6S1718 Job No.: R/W: 735 Length: 4.86 MPO: Y Construction: 0 0 Fund Cat: Taking Care Of System AC-State: 628 State: 157 Local: Rehab And Reconst Awd Date: Future Anticipated Fed Cat: N.H.S. Sec Cat: FFOS: 0 0 0 10.001 -TIP#: 2,284 4412L-10 Future Cost: Estimate Total: Payments: 0 15,000 St. Louis Pavement improvements from Rte. 141 to Westglen Farms Drive. County: 630 75 565 0 0 Engineering: MO 100 Route: 6S2085 R/W: 500 0 Job No.: MPO: Y Length: 5.91 Construction: 8,228 Fund Cat: Taking Care Of System AC-State: 7,494 State: 1,874 Local: FFOS: 0 Awd Date: 2014 Anticipated Fed Cat: Sec Cat: Rehab And Reconst N.H.S. Payments: 0 TIP#: 4412W-10 Future Cost: Estimate Total 9,998 County: St. Louis Great Street improvements from Rte. 141 to Westglen Farms Drive. 450 0 50 375 0 Engineering: MO 100 Route: Job No.: 6S2429 R/W: 0 5.91 MPO: Y Length: 5,253 0 Construction: Fund Cat: Major Projects & Emerging Needs AC-State: 4,542 State: **1,136** Local: 0 0 FFOS: 0 Sec Cat: **Enhancements** Awd Date: 2014 Anticipated Fed Cat: S.T.P. Payments: 0 5525-14 TIP#: 6.128 Future Cost: Estimate Total St. Louis County: Intersection improvements at Pond Grover Loop. 90 0 Engineering: 45 0 0 MO 109 Route: Job No.: 6S2046B R/W· Length: 0.10 MPO: Y Construction: 512 Fed: 501 State: 56 Local: Fund Cat: Safety FFOS: 0 0 0 Sec Cat: Safety Awd Date: Winter 13 Anticipated Fed Cat: Safety Payments: 0 TIP#: 4568B-13 Future Cost: Estimate Total: St. Louis Pavement improvements from south of Rte. 100 to the Meramec River. County: 670 327 0 0 0 Engineering: MO 109 Route: 6S2198 R/W: Job No.: 7.72 Length: MPO: Y Construction: 4,694 Fund Cat: Taking Care Of System AC-State: 4.017 State: 1.004 Local: FFOS: 0 0 0 Awd Date: Summer 12 Anticipated Fed Cat: Sec Cat: **Preventive Maint** S.T.P. 0 Payments: TIP#: 4411S-11 Future Cost: Estimate Total 5,691

^{*} Subject to the approval of the Transportation Improvement Plan by the governing Metropolitan Planning Organization.



P.O. Box 270 Jefferson City, MO 65102

Construction contingency applied to construction cost in the year the project is awarded. Three percent project growth factor compounded annually is applied to right-of-way and construction costs in program years 2, 3, 4, and 5. STATE FISCAL YEAR PROJECT BUDGETING No inflation is applied to the Funding From Other Sources (FFOS) or Payments. 7/2012- 7/2013- 7/2014- 7/2015- 7/2016-Engineering includes PE costs, CE costs and R/W incidentals. 6/2013 6/2015 6/2016 6/2017 Prior Prog. 6/2014 Slide repair .1 mile north of Hidden Forrest Drive. County: St. Louis 157 0 Engineering: Route: MO 109 Job No.: 6S2198B R/W: 50 Length: 0.10 MPO: Y Construction: 969 0 0 Fund Cat: Taking Care Of System AC-State: **941** State: **235** Local: FFOS: 0 0 0 S.T.P. Preventive Maint Awd Date: **Spring 13** Anticipated Fed Cat: Payments: 0 TIP #: Estimate Total 1.176 Future Cost: St. Louis Great Street improvements from east of Hanley Road to Rte. U. County: 735 35 693 0 0 Engineering: MO 115 Route: 6S2428 R/W: 250 0 Job No.: 1.66 MPO: Y Length: Construction: 10,243 Fund Cat: Major Projects & Emerging Needs AC-State: **8,976** State: **2,245** Local: FFOS: 0 Awd Date: S.T.P. Sec Cat: Enhancements **2014** Anticipated Fed Cat: Payments: 0 TIP#: 5526-14 Future Cost: Estimate Total 11.956 County: St. Louis Pavement improvements from north of Vance Road to south of I-44. 0 5 76 0 Engineering: MO 141 Route: Job No.: 6P2360B R/W: 0 0.94 MPO: Y Length: 994 0 Construction: AC-State: Fund Cat: Taking Care Of System 860 State: 215 Local: 0 0 FFOS: 0 Sec Cat: **Preventive Maint** Awd Date: Fall 13 Anticipated Fed Cat: N.H.S. Payments: 0 1.075 TIP#: Future Cost: Estimate Total St. Louis Pavement improvements from Rte. HH to I-64 South Outer Road. County: 72 Engineering: 10 30 0 OR 141 Route: Job No.: 6S3007 R/W· 0 Length: 1.22 MPO: Y Construction: 866 Fund Cat: Taking Care Of System AC-State: 783 State: 195 Local: FFOS: 0 0 Sec Cat: Rehab And Reconst Awd Date: 2015 Anticipated Fed Cat: S.T.P. Payments: 0 TIP#: Estimate Total: Future Cost: St. Louis County: Pavement improvements from I-270 to Rte. D. 250 10 10 384 0 Engineering: IS 170 Route: 612382 0 R/W: 0 Job No.: 6.80 MPO: Y Length: Construction: 5,779 Fund Cat: Taking Care Of System AC-State: 5,565 State: 618 Local: FFOS: 0 0 0 I/M Federal Oversight Sec Cat: Preventive Maint Awd Date: 2015 Anticipated Fed Cat: Payments: TIP#: 5528-12 Future Cost: Estimate Total 6,433

^{*} Subject to the approval of the Transportation Improvement Plan by the governing Metropolitan Planning Organization.

54

0

0

0

0

0

0

0

30

0

0

0

370



Fund Cat: Safety

Safety

St. Louis

MO 231

6S2431

Fund Cat: Taking Care Of System

Preventive Maint

0.97

4761K-12

5527-12

MPO: Y

Sec Cat:

TIP#:

County:

Job No.:

Length:

Sec Cat:

TIP#:

Route:

2013-2017 Highway and Bridge Construction Schedule

P.O. Box 270 Jefferson City, MO 65102

Construction contingency applied to construction cost in the year the project is awarded. Three percent project growth factor compounded annually is applied to right-of-way and construction costs in program years 2, 3, 4, and 5. STATE FISCAL YEAR PROJECT BUDGETING No inflation is applied to the Funding From Other Sources (FFOS) or Payments. 7/2012- 7/2013- 7/2014- 7/2015- 7/2016-Engineering includes PE costs, CE costs and R/W incidentals. Prior Prog. 6/2013 6/2014 6/2015 6/2016 6/2017 County: St. Louis Payment to the City of Clayton for signal improvements at Ladue Road. MoDOT 20 0 Engineering: Route: IS 170 maximum contribution \$5,837. CMAQ funds \$279,412. Job No.: 612424 R/W: Length: 0.17 MPO: Y Construction: 285 0 0 Fund Cat: Taking Care Of System 244 State: 61 Local: FFOS: 279 0 0 0 **Systems Operations** Awd Date: Let by Others Anticipated Fed Cat: Payments: 0 5412A-12 Estimate Total 305 TIP #: Future Cost: St. Louis Pavement improvements from Rte. D to north of I-64. County: 45 100 245 0 Engineering: IS 170 Route: 6I3014 R/W: 0 0 0 Job No.: 4.02 MPO: Y Length: Construction: 0 0 3.012 0 Fund Cat: Taking Care Of System AC-State: 3,061 State: 341 Local: FFOS: Awd Date: 2015 Anticipated Fed Cat: I/M Sec Cat: Rehab And Reconst Payments: 0 TIP#: Future Cost: Estimate Total 3,402 County: St. Louis ADA/pedestrian access and pavement improvements near Rte. 67. 157 10 10 0 Engineering: MO 180 Route: 6S3009 Job No.: R/W: 0 0 0.07 MPO: Y Length: 2,272 0 0 Construction: Fund Cat: Major Projects & Emerging Needs AC-State: 1,960 State: 489 Local: 0 0 FFOS: 0 Sec Cat: **Enhancements** Awd Date: 2015 Anticipated Fed Cat: S.T.P. Payments: 0 TIP#: Estimate Total 2,449 Future Cost: St. Louis Install lighting facilities at Fine Road. County: 15 5 9 Engineering: 5 0 MO 231 Route: Job No.: 6P2291 R/W· Length: 0.10 MPO: Y

Future Cost:

2015 Anticipated Fed Cat:

2014 Anticipated Fed Cat:

Pavement improvements from Franru Lane to north of I-255.

Future Cost:

Awd Date:

Awd Date:

Jun-25-2012 Section 4 - 13 District St. Louis **TMA Dollars in Thousands**

Estimate Total

Fed:

AC-State:

65

Safety

328

S.T.P.

State:

State:

Estimate Total

8 Local:

82 Local:

Construction:

FFOS:

R/W:

FFOS:

Payments:

25

10

0

Payments:

Engineering:

Construction:

0

0

0

0

0

0

0

0

110

1,505



Sec Cat:

TIP#:

County:

Job No.:

Length:

Sec Cat:

TIP#:

Route:

Preventive Maint

Fund Cat: Major Projects & Emerging Needs

5514-14

System Expansion

MPO: Y

St. Louis

OR 270

6P2376

0.12

2013-2017 Highway and Bridge Construction Schedule

P.O. Box 270 Jefferson City, MO 65102

Construction contingency applied to construction cost in the year the project is awarded. Three percent project growth factor compounded annually is applied to right-of-way and construction costs in program years 2, 3, 4, and 5. STATE FISCAL YEAR PROJECT BUDGETING No inflation is applied to the Funding From Other Sources (FFOS) or Payments. 7/2012- 7/2013- 7/2014- 7/2015- 7/2016-Engineering includes PE costs, CE costs and R/W incidentals. 6/2013 **Prior Prog** 6/2014 6/2015 6/2016 6/2017 County: St. Louis Bridge improvements at the Rte. N interchange. Project involves bridge L0745 and A0662. Engineering: 770 10 10 612 Route: IS 270 Job No.: 611896 R/W: 0.59 Length: MPO: Y Construction: 0 9,581 0 Fund Cat: Taking Care Of System Fed: 8,171 State: 2,042 Local: FFOS: 0 A 0 Rehab And Reconst Federal Oversight Awd Date: 2015 Anticipated Fed Cat: Bridge Payments: 0 TIP #: 4208B-06 Estimate Total 10,983 Future Cost: St. Louis Bridge improvements at Rte. AC. Project involves bridge A0223. County: 430 10 10 570 0 Engineering: IS 270 Route: 612233 R/W: 0 0 0 Job No.: 0.10 MPO: Y Length: Construction: 0 8,657 Fund Cat: Taking Care Of System State: 1.849 Local: Fed: 7.398 FFOS: Rehab And Reconst Awd Date: 2015 Anticipated Fed Cat: Federal Oversight Sec Cat: Bridge Payments: 0 TIP#: 4919C-11 Future Cost: Estimate Total 9.67 County: St. Louis Bridge improvements at Big Bend Boulevard. Project involves bridge A0964. 90 111 10 20 0 Engineering: IS 270 Route: Job No.: 612316 R/W: 0 0 0.25 MPO: Y Length: 1,560 0 0 Construction: State: Fund Cat: Taking Care Of System AC-State: 1,361 **340** Local: 0 0 FFOS: 0 Sec Cat: Rehab And Reconst Awd Date: 2015 Anticipated Fed Cat: S.T.P. Payments: TIP#: 5305B-11 Estimate Total: 1,791 Future Cost: St. Louis Pavement improvements from I-70 to I-170. County: 345 Engineering: 10 70 0 IS 270 Route: Job No.: 613013 R/W· 0 Length: 6.86 MPO: Y Construction: 3,787 Fund Cat: Taking Care Of System AC-State: **3,790** State: **422** Local: FFOS: 0 0

Future Cost:

2015 Anticipated Fed Cat:

2014 Anticipated Fed Cat:

Intersection improvements at the entrance ramp from Dunn Road to westbound I-270

AC-State: 1,336

Future Cost:

Awd Date:

Awd Date:

west of Bellefontaine Road.

Jun-25-2012 Section 4 - 14 District St. Louis TMA Dollars in Thousands

Estimate Total

State:

Estimate Total:

334 Local:

Payments:

Engineering:

Construction:

R/W:

FFOS:

Payments:

145

15

40

4,212

1,815

I/M

S.T.P.

^{*} Subject to the approval of the Transportation Improvement Plan by the governing Metropolitan Planning Organization.

Jefferson City, MO 65102

0

0

0

0



Fund Cat: Taking Care Of System

Rehab And Reconst

5306A-11

Sec Cat:

TIP#:

2013-2017 Highway and Bridge Construction Schedule

P.O. Box 270

Construction contingency applied to construction cost in the year the project is awarded. Three percent project growth factor compounded annually is applied to right-of-way and construction costs in program years 2, 3, 4, and 5. STATE FISCAL YEAR PROJECT BUDGETING No inflation is applied to the Funding From Other Sources (FFOS) or Payments. 7/2012- 7/2013- 7/2014- 7/2015- 7/2016-Engineering includes PE costs, CE costs and R/W incidentals. 6/2013 Prior Prog. 6/2014 6/2015 6/2016 6/2017 County: St. Louis Pavement improvements from St. Louis City limits to the Jefferson County line. 100 100 402 Engineering: Route: MO 30 Job No.: 6S1870 R/W: Length: 10.01 MPO: Y Construction: 0 4,653 0 Fund Cat: Taking Care Of System AC-State: 4.204 State: 1.051 Local: FFOS: 0 A 0 S.T.P. Preventive Maint Awd Date: 2015 Anticipated Fed Cat: Payments: TIP #: Estimate Total: 5,255 Future Cost: St. Louis Pavement improvements from Rte. 100 to I-64. County: 233 259 0 0 0 Engineering: MO 340 Route: 6P2349 R/W: Job No.: 4.80 MPO: Y Length: Construction: 3,704 Fund Cat: Taking Care Of System AC-State: 3,170 State: 793 Local: FFOS: N.H.S. Sec Cat: Rehab And Reconst Awd Date: Summer 12 Anticipated Fed Cat: Payments: 0 TIP#: 5306B-11 Future Cost: Estimate Total 4.196 County: St. Louis ADA facilities improvements from Rte. 100 to I-64. 40 0 0 43 0 Engineering: MO 340 Route: Job No.: 6P2349B R/W: 4.78 MPO: Y Length: 608 0 0 Construction: AC-State: Fund Cat: Taking Care Of System 520 State: 131 Local: 0 0 0 FFOS: 0 Sec Cat: Rehab And Reconst Awd Date: Spring 13 Anticipated Fed Cat: N.H.S. Payments: 0 691 TIP#: Estimate Total Future Cost: St. Louis Pavement improvements from Rte. 67 to east of Dielman Road. County: 53 0 Engineering: 10 65 0 MO 340 Route: Job No.: 6P2422 R/W· Length: 1.74 MPO: Y Construction: 827 Fund Cat: Taking Care Of System AC-State: 722 State: 180 Local: FFOS: 0 0 Sec Cat: Rehab And Reconst Awd Date: 2014 Anticipated Fed Cat: N.H.S. Payments: 0 TIP#: 5509-14 Future Cost: Estimate Total: St. Louis Pavement improvements from Ballas Road to Rte. 67 (Lindbergh Blvd.) County: 55 5 70 304 0 Engineering: Route: MO 340 6S1872 0 R/W: 0 Job No.: Length: 2.08 MPO: Y Construction: 3,622

Future Cost:

2015 Anticipated Fed Cat:

Awd Date:

Estimate Total

State:

S.T.P.

AC-State: 3,201

800

Local:

4.056

FFOS:

Payments:

^{*} Subject to the approval of the Transportation Improvement Plan by the governing Metropolitan Planning Organization.

STATE FISCAL YEAR PROJECT BUDGETING



2013-2017 Highway and Bridge Construction Schedule

P.O. Box 270 Jefferson City, MO 65102

Construction contingency applied to construction cost in the year the project is awarded. Three percent project growth factor compounded annually is applied to right-of-way and construction costs in program years 2, 3, 4, and 5.

No inflation is applied to the Funding From Other Sources (FFOS) or Payments.

					ti uction costs in program y	cais 2	, 5, 7, and 5.	SIAIL	ISCAL I	DAN FKC	MECID	ODGETT	.10
	is applied to the Fundi g includes PE costs, CE			ents.				Prior Prog.	7/2012- 6/2013	7/2013- 6/2014	7/2014- 6/2015	7/2015- 6/2016	7/2016- 6/2017
County: Route:	St. Louis MO 340	Pavement improv	rements from I-170 to	Ferguson Avenue.			Engineering:	68	10	87	0	0	(
Job No.:	6S2426						R/W:	0	0	0	0	0	(
Length:	3.04 MPO:						Construction:	0	0	1,157	0	0	
Fund Cat:	Taking Care Of Syste			AC-State: 1,00		0	FFOS:	0	0	0	0	0	
Sec Cat:	Preventive Maint	Awd Date:	2014 Anticipated F		H.S.		Dovimonto		0	0	0	0	
TIP #:	5510-14		Future Cost:	0		1,322	Payments:	V	U	U	U	U	
County: Route:	St. Louis MO 364	Bridge improvem	ents at the Creve Coe	ur Lake. Project in	volves bridge A5584.		Engineering:	154	10	10	150	0	
Job No.:	6P3002						R/W:	0	0	0	0	0	
Length:	0.52 MPO:	: Y					Construction:	0	0	0	2,164	0	
Fund Cat:	Taking Care Of Syste	m		AC-State: 1,86	67 State: 467 Local:	0	FFOS:	0	0	0	0	0	
Sec Cat:	Rehab And Reconst	Awd Date:	2015 Anticipated F	Fed Cat: Bri	idge			ı "l					
TIP#:			Future Cost:	0	Estimate Total:	2,488	Payments:	0	0	0	0	0	
County:	St. Louis	Pavement improv	ements from Geyer R	oad to Grant Road	l.		Engineering:	50	57	92	0	0	
Route: Job No.:	MO 366 6S2427						R/W:	0	0	0	0	0	
Length:	2.72 MPO:	: Y					Construction:		0	1,309	0	0	
Fund Cat:	Taking Care Of Syste	m		AC-State: 1,16	57 State: 291 Local:	0	,						
Sec Cat:	Preventive Maint	Awd Date:	Fall 13 Anticipate	d Fed Cat: S	S.T.P.		FFOS:	0	0	0	0	0	
TIP#:	5511-14		Future Cost:	0	Estimate Total:	1,508	Payments:	0	0	0	0	0	
County:	St. Louis				the Blanchette Bridge closu	re	Engineering:	0	20	12	0	0	
Route: Job No.:	MO 370 6P2367E	including blke lan	nes from Earth City Ex	xpressway to Kte. 9	94.		R/W:	0	0	0	0	0	
Length:	2.09 MPO:	: Y					Construction:		0	111	0	0	
Fund Cat:	Major Projects & Em	erging Needs		AC-State: 11	5 State: 28 Local:	0	-	- V					
Sec Cat:	Systems Operations	Awd Date:	2014 Anticipated F	Fed Cat: N.I	H.S.		FFOS:	0	0	0	0	0	
TIP#:	5382E-13		Future Cost:	0	Estimate Total:	143	Payments:	0	0	0	0	0	1
County:	St. Louis				the Meramec River. \$124,0		Engineering:	700	50	50	214	0	
Route: Job No.:	IS 44 6I1891	from 2004 Interst and L623R1.	ate Maintenance Disc	retionary funds. Pr	roject involves bridges A26	43	R/W:	0	0	0	0	0	
Length:	0.10 MPO:						Construction:	0	0	0	2,125	0	
Fund Cat:	Statewide Interstate A	And Major Bridge		Fed: 1,95	32 State: 487 Local:	0							
Sec Cat:	Rehab And Reconst	Awd Date:	2015 Anticipated F	Fed Cat: Bri	idge		FFOS:	0	0	0	124	0	(
TIP#:	5305K-11		Future Cost:	0	Estimate Total:	3,139	Payments:	0	0	0	0	0	(

^{*} Subject to the approval of the Transportation Improvement Plan by the governing Metropolitan Planning Organization.

Jun-25-2012 Section 4 - 16 **District St. Louis TMA Dollars in Thousands**



Sec Cat:

TIP#:

County:

Route: Job No.:

Length:

Sec Cat:

TIP#:

County:

Job No.: Length:

Sec Cat:

TIP#:

Route:

Preventive Maint

St. Louis

St. Louis

IS 44

0.10

613015

IS 44

0.41

612423

5539-12

Fund Cat: Major Projects & Emerging Needs

Fund Cat: Major Projects & Emerging Needs

System Expansion

5536-12

Systems Operations

MPO: Y

MPO: Y

Awd Date:

design/build project.

Awd Date:

Awd Date:

Repair slide near Rock Hill Road.

2013-2017 Highway and Bridge Construction Schedule

Three percent project growth factor compounded annually is applied to right-of-way and construction costs in program years 2, 3, 4, and 5.

2015 Anticipated Fed Cat:

Fall 13 Anticipated Fed Cat:

2015 Anticipated Fed Cat:

Construct flyover ramp from southbound Rte. 141 to eastbound I-44. Potential

Future Cost:

Future Cost:

P.O. Box 270 Jefferson City, MO 65102

STATE FISCAL YEAR PROJECT BUDGETING

0

733

10,244

0

0

40

0

0

0

FFOS:

R/W·

FFOS:

R/W:

FFOS:

Payments:

Payments:

Engineering:

Construction:

550

300

20

Payments:

Engineering:

Construction:

1.604

11.82

862

0

0

0

47

0

0

755

0

0

0

0

0

No inflation is applied to the Funding From Other Sources (FFOS) or Payments. 7/2012- 7/2013- 7/2014- 7/2015- 7/2016-Engineering includes PE costs, CE costs and R/W incidentals. 6/2013 6/2015 6/2016 6/2017 Prior Prog. 6/2014 County: St. Louis Bridge improvements from Mraz overpass to Rte. 141. Project includes bridges A3638, Engineering: 150 148 Route: **IS 44** A3856, A0775, and A3998. Job No.: 612168 R/W: Length: 2.42 MPO: Y Construction: 2,139 0 Fund Cat: Taking Care Of System AC-State: 2.062 State: 230 Local: FFOS: 0 0 0 Preventive Maint I/M Awd Date: 2014 Anticipated Fed Cat: Payments: 0 TIP #: 4420A-10 Estimate Total 2,442 Future Cost: St. Louis Pavement improvements from the Franklin County line to east of Six Flags Road. County: 90 206 0 0 0 Engineering: **IS 44** Route: 612278 R/W: Job No.: 3.33 MPO: Y Length: Construction: 1,503 0 Fund Cat: Statewide Interstate And Major Bridge AC-State: 1,539 State: 170 Local: FFOS: Rehab And Reconst Winter 13 I/M Sec Cat: Awd Date: Anticipated Fed Cat: Payments: 0 TIP#: 5179E-13 Future Cost: Estimate Total 1,799 County: St. Louis Pavement improvements from west of I-270 to west of Bowles Avenue. 10 45 114 30 0 Engineering: **IS 44** Route: Job No.: 612417 R/W: 0 0 3.09 MPO: Y Length: 1,405 0 0 Construction: Fund Cat: Taking Care Of System AC-State: 1.434 State: 160 Local:

I/M

AC-State: 9.022

AC-State:

690

S.T.P.

Estimate Total:

State: 2.255 Local:

Estimate Total:

Federal Oversight

State: 172 Local:

 ${}^{\star}\text{ Subject to the approval of the Transportation Improvement Plan by the governing Metropolitan Planning Organization.}\\$

Future Cost:

Jun-25-2012 Section 4 - 17 District St. Louis TMA Dollars in Thousands

Estimate Total



TIP#:

5538-12

2013-2017 Highway and Bridge Construction Schedule

P.O. Box 270 Jefferson City, MO 65102

0

Construction contingency applied to construction cost in the year the project is awarded. Three percent project growth factor compounded annually is applied to right-of-way and construction costs in program years 2, 3, 4, and 5. STATE FISCAL YEAR PROJECT BUDGETING No inflation is applied to the Funding From Other Sources (FFOS) or Payments. 7/2012- 7/2013- 7/2014- 7/2015- 7/2016-Engineering includes PE costs, CE costs and R/W incidentals. 6/2013 Prior Prog. 6/2014 6/2015 6/2016 6/2017 County: St. Louis Interchange improvements from northbound 141 to westbound I-44. 20 200 340 Engineering: Route: **IS 44** Job No.: 613019 R/W: Length: 0.41 MPO: Y Construction: 0 3,787 0 Fund Cat: Major Projects & Emerging Needs AC-State: **3.478** State: 869 Local: FFOS: 0 A 0 N.H.S. **System Expansion** Awd Date: 2015 Anticipated Fed Cat: Payments: 0 Estimate Total 4.34 TIP #: Future Cost: St. Louis Removal of the remainder of the bridge over the Meramec River. Project involves bridge County: Engineering: 1 1 10 31 OR 44 Route: J0421. 6P2306B R/W: Job No.: 0 0.10 MPO: Y Length: 344 Construction: 0 Fund Cat: Statewide Interstate And Major Bridge AC-State: 350 State: 38 Local: FFOS: 2017 Anticipated Fed Cat: I/M Sec Cat: Rehab And Reconst Awd Date: Payments: 0 TIP#: Future Cost: Estimate Total 388 County: St. Louis Pavement improvements at Antire Road. 95 39 0 5 0 Engineering: **OR 44** Route: Job No.: 6P2313 R/W: 0 2.86 MPO: Y Length: 517 0 Construction: Fund Cat: Taking Care Of System AC-State: 449 State: 112 Local: 0 0 FFOS: 0 Sec Cat: Low Type Resurfacing Awd Date: 2014 Anticipated Fed Cat: S.T.P. Payments: 656 TIP#: 5306E-11 Future Cost: Estimate Total: St. Louis ITS operation and expansion from Allenton Road/Six Flags exit to Rte. 50. County: 370 0 Engineering: 10 228 0 **IS 44** Route: Job No.: 602039 R/W· Length: 14.43 MPO: Y Construction: 3,265 **701** Local: Fund Cat: Taking Care Of System AC-State: 2,802 State: FFOS: 0 0 Sec Cat: **Systems Operations** Awd Date: 2014 Anticipated Fed Cat: S.T.P. Payments: 0 TIP#: 4762-11 Estimate Total: 3,873 Future Cost: St. Louis Pavement improvements from Rte. 340 to Rte. JJ. County: 10 100 100 376 0 Engineering: Route: IS 64 612381 0 R/W: 0 Job No.: 6.36 MPO: Y Length: Construction: 4,458 Fund Cat: Statewide Interstate And Major Bridge AC-State: **4.530** State: 504 Local: FFOS: 0 0 0 I/M Sec Cat: Preventive Maint Awd Date: 2015 Anticipated Fed Cat:

Future Cost:

Estimate Total

Payments:

5.044

^{*} Subject to the approval of the Transportation Improvement Plan by the governing Metropolitan Planning Organization.



P.O. Box 270 Jefferson City, MO 65102

Construction contingency applied to construction cost in the year the project is awarded. Three percent project growth factor compounded annually is applied to right-of-way and construction costs in program years 2, 3, 4, and 5. STATE FISCAL YEAR PROJECT BUDGETING No inflation is applied to the Funding From Other Sources (FFOS) or Payments. 7/2012- 7/2013- 7/2014- 7/2015- 7/2016-Engineering includes PE costs, CE costs and R/W incidentals. 6/2015 6/2016 6/2017 **Prior Prog** 6/2013 6/2014 County: St. Louis Add lanes from Rte. 340 to I-270. 1,540 1,458 0 Engineering: 200 Route: IS 64 Job No.: 612434 R/W: Length: 6.11 MPO: Y Construction: 21,260 0 Fund Cat: Major Projects & Emerging Needs AC-State: 18,334 State: 4,584 Local: FFOS: 0 0 0 **Systems Operations** Federal Oversight Awd Date: 2014 Anticipated Fed Cat: N.H.S. Payments: 0 TIP #: 5310-11 Estimate Total 24,458 Future Cost: St. Louis Construct new Boone Bridge over the Missouri River. Design/build project. Project County: 5,550 805 0 0 0 Engineering: IS 64 involves bridge J1000. Route: 6P1436 R/W: 1.300 Job No.: 2.02 MPO: Y Length: Construction: 61,480 63,324 Fund Cat: Statewide Interstate And Major Bridge AC-State: 100,487 State: **25.122** Local: FFOS: Rehab And Reconst Awd Date: 2013 Anticipated Fed Cat: Federal Oversight Sec Cat: Bridge Payments: 0 TIP#: 4774-08 Future Cost: Estimate Total 132,459 County: St. Louis Pavement improvements from I-270 to Norfolk Southern Railroad. 675 10 101 10 0 Engineering: **US 67** Route: Job No.: 6S1957 R/W: 0 0 2.00 MPO: Y Length: 1,407 0 0 Construction: Fund Cat: Taking Care Of System AC-State: **1.223** State: **305** Local: 0 0 0 FFOS: Sec Cat: **Preventive Maint** Awd Date: 2015 Anticipated Fed Cat: S.T.P. Payments: 2,203 TIP#: 44120-12 Future Cost: Estimate Total: St. Louis Bridge improvements at the I-270 directional interchanges. Project includes bridges County: 620 767 Engineering: 200 350 0 IS 70 A3749, A3750, A3752, A3753, A3743, A3744, A3746, A3747, A0180N, A0180S, A3745, Route: Job No.: 612232 A3748, A3765, A3729 and A3787. R/W· 0 Length: 3.51 MPO: Y Construction: 10,318 Fund Cat: Statewide Interstate And Major Bridge AC-State: 10.471 State: **1.164** Local: FFOS: 0 0 Awd Date: 2015 Anticipated Fed Cat: I/M Federal Oversight Sec Cat: Rehab And Reconst Payments: 0 TIP#: 4919D-13 Future Cost: Estimate Total: 12,255 St. Louis County: Pavement improvements from Fee Fee Road to east of I-170. 80 75 75 227 0 Engineering: IS 70 Route: 612383 0 R/W: 0 Job No.: 4.23 MPO: Y Length: Construction: 2,733 Fund Cat: Statewide Interstate And Major Bridge AC-State: **2.798** State: 312 Local: FFOS: 0 0 0 I/M Sec Cat: **Preventive Maint** Awd Date: 2015 Anticipated Fed Cat: Payments: TIP#: 5540-12 Future Cost: Estimate Total 3.190

Jun-25-2012 Section 4 - 19 District St. Louis TMA Dollars in Thousands

^{*} Subject to the approval of the Transportation Improvement Plan by the governing Metropolitan Planning Organization.



P.O. Box 270 Jefferson City, MO 65102

Construction contingency applied to construction cost in the year the project is awarded. Three percent project growth factor compounded annually is applied to right-of-way and construction costs in program years 2, 3, 4, and 5. STATE FISCAL YEAR PROJECT BUDGETING No inflation is applied to the Funding From Other Sources (FFOS) or Payments. 7/2012- 7/2013- 7/2014- 7/2015- 7/2016-Engineering includes PE costs, CE costs and R/W incidentals. 6/2013 6/2015 6/2016 6/2017 **Prior Prog** 6/2014 County: St. Louis Pavement improvements from Rte. 180 to Rte. 67 and on Rte. 180 from west of I-270 to Engineering: 165 109 0 Route: RT B McKelvey Road. Job No.: 6S2229 R/W: Length: 2.89 MPO: Y Construction: 1,441 0 0 Fund Cat: Taking Care Of System AC-State: 1.240 State: 310 Local: FFOS: 0 0 0 0 Rehab And Reconst S.T.P. Awd Date: **Spring 13** Anticipated Fed Cat: Payments: 0 TIP #: 4411W-11 Estimate Total 1,715 Future Cost: St. Louis Pavement improvements from Rte. 67 to I-170. County: 10 10 151 0 Engineering: RT D Route: 6S3006 R/W: Job No.: 0 0 0 MPO: Y Length: 3.26 Construction: 0 1,556 0 Fund Cat: Taking Care Of System AC-State: 1,382 State: 345 Local: FFOS: 0 Awd Date: N.H.S. Sec Cat: Preventive Maint 2015 Anticipated Fed Cat: Payments: 0 TIP#: Future Cost: Estimate Total 1.727 County: St. Louis Add eastbound auxiliary lane from Schuetz Road to Ball Drive. 85 10 10 0 Engineering: RT D Route: 6S3008 Job No.: R/W: 0 0 0.51 MPO: Y Length: 1,157 0 0 Construction: Fund Cat: Major Projects & Emerging Needs AC-State: 1.010 State: **252** Local: 0 0 0 FFOS: Sec Cat: **System Expansion** Awd Date: 2015 Anticipated Fed Cat: N.H.S. Payments: TIP#: Future Cost: 1.262 Estimate Total St. Louis Pavement improvements from West Florissant Road to Woodrow Avenue. County: 45 10 0 Engineering: 46 0 RT U Route: Job No.: 6S2432 R/W· Length: 2.29 MPO: Y Construction: 538 Fund Cat: Taking Care Of System AC-State: 475 State: 119 Local: FFOS: 0 0 0 Sec Cat: **Preventive Maint** Awd Date: 2014 Anticipated Fed Cat: S.T.P. Payments: 0 TIP#: 5516-14 Future Cost: Estimate Total: Create Bus Rapid Transit (BRT) and High Occupancy Vehicle (HOV) lanes on various St. Louis County: 20 10 10 710 0 Engineering: Route: Various routes in St. Louis County. 6I2415B 0 R/W: 0 Job No.: 0.00 Length: MPO: Y Construction: 10,821 Fund Cat: Major Projects & Emerging Needs AC-State: 9,241 State: 2.310 Local: FFOS: 0 0 0 2015 Anticipated Fed Cat: S.T.P. Sec Cat: **Systems Operations** Awd Date: 0 Payments: TIP#: 5517B-13 Future Cost: Estimate Total 11,571

Jun-25-2012 Section 4 - 20 District St. Louis TMA Dollars in Thousands

^{*} Subject to the approval of the Transportation Improvement Plan by the governing Metropolitan Planning Organization.



P.O. Box 270 Jefferson City, MO 65102

Construction contingency applied to construction cost in the year the project is awarded. Three percent project growth factor compounded annually is applied to right-of-way and construction costs in program years 2, 3, 4, and 5. STATE FISCAL YEAR PROJECT BUDGETING No inflation is applied to the Funding From Other Sources (FFOS) or Payments. 7/2012- 7/2013- 7/2014- 7/2015- 7/2016-Engineering includes PE costs, CE costs and R/W incidentals. Prior Prog. 6/2013 6/2014 6/2015 6/2016 6/2017 County: St. Louis City Pavement and pedestrian improvements from the St. Louis City limits to Spring Avenue. 70 145 0 Engineering: Route: MO 100 Job No.: 6P2236 R/W: Length: 4.04 MPO: Y Construction: 2,033 0 0 Fund Cat: Taking Care Of System AC-State: 1.742 State: 436 Local: FFOS: 0 0 0 Preventive Maint Sec Cat: Awd Date: Winter 13 Anticipated Fed Cat: S.T.P. Payments: 0 TIP #: 4411Y-11 Future Cost: 2,248 Estimate Total: St. Louis City Pavement and ADA facilities improvements from Spring Avenue east to I-55. County: 5 20 108 0 Engineering: MO 100 Route: 6S1823 R/W: 0 0 0 Job No.: 2.75 MPO: Y Length: Construction: 0 1,064 Fund Cat: Taking Care Of System State: 240 Local: FFOS: 0 Awd Date: 2015 Anticipated Fed Cat: S.T.P. Sec Cat: Preventive Maint 0 Payments: TIP#: 4186L-09 Future Cost: Estimate Total 1.19 County: St. Louis City Signal, lighting and ADA facilities improvements at Morganford Road and Kingshighway 55 100 20 40 0 Engineering: MO 30 Route: Blvd. Job No.: 6P2289 R/W: 0 0 0.20 MPO: Y Length: 1,088 0 Construction: Fund Cat: Safety Fed: **1,123** State: 125 Local: 0 FFOS: 0 0 Sec Cat: Safety Awd Date: 2015 Anticipated Fed Cat: Safety Payments: TIP#: 4761H-12 1.303 Future Cost: Estimate Total St. Louis City Signal, lighting and ADA facilities improvements at Arsenal Avenue and Chippewa Blvd. County: 55 Engineering: 20 20 64 0 **MO 30** Route: Job No.: 6P2290 R/W· 0 Length: 0.20 MPO: Y Construction: 683 Fed: 709 State: 78 Local: Fund Cat: Safety FFOS: 0 0 Sec Cat: Safety Awd Date: 2015 Anticipated Fed Cat: Safety Payments: 0 TIP#: 4761I-12 Estimate Total: Future Cost: St. Louis City Pavement improvements from St. Louis City limits to I-55. County: 125 125 0 0 0 Engineering: MO 30 Route: 6P2365 R/W: Job No.: Length: 5.69 MPO: Y Construction: 1,746 Fund Cat: Taking Care Of System AC-State: **1.497** State: 374 Local: FFOS: 0 0 0 0 **Preventive Maint** Sec Cat: Awd Date: Winter 13 Anticipated Fed Cat: N.H.S. 0 Payments: TIP#: 5381-13 Future Cost: Estimate Total 1.996

Jun-25-2012 Section 4 - 21 District St. Louis TMA Dollars in Thousands

^{*} Subject to the approval of the Transportation Improvement Plan by the governing Metropolitan Planning Organization.



P.O. Box 270 Jefferson City, MO 65102

Construction contingency applied to construction cost in the year the project is awarded. Three percent project growth factor compounded annually is applied to right-of-way and construction costs in program years 2, 3, 4, and 5. STATE FISCAL YEAR PROJECT BUDGETING No inflation is applied to the Funding From Other Sources (FFOS) or Payments. 7/2012- 7/2013- 7/2014- 7/2015- 7/2016-Engineering includes PE costs, CE costs and R/W incidentals. 6/2013 6/2015 6/2016 6/2017 Prior Prog. 6/2014 St. Louis City Pavement and ADA facilities improvements from the St. Louis City limits to Broadway 75 206 0 Engineering: Route: MO 366 Job No.: 6S2234 R/W: Length: 5.10 MPO: Y 2,926 Construction: 0 0 Fund Cat: Taking Care Of System AC-State: **2.506** State: **626** Local: FFOS: 0 0 0 Preventive Maint Winter 13 Anticipated Fed Cat: Awd Date: S.T.P. Payments: TIP #: Future Cost: 3,20 4411AB-11 Estimate Total: St. Louis City Pavement improvements from 3rd Street Viaduct to 4500 South Broadway. County: 170 60 194 0 0 Engineering: IS 55 Route: 6I2125 R/W: Job No.: 0 0 4.40 MPO: Y Length: Construction: 2.316 0 Fund Cat: Statewide Interstate And Major Bridge AC-State: 2,313 State: 257 Local: FFOS: 0 2014 Anticipated Fed Cat: I/M Sec Cat: Preventive Maint Awd Date: Payments: 0 TIP#: 4411I-11 Future Cost: Estimate Total 2,740 County: St. Louis City Replace lighting on double deck structure and Poplar Street Bridge from east of 6,133 0 0 178 0 Engineering: IS 64 Kingshighway to Poplar Street Bridge, Project involves bridges A15017, A15172 and Route: Job No.: 610985 A15231. R/W: 3,458 3.52 MPO: Y Length: 2,455 0 0 Construction: Fund Cat: Taking Care Of System AC-State: 2.369 State: **264** Local: 0 0 0 FFOS: Sec Cat: Rehab And Reconst Awd Date: Fall 12 Anticipated Fed Cat: I/M Payments: 0 420-94 12,224 TIP#: Future Cost: Estimate Total: Replace Newstead Ave., Tower Grove Ave., Taylor Ave. and Boyle Ave. bridges, St. Louis City County: 1,793 0 Engineering: 1,485 0 0 pavement improvements, auxiliary lanes at Tower Grove Ave. and add ramps from Route: IS 64 Kingshighway to Sarah St. Washington Univ. Medical Center - \$9.75 million and Cost R/W· 600 6I1248 Job No.: Share funds - \$8 million. 22,558 Construction: 0.92 MPO: Y Length: Fund Cat: Major Projects & Emerging Needs State: 297 Local: 9,400 AC-State: 14.346 FFOS: 600 17,150 0 0 0 Fall 12 Anticipated Fed Cat: Sec Cat: **System Expansion** Awd Date: **S.T.P.** Federal Oversight Payments: 0 4853-08 TIP#: Future Cost: Estimate Total 26,436 St. Louis City County: Bridge improvements at Jefferson Avenue. Project involves bridge A0839R. 480 402 0 0 0 Engineering: IS 64 Route: 6I1897 R/W: Job No.: 0.47 MPO: Y Length: Construction: 5,964 Fund Cat: Taking Care Of System Fed: 5.093 State: 1.273 Local: FFOS: 0 0 0 Awd Date: Winter 13 Anticipated Fed Cat: **Bridge** Federal Oversight Sec Cat: Rehab And Reconst 0 Payments: TIP#: 4208G-06 Future Cost: Estimate Total 6.846

^{*} Subject to the approval of the Transportation Improvement Plan by the governing Metropolitan Planning Organization.



P.O. Box 270 Jefferson City, MO 65102

Construction contingency applied to construction cost in the year the project is awarded. Three percent project growth factor compounded annually is applied to right-of-way and construction costs in program years 2, 3, 4, and 5. STATE FISCAL YEAR PROJECT BUDGETING No inflation is applied to the Funding From Other Sources (FFOS) or Payments. 7/2012- 7/2013- 7/2014- 7/2015- 7/2016-Engineering includes PE costs, CE costs and R/W incidentals. **Prior Prog** 6/2013 6/2014 6/2015 6/2016 6/2017 County: St. Louis City Reconstruction of the Poplar Street Bridge interchange. Project involves bridges A1501, 25 4,575 3,070 0 Engineering: Route: IS 64 A1502, A1503, A1504 and A1505. Job No.: 6I2377B R/W: 1,000 1.33 Length: MPO: Y Construction: 46,216 0 Fund Cat: Statewide Interstate And Major Bridge AC-State: 49,373 State: 5,488 Local: FFOS: A 0 0 0 I/M Federal Oversight Rehab And Reconst Awd Date: Fall 13 Anticipated Fed Cat: Payments: 0 TIP#: 5479B-12 54,886 Future Cost: Estimate Total St. Louis City Bridge improvements from east of Sarah Street to east of Vandeventer Avenue (eastbound County: Engineering: 35 35 74 0 IS 64 only). Project involves bridge L0667. Route: 613016 Job No.: R/W: 0 0 0 0.27 MPO: Y Length: Construction: 0 1.068 0 Fund Cat: Taking Care Of System 969 State: 243 Local: FFOS: 0 Awd Date: 2015 Anticipated Fed Cat: Sec Cat: Rehab And Reconst Bridge Payments: 0 TIP#: Future Cost: Estimate Total 1.212 County: St. Louis City Pavement improvements from Branch Street to Cole Street Viaduct. 46 0 40 45 0 Engineering: IS 70 Route: Job No.: 612379 R/W: 0 1.59 MPO: Y Length: 525 0 Construction: Fund Cat: Statewide Interstate And Major Bridge AC-State: 548 State: 62 Local: 0 0 FFOS: 0 Sec Cat: Rehab And Reconst Awd Date: Summer 13 Anticipated Fed Cat: I/M Payments: TIP#: 5519-14 Estimate Total: Future Cost: St. Louis City Infrastructure improvements related to Jefferson National Expansion Memorial Park on County: Engineering: 2,300 0 660 1,450 0 IS 70 Memorial Drive from Illinois ramps to Washington Avenue and on I-70 from Poplar Route: Job No.: 612413 Street Bridge to Broadway, Project involves bridges A1510, A1511, A1512 and A1513. R/W· 100 Length: 1.65 MPO: Y Construction: 21,527 AC-State: 18,990 State: 4.747 Local: Fund Cat: Major Projects & Emerging Needs FFOS: 0 0 0 Fall 13 Anticipated Fed Cat: **S.T.P.** Federal Oversight Sec Cat: Rehab And Reconst Awd Date: Payments: 0 TIP#: 5513-14 26,03 Future Cost: Estimate Total: Rebuild I-70 ramps to/from Washington Ave. and city street improvements from St. Louis City County: 1,500 25 1.036 0 0 Engineering: Washington Ave. to MLK Bridge. Infrastructure improvements related to Jefferson Route: IS 70 National Expansion Memorial Park, Public Lands earmark funds up to \$2 M and TIGER R/W: 0 Job No.: 6I2413B Grant up to \$20 M. Construction: 15,688 0.22 MPO: Y Length: Fund Cat: Major Projects & Emerging Needs AC-State: 13.399 State: 3,350 Local: FFOS: 0 15,231 0 0 Rehab And Reconst Federal Oversight Sec Cat: Awd Date: Fall 13 Anticipated Fed Cat: 0 Payments: TIP#: Future Cost: Estimate Total: 18,249

Jun-25-2012 Section 4 - 23 District St. Louis TMA Dollars in Thousands

^{*} Subject to the approval of the Transportation Improvement Plan by the governing Metropolitan Planning Organization.



TIP#:

2013-2017 Highway and Bridge Construction Schedule

P.O. Box 270 Jefferson City, MO 65102

0

Construction contingency applied to construction cost in the year the project is awarded. Three percent project growth factor compounded annually is applied to right-of-way and construction costs in program years 2, 3, 4, and 5. STATE FISCAL YEAR PROJECT BUDGETING No inflation is applied to the Funding From Other Sources (FFOS) or Payments. 7/2012- 7/2013- 7/2014- 7/2015- 7/2016-Engineering includes PE costs, CE costs and R/W incidentals. 6/2013 **Prior Prog** 6/2014 6/2015 6/2016 6/2017 County: St. Louis City Safety and signal improvements at 14th Street, Jefferson Street, Martin Luther King 160 20 30 127 Engineering: Route: RT D Drive and Pendleton. Job No.: 6S2212 R/W: Length: 0.40 MPO: Y Construction: 0 1,204 0 Fund Cat: Taking Care Of System AC-State: 1.105 State: 276 Local: FFOS: 0 A 0 **Systems Operations** Awd Date: 2015 Anticipated Fed Cat: S.T.P. Payments: TIP #: 4421H-10 1,541 Future Cost: Estimate Total St. Louis City Signal, lighting and ADA facilities improvements at Hamilton Avenue, Goodfellow Blvd., County: 160 20 30 127 0 Engineering: RT D and Whittier Street and Rte. 115 at Goodfellow Blvd. Route: 6S2213 R/W: Job No.: 0 0 0 0.40 MPO: Y Length: Construction: 0 1,204 0 Fund Cat: Taking Care Of System AC-State: 1,105 State: 276 Local: FFOS: Awd Date: S.T.P. Sec Cat: **Systems Operations** 2015 Anticipated Fed Cat: Payments: 0 TIP#: 4421I-10 Future Cost: Estimate Total 1.541 County: St. Louis City Signal, lighting and ADA facilities improvements at Skinker Parkway, Hodiamont Avenue 70 0 65 0 0 Engineering: RT D and Union Blvd. Route: Job No.: 6S2242 R/W: Length: 0.15 MPO: Y 666 0 0 Construction: Fund Cat: Safety Fed: 657 State: 74 Local: 0 0 0 FFOS: 0 Sec Cat: Urban Safety Awd Date: Fall 12 Anticipated Fed Cat: Safety Payments: 0 TIP#: 4760F-11 Future Cost: Estimate Total Various County: Job Order Contracting for pavement repair (concrete) at various interstate locations in 43 0 Engineering: 0 0 Various Route: the St. Louis metro area. Job No.: 2I2165K R/W· Length: 0.00 MPO: Y Construction: 600 Fund Cat: Statewide Interstate And Major Bridge Fed: State: 643 Local: FFOS: 0 0 Sec Cat: **Preventive Maint** Awd Date: Winter 13 Anticipated Fed Cat: State Payments: 0 TIP#: Future Cost: Estimate Total: County: Various Job Order Contracting for payement repair (asphalt) at various interstate locations in 43 0 0 0 Engineering: Route: Various Franklin and Jefferson Counties. 2I2165L 0 R/W: Job No.: MPO: Y Length: 0.00 Construction: 600 Fund Cat: Statewide Interstate And Major Bridge State: 643 Local: FFOS: 0 0 0 0 **Preventive Maint** Sec Cat: Awd Date: Winter 13 Anticipated Fed Cat: State

Future Cost:

Jun-25-2012 Section 4 - 24 District St. Louis TMA Dollars in Thousands

Estimate Total

Payments:

643

^{*} Subject to the approval of the Transportation Improvement Plan by the governing Metropolitan Planning Organization.



P.O. Box 270 Jefferson City, MO 65102

STATE FISCAL YEAR PROJECT BUDGETING

Construction contingency applied to construction cost in the year the project is awarded. Three percent project growth factor compounded annually is applied to right-of-way and construction costs in program years 2, 3, 4, and 5.

No inflation is applied to the Funding From Other Sources (FFOS) or Payments.

	nt project growth factor				na construction (osts in program	ycars 2	, 5, 4, and 5.	SIAILI		EAK PKU			
	is applied to the Funding includes PE costs, CE o			r Payments.					Prior Prog.	7/2012- 6/2013	7/2013- 6/2014	7/2014- 6/2015	7/2015- 6/2016	
County: Route:	Various Various	Job Order Contr and St. Louis Co		ment repair (asph ouis City.	alt) at various loc	ations in St. Cha	rles	Engineering:	0	57	0	0	0	
Job No.:	2I2165M							R/W:	0	0	0	0	0	
Length:	0.00 MPO:			_				Construction:	0	800	0	0	0	
Fund Cat:	Statewide Interstate A	•		Fe		: 857 Local:	0	FFOS:	0	0	0	0	0	
Sec Cat:	Preventive Maint	Awd Date:		Anticipated Fed C				D	0			0	0	
TIP #:			Future Cos			ate Total:	857	Payments:	۷	0	0	0	0	
County: Various Job Order Contracting for guard cable repair on various routes and locations in the St. Route: Various Louis District.							St.	Engineering:	0	41	0	0	0	
Job No.:	613003	Louis District.						R/W:	0	0	0	0	0	
Length:	0.00 MPO:	Y						Construction:	0	531	0	0	0	
Fund Cat:	Taking Care Of System	m		Fe	ed: 0 State	: 572 Local:	0							
Sec Cat:	Routine Maintenance	Awd Date:	Spring 13	Anticipated Fed Ca	at: State			FFOS:	0	0	0	0	0	
TIP#:			Future Cos	t: 0	Estim	ate Total:	572	Payments:	0	0	0	0	0	
County: Various Job Order Contracting for fence repair on various routes and locations in the St. Louis							Engineering:	0	31	0	0	0		
Route: Job No.:	Various 6I3004	District.						R/W:	ا	0	0	0	0	
Length:	0.00 MPO:	V							Ĭ			0	0	
Fund Cat:	Taking Care Of System			Fe	ed: 0 State	: 415 Local:	0	Construction:	0	384	0	0	0	
Sec Cat:	Routine Maintenance	Awd Date:	Spring 13	Anticipated Fed Ca				FFOS:	0	0	0	0	0	
TIP#:			Future Cos			ate Total:	415	Payments:	0	0	0	0	0	
County:	Various	Job Order Contr	acting for guar	drail repair at var	ious routes and v	arious locations		Engineering:	0	33	0	0	0	
Route:	Various	throughout Fran							ال			0	0	
Job No.:	613005	*7						R/W:	0	0	0	0	0	
Length:	0.00 MPO:			E-	.l. 0 C4-4-	. 446 I1.	0	Construction:	0	413	0	0	0	
Fund Cat:	Taking Care Of System		C	Fe		: 446 Local:	U	FFOS:	0	0	0	0	0	
Sec Cat: TIP #:	Routine Maintenance	Awd Date:	Spring 13 Future Cos	Anticipated Fed Ca		ate Total:	446	Payments:	0	0	0	0	0	
	¥7 •	X101 G 4					440	-	٧					
County: Route:	Various Various	Job Order Contr throughout St. L		drail repair on var d St. Louis City.	rious routes and v	arious locations		Engineering:	0	62	0	0	0	
Job No.:	6I3012							R/W:	0	0	0	0	0	
Length:	0.00 MPO:	Y						Construction:	0	825	0	0	0	
Fund Cat:	Taking Care Of System	m		Fe	ed: 0 State	: 887 Local:	0	FFOS:	0	0	0	0	0	
Sec Cat:	Routine Maintenance	Awd Date:	Spring 13	Anticipated Fed Ca	at: State				Ĭ			v	v	
TIP#:			Future Cos	t: 0	Estim	ate Total:	887	Payments:	0	0	0	0	0	

^{*} Subject to the approval of the Transportation Improvement Plan by the governing Metropolitan Planning Organization.

Jun-25-2012 Section 4 - 25 **District St. Louis TMA Dollars in Thousands**

Jefferson City, MO 65102

STATE FISCAL YEAR PROJECT BUDGETING



2013-2017 Highway and Bridge Construction Schedule

P.O. Box 270

Construction contingency applied to construction cost in the year the project is awarded.

Three percent project growth factor compounded annually is applied to right-of-way and construction costs in program years 2, 3, 4, and 5. No inflation is applied to the Funding From Other Sources (FFOS) or Payments.

7/2012- 7/2013- 7/2014- 7/2015- 7/2016-Engineering includes PE costs, CE costs and R/W incidentals. 6/2013 Prior Prog. 6/2014 6/2015 6/2016 6/2017 County: Various Job Order Contracting for pavement improvements (non-interstate/asphalt) at various 37 0 Engineering: Route: Various locations in the St. Louis District. Job No.: 6P2353 R/W: Length: 0.00 MPO: Y Construction: 510 0 0 Fund Cat: Taking Care Of System Fed: State: 547 Local: FFOS: 0 0 0 0 Preventive Maint Anticipated Fed Cat: Awd Date: Winter 13 Payments: 0 TIP #: 5370-13 Future Cost: Estimate Total Various Job Order Contracting for pavement improvements (non-interstate/concrete) at various County: 37 0 0 0 Engineering: Various locations in the St. Louis District. Route: 6P2353B Job No.: R/W: 0.00 MPO: Y Length: Construction: 510 0 0 Fund Cat: Taking Care Of System Fed: State: 547 Local: FFOS: Winter 13 Anticipated Fed Cat: State Sec Cat: Preventive Maint Awd Date: Payments: 0 TIP#: 5371-13 Future Cost: Estimate Total County: Various Job Order Contracting for bridge maintenance on various routes in the St. Louis District. 25 160 0 5 0 Engineering: Job Order contracting is programmed for 2 years. Route: Various Job No.: 6P2354 R/W: 0 0.00MPO: Y Length: 2,101 0 Construction: Fund Cat: Taking Care Of System Fed: State: 2,266 Local: 0 0 FFOS: 0 Sec Cat: **Preventive Maint** Awd Date: 2014 Anticipated Fed Cat: State Payments: 0 TIP#: 5372-12 2,291 Future Cost: Estimate Total Various County: Job Order Contracting for bridge maintenance on various routes in the St. Louis District. 25 0 Engineering: 75 0 0 Various Route: Job No.: 6P2355 R/W· Length: 0.00 MPO: Y 1,020 Construction: Fund Cat: Taking Care Of System Fed: State: 1,095 Local: FFOS: 0 0 0 Sec Cat: **Preventive Maint** Awd Date: Summer 12 Anticipated Fed Cat: State Payments: 0 TIP#: 5373-13 Future Cost: Estimate Total: 1.120 ITS improvements on various routes in St. Louis City and St. Louis, St. Charles and Various County: 207 103 0 0 0 Engineering: Franklin Counties, Maximum CMAO funds \$1,522,090. Route: Various 6P2406 R/W: Job No.: MPO: Y Length: 0.00 Construction: 1,930 Fund Cat: Major Projects & Emerging Needs Fed: 1.626 State: 407 Local: FFOS: 0 0 1,522 0 Awd Date: Summer 12 Anticipated Fed Cat: Sec Cat: **Systems Operations** 0 Payments: TIP#: 5425-12 Future Cost: Estimate Total 2,240

Jun-25-2012 Section 4 - 26 District St. Louis TMA Dollars in Thousands

^{*} Subject to the approval of the Transportation Improvement Plan by the governing Metropolitan Planning Organization.



P.O. Box 270 Jefferson City, MO 65102

Construction contingency applied to construction cost in the year the project is awarded. Three percent project growth factor compounded annually is applied to right-of-way and construction costs in program years 2, 3, 4, and 5. STATE FISCAL YEAR PROJECT BUDGETING No inflation is applied to the Funding From Other Sources (FFOS) or Payments. 7/2012- 7/2013- 7/2014- 7/2015- 7/2016-Engineering includes PE costs, CE costs and R/W incidentals. 6/2013 Prior Prog. 6/2014 6/2015 6/2016 6/2017 County: Various Job Order Contracting for pavement improvements (non-interstate/asphalt) at various 40 Engineering: Route: Various locations in the St. Louis District. Job No.: 6P2421 R/W: Length: 0.00 MPO: Y Construction: 525 0 Fund Cat: Taking Care Of System Fed: State: 566 Local: FFOS: 0 0 0 Preventive Maint Awd Date: 2014 Anticipated Fed Cat: State Payments: 0 TIP #: 5547-14 Future Cost: Estimate Total Various Job Order Contracting for pavement improvements (non-interstate/concrete) at various County: 40 0 0 Engineering: Various locations in the St. Louis District. Route: 6P2421B R/W: Job No.: 0 0.00 MPO: Y Length: Construction: 525 0 Fund Cat: Taking Care Of System Fed: 566 Local: FFOS: 0 Awd Date: 2014 Anticipated Fed Cat: Sec Cat: Preventive Maint State Payments: 0 TIP#: 5547B-14 Future Cost: Estimate Total 566 County: Various Bridge improvements at various locations. 10 1,954 1 1 Engineering: Route: Various Job No.: 6P2430 R/W: 0 0.00MPO: Y Length: 31,099 0 Construction: Fund Cat: Taking Care Of System Fed: **26,445** State: **6,611** Local: 0 0 FFOS: 0 Sec Cat: Rehab And Reconst Awd Date: 2016 Anticipated Fed Cat: **Bridge** Payments: 0 TIP#: 5548-16 Future Cost: 33.066 Estimate Total Various Job Order Contracting for pavement improvements (non-interstate/asphalt) at various County: Engineering: 1 40 0 Various locations in the St. Louis District. Route: Job No.: 6P3003 R/W· 0 Length: 0.00 MPO: Y Construction: 541 Fund Cat: Taking Care Of System Fed: State: 583 Local: FFOS: 0 0 Sec Cat: **Preventive Maint** Awd Date: 2015 Anticipated Fed Cat: State Future Cost: Payments: 0 TIP#: Estimate Total: County: Various Job Order Contracting for pavement improvements (non-interstate/concrete) at various 1 40 0 Engineering: Route: Various locations in the St. Louis District. 6P3003B 0 R/W: 0 Job No.: Length: 0.00 MPO: Y Construction: 541 Fund Cat: Taking Care Of System Fed: State: 583 Local: FFOS: 0 0 0 2015 Anticipated Fed Cat: Sec Cat: Preventive Maint Awd Date: State 0 Payments: TIP#: Future Cost: Estimate Total 583

Jun-25-2012 Section 4 - 27 District St. Louis TMA Dollars in Thousands

^{*} Subject to the approval of the Transportation Improvement Plan by the governing Metropolitan Planning Organization.





P.O. Box 270 Jefferson City, MO 65102

Construction contingency applied to construction cost in the year the project is awarded. Three percent project growth factor compounded annually is applied to right-of-way and construction costs in program years 2, 3, 4, and 5. STATE FISCAL YEAR PROJECT BUDGETING No inflation is applied to the Funding From Other Sources (FFOS) or Payments. 7/2012- 7/2013- 7/2014- 7/2015- 7/2016-Engineering includes PE costs, CE costs and R/W incidentals. 6/2013 6/2015 6/2016 6/2017 Prior Prog. 6/2014 County: Various Job Order Contracting for bridge maintenance on various routes in the St. Louis District. Engineering: 0 25 145 Route: Various Job No.: 6P3013 R/W: Length: 0.00 MPO: Y Construction: 0 2,229 Fund Cat: Taking Care Of System Fed: State: 2.399 Local: FFOS: 0 0 0 Preventive Maint 2016 Anticipated Fed Cat: State Awd Date: Payments: 0 TIP #: Estimate Total 2,399 Future Cost: Various Pavement improvements on minor routes in the St. Louis District. County: 5 5 355 0 Engineering: Various Route: 6S3010 R/W: 0 Job No.: 0 0 0.00 MPO: Y Length: Construction: 0 5,411 0 Fund Cat: Taking Care Of System AC-State: 4,621 State: 1,155 Local: FFOS: Awd Date: 2015 Anticipated Fed Cat: S.T.P. Sec Cat: Thin Lift Overlay Payments: 0 TIP #: Future Cost: Estimate Total 5,776 County: Various Improve guardrail on divided highway medians at various bridge locations within the St. 50 0 106 0 Engineering: Louis District. Funded by Open Container Program Funds. Route: Various Job No.: 9P2264C R/W: 0 0.00MPO: Y Length: 1,438 0 Construction: Fund Cat: Safety Fed: **1,434** State: 160 Local: 1.396 0 0 FFOS: 0 Sec Cat: Safety Awd Date: Fall 13 Anticipated Fed Cat: Safety Payments: 0 0 1,594 TIP#: Future Cost: Estimate Total Various County: Signing and striping improvements at various intersections in the St. Louis District. 8 0 Engineering: 17 0 Various Funding from Open Container funds. Route: Job No.: 9P2264P R/W· 0 Length: 0.00MPO: Y Construction: 190 21 Local: Fund Cat: Safety Fed: 194 State: FFOS: 0 184 0 0 Sec Cat: Safety Awd Date: Fall 13 Anticipated Fed Cat: Safety Payments: 0 TIP#: Future Cost: Estimate Total: 215

TMA

^{*} Subject to the approval of the Transportation Improvement Plan by the governing Metropolitan Planning Organization.

Jun-25-2012 Section 4 - 28 District St. Louis





P.O. Box 270 Jefferson City, MO 65102

Construction contingency applied to construction cost in the year the project is awarded. Three percent project growth factor compounded annually is applied to right-of-way and construction costs in program years 2, 3, 4, and 5.

No inflation is applied to the Funding From Other Sources (FFOS) or Payments.

Engineering includes PE costs, CE costs and R/W incidentals.

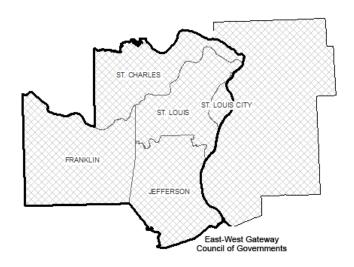
	STA	TE FISCA	L YEAR PI	ROJECT B	UDGETING	3
	Prior	7/2012-	7/2013-	7/2014-	7/2015-	7/2016-
	Prog.	6/2013	6/2014	6/2015	6/2016	6/2017
FFOS:	22,448	84,316	26,714	9,042	2,527	800
Total R/W:	44,627	3,725	1,319	80	0	0
Total Construction:	0	224,923	240,380	141,326	35,666	55,085
Paybacks:	0	0	0	0	0	0
Sub-Total:	44,627	228,648	241,699	141,406	35,666	55,085
Total Engineering:	40,912	19,111	14,625	10,695	2,293	3,387
Grand Total:	85,539	247,759	256,324	152,101	37,959	58,472
		2013	2014	2015	2016	2017
	State	32,495	48,075	27,641	9,490	10,856
	AC-State	150,939	204,065	96,209	29	46,816
	Local	38,677	0	28	0	800
Su	b-total State	222,111	252,140	123,878	9,519	58,472
Federal						
Sub-t	total Federal	25,648	4,184	28,223	28,440	0
G	Frand Total	247,759	256,324	152,101	37,959	58,472

Project Count: 139

^{*} Subject to the approval of the Transportation Improvement Plan by the governing Metropolitan Planning Organization.

PAYMENT PROJECTS





TMA

MoDOT's St Louis District

East-West Gateway Council of Governments

(Note: The following MoDOT projects are located inside the St Louis Metropolitan planning area boundary.)



TIP#:

2013-2017 Highway and Bridge Construction Schedule

P.O. Box 270 Jefferson City, MO 65102

Construction contingency applied to construction cost in the year the project is awarded. Three percent project growth factor compounded annually is applied to right-of-way and construction costs in program years 2, 3, 4, and 5. STATE FISCAL YEAR PROJECT BUDGETING No inflation is applied to the Funding From Other Sources (FFOS) or Payments. 7/2012- 7/2013- 7/2014- 7/2015- 7/2016-Engineering includes PE costs, CE costs and R/W incidentals. 6/2013 6/2015 6/2016 6/2017 Prior Prog. 6/2014 County: St. Charles Payment to IDOT for bridge improvements on the Clark Bridge. Project involves bridge Engineering: 0 Route: **US 67** A4278. Project will be let by IDOT. Job No.: 6P2385 R/W: Length: 0.20 MPO: Y Construction: 0 0 Fund Cat: Taking Care Of System Fed: State: 150 Local: FFOS: 0 0 0 State Rehab And Reconst Awd Date: N/A Anticipated Fed Cat: 150 Payments: 0 TIP #: 5549-13 150 Future Cost: Estimate Total St. Charles Payment to IDOT for bridge improvements on the Clark Bridge. Project involves bridge County: 0 0 0 Engineering: **US 67** A4278. Project will be let by IDOT. Route: 6P3012 R/W: Job No.: 0.20 MPO: Y Length: Construction: 0 0 Fund Cat: Statewide Interstate And Major Bridge 120 State: 30 Local: FFOS: Sec Cat: Preventive Maint Awd Date: N/A Anticipated Fed Cat: **Bridge** Payments: 150 TIP#: Future Cost: Estimate Total County: St. Charles Payback for the acceleration of 6I2412B from Cost Share Program to St. Charles County. 0 0 0 Engineering: IS 70 Maximum payback is \$3,334,406 in 2015. Route: Job No.: 6I2412C R/W: 1.30 MPO: Y Length: 0 0 Construction: Fund Cat: Major Projects & Emerging Needs Fed: State: 3.334 Local: 0 3.334 0 FFOS: Sec Cat: **Systems Operations** Awd Date: N/A Anticipated Fed Cat: State 3.334 Payments: TIP#: 5441C 3.334 Future Cost: Estimate Total: St. Charles Payback for the acceleration of 6U1028B from the Cost Share program to St. Charles County: 0 Engineering: 0 0 0 MO 364 County. Route: Job No.: 6U1028W R/W· Length: 0.00 MPO: Y Construction: Fund Cat: Amendment 3 State: 10,000 FFOS: 5,000 5,000 0 0 Sec Cat: **System Expansion** Awd Date: N/A Anticipated Fed Cat: State Future Cost: Payments: 5,000 5,000 TIP#: 6006W-13 10,000 Estimate Total: County: St. Charles Payback to city of O'Fallon for right of way on Page Ave. Phase 2. Payback will be 0 0 0 0 Engineering: included as part of MoDOT's contribution for 6U1028. Right of Way forward funded by Route: MO 364 6U1028Z the City of O'Fallon. 100% construction cost paid by the City of O'Fallon. R/W: Job No.: Length: 2.60 MPO: Y Construction: Fund Cat: Major Projects & Emerging Needs Fed: State: 8.835 Local: FFOS: 0 0 0 Sec Cat: System Expansion Awd Date: N/A Anticipated Fed Cat: State 0 8,835 Payments:

Future Cost:

Jun-25-2012 Section 4 - 1 **District St. Louis** TMA **Dollars in Thousands**

Estimate Total

8,835

^{*} Subject to the approval of the Transportation Improvement Plan by the governing Metropolitan Planning Organization.



P.O. Box 270 Jefferson City, MO 65102

Construction contingency applied to construction cost in the year the project is awarded. Three percent project growth factor compounded annually is applied to right-of-way and construction costs in program years 2, 3, 4, and 5. No inflation is applied to the Funding From Other Sources (FFOS) or Payments.

STATE FISCAL YEAR PROJECT BUDGETING 7/2012- 7/2013- 7/2014- 7/2015- 7/2016-6/2013 6/2014 6/2015 6/2016 6/2017

	Ingineering includes PE costs, CE costs and R/W incidentals.										6/2013	6/2014	6/2014-	6/2016	
County: Route: Job No.:	St. Louis IS 64 6Q2341C	ITS operations, MoDOT staff, equipment maintenance and Transportation Management Center (TMC) operations at the TMC building.							Engineering: R/W:	0	0	0	0	0	0
Length:	0.21 MPO:	Y									v	v	0	0	0
_	Major Projects & Em			Fed:	0	State:	830 Local:	0	Construction:	0	0	0	0	0	
Sec Cat:	Systems Operations	Awd Date:	N/A Anticipated	Fed Cat:	State	2			FFOS:	0	0	0	0	0	0
TIP#:	5291C-13		Future Cost:	0		Estimate	Total:	830	Payments:	0	830	0	0	0	0
County: St. Louis ITS operations, contract staffing and professional services at the Transportation Route: IS 64 Management Center (TMC) building.								Engineering:	0	0	0	0	0	0	
Job No.: Length:	6Q2341D 0.21 MPO:	v							R/W:	"	0	0	U	U	U
_	Major Projects & Em			AC-State:	1.355	State:	339 Local:	0	Construction:	0	0	0	0	0	0
Sec Cat:	Systems Operations	Awd Date:	N/A Anticipated I		S.T.P.		Docui.	Ů	FFOS:	0	0	0	0	0	0
TIP#:	5291D-13		Future Cost:	0		Estimate	Total:	1,694	Payments:	0	1,694	0	0	0	0
County: Route:	St. Louis IS 64	ITS system preser	rvation, repairs and u	pgrades at the	Transp	ortation l	Management	Center	Engineering:	0	0	0	0	0	0
Job No.:	6Q2341F	(TWIC) building.							R/W:	0	0	0	0	0	0
Length:	0.21 MPO:	Y							Construction:	0	0	0	0	0	0
Fund Cat:	Major Projects & Em	erging Needs		Fed:	0	State:	765 Local:	0	FFOS:	0	0	0	0	0	
Sec Cat:	Systems Operations	Awd Date:	N/A Anticipated		State								v		0
TIP #:	5291F-13		Future Cost:	0		Estimate		765	Payments:	0	765	0	0	0	
County: Route:	St. Louis IS 64		IoDOT staff, equipmon erations at the TMC		ce and T	ransport	ation Manage	ment	Engineering:	0	0	0	0	0	0
Job No.:	6Q2342C	` / •							R/W:	0	0	0	0	0	0
Length:	0.21 MPO:								Construction:	0	0	0	0	0	0
Fund Cat:	0	0 0	***	Fed:	0	State:	830 Local:	0	FFOS:	0	0	0	0	0	0
Sec Cat: TIP #:	Systems Operations	Awd Date:	N/A Anticipated I Future Cost:	Fed Cat:	State	e Estimate	T-4-1.	830	Payments:		0	830	0	0	0
	5292C-14	TIPO (*			• ,			830		<u> </u>					
County: Route:	St. Louis IS 64	•	ontract staffing and p ter (TMC) building.	orofessional ser	vices at	the Iran	sportation		Engineering:	0	0	0	0	0	0
Job No.:	6Q2342D	J	, ,						R/W:	0	0	0	0	0	0
Length:	0.21 MPO:					Q	220 Y :		Construction:	0	0	0	0	0	0
	Major Projects & Em		NI/A Andinin (1)	AC-State:		State:	339 Local:	0	FFOS:	0	0	0	0	0	0
Sec Cat: TIP #:	Systems Operations 5292D-14	Awd Date:	N/A Anticipated I Future Cost:	red Cat: 0	S.T.P.	· Estimate	Total:	1,694	Payments:		0	1,694	0	0	0
111 #.	349410-14		Future Cost.	U		Lammate	ı Otai.	1,074	- 47 1110110	<u> </u>	<u> </u>	-,0/ -	3	•	Ů

^{*} Subject to the approval of the Transportation Improvement Plan by the governing Metropolitan Planning Organization.

Jun-25-2012 Section 4 - 2 **District St. Louis TMA Dollars in Thousands**



P.O. Box 270 Jefferson City, MO 65102

Construction contingency applied to construction cost in the year the project is awarded. Three percent project growth factor compounded annually is applied to right-of-way and construction costs in program years 2, 3, 4, and 5. STATE FISCAL YEAR PROJECT BUDGETING No inflation is applied to the Funding From Other Sources (FFOS) or Payments. 7/2012- 7/2013- 7/2014- 7/2015- 7/2016-Engineering includes PE costs, CE costs and R/W incidentals. 6/2013 6/2015 6/2016 6/2017 Prior Prog. 6/2014 County: St. Louis ITS system preservation, repairs and upgrades at the Transportation Management Center Engineering: 0 Route: IS 64 (TMC) building. Job No.: 6Q2342F R/W: Length: 0.21 MPO: Y Construction: 0 0 Fund Cat: Major Projects & Emerging Needs Fed: State: **765** Local: FFOS: 0 0 0 **Systems Operations** State Awd Date: N/A Anticipated Fed Cat: Payments: 765 TIP #: 5292F-14 Estimate Total 765 Future Cost: St. Louis ITS operations, MoDOT staff, equipment maintenance and TMC operations at the County: 0 0 0 0 Engineering: IS 64 Transportation Management Center (TMC) building. Route: 6Q2343C R/W: Job No.: 0.21 MPO: Y Length: Construction: 0 0 Fund Cat: Major Projects & Emerging Needs Fed: State: 830 Local: FFOS: 0 **Systems Operations** State Sec Cat: Awd Date: N/A Anticipated Fed Cat: Payments: 0 830 TIP#: 5293C-15 Future Cost: Estimate Total 830 County: St. Louis ITS operations, contract staffing and professional services at the Transportation 0 0 0 Engineering: IS 64 Route: Management Center (TMC) building. Job No.: 6Q2343D R/W: 0.21 MPO: Y Length: 0 0 Construction: Fund Cat: Major Projects & Emerging Needs AC-State: 1,355 State: **339** Local: 0 0 0 FFOS: Sec Cat: **Systems Operations** Awd Date: N/A Anticipated Fed Cat: S.T.P. 1.694 Payments: 0 0 TIP#: 5293D-15 Future Cost: 1.694 Estimate Total St. Louis ITS system preservation, repairs and upgrades at the Transportation Management Center County: 0 Engineering: 0 0 0 IS 64 (TMC) building. Route: Job No.: 6O2343F R/W· Length: 0.21 MPO: Y Construction: Fund Cat: Major Projects & Emerging Needs Fed: State: **765** Local: FFOS: 0 0 Sec Cat: **Systems Operations** Awd Date: N/A Anticipated Fed Cat: State Payments: 0 765 TIP#: 5293F-15 Future Cost: Estimate Total: St. Louis County: ITS operations, MoDOT staff, equipment maintenance and TMC operations at the 0 0 0 Engineering: Route: IS 64 Transportation Management Center (TMC) building. 6Q2344C R/W: 0 Job No.: Length: 0.21 MPO: Y Construction: Fund Cat: Major Projects & Emerging Needs Fed: State: **830** Local: FFOS: 0 0 0 Sec Cat: **Systems Operations** Awd Date: N/A Anticipated Fed Cat: State 0 830 Payments: TIP#: Future Cost: Estimate Total 830

Jun-25-2012 Section 4 - 3 District St. Louis TMA Dollars in Thousands

^{*} Subject to the approval of the Transportation Improvement Plan by the governing Metropolitan Planning Organization.



P.O. Box 270 Jefferson City, MO 65102

Construction contingency applied to construction cost in the year the project is awarded. Three percent project growth factor compounded annually is applied to right-of-way and construction costs in program years 2, 3, 4, and 5. STATE FISCAL YEAR PROJECT BUDGETING No inflation is applied to the Funding From Other Sources (FFOS) or Payments. 7/2012- 7/2013- 7/2014- 7/2015- 7/2016-Engineering includes PE costs, CE costs and R/W incidentals. 6/2013 6/2015 6/2016 6/2017 Prior Prog. 6/2014 ITS operations, contract staffing and professional services at the Transportation County: St. Louis Engineering: 0 Route: IS 64 Management Center (TMC) building. Job No.: 6Q2344D R/W: Length: 0.21 MPO: Y Construction: 0 0 Fund Cat: Major Projects & Emerging Needs Fed: 1.355 State: 339 Local: FFOS: 0 0 0 N/A Anticipated Fed Cat: S.T.P. **Systems Operations** Awd Date: Payments: 0 1,694 TIP #: 1.694 Future Cost: Estimate Total St. Louis ITS system preservation, repairs and upgrades at the Transportation Management Center County: Engineering: 0 0 0 IS 64 (TMC) building. Route: 6Q2344F R/W: Job No.: 0.21 MPO: Y Length: Construction: 0 0 Fund Cat: Major Projects & Emerging Needs Fed: State: 765 Local: FFOS: 0 **Systems Operations** State Sec Cat: Awd Date: N/A Anticipated Fed Cat: Payments: 0 765 TIP#: Future Cost: Estimate Total 765 County: St. Louis ITS operations, MoDOT staff, equipment maintenance and TMC operations at the 0 0 0 Engineering: IS 64 Route: Transportation Management Center (TMC) building. Job No.: 6Q3000C R/W: 0.26 MPO: Y Length: 0 0 Construction: Fund Cat: Major Projects & Emerging Needs Fed: State: **830** Local: 0 0 0 FFOS: Sec Cat: **Systems Operations** Awd Date: N/A Anticipated Fed Cat: State 830 Payments: 0 830 TIP#: Future Cost: Estimate Total St. Louis ITS operations, contract staffing and professional services at the Transportation County: 0 0 Engineering: 0 0 IS 64 Management Center (TMC) building. Route: Job No.: 6O3000D R/W· Length: 0.26 MPO: Y Construction: 339 Local: Fund Cat: Major Projects & Emerging Needs AC-State: 1,355 State: FFOS: 0 0 0 Sec Cat: **Systems Operations** Awd Date: N/A Anticipated Fed Cat: S.T.P. 1,694 Payments: 0 0 TIP#: Future Cost: Estimate Total: 1.694 St. Louis County: ITS system preservation, repairs and upgrades at the Transportation Management Center 0 0 0 Engineering: Route: IS 64 (TMC) building. 6Q3000F R/W: 0 Job No.: Length: 0.26 MPO: Y Construction: Fund Cat: Major Projects & Emerging Needs Fed: State: **765** Local: FFOS: 0 0 Sec Cat: **Systems Operations** Awd Date: N/A Anticipated Fed Cat: State 0 765 Payments: TIP#: Future Cost: Estimate Total 765

Jun-25-2012 Section 4 - 4 District St. Louis TMA Dollars in Thousands

^{*} Subject to the approval of the Transportation Improvement Plan by the governing Metropolitan Planning Organization.

Jefferson City, MO 65102



2013-2017 Highway and Bridge Construction Schedule

P.O. Box 270

Construction contingency applied to construction cost in the year the project is awarded. Three percent project growth factor compounded annually is applied to right-of-way and construction costs in program years 2, 3, 4, and 5.

Three percent project gr	owth factor compounded a	nnually is applied to righ	nt-of-way and co	onstruct	tion costs in program	ı years 2	2, 3, 4, and 5.	STATE FISCAL YEAR PROJECT BUDGETING						
	the Funding From Other S costs, CE costs and R/W in		ents.					Prior Prog.	7/2012- 6/2013	7/2013- 6/2014	7/2014- 6/2015		7/2016- 6/2017	
County: St. Louis Route: IS 70	· ·	University Place Transp nd ADA improvements a					Engineering:	5	0	0	0	0	(
Job No.: 6I2435	University Plac	e TDD. Maximum cost s	hare \$247,157.				R/W:	0	0	0	0	0	(
Length: 0.19	MPO: Y						Construction:	0	0	0	0	0	(
Fund Cat: Major Proj	ects & Emerging Needs		Fed:	0	State: 247 Local	l: 0	FFOS:	0	247	0	0	0		
Sec Cat: System Exp	Awd Date	N/A Anticipated F	ed Cat:	State							-		· ·	
TIP #: 55	43-12	Future Cost:	0]	Estimate Total:	252	Payments:	0	247	0	0	0		
County: St. Louis Payment to St. Louis County for intersection improvements from I-64 to south of Rte. 100. Route: CST HANLEY RD Payment to St. Louis County for intersection improvements from I-64 to south of Rte. 100. Non-state SAFETEA-LU earmark - \$7.2 million. Cost share amount - \$5 million in 2013.							Engineering:	0	0	0	0	0	(
Job No.: 600009								0	0	0	0	0	(
Length: 1.94	MPO: Y						Construction:	0	0	0	0	0	(
0 0	ects & Emerging Needs Ansion Awd Date	N/A Anticipated E	Fed: 4	1,000 S.T.P.	State: 1,000 Local	l: 0	FFOS:	0	5,000	0	0	0	(
	69B-13	N/A Anticipated For Future Cost:	0 0		Estimate Total:	12,200	Payments:	7,200	5,000	0	0	0	(
County: St. Louis	Payback for pr	oject 610978 (w/o Spoede	e to w/o Sarah).	Payme	ent of \$13.5 million p	er year	Engineering:	0	0	0	0	0	- (
Route: IS 64 Job No.: 610978Z	from 2011 to 20	25.					R/W:	0	0	0	0	0	(
Length: 0.00	MPO: Y						Construction:	0	0	0	0	0	(
	ects & Emerging Needs		Fed:		State: 67,500 Local	l: 0		-						
Sec Cat: System Exp	ansion Awd Date	1	ed Cat: 75,001 -	State			FFOS:	0	0	0	0	0	(
TIP #: 26	06D-11	Future Cost:	100,000		Estimate Total:	94,500	Payments:	27,000	13,500	13,500	13,500	13,500	13,500	
County: St. Louis Ci Route: IS 70		984 and 6U1086 to cons year from 2011 to 2025		issippi I	River Bridge. Payme	ent of	Engineering:	0	0	0	0	0	(
Job No.: 6I0984Z	•	year 110111 2011 to 2020	•				R/W:	0	0	0	0	0	(
Length: 0.52 Fund Cat: Major Proj	MPO: Y ects & Emerging Needs		Fed:	0	State: 42,000 Local	. 0	Construction:	0	0	0	0	0	(
Sec Cat: System Exp	0 0	N/A Anticipated F		State	State. 42,000 Local	. 0	FFOS:	0	0	0	0	0	(
TIP #: 34	79Z-11	Future Cost:	50,001 - 75,000		Estimate Total:	58,800	Payments:	16,800	8,400	8,400	8,400	8,400	8,400	
County: St. Louis Ci	•	OT for bridge improvem	ents on the Mar		ther King Bridge.		Engineering:	0	500	0	0	0		
Route: MO 799 Job No.: 6P2386	Project involve	s bridge A4856. Project	t will be let by II	DOT.			R/W:	0	0	0	0	0	(
Length: 0.39	MPO: Y						Construction:	0	0	0	0	0		
Fund Cat: Taking Car	e Of System		Fed: 3	3,600	State: 900 Local	l: 0							`	
Sec Cat: Rehab And	Reconst Awd Date	N/A Anticipated Fe	ed Cat:	Bridge			FFOS:	0	0	0	0	0	(
TIP #: 55	35-15	Future Cost:	0]	Estimate Total:	4,500	Payments:	0	0	0	4,000	0	(

^{*} Subject to the approval of the Transportation Improvement Plan by the governing Metropolitan Planning Organization.

Jun-25-2012 Section 4 - 5 **District St. Louis TMA Dollars in Thousands**



P.O. Box 270 Jefferson City, MO 65102

Construction contingency applied to construction cost in the year the project is awarded. Three percent project growth factor compounded annually is applied to right-of-way and construction costs in program years 2, 3, 4, and 5. STATE FISCAL YEAR PROJECT BUDGETING No inflation is applied to the Funding From Other Sources (FFOS) or Payments. 7/2012- 7/2013- 7/2014- 7/2015- 7/2016-Engineering includes PE costs, CE costs and R/W incidentals. 6/2013 Prior Prog. 6/2014 6/2015 6/2016 6/2017 County: St. Louis City Payment to IDOT for bridge improvements on the Martin Luther King bridge. Project 0 Engineering: Route: MO 799 involves bridge A4856. Project will be let by IDOT. Job No.: 6P3011 R/W: Length: 0.39 MPO: Y Construction: 0 0 State: Fund Cat: Statewide Interstate And Major Bridge Fed: 17 Local: FFOS: 0 0 0 N/A Anticipated Fed Cat: **Preventive Maint** Awd Date: Bridge 85 Payments: 0 Estimate Total TIP #: Future Cost: County: Various Payback for Safe and Sound bridges for the St Louis District. Formerly District 6 SAS 0 0 0 Engineering: Various Route: Job No.: 5B0800U R/W: 30 0.00MPO: Y Length: Construction: 0 0 Fund Cat: Taking Care Of System Fed: State: 6,365 Local Sec Cat: Rehab And Reconst Awd Date: N/A Anticipated Fed Cat: State FFOS: 30 15,001 -TIP #: 4772-08 Future Cost: Estimate Total: 9,035 Payments: 2,640 1,273 1,273 1,273 1,273 1,273 25,000 County: Various On-call work zone enforcement on various routes in the St. Louis District. 0 0 0 0 Engineering: Route: Various Job No.: 613002 R/W: 0.00MPO: Y Length: 0 0 Construction: Fund Cat: Safety Fed: State: 250 Local: 0 0 0 FFOS: Sec Cat: Urban Safety Awd Date: N/A Anticipated Fed Cat: State 250 Payments: 0 0 250 TIP#: Future Cost: Estimate Total Various Payment for 3M tape installation warranty. St. Louis District share. Funding from County: 0 Engineering: 0 0 Various Route: operations funds. Job No.: 6P0145 R/W· Length: 0.00 MPO: Y Construction: State: Fund Cat: Taking Care Of System Fed: 29 Local: FFOS: 309 29 0 0 0 Sec Cat: **Systems Operations** Awd Date: N/A Anticipated Fed Cat: State 309 Payments: 29 0 TIP#: 5369-11 Estimate Total: 338 Future Cost: Various ITS maintenance and operations at various locations. County: 0 0 0 0 Engineering: Route: Various 6Q2037E R/W: Job No.: 0.00 Length: MPO: Y Construction: Fund Cat: Taking Care Of System AC-State: 720 State: 180 Local: FFOS: 0 0 0 N/A Anticipated Fed Cat: S.T.P. Sec Cat: **Systems Operations** Awd Date: 900 0 Payments: TIP#: 4721E-09 Future Cost: Estimate Total 901

Jun-25-2012 Section 4 - 6 District St. Louis TMA Dollars in Thousands

^{*} Subject to the approval of the Transportation Improvement Plan by the governing Metropolitan Planning Organization.

0

2,085



TIP#:

5293B-15

2013-2017 Highway and Bridge Construction Schedule

P.O. Box 270 Jefferson City, MO 65102

Construction contingency applied to construction cost in the year the project is awarded. Three percent project growth factor compounded annually is applied to right-of-way and construction costs in program years 2, 3, 4, and 5.

STATE FISCAL YEAR PROJECT BUDGETING No inflation is applied to the Funding From Other Sources (FFOS) or Payments. 7/2012- 7/2013- 7/2014- 7/2015- 7/2016-Engineering includes PE costs, CE costs and R/W incidentals. 6/2013 6/2015 6/2016 6/2017 Prior Prog. 6/2014 County: Various Motorist Assist operations and staff. 0 Engineering: Route: Various Job No.: 6Q2341B R/W: Length: 0.00 MPO: Y Construction: 0 0 State: 2.085 Local: Fund Cat: Major Projects & Emerging Needs Fed: FFOS: 0 0 0 **Systems Operations** State Awd Date: N/A Anticipated Fed Cat: Payments: 2,085 0 5291B-13 Estimate Total 2,085 TIP #: Future Cost: Various ITS maintenance and operations at various locations. County: 0 0 0 Engineering: Various Route: 6Q2341E R/W: Job No.: 0.00 MPO: Y Length: Construction: 0 0 Fund Cat: Major Projects & Emerging Needs AC-State: 736 State: 184 Local: FFOS: S.T.P. **Systems Operations** N/A Anticipated Fed Cat: Sec Cat: Awd Date: Payments: 920 0 TIP#: 5291E-13 Future Cost: Estimate Total Various County: Motorist Assist operations and staff. 0 0 0 Engineering: Route: Various Job No.: 6Q2342B R/W: 0.00MPO: Y Length: 0 0 Construction: Fund Cat: Major Projects & Emerging Needs Fed: State: 2,085 Local: 0 0 0 FFOS: Sec Cat: **Systems Operations** Awd Date: N/A Anticipated Fed Cat: State Payments: 2,085 0 2.085 TIP#: 5292B-14 Future Cost: Estimate Total Various County: ITS maintenance and operations at various locations. Engineering: 0 0 0 Various Route: Job No.: 6O2342E R/W· Length: 0.00 MPO: Y Construction: Fund Cat: Major Projects & Emerging Needs AC-State: 736 State: 184 Local: FFOS: 0 0 0 Sec Cat: **Systems Operations** Awd Date: N/A Anticipated Fed Cat: S.T.P. Payments: 920 TIP#: 5292E-14 Estimate Total: 920 Future Cost: Various Motorist Assist operations and staff. County: 0 0 0 Engineering: Route: Various 6Q2343B R/W: 0 Job No.: 0.00 Length: MPO: Y Construction: Fund Cat: Major Projects & Emerging Needs Fed: State: 2.085 Local: FFOS: 0 0 0 N/A Anticipated Fed Cat: Sec Cat: **Systems Operations** Awd Date: State

Future Cost:

Jun-25-2012 Section 4 - 7 **District St. Louis** TMA **Dollars in Thousands**

Estimate Total

Payments:

2.085

^{*} Subject to the approval of the Transportation Improvement Plan by the governing Metropolitan Planning Organization.



P.O. Box 270 Jefferson City, MO 65102

Construction contingency applied to construction cost in the year the project is awarded. Three percent project growth factor compounded annually is applied to right-of-way and construction costs in program years 2, 3, 4, and 5. STATE FISCAL YEAR PROJECT BUDGETING No inflation is applied to the Funding From Other Sources (FFOS) or Payments. 7/2012- 7/2013- 7/2014- 7/2015- 7/2016-Engineering includes PE costs, CE costs and R/W incidentals. 6/2013 6/2015 6/2016 6/2017 Prior Prog. 6/2014 County: Various ITS maintenance and operations at various locations. 0 Engineering: Route: Various Job No.: 6Q2343E R/W: Length: 0.00 MPO: Y Construction: 0 0 State: 184 Local: Fund Cat: Major Projects & Emerging Needs AC-State: 736 FFOS: 0 0 0 **Systems Operations** S.T.P. Awd Date: N/A Anticipated Fed Cat: 920 Payments: 0 5293E-15 Estimate Total: 920 TIP #: Future Cost: Various Motorist Assist operations and staff. County: 0 0 0 Engineering: Various Route: 6Q2344B R/W: Job No.: 0.00 MPO: Y Length: Construction: 0 0 Fund Cat: Major Projects & Emerging Needs Fed: State: 2,085 Local: FFOS: 0 State **Systems Operations** N/A Anticipated Fed Cat: Awd Date: Payments: 0 2,085 TIP#: Future Cost: Estimate Total 2.085 County: Various ITS maintenance and operations at various locations. 0 0 0 Engineering: Route: Various Job No.: 6O2344E R/W: 0.00MPO: Y Length: 0 0 Construction: Fund Cat: Major Projects & Emerging Needs Fed: 736 State: 184 Local: 0 0 0 FFOS: Sec Cat: **Systems Operations** Awd Date: N/A Anticipated Fed Cat: S.T.P. 920 Payments: 0 920 TIP#: Future Cost: Estimate Total Various County: Motorist Assist operations and staff. 0 Engineering: 0 0 0 Various Route: Job No.: 6O3000B R/W· Length: 0.00 MPO: Y Construction: Fund Cat: Major Projects & Emerging Needs Fed: State: 2,085 Local: FFOS: 0 0 0 Sec Cat: **Systems Operations** Awd Date: N/A Anticipated Fed Cat: State 2,085 Payments: 0 0 TIP#: Future Cost: Estimate Total: 2,085 County: Various ITS maintenance and operations at various locations. 0 0 0 Engineering: Route: Various 6Q3000E R/W: Job No.: Length: 0.00 MPO: Y Construction: AC-State: Fund Cat: Major Projects & Emerging Needs 736 State: 184 Local: FFOS: 0 **Systems Operations** S.T.P. Sec Cat: Awd Date: N/A Anticipated Fed Cat: 0 920 Payments: TIP#: Future Cost: Estimate Total 920

Jun-25-2012 Section 4 - 8 District St. Louis TMA Dollars in Thousands

^{*} Subject to the approval of the Transportation Improvement Plan by the governing Metropolitan Planning Organization.





P.O. Box 270 Jefferson City, MO 65102

Construction contingency applied to construction cost in the year the project is awarded. Three percent project growth factor compounded annually is applied to right-of-way and construction costs in program years 2, 3, 4, and 5.

No inflation is applied to the Funding From Other Sources (FFOS) or Payments.

Engineering includes PE costs, CE costs and R/W incidentals.

	STA	TE FISCA	L YEAR PI	ROJECT B	UDGETING	G
	Prior Prog.	7/2012- 6/2013	7/2013- 6/2014	7/2014- 6/2015	7/2015- 6/2016	7/2016- 6/2017
FFOS:	339	10,276	5,000	3,334	0	0
Total R/W:	30	0	0	0	0	0
Total Construction:	0	0	0	0	0	0
Paybacks:	53,949	41,043	34,617	36,801	38,387	29,467
Sub-Total:	53,979	41,043	34,617	36,801	38,387	29,467
Total Engineering:	6	500	0	0	0	0
Grand Total:	53,985	41,543	34,617	36,801	38,387	29,467
	_	2013	2014	2015	2016	2017
	State	34,332	32,406	31,510	36,228	27,376
	AC-State	2,811	2,091	2,091	0	2,091
	Local	0	0	0	0	0
Su	b-total State	37,143	34,497	33,601	36,228	29,467
Federal						
Sub-t	otal Federal	4,400	120	3,200	2,159	0
	Frand Total	41,543	34,617	36,801	38,387	29,467

Project Count: 40

Jun-25-2012 Section 4 - 1 District St. Louis TMA Dollars in Thousands

^{*} Subject to the approval of the Transportation Improvement Plan by the governing Metropolitan Planning Organization.



Transportation Planning

P.O. Box 270 Jefferson City, MO 65102

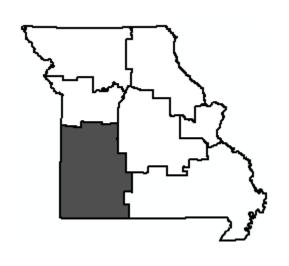
Construction contingency applied to construction cost in the year the project is awarded. Three percent inflation compounded annually is applied to right-of-way and construction costs in program years 2, 3, 4, and 5. No inflation is applied to the Funding From Other Sources (FFOS) or Payments. Engineering includes PE costs, CE costs and R/W incidentals.

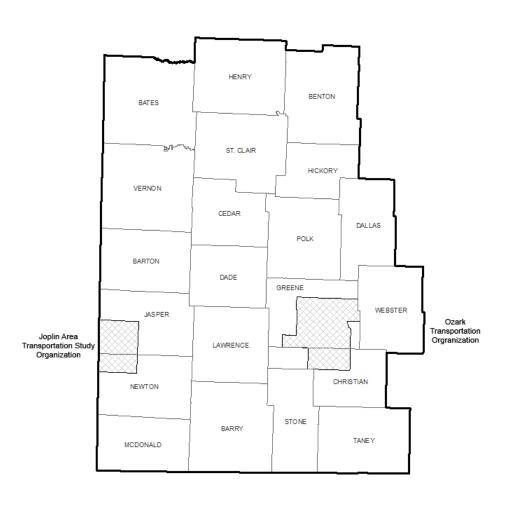
	STATE FISCAL YEAR PROJECT BUDGETING					
	Prior Prog.	7/2012- 6/2013	7/2013- 6/2014	7/2014- 6/2015	7/2015- 6/2016	7/2016- 6/2017
FFOS:	22,787	94,592	31,714	12,376	2,527	800
Total R/W:	44,657	3,725	1,319	80	0	0
Total Construction:	0	224,923	240,380	141,326	35,666	55,085
Paybacks:	53,949	41,043	34,617	36,801	38,387	29,467
Sub-Total:	98,606	269,691	276,316	178,207	74,053	84,552
Total Engineering:	40,918	19,611	14,625	10,695	2,293	3,387
Grand Total:	139,524	289,302	290,941	188,902	76,346	87,939
		2013	2014	2015	2016	2017
	State	66,827	80,481	59,151	45,718	38,232
	AC-State	153,750	206,156	98,300	29	48,907
	Local	38,677	0	28	0	800
Sub	b-total State	259,254	286,637	157,479	45,747	87,939
Federal						
Sub-te	otal Federal	30,048	4,304	31,423	30,599	0
	Grand Total	289,302	290,941	188,902	76,346	87,939

Project Count: 179

Jun-25-2012 Section 4 - 1 Dollars in Thousands

^{*} Subject to the approval of the Transportation Improvement Plan by the governing Metropolitan Planning Organization.





MoDOT's Southwest District

(Note: The following MoDOT projects are located outside the Springfield Metropolitan Planning area boundary.)



P.O. Box 270 Jefferson City, MO 65102

Construction contingency applied to construction cost in the year the project is awarded. Three percent project growth factor compounded annually is applied to right-of-way and construction costs in program years 2, 3, 4, and 5. STATE FISCAL YEAR PROJECT BUDGETING No inflation is applied to the Funding From Other Sources (FFOS) or Payments. 7/2012- 7/2013- 7/2014- 7/2015- 7/2016-Engineering includes PE costs, CE costs and R/W incidentals. 6/2013 6/2014 6/2015 6/2016 6/2017 Prior Prog. County: Barry Pavement improvements on various sections from Rte. 37 to Rte. 14. Engineering: 77 2 2 29 312 Route: US 60 Job No.: 7P2220B R/W: Length: 17.11 MPO: N Construction: 0 0 4,937 Fund Cat: Taking Care Of System AC-State: **4.227** State: **1.055** Local: FFOS: 0 A 0 Thin Lift Overlay Awd Date: 2016 Anticipated Fed Cat: N.H.S. Payments: 0 TIP #: 5,359 Future Cost: Estimate Total: **Barton** Roadway access improvements at 30th Road. Cost share with Barton County, City of County: 75 Engineering: 211 0 0 0 **US 71** Lamar and Village of Lamar Heights, Maximum costs share for 7P0797T and 7P0797U is Route: 7P0797T \$488,000 in SFY 2013 and \$750,000 in SFY 2014. \$608,000 from Barton County. R/W: 2 Job No.: Length: 0.20 MPO: N Construction: 1,459 0 Fund Cat: Major Projects & Emerging Needs AC-State: 1,022 State: 42 Local: 608 FFOS: 1,096 Winter 13 Anticipated Fed Cat: S.T.P. Sec Cat: System Expansion Awd Date: Payments: 0 TIP#: Future Cost: Estimate Total 1.747 County: Barton Construct 1st Street overpass over Route 71. Cost Share project with Barton County. 148 0 15 0 Engineering: US 71 Maximum costs share for 7P0797T and 7P0797U is \$488,000 in SFY 2013 and \$750,000 in Route: Job No.: 7P0797U SFY 2014. \$935,000 from Barton County. R/W: 2 0 MPO: N Length: 0.20 2,315 0 Construction: 32 Local: 935 Fund Cat: Major Projects & Emerging Needs AC-State: 1.513 State: 1,685 0 0 FFOS: Sec Cat: **System Expansion** Awd Date: Fall 13 Anticipated Fed Cat: S.T.P. Payments: 0 2,485 TIP#: Future Cost: Estimate Total: Bates Various improvements from Cass County to I-44 as part of the upgrade to I-49. County: 166 44 44 754 Engineering: 0 **US 71** Amendment 3 new major project. Route: Job No.: 7P0797 R/W· 0 0 100.75 MPO: Y Length: Construction: 9,604 AC-State: 8,356 State: 2.090 Local Fund Cat: Amendment 3 FFOS: 0 0 N/A Anticipated Fed Cat: N.H.S. Federal Oversight Sec Cat: System Expansion Awd Date: Future Cost Payments: 0 TIP#: Estimate Total 10,612 County: **Bates** Pavement improvements on various sections from Rtes. A/B in Cass County to Rtes. A/B 140 63 578 0 0 Engineering: US 71 Route: in Bates County. 7P2175B R/W: 0 0 Job No.: 26.84 MPO: Y Length: Construction: 8,651 Fund Cat: Taking Care Of System AC-State: 7,434 State: 1.858 Local: FFOS: 0 0 0 Sec Cat: Thin Lift Overlay **N.H.S.** Federal Oversight Awd Date: **Fall 13** Anticipated Fed Cat: 0 Payments: TIP#: Future Cost: Estimate Total 9,432

^{*} Subject to the approval of the Transportation Improvement Plan by the governing Metropolitan Planning Organization.



Length:

Sec Cat:

TIP#:

County:

Job No.:

Length:

Sec Cat:

TIP#:

Route:

31.14

Benton

RT T

0.54

5S2180

Fund Cat: Taking Care Of System

Rehab And Reconst

Fund Cat: Taking Care Of System

Thin Lift Overlay

MPO: N

MPO: N

Awd Date:

Awd Date:

bridge A3692.

2013-2017 Highway and Bridge Construction Schedule

P.O. Box 270 Jefferson City, MO 65102

2,192

0

0

0

0

0

0

0

0

0

0

0

Construction contingency applied to construction cost in the year the project is awarded. Three percent project growth factor compounded annually is applied to right-of-way and construction costs in program years 2, 3, 4, and 5. STATE FISCAL YEAR PROJECT BUDGETING No inflation is applied to the Funding From Other Sources (FFOS) or Payments. 7/2012- 7/2013- 7/2014- 7/2015- 7/2016-Engineering includes PE costs, CE costs and R/W incidentals. 6/2013 Prior Prog. 6/2014 6/2015 6/2016 6/2017 County: Bates Pavement improvements on various sections from Rtes. A/B in Bates County to Rte. 54 in 84 2 42 402 Engineering: Route: **US 71** Vernon County. Job No.: 7P2199 R/W: Length: 18.51 MPO: N Construction: 0 6,190 0 Fund Cat: Taking Care Of System AC-State: 5,310 State: 1,326 Local: FFOS: 0 0 0 Federal Oversight Sec Cat: Thin Lift Overlay Awd Date: 2015 Anticipated Fed Cat: N.H.S. Payments: TIP#: Estimate Total: 6,720 Future Cost: Benton Pavement improvements on various sections of existing lanes from 3 miles north of County: Engineering: 174 60 359 0 0 **US 65** Lincoln, south to the Osage River Bridge in Warsaw. Project is adjacent to new two-lane Route: 5P0915 construction projects 5P0892 & 5P0892B. \$561,000 from Repeat Offender funds. R/W: Job No.: 35 0 Length: 16.00 MPO: N Construction: 0 5,381 0 Fund Cat: Taking Care Of System AC-State: 4,669 State: 1,166 Local: FFOS: 0 Sec Cat: Thin Lift Overlay Fall 13 Anticipated Fed Cat: N.H.S. Awd Date: Payments: 0 TIP#: Future Cost: Estimate Total 6.009 Benton County: Pavement improvements on various sections from Rte. PP in Tightwad to Rte. 65 in 158 0 0 464 0 Engineering: **MO** 7 Route: Warsaw, Rte. 83 from Rte. 65 to Rte. MM, Rte. U from Mora Road to Route 52, and on Job No.: 5P2155 Rte, Z from County Road SE 1291P in Henry County to Rte, 7 in Benton County. R/W: MPO: N Length: 14.00 4,729 0 Construction: Fund Cat: Taking Care Of System AC-State: 4,154 State: 1,039 Local: 0 0 0 FFOS: Sec Cat: Thin Lift Overlay Awd Date: Fall 12 Anticipated Fed Cat: N.H.S. Payments: TIP#: Future Cost: 5.351 Estimate Total: Benton County: Pavement improvements on various sections from Rte, 65 to Camden County, Part of 134 8 0 Engineering: 148 0 **MO** 7 combination letting involving projects 5P2211 and 5P2211B. Route: Job No.: 5P2211 R/W· 0

Future Cost:

2014 Anticipated Fed Cat:

Spring 13 Anticipated Fed Cat:

Future Cost:

Jun-25-2012 Section 4 - 2 District Southwest Dollars in Thousands

Estimate Total

State:

State:

Bridge

Estimate Total:

N.H.S.

802

469

Local:

200 Local:

2,482

1.043

AC-State: 1,879

Bridge improvements over Truman Reservoir 4.5 miles west of Rte. 65. Project involves

Construction:

FFOS:

R/W:

FFOS:

Payments:

41

107

895

0

0

Payments:

Engineering:

Construction:

 $^{{}^{\}star}\text{ Subject to the approval of the Transportation Improvement Plan by the governing Metropolitan Planning Organization.}\\$



P.O. Box 270 Jefferson City, MO 65102

STATE FISCAL YEAR PROJECT BUDGETING

Construction contingency applied to construction cost in the year the project is awarded.

Three percent project growth factor compounded annually is applied to right-of-way and construction costs in program years 2, 3, 4, and 5.

No inflation is applied to the Funding From Other Sources (FFOS) or Payments.

Engineering includes PE costs, CE costs and R/W incidentals.

ree percent project growth factor compounded annually is applied to right-or-way and construction costs in program year	STATE	I ISCAL I	EARTIN	JJECT D	JUGETII	10	
inflation is applied to the Funding From Other Sources (FFOS) or Payments. gineering includes PE costs, CE costs and R/W incidentals.		Prior Prog.	7/2012- 6/2013	7/2013- 6/2014	7/2014- 6/2015	7/2015- 6/2016	7/201 6/20
County: Cedar Bridge improvements over Stockton Lake (Sac River). Project involves bridge A2074. Route: MO 215	Engineering:	1,190	341	341	551	0	
ob No.: 7P2224	R/W:	0	0	0	0	0	
Length: 0.79 MPO: N	Construction:	0	0	0	8,487	0	
Fund Cat: Statewide Interstate And Major Bridge AC-State: 7,777 State: 1,943 Local:	o FFOS:		0	0	0	0	
See Cat: Rehab And Reconst Awd Date: 2015 Anticipated Fed Cat: S.T.P.		ا	-		· ·	•	
TIP #: Future Cost: 0 Estimate Total: 10,9	Payments:	U	0	0	0	0	
County: Cedar Pavement improvements on various sections from east of Rte. 32 to Rte. MM in St. Clair County.	Engineering:	50	10	10	196	0	
Route: US 54 County. ob No.: 7P2206	R/W:	0	0	0	0	0	
Length: 25.07 MPO: N	Construction:	ا ا	0	0	2,998	0	
Fund Cat: Taking Care Of System AC-State: 2,571 State: 643 Local:	0	ď					
See Cat: Thin Lift Overlay Awd Date: 2015 Anticipated Fed Cat: N.H.S.	FFOS:	0	0	0	0	0	
FIP #: Future Cost: 0 Estimate Total: 3,2	Payments:	0	0	0	0	0	
County: Christian Safety improvements 1 mile east of Rte. N. Part of a combination letting involving project	Engineering:	0	9	23	0	0	
Route: MO 14 8S2416, 8S2414, 8S2443, 8S2444. ob No.: 8S2416	R/W:		0	0	0	0	
Length: 0.70 MPO: N		ا ا	0	132	0	0	
Fund Cat: Safety Fed: 148 State: 16 Local:	Construction:	U U					
See Cat: Safety Awd Date: Fall 13 Anticipated Fed Cat: Safety	FFOS:	0	0	0	0	0	
FIP #: Future Cost: 0 Estimate Total: 10	Payments:	0	0	0	0	0	
County: Christian Pavement improvements on various sections from 0.4 mile north of the Finley River to 0.	8 Engineering:	0	212	0	0	0	
Route: US 160 mile south of Route 176. Part of a combination letting involving projects 8S3000, 7S3007. 8P2270 and 7P3002.	R/W:	ا ا	0	0	0	0	
ength: 13.32 MPO: N		ا ا	v	v	v	v	
und Cat: Taking Care Of System AC-State: 2,384 State: 595 Local:	Construction:	0	2,767	0	0	0	
Sec Cat: Thin Lift Overlay Awd Date: Fall 12 Anticipated Fed Cat: S.T.P.	FFOS:	0	0	0	0	0	
FITP #: Future Cost: 0 Estimate Total: 2,9	Payments:	0	0	0	0	0	
County: Christian Pavement improvements on various sections from 0.8 mile south of Rte. 176 to Rtes. 160,	Engineering:	0	10	0	0	0	_
Route: US 160 13 and 248 Jct. north of Reeds Spring. Part of a combination letting involving projects 8S3000, 7S3007, 8P2270 and 7P3002.	R/W:		0	0	0	0	
Length: 3.82 MPO: N	Construction:		111	0	0	0	
Fund Cat: Taking Care Of System AC-State: 97 State: 24 Local:	0						
See Cat: Thin Lift Overlay Awd Date: Fall 12 Anticipated Fed Cat: S.T.P.	FFOS:	0	0	0	0	0	
FIP #: Future Cost: 0 Estimate Total: 1 :	Payments:	0	0	0	0	0	

^{*} Subject to the approval of the Transportation Improvement Plan by the governing Metropolitan Planning Organization.

Jun-25-2012 Section 4 - 3 District Southwest Dollars in Thousands



P.O. Box 270 Jefferson City, MO 65102

Construction contingency applied to construction cost in the year the project is awarded. Three percent project growth factor compounded annually is applied to right-of-way and construction costs in program years 2, 3, 4, and 5. STATE FISCAL YEAR PROJECT BUDGETING No inflation is applied to the Funding From Other Sources (FFOS) or Payments. 7/2012- 7/2013- 7/2014- 7/2015- 7/2016-Engineering includes PE costs, CE costs and R/W incidentals. 6/2013 6/2015 6/2016 6/2017 Prior Prog. 6/2014 County: Christian Pavement improvements on various sections of the southbound lanes from 1.0 mile south Engineering: 17 153 0 Route: US 65 of Rte. F to 0.5 mile north of Route EE. Job No.: 7P3006 R/W: Length: 4.78 MPO: N Construction: 2,280 0 Fund Cat: Taking Care Of System AC-State: 1.961 State: 489 Local: FFOS: 0 0 0 Thin Lift Overlay Fall 13 Anticipated Fed Cat: N.H.S. Awd Date: Payments: 0 TIP #: Estimate Total 2,450 Future Cost: Christian Safety improvements at Rtes. BB and A near Saddlebrook. County: 14 0 0 0 Engineering: **US 65** Route: 8P2418 R/W: Job No.: 0.30 Length: MPO: N 82 Construction: 0 0 Fund Cat: Safety State: 10 Local: FFOS: Awd Date: Winter 13 Anticipated Fed Cat: Safety Sec Cat: Safety Payments: 0 TIP#: Future Cost: Estimate Total County: Christian Pavement improvements on various sections from Rte. 125 to Rte. UU. 21 4 38 Engineering: RT T Route: Job No.: 8S2237 R/W: 0 0 10.14 MPO: N Length: 593 0 Construction: Fund Cat: Taking Care Of System AC-State: 598 State: 39 Local: 0 0 0 FFOS: Sec Cat: Thin Lift Overlay Awd Date: 2016 Anticipated Fed Cat: S.T.P. Payments: 0 TIP#: Future Cost: Estimate Total Christian Pavement improvements on various sections from County Road 194 to Rte. 14. \$274,000 County: 3 0 Engineering: 50 0 RT ZZ High Risk Rural Roads funds. Route: Job No.: 8S2277 R/W· 0 Length: 5.48 MPO: N Construction: 720 Fund Cat: Taking Care Of System AC-State: 618 State: 155 Local: FFOS: 0 274 0 0 Sec Cat: Thin Lift Overlay Awd Date: Fall 13 Anticipated Fed Cat: S.T.P. Payments: 0 TIP#: Future Cost: Estimate Total: County: **Dallas** Streambank stabilization on Rte. 38 at Greasy Creek in Dallas County. Project involves 1 1 2 12 Engineering: Route: MO 38 bridge A3058. **8S2439** R/W: 0 Job No.: 0.02 Length: MPO: N Construction: 167 Fund Cat: Taking Care Of System AC-State: 149 State: 35 Local: FFOS: 0 0 S.T.P. Sec Cat: Rehab And Reconst Awd Date: **2017** Anticipated Fed Cat: 0 Payments: TIP#: Future Cost: Estimate Total 186

Jun-25-2012 Section 4 - 4 District Southwest Dollars in Thousands

^{*} Subject to the approval of the Transportation Improvement Plan by the governing Metropolitan Planning Organization.



P.O. Box 270 Jefferson City, MO 65102

Construction contingency applied to construction cost in the year the project is awarded. Three percent project growth factor compounded annually is applied to right-of-way and construction costs in program years 2, 3, 4, and 5. STATE FISCAL YEAR PROJECT BUDGETING No inflation is applied to the Funding From Other Sources (FFOS) or Payments. 7/2012- 7/2013- 7/2014- 7/2015- 7/2016-Engineering includes PE costs, CE costs and R/W incidentals. 6/2013 6/2015 6/2016 6/2017 Prior Prog. 6/2014 County: **Dallas** Pavement improvements on various sections from Rte. 65 to Niangua River. 67 0 Engineering: Route: MO 64 Job No.: 8L1300H R/W: Length: 17.17 MPO: N Construction: 987 0 Fund Cat: Taking Care Of System AC-State: 850 State: 212 Local: FFOS: 0 0 0 Thin Lift Overlay Fall 13 Anticipated Fed Cat: S.T.P. Awd Date: Payments: 0 TIP #: Future Cost: Estimate Total 1.066 **Dallas** Pavement improvements on various sections of the northbound lanes from the Pomme de County: Engineering: 36 19 171 0 **US 65** Terre River to Route EE. Route: 7P2212 R/W: Job No.: 0 0 0 10.67 MPO: N Length: Construction: 0 2,632 Fund Cat: Taking Care Of System AC-State: 2,259 State: 564 Local: FFOS: Sec Cat: Thin Lift Overlay Awd Date: 2015 Anticipated Fed Cat: N.H.S. Payments: 0 TIP#: Future Cost: Estimate Total 2,859 County: **Dallas** Pavement improvements on various sections on southbound lanes from Route EE to the 19 174 0 Engineering: US 65 Route: Pomme de Terre River. Job No.: 7P2212B R/W: 0 0 10.67 MPO: N Length: 2,680 0 0 Construction: State: Fund Cat: Taking Care Of System AC-State: 2,299 575 Local: 0 FFOS: 0 0 Sec Cat: Thin Lift Overlay Awd Date: 2015 Anticipated Fed Cat: N.H.S. Payments: 0 2.874 TIP#: Future Cost: Estimate Total **Dallas** Bridge improvements over Coatney Branch north of Buffalo. Project involves bridge County: 35 39 0 Engineering: 0 0 **MO 73** G0910. Route: Job No.: 8S2169 R/W· Length: 0.20 MPO: N Construction: 205 49 Local: Fund Cat: Taking Care Of System Fed: 195 State: FFOS: 0 0 0 Sec Cat: Rehab And Reconst Awd Date: Winter 13 Anticipated Fed Cat: **Bridge** Payments: 0 TIP#: 279 Future Cost: Estimate Total: County: **Dallas** Pavement improvements on various sections from Rte. 65 to Rte. 73. 5 39 0 Engineering: Route: RT D 8L1300M 0 R/W: 0 Job No.: Length: 8.17 MPO: N Construction: 590 AC-State: Fund Cat: Taking Care Of System 508 State: 127 Local: FFOS: 0 0 0 Sec Cat: Thin Lift Overlay Awd Date: 2015 Anticipated Fed Cat: S.T.P. 0 Payments: TIP#: Future Cost: Estimate Total 641

Jun-25-2012 Section 4 - 5 District Southwest Dollars in Thousands

^{*} Subject to the approval of the Transportation Improvement Plan by the governing Metropolitan Planning Organization.



P.O. Box 270 Jefferson City, MO 65102

Construction contingency applied to construction cost in the year the project is awarded. Three percent project growth factor compounded annually is applied to right-of-way and construction costs in program years 2, 3, 4, and 5. STATE FISCAL YEAR PROJECT BUDGETING No inflation is applied to the Funding From Other Sources (FFOS) or Payments. 7/2012- 7/2013- 7/2014- 7/2015- 7/2016-Engineering includes PE costs, CE costs and R/W incidentals. **Prior Prog** 6/2013 6/2014 6/2015 6/2016 6/2017 County: **Dallas** Bridge improvements over Greasy Creek south of Buffalo. Project involves bridge N0335. Engineering: 150 73 0 0 Route: RT F Job No.: 8S2170 R/W: Length: 0.20 MPO: N Construction: 566 0 0 Fund Cat: Taking Care Of System **511** State: **128** Local: FFOS: 0 0 0 0 Rehab And Reconst Awd Date: Winter 13 Anticipated Fed Cat: Bridge Payments: 0 TIP #: 789 Future Cost: Estimate Total: Greene Pavement improvements on various sections from County Road 9 to Rte. 123 near County: 71 0 0 0 Engineering: **US 160** Willard. Part of a combination letting involving projects 8L1300G, 9P2261E and Route: 8L1300T 8L1300T. R/W: Job No.: 8.57 Length: MPO: N 939 Construction: 0 0 Fund Cat: Taking Care Of System **808** State: **202** Local: FFOS: Sec Cat: Thin Lift Overlay Fall 12 Anticipated Fed Cat: S.T.P. Awd Date: Payments: 0 TIP#: Future Cost: Estimate Total 1.014 County: Greene Pavement improvements on various sections from Rte. 125 to Rtes. VV and B in 15 0 0 240 0 Engineering: US 60 Route: Rogersville. Part of a combination letting involving projects 8P2441 and 7P3007. Job No.: 8P2441 R/W: 3.13 MPO: N Length: 2,344 0 Construction: Fund Cat: Taking Care Of System AC-State: 2,067 State: 517 Local: 0 0 0 FFOS: Sec Cat: Thin Lift Overlay Awd Date: Fall 12 Anticipated Fed Cat: N.H.S. Payments: 0 2,599 TIP#: Future Cost: Estimate Total: Greene County: Pavement improvements on various sections of the southbound lanes from the Pomme de 2 Engineering: 17 181 0 **US 65** Terre River to Route KK. Route: Job No.: 7P2212C R/W· 0 Length: 6.31 MPO: Y Construction: 2,767 Fund Cat: Taking Care Of System AC-State: 2,375 State: **592** Local: FFOS: 0 0 Sec Cat: Thin Lift Overlay Awd Date: 2015 Anticipated Fed Cat: N.H.S. Payments: 0 TIP#: Future Cost: Estimate Total: Pavement improvements on various sections from Rte. 13 to Sunset Street in Fair Grove. County: Greene 38 0 0 0 Engineering: Route: RT CC Part of a combination letting involving projects 8L1300G, 9P2261E and 8L1300T. 8L1300G R/W: 0 Job No.: Length: 10.43 MPO: N Construction: 494 Fund Cat: Taking Care Of System AC-State: **425** State: 107 Local: FFOS: 0 0 0 0 Sec Cat: Thin Lift Overlay S.T.P. Awd Date: **Fall 12** Anticipated Fed Cat: 0 Payments: TIP#: Future Cost: Estimate Total 536

Jun-25-2012 Section 4 - 6 District Southwest Dollars in Thousands

^{*} Subject to the approval of the Transportation Improvement Plan by the governing Metropolitan Planning Organization.



P.O. Box 270 Jefferson City, MO 65102

Construction contingency applied to construction cost in the year the project is awarded. Three percent project growth factor compounded annually is applied to right-of-way and construction costs in program years 2, 3, 4, and 5. STATE FISCAL YEAR PROJECT BUDGETING No inflation is applied to the Funding From Other Sources (FFOS) or Payments. 7/2012- 7/2013- 7/2014- 7/2015- 7/2016-Engineering includes PE costs, CE costs and R/W incidentals. 6/2013 6/2015 6/2016 6/2017 Prior Prog. 6/2014 County: Greene Safety improvements on various sections from Rte. 13 to Sunset Street in Fair Grove. 90 0 Engineering: Route: RT CC \$531,000 funded by the High Risk Rural Roads Program. Part of a combination letting Job No.: 9P2261E involving projects 8L1300G, 9P2261E and 8L1300T. R/W: Length: 10.75 MPO: N Construction: 590 0 0 68 Local: Fund Cat: Safety Fed: **612** State: FFOS: 531 0 0 0 Fall 12 Anticipated Fed Cat: Sec Cat: Safety Awd Date: Safety Payments: 0 TIP #: Future Cost: 680 Estimate Total Greene Bridge improvements over I-44 at Rtes. N/T interchange west of Springfield. Project County: 118 2 70 81 0 Engineering: RT N involves bridge A0230. Route: 8S2407 R/W: Job No.: 0 0 0.01 Length: MPO: N Construction: 0 1,679 Fund Cat: Taking Care Of System Fed: **1,466** State: 366 Local: FFOS: 0 Awd Date: Sec Cat: Rehab And Reconst 2015 Anticipated Fed Cat: Bridge Payments: 0 TIP#: Future Cost: Estimate Total 1.950 County: Henry Bridge improvements over Truman Lake. Project involves bridge A0487. 250 2 0 208 0 Engineering: MO 13 Route: Job No.: 4P1892 R/W: 0 0.40 MPO: N Length: 3,090 0 Construction: State: Fund Cat: Statewide Interstate And Major Bridge Fed: **2,641 659** Local: 0 0 FFOS: 0 Sec Cat: Rehab And Reconst Awd Date: 2014 Anticipated Fed Cat: **Bridge** Payments: 0 3,550 TIP#: Future Cost: Estimate Total Hickory County: Pavement improvements on various sections from Rte. 83 to Rte. 64. 2 29 Engineering: 0 MO 254 Route: Job No.: 8L1300P R/W· 0 Length: 7.20 MPO: N Construction: 422 Fund Cat: Taking Care Of System AC-State: 365 State: 89 Local: FFOS: 0 0 Sec Cat: Thin Lift Overlay Awd Date: 2015 Anticipated Fed Cat: S.T.P. Payments: 0 TIP#: Future Cost: Estimate Total: County: Hickory Bridge improvements over Pomme de Terre River in Hermitage. Project involves bridge 111 77 0 0 Engineering: Route: MO 254 A0682. **8S2408** R/W: 0 0 Job No.: Length: 0.20 MPO: N Construction: 969 AC-State: Fund Cat: Taking Care Of System 926 State: 231 Local: FFOS: 0 0 0 Rehab And Reconst S.T.P. Sec Cat: Awd Date: **Fall 13** Anticipated Fed Cat: 0 Payments: TIP#: Future Cost: Estimate Total 1,15

Jun-25-2012 Section 4 - 7 District Southwest Dollars in Thousands

^{*} Subject to the approval of the Transportation Improvement Plan by the governing Metropolitan Planning Organization.



P.O. Box 270 Jefferson City, MO 65102

Construction contingency applied to construction cost in the year the project is awarded. Three percent project growth factor compounded annually is applied to right-of-way and construction costs in program years 2, 3, 4, and 5. STATE FISCAL YEAR PROJECT BUDGETING No inflation is applied to the Funding From Other Sources (FFOS) or Payments. 7/2012- 7/2013- 7/2014- 7/2015- 7/2016-Engineering includes PE costs, CE costs and R/W incidentals. 6/2013 6/2015 6/2016 6/2017 Prior Prog. 6/2014 County: Hickory Pavement improvements on various sections from Rte. D to east of Little Niangua River Engineering: 12 113 0 0 Route: **US 54** and on various sections Rte. 64B, Rte. RA, and Rte. J. Part of a combination letting Job No.: 8P2269 involving projects 8P2269, 8L1300S and 9P2261B. R/W: Length: 8.05 MPO: N Construction: 1,511 0 0 AC-State: 1.299 Fund Cat: Taking Care Of System State: 325 Local: FFOS: 0 0 0 Fall 12 Anticipated Fed Cat: S.T.P. Thin Lift Overlay Awd Date: Payments: 0 TIP #: Estimate Total 1.636 Future Cost: Hickory Pavement improvements on various sections from Rtes. D/NN in Nemo to Rte. D in Polk County: Engineering: 48 0 0 0 MO 64 County. Part of a combination letting involving projects 8P2269, 8L1300S and 9P2261B. Route: 8L1300S R/W: Job No.: 9.49 MPO: N Length: Construction: 646 0 0 Fund Cat: Taking Care Of System 555 State: 139 Local: FFOS: Awd Date: Fall 12 Anticipated Fed Cat: S.T.P. Sec Cat: Thin Lift Overlay Payments: 0 TIP#: Future Cost: Estimate Total County: Hickory Safety improvements on various sections from Rtes. D/NN in Nemo to Rte. D in Polk 10 0 0 60 0 Engineering: MO 64 Route: County, \$351,000 funded by High Risk Rural Roads Program funds. Part of a Job No.: 9P2261B combination letting involving projects 8P2269, 8L1300S and 9P2261B. R/W: 1.32 MPO: N Length: 390 0 Construction: Fund Cat: Safety Fed: 405 State: 45 Local: 0 0 0 FFOS: 351 Sec Cat: Safety Awd Date: Fall 12 Anticipated Fed Cat: Safety 0 Payments: 0 460 TIP#: Future Cost: Estimate Total Hickory County: Pavement improvements on various sections from Rte. 64 to end of route. 2 Engineering: 1 11 0 MO 64B Route: Job No.: 8L1300B R/W· 0 0 Length: 2.25 MPO: N Construction: 150 32 Local: Fund Cat: Taking Care Of System AC-State: 132 State: FFOS: 0 0 Sec Cat: Thin Lift Overlay Awd Date: 2015 Anticipated Fed Cat: S.T.P. Payments: 0 TIP#: 168 Future Cost: Estimate Total: County: Hickory Turn-lane improvements at various locations from Rte. 54 to Rte. 73. 82 55 0 0 Engineering: Route: US 65 8P2456 R/W: 24 0 Job No.: Length: 20.28 MPO: N Construction: 788 Fund Cat: Major Projects & Emerging Needs AC-State: 759 State: 190 Local: FFOS: 0 0 0 Awd Date: 2014 Anticipated Fed Cat: Sec Cat: Regional N.H.S. 0 Payments: TIP#: Future Cost: Estimate Total 949

Jun-25-2012 Section 4 - 8 District Southwest Dollars in Thousands

^{*} Subject to the approval of the Transportation Improvement Plan by the governing Metropolitan Planning Organization.



P.O. Box 270 Jefferson City, MO 65102

Construction contingency applied to construction cost in the year the project is awarded. Three percent project growth factor compounded annually is applied to right-of-way and construction costs in program years 2, 3, 4, and 5. STATE FISCAL YEAR PROJECT BUDGETING No inflation is applied to the Funding From Other Sources (FFOS) or Payments. 7/2012- 7/2013- 7/2014- 7/2015- 7/2016-Engineering includes PE costs, CE costs and R/W incidentals. 6/2013 6/2014 Prior Prog. 6/2015 6/2016 6/2017 County: Hickory Pavement improvements on various sections from Rte. 64 to end of route near Pittsburg. 5 10 Engineering: Route: RT J Job No.: 8L1300U R/W: Length: 2.50 MPO: N Construction: 0 141 0 State: Fund Cat: Taking Care Of System AC-State: 126 31 Local: FFOS: 0 0 0 Thin Lift Overlay S.T.P. Awd Date: 2015 Anticipated Fed Cat: Payments: 0 TIP #: Future Cost: Estimate Total Hickory Pavement improvements on various sections from Rte. 64 to end of route near Pittsburg. County: 2 9 0 Engineering: RT RA Route: 8L1300C R/W: Job No.: 0 2.24 Length: MPO: N Construction: 0 110 Fund Cat: Taking Care Of System State: 23 Local: FFOS: Sec Cat: Thin Lift Overlay Awd Date: S.T.P. 2015 Anticipated Fed Cat: Payments: TIP#: Future Cost: Estimate Total 126 Jasper County: Intersection improvements at Rte. 43 (Main Street) in Airport Drive. 281 184 0 213 0 Engineering: MO 171 Route: Job No.: 7P0820 R/W: 50 0 0.40 MPO: Y Length: 3,042 0 Construction: Fund Cat: Major Projects & Emerging Needs AC-State: **2,793** State: **696** Local: 0 0 FFOS: 0 Sec Cat: **System Expansion** Awd Date: Fall 13 Anticipated Fed Cat: N.H.S. Payments: 0 3.770 TIP#: 12H-08 Future Cost: Estimate Total: Jasper County: Pavement improvements on various sections from the Kansas state line to west of Rte. 43 41 0 Engineering: 122 0 0 MO 171 in Airport Drive. Part of a combination letting involving projects 7P2155B, 7P2155C and Route: Job No.: 7P2155B 7P2155D. R/W· Length: 15.13 MPO: Y Construction: 1,592 Fund Cat: Taking Care Of System AC-State: 1,371 State: 343 Local: FFOS: 0 0 Sec Cat: Thin Lift Overlay Awd Date: Fall 12 Anticipated Fed Cat: N.H.S. Payments: 0 TIP#: 4HS-11 Future Cost: 1,755 Estimate Total: Jasper Pavement improvements on various sections of MacArthur Drive from Rte. 43 (Main County: 13 35 0 0 0 Engineering: Route: MO 171 Street) in Airport Drive to 0.1 mile west of Bus. 71 in Webb City. Part of a combination 7P2155C letting involving projects 7P2155B, 7P2155C and 7P2155D. R/W: 0 Job No.: Length: 1.87 MPO: Y Construction: 457 Fund Cat: Taking Care Of System AC-State: 394 State: 98 Local: FFOS: 0 0 0 0 N.H.S. Sec Cat: Thin Lift Overlay Awd Date: **Fall 12** Anticipated Fed Cat: 0 Payments: TIP#: 7P2155C Future Cost: Estimate Total

Jun-25-2012 Section 4 - 9 District Southwest Dollars in Thousands

^{*} Subject to the approval of the Transportation Improvement Plan by the governing Metropolitan Planning Organization.



P.O. Box 270 Jefferson City, MO 65102

Construction contingency applied to construction cost in the year the project is awarded. Three percent project growth factor compounded annually is applied to right-of-way and construction costs in program years 2, 3, 4, and 5. STATE FISCAL YEAR PROJECT BUDGETING No inflation is applied to the Funding From Other Sources (FFOS) or Payments. 7/2012- 7/2013- 7/2014- 7/2015- 7/2016-Engineering includes PE costs, CE costs and R/W incidentals. 6/2013 6/2015 6/2016 6/2017 Prior Prog. 6/2014 County: Jasper Pavement improvements on various sections from 0.1 mile west of Bus. 71 in Webb City to Engineering: 65 249 0 Route: MO 171 Rte. 71 in Carthage. Part of a combination letting involving projects 7P2155B, 7P2155C Job No.: 7P2155D and 7P2155D. R/W: Length: 8.75 MPO: Y 3,259 Construction: 0 0 Fund Cat: Taking Care Of System AC-State: **2.806** State: **702** Local: FFOS: 0 0 0 Thin Lift Overlay Fall 12 Anticipated Fed Cat: N.H.S. Awd Date: Payments: TIP #: 6HS-11 Estimate Total 3,573 Future Cost: Jasper Ramp improvements at Rte. HH in Carterville. County: 300 103 330 0 0 Engineering: MO 171 Route: 7P2198 R/W: Job No.: 150 0 0.59 MPO: Y Length: Construction: 2,589 0 Fund Cat: Major Projects & Emerging Needs AC-State: 2,537 State: 635 Local: FFOS: 0 Fall 13 Anticipated Fed Cat: N.H.S. Sec Cat: Safety Awd Date: Payments: 0 TIP#: 7HS-11 Future Cost: Estimate Total 3,472 County: Jasper Pavement improvements on various sections from north of Rte. 171 to south of Murphy 15 2 2 2 60 Engineering: MO 43 Route: Boulevard in Joplin. Job No.: 7P2220C R/W: 0 0 MPO: Y Length: 3.04 917 0 Construction: Fund Cat: Taking Care Of System AC-State: 788 State: 195 Local: 0 0 0 FFOS: Sec Cat: Thin Lift Overlay Awd Date: 2016 Anticipated Fed Cat: S.T.P. Payments: 0 998 TIP#: Future Cost: Estimate Total Jasper County: Pavement improvements on various sections from Rte. E to Rte. 71 in Carthage. 11 0 Engineering: 46 0 0 MO 571 Route: Job No.: 7P2155F R/W· Length: 1.65 MPO: N Construction: 593 Fund Cat: Taking Care Of System AC-State: **511** State: 128 Local: FFOS: 0 0 0 Sec Cat: Thin Lift Overlay Awd Date: Fall 12 Anticipated Fed Cat: S.T.P. Payments: 0 TIP#: Future Cost: Estimate Total: County: Jasper Various improvements on disconnected sections from Duquesne Road to Rte. 249. 84 2 96 0 0 Engineering: MO 66 \$962.000 earmarked from SAFETEA-LU (MO167). Route: 7S0594C R/W: 0 Job No.: Length: 1.94 MPO: Y Construction: 1,240 Fund Cat: Major Projects & Emerging Needs Fed: 1.071 State: **267** Local: FFOS: 0 962 0 Sec Cat: System Expansion Fall 13 Anticipated Fed Cat: Awd Date: Earmark 0 Payments: TIP#: Future Cost: Estimate Total 1,422

Jun-25-2012 Section 4 - 10 District Southwest Dollars in Thousands

^{*} Subject to the approval of the Transportation Improvement Plan by the governing Metropolitan Planning Organization.



P.O. Box 270 Jefferson City, MO 65102

Construction contingency applied to construction cost in the year the project is awarded. Three percent project growth factor compounded annually is applied to right-of-way and construction costs in program years 2, 3, 4, and 5. STATE FISCAL YEAR PROJECT BUDGETING No inflation is applied to the Funding From Other Sources (FFOS) or Payments. 7/2012- 7/2013- 7/2014- 7/2015- 7/2016-Engineering includes PE costs, CE costs and R/W incidentals. 6/2013 Prior Prog. 6/2014 6/2015 6/2016 6/2017 County: Lawrence Pavement improvements on various sections from Rte. 60 in Marionville to 1.0 mile east of Engineering: 22 218 Route: **MO 14** Rte. N. \$850,000 from the High Risk Rural Roads Program. Part of a combination letting Job No.: 8S2444 involving projects 8S2416, 8S2414, 8S2443, 8S2444. R/W: Length: 15.20 MPO: N Construction: 3,238 0 Fund Cat: Taking Care Of System AC-State: 2.783 State: 695 Local: FFOS: 0 850 0 0 S.T.P. Sec Cat: Thin Lift Overlay Awd Date: Fall 13 Anticipated Fed Cat: Payments: 0 TIP #: Future Cost: 3,478 Estimate Total Lawrence Pavement improvements on various sections from County Road 2195 to Rte. 60. County: 14 2 2 51 0 Engineering: MO 39 Route: 7P2207 R/W: Job No.: 0 0 4.15 MPO: N Length: Construction: 0 753 0 Fund Cat: Taking Care Of System State: 161 Local: FFOS: Awd Date: S.T.P. Sec Cat: Thin Lift Overlay 2015 Anticipated Fed Cat: Payments: 0 TIP#: Future Cost: Estimate Total County: Lawrence Pavement improvements on various sections from 1.6 miles west of Rte. 39 to Rte. 60. 2 30 2 0 Engineering: **BU 60** Route: Job No.: 7S2208 R/W: 0 0 3.53 MPO: N Length: 428 0 0 Construction: Fund Cat: Taking Care Of System AC-State: 370 State: 92 Local: 0 0 0 FFOS: Sec Cat: Thin Lift Overlay Awd Date: 2015 Anticipated Fed Cat: S.T.P. Payments: 0 469 TIP#: Future Cost: Estimate Total: McDonald Roadway improvements from Pineville to the Arkansas state line (BellaVista). County: 2 Engineering: 10,901 2 3,860 0 Route: US 71 Construction funding from 7P2157. Amendment 3 new major project. 7P0601 Job No.: R/W· 4,610 4.93 MPO: N Length: Construction: 12,986 AC-State: 13,481 State: 3,369 Local Fund Cat: Amendment 3 **System Expansion** 2015 Anticipated Fed Cat: N.H.S. Federal Oversight Sec Cat: Awd Date: FFOS: 0 0 25,001 -TIP#: 32,361 Future Cost: Estimate Total: Payments: 0 50,000 Newton Job Order Contracting for pavement repair from the Oklahoma State line to Greene County: 16 0 0 0 Engineering: IS 44 Route: County. 2I2165N 0 R/W: Job No.: 59.88 Length: MPO: Y Construction: 200 Fund Cat: Statewide Interstate And Major Bridge State: **216** Local: FFOS: 0 0 0 0 **Preventive Maint** Sec Cat: Awd Date: **Spring 13** Anticipated Fed Cat: State 0 Payments: TIP#: Future Cost: Estimate Total 216

^{*} Subject to the approval of the Transportation Improvement Plan by the governing Metropolitan Planning Organization.



P.O. Box 270 Jefferson City, MO 65102

Construction contingency applied to construction cost in the year the project is awarded. Three percent project growth factor compounded annually is applied to right-of-way and construction costs in program years 2, 3, 4, and 5. STATE FISCAL YEAR PROJECT BUDGETING No inflation is applied to the Funding From Other Sources (FFOS) or Payments. 7/2012- 7/2013- 7/2014- 7/2015- 7/2016-Engineering includes PE costs, CE costs and R/W incidentals. 6/2013 6/2015 6/2016 6/2017 Prior Prog. 6/2014 County: Newton Pavement improvements from the Oklahoma State line to Bus. 71. 143 81 224 0 Engineering: Route: IS 44 Job No.: 712214 R/W: Length: 8.80 MPO: Y Construction: 3.336 0 Fund Cat: Statewide Interstate And Major Bridge AC-State: **3.277** State: 364 Local: FFOS: 0 0 0 I/M Rehab And Reconst Awd Date: **Fall 13** Anticipated Fed Cat: Payments: 0 TIP#: 10HS-11 Estimate Total: 3,784 Future Cost: Newton Roadway improvements at Kodiak Road in Neosho. Cost Share with Neosho County: Engineering: 176 62 0 0 0 Transportation Development District. MTFC loan for SFY 2013 construction. Payback US 60 Route: 7P2177 for 50% of project costs from Cost Share Program in SFY 2013. R/W: Job No.: Length: 0.44 MPO: N Construction: 779 0 Fund Cat: Major Projects & Emerging Needs AC-State: State: 12 Local: 779 FFOS: 779 Sec Cat: Safety Winter 13 Anticipated Fed Cat: S.T.P. Awd Date: Payments: 0 TIP#: Future Cost: Estimate Total 1.017 County: Newton Roadway improvements and frontage roads 0.3 mile east of Kodiak Road in Neosho. Cost 390 0 0 150 0 Engineering: **US 60** Share with the Neosho Transportation Development District. \$3,309,000 from TDD. Route: Job No.: 7P2178 \$269,000 from Cost Share. R/W: 2 0.23 MPO: N Length: 3,910 0 Construction: 29 Local: 3,309 Fund Cat: Major Projects & Emerging Needs AC-State: 724 State: 0 0 0 FFOS: 3,578 Sec Cat: Regional Awd Date: Winter 13 Anticipated Fed Cat: S.T.P. Payments: 0 4,452 TIP#: Future Cost: Estimate Total Newton Roadway improvements 0.3 mile east of Bus, 71 in Neosho, Cost Share with the Neosho County: 181 0 Engineering: 77 0 0 **US 60** Transportation Development District. \$1,174,000 from TDD. Route: Job No.: 7P2179 R/W· Length: 0.24 MPO: N Construction: 1,174 15 Local: 1,174 Fund Cat: Major Projects & Emerging Needs AC-State: 62 State: FFOS: 1,174 0 0 0 Sec Cat: Safety Awd Date: Winter 13 Anticipated Fed Cat: S.T.P. Payments: 0 TIP#: Future Cost: Estimate Total: County: Newton Pavement improvements on various sections from the Oklahoma State line to west of Rte. 29 2 10 114 0 Engineering: Route: US 60 71. 7P2201 0 R/W: 0 Job No.: Length: 11.38 MPO: N Construction: 1,732 Fund Cat: Taking Care Of System AC-State: 1.488 State: 370 Local: FFOS: 0 0 0 Sec Cat: Thin Lift Overlay 2015 Anticipated Fed Cat: Awd Date: S.T.P. Payments: TIP#: Future Cost: Estimate Total 1.887

Jun-25-2012 Section 4 - 12 District Southwest Dollars in Thousands

^{*} Subject to the approval of the Transportation Improvement Plan by the governing Metropolitan Planning Organization.



P.O. Box 270 Jefferson City, MO 65102

Construction contingency applied to construction cost in the year the project is awarded. Three percent project growth factor compounded annually is applied to right-of-way and construction costs in program years 2, 3, 4, and 5. STATE FISCAL YEAR PROJECT BUDGETING No inflation is applied to the Funding From Other Sources (FFOS) or Payments. 7/2012- 7/2013- 7/2014- 7/2015- 7/2016-Engineering includes PE costs, CE costs and R/W incidentals. 6/2013 Prior Prog. 6/2014 6/2015 6/2016 6/2017 County: Newton Pavement improvements on various sections from Bus. 71 to Rte. E. 27 5 106 Engineering: Route: **US 60** Job No.: 7P2202 R/W: Length: 11.15 MPO: N Construction: 0 1,606 0 Fund Cat: Taking Care Of System AC-State: 1.378 State: 344 Local: FFOS: 0 0 0 Thin Lift Overlay S.T.P. Awd Date: 2015 Anticipated Fed Cat: Payments: 0 TIP #: 1,749 Future Cost: Estimate Total: Newton Pavement improvements on various sections from Rte. E to 0.8 mile west of Rtes. M/W. County: Engineering: 2 2 30 0 US 60 Route: 7P2203 R/W: Job No.: 0 0 MPO: N Length: 2.93 Construction: 0 434 0 Fund Cat: Taking Care Of System 375 State: 93 Local: FFOS: Sec Cat: Thin Lift Overlay Awd Date: 2015 Anticipated Fed Cat: S.T.P. Payments: 0 TIP#: Future Cost: Estimate Total County: Newton Pavement improvements on various sections from 0.8 mile west of Rtes. M/W in Newton 41 7 146 0 Engineering: **US 60** Route: County to Rte. 37 in Lawrence County. Job No.: 7P2204 R/W: 0 0 15.21 MPO: N Length: 2,225 0 0 Construction: Fund Cat: Taking Care Of System AC-State: 1.909 State: **476** Local: 0 0 FFOS: 0 Sec Cat: Thin Lift Overlay Awd Date: 2015 Anticipated Fed Cat: S.T.P. Payments: TIP#: 2,426 Future Cost: Estimate Total Newton County: Pavement improvements on various sections from Rte. 60 to Hickory Creek. 22 2 8 Engineering: 108 0 **BU 60** Route: Job No.: 7P2205 R/W· Length: 3.50 MPO: N Construction: 1,640 Fund Cat: Taking Care Of System AC-State: 1,407 State: **351** Local: FFOS: 0 0 Sec Cat: Thin Lift Overlay Awd Date: 2015 Anticipated Fed Cat: S.T.P. 1,780 Payments: 0 TIP#: Future Cost: Estimate Total: County: Polk Pavement improvements on various sections from County Road 1300 in St. Clair County 71 637 0 0 Engineering: to County Road 2 in Greene County. \$2,748,000 earmarked from SAFETEA-LU Route: MO 13 7P3001 0 (MO166). R/W: 0 Job No.: Length: 26.05 MPO: N Construction: 9.538 Fund Cat: Taking Care Of System AC-State: **8.197** State: **2.049** Local: FFOS: 2,748 0 0 Sec Cat: Thin Lift Overlay N.H.S. Awd Date: **Fall 13** Anticipated Fed Cat: 0 Payments: TIP#: Future Cost: Estimate Total 10.246

Jun-25-2012 Section 4 - 13 District Southwest Dollars in Thousands

 $^{{}^*\} Subject\ to\ the\ approval\ of\ the\ Transportation\ Improvement\ Plan\ by\ the\ governing\ Metropolitan\ Planning\ Organization.$



P.O. Box 270 Jefferson City, MO 65102

Construction contingency applied to construction cost in the year the project is awarded. Three percent project growth factor compounded annually is applied to right-of-way and construction costs in program years 2, 3, 4, and 5. STATE FISCAL YEAR PROJECT BUDGETING No inflation is applied to the Funding From Other Sources (FFOS) or Payments. 7/2012- 7/2013- 7/2014- 7/2015- 7/2016-Engineering includes PE costs, CE costs and R/W incidentals. 6/2013 Prior Prog. 6/2014 6/2015 6/2016 6/2017 County: Polk Pavement improvements from Pinewood Drive to Route WW north of Springfield. 89 Engineering: Route: MO 13 Job No.: 7P3005 R/W: Length: 7.00 MPO: N Construction: 1,302 0 Fund Cat: Taking Care Of System AC-State: 1.120 State: 278 Local: FFOS: 0 0 0 Thin Lift Overlay Awd Date: Fall 13 Anticipated Fed Cat: N.H.S. Payments: 0 TIP #: 1.398 Future Cost: Estimate Total Polk Pavement improvements on various sections from Route 13 to Route D in Bolivar. County: 2 28 0 0 Engineering: MO 32 Route: 8P2270B R/W: Job No.: 0 Length: 2.98 MPO: N Construction: 392 Fund Cat: Taking Care Of System 339 State: 83 Local: FFOS: 0 Awd Date: S.T.P. Sec Cat: Thin Lift Overlay Fall 13 Anticipated Fed Cat: Payments: 0 TIP#: Future Cost: Estimate Total 422 County: Polk Pavement improvements on various sections from Rte. D to Rte. 65 in Louisburg. 38 0 2 0 Engineering: MO 64 Route: Job No.: 8S2342 R/W: 0 9.34 MPO: N Length: 540 0 Construction: Fund Cat: Taking Care Of System AC-State: 465 State: 115 Local: 0 0 FFOS: 0 Sec Cat: Thin Lift Overlay Awd Date: Fall 13 Anticipated Fed Cat: S.T.P. Payments: 0 TIP#: Future Cost: Estimate Total: Polk Pavement improvements on various sections of Springfield Ave. from Route 32 to Drake County: 2 0 Engineering: 10 0 MO 83 Street in Bolivar. Part of a combination letting involving projects 8S2283 and 8P2270C. Route: Job No.: 8P2270C R/W· 0 Length: 0.82 MPO: N Construction: 119 Fund Cat: Taking Care Of System AC-State: 105 State: 26 Local: FFOS: 0 0 Sec Cat: Thin Lift Overlay Awd Date: Fall 13 Anticipated Fed Cat: S.T.P. Payments: 0 TIP#: Future Cost: Estimate Total: County: Polk Pavement improvements on various sections of Springfield Ave. from Drake Street to Rte. 5 43 0 0 Engineering: Route: MO 83 13 in Bolivar. Part of a combination letting involving projects 8S2283 and 8P2270C. 8S2283 R/W: 0 Job No.: Length: 1.74 MPO: N Construction: 617 Fund Cat: Taking Care Of System AC-State: 533 State: 132 Local: FFOS: 0 0 0 Fall 13 Anticipated Fed Cat: S.T.P. Sec Cat: Thin Lift Overlay Awd Date: 0 Payments: TIP#: Future Cost: Estimate Total 666

Jun-25-2012 Section 4 - 14 District Southwest Dollars in Thousands

^{*} Subject to the approval of the Transportation Improvement Plan by the governing Metropolitan Planning Organization.



P.O. Box 270 Jefferson City, MO 65102

Construction contingency applied to construction cost in the year the project is awarded. Three percent project growth factor compounded annually is applied to right-of-way and construction costs in program years 2, 3, 4, and 5. STATE FISCAL YEAR PROJECT BUDGETING No inflation is applied to the Funding From Other Sources (FFOS) or Payments. 7/2012- 7/2013- 7/2014- 7/2015- 7/2016-Engineering includes PE costs, CE costs and R/W incidentals. 6/2013 6/2014 Prior Prog. 6/2015 6/2016 6/2017 County: Polk Pavement improvements on various sections from Rte. 64 to Rte. 32. 6 69 Engineering: Route: RT D Job No.: 8S2343 R/W: Length: 13.70 MPO: N Construction: 0 1,039 0 Fund Cat: Taking Care Of System AC-State: 893 State: 222 Local: FFOS: 0 A 0 Thin Lift Overlay S.T.P. Sec Cat: Awd Date: 2015 Anticipated Fed Cat: Payments: 0 TIP #: Future Cost: Estimate Total 1,115 St. Clair Roadway improvements at Rte. 82 in Osceola. \$1.25 million for construction from FY County: 1.210 1.364 0 0 0 Engineering: MO 13 2010 Appropriations Bill Earmark Demo ID MO239. Route: 7P0428I R/W: 20 Job No.: 0.40 MPO: N Length: Construction: 7,249 0 Fund Cat: Major Projects & Emerging Needs Fed: **6.906** State: 1,727 Local: FFOS: 1,250 **Systems Operations** Awd Date: Spring 13 Anticipated Fed Cat: Sec Cat: Earmark Payments: 0 TIP#: Future Cost: Estimate Total 9.843 County: Stone Pavement improvements on various sections from Routes 160, 13 and 248 Jct. to the 0 0 208 0 Engineering: MO 13 Route: Arkansas state line. Part of a combination letting involving projects 8S3000, 7S3007, Job No.: 7P3002 8P2270 and 7P3002. R/W: Length: 23.28 MPO: N 2,713 0 Construction: Fund Cat: Taking Care Of System AC-State: **2.337** State: **584** Local: 0 0 0 FFOS: Sec Cat: Thin Lift Overlay Awd Date: Fall 12 Anticipated Fed Cat: S.T.P. Payments: 0 2,921 TIP#: Future Cost: Estimate Total: Stone Bridge improvements over Table Rock Lake. Project involves bridge A0585. County: 534 2 2 100 Engineering: 539 **MO 13** Route: Job No.: 8P2249 R/W· 0 0 Length: 0.34 MPO: N Construction: 8,565 Fund Cat: Taking Care Of System Fed: **7.367** State: 1,841 Local: FFOS: 0 0 0 Sec Cat: Rehab And Reconst Awd Date: 2016 Anticipated Fed Cat: **Bridge** Payments: 0 TIP#: 9,742 Future Cost: Estimate Total: County: Stone Signal improvements at Kissee Avenue in Kimberling City. 2 2 19 20 Engineering: Route: MO 13 8P2391 R/W: 0 0 0 Job No.: 0.20 Length: MPO: N Construction: 279 Fund Cat: Taking Care Of System AC-State: 258 State: 64 Local: FFOS: 0 0 0 2016 Anticipated Fed Cat: S.T.P. Sec Cat: **Systems Operations** Awd Date: 0 Payments: TIP#: Future Cost: Estimate Total 322

Jun-25-2012 Section 4 - 15 District Southwest Dollars in Thousands

^{*} Subject to the approval of the Transportation Improvement Plan by the governing Metropolitan Planning Organization.



P.O. Box 270 Jefferson City, MO 65102

Construction contingency applied to construction cost in the year the project is awarded. Three percent project growth factor compounded annually is applied to right-of-way and construction costs in program years 2, 3, 4, and 5. STATE FISCAL YEAR PROJECT BUDGETING No inflation is applied to the Funding From Other Sources (FFOS) or Payments. 7/2012- 7/2013- 7/2014- 7/2015- 7/2016-Engineering includes PE costs, CE costs and R/W incidentals. 6/2013 6/2014 6/2015 6/2016 6/2017 Prior Prog. County: Stone Pavement improvements on various sections from Route 13 to Route 65 in Branson. Engineering: 13 137 0 Route: **MO 76** Job No.: 7P3004 R/W: Length: 12.09 MPO: N Construction: 2.033 0 Fund Cat: Taking Care Of System AC-State: 1.746 State: 437 Local: FFOS: 0 0 0 Thin Lift Overlay Fall 13 Anticipated Fed Cat: S.T.P. Awd Date: Payments: 0 TIP #: Estimate Total: 2,183 Future Cost: Stone Roadway improvements from Rte. 265 to Rte. 465. County: 159 125 0 0 Engineering: MO 76 Route: 8P2419 R/W: 338 Job No.: 0 0.38 MPO: N Length: Construction: 1.843 0 Fund Cat: Major Projects & Emerging Needs AC-State: 1,850 State: 463 Local: FFOS: 0 S.T.P. Sec Cat: Regional Awd Date: **2014** Anticipated Fed Cat: Payments: 0 TIP#: Future Cost: Estimate Total 2,472 County: Stone Safety improvements from Rte. 13 (South Jct.) to Rte. 65. 0 0 73 0 Engineering: MO 86 Route: Job No.: 8P2385 R/W: 11.53 MPO: N Length: 563 0 Construction: Fund Cat: Safety Fed: 573 State: 63 Local: 0 0 0 FFOS: 0 Sec Cat: Safety Awd Date: Fall 12 Anticipated Fed Cat: Safety Payments: 0 TIP#: Future Cost: Estimate Total: 641 Pavement improvements on various sections from Rte. 65 to Rte. 76 east of Forsyth. Taney County: 0 Engineering: 133 0 0 \$438,000 Repeat Offender, \$48,000 Open Container and \$12,000 High Risk Rural Roads Route: **US 160** funds. Part of a combination letting involving projects 8P0813D, 8L1300L, 8L1300O and R/W· 8L1300L Job No.: 8S2442. Construction: 1,793 14.23 MPO: N Length: Fund Cat: Taking Care Of System AC-State: 1,540 State: **386** Local: FFOS: 498 0 0 Sec Cat: Thin Lift Overlay Awd Date: Fall 12 Anticipated Fed Cat: S.T.P. Payments: 0 TIP#: Future Cost: Estimate Total Intersection improvements at various locations between Rte. F and Rte. 76. \$596,832 FY County: Tanev Engineering: 60 92 0 0 0 2009 Appropriations Earmark Demo ID MO227, Part of a combination letting involving Route: **US 160** 8P0813D 48 Job No.: projects 8P0813D, 8L1300L, 8L1300O and 8S2442. R/W: Length: 7.36 MPO: N Construction: 749 Fund Cat: Major Projects & Emerging Needs 673 State: 168 Local: FFOS: 0 0 597 0 Sec Cat: System Expansion S.T.P. Awd Date: **Fall 12** Anticipated Fed Cat: 0 0 Payments: TIP#: Future Cost: Estimate Total

Jun-25-2012 Section 4 - 16 District Southwest Dollars in Thousands

^{*} Subject to the approval of the Transportation Improvement Plan by the governing Metropolitan Planning Organization.



P.O. Box 270 Jefferson City, MO 65102

Construction contingency applied to construction cost in the year the project is awarded. Three percent project growth factor compounded annually is applied to right-of-way and construction costs in program years 2, 3, 4, and 5. STATE FISCAL YEAR PROJECT BUDGETING No inflation is applied to the Funding From Other Sources (FFOS) or Payments. 7/2012- 7/2013- 7/2014- 7/2015- 7/2016-Engineering includes PE costs, CE costs and R/W incidentals. 6/2013 6/2015 6/2016 6/2017 Prior Prog. 6/2014 County: Tanev Pavement improvements on various sections from Rte. 65 to Rte. 160. \$238,000 Repeat Engineering: 36 0 0 Route: MO 176 Offender funds. Part of a combination letting involving projects 8P0813D, 8L1300L, Job No.: 8L1300O 8L1300O and 8S2442. R/W: Length: 4.76 MPO: N Construction: 501 0 0 Fund Cat: Taking Care Of System AC-State: 430 State: 107 Local: FFOS: 238 0 0 0 Thin Lift Overlay Fall 12 Anticipated Fed Cat: S.T.P. Awd Date: Payments: 0 TIP#: Estimate Total Future Cost: Tanev Pavement improvements on various sections from Table Rock Dam to Rte. 65 and on Rte. County: Engineering: 73 0 0 0 MO 265 165 from Rte. 76 to Rte. 265 in Branson. Part of a combination letting involving projects Route: **8S2442** 8P0813D, 8L1300L, 8L1300O and 8S2442. R/W: Job No.: 4.37 Length: MPO: N Construction: 956 0 Fund Cat: Taking Care Of System 824 State: 205 Local: FFOS: Sec Cat: Thin Lift Overlay Awd Date: Fall 12 Anticipated Fed Cat: S.T.P. Payments: 0 TIP#: Estimate Total 1.029 Future Cost: County: Taney Drainage improvements at Bee Creek Road. 0 0 0 Engineering: US 65 Route: 7P3003 Job No.: R/W: 0.20 MPO: N Length: 61 0 0 Construction: Fund Cat: Taking Care Of System AC-State: 56 State: 14 Local: 0 0 0 FFOS: Sec Cat: Preventive Maint Awd Date: Fall 12 Anticipated Fed Cat: S.T.P. Payments: TIP#: Future Cost: Estimate Total Taney Pedestrian improvements and ADA accommodations along various segments of 76 County: 68 0 Engineering: 50 90 0 MO 76 Country Boulevard/Main St. from Route 376 to 2nd Street in Branson. \$413,000 from Route: Job No.: 802373 Statewide Transportation Enhancement Funds. R/W· Length: 5.57 MPO: N Construction: 824 Fund Cat: Major Projects & Emerging Needs 771 State: **193** Local: Fed: FFOS: 0 413 0 0 Sec Cat: **Enhancements** Awd Date: 2014 Anticipated Fed Cat: S.T.P. Payments: 0 TIP#: 1.032 Future Cost: Estimate Total County: Tanev Bridge improvements over Bull Shoals Lake. Project involves bridge F0364. 20 5 100 553 551 460 Engineering: Route: MO 76 8P2226 0 0 R/W: 0 Job No.: 0.04 Length: MPO: N Construction: 7,516 Fund Cat: Taking Care Of System Fed: 7.348 State: 1.837 Local: FFOS: 0 0 0 2017 Anticipated Fed Cat: Sec Cat: Rehab And Reconst Awd Date: **Bridge** 0 Payments: TIP#: Future Cost: Estimate Total 9.205

Jun-25-2012 Section 4 - 17 District Southwest Dollars in Thousands

 $^{{}^*\} Subject\ to\ the\ approval\ of\ the\ Transportation\ Improvement\ Plan\ by\ the\ governing\ Metropolitan\ Planning\ Organization.$



P.O. Box 270 Jefferson City, MO 65102

Construction contingency applied to construction cost in the year the project is awarded. Three percent project growth factor compounded annually is applied to right-of-way and construction costs in program years 2, 3, 4, and 5. STATE FISCAL YEAR PROJECT BUDGETING No inflation is applied to the Funding From Other Sources (FFOS) or Payments. 7/2012- 7/2013- 7/2014- 7/2015- 7/2016-Engineering includes PE costs, CE costs and R/W incidentals. 6/2013 Prior Prog. 6/2014 6/2015 6/2016 6/2017 County: Tanev Drainage improvements at Lakeshore Drive in Hollister. 3 14 Engineering: Route: MO 76 Job No.: 8P2402 R/W: Length: 0.10 MPO: N Construction: 172 0 Fund Cat: Taking Care Of System AC-State: 151 State: 38 Local: FFOS: 0 0 0 S.T.P. **Systems Operations** Awd Date: **2014** Anticipated Fed Cat: Payments: 0 193 TIP #: Future Cost: Estimate Total Tanev Intersection improvements at the Rte. 65 East Outer Road north of Branson. County: 2 30 2 62 Engineering: RT F Route: **8S2400** R/W: 0 Job No.: 0.20 MPO: N Length: 390 Construction: 0 Fund Cat: Major Projects & Emerging Needs 390 State: 96 Local: FFOS: 0 **Systems Operations** S.T.P. Sec Cat: Awd Date: **2016** Anticipated Fed Cat: Payments: 0 TIP#: Future Cost: Estimate Total County: Various Bridge improvements at various locations in the rural Southwest District. 706 2 629 2 0 Engineering: Route: Various Job No.: 7P2225 R/W: 0 0 0.00MPO: Y Length: 8,487 0 0 Construction: Fund Cat: Taking Care Of System AC-State: 7,298 State: 1,822 Local: 0 0 FFOS: 0 Sec Cat: Rehab And Reconst Awd Date: 2015 Anticipated Fed Cat: S.T.P. Payments: 9.826 TIP#: Future Cost: Estimate Total Various Job Order Contracting for guard cable and guardrail repair throughout the rural County: 0 Engineering: 22 0 0 Various Southwest District. Route: Job No.: 7P3008 R/W· Length: 0.00 MPO: Y Construction: 255 Fund Cat: Taking Care Of System Fed: State: 277 Local: FFOS: 0 0 Sec Cat: **Routine Maintenance** Awd Date: **Spring 13** Anticipated Fed Cat: State Payments: 0 TIP#: Future Cost: Estimate Total: Various Pavement improvements on various major routes in the rural Southwest District. County: 25 2 0 0 Engineering: Route: Various 7P3010 0 R/W: 0 Job No.: Length: 0.00 MPO: Y Construction: 3,605 Fund Cat: Taking Care Of System AC-State: 2,906 State: **726** Local: FFOS: 0 0 0 N.H.S. Sec Cat: Thin Lift Overlay Awd Date: **Fall 13** Anticipated Fed Cat: 0 Payments: TIP#: Future Cost: Estimate Total 3,632

Jun-25-2012 Section 4 - 18 District Southwest Dollars in Thousands

^{*} Subject to the approval of the Transportation Improvement Plan by the governing Metropolitan Planning Organization.



P.O. Box 270 Jefferson City, MO 65102

Construction contingency applied to construction cost in the year the project is awarded. Three percent project growth factor compounded annually is applied to right-of-way and construction costs in program years 2, 3, 4, and 5. STATE FISCAL YEAR PROJECT BUDGETING No inflation is applied to the Funding From Other Sources (FFOS) or Payments. 7/2012- 7/2013- 7/2014- 7/2015- 7/2016-Engineering includes PE costs, CE costs and R/W incidentals. 6/2013 Prior Prog. 6/2014 6/2015 6/2016 6/2017 County: Various Pavement improvements on various minor routes in the rural Southwest District. 118 315 0 Engineering: Route: Various Job No.: 7S2210 R/W: Length: 0.00 MPO: N Construction: 4,120 0 Fund Cat: Taking Care Of System AC-State: **3.549** State: 887 Local: FFOS: 0 0 0 Fall 13 Anticipated Fed Cat: S.T.P. Low Type Resurfacing Awd Date: Payments: 0 Future Cost: 4,554 TIP #: Estimate Total Various Pavement improvements on various minor routes in the rural Southwest District. County: 118 2 316 0 0 Engineering: Various Route: 7S2211 R/W: Job No.: 0 0.00 MPO: Y Length: Construction: 4,120 Fund Cat: Taking Care Of System AC-State: 3,551 State: 887 Local: FFOS: 0 Awd Date: S.T.P. Sec Cat: Low Type Resurfacing Fall 13 Anticipated Fed Cat: Payments: O TIP#: Future Cost: Estimate Total 4.556 County: Various Pavement improvements on various minor routes in the rural Southwest District. 118 315 1 0 Engineering: Route: Various Job No.: 7S2231 R/W: 0 0 0.00MPO: N Length: 4,244 0 0 Construction: State: Fund Cat: Taking Care Of System AC-State: **3,649 912** Local: 0 0 FFOS: 0 Sec Cat: Low Type Resurfacing Awd Date: 2015 Anticipated Fed Cat: S.T.P. Payments: 0 4.679 TIP#: Future Cost: Estimate Total Various County: Pavement improvements on various minor routes in the rural Southwest District. 2 315 Engineering: 118 1 1 2 Various Route: Job No.: 7S2232 R/W· Length: 0.00 MPO: N Construction: 4,502 Fund Cat: Taking Care Of System AC-State: 3,860 State: 963 Local: FFOS: 0 0 0 Sec Cat: Low Type Resurfacing Awd Date: 2017 Anticipated Fed Cat: S.T.P. Payments: 0 TIP#: Future Cost: Estimate Total: 4,941 Various Job Order Contracting for guardrail and guard cable repair throughout the rural County: 2 20 0 0 Engineering: Route: Various Southwest District. 8P2239 R/W: 0 Job No.: 0.00 Length: MPO: N Construction: 263 Fund Cat: Taking Care Of System Fed: State: 285 Local: FFOS: 0 0 0 2014 Anticipated Fed Cat: Sec Cat: **Routine Maintenance** Awd Date: State 0 Payments: TIP#: Future Cost: Estimate Total 286

Jun-25-2012 Section 4 - 19 District Southwest Dollars in Thousands

 $^{{}^*\} Subject\ to\ the\ approval\ of\ the\ Transportation\ Improvement\ Plan\ by\ the\ governing\ Metropolitan\ Planning\ Organization.$



P.O. Box 270 Jefferson City, MO 65102

Construction contingency applied to construction cost in the year the project is awarded. Three percent project growth factor compounded annually is applied to right-of-way and construction costs in program years 2, 3, 4, and 5. STATE FISCAL YEAR PROJECT BUDGETING No inflation is applied to the Funding From Other Sources (FFOS) or Payments. 7/2012- 7/2013- 7/2014- 7/2015- 7/2016-Engineering includes PE costs, CE costs and R/W incidentals. 6/2013 Prior Prog. 6/2014 6/2015 6/2016 6/2017 County: Various Job Order Contracting for guardrail and guard cable repair throughout the rural 2 2 20 Engineering: Route: Various Southwest District. Job No.: 8P2240 R/W: Length: 0.00 MPO: N Construction: 0 271 0 Fund Cat: Taking Care Of System Fed: State: 295 Local: FFOS: 0 0 0 2015 Anticipated Fed Cat: **Routine Maintenance** Awd Date: State Payments: 0 TIP #: 296 Future Cost: Estimate Total Various Job Order Contracting for guardrail and guard cable repair throughout the rural County: 2 2 2 20 Engineering: Various Route: Southwest District. 8P2244 R/W: Job No.: 0 0.00 MPO: N Length: 273 Construction: 0 Fund Cat: Taking Care Of System Fed: State: 299 Local: FFOS: 0 **Routine Maintenance** Awd Date: 2016 Anticipated Fed Cat: Sec Cat: State Payments: 0 TIP#: Future Cost: Estimate Total County: Various Replacement of nonstandard guardrail, installation of guardrail, guard cable and/or 0 0 15 0 Engineering: access restraint cable at various locations in the rural Southwest District. Route: Various Job No.: 8P2288 R/W: 0.00MPO: N Length: 62 0 Construction: Fund Cat: Safety Fed: 69 State: 8 Local: 0 0 0 FFOS: Sec Cat: Safety Awd Date: Winter 13 Anticipated Fed Cat: Safety Payments: 0 TIP#: Future Cost: Estimate Total Various Replacement of nonstandard guardrail, installation of guardrail, guard cable and/or County: 0 Engineering: 22 0 Various access restraint cable at various locations in the rural Southwest District. Route: Job No.: 8P2289 R/W· 0 Length: 0.00MPO: N Construction: 191 Fund Cat: Safety Fed: 196 State: 21 Local: FFOS: 0 0 Sec Cat: Safety Awd Date: 2014 Anticipated Fed Cat: Safety Payments: 0 TIP#: Future Cost: Estimate Total: County: Various Replacement of nonstandard guardrail, installation of guardrail, guard cable and/or 2 2 9 0 Engineering: Route: Various access restraint cable in the rural Southwest District. 8P2290 0 R/W: 0 Job No.: 0.00 Length: MPO: N Construction: 108 Fund Cat: Safety 109 State: 12 Local: FFOS: 0 0 0 Sec Cat: Safety 2015 Anticipated Fed Cat: Awd Date: Safety 0 Payments: TIP#: Future Cost: Estimate Total 121

Jun-25-2012 Section 4 - 20 District Southwest Dollars in Thousands

^{*} Subject to the approval of the Transportation Improvement Plan by the governing Metropolitan Planning Organization.



P.O. Box 270 Jefferson City, MO 65102

Construction contingency applied to construction cost in the year the project is awarded. Three percent project growth factor compounded annually is applied to right-of-way and construction costs in program years 2, 3, 4, and 5. No inflation is applied to the Funding From Other Sources (FFOS) or Payments.

STATE FISCAL YEAR PROJECT BUDGETING 7/2012- 7/2013- 7/2014- 7/2015- 7/2016-Engineering includes PE costs, CE costs and R/W incidentals. 6/2013 Prior Prog. 6/2014 6/2015 6/2016 6/2017 County: Various Pavement improvements on various major routes in the rural Southwest District. 2 2 34 107 Engineering: Route: Various Job No.: 8P2291 R/W: Length: 0.00 MPO: N Construction: 0 1,672 Fund Cat: Taking Care Of System AC-State: 1.455 State: 362 Local: FFOS: 0 0 0 Thin Lift Overlay Awd Date: **2016** Anticipated Fed Cat: S.T.P. Payments: 0 TIP #: Estimate Total 1.81 Future Cost: Various Replacement of nonstandard guardrail, installation of guardrail, guard cable and/or County: 2 2 2 9 Engineering: Various access restraint cable in the rural Southwest District. Route: 8P2379 R/W: Job No.: 0 0.00 Length: MPO: N Construction: 0 111 Fund Cat: Safety **114** State: 12 Local: FFOS: 0 Sec Cat: Safety Awd Date: **2016** Anticipated Fed Cat: Safety Payments: 0 TIP#: Future Cost: Estimate Total 126 County: Various Safety improvements on various routes in the rural Southwest District. 0 0 3 Engineering: Route: Various Job No.: 8P2386 R/W: 0.00MPO: N Length: 56 0 Construction: Fund Cat: Safety Fed: 79 State: 9 Local: 0 0 0 FFOS: Sec Cat: Safety Awd Date: 2017 Anticipated Fed Cat: Safety Payments: 0 TIP#: Future Cost: Estimate Total Various County: Safety improvements on various routes in the rural Southwest District. 2 2 29 Engineering: 0 Various Route: Job No.: 8P2387 R/W· 0 Length: 0.00 MPO: N Construction: 53 Fund Cat: Safety Fed: **78** State: 8 Local: FFOS: 0 0 0 Sec Cat: Safety Awd Date: 2015 Anticipated Fed Cat: Safety Payments: 0 TIP#: Estimate Total: Future Cost: County: Various Safety improvements on various routes in the rural Southwest District. 2 2 2 29 Engineering: Route: Various 8P2388 0 R/W: 0 0 Job No.: 0.00 Length: MPO: N Construction: 55 Fund Cat: Safety 81 State: 9 Local: FFOS: 0 0 0 Sec Cat: Safety Awd Date: **2016** Anticipated Fed Cat: Safety 0 Payments: TIP#: Future Cost: Estimate Total

Jun-25-2012 Section 4 - 21 **District Southwest Dollars in Thousands**

^{*} Subject to the approval of the Transportation Improvement Plan by the governing Metropolitan Planning Organization.



P.O. Box 270 Jefferson City, MO 65102

Construction contingency applied to construction cost in the year the project is awarded. Three percent project growth factor compounded annually is applied to right-of-way and construction costs in program years 2, 3, 4, and 5. STATE FISCAL YEAR PROJECT BUDGETING No inflation is applied to the Funding From Other Sources (FFOS) or Payments. 7/2012- 7/2013- 7/2014- 7/2015- 7/2016-Engineering includes PE costs, CE costs and R/W incidentals. 6/2013 Prior Prog. 6/2014 6/2015 6/2016 6/2017 County: Various Pavement improvements on various minor routes in the rural Southwest District. 37 280 0 Engineering: Route: Various Job No.: 8S2271 R/W: Length: 0.00 MPO: N Construction: 4,120 0 Fund Cat: Taking Care Of System AC-State: **3.550** State: 887 Local: FFOS: 0 0 0 Thin Lift Overlay Awd Date: **2014** Anticipated Fed Cat: S.T.P. Payments: 0 TIP #: 4,43 Future Cost: Estimate Total Various Pavement improvements on various minor routes in the rural Southwest District. County: 2 13 74 0 Engineering: Various Route: **8S2272** R/W: Job No.: 0 0 0.00 MPO: N Length: Construction: 0 1.061 0 Fund Cat: Taking Care Of System 920 State: 230 Local: FFOS: 0 Sec Cat: Thin Lift Overlay Awd Date: S.T.P. 2015 Anticipated Fed Cat: Payments: 0 TIP#: Estimate Total 1.150 Future Cost: County: Various Pavement improvements on various minor routes in the rural Southwest District. 88 70 0 1 0 Engineering: Route: Various Job No.: 8S2463 R/W: 0 0.00MPO: N Length: 1,030 0 Construction: Fund Cat: Taking Care Of System AC-State: 881 State: **220** Local: 0 0 FFOS: 0 Sec Cat: Thin Lift Overlay Awd Date: Fall 13 Anticipated Fed Cat: S.T.P. Payments: TIP#: Future Cost: 1.189 Estimate Total Various County: Pavement improvements on various minor routes in the rural Southwest District. 0 Engineering: 130 139 0 Various Route: Job No.: 8S2465 R/W· Length: 0.00 MPO: N Construction: 2,060 Fund Cat: Taking Care Of System AC-State: 1,864 State: **465** Local: FFOS: 0 0 Sec Cat: Thin Lift Overlay Awd Date: 2014 Anticipated Fed Cat: S.T.P. Payments: 0 TIP#: 2,329 Future Cost: Estimate Total: County: Various Improve guardrail on divided highway medians at various bridge locations within the 10 99 0 0 Engineering: Southwest Rural District. Funded by Open Container Program Funds. Route: Various 9P2264G R/W: 0 Job No.: 0.00 Length: MPO: N Construction: 1.091 Fund Cat: Safety Fed: 1.080 State: 120 Local: FFOS: 1,059 0 0 Sec Cat: Safety 2014 Anticipated Fed Cat: Awd Date: Safety 0 Payments: TIP#: Future Cost: Estimate Total 1,200

Jun-25-2012 Section 4 - 22 District Southwest Dollars in Thousands

^{*} Subject to the approval of the Transportation Improvement Plan by the governing Metropolitan Planning Organization.



P.O. Box 270 Jefferson City, MO 65102

Construction contingency applied to construction cost in the year the project is awarded. Three percent project growth factor compounded annually is applied to right-of-way and construction costs in program years 2, 3, 4, and 5. STATE FISCAL YEAR PROJECT BUDGETING No inflation is applied to the Funding From Other Sources (FFOS) or Payments. 7/2012- 7/2013- 7/2014- 7/2015- 7/2016-Engineering includes PE costs, CE costs and R/W incidentals. 6/2013 6/2015 6/2016 6/2017 Prior Prog. 6/2014 County: Various Signing and striping improvements at various intersections in the Southwest Rural 13 32 0 Engineering: Route: Various District. Funding from Open Container funds. Job No.: 9P2264R R/W: Length: 0.00 MPO: N Construction: 448 0 Fund Cat: Safety Fed: 444 State: 49 Local: FFOS: 435 0 0 2014 Anticipated Fed Cat: Sec Cat: Safety Awd Date: Safety Payments: 0 TIP #: Future Cost: Estimate Total Vernon Pavement improvements on various sections from Rte. 71 to east of Rte. 32 in Cedar County: 72 Engineering: 120 0 0 0 **US 54** Route: County. 7P2155E R/W: Job No.: 18.35 MPO: N Length: Construction: 1,576 Fund Cat: Taking Care Of System AC-State: 1.357 State: 339 Local: FFOS: Sec Cat: Thin Lift Overlay N.H.S. Awd Date: Fall 12 Anticipated Fed Cat: Payments: 0 TIP#: Future Cost: Estimate Total 1,768 County: Vernon Installation of warning devices at Business Route 71 in Nevada. Project is part of the 0 0 0 Engineering: **US 71** Route: upgrade to I-49. 7P0797V Job No.: R/W: 0.00MPO: N Length: 82 0 Construction: Fund Cat: Amendment 3 0 0 0 0 FFOS: Sec Cat: **System Expansion** Awd Date: Summer 12 Anticipated Fed Cat: **N.H.S.** Federal Oversight Payments: 0 Future Cost: 0 TIP #: Estimate Total: Vernon County: Pavement improvements on various sections from Rte. 54 to Rte. 160. 119 577 Engineering: 31 32 0 **US 71** Route: Job No.: 7P2200 R/W· 0 25.21 Length: MPO: N Construction: 8,888 State: 1.905 Local: Fund Cat: Taking Care Of System AC-State: 7.623 FFOS: 0 0 2015 Anticipated Fed Cat: Federal Oversight Sec Cat: Thin Lift Overlay Awd Date: N.H.S. Payments: 0 TIP#: Future Cost: Estimate Total: Outer road improvements from E Tally Bend Road to Rte. BB. Project relates to 7P0797 County: Vernon 87 0 0 0 Engineering: Route: OR 71 and is part of the upgrade to I-49. 7P0797Q 0 R/W: Job No.: MPO: N Length: 3.98 Construction: 674 609 State: Fund Cat: Amendment 3 152 Local FFOS: 0 0 0 0 Fall 12 Anticipated Fed Cat: S.T.P. Awd Date: Sec Cat: **System Expansion** 0 Payments: TIP#: Future Cost: Estimate Total

Jun-25-2012 Section 4 - 23 District Southwest Dollars in Thousands

 $^{{}^{*}\} Subject\ to\ the\ approval\ of\ the\ Transportation\ Improvement\ Plan\ by\ the\ governing\ Metropolitan\ Planning\ Organization.$



P.O. Box 270 Jefferson City, MO 65102

Construction contingency applied to construction cost in the year the project is awarded. Three percent project growth factor compounded annually is applied to right-of-way and construction costs in program years 2, 3, 4, and 5. STATE FISCAL YEAR PROJECT BUDGETING No inflation is applied to the Funding From Other Sources (FFOS) or Payments. 7/2012- 7/2013- 7/2014- 7/2015- 7/2016-Engineering includes PE costs, CE costs and R/W incidentals. 6/2013 6/2014 Prior Prog. 6/2015 6/2016 6/2017 County: Webster Pavement improvements on various sections from Route CC to Route A in Marshfield. Engineering: 24 4 38 Route: MO 38 Job No.: 8S2457 R/W: Length: 11.27 MPO: N Construction: 0 592 Fund Cat: Taking Care Of System AC-State: 510 State: 126 Local: FFOS: 0 0 0 Thin Lift Overlay S.T.P. Sec Cat: Awd Date: **2016** Anticipated Fed Cat: Payments: 0 TIP #: Estimate Total Future Cost: Pavement improvements on various sections from Rte. A to Rte. C east of Marshfield and Webster County: Engineering: 164 0 0 0 from Rte. M in Dallas County to Rte. E in Webster County. \$1.1 million Repeat Offender Route: MO 38 funds. Part of a combination letting involving projects 8S2457B, 8S2459B, 9P2261D and R/W: Job No.: 8S2457B 8S2458. Construction: 2,257 0 Length: 10.46 MPO: N Fund Cat: Taking Care Of System AC-State: 1.937 State: 484 Local: FFOS: 1,100 Thin Lift Overlay Fall 12 Anticipated Fed Cat: S.T.P. Sec Cat: Awd Date: Payments: 0 0 2,421 TIP #: Future Cost: Estimate Total County: Webster Job Order Contracting for pavement repair in Webster and Laclede Counties. 0 14 0 0 Engineering: IS 44 Route: Job No.: 2I2165P R/W: 54.50 MPO: N Length: 200 0 Construction: Fund Cat: Statewide Interstate And Major Bridge Fed: State: **214** Local: 0 0 0 FFOS: 0 Sec Cat: Preventive Maint Awd Date: Spring 13 Anticipated Fed Cat: State Payments: 0 TIP#: Estimate Total: 214 Future Cost: Webster County: Pavement improvements on the westbound lanes from Rte. 38 to Rte. B. 10 2 0 Engineering: 46 0 IS 44 Route: Job No.: 812359 R/W· 0 Length: 5.20 MPO: N Construction: 657 70 Local: Fund Cat: Statewide Interstate And Major Bridge AC-State: 635 State: FFOS: 0 0 Sec Cat: Rehab And Reconst Awd Date: Fall 13 Anticipated Fed Cat: I/M Payments: 0 TIP#: Future Cost: Estimate Total: Webster Pavement improvements on various sections from Rtes. VV/B in Rogersville to Route O in County: 1,000 0 0 0 Engineering: Route: **US 60** Wright County. Part of a combination letting involving projects 8P2441 and 7P3007. 7P3007 R/W: Job No.: Length: 24.04 MPO: N Construction: 12,536 Fund Cat: Taking Care Of System AC-State: 10.829 State: 2,707 Local: FFOS: 0 0 0 Sec Cat: Thin Lift Overlay N.H.S. Awd Date: **Fall 12** Anticipated Fed Cat: 0 Payments: TIP#: Future Cost: Estimate Total 13,536

Jun-25-2012 Section 4 - 24 District Southwest Dollars in Thousands

^{*} Subject to the approval of the Transportation Improvement Plan by the governing Metropolitan Planning Organization.



P.O. Box 270 Jefferson City, MO 65102

Construction contingency applied to construction cost in the year the project is awarded. Three percent project growth factor compounded annually is applied to right-of-way and construction costs in program years 2, 3, 4, and 5. STATE FISCAL YEAR PROJECT BUDGETING No inflation is applied to the Funding From Other Sources (FFOS) or Payments. 7/2012- 7/2013- 7/2014- 7/2015- 7/2016-Engineering includes PE costs, CE costs and R/W incidentals. 6/2013 6/2014 Prior Prog. 6/2015 6/2016 6/2017 County: Webster Pavement improvements, pedestrian improvements and ADA accommodations on various Engineering: 17 2 2 7 24 Route: RT A sections on Rte. A and Rte. 38 in downtown Marshfield. Job No.: 8S2220 R/W: Length: 0.49 MPO: N Construction: 0 404 Fund Cat: Taking Care Of System AC-State: 352 State: 87 Local: FFOS: 0 0 0 Thin Lift Overlay Awd Date: **2016** Anticipated Fed Cat: S.T.P. Payments: 0 TIP #: 456 Future Cost: Estimate Total Webster Pavement improvements on various sections from Rte. 38 to Elm Street in Marshfield. County: 26 1 1 9 Engineering: RT DD Route: 8S2459 R/W: Job No.: 0 6.62 MPO: N Length: 132 Construction: 0 Fund Cat: Taking Care Of System 116 State: 28 Local: FFOS: Sec Cat: Thin Lift Overlay Awd Date: S.T.P. **2016** Anticipated Fed Cat: Payments: 0 TIP#: Future Cost: Estimate Total Webster County: Pavement improvements on various sections from Elm Street in Marshfield to end of 0 0 34 0 Engineering: RT DD route. Part of a combination letting involving projects 8S2457B, 8S2459B,9P2261D and Route: Job No.: 8S2459B 8S2458. R/W: 5.87 MPO: N Length: 435 0 Construction: Fund Cat: Taking Care Of System AC-State: 375 State: 94 Local: 0 0 0 FFOS: 0 Sec Cat: Thin Lift Overlay Awd Date: Fall 12 Anticipated Fed Cat: S.T.P. Payments: 0 TIP#: Future Cost: Estimate Total: Webster Safety improvements on various sections from Elm Street in Marshfield to end of route. County: 0 Engineering: 40 0 0 RT DD Combination letting involving projects 8S2457B, 8S2459B,9P2261D and 8S2458. \$233,000 Route: Job No.: 9P2261D funded by the High Risk Rural Roads Program. R/W· Length: 5.87 MPO: N Construction: 259 30 Local: Fund Cat: Safety Fed: 269 State: FFOS: 233 0 0 0 Sec Cat: Safety Awd Date: Fall 12 Anticipated Fed Cat: Safety Payments: 0 0 TIP#: Future Cost: Estimate Total: Webster Pavement improvements on various sections from Rte, CC in Webster County to Rte, 5 in County: 34 69 0 0 0 Engineering: Wright County. Part of a combination letting involving projects 8S2457B, 8S2459B, Route: RT M 8S2458 9P2261D and 8S2458. R/W: 0 Job No.: 15.62 Length: MPO: N Construction: 910 Fund Cat: Taking Care Of System AC-State: 784 State: 195 Local: FFOS: 0 0 0 0 Sec Cat: Thin Lift Overlay S.T.P. Awd Date: Fall 12 Anticipated Fed Cat: 0 Payments: TIP#: Future Cost: Estimate Total 1.013

Jun-25-2012 Section 4 - 25 District Southwest Dollars in Thousands

^{*} Subject to the approval of the Transportation Improvement Plan by the governing Metropolitan Planning Organization.





P.O. Box 270 Jefferson City, MO 65102

Construction contingency applied to construction cost in the year the project is awarded. Three percent project growth factor compounded annually is applied to right-of-way and construction costs in program years 2, 3, 4, and 5. STATE FISCAL YEAR PROJECT BUDGETING No inflation is applied to the Funding From Other Sources (FFOS) or Payments. 7/2012- 7/2013- 7/2014- 7/2015- 7/2016-Engineering includes PE costs, CE costs and R/W incidentals. Prior Prog. 6/2013 6/2014 6/2015 6/2016 6/2017 Pavement improvements on various sections from the Greene County line to Rte. B in County: Webster Engineering: 3 23 0 Northview. Part of a combination letting involving projects 8S2340, 8S2449, 8S2426 and Route: RT OO Job No.: 8S2340 8P2265. R/W: Length: 4.81 MPO: N Construction: 335 0 Fund Cat: Taking Care Of System AC-State: 289 State: 72 Local: FFOS: 0 0 0 0 Thin Lift Overlay Fall 13 Anticipated Fed Cat: S.T.P. Sec Cat: Awd Date: Payments: 0 TIP #: Future Cost: Estimate Total: 363

Dollars in Thousands

^{*} Subject to the approval of the Transportation Improvement Plan by the governing Metropolitan Planning Organization.

Jun-25-2012 Section 4 - 26 District Southwest





P.O. Box 270 Jefferson City, MO 65102

Construction contingency applied to construction cost in the year the project is awarded. Three percent project growth factor compounded annually is applied to right-of-way and construction costs in program years 2, 3, 4, and 5.

No inflation is applied to the Funding From Other Sources (FFOS) or Payments. Engineering includes PE costs, CE costs and R/W incidentals.

STATE FISCAL YEAR PROJECT BUDGETING					
Prior Prog.	7/2012- 6/2013	7/2013- 6/2014	7/2014- 6/2015	7/2015- 6/2016	7/2016- 6/2017
0	11,425	8,426	0	0	0
4,658	623	0	0	0	0
0	63,523	80,370	84,405	18,920	12,241
0	0	0	0	0	0
4,658	64,146	80,370	84,405	18,920	12,241
19,432	7,805	6,322	9,538	1,825	816
24,090	71,951	86,692	93,943	20,745	13,057
	2013	2014	2015	2016	2017
State	13,241	16,454	18,998	4,266	2,602
AC-State	41,646	62,883	72,832	8,569	3,998
Local	5,870	935	0	0	0
o-total State	60,757	80,272	91,830	12,835	6,600
otal Federal	11,194	6,420	2,113	7,910	6,457
rand Total	71,951	86,692	93,943	20,745	13,057
	Prior Prog. 0 4,658 0 0 4,658 19,432 24,090 State AC-State Local	Prior 7/2012- Prog. 6/2013 0 11,425 4,658 623 0 63,523 0 0 4,658 64,146 19,432 7,805 24,090 71,951 State AC-State Local 5,870 0-total State 60,757 otal Federal 11,194	Prior Prog. 7/2012- 7/2013- 6/2014 0 11,425 8,426 4,658 623 0 0 63,523 80,370 0 0 0 4,658 64,146 80,370 19,432 7,805 6,322 24,090 71,951 86,692 State 13,241 16,454 AC-State 41,646 62,883 Local 5,870 935 o-total State 60,757 80,272 otal Federal 11,194 6,420	Prior Prog. 7/2012- 7/2013- 7/2014- 6/2015 0 11,425 8,426 0 4,658 623 0 0 0 0 63,523 80,370 84,405 0 0 0 0 0 0 0 4,405 19,432 7,805 6,322 9,538 24,090 71,951 86,692 93,943 State 13,241 16,454 18,998 AC-State 41,646 62,883 72,832 Local 5,870 935 0 0-total State 60,757 80,272 91,830 otal Federal 11,194 6,420 2,113	Prior Prog. 7/2012- 7/2013- 7/2014- 7/2015- 6/2016 7/2014- 6/2015 6/2016 0 11,425 8,426 0 0 4,658 623 0 0 0 0 63,523 80,370 84,405 18,920 0 0 0 0 0 4,658 64,146 80,370 84,405 18,920 19,432 7,805 6,322 9,538 1,825 24,090 71,951 86,692 93,943 20,745 State 13,241 16,454 18,998 4,266 AC-State 41,646 62,883 72,832 8,569 Local 5,870 935 0 0 0-total State 60,757 80,272 91,830 12,835 otal Federal 11,194 6,420 2,113 7,910

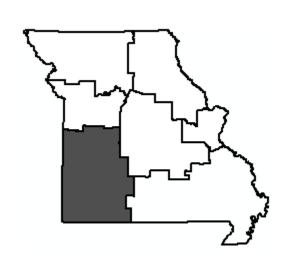
Project Count: 126

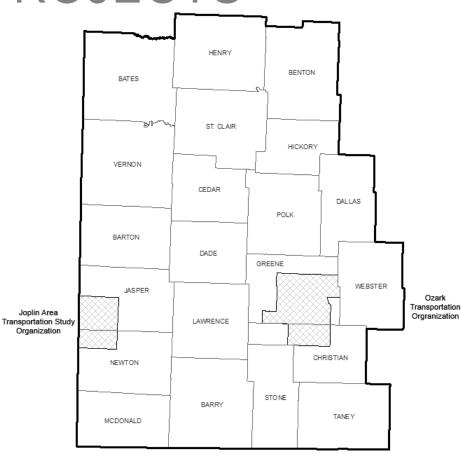
Dollars in Thousands

^{*} Subject to the approval of the Transportation Improvement Plan by the governing Metropolitan Planning Organization.

Jun-25-2012 Section 4 - 1 District Southwest

PAYMENT PROJECTS





MoDOT's Southwest District

(Note: The following MoDOT projects are located outside the Springfield Metropolitan Planning area boundary.)



P.O. Box 270 Jefferson City, MO 65102

Construction contingency applied to construction cost in the year the project is awarded. Three percent project growth factor compounded annually is applied to right-of-way and construction costs in program years 2, 3, 4, and 5. STATE FISCAL YEAR PROJECT BUDGETING No inflation is applied to the Funding From Other Sources (FFOS) or Payments. 7/2012- 7/2013- 7/2014- 7/2015- 7/2016-Engineering includes PE costs, CE costs and R/W incidentals. 6/2013 6/2015 6/2016 6/2017 Prior Prog. 6/2014 Payback from Cost Share Program to Neosho TDD for projects 7P2177, 7P2178 and Newton County: 0 Engineering: 7P2179, roadway and intersection improvements, frontage roads from Kodiak Rd to 0.3 Route: US 60 mile east of Bus 71. Max Cost Share is \$705,000 in SFY 2013; \$1,721,000 in SFY 2014 for R/W: 7P2177Z Job No.: 7P2177Z and 7P2178. Construction: 0 0 Length: 341.24 MPO: N Fund Cat: Major Projects & Emerging Needs Fed: State: 2,157 Local: FFOS: 436 1,721 O Sec Cat: Regional Awd Date: N/A Anticipated Fed Cat: State Payments: 436 1,721 TIP# Future Cost: Estimate Total 2.157 County: Various Payback beginning in SFY 2008 for Safe and Sound bridge improvements in the rural 0 0 0 0 Engineering: Various Southwest District. Formerly District 7 SAS payments. Funding for right of way in 2009 Route: Job No.: 5B0800V from contractor. R/W: 102 0.00MPO: Y Length: Construction: 0 Fund Cat: Taking Care Of System Fed: State: 21,650 Local: Sec Cat: Rehab And Reconst Awd Date: N/A Anticipated Fed Cat: State FFOS: 102 50,001 -TIP#: Future Cost: Estimate Total: 30,721 Payments: 8,969 4,330 4,330 4,330 4,330 4,330 75,000 Various Payback beginning in SFY 2008 for Safe and Sound bridges in rural Southwest District. County: 0 0 0 0 Engineering: Formerly District 8 SAS payments. Funding for right of way in 2009 from contractor. Route: Various 5B0800W Partially funded by Central and Southeast districts. Job No.: R/W: 59 Length: 0.00 MPO: N 0 0 Construction: State: 12,550 Local: Fund Cat: Taking Care Of System Fed: Sec Cat: Rehab And Reconst Awd Date: N/A Anticipated Fed Cat: State 59 0 0 FFOS: 25,001 -TIP #-Estimate Total: Future Cost: 2,510 2,510 Payments: 5,191 2,510 2,510 2,510 50,000 Various Payment beginning in SFY 2011 for 3M tape installation warranty. Rural Southwest County: Engineering: 0 0 Various District share. Funding from operations funds. Route: Job No.: 7P0145 R/W· Length: 0.00 MPO: N Construction: 7 Local: Fund Cat: Taking Care Of System Fed: State: FFOS: 111 7 0 0 0 Sec Cat: **Systems Operations** Awd Date: N/A Anticipated Fed Cat: State 7 Payments: 111 0 TIP#: Future Cost: Estimate Total County: Various Operations and management of OzarksTraffic Intelligent Transportation System in the 0 0 0 Engineering: Route: Various rural Southwest District. 7Q3001 R/W: Job No.: 0.00 Length: MPO: Y Construction: Fund Cat: Major Projects & Emerging Needs AC-State: 34 State: 9 Local: FFOS: 0 0 N/A Anticipated Fed Cat: S.T.P. Sec Cat: **Systems Operations** Awd Date: 0 Payments: TIP#: Future Cost: Estimate Total

^{*} Subject to the approval of the Transportation Improvement Plan by the governing Metropolitan Planning Organization.



P.O. Box 270 Jefferson City, MO 65102

Construction contingency applied to construction cost in the year the project is awarded. Three percent project growth factor compounded annually is applied to right-of-way and construction costs in program years 2, 3, 4, and 5. STATE FISCAL YEAR PROJECT BUDGETING No inflation is applied to the Funding From Other Sources (FFOS) or Payments. 7/2012- 7/2013- 7/2014- 7/2015- 7/2016-Engineering includes PE costs, CE costs and R/W incidentals. 6/2013 6/2015 6/2016 6/2017 Prior Prog. 6/2014 County: Various Operations and management of Ozarks Traffic Intelligent Transportation System in the Engineering: 0 Route: Various rural Southwest District. Job No.: 703002 R/W: Length: 0.00 MPO: Y Construction: 0 0 Fund Cat: Major Projects & Emerging Needs AC-State: 34 State: Local: FFOS: 0 0 0 N/A Anticipated Fed Cat: S.T.P. **Systems Operations** Awd Date: 43 Payments: 0 TIP #: Future Cost: Estimate Total Various Payment beginning in SFY 2011 for 3M tape installation warranty. Rural Southwest County: 0 0 0 Engineering: Various District share. Funding from operations funds. Route: 8P0145 R/W: Job No.: 0.00 MPO: N Length: Construction: 0 0 Fund Cat: Taking Care Of System Fed: State: 8 Local: FFOS: 80 Awd Date: State Sec Cat: **Systems Operations** N/A Anticipated Fed Cat: Payments: 80 0 TIP#: Future Cost: Estimate Total County: Various On-call work zone enforcement in the rural Southwest District. 0 0 2 0 Engineering: Route: Various Job No.: 8P2209 R/W: 0.00MPO: N Length: 0 0 Construction: Fund Cat: Safety Fed: State: 17 Local: 0 0 0 FFOS: Sec Cat: Safety Awd Date: N/A Anticipated Fed Cat: State 15 Payments: 0 TIP#: Future Cost: Estimate Total Various County: On-call work zone enforcement in the rural Southwest District. 2 2 0 Engineering: 0 Various Route: Job No.: 8P2211 R/W· Length: 0.00 MPO: N Construction: 19 Local: Fund Cat: Safety Fed: State: FFOS: 0 0 0 Sec Cat: Safety Awd Date: N/A Anticipated Fed Cat: State Payments: 15 TIP#: Estimate Total Future Cost: Various County: On-call work zone enforcement in the rural Southwest District. 2 2 0 Engineering: Route: Various 8P2281 R/W: 0 Job No.: 0.00 Length: MPO: N Construction: Fund Cat: Safety Fed: State: 15 Local: FFOS: 0 0 0 Sec Cat: Safety Awd Date: N/A Anticipated Fed Cat: State 0 10 Payments: TIP#: Future Cost: Estimate Total

Jun-25-2012 Section 4 - 2 District Southwest Dollars in Thousands

^{*} Subject to the approval of the Transportation Improvement Plan by the governing Metropolitan Planning Organization.



P.O. Box 270 Jefferson City, MO 65102

STATE FISCAL YEAR PROJECT BUDGETING

Construction contingency applied to construction cost in the year the project is awarded.

Three percent project growth factor compounded annually is applied to right-of-way and construction costs in program years 2, 3, 4, and 5.

No inflation is applied to the Funding From Other Sources (FFOS) or Payments.

7/2012- 7/2013- 7/2014- 7/2015- 7/2016-Engineering includes PE costs, CE costs and R/W incidentals. 6/2013 6/2015 6/2016 6/2017 Prior Prog. 6/2014 County: Various On-call work zone enforcement in the rural Southwest District. Engineering: 0 0 Route: Various Job No.: 8P2378 R/W: Length: 0.00 MPO: N Construction: 0 0 Fund Cat: Safety Fed: State: 16 Local: FFOS: 0 0 0 N/A Anticipated Fed Cat: State Sec Cat: Safety Awd Date: Payments: 0 15 TIP #: Future Cost: Estimate Total Various Operations and management of Ozarks Traffic Intelligent Transportation System County: Engineering: 0 0 0 Various throughout the rural Southwest District. Route: 8Q2180 R/W: Job No.: 0.00 MPO: Y Length: Construction: 0 0 Fund Cat: Major Projects & Emerging Needs AC-State: 34 State: 9 Local: FFOS: S.T.P. Sec Cat: **Systems Operations** Awd Date: N/A Anticipated Fed Cat: Payments: 43 0 TIP#: Future Cost: Estimate Total County: Various Operations and management of Ozarks Traffic Intelligent Transportation System 0 0 0 Engineering: Route: Various throughout the rural Southwest District. Job No.: **802246** R/W: Length: 0.00MPO: Y 0 0 Construction: Fund Cat: Major Projects & Emerging Needs AC-State: 34 State: 9 Local: 0 0 0 FFOS: Sec Cat: **Systems Operations** Awd Date: N/A Anticipated Fed Cat: S.T.P. 43 Payments: 0 TIP#: Future Cost: Estimate Total Various Operations and management of OzarksTraffic Intelligent Transportation System County: 0 0 Engineering: 0 0 Various throughout the rural Southwest District. Route: Job No.: 802247 R/W· Length: 0.00 MPO: Y Construction: 9 Local: Fund Cat: Major Projects & Emerging Needs AC-State: 34 State: FFOS: 0 0 0 Sec Cat: **Systems Operations** Awd Date: N/A Anticipated Fed Cat: S.T.P. Payments: 0 43 TIP#: Future Cost: Estimate Total: Webster County: Payback from the Cost Share Program to the City of Rogersville for project 8P2184, 0 0 0 Engineering: **US 60** intersection improvements at Route 60 and Routes VV/B in Rogersville. Route: 8P2184Z R/W: Job No.: MPO: N Length: 1.00 Construction: Fund Cat: Major Projects & Emerging Needs Fed: State: **325** Local: FFOS: 0 0 325 0 Sec Cat: System Expansion Awd Date: N/A Anticipated Fed Cat: State 325 0 Payments: TIP#: Future Cost: Estimate Total 325

Jun-25-2012 Section 4 - 3 District Southwest Dollars in Thousands

^{*} Subject to the approval of the Transportation Improvement Plan by the governing Metropolitan Planning Organization.





P.O. Box 270 Jefferson City, MO 65102

Construction contingency applied to construction cost in the year the project is awarded. Three percent project growth factor compounded annually is applied to right-of-way and construction costs in program years 2, 3, 4, and 5.

No inflation is applied to the Funding From Other Sources (FFOS) or Payments. Engineering includes PE costs, CE costs and R/W incidentals.

	STA	STATE FISCAL YEAR PROJECT BUDGETING								
	Prior Prog.	7/2012- 6/2013	7/2013- 6/2014	7/2014- 6/2015	7/2015- 6/2016	7/2016- 6/2017				
FFOS:	352	776	1,721	0	0	0				
Total R/W:	161	0	0	0	0	0				
Total Construction:	0	0	0	0	0	0				
Paybacks:	14,351	7,674	8,619	6,893	6,898	6,883				
Sub-Total:	14,512	7,674	8,619	6,893	6,898	6,883				
Total Engineering:	6	5	4	2	1	0				
Grand Total:	14,518	7,679	8,623	6,895	6,899	6,883				
	_	2013	2014	2015	2016	2017				
	State	7,645	8,589	6,861	6,865	6,849				
	AC-State	34	34	34	34	34				
	Local	0	0	0	0	0				
Su	b-total State	7,679	8,623	6,895	6,899	6,883				
Federal										
Sub-t	otal Federal	0	0	0	0	0				
G	rand Total	7,679	8,623	6,895	6,899	6,883				

Project Count: 15

Dollars in Thousands

^{*} Subject to the approval of the Transportation Improvement Plan by the governing Metropolitan Planning Organization.

Jun-25-2012 Section 4 - 1 District Southwest



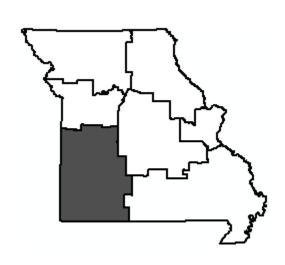
Transportation Planning

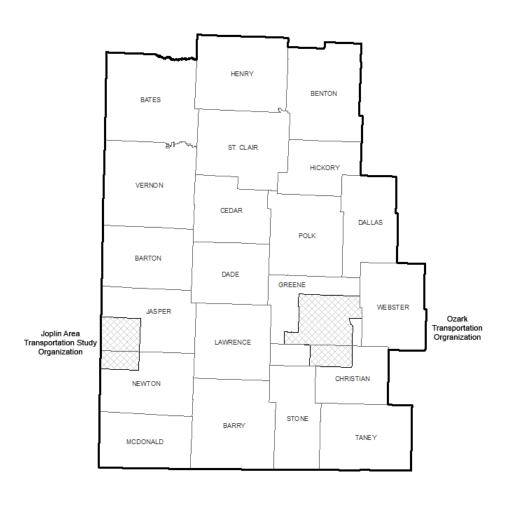
P.O. Box 270 Jefferson City, MO 65102

Construction contingency applied to construction cost in the year the project is awarded. Three percent inflation compounded annually is applied to right-of-way and construction costs in program years 2, 3, 4	STATE FISCAL YEAR PROJECT BUDGETING						
No inflation is applied to the Funding From Other Sources (FFOS) or Payments.	Prior Pr	7/2012- og. 6/2013		7/2014-	7/2015-	7/2016-	
Engineering includes PE costs, CE costs and R/W incidentals.				6/2014	6/2015	6/2016	6/2017
	FFOS:	352	12,201	10,147	0	0	0
	Total R/W:	4,819	623	0	0	0	0
	Total Construction:	0	63,523	80,370	84,405	18,920	12,241
	Paybacks:	14,351	7,674	8,619	6,893	6,898	6,883
	Sub-Total:	19,170	71,820	88,989	91,298	25,818	19,124
	Total Engineering:	19,211	7,810	6,326	9,540	1,826	816
Project Count: 141	Grand Total:	38,381	79,630	95,315	100,838	27,644	19,940

Jun-25-2012 Section 4 - 1 Dollars in Thousands

 $^{{\}bf *Subject\ to\ the\ approval\ of\ the\ Transportation\ Improvement\ Plan\ by\ the\ governing\ Metropolitan\ Planning\ Organization.}$





TMA

MoDOT's Southwest District

Ozarks Transportation Organization

(Note: The following MoDOT projects are located inside the Springfield Metropolitan Planning area boundary.)



TIP #:

County:

Route: Job No.:

Length:

Sec Cat:

TIP#:

County:

Job No.: Length:

Route:

TIP#:

OK1006

MPO: Y

MPO: Y

CC1401

Christian

Fund Cat: Taking Care Of System

Christian

MO 14

8S2414

1.02

Fund Cat: Safety

Sec Cat: Safety

Thin Lift Overlay

MO 14

8P3000

12.00

2013-2017 Highway and Bridge Construction Schedule

Three percent project growth factor compounded annually is applied to right-of-way and construction costs in program years 2, 3, 4, and 5.

P.O. Box 270 Jefferson City, MO 65102

STATE FISCAL YEAR PROJECT BUDGETING

12

13

115

1,693

0

0

0

14

0

0

0

187

0

0

0

0

0

0

0

No inflation is applied to the Funding From Other Sources (FFOS) or Payments. 7/2012- 7/2013- 7/2014- 7/2015- 7/2016-Engineering includes PE costs, CE costs and R/W incidentals. 6/2013 Prior Prog. 6/2014 6/2015 6/2016 6/2017 County: Christian Safety improvements on various sections between Smyrna Road and Rte. JJ. 20 2 21 0 Engineering: Route: MO 125 Job No.: 8P2292 R/W: Length: 2.00 MPO: Y Construction: 284 0 Fund Cat: Safety 277 State: 30 Local: FFOS: 0 0 0 Sec Cat: Safety Awd Date: 2014 Anticipated Fed Cat: Safety Payments: 0 TIP#: CC1202 327 Future Cost: Estimate Total: Christian Intersection improvements at Chevenne Road between Nixa and Ozark. County: 40 47 33 0 0 Engineering: MO 14 Route: 8P0588G Job No.: R/W: 400 0 0.30 MPO: Y Length: Construction: 0 462 Fund Cat: Major Projects & Emerging Needs 755 State: 187 Local: FFOS: 0 2014 Anticipated Fed Cat: N.H.S. Sec Cat: System Expansion Awd Date: Payments: 0 TIP#: Future Cost: Estimate Total Roadway capacity and safety improvements on Third Street from the Finley River to Christian County: 15 98 0 0 0 Engineering: north of Church Street in downtown Ozark. Cost share with city of Ozark. Design by city MO 14 Route: of Ozark, Maximum cost share funds \$929,000, \$901,000 from STP-U funds, \$20,000 from R/W: 355 Job No.: 8P2146 city of Ozark. 1,412 0 Construction: Length: 0.51 MPO: Y Fund Cat: Major Projects & Emerging Needs AC-State: 1,209 State: **281** Local: 355 0 0 0 FFOS: 1,412 Sec Cat: Regional Awd Date: Fall 12 Anticipated Fed Cat: S.T.P.

Estimate Total:

Estimate Total:

364

Local:

21 Local:

State:

State:

S.T.P.

193

Safety

Payments:

R/W·

FFOS:

R/W:

FFOS:

Payments:

Payments:

Engineering:

Construction:

Engineering:

Construction:

1.880

1.820

214

 ${}^*\ Subject\ to\ the\ approval\ of\ the\ Transportation\ Improvement\ Plan\ by\ the\ governing\ Metropolitan\ Planning\ Organization.$

Future Cost:

Future Cost:

Future Cost:

projects 8S2416, 8S2414, 8S2443, 8S2444.

Fall 13 Anticipated Fed Cat:

Fall 13 Anticipated Fed Cat:

Route W in Ozark.

Awd Date:

Awd Date:

Pavement improvements on various sections from Rte. M (Nicholas Road) in Nixa to

Safety improvements 0.8 mile west of Nixa. Part of a combination letting involving

AC-State: 1,456

Jun-25-2012 Section 4 - 1 District Southwest TMA Dollars in Thousands

Estimate Total



P.O. Box 270 Jefferson City, MO 65102

Construction contingency applied to construction cost in the year the project is awarded. Three percent project growth factor compounded annually is applied to right-of-way and construction costs in program years 2, 3, 4, and 5. STATE FISCAL YEAR PROJECT BUDGETING No inflation is applied to the Funding From Other Sources (FFOS) or Payments. 7/2012- 7/2013- 7/2014- 7/2015- 7/2016-Engineering includes PE costs, CE costs and R/W incidentals. 6/2013 6/2014 6/2015 6/2016 6/2017 Prior Prog. County: Christian Pavement improvements on various sections from 0.8 mile west of Nixa, to Rte. M in Nixa. Engineering: 25 0 Route: **MO 14** \$105,000 from the High Risk Rural Roads Program. Part of a combination letting Job No.: 8S2443 involving projects 8S2416, 8S2414, 8S2443, 8S2444. R/W: MPO: Y Length: 2.62 Construction: 344 0 Fund Cat: Taking Care Of System AC-State: **296** State: 74 Local: FFOS: 105 0 0 Thin Lift Overlay Fall 13 Anticipated Fed Cat: S.T.P. Sec Cat: Awd Date: Payments: 0 TIP#: CC1301 Estimate Total Future Cost: Christian Bridge improvement for northbound bridge over Farmer's Branch, 1.5 miles north of Rte. County: Engineering: 272 420 0 0 0 **US 65** J. \$1,000,000 from Ozarks Transportation Organization BRM funds, Project involves Route: 8P2156 R/W: Job No.: bridge A0570. 0.20 Length: MPO: Y Construction: 2,622 0 Fund Cat: Taking Care Of System Fed: **2,434** State: 608 Local: FFOS: 1,000 Awd Date: Spring 13 Anticipated Fed Cat: Sec Cat: Rehab And Reconst Bridge Payments: 0 TIP#: OK1004 Future Cost: Estimate Total 3.314 County: Christian Bridge improvements on northbound bridge over Finley River in Ozark. Project involves 264 0 0 272 0 Engineering: **US 65** Route: bridge A0646. Job No.: 8P2161 R/W: 0.20 MPO: Y Length: 865 0 Construction: Fund Cat: Taking Care Of System Fed: 910 State: 227 Local: 0 0 0 FFOS: 0 Sec Cat: Rehab And Reconst Awd Date: Spring 13 Anticipated Fed Cat: **Bridge** Payments: 0 TIP#: OK1101 Future Cost: Estimate Total: 1,401 Christian Interchange improvements at Rtes, CC and J in Ozark, Cost Share \$3.844 million with County: 12 Engineering: 22 66 512 0 **US 65** Christian County. County funds \$1.657 million and STP Urban funds \$2.3 million. Route: Job No.: 8P2356 Designed by Christian County. R/W· 338 Length: 0.36 MPO: Y Construction: 7,857 Fund Cat: Major Projects & Emerging Needs AC-State: **6.951** State: 187 Local: 1,657 FFOS: 0 328 7,416 Sec Cat: **System Expansion** Awd Date: 2015 Anticipated Fed Cat: N.H.S. Payments: 0 0 TIP#: CC1110 8.80 Future Cost: Estimate Total: Christian County: Intersection improvements at Chevenne Road in Nixa. 60 77 0 0 Engineering: Route: RT CC 8S0736B 500 R/W: 0 Job No.: Length: 0.20 MPO: Y Construction: 998 Fund Cat: Major Projects & Emerging Needs Fed: **1.471** State: 164 Local: FFOS: 0 0 0 System Expansion Sec Cat: Awd Date: **2014** Anticipated Fed Cat: Safety 0 Payments: TIP#: CC1302 Future Cost: Estimate Total 1,635

Jun-25-2012 Section 4 - 2 District Southwest TMA Dollars in Thousands

^{*} Subject to the approval of the Transportation Improvement Plan by the governing Metropolitan Planning Organization.

Jefferson City, MO 65102

STATE FISCAL YEAR PROJECT BUDGETING



2013-2017 Highway and Bridge Construction Schedule

P.O. Box 270

Construction contingency applied to construction cost in the year the project is awarded.

Three percent project growth factor compounded annually is applied to right-of-way and construction costs in program years 2, 3, 4, and 5.

No inflation is applied to the Funding From Other Sources (FFOS) or Payments.

7/2012- 7/2013- 7/2014- 7/2015- 7/2016-Engineering includes PE costs, CE costs and R/W incidentals. 6/2013 6/2015 6/2016 6/2017 **Prior Prog** 6/2014 County: Christian Roadway improvements from Cheyenne Road to Rolling Hills Road in Fremont Hills. Engineering: 153 27 117 0 Route: RT CC Job No.: 8S0736C R/W: 293 Length: 0.58 MPO: Y Construction: 1.978 0 Fund Cat: Major Projects & Emerging Needs Fed: **2.173** State: 242 Local: FFOS: A 0 0 0 2014 Anticipated Fed Cat: Sec Cat: Safety Awd Date: Safety Payments: 0 TIP #: CC1201 2,568 Future Cost: Estimate Total Greene Turn-lane improvements at Washington Avenue in Strafford. Part of a combination County: 23 46 33 0 0 Engineering: MO 125 letting involving projects 8S2340, 8S2449, 8S2426 and 8P2265. Route: 8S2426 R/W: 87 Job No.: 0 0.30 MPO: Y Length: Construction: 0 516 0 Fund Cat: Major Projects & Emerging Needs 547 State: 135 Local: FFOS: 0 Fall 13 Anticipated Fed Cat: S.T.P. Sec Cat: Safety Awd Date: Payments: 0 TIP#: ST1201 Future Cost: Estimate Total County: Greene Pavement improvements on various sections from Route WW to I-44 in Springfield. 100 0 10 0 Engineering: MO 13 Route: Job No.: 8P2263B R/W: 0 6.17 MPO: Y Length: 1,474 0 Construction: Fund Cat: Taking Care Of System AC-State: 1,267 State: 317 Local: 0 0 FFOS: 0 Sec Cat: Thin Lift Overlay Awd Date: Fall 13 Anticipated Fed Cat: S.T.P. Payments: 0 0 TIP#: Future Cost: Estimate Total Greene Signal improvements on Kansas Expressway at Sunset Street and Walnut Lawn Street in County: 2 3 154 Engineering: 5 70 MO 13 Springfield. Route: Job No.: 8P2390 R/W· Length: 0.20 MPO: Y Construction: 953 Fund Cat: Taking Care Of System AC-State: 950 State: 237 Local: FFOS: 0 0 0 Sec Cat: **Systems Operations** Awd Date: 2017 Anticipated Fed Cat: N.H.S. Payments: 0 TIP#: Future Cost: Estimate Total: 1.18 County: Greene Pavement improvements on various sections on Kansas Expressway from I-44 to Rte. 60 2 13 145 0 Engineering: Route: MO 13 (James River Freeway). 8P3005 R/W: 0 0 Job No.: Length: 8.09 MPO: Y Construction: 2,216 Fund Cat: Taking Care Of System AC-State: 1.901 State: 475 Local: FFOS: 0 0 0 Sec Cat: Thin Lift Overlay 2015 Anticipated Fed Cat: Awd Date: S.T.P. 0 Payments: TIP#: Future Cost: Estimate Total 2.376

Jun-25-2012 Section 4 - 3 District Southwest TMA Dollars in Thousands

^{*} Subject to the approval of the Transportation Improvement Plan by the governing Metropolitan Planning Organization.



Fund Cat: Taking Care Of System

Sec Cat: Thin Lift Overlay

TIP#:

2013-2017 Highway and Bridge Construction Schedule

P.O. Box 270 Jefferson City, MO 65102

Construction contingency applied to construction cost in the year the project is awarded. Three percent project growth factor compounded annually is applied to right-of-way and construction costs in program years 2, 3, 4, and 5. STATE FISCAL YEAR PROJECT BUDGETING No inflation is applied to the Funding From Other Sources (FFOS) or Payments. 7/2012- 7/2013- 7/2014- 7/2015- 7/2016-Engineering includes PE costs, CE costs and R/W incidentals. 6/2013 6/2014 6/2015 6/2016 6/2017 Prior Prog. County: Greene Interchange improvements at the Kansas Expressway and James River Freeway Engineering: 919 0 0 Route: MO 13 interchange in Springfield. \$1,637,000 Cost Share, \$2,055,000 City of Springfield, and Job No.: 8P3012 \$500,000 Greene County. R/W: Length: 0.30 MPO: Y Construction: 4,190 0 0 Fund Cat: Major Projects & Emerging Needs AC-State: 2.872 State: 184 Local: 2.055 FFOS: 4,192 0 0 0 N.H.S. **Systems Operations** Awd Date: Summer 12 Anticipated Fed Cat: Payments: 0 TIP #: Future Cost: Estimate Total 5,111 Greene Pavement improvements on various sections on West Bypass from Rte. 413 (Sunshine County: Engineering: 2 2 44 0 US 160 Street) to Rte. 60 (James River Freeway) in Springfield. Route: 8P2264D R/W: Job No.: 0 0 2.47 MPO: Y Length: Construction: 0 645 0 Fund Cat: Taking Care Of System AC-State: 556 State: 137 Local: FFOS: Sec Cat: Thin Lift Overlay Awd Date: 2015 Anticipated Fed Cat: S.T.P. Payments: 0 TIP#: Future Cost: Estimate Total County: Greene Signal improvements at Rte. AB and Miller Road in Willard. 3 5 121 2 50 Engineering: **US 160** Route: Job No.: 8P2389 R/W: 0 0.20 MPO: Y Length: 0 746 Construction: Fund Cat: Taking Care Of System AC-State: 742 State: **185** Local: 0 0 0 FFOS: Sec Cat: **Systems Operations** Awd Date: 2017 Anticipated Fed Cat: S.T.P. Payments: 0 927 TIP#: WL1301 Future Cost: Estimate Total Greene County: Intersection improvements at Hunt Road in Willard. 55 0 Engineering: 160 0 0 **US 160** Route: Job No.: 8P2425 R/W· Length: 0.20 MPO: Y Construction: 454 Fund Cat: Major Projects & Emerging Needs AC-State: 491 State: 123 Local: FFOS: 0 0 0 Sec Cat: Safety Awd Date: Winter 13 Anticipated Fed Cat: S.T.P. Payments: 0 TIP#: WL1201 Future Cost: Estimate Total: County: Greene Pavement improvements on various sections from north of Plainview in Springfield to 0.4 242 0 0 0 Engineering: Route: **US 160** mile north of the Finley River. Includes turn lanes at Citydel Road and South Main St. 8S3000 Part of a combination letting involving projects 8S3000, 7S3007, 8P2270 and 7P3002. R/W: Job No.: Length: 0.00 MPO: Y

Future Cost:

Fall 12 Anticipated Fed Cat:

Awd Date:

Estimate Total

AC-State: 2.387 State: 597 Local:

S.T.P.

Construction:

FFOS:

Payments:

2,984

2,742

0

0

0

0

^{*} Subject to the approval of the Transportation Improvement Plan by the governing Metropolitan Planning Organization.



P.O. Box 270 Jefferson City, MO 65102

Construction contingency applied to construction cost in the year the project is awarded. Three percent project growth factor compounded annually is applied to right-of-way and construction costs in program years 2, 3, 4, and 5. STATE FISCAL YEAR PROJECT BUDGETING No inflation is applied to the Funding From Other Sources (FFOS) or Payments. 7/2012- 7/2013- 7/2014- 7/2015- 7/2016-Engineering includes PE costs, CE costs and R/W incidentals. 6/2013 Prior Prog. 6/2014 6/2015 6/2016 6/2017 County: Greene Pavement improvements on various sections of Sunshine Street from Rte. 360 (James Engineering: 2 8 103 Route: MO 413 River Freeway) to Rte. 13 (Kansas Expressway) in Springfield. Job No.: 8S3003 R/W: Length: 4.08 MPO: Y Construction: 0 1,560 0 Fund Cat: Taking Care Of System AC-State: 1.339 State: 334 Local: FFOS: 0 A 0 Thin Lift Overlay S.T.P. Awd Date: 2015 Anticipated Fed Cat: Payments: 0 TIP #: Estimate Total 1,673 Future Cost: Greene Job Order Contracting for pavement repair in Greene County. County: 16 0 0 0 Engineering: **IS 44** Route: **2I2165O** R/W: Job No.: 31.07 MPO: Y Length: Construction: 200 0 0 Fund Cat: Statewide Interstate And Major Bridge Fed: State: 216 Local: FFOS: **Spring 13** Anticipated Fed Cat: State Sec Cat: Preventive Maint Awd Date: Payments: 0 TIP#: Future Cost: Estimate Total 216 County: Greene Intersection improvements at Chestnut Expressway and Sherman Avenue in Springfield. 98 0 0 58 0 Engineering: LP 44 Route: Job No.: 8P2230 R/W: 60 0 9.94 MPO: Y Length: 767 0 0 Construction: Fund Cat: Major Projects & Emerging Needs AC-State: 660 State: **165** Local: 0 0 0 FFOS: 0 Sec Cat: **System Expansion** Awd Date: **Spring 13** Anticipated Fed Cat: N.H.S. Payments: 0 TIP#: SP1021 Future Cost: Estimate Total Pavement improvements on various sections of Chestnut Expressway from 0.1 mile west Greene County: 2 2 Engineering: 4 0 LP 44 of Bus. 65 (Glenstone Avenue) to Bus. 65 in Springfield. Route: Job No.: 8P2264 R/W· Length: 0.11 MPO: Y Construction: 24 Fund Cat: Taking Care Of System AC-State: 27 State: 5 Local: FFOS: 0 0 Sec Cat: Thin Lift Overlay Awd Date: 2015 Anticipated Fed Cat: S.T.P. Payments: 0 TIP#: MO1401 Future Cost: Estimate Total: County: Greene Pavement improvements on various sections of Chestnut Expressway from I-44 to 2 16 0 Engineering: Route: LP 44 Lullwood Street in Springfield. 8P2264B 0 0 R/W: Job No.: Length: 0.41 MPO: Y Construction: 225 Fund Cat: Taking Care Of System AC-State: 196 State: 48 Local: FFOS: 0 0 0 Sec Cat: Thin Lift Overlay 2015 Anticipated Fed Cat: S.T.P. Awd Date: 0 Payments: TIP#: Future Cost: Estimate Total 244

^{*} Subject to the approval of the Transportation Improvement Plan by the governing Metropolitan Planning Organization.



TIP#:

RP1201

2013-2017 Highway and Bridge Construction Schedule

P.O. Box 270 Jefferson City, MO 65102

Construction contingency applied to construction cost in the year the project is awarded. Three percent project growth factor compounded annually is applied to right-of-way and construction costs in program years 2, 3, 4, and 5. STATE FISCAL YEAR PROJECT BUDGETING No inflation is applied to the Funding From Other Sources (FFOS) or Payments. 7/2012- 7/2013- 7/2014- 7/2015- 7/2016-Engineering includes PE costs, CE costs and R/W incidentals. 6/2013 6/2015 6/2016 6/2017 Prior Prog. 6/2014 County: Greene Pavement improvements on various sections of Chestnut Expressway from College Street Engineering: 2 2 48 Route: LP 44 to Rte. 13 (Kansas Expressway) in Springfield. Job No.: 8P2264C R/W: Length: 1.08 MPO: Y Construction: 0 705 0 Fund Cat: Taking Care Of System AC-State: 607 State: 150 Local: FFOS: 0 0 0 Thin Lift Overlay S.T.P. Awd Date: 2015 Anticipated Fed Cat: Payments: TIP #: Future Cost: Estimate Total Greene Pedestrian accommodations on various sections of Glenstone Avenue from Evergreen County: Engineering: 110 0 0 0 LP 44 Route: Street to St. Louis Street. 8P2280B R/W: Job No.: 2.15 MPO: Y Length: 737 Construction: 0 0 Fund Cat: Major Projects & Emerging Needs AC-State: State: 169 Local: FFOS: Winter 13 Anticipated Fed Cat: S.T.P. Sec Cat: Regional Awd Date: Payments: 0 TIP#: Future Cost: Estimate Total County: Greene Pavement improvements on various sections of Glenstone Avenue from Evergreen Street 150 0 0 Engineering: 105 0 LP 44 Route: to Walnut Street in Springfield. Job No.: 8P2455 R/W: 2.15 MPO: Y Length: 1,364 0 Construction: Fund Cat: Taking Care Of System AC-State: 1,175 State: **294** Local: 0 0 0 FFOS: Sec Cat: Thin Lift Overlay Awd Date: Fall 12 Anticipated Fed Cat: N.H.S. Payments: 0 TIP#: SP1202 Future Cost: Estimate Total: 1,619 Greene Signal improvements at Rte. 125. County: 30 22 Engineering: 1 1 27 **US 60** Route: Job No.: 8P2381 R/W· Length: 0.20 MPO: Y Construction: 344 Fund Cat: Taking Care Of System AC-State: 318 State: 78 Local: FFOS: 0 0 0 Sec Cat: **Systems Operations** Awd Date: 2017 Anticipated Fed Cat: N.H.S. Payments: 0 TIP#: RG1201 426 Future Cost: Estimate Total: County: Greene Signal improvements from Rte. P to County Road 93 in Republic. 22 0 0 0 Engineering: Route: US 60 8P2421 0 R/W: Job No.: Length: 2.23 MPO: Y Construction: 250 Fund Cat: Major Projects & Emerging Needs AC-State: 218 State: 54 Local: FFOS: 0 0 0 **Spring 13** Anticipated Fed Cat: N.H.S. Sec Cat: **Systems Operations** Awd Date: 0 Payments:

Future Cost:

Estimate Total

^{*} Subject to the approval of the Transportation Improvement Plan by the governing Metropolitan Planning Organization.

STATE FISCAL YEAR PROJECT BUDGETING



2013-2017 Highway and Bridge Construction Schedule

P.O. Box 270 Jefferson City, MO 65102

Construction contingency applied to construction cost in the year the project is awarded. Three percent project growth factor compounded annually is applied to right-of-way and construction costs in program years 2, 3, 4, and 5.

No inflation is applied to the Funding From Other Sources (FFOS) or Payments.

	te percent project growth factor compounded annually is applied to right-of-way and construction costs in program years 2, 3, 4, and 3.					EAK PK	JJECT D	UDGETH	.1G
No inflation is applied to the Funding From Other Sources (FFOS Engineering includes PE costs, CE costs and R/W incidentals.	5) or Payments.			Prior Prog.	7/2012- 6/2013	7/2013- 6/2014	7/2014- 6/2015	7/2015- 6/2016	7/2016- 6/2017
County: Greene Ramp improvements at varie US 60	ous locations on James River	er Freeway in Springfield.	Engineering:	113	119	0	0	0	(
Job No.: 8P2423			R/W:	0	0	0	0	0	(
Length: 8.75 MPO: Y			Construction:	0	905	0	0	0	(
Fund Cat: Major Projects & Emerging Needs		819 State: 205 Local: 0	FFOS:	0	0	0	0	0	
•	1	N.H.S.						-	
TIP #: SP1203 Future (Estimate Total: 1,137	Payments:	0	0	0	0	0	
County: Greene Pavement improvements on Route: US 60 Route 125. Part of a combina		stone Avenue in Springfield to ects 8P2452 and 8P3008.	Engineering:	15	319	0	0	0	
Job No.: 8P2452	won recoming my ory mag project	012102 4114 012000	R/W:	0	0	0	0	0	
Length: 7.00 MPO: Y			Construction:	0	4,167	0	0	0	
Fund Cat: Taking Care Of System	AC-State: 3,5	, and the second se	FFOS:	0	0	0	0	0	
See Cat: Thin Lift Overlay Awd Date: Fall 12 TIP #: MO1202 Future 0	•	S.T.P. Estimate Total: 4,501	Payments:	0	0	0	0	0	
			1	~					
County: Greene Pavement improvements on v Route: US 60 (James River Freeway) in Re		ou from Route 1/4 to Rte. 60	Engineering:	0	2	7	88	0	
Job No.: 8P3004	•		R/W:	0	0	0	0	0	
Length: 4.20 MPO: Y			Construction:	0	0	0	1,334	0	
Fund Cat: Taking Care Of System	AC-State: 1,1	, and the second se	FFOS:	0	0	0	0	0	
	1	S.T.P.		0	0	0	0	0	
TIP #: Future 0		Estimate Total: 1,431	i ayments.	, v		•	•	•	
County: Greene Pavement improvements on and on Rte. FF from Rte 60 (ois Street to Rte. 174 in Republic	Engineering:	0	127	0	0	0	
Job No.: 8P3008 Battlefield. Part of a combina			R/W:	0	0	0	0	0	
Length: 27.40 MPO: Y			Construction:	0	1,288	0	0	0	
Fund Cat: Taking Care Of System	AC-State: 1,1	,131 State: 284 Local: (FFOS:	0	0	0	0	0	
•	1	N.H.S.				v	Ů	v	
TIP #: Future 0	Cost: 0	Estimate Total: 1,415	Payments:	0	0	0	0	0	
County: Greene Bridge improvements over R Route: US 65 A3107.	te. 65 on Evans Road in Spi	oringfield. Project involves bridge	Engineering:	11	2	2	2	16	2
Job No.: 802397			R/W:	0	0	0	0	0	
Length: 0.02 MPO: Y			Construction:	0	0	0	0	0	40
Fund Cat: Taking Care Of System		364 State: 89 Local: (FFOS:	0	0	0	0	0	
	nticipated Fed Cat: N	N.H.S.					Ů	v	
TIP #: SP1204 Future 0	Cost: 0	Estimate Total: 464	Payments:	0	0	0	0	0	

^{*} Subject to the approval of the Transportation Improvement Plan by the governing Metropolitan Planning Organization.

Jun-25-2012 Section 4 - 7 **District Southwest TMA Dollars in Thousands**



P.O. Box 270 Jefferson City, MO 65102

Construction contingency applied to construction cost in the year the project is awarded. STATE FISCAL YEAR PROJECT BUDGETING Three percent project growth factor compounded annually is applied to right-of-way and construction costs in program years 2, 3, 4, and 5. No inflation is applied to the Funding From Other Sources (FFOS) or Payments.

	ree percent project growth factor compounded annually is applied to right-of-way and construction costs in program years 2, 3, 4, and 5. inflation is applied to the Funding From Other Sources (FFOS) or Payments.					, 5, 4, and 5.	SIAILI	ISCAL Y							
	is applied to the Funding includes PE costs, CE			· Payments.						Prior Prog.	7/2012- 6/2013	7/2013- 6/2014	7/2014- 6/2015	7/2015- 6/2016	
County: Route:	Greene OR 65	Relocate Eastgate	Avenue (east o	uter road) intersecti	ion east o	of Rte. 65.			Engineering:	60	171	0	0	0	(
	8P0850B								R/W:	0	0	0	0	0	(
0	0.02 MPO:								Construction:	0	2,458	0	0	0	(
	Major Projects & Emo	0 0		AC-State:			526 Local	l: 0	FFOS:	0	0	0	0	0	
Sec Cat:	System Expansion	Awd Date:		Anticipated Fed Cat:	S.	Т.Р.	3 . 1	2 (00	Payments:	0	0	0	0	0	
TIP#:	SP1106		Future Cost:			Estimate T		2,689	rayments.	U	U	U	U	U	
County: Route:	Greene US 65	Bridge improvement 60. Project involved		ound bridge over La 9.	ke Sprin	igfield, 0.6 i	mile south	of Rte.	Engineering:	428	100	100	815	0	(
	8P2158	oov 11 ojeev 111 voive	os sanage area a						R/W:	0	0	0	0	0	(
_	0.16 MPO:								Construction:	0	0	0	6,234	0	(
	Taking Care Of System				5,799		450 Local	l: 0	FFOS:	0	0	0	0	0	
Sec Cat:	Rehab And Reconst	Awd Date:		pated Fed Cat:	Bridg					ا		-	-		Ì
TIP#:	SP1018		Future Cost:			Estimate T		7,677	Payments:	0	0	0	0	0	
County: Route:	Greene US 65	Pavement improvemile south of Rte.		ous sections of the so	outhbour	nd lanes fro	om Rte. 60	to 1.0	Engineering:	0	6	66	0	0	(
	8P2263C	nine south of Kte.	Γ.						R/W:	0	0	0	0	0	(
Length:	2.48 MPO:	Y							Construction:	0	0	961	0	0	(
Fund Cat:	Taking Care Of System	m		AC-State:	827	State: 2	206 Local	l: 0	FFOS:	0	0	0	0	0	
	Thin Lift Overlay	Awd Date:		cicipated Fed Cat:	S.T.					Ĭ			-		,
TIP #:			Future Cost:	: 0		Estimate T	otal:	1,033	Payments:	0	0	0	0	0	
County: Route:	Greene US 65	Replace Route 65 A2071.	southbound bri	idge over I-44 in Spi	ringfield	. Project in	volves brid	lge	Engineering:	217	5	5	50	143	(
	8P2293	A20/1.							R/W:	0	0	0	0	0	
Length:	0.09 MPO:	Y							Construction:	0	0	0	0	1,935	
Fund Cat:	Taking Care Of System	m		AC-State:	1,923	State: 2	215 Local	l: 0	FFOS:	0	0	0	0	0	
Sec Cat:	Rehab And Reconst	Awd Date:	2016 Antic	cipated Fed Cat:	I/M	1							-	v	,
TIP#:	SP1112		Future Cost:	: 0		Estimate T	otal:	2,355	Payments:	0	0	0	0	0	(
County:	Greene	1	ements on the s	southbound lanes of	Glensto	ne Avenue	at Peele St	reet in	Engineering:	25	49	0	0	0	(
Route: Job No.:	BU 65 8P2424	Springfield.							R/W:	0	0	0	0	0	(
Length:	0.10 MPO:	Y							Construction:	0	340	0	0	0	
Fund Cat:	Major Projects & Emo	erging Needs		AC-State:	311	State:	78 Local	l: 0		_					
Sec Cat:	Systems Operations	Awd Date:	2013 Antici	pated Fed Cat:	N.H.S	S.			FFOS:	0	0	0	0	0	(
TIP#:	SP1205		Future Cost:	: 0		Estimate T	otal:	414	Payments:	0	0	0	0	0	(

^{*} Subject to the approval of the Transportation Improvement Plan by the governing Metropolitan Planning Organization.



Sec Cat: Safety

SP1206

TIP#:

2013-2017 Highway and Bridge Construction Schedule

P.O. Box 270 Jefferson City, MO 65102

0

0

0

0

Construction contingency applied to construction cost in the year the project is awarded. Three percent project growth factor compounded annually is applied to right-of-way and construction costs in program years 2, 3, 4, and 5. STATE FISCAL YEAR PROJECT BUDGETING No inflation is applied to the Funding From Other Sources (FFOS) or Payments. 7/2012- 7/2013- 7/2014- 7/2015- 7/2016-Engineering includes PE costs, CE costs and R/W incidentals. 6/2013 6/2015 6/2016 6/2017 Prior Prog. 6/2014 County: Greene Pavement improvements on various sections of Glenstone Ave. from south of Loop 44 Engineering: 12 119 0 Route: BU 65 (Chestnut Expressway) to Rte. 60 (James River Freeway) and on Bus. 65 (Chestnut Job No.: 8P3001 Expressway) from Loop 44 (Glenstone Ave.) to Rte. 65. R/W: Length: 7.71 MPO: Y Construction: 1,761 0 Fund Cat: Taking Care Of System AC-State: **1.515** State: **377** Local: FFOS: 0 0 0 Fall 13 Anticipated Fed Cat: Thin Lift Overlay Awd Date: S.T.P. Payments: 0 TIP #: Future Cost: 1,892 Estimate Total Greene Pavement improvements on various sections on Route 65 from Route KK to I-44. County: 2 17 177 0 Engineering: US 65 Route: 8P3006 R/W: Job No.: 0 0 0 6.72 MPO: Y Length: Construction: 0 2,703 0 Fund Cat: Taking Care Of System AC-State: 2,320 State: 579 Local: FFOS: Awd Date: S.T.P. Sec Cat: Thin Lift Overlay 2015 Anticipated Fed Cat: Payments: 0 TIP#: Future Cost: Estimate Total 2,899 County: Greene Provide continuous sidewalk on both sides of Kearney Street from Kansas Expressway 56 0 94 0 0 Engineering: MO 744 (Rte. 13) to Glenstone Avenue (Loop 44) in Springfield, \$534,000 Statewide Enhancement Route: Job No.: 8P2236 funds. To be let in combination with project 8P2280B. R/W: 0.20 MPO: Y Length: 847 0 Construction: 31 Local: 157 Fund Cat: Major Projects & Emerging Needs Fed: 753 State: 691 0 0 0 FFOS: Sec Cat: **Enhancements** Awd Date: Winter 13 Anticipated Fed Cat: S.T.P. Payments: 0 TIP#: EN 1101 Future Cost: Estimate Total Greene Pavement improvements from Rte. 13 (Kansas Expressway) to Bus. 44 (Glenstone County: 0 Engineering: 115 0 0 **MO 744** Avenue) in Springfield. To be let in combination with project 8P2455. Route: Job No.: 8P2250 R/W· Length: 2.76 MPO: Y Construction: 1,456 Fund Cat: Taking Care Of System AC-State: 1,257 State: 314 Local: FFOS: 0 0 0 Sec Cat: Thin Lift Overlay Awd Date: Fall 12 Anticipated Fed Cat: N.H.S. Payments: 0 TIP#: SP1110 Future Cost: 1,571 Estimate Total: Safety improvements on Kearney Street at Mustard Way and Mulroy Road in Greene County: 42 51 47 0 0 Engineering: Springfield. Part of a combination letting involving projects 8S2340, 8S2449, 8S2426 and Route: **MO 744** 8S2449 69 8P2265. R/W: 0 Job No.: Length: 0.30 MPO: Y Construction: 668 Fund Cat: Major Projects & Emerging Needs AC-State: 668 State: 167 Local:

Future Cost:

Awd Date:

Fall 13 Anticipated Fed Cat:

Jun-25-2012 Section 4 - 9 District Southwest TMA Dollars in Thousands

Estimate Total

N.H.S.

FFOS:

Payments:

^{*} Subject to the approval of the Transportation Improvement Plan by the governing Metropolitan Planning Organization.



Regional

ST1202

Sec Cat:

TIP#:

2013-2017 Highway and Bridge Construction Schedule

P.O. Box 270 Jefferson City, MO 65102

0

Payments:

786

0

Construction contingency applied to construction cost in the year the project is awarded. Three percent project growth factor compounded annually is applied to right-of-way and construction costs in program years 2, 3, 4, and 5. STATE FISCAL YEAR PROJECT BUDGETING No inflation is applied to the Funding From Other Sources (FFOS) or Payments. 7/2012- 7/2013- 7/2014- 7/2015- 7/2016-Engineering includes PE costs, CE costs and R/W incidentals. 6/2013 Prior Prog. 6/2014 6/2015 6/2016 6/2017 County: Greene Pavement improvements on various sections of Kearney Street from west of Loop 44 Engineering: 2 7 90 Route: MO 744 (Glenstone Ave.) in Springfield to Mulroy Road, and on Mulroy Road from Rte. OO to Job No.: 8S3002 I-44. R/W: Length: 4.88 MPO: Y Construction: 0 1,363 0 Fund Cat: Taking Care Of System AC-State: 1.170 State: 292 Local: FFOS: 0 A 0 Thin Lift Overlay Awd Date: 2015 Anticipated Fed Cat: S.T.P. Payments: 0 TIP #: Future Cost: Estimate Total 1,462 Greene Bridge improvements over I-44 west of Springfield. Project involves bridge A0231. County: 103 42 43 130 0 Engineering: RT B Route: 8S2396 R/W: Job No.: 0 0 0 3.95 MPO: Y Length: Construction: 0 2,006 Fund Cat: Taking Care Of System Fed: **1,777** State: 444 Local: FFOS: Rehab And Reconst Awd Date: 2015 Anticipated Fed Cat: Sec Cat: Bridge Payments: 0 TIP#: GR1206 Future Cost: Estimate Total 2.324 County: Greene Pavement improvements on various sections of Sunshine Street from Bus. 65 (Glenstone 49 0 0 Engineering: RT D Route: Ave.) to Blackman Road in Springfield. Job No.: 8P2263 R/W: 0 2.56 MPO: Y Length: 699 0 Construction: Fund Cat: Taking Care Of System AC-State: **602** State: 150 Local: 0 0 FFOS: 0 Sec Cat: Thin Lift Overlay Awd Date: Fall 13 Anticipated Fed Cat: S.T.P. Payments: 0 TIP#: MO1306 Future Cost: Estimate Total: Greene Pavement improvements on various sections from Rte. 744 (Mulrov Road) to the Webster County: Engineering: 15 0 38 0 RT OO County line. Part of a combination letting involving projects 8S2340, 8S2449, 8S2426 and Route: Job No.: 8P2265 8P2265. R/W· 0 Length: 6.46 MPO: Y Construction: 543 Fund Cat: Taking Care Of System AC-State: 468 State: 117 Local: FFOS: 0 0 0 Sec Cat: Thin Lift Overlay Awd Date: Fall 13 Anticipated Fed Cat: S.T.P. Payments: 0 TIP#: ST1101 Future Cost: Estimate Total: Turn-lane improvements on Routes 125 and OO, 1.26 miles west of I-44. \$634,281 from County: Greene 11 61 0 0 0 Engineering: the Economic Development program. \$15,944 from the City of Strafford and \$63,755 of Route: RT OO 8S2470 STP-Urban funds. Design and right-of-way acquisition by the City of Strafford. R/W: Job No.: 0.55 Length: MPO: Y Construction: 714 Fund Cat: Major Projects & Emerging Needs AC-State: 620 State: 139 Local: 16 FFOS: 0 0 714 0

Future Cost:

Awd Date: Summer 12 Anticipated Fed Cat:

Estimate Total

S.T.P.

^{*} Subject to the approval of the Transportation Improvement Plan by the governing Metropolitan Planning Organization.



TIP#:

County:

Route: Job No.:

Length:

Sec Cat:

TIP#:

County:

Job No.:

Length:

Sec Cat:

TIP#:

Route:

MO1150

MPO: Y

MPO: Y

Awd Date:

Awd Date:

District.

Various

Various

8P2243

Various

Various

8P2245

Fund Cat: Taking Care Of System

Routine Maintenance

0.00

Fund Cat: Taking Care Of System

Routine Maintenance

MO1150

0.00

2013-2017 Highway and Bridge Construction Schedule

P.O. Box 270 Jefferson City, MO 65102

0

2

0

0

2

0

0

0

14

0

0

2

0

0

190

2

2

0

0

14

0

196

0

Three percent project growth factor compounded annually is applied to right-of-way and construction costs in program years 2, 3, 4, and 5. STATE FISCAL YEAR PROJECT BUDGETING No inflation is applied to the Funding From Other Sources (FFOS) or Payments. 7/2012- 7/2013- 7/2014- 7/2015- 7/2016-Engineering includes PE costs, CE costs and R/W incidentals. 6/2013 Prior Prog. 6/2014 6/2015 6/2016 6/2017 County: Greene Payment for pedestrian accommodations at transit stops on state highways in Springfield. 0 Engineering: Route: Various To be designed and let by City Utilities of Springfield. Job No.: 8P2280 R/W: Length: 0.00 MPO: Y Construction: 200 0 0 Fund Cat: Major Projects & Emerging Needs AC-State: 160 State: 40 Local: FFOS: A 0 0 0 Sec Cat: Regional Awd Date: Let by Others Anticipated Fed Cat: S.T.P. Payments: 0 TIP #: EN 1102 205 Future Cost: Estimate Total Various Replacement of nonstandard guardrail, installation of guardrail, guard cable and/or County: 14 15 0 0 0 Engineering: Various access restraint cable in the urban Southwest District. Route: 8P2175 R/W: Job No.: 0.00 MPO: Y Length: Construction: 30 0 Fund Cat: Safety Fed: State: 5 Local: FFOS: Winter 13 Anticipated Fed Cat: Sec Cat: Safety Awd Date: Safety Payments: 0 TIP#: MO1107 Future Cost: Estimate Total County: Various Job Order Contracting for guardrail and guard cable repair in the urban Southwest 0 2 14 0 Engineering: Route: Various District. Job No.: 8P2242 R/W: 0 0.00MPO: Y Length: 184 0 Construction: Fund Cat: Taking Care Of System Fed: State: **200** Local: 0 0 FFOS: 0 Sec Cat: **Routine Maintenance** Awd Date: 2014 Anticipated Fed Cat: State

Estimate Total

Estimate Total:

208 Local:

216 Local:

State:

State:

State

State

Payments:

R/W·

FFOS:

R/W:

FFOS:

Payments:

Payments:

Engineering:

Construction:

Engineering:

Construction:

200

216

Future Cost:

Future Cost:

Future Cost:

2015 Anticipated Fed Cat:

2016 Anticipated Fed Cat:

Job Order Contracting for guardrail and guard cable repair in urban Southwest District.

Job Order Contracting for guardrail and guard cable repair in the urban Southwest

Fed:

Fed:

Jun-25-2012 Section 4 - 11 District Southwest TMA Dollars in Thousands

Estimate Total

^{*} Subject to the approval of the Transportation Improvement Plan by the governing Metropolitan Planning Organization.



P.O. Box 270 Jefferson City, MO 65102

Construction contingency applied to construction cost in the year the project is awarded. Three percent project growth factor compounded annually is applied to right-of-way and construction costs in program years 2, 3, 4, and 5. STATE FISCAL YEAR PROJECT BUDGETING No inflation is applied to the Funding From Other Sources (FFOS) or Payments. 7/2012- 7/2013- 7/2014- 7/2015- 7/2016-Engineering includes PE costs, CE costs and R/W incidentals. 6/2013 6/2014 Prior Prog. 6/2015 6/2016 6/2017 County: Various Safety improvements on various routes in the urban Southwest District. 3 Engineering: Route: Various Job No.: 8P2383 R/W: Length: 0.00 MPO: Y Construction: 0 0 56 Fund Cat: Safety Fed: State: 9 Local: FFOS: 0 0 0 Sec Cat: Safety Awd Date: 2017 Anticipated Fed Cat: Safety Payments: 0 MO1201 103 TIP #: Future Cost: Estimate Total Various Job Order Contracting for guard cable and guardrail repair throughout the urban County: 14 0 0 0 Engineering: Various Route: Southwest District. 8P3009 R/W: Job No.: 0.00 MPO: Y Length: Construction: 175 0 Fund Cat: Taking Care Of System Fed: State: 189 Local: FFOS: **Routine Maintenance** Awd Date: **Spring 13** Anticipated Fed Cat: State Sec Cat: Payments: 0 TIP#: Future Cost: Estimate Total 189 County: Various Pavement improvements on various major routes in the urban Southwest District. 2 1 1 0 Engineering: Various Route: Job No.: 8P3010 R/W: 0 0 0.00MPO: Y Length: 2,122 0 0 Construction: Fund Cat: Taking Care Of System AC-State: 1,702 State: **424** Local: 0 0 0 FFOS: Sec Cat: Thin Lift Overlay Awd Date: 2015 Anticipated Fed Cat: N.H.S. Payments: 2,126 TIP#: Future Cost: Estimate Total Various County: Pavement improvements on various major routes in the urban Southwest District. 2 Engineering: 1 1 0 Various Route: Job No.: 8P3011 R/W· Length: 0.00 MPO: Y Construction: 2,122 Fund Cat: Taking Care Of System AC-State: 1,702 State: **424** Local: FFOS: 0 0 Sec Cat: Thin Lift Overlay Awd Date: 2015 Anticipated Fed Cat: N.H.S. Payments: 0 TIP#: Future Cost: Estimate Total: 2,126 County: Various Pavement improvements on various minor routes in the urban Southwest District. 2 139 0 0 Engineering: Route: Various 8S1300 R/W: 0 Job No.: 0.00 Length: MPO: Y Construction: 2,060 Fund Cat: Taking Care Of System AC-State: 1,762 State: 439 Local: FFOS: 0 0 0 2014 Anticipated Fed Cat: Sec Cat: Thin Lift Overlay Awd Date: S.T.P. 0 Payments: TIP#: MO1206 Future Cost: Estimate Total 2.20

^{*} Subject to the approval of the Transportation Improvement Plan by the governing Metropolitan Planning Organization.





P.O. Box 270 Jefferson City, MO 65102

Construction contingency applied to construction cost in the year the project is awarded. Three percent project growth factor compounded annually is applied to right-of-way and construction costs in program years 2, 3, 4, and 5. STATE FISCAL YEAR PROJECT BUDGETING No inflation is applied to the Funding From Other Sources (FFOS) or Payments. 7/2012- 7/2013- 7/2014- 7/2015- 7/2016-Engineering includes PE costs, CE costs and R/W incidentals. 6/2013 6/2015 6/2016 6/2017 Prior Prog. 6/2014 County: Various Pavement improvements on various minor routes in the urban Southwest District. 4 105 Engineering: Route: Various Job No.: 8S2266 R/W: Length: 0.00 MPO: Y Construction: 0 1,591 0 Fund Cat: Taking Care Of System AC-State: **1.367** State: 342 Local: FFOS: 0 0 0 Thin Lift Overlay S.T.P. Sec Cat: Awd Date: 2015 Anticipated Fed Cat: Payments: 0 TIP #: MO1206 1,709 Future Cost: Estimate Total Various Pavement improvements on various minor routes in the urban Southwest District. County: 2 27 4 71 Engineering: Various Route: 8S2267 R/W: Job No.: 0 0.00 MPO: Y Length: Construction: 0 1.093 Fund Cat: Taking Care Of System 958 State: 239 Local: FFOS: 0 Thin Lift Overlay Awd Date: 2016 Anticipated Fed Cat: S.T.P. Sec Cat: Payments: 0 TIP#: MO1206 Future Cost: Estimate Total 1,197 County: Various Improve guardrail on divided highway medians at various bridge locations within the 3 0 17 0 Engineering: Southwest Urban District. \$142,000 from Open Container Program Funds. Route: Various Job No.: 9P2264J R/W: 0 0.00MPO: Y Length: 146 0 Construction: State: Fund Cat: Safety Fed: 149 17 Local: 142 0 0 FFOS: Sec Cat: Safety Awd Date: 2014 Anticipated Fed Cat: Safety Payments: 0 0 TIP#: Future Cost: Estimate Total 166 Various County: Signing and striping improvements at various intersections in the urban Southwest 9 0 Engineering: 13 0 Various District. Funding from Open Container funds. Route: 9P2264Q Job No.: R/W· Length: 0.00MPO: Y Construction: 107 Fund Cat: Safety Fed: 116 State: 13 Local: FFOS: 0 104 0 0 Sec Cat: Safety Awd Date: 2014 Anticipated Fed Cat: Safety Payments: 0 TIP#: 0 Estimate Total: 129 Future Cost:

TMA

^{*} Subject to the approval of the Transportation Improvement Plan by the governing Metropolitan Planning Organization. Jun-25-2012





P.O. Box 270 Jefferson City, MO 65102

Construction contingency applied to construction cost in the year the project is awarded. Three percent project growth factor compounded annually is applied to right-of-way and construction costs in program years 2, 3, 4, and 5.

No inflation is applied to the Funding From Other Sources (FFOS) or Payments. Engineering includes PE costs, CE costs and R/W incidentals.

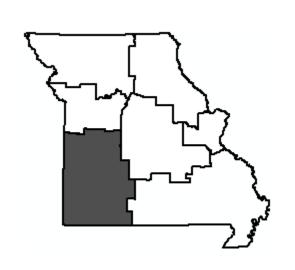
	STA	STATE FISCAL YEAR PROJECT BUDGETING								
	Prior Prog.	7/2012- 6/2013	7/2013- 6/2014	7/2014- 6/2015	7/2015- 6/2016	7/2016- 6/2017				
FFOS:	355	8,009	679	7,416	0	0				
Total R/W:	415	1,351	338	0	0	0				
Total Construction:	0	28,183	15,065	32,897	3,224	2,503				
Paybacks:	0	0	0	0	0	0				
Sub-Total:	415	29,534	15,403	32,897	3,224	2,503				
Total Engineering:	2,263	4,034	1,354	2,363	394	360				
Grand Total:	2,678	33,568	16,757	35,260	3,618	2,863				
	_	2013	2014	2015	2016	2017				
	State	5,905	3,113	5,635	683	562				
	AC-State	20,342	9,971	20,619	2,932	2,218				
	Local	2,248	0	1,657	0	0				
Su	b-total State	28,495	13,084	27,911	3,615	2,780				
Federal										
Sub-t	total Federal	5,073	3,673	7,349	3	83				
G	Frand Total	33,568	16,757	35,260	3,618	2,863				

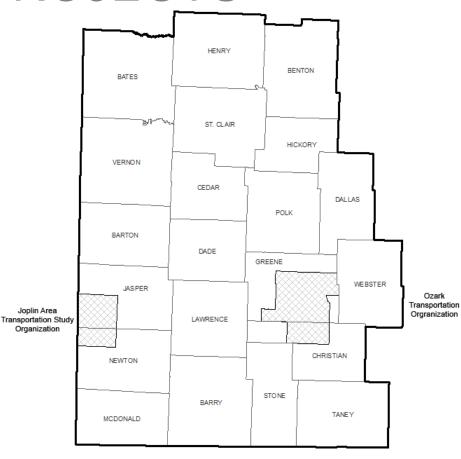
Project Count: 64

^{*} Subject to the approval of the Transportation Improvement Plan by the governing Metropolitan Planning Organization.

Jun-25-2012 Section 4 - 1 District Southwest

PAYMENT PROJECTS





TMA

MoDOT's Southwest District

Ozarks Transportation Organization

(Note: The following MoDOT projects are located inside the Springfield Metropolitan Planning area boundary.)

35

Payments:

0



TIP#:

MO1304

2013-2017 Highway and Bridge Construction Schedule

P.O. Box 270 Jefferson City, MO 65102

Construction contingency applied to construction cost in the year the project is awarded. Three percent project growth factor compounded annually is applied to right-of-way and construction costs in program years 2, 3, 4, and 5. STATE FISCAL YEAR PROJECT BUDGETING No inflation is applied to the Funding From Other Sources (FFOS) or Payments. 7/2012- 7/2013- 7/2014- 7/2015- 7/2016-Engineering includes PE costs, CE costs and R/W incidentals. 6/2013 Prior Prog. 6/2014 6/2015 6/2016 6/2017 County: Christian Payback to the City of Nixa for MoDOT's share of intersection improvements at Gregg 0 Engineering: Route: **MO 14** Job No.: 8P2357Z R/W: Length: 0.20 MPO: Y Construction: 0 0 Fund Cat: Major Projects & Emerging Needs Fed: State: 189 Local: FFOS: 0 0 0 State **System Expansion** Awd Date: N/A Anticipated Fed Cat: 189 Payments: 0 NX1301 189 TIP #: Future Cost: Estimate Total Greene Payment to the City of Springfield from the Cost Share program for interchange County: 0 0 0 0 Engineering: **US 60** improvements at James River Freeway and National Avenue in Springfield. Route: 8P0791Z R/W: Job No.: 0.90 MPO: Y Length: Construction: 0 0 Fund Cat: Major Projects & Emerging Needs Fed: State: 830 Local: FFOS: 4,305 N/A Anticipated Fed Cat: State Sec Cat: System Expansion Awd Date: Payments: 4,305 830 0 TIP#: SP1107 Future Cost: Estimate Total 5,135 Various Payback beginning in SFY 2008 for Safe and Sound bridges in urban Southwest District. County: 0 0 0 0 Engineering: Formerly District 8 SAS payments. Funding for right of way in 2009 from contractor. Route: Various 5B0800X Job No.: R/W: Length: 0.00 MPO: Y 0 0 Construction: State: 1.420 Local: Fund Cat: Taking Care Of System Fed: Sec Cat: Rehab And Reconst Awd Date: N/A Anticipated Fed Cat: State 0 0 0 FFOS: 2,001 -TIP #-MO1105 Future Cost: Estimate Total: 582 284 284 284 284 284 Payments: 5,000 Various Payment beginning in SFY 2011 for 3M tape installation warranty. Urban Southwest County: Engineering: 0 0 0 0 Various District share. Funding from operations funds. Route: Job No.: 8P0145B R/W· Length: 0.00 MPO: Y Construction: 7 Local: Fund Cat: Taking Care Of System Fed: State: FFOS: 61 7 0 0 0 Sec Cat: **Systems Operations** Awd Date: N/A Anticipated Fed Cat: State 7 Payments: 61 0 TIP#: MO1106 Future Cost: Estimate Total Various On-call work zone enforcement in the urban Southwest District. County: 2 0 0 0 Engineering: Route: Various 8P2208 R/W: 0 Job No.: 0.00 Length: MPO: Y Construction: Fund Cat: Safety Fed: State: 37 Local: FFOS: 0 0 0 Sec Cat: Safety Awd Date: N/A Anticipated Fed Cat: State

Future Cost:

Estimate Total

^{*} Subject to the approval of the Transportation Improvement Plan by the governing Metropolitan Planning Organization.





P.O. Box 270 Jefferson City, MO 65102

Construction contingency applied to construction cost in the year the project is awarded. Three percent project growth factor compounded annually is applied to right-of-way and construction costs in program years 2, 3, 4, and 5. No inflation is applied to the Funding From Other Sources (FFOS) or Payments.

STATE FISCAL YEAR PROJECT BUDGETING 7/2012- 7/2013- 7/2014- 7/2015- 7/2016-Engineering includes PE costs, CE costs and R/W incidentals. 6/2013 6/2015 6/2016 6/2017 Prior Prog. 6/2014 County: Various On-call work zone enforcement in the urban Southwest District. 2 2 Engineering: Route: Various Job No.: 8P2210 R/W: Length: 0.00 MPO: Y Construction: 0 0 Fund Cat: Safety Fed: State: 29 Local: FFOS: 0 0 0 N/A Anticipated Fed Cat: State Sec Cat: Safety Awd Date: 25 Payments: TIP #: MO1401 Estimate Total Future Cost: Various On-call work zone enforcement in the urban Southwest District. County: 2 2 0 Engineering: Various Route: 8P2279 R/W: Job No.: 0.00 Length: MPO: Y Construction: 0 0 Fund Cat: Safety Fed: State: 24 Local: FFOS: State Sec Cat: Safety Awd Date: N/A Anticipated Fed Cat: Payments: 0 20 TIP#: MO1501 Future Cost: Estimate Total County: Various On-call work zone enforcement in the urban Southwest District. 0 0 1 Engineering: Route: Various Job No.: 8P2377 R/W: 0.00MPO: Y Length: 0 0 Construction: Fund Cat: Safety Fed: State: 21 Local: 0 0 0 FFOS: Sec Cat: Safety Awd Date: N/A Anticipated Fed Cat: State 20 Payments: 0 TIP#: Future Cost: Estimate Total Various Operations and management of OzarksTraffic Intelligent Transportation System in the County: 0 0 Engineering: 0 0 Various urban Southwest District. Route: Job No.: 802185 R/W· Length: 0.00 MPO: Y Construction: 90 Local: Fund Cat: Major Projects & Emerging Needs AC-State: 361 State: FFOS: 0 0 0 Sec Cat: **Systems Operations** Awd Date: N/A Anticipated Fed Cat: S.T.P. 451 Payments: 0 TIP#: MO1303 Future Cost: Estimate Total: Various Operations and management of OzarksTraffic Intelligent Transportation System in the County: 0 0 0 0 Engineering: Route: Various urban Southwest District. 8Q2212 R/W: Job No.: 0.00 Length: MPO: Y Construction: 0 AC-State: Fund Cat: Major Projects & Emerging Needs 361 State: 90 Local: FFOS: 0 0 0 N/A Anticipated Fed Cat: Sec Cat: **Systems Operations** Awd Date: S.T.P. 451 Payments: TIP#: MO1403 Future Cost: Estimate Total 451

Jun-25-2012 Section 4 - 2 **District Southwest TMA Dollars in Thousands**

^{*} Subject to the approval of the Transportation Improvement Plan by the governing Metropolitan Planning Organization.





P.O. Box 270 Jefferson City, MO 65102

Construction contingency applied to construction cost in the year the project is awarded. Three percent project growth factor compounded annually is applied to right-of-way and construction costs in program years 2, 3, 4, and 5. STATE FISCAL YEAR PROJECT BUDGETING No inflation is applied to the Funding From Other Sources (FFOS) or Payments. 7/2012- 7/2013- 7/2014- 7/2015- 7/2016-Engineering includes PE costs, CE costs and R/W incidentals. 6/2013 6/2014 6/2015 6/2016 6/2017 Prior Prog. Operations and management of OzarksTraffic Intelligent Transportation System in the County: Various Engineering: 0 0 Route: Various urban Southwest District. Job No.: 802248 R/W: Length: 0.00 MPO: Y Construction: 0 0 0 AC-State: Fund Cat: Major Projects & Emerging Needs 361 State: 90 Local: FFOS: 0 0 0 **Systems Operations** N/A Anticipated Fed Cat: S.T.P. Awd Date: 451 Payments: 0 TIP #: MO1503 Future Cost: 451 Estimate Total Various Operations and management of OzarksTraffic Intelligent Transportation System in the County: Engineering: 0 0 0 Various urban Southwest District. Route: 8Q3000 R/W: Job No.: 0.00 MPO: Y Length: Construction: 0 0 Fund Cat: Major Projects & Emerging Needs 361 State: 90 Local: FFOS: 0 S.T.P. **Systems Operations** N/A Anticipated Fed Cat: Sec Cat: Awd Date: Payments: 0 451 TIP #: Future Cost: Estimate Total 451 County: Various Operations and management of OzarksTraffic Intelligent Transportation System in the 0 0 Engineering: 0 Various urban Southwest District. Route: Job No.: 8Q3001 R/W: 0.00MPO: Y Length: 0 0 Construction: AC-State: 90 Local: Fund Cat: Major Projects & Emerging Needs 361 State: 0 0 0 0 FFOS: Sec Cat: **Systems Operations** Awd Date: N/A Anticipated Fed Cat: S.T.P. 451 Payments: 0 451 TIP#: Future Cost: Estimate Total

TMA

^{*} Subject to the approval of the Transportation Improvement Plan by the governing Metropolitan Planning Organization. Jun-25-2012





P.O. Box 270 Jefferson City, MO 65102

Construction contingency applied to construction cost in the year the project is awarded. Three percent project growth factor compounded annually is applied to right-of-way and construction costs in program years 2, 3, 4, and 5.

No inflation is applied to the Funding From Other Sources (FFOS) or Payments. Engineering includes PE costs, CE costs and R/W incidentals.

	STA	STATE FISCAL YEAR PROJECT BUDGETING								
	Prior Prog.	7/2012- 6/2013	7/2013- 6/2014	7/2014- 6/2015	7/2015- 6/2016	7/2016- 6/2017				
FFOS:	4,373	837	0	0	0	0				
Total R/W:	7	0	0	0	0	0				
Total Construction:	0	0	0	0	0	0				
Paybacks:	4,948	1,796	760	755	755	735				
Sub-Total:	4,955	1,796	760	755	755	735				
Total Engineering:	6	4	4	2	1	0				
Grand Total:	4,961	1,800	764	757	756	735				
	_	2013	2014	2015	2016	2017				
	State	1,439	403	396	395	374				
	AC-State	361	361	361	361	361				
	Local	0	0	0	0	0				
Su	b-total State	1,800	764	757	756	735				
Federal										
Sub-t	otal Federal	0	0	0	0	0				
G	Frand Total	1,800	764	757	756	735				

Project Count: 13

^{*} Subject to the approval of the Transportation Improvement Plan by the governing Metropolitan Planning Organization.

Jun-25-2012 Section 4 - 1 District Southwest

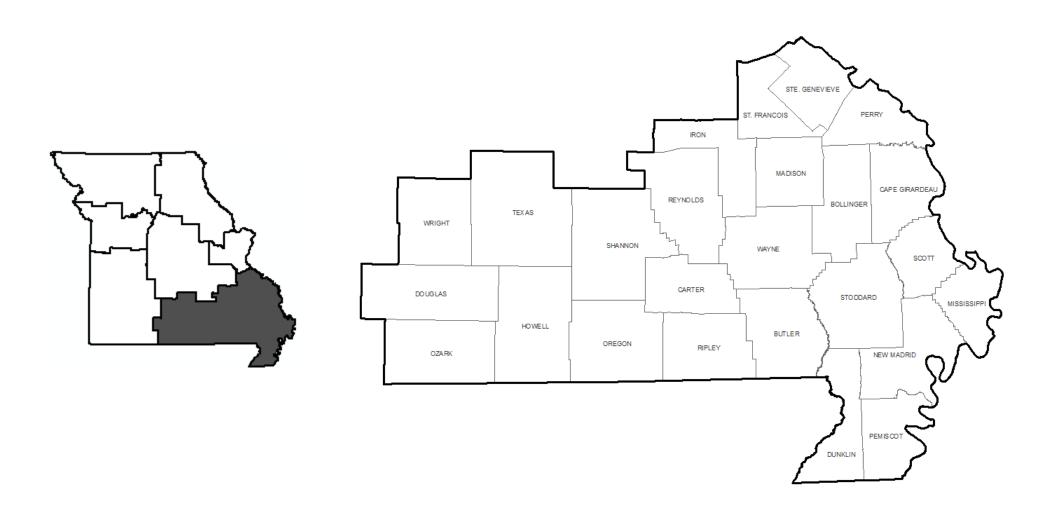


Transportation Planning

P.O. Box 270 Jefferson City, MO 65102

Construction contingency applied to construction cost in the year the project is awarded. Three percent inflation compounded annually is applied to right-of-way and construction costs in program years 2, 3, 4,	STA	ATE FISCAL YEAR PROJECT BUDGETING					
No inflation is applied to the Funding From Other Sources (FFOS) or Payments.	D D	7/2012		7/2014-	7/2015-	7/2016-	
Engineering includes PE costs, CE costs and R/W incidentals.	Prior Pr	og. 6/2013	6/2014	6/2015	6/2016	6/2017	
	FFOS:	4,728	8,846	679	7,416	0	0
	Total R/W:	422	1,351	338	0	0	0
	Total Construction:	0	28,183	15,065	32,897	3,224	2,503
	Paybacks:	4,948	1,796	760	755	755	735
	Sub-Total:	5,370	31,330	16,163	33,652	3,979	3,238
	Total Engineering:	2,269	4,038	1,358	2,365	395	360
Project Count: 77	Grand Total:	7,639	35,368	17,521	36,017	4,374	3,598

 $^{{}^{\}star}\,Subject\,to\,the\,approval\,of\,the\,Transportation\,Improvement\,Plan\,\,by\,the\,governing\,Metropolitan\,\,Planning\,\,Organization.$



MoDOT's Southeast District



P.O. Box 270 Jefferson City, MO 65102

Construction contingency applied to construction cost in the year the project is awarded. Three percent project growth factor compounded annually is applied to right-of-way and construction costs in program years 2, 3, 4, and 5. STATE FISCAL YEAR PROJECT BUDGETING No inflation is applied to the Funding From Other Sources (FFOS) or Payments. 7/2012- 7/2013- 7/2014- 7/2015- 7/2016-Engineering includes PE costs, CE costs and R/W incidentals. **Prior Prog** 6/2013 6/2014 6/2015 6/2016 6/2017 County: **Bollinger** Grading, paving, drainage and build bridge 0.6 mile west of Rte. ZZ at Glen Allen to 1 312 194 0 Engineering: Route: MO 34 mile east of Rte. ZZ. Project involves bridge F0747R. \$400,000 from Open Container. Job No.: 0P0922 R/W: 703 Length: 1.63 MPO: N Construction: 2,918 0 0 Fund Cat: Major Projects & Emerging Needs AC-State: **2.489** State: 623 Local: FFOS: 400 0 0 0 N.H.S. **System Expansion** Awd Date: Summer 12 Anticipated Fed Cat: Payments: 0 Future Cost: TIP #: Estimate Total: 4.127 **Bollinger** Pavement improvements from Rte. 51 in Marble Hill to Rte. 72/34 intersection. County: 482 476 397 0 0 Engineering: MO 34 Route: 0P2196 1.843 Job No.: R/W: 0 16.84 Length: MPO: N Construction: 6.116 0 Fund Cat: Taking Care Of System AC-State: 7.066 State: 1,766 Local: FFOS: 0 Awd Date: 2014 Anticipated Fed Cat: N.H.S. Sec Cat: Rehab And Reconst Payments: 0 TIP#: Future Cost: Estimate Total 9.314 County: **Bollinger** Safety improvements at various locations from Rte. MM to Rte. 51. Delta Regional 124 0 0 134 0 Engineering: MO 34 Authority is providing funds of \$1,150,000 and \$300,000 from Woodland School District Route: Job No.: 0P2210 in SFY 2012. \$500,000 from SFY2010 Appropriations Bill Earmark Demo ID#MO243. R/W: 11 15.04 MPO: N Length: 1,976 0 Construction: 122 Local: 300 Fund Cat: Major Projects & Emerging Needs AC-State: 1.688 State: 11 0 0 0 FFOS: 1,939 Sec Cat: Regional Awd Date: Summer 12 Anticipated Fed Cat: **Earmark** Payments: 0 TIP#: Estimate Total: 2,245 Future Cost: **Bollinger** Grading, paving and curve improvements from 1.6 miles east of Rte. DD to 0.5 mile west County: 423 0 Engineering: 204 0 0 MO 34 Route: of Rte. ZZ. Job No.: 0P2285 R/W· 176 Length: 3.31 MPO: N Construction: 2,866 Fund Cat: Major Projects & Emerging Needs AC-State: 2,456 State: 614 Local: FFOS: 0 0 0 Sec Cat: Safety Awd Date: Summer 12 Anticipated Fed Cat: Payments: 0 TIP#: Future Cost: Estimate Total: 3,669 County: **Bollinger** Pavement improvements from east of Rte. DD to Rte. 67. 110 1 379 0 0 Engineering: Route: MO 34 0P2295 R/W: 0 Job No.: 23.08 Length: MPO: N Construction: 6.741 Fund Cat: Taking Care Of System AC-State: 5.697 State: 1.424 Local: FFOS: 0 0 0 Sec Cat: Thin Lift Overlay Awd Date: **2014** Anticipated Fed Cat: N.H.S. 0 Payments: TIP#: Future Cost: Estimate Total 7.231

 $^{{}^*\} Subject\ to\ the\ approval\ of\ the\ Transportation\ Improvement\ Plan\ by\ the\ governing\ Metropolitan\ Planning\ Organization.$



P.O. Box 270 Jefferson City, MO 65102

Construction contingency applied to construction cost in the year the project is awarded. Three percent project growth factor compounded annually is applied to right-of-way and construction costs in program years 2, 3, 4, and 5. STATE FISCAL YEAR PROJECT BUDGETING No inflation is applied to the Funding From Other Sources (FFOS) or Payments. 7/2012- 7/2013- 7/2014- 7/2015- 7/2016-Engineering includes PE costs, CE costs and R/W incidentals. Prior Prog. 6/2013 6/2014 6/2015 6/2016 6/2017 County: **Bollinger** Pavement improvements from Marble Hill city limits to Rte. 60. 10 154 0 Engineering: Route: MO 51 Job No.: 0S2262 R/W: Length: 45.28 MPO: N Construction: 2,294 0 0 Fund Cat: Taking Care Of System AC-State: 1.958 State: 490 Local: FFOS: A 0 0 0 Low Type Resurfacing Awd Date: Winter 13 Anticipated Fed Cat: S.T.P. Payments: 0 2,458 TIP #: Future Cost: Estimate Total **Bollinger** Bridge improvements over Little Whitewater River. Project involves bridge G0688. County: 41 41 108 0 Engineering: MO 51 Route: 9P3006 R/W: 0 0 12 Job No.: 0.30 MPO: N Length: Construction: 0 1.028 0 Fund Cat: Taking Care Of System 985 State: 245 Local: FFOS: Awd Date: 2015 Anticipated Fed Cat: Sec Cat: Rehab And Reconst Bridge Payments: 0 TIP#: Future Cost: Estimate Total 1.230 County: **Bollinger** Pavement improvements from MO 72 to MO 34. 0 145 0 0 Engineering: MO 51 Route: **9S2254** Job No.: R/W: 17.85 MPO: N Length: 4,440 0 Construction: Fund Cat: Taking Care Of System AC-State: 3.668 State: **917** Local: 0 0 0 FFOS: Sec Cat: Low Type Resurfacing Awd Date: Summer 12 Anticipated Fed Cat: S.T.P. Payments: 0 4,590 TIP#: Future Cost: Estimate Total Butler Bridge improvement 3.1 Miles West of Route 67 (Hart Ditch). Project involves bridge County: Engineering: 5 20 31 0 MO 142 S0235. Route: Job No.: 983007 R/W· 3 0 Length: 0.20 MPO: N Construction: 399 92 Local: Fund Cat: Taking Care Of System Fed: 366 State: FFOS: 0 0 Sec Cat: Rehab And Reconst Awd Date: 2015 Anticipated Fed Cat: Bridge Payments: 0 TIP#: Future Cost: Estimate Total: **Butler** Bridge improvements 0.7 Miles West of Route BB (Drainage Ditch), Project involves County: 2 18 32 0 Engineering: Route: MO 158 bridge T0168. **9S3008** R/W: 0 3 Job No.: Length: 0.20 MPO: N Construction: 373 Fund Cat: Taking Care Of System 341 State: 87 Local: FFOS: 0 0 0 Sec Cat: Rehab And Reconst Awd Date: 2015 Anticipated Fed Cat: Bridge 0 Payments: TIP#: Future Cost: Estimate Total

 $^{{}^*\} Subject\ to\ the\ approval\ of\ the\ Transportation\ Improvement\ Plan\ by\ the\ governing\ Metropolitan\ Planning\ Organization.$



P.O. Box 270 Jefferson City, MO 65102

Construction contingency applied to construction cost in the year the project is awarded. Three percent project growth factor compounded annually is applied to right-of-way and construction costs in program years 2, 3, 4, and 5. STATE FISCAL YEAR PROJECT BUDGETING No inflation is applied to the Funding From Other Sources (FFOS) or Payments. 7/2012- 7/2013- 7/2014- 7/2015- 7/2016-Engineering includes PE costs, CE costs and R/W incidentals. 6/2013 6/2015 6/2016 6/2017 Prior Prog. 6/2014 County: **Butler** Intersection improvements at Oak Grove Road and Bus. Rte. 67 in Poplar Bluff. Cost 50 66 0 0 Engineering: Route: BU 60 Participation project with City of Poplar Bluff. Job No.: 0P2274 R/W: Length: 0.20 MPO: N Construction: 800 0 0 AC-State: 13 Local: 800 Fund Cat: Major Projects & Emerging Needs 53 State: FFOS: 800 0 0 0 Fall 12 Anticipated Fed Cat: S.T.P. **System Expansion** Awd Date: Payments: 0 TIP #: Estimate Total 916 Future Cost: **Butler** Construction of bridge at intersection of Rte. 67 and Oak Grove Road in Poplar Bluff. County: 13 Engineering: 197 0 0 0 **US 67** Economic Development project with City of Poplar Bluff. Route: 0P2273B R/W: Job No.: 0.50 MPO: N Length: Construction: 1,192 0 Fund Cat: Major Projects & Emerging Needs Fed: State: 0 Local: 1,389 FFOS: 1,411 **Spring 13** Anticipated Fed Cat: Sec Cat: System Expansion Awd Date: Safety Payments: 0 TIP#: Future Cost: Estimate Total 1,402 County: Butler Pavement improvements from 0.5 miles S of US Rte 60 East to 6.5 miles N of US Rte 60 222 25 25 0 Engineering: **US 67** Route: 9P3003 Job No.: R/W: 0 0 0.82 MPO: N Length: 3,277 0 0 Construction: Fund Cat: Taking Care Of System AC-State: 2,840 State: 709 Local: 0 0 FFOS: 0 Sec Cat: Thin Lift Overlay Awd Date: 2015 Anticipated Fed Cat: N.H.S. Payments: TIP#: Future Cost: 3.549 Estimate Total Butler Intersection improvements 1.5 miles west of Poplar Bluff at County Road 441 (Township County: Engineering: 213 1 51 52 0 RT PP Route: Line Road). Job No.: 080919 R/W· 405 Length: 0.10 MPO: N Construction: 0 795 Fund Cat: Taking Care Of System AC-State: 1,044 State: **260** Local: FFOS: 0 0 Sec Cat: Rehab And Reconst Awd Date: 2015 Anticipated Fed Cat: S.T.P. Payments: 0 TIP#: 1,517 Future Cost: Estimate Total: County: **Butler** Bridge improvements over Pike Creek. Project involves bridge A4604. 132 1 114 0 0 Engineering: Route: RT PP 0S2294 R/W: 0 Job No.: 0.02 Length: MPO: N Construction: 1.697 Fund Cat: Taking Care Of System AC-State: 1.450 State: **362** Local: FFOS: 0 0 0 Fall 13 Anticipated Fed Cat: S.T.P. Sec Cat: Rehab And Reconst Awd Date: 0 Payments: TIP#: Future Cost: Estimate Total 1.944

Jun-25-2012 Section 4 - 3 District Southeast Dollars in Thousands

 $^{{}^*\} Subject\ to\ the\ approval\ of\ the\ Transportation\ Improvement\ Plan\ by\ the\ governing\ Metropolitan\ Planning\ Organization.$



P.O. Box 270 Jefferson City, MO 65102

Construction contingency applied to construction cost in the year the project is awarded. Three percent project growth factor compounded annually is applied to right-of-way and construction costs in program years 2, 3, 4, and 5. STATE FISCAL YEAR PROJECT BUDGETING No inflation is applied to the Funding From Other Sources (FFOS) or Payments. 7/2012- 7/2013- 7/2014- 7/2015- 7/2016-Engineering includes PE costs, CE costs and R/W incidentals. 6/2013 Prior Prog. 6/2014 6/2015 6/2016 6/2017 County: Cape Girardeau Pavement improvements from Rte. 61 to Rte. J. 63 218 0 Engineering: Route: MO 177 Job No.: 0S2303 R/W: Length: 7.40 MPO: N Construction: 3,251 0 Fund Cat: Taking Care Of System AC-State: **2.777** State: 693 Local: FFOS: 0 0 0 Thin Lift Overlay S.T.P. Awd Date: **2014** Anticipated Fed Cat: Payments: 0 TIP #: Estimate Total 3,533 Future Cost: Cape Girardeau Payment to Cape Girardeau for the construction of outer road system from East Main County: Engineering: 140 84 0 0 0 IS 55 Street interchange to County Road 618, 2.4 miles north of the Rtes. 61 & 34 interchange. Route: 0I0767A R/W: Job No.: The project is let by Cape Girardeau. MPO: N Length: 2.40 Construction: 1,200 0 Fund Cat: Major Projects & Emerging Needs AC-State: 1,027 State: 257 Local: FFOS: **System Expansion** Awd Date: Let by Others S.T.P. Sec Cat: Anticipated Fed Cat: Payments: 0 TIP#: Future Cost: Estimate Total 1,424 County: Cape Girardeau Pavement improvements from Rte. 177 to I-55. 14 48 0 0 Engineering: US 61 Route: Job No.: 0P2304 R/W: 0 0.99 MPO: N Length: 701 0 Construction: Fund Cat: Taking Care Of System AC-State: 601 State: **149** Local: 0 0 FFOS: 0 Sec Cat: Thin Lift Overlay Awd Date: 2014 Anticipated Fed Cat: S.T.P. Payments: 0 TIP#: Future Cost: Estimate Total: Cape Girardeau Geometric improvements and new signalized intersection from 0.6 mile south of Rte. D to County: **78** 0 Engineering: 23 61 0 US 61 0.1 mile north of Rte. 34/61/25 intersection. City of Jackson is providing \$715,000. Route: Job No.: 0S2279 R/W· 559 Length: 0.30 MPO: N Construction: 923 128 Local: 715 Fund Cat: Major Projects & Emerging Needs AC-State: 723 State: FFOS: 280 435 0 0 Sec Cat: **System Expansion** Awd Date: 2014 Anticipated Fed Cat: S.T.P. Payments: 0 0 TIP#: Future Cost: Estimate Total: 1.644 Cape Girardeau Bridge improvements over Hughes Creek. Project involves bridge G0028. County: 37 37 97 0 Engineering: Route: US 61 **9S3005** 0 R/W: 0 0 Job No.: Length: 0.10 MPO: N Construction: 935 Fund Cat: Taking Care Of System 886 State: **220** Local: FFOS: 0 0 0 Rehab And Reconst 2015 Anticipated Fed Cat: Sec Cat: Awd Date: Bridge 0 Payments: TIP#: Future Cost: Estimate Total 1,106

Jun-25-2012 Section 4 - 4 District Southeast Dollars in Thousands

 $^{{}^*\} Subject\ to\ the\ approval\ of\ the\ Transportation\ Improvement\ Plan\ by\ the\ governing\ Metropolitan\ Planning\ Organization.$



P.O. Box 270 Jefferson City, MO 65102

Construction contingency applied to construction cost in the year the project is awarded. Three percent project growth factor compounded annually is applied to right-of-way and construction costs in program years 2, 3, 4, and 5. STATE FISCAL YEAR PROJECT BUDGETING No inflation is applied to the Funding From Other Sources (FFOS) or Payments. 7/2012- 7/2013- 7/2014- 7/2015- 7/2016-Engineering includes PE costs, CE costs and R/W incidentals. **Prior Prog** 6/2013 6/2014 6/2015 6/2016 6/2017 County: Cape Girardeau Improve bicycle-pedestrian facilities on Shawnee Parkway from the Bill Emerson 123 109 0 Engineering: Route: **MO 74** Memorial Bridge to west of Cape Girardeau, and on Rte. K from Silver Springs Rd. to Job No.: 0P2277 Kingshighway. \$1,229,000 Statewide Enhancement Funds. R/W: Length: 4.14 MPO: N Construction: 1,536 0 0 Fund Cat: Major Projects & Emerging Needs Fed: 1.316 State: 329 Local: FFOS: 1,229 0 0 0 S.T.P. **Enhancements** Awd Date: Summer 12 Anticipated Fed Cat: Payments: 0 TIP #: Future Cost: 1,768 Estimate Total: Cape Girardeau Bridge improvement over Dillard Creek. Project involves bridge N0689. County: 17 17 44 0 Engineering: RT OO Route: **9S3006** R/W: Job No.: 0 0 0 0.10 MPO: N Length: Construction: 0 414 0 Fund Cat: Taking Care Of System 395 State: 97 Local: FFOS: Awd Date: 2015 Anticipated Fed Cat: Sec Cat: Rehab And Reconst Bridge Payments: 0 TIP#: Future Cost: Estimate Total County: Cape Girardeau Bridge improvements over Big Indian Creek. Project involves bridge S0943. 27 0 0 29 0 Engineering: RT V Route: Job No.: 0S2228 R/W: 0.20 MPO: N Length: 408 0 0 Construction: Fund Cat: Taking Care Of System Fed: 349 State: 88 Local: 0 0 0 FFOS: 0 Sec Cat: Rehab And Reconst Awd Date: Winter 13 Anticipated Fed Cat: **Bridge** Payments: 0 TIP#: Estimate Total 464 Future Cost: Cape Girardeau Improve intersection at Lexington Drive in Cape Girardeau. \$783,000 from Cape County: 168 0 Engineering: 100 0 0 RT W Girardeau. Route: Job No.: 0S2234 R/W· 128 Length: 0.14 MPO: N Construction: 1,430 Fund Cat: Major Projects & Emerging Needs AC-State: 791 State: 20 Local: 719 FFOS: 64 0 0 0 719 Sec Cat: **System Expansion** Awd Date: Winter 13 Anticipated Fed Cat: S.T.P. Payments: 0 0 TIP#: 1.826 Future Cost: Estimate Total: Cape Girardeau Pavement improvements from Rte. 177 to LaSalle Avenue. County: 1 22 0 0 Engineering: Route: RT W 0S2302 R/W: 0 Job No.: Length: 5.43 MPO: N Construction: 312 Fund Cat: Taking Care Of System AC-State: 269 State: 66 Local: FFOS: 0 0 0 Sec Cat: Thin Lift Overlay 2014 Anticipated Fed Cat: S.T.P. Awd Date: 0 Payments: TIP#: Future Cost: Estimate Total 341

Jun-25-2012 Section 4 - 5 District Southeast Dollars in Thousands

^{*} Subject to the approval of the Transportation Improvement Plan by the governing Metropolitan Planning Organization.



P.O. Box 270 Jefferson City, MO 65102

Construction contingency applied to construction cost in the year the project is awarded. Three percent project growth factor compounded annually is applied to right-of-way and construction costs in program years 2, 3, 4, and 5. STATE FISCAL YEAR PROJECT BUDGETING No inflation is applied to the Funding From Other Sources (FFOS) or Payments. 7/2012- 7/2013- 7/2014- 7/2015- 7/2016-Engineering includes PE costs, CE costs and R/W incidentals. 6/2013 6/2015 6/2016 6/2017 Prior Prog. 6/2014 County: Cape Girardeau Bridge improvements over I-55. Project involves bridge A0687. 63 52 0 Engineering: Route: RT Y Job No.: 0S2221 R/W: Length: 0.20 MPO: N Construction: 769 0 Fund Cat: Taking Care Of System Fed: 658 State: 164 Local: FFOS: 0 0 0 Fall 13 Anticipated Fed Cat: Rehab And Reconst Awd Date: Bridge Payments: 0 TIP #: Future Cost: Estimate Total Payment to Ava for pedestrian improvements on Bus. 5/MO 14 in Ava. \$300,000 District **Douglas** County: Engineering: 0 0 0 MO 14 Enhancement funds. To be let by the City of Ava. Route: **8S2437** R/W: Job No.: 0.57 MPO: N Length: Construction: 338 0 Fund Cat: Major Projects & Emerging Needs State: 68 Local: FFOS: 300 Awd Date: Let by Others Anticipated Fed Cat: S.T.P. Sec Cat: Enhancements Payments: 0 0 TIP#: Future Cost: Estimate Total 338 County: **Douglas** Pavement improvements west of Rte. 5 in Ava. 2 0 2 0 Engineering: MO 14 Route: Job No.: 8S2460 R/W: 0 0.32 MPO: N Length: 22 0 Construction: Fund Cat: Taking Care Of System AC-State: 22 State: 4 Local: 0 0 0 FFOS: Sec Cat: Thin Lift Overlay Awd Date: 2014 Anticipated Fed Cat: S.T.P. Payments: 0 TIP#: Future Cost: Estimate Total Douglas Pavement, drainage and pedestrian improvements from 12th Avenue to Washington County: 80 2 0 Engineering: 101 0 MO 14 Route: Avenue in Ava. Job No.: 8S2464 R/W· Length: 0.62 MPO: N Construction: 1,494 Fund Cat: Taking Care Of System AC-State: 1,278 State: 319 Local: FFOS: 0 0 0 Sec Cat: Rehab And Reconst Awd Date: 2014 Anticipated Fed Cat: S.T.P. Payments: 0 TIP#: 1.677 Future Cost: Estimate Total: County: **Douglas** Pavement improvements from south of Rte. A in Douglas County to Rte. 160 in 26 124 0 0 Engineering: **MO 5** Route: Gainesville. 8P2454 0 R/W: 0 Job No.: 25.23 Length: MPO: N Construction: 2,527 Fund Cat: Taking Care Of System AC-State: 2,142 State: 535 Local: FFOS: 0 0 0 Sec Cat: Thin Lift Overlay Awd Date: **2014** Anticipated Fed Cat: S.T.P. 0 Payments: TIP#: Future Cost: Estimate Total 2.67

 $^{{}^*\} Subject\ to\ the\ approval\ of\ the\ Transportation\ Improvement\ Plan\ by\ the\ governing\ Metropolitan\ Planning\ Organization.$



P.O. Box 270 Jefferson City, MO 65102

Construction contingency applied to construction cost in the year the project is awarded. Three percent project growth factor compounded annually is applied to right-of-way and construction costs in program years 2, 3, 4, and 5. STATE FISCAL YEAR PROJECT BUDGETING No inflation is applied to the Funding From Other Sources (FFOS) or Payments. 7/2012- 7/2013- 7/2014- 7/2015- 7/2016-Engineering includes PE costs, CE costs and R/W incidentals. Prior Prog. 6/2013 6/2014 6/2015 6/2016 6/2017 County: Dunklin Pavement improvements from Rte. 412 to Rte. N. 10 51 0 Engineering: Route: MO 164 Job No.: 0S2266 R/W: Length: 14.22 MPO: N Construction: 750 0 0 Fund Cat: Taking Care Of System AC-State: 641 State: 160 Local: FFOS: 0 0 0 S.T.P. Low Type Resurfacing Awd Date: Winter 13 Anticipated Fed Cat: Payments: 0 Estimate Total: 811 TIP #: Future Cost: Dunklin Pavement improvements from Rte. A to Rte. AC. County: 25 73 0 0 Engineering: **US 412** Route: 0P2267 R/W: 0 Job No.: 19.88 Length: MPO: N Construction: 1.073 0 Fund Cat: Taking Care Of System 918 State: 229 Local: FFOS: 0 Awd Date: 2014 Anticipated Fed Cat: N.H.S. Sec Cat: Preventive Maint Payments: 0 TIP#: Future Cost: Estimate Total 1,172 County: Dunklin Bridge improvements over Buffalo Ditch. Project involves bridge F0633. 50 0 0 35 0 Engineering: RT Y Route: Job No.: 0S2216 R/W: 2 0.20 MPO: N Length: 497 0 0 Construction: Fund Cat: Taking Care Of System Fed: 428 State: **106** Local: 0 0 0 FFOS: 0 Sec Cat: Rehab And Reconst Awd Date: Fall 12 Anticipated Fed Cat: **Bridge** Payments: 0 TIP#: Future Cost: Estimate Total Howell Pavement improvements on westbound lanes from the Rte. 60/Bus. 60 ramp to the Texas County: 120 0 Engineering: 168 0 0 **US 60** Route: County line. Job No.: 9P2192 R/W· Length: 8.92 MPO: N Construction: 2,727 Fund Cat: Taking Care Of System AC-State: 2,317 State: 578 Local: FFOS: 0 0 Sec Cat: Rehab And Reconst Awd Date: Winter 13 Anticipated Fed Cat: Payments: 0 TIP#: Future Cost: Estimate Total: 3.015 Howell Pavement improvements from Rte. 14 to Rte. 160 South. County: 10 38 0 0 0 Engineering: Route: **US 63** 9P2205C R/W: 0 Job No.: 6.22 Length: MPO: N Construction: 625 Fund Cat: Taking Care Of System AC-State: 531 State: 132 Local: FFOS: 0 0 0 0 Thin Lift Overlay Sec Cat: Awd Date: Winter 13 Anticipated Fed Cat: N.H.S. 0 Payments: TIP#: Future Cost: Estimate Total 673

 $^{{}^*\} Subject\ to\ the\ approval\ of\ the\ Transportation\ Improvement\ Plan\ by\ the\ governing\ Metropolitan\ Planning\ Organization.$



P.O. Box 270 Jefferson City, MO 65102

Construction contingency applied to construction cost in the year the project is awarded. Three percent project growth factor compounded annually is applied to right-of-way and construction costs in program years 2, 3, 4, and 5. STATE FISCAL YEAR PROJECT BUDGETING No inflation is applied to the Funding From Other Sources (FFOS) or Payments. 7/2012- 7/2013- 7/2014- 7/2015- 7/2016-Engineering includes PE costs, CE costs and R/W incidentals. Prior Prog. 6/2013 6/2014 6/2015 6/2016 6/2017 County: Howell Pavement improvements on southbound lanes from the Rte. 60/63 interchange to County 21 65 0 Engineering: Route: **US 63** Road 4490. Job No.: 9P2206 R/W: Length: 6.37 MPO: N Construction: 929 0 0 Fund Cat: Taking Care Of System AC-State: 795 State: 199 Local: FFOS: 0 0 0 Thin Lift Overlay N.H.S. Awd Date: Winter 13 Anticipated Fed Cat: Payments: 0 TIP #: 1.015 Future Cost: Estimate Total Madison Bridge improvements, grading and paving 7.5 miles west of Rte. 67. Project involves County: 242 177 0 0 0 Engineering: RT E bridge T0071. Route: 0S2165 R/W: Job No.: 0.50 MPO: N Length: Construction: 1,589 0 Fund Cat: Taking Care Of System Fed: 1,413 State: 353 Local: FFOS: Awd Date: Summer 12 Anticipated Fed Cat: Sec Cat: Rehab And Reconst **Bridge** Payments: O TIP#: Future Cost: Estimate Total 2.014 County: Mississippi Pavement improvements from 4 miles S of Route 105 to 2.5 miles N of Route 105. 101 20 1 0 Engineering: IS 57 Route: Job No.: 913005 R/W: 0 0 3.21 MPO: N Length: 1,552 0 0 Construction: State: Fund Cat: Taking Care Of System AC-State: 1,340 334 Local: 0 FFOS: 0 0 Sec Cat: Thin Lift Overlay Awd Date: 2015 Anticipated Fed Cat: N.H.S. Payments: TIP#: 1.674 Future Cost: Estimate Total Mississippi Bridge improvements 0.3 Miles West of Route 105 (Lateral Ditch #4). Project involves County: Engineering: 10 30 36 0 RT C bridge X0057. Route: Job No.: 983004 R/W· 3 0 Length: 0.20 MPO: N Construction: 541 Fund Cat: Taking Care Of System Fed: 496 State: 124 Local: FFOS: 0 0 Sec Cat: Rehab And Reconst Awd Date: 2015 Anticipated Fed Cat: **Bridge** Payments: 0 TIP#: Estimate Total: 620 Future Cost: **New Madrid** Pavement improvements from Sikeston to New Madrid. County: 10 177 0 0 0 Engineering: Route: US 61 0S2287 R/W: Job No.: 20.99 Length: MPO: N Construction: 2,641 Fund Cat: Taking Care Of System AC-State: **2.255** State: 563 Local: FFOS: 0 0 0 Sec Cat: Low Type Resurfacing Awd Date: Winter 13 Anticipated Fed Cat: S.T.P. 0 Payments: TIP#: Future Cost: Estimate Total 2.828

Jun-25-2012 Section 4 - 8 District Southeast Dollars in Thousands

 $^{{}^*\} Subject\ to\ the\ approval\ of\ the\ Transportation\ Improvement\ Plan\ by\ the\ governing\ Metropolitan\ Planning\ Organization.$



P.O. Box 270 Jefferson City, MO 65102

Construction contingency applied to construction cost in the year the project is awarded. Three percent project growth factor compounded annually is applied to right-of-way and construction costs in program years 2, 3, 4, and 5. STATE FISCAL YEAR PROJECT BUDGETING No inflation is applied to the Funding From Other Sources (FFOS) or Payments. 7/2012- 7/2013- 7/2014- 7/2015- 7/2016-Engineering includes PE costs, CE costs and R/W incidentals. Prior Prog. 6/2013 6/2014 6/2015 6/2016 6/2017 County: New Madrid Bridge improvements over Otter Slough Ditch. Project involves bridge L0618. 60 42 0 Engineering: Route: RT H Job No.: 0S2218 R/W: 3 Length: 0.02 MPO: N Construction: 566 0 0 AC-State: Fund Cat: Taking Care Of System 489 State: 122 Local: FFOS: 0 0 0 0 Rehab And Reconst Awd Date: Fall 12 Anticipated Fed Cat: Bridge Payments: 0 Estimate Total 671 TIP #: Future Cost: Ozark Pavement improvements from Rte. 5 to Rte. 160 near Theodosia. County: 88 0 0 0 Engineering: MO 95 Route: 8L1300K R/W: Job No.: 20.58 Length: MPO: N Construction: 1,260 0 Fund Cat: Taking Care Of System AC-State: 1,079 State: 269 Local: FFOS: 0 Sec Cat: Thin Lift Overlay Awd Date: Winter 13 Anticipated Fed Cat: S.T.P. Payments: 0 TIP#: Future Cost: Estimate Total 1.352 County: Ozark Bridge improvement over Pond Fork south of Rte. D. Project involves bridge S0476. 15 0 113 77 0 Engineering: MO 95 Route: Job No.: 8S2171 R/W: 0 0.20 MPO: N Length: 976 0 Construction: Fund Cat: Taking Care Of System Fed: 933 State: 233 Local: 0 0 FFOS: 0 Sec Cat: Rehab And Reconst Awd Date: 2014 Anticipated Fed Cat: **Bridge** Payments: TIP#: Estimate Total 1,181 Future Cost: Pemiscot County: Pavement improvement from Hayti to Matthews. Engineering: 20 50 532 0 IS 55 Route: Job No.: 913003 R/W· 0 Length: 27.25 MPO: N Construction: 7,757 836 Local: Fund Cat: Statewide Interstate And Major Bridge AC-State: 7.523 State: FFOS: 0 0 2015 Anticipated Fed Cat: I/M Federal Oversight Sec Cat: **Preventive Maint** Awd Date: Payments: 0 TIP#: Future Cost: Estimate Total: Pavement improvements from I-55 North bound lane On/Off ramps east to Route U in Pemiscot County: 5 115 120 251 Engineering: Route: MO 84 Caruthersville. **9S3009** R/W: 0 0 Job No.: Length: 1.98 MPO: N Construction: 3,912 Fund Cat: Taking Care Of System AC-State: 3,523 State: 880 Local: FFOS: 0 0 0 Thin Lift Overlay Sec Cat: Awd Date: **2016** Anticipated Fed Cat: S.T.P. 0 Payments: TIP#: Future Cost: Estimate Total 4,403

^{*} Subject to the approval of the Transportation Improvement Plan by the governing Metropolitan Planning Organization.



RT Y

0.20

0S2227

Fund Cat: Taking Care Of System

Revnolds

MO 21

9P0582

Fund Cat: Taking Care Of System

Rehab And Reconst

19.53

Rehab And Reconst

MPO: N

MPO: N

Program Funds.

Awd Date:

Route: Job No.:

Length:

Sec Cat:

TIP#:

County:

Job No.:

Length:

Sec Cat:

TIP#:

Route:

2013-2017 Highway and Bridge Construction Schedule

P.O. Box 270 Jefferson City, MO 65102

Three percent project growth factor compounded annually is applied to right-of-way and construction costs in program years 2, 3, 4, and 5. STATE FISCAL YEAR PROJECT BUDGETING No inflation is applied to the Funding From Other Sources (FFOS) or Payments. 7/2012- 7/2013- 7/2014- 7/2015- 7/2016-Engineering includes PE costs, CE costs and R/W incidentals. 6/2013 Prior Prog. 6/2014 6/2015 6/2016 6/2017 County: Pemiscot Pavement improvements from Rte. NN to Rte. Z. 10 31 0 Engineering: Route: RT J Job No.: 0S2263 R/W: Length: 8.27 MPO: N Construction: 447 0 0 Fund Cat: Taking Care Of System AC-State: 383 State: 95 Local: FFOS: 0 0 0 S.T.P. Low Type Resurfacing Awd Date: Winter 13 Anticipated Fed Cat: Payments: 488 TIP #: Future Cost: Estimate Total Perry Pavement improvements from McBride to Perryville. \$352,000.00 funded by Open County: 20 10 114 0 0 Engineering: MO 51 Container Program Funds. Route: 0P2293 R/W: Job No.: 0 0 6.34 MPO: N Length: Construction: 1,717 Fund Cat: Taking Care Of System Fed: **1,657** State: 184 Local: FFOS: 352 Awd Date: Sec Cat: Rehab And Reconst **2014** Anticipated Fed Cat: Safety Payments: 0 TIP#: Future Cost: Estimate Total 1.861 County: Perry Bridge improvements over Lauren Creek. Project involves bridge S0732. 30 0 0 26 0 Engineering: RT H Route: Job No.: 0S2271 R/W: 2 0.10 MPO: N Length: 370 0 0 Construction: Fund Cat: Taking Care Of System AC-State: 319 State: 79 Local: 0 0 0 FFOS: 0 Sec Cat: Rehab And Reconst Awd Date: Winter 13 Anticipated Fed Cat: **Bridge** Payments: 0 428 TIP#: Future Cost: Estimate Total Perry Bridge improvements over Brazeau Creek. Project involves bridge N0740. County: 27 0 Engineering: 24 0 0

R/W·

FFOS:

R/W:

FFOS:

Payments:

Payments:

Engineering:

Construction:

329

1

149

0

0

0

0

194

2,890

1,600

0

0

0

0

0

Construction:

Future Cost:

2014 Anticipated Fed Cat:

Awd Date: Winter 13 Anticipated Fed Cat:

Future Cost:

Jun-25-2012 Section 4 - 10 District Southeast Dollars in Thousands

Estimate Total

AC-State:

Pavement improvements from Rte. 106 to Rte. 34. 1.6 million from Open Container

282

Fed: **2,777**

Safety

State:

State:

Estimate Total:

308

Local:

S.T.P.

71 Local:

380

3,23

^{*} Subject to the approval of the Transportation Improvement Plan by the governing Metropolitan Planning Organization.



P.O. Box 270 Jefferson City, MO 65102

Construction contingency applied to construction cost in the year the project is awarded. Three percent project growth factor compounded annually is applied to right-of-way and construction costs in program years 2, 3, 4, and 5. STATE FISCAL YEAR PROJECT BUDGETING No inflation is applied to the Funding From Other Sources (FFOS) or Payments. 7/2012- 7/2013- 7/2014- 7/2015- 7/2016-Engineering includes PE costs, CE costs and R/W incidentals. **Prior Prog** 6/2013 6/2014 6/2015 6/2016 6/2017 County: Ripley Pavement improvements from Rte. 21 South to Rte. JJ. 130 253 0 Engineering: Route: US 160 Job No.: 9P2186 R/W: Length: 10.85 MPO: N Construction: 3,669 0 0 Fund Cat: Taking Care Of System AC-State: 3.138 State: 784 Local: FFOS: 0 0 0 Thin Lift Overlay Awd Date: Winter 13 Anticipated Fed Cat: S.T.P. Payments: TIP #: 4,052 Future Cost: Estimate Total Ripley Roadway improvements from Rte. JJ in Ripley County to Rte. 67 in Butler County. County: 64 501 281 0 0 Engineering: **US 160** Route: 9P2222 R/W: 2,500 Job No.: 19.89 MPO: N Length: Construction: 7,754 Fund Cat: Taking Care Of System AC-State: 8,829 State: 2,207 Local: FFOS: 0 Sec Cat: Thin Lift Overlay Awd Date: S.T.P. **2014** Anticipated Fed Cat: Payments: 0 TIP#: Future Cost: Estimate Total 11,100 County: Scott Pavement improvements from Rte. 77 to I-57. 226 0 794 0 0 Engineering: IS 55 Route: 012179 Job No.: R/W: 11.58 MPO: N Length: 11,558 0 Construction: AC-State: 11,117 State: 1,235 Local: Fund Cat: Statewide Interstate And Major Bridge 0 0 0 FFOS: Sec Cat: Rehab And Reconst Awd Date: Winter 13 Anticipated Fed Cat: I/M Federal Oversight Payments: 0 12,578 TIP #: Future Cost: Estimate Total: Scott County: Job Order Contracting for pavement repair (concrete only) from Rte. 60 in Scott County 0 Engineering: 11 0 0 IS 55 to the Arkansas State line and all of I-155. Route: Job No.: 2I2165U R/W· Length: 66.27 MPO: N Construction: 125 Fund Cat: Statewide Interstate And Major Bridge Fed: State: 136 Local: FFOS: 0 0 0 Sec Cat: **Preventive Maint** Awd Date: **Spring 13** Anticipated Fed Cat: State Payments: 0 TIP#: Future Cost: Estimate Total: Scott Job Order Contracting for payement repair (asphalt only) from Rte. 60 in Scott County to County: 11 0 0 0 Engineering: the Arkansas state line and all of I-155. Route: IS 55 2I2165V 0 R/W: Job No.: MPO: N Length: 66.27 Construction: 125 Fund Cat: Statewide Interstate And Major Bridge State: **136** Local: FFOS: 0 0 0 0 Sec Cat: Preventive Maint Awd Date: **Spring 13** Anticipated Fed Cat: State 0 Payments: TIP#: Future Cost: Estimate Total 136

Jun-25-2012 Section 4 - 11 District Southeast Dollars in Thousands

^{*} Subject to the approval of the Transportation Improvement Plan by the governing Metropolitan Planning Organization.



TIP#:

2013-2017 Highway and Bridge Construction Schedule

P.O. Box 270 Jefferson City, MO 65102

Construction contingency applied to construction cost in the year the project is awarded. Three percent project growth factor compounded annually is applied to right-of-way and construction costs in program years 2, 3, 4, and 5. STATE FISCAL YEAR PROJECT BUDGETING No inflation is applied to the Funding From Other Sources (FFOS) or Payments. 7/2012- 7/2013- 7/2014- 7/2015- 7/2016-Engineering includes PE costs, CE costs and R/W incidentals. 6/2013 Prior Prog. 6/2014 6/2015 6/2016 6/2017 County: Scott Pavement improvement from Scott City to Fruitland. 10 40 356 Engineering: Route: IS 55 Job No.: 913004 R/W: Length: 15.31 MPO: N Construction: 0 5,035 0 Fund Cat: Statewide Interstate And Major Bridge AC-State: 4,896 State: 545 Local: FFOS: 0 0 0 Federal Oversight Preventive Maint Awd Date: **2015** Anticipated Fed Cat: Payments: TIP #: 5,441 Future Cost: Estimate Total Install guard cable in I-55 median from I-57 to Arkansas state line. Funded by Open County: Scott 10 599 0 0 0 Engineering: IS 55 Route: Container Program funds. 9P2263 R/W: Job No.: 48.59 MPO: N Length: Construction: 8,838 0 Fed: **8.493** State: Fund Cat: Safety **944** Local: FFOS: 8,838 Awd Date: Summer 12 Anticipated Fed Cat: Safety Federal Oversight Sec Cat: Safety Payments: 0 TIP#: Future Cost: Estimate Total 9.447 County: Scott Pavement improvements from Rte. 77 to Sikeston. 2009 Delta Regional Authority funds. 10 0 0 92 0 Engineering: **US 61** Route: Job No.: 0S2286 R/W: 11.07 MPO: N Length: 1,368 0 Construction: Fund Cat: Taking Care Of System AC-State: 1.168 State: **292** Local: 0 0 0 FFOS: 608 Sec Cat: Low Type Resurfacing Awd Date: Winter 13 Anticipated Fed Cat: S.T.P. Payments: 0 1,470 TIP#: Future Cost: Estimate Total Scott Bridge improvements over I-55. Project involves bridge R0139. County: 57 0 Engineering: 50 0 0 RT E Route: Job No.: 0S2226 R/W· Length: 0.20 MPO: N Construction: 719 Fund Cat: Taking Care Of System Fed: **615** State: 154 Local: FFOS: 0 0 0 Sec Cat: Rehab And Reconst Awd Date: Winter 13 Anticipated Fed Cat: **Bridge** Payments: 0 TIP#: 826 Future Cost: Estimate Total: Scott Bridge improvements over Lateral St. Johns Ditch. Project involves bridge T0760. County: 29 23 0 0 0 Engineering: Route: RT H 0S2232 R/W: 2 Job No.: 0.20 Length: MPO: N Construction: 320 Fund Cat: Taking Care Of System 277 State: 68 Local: FFOS: 0 0 0 0 Sec Cat: Rehab And Reconst Awd Date: Winter 13 Anticipated Fed Cat: **Bridge** 0 Payments:

Future Cost:

Jun-25-2012 Section 4 - 12 **District Southeast Dollars in Thousands**

Estimate Total

374

^{*} Subject to the approval of the Transportation Improvement Plan by the governing Metropolitan Planning Organization.



P.O. Box 270 Jefferson City, MO 65102

Construction contingency applied to construction cost in the year the project is awarded. Three percent project growth factor compounded annually is applied to right-of-way and construction costs in program years 2, 3, 4, and 5. STATE FISCAL YEAR PROJECT BUDGETING No inflation is applied to the Funding From Other Sources (FFOS) or Payments. 7/2012- 7/2013- 7/2014- 7/2015- 7/2016-Engineering includes PE costs, CE costs and R/W incidentals. 6/2013 Prior Prog. 6/2014 6/2015 6/2016 6/2017 County: St. Francois Curb and sidewalk improvements from 0.4 mile west of Rte. N to 0.3 mile east of Rte. N. Engineering: 18 15 0 Route: MO 32 \$202,000 District Enhancement Funds. Job No.: 0P2280 R/W: Length: 0.69 MPO: N Construction: 202 0 0 Fund Cat: Taking Care Of System 174 State: 43 Local: FFOS: 162 0 0 0 Winter 13 Anticipated Fed Cat: S.T.P. **Systems Operations** Awd Date: Payments: 0 Future Cost: Estimate Total 235 TIP #: St. Francois Pavement improvements from Farmington to Jefferson County. County: 132 454 0 0 Engineering: **US 67** Route: 0P2298 R/W: 0 Job No.: 19.82 MPO: N Length: Construction: 6.890 Fund Cat: Taking Care Of System AC-State: 5,876 State: 1,469 Local: FFOS: 0 Rehab And Reconst Awd Date: 2014 Anticipated Fed Cat: N.H.S. Sec Cat: Payments: 0 TIP#: Future Cost: Estimate Total 7,477 County: St. Francois Pavement improvements from Rte. H to end of state maintenance. 10 0 0 19 0 Engineering: RT AA Route: 0S2264 Job No.: R/W: 5.15 MPO: N Length: 273 0 Construction: **292** Local: Fund Cat: Taking Care Of System Fed: State: 0 0 0 FFOS: 0 Sec Cat: Low Type Resurfacing Awd Date: Winter 13 Anticipated Fed Cat: State Payments: 0 302 TIP#: Future Cost: Estimate Total: St. François Bridge improvements over Terre Bleue Creek. Project involves bridge T0251. County: 39 0 Engineering: 35 0 0 RT D Route: Job No.: 0S2223 R/W· 2 Length: 0.20 MPO: N Construction: 501 Fund Cat: Taking Care Of System Fed: 431 State: **107** Local: FFOS: 0 0 Sec Cat: Rehab And Reconst Awd Date: Winter 13 Anticipated Fed Cat: **Bridge** Payments: 0 TIP#: Future Cost: Estimate Total: St. Francois Pavement improvements from Rte. W to Rte. DD. County: 10 1 47 0 0 Engineering: Route: RT H 0S2283 R/W: 0 Job No.: 7.84 Length: MPO: N Construction: 717 AC-State: Fund Cat: Taking Care Of System 613 State: 152 Local: FFOS: 0 0 0 S.T.P. Sec Cat: Low Type Resurfacing Awd Date: **2014** Anticipated Fed Cat: 0 Payments: TIP#: Future Cost: Estimate Total

Jun-25-2012 Section 4 - 13 District Southeast Dollars in Thousands

^{*} Subject to the approval of the Transportation Improvement Plan by the governing Metropolitan Planning Organization.



P.O. Box 270 Jefferson City, MO 65102

Construction contingency applied to construction cost in the year the project is awarded. Three percent project growth factor compounded annually is applied to right-of-way and construction costs in program years 2, 3, 4, and 5. STATE FISCAL YEAR PROJECT BUDGETING No inflation is applied to the Funding From Other Sources (FFOS) or Payments. 7/2012- 7/2013- 7/2014- 7/2015- 7/2016-Engineering includes PE costs, CE costs and R/W incidentals. Prior Prog. 6/2013 6/2014 6/2015 6/2016 6/2017 County: St. Francois Bridge improvements over Terre Bleue Creek. Project involves bridge A1445. 47 40 0 Engineering: Route: RT K Job No.: 0S2231 R/W: Length: 0.20 MPO: N Construction: 566 0 0 Fund Cat: Taking Care Of System State: 121 Local: FFOS: 0 0 0 0 Rehab And Reconst Awd Date: Winter 13 Anticipated Fed Cat: Bridge Payments: 0 TIP #: Estimate Total 653 Future Cost: St. Francois Pavement improvements from Rte. 32 to Dalton Street. County: 10 4 0 0 Engineering: RT O Route: 0S2290 R/W: Job No.: 0 0.30 Length: MPO: N Construction: 47 0 Fund Cat: Taking Care Of System 42 State: 10 Local: FFOS: 0 Awd Date: **2014** Anticipated Fed Cat: S.T.P. Sec Cat: Low Type Resurfacing Payments: 0 TIP#: Future Cost: Estimate Total County: St. Francois Construct east outer road for Rte. 67 from Parkway Drive to Rte. 8 in Desloge. Payback 385 0 0 282 0 Engineering: **OR 67** from the cost share program to the City of Desloge. The city will let the project. Federal Route: Job No.: **0S0966** Earmark Demo ID#MO197 and MoDOT cost share project. STP-9900 (021). R/W: MPO: N Length: 1.60 4,026 0 Construction: 56 Local: 1,147 Fund Cat: Major Projects & Emerging Needs AC-State: **3,105** State: 0 0 0 FFOS: 4.026 Sec Cat: **Systems Operations** Awd Date: Let by Others Anticipated Fed Cat: Earmark Payments: 0 TIP#: 4.693 Future Cost: St. François Pavement improvements from Rte. 8 to Rte. 8 in the City of Desloge. County: 10 0 Engineering: 1 13 0 RT P Route: Job No.: 0S2299 R/W· 0 Length: 1.47 MPO: N Construction: 188 40 Local: Fund Cat: Taking Care Of System AC-State: 162 State: FFOS: 0 0 Sec Cat: Low Type Resurfacing Awd Date: 2014 Anticipated Fed Cat: S.T.P. Payments: 0 TIP#: 212 Future Cost: Estimate Total: St. Francois Pavement improvements from Westmount Drive to Rte. 32 in Farmington. County: 49 42 0 0 Engineering: RT W Route: 0S2182 R/W: 0 Job No.: Length: 2.31 MPO: N Construction: 630 Fund Cat: Taking Care Of System AC-State: 539 State: 134 Local: FFOS: 0 0 0 **Routine Maintenance** Fall 13 Anticipated Fed Cat: S.T.P. Sec Cat: Awd Date: 0 Payments: TIP#: Future Cost: Estimate Total 722

Jun-25-2012 Section 4 - 14 District Southeast Dollars in Thousands

^{*} Subject to the approval of the Transportation Improvement Plan by the governing Metropolitan Planning Organization.



IS 55

012180

13.96

IS 55 2I2165S

84.16

MPO: N

MPO: N

Awd Date:

Awd Date:

Fund Cat: Statewide Interstate And Major Bridge

Fund Cat: Statewide Interstate And Major Bridge

Rehab And Reconst

Ste. Genevieve

Preventive Maint

Route: Job No.:

Length:

Sec Cat:

TIP#:

County:

Job No.: Length:

Sec Cat:

TIP#:

Route:

2013-2017 Highway and Bridge Construction Schedule

P.O. Box 270 Jefferson City, MO 65102

Three percent project growth factor compounded annually is applied to right-of-way and construction costs in program years 2, 3, 4, and 5. STATE FISCAL YEAR PROJECT BUDGETING No inflation is applied to the Funding From Other Sources (FFOS) or Payments. 7/2012- 7/2013- 7/2014- 7/2015- 7/2016-Engineering includes PE costs, CE costs and R/W incidentals. Prior Prog. 6/2013 6/2014 6/2015 6/2016 6/2017 County: St. Francois Safety improvements on Rte. Y in St. Francois and Ste. Genevieve counties. Funded by 91 0 Engineering: Route: RT Y High Risk Rural Roads Program funds. Job No.: 9P2261 R/W: Length: 18.10 MPO: N Construction: 2,293 0 0 Fund Cat: Safety Fed: **2.146** State: 238 Local: FFOS: 788 0 0 0 Winter 13 Anticipated Fed Cat: Sec Cat: Safety Awd Date: Estimate Total: Payments: 0 TIP #: 2,388 Future Cost: St. Francois Pavement improvements from Rte. 8 to Bus. 32. County: 10 1 14 0 0 Engineering: RTZRoute: 0S2284 R/W: 0 0 Job No.: 1.19 Length: MPO: N Construction: 207 0 Fund Cat: Taking Care Of System 178 State: 44 Local: FFOS: 0 Awd Date: S.T.P. Sec Cat: Low Type Resurfacing **2014** Anticipated Fed Cat: Payments: 0 TIP#: Estimate Total 232 Future Cost: County: Ste. Genevieve Pavement improvements from the City of Farmington to I-55. 68 0 0 236 0 Engineering: MO 32 Route: 0P2288 Job No.: R/W: 21.01 MPO: N Length: 3,523 0 Construction: Fund Cat: Taking Care Of System AC-State: 3.007 State: **752** Local: 0 0 0 FFOS: Sec Cat: Thin Lift Overlay Awd Date: Winter 13 Anticipated Fed Cat: N.H.S. Payments: TIP#: 3.827 Future Cost: Estimate Total Ste. Genevieve County: Pavement improvements from Rte. M to Rte. 51. 82

Engineering:

Construction:

R/W·

FFOS:

R/W:

FFOS:

Payments:

Payments:

Engineering:

Construction:

1

11

0

125

0

654

9,806

0

0

0

0

0

0

0

0

0

0

0

0

0

0

Future Cost:

2014 Anticipated Fed Cat:

Spring 13 Anticipated Fed Cat:

Future Cost:

Jun-25-2012 Section 4 - 15 **District Southeast Dollars in Thousands**

Estimate Total

State:

State

State: 1.046 Local:

136 Local:

10,543

136

I/M Federal Oversight

Estimate Total:

AC-State: **9.415**

Job Order Contracting for pavement improvements (concrete only) from Rte. 32 in Ste.

Genevieve County to Rte. 60 in Scott County, and all of I-57 in Mississippi County.

^{*} Subject to the approval of the Transportation Improvement Plan by the governing Metropolitan Planning Organization.



P.O. Box 270 Jefferson City, MO 65102

Construction contingency applied to construction cost in the year the project is awarded. Three percent project growth factor compounded annually is applied to right-of-way and construction costs in program years 2, 3, 4, and 5. STATE FISCAL YEAR PROJECT BUDGETING No inflation is applied to the Funding From Other Sources (FFOS) or Payments. 7/2012- 7/2013- 7/2014- 7/2015- 7/2016-Engineering includes PE costs, CE costs and R/W incidentals. 6/2013 Prior Prog. 6/2014 6/2015 6/2016 6/2017 County: Ste. Genevieve Job Order Contracting for pavement improvements (asphalt only) from Rte. 32 in Ste. Engineering: 11 0 Route: IS 55 Genevieve County to Rte. 60 in Scott County, and all of I-57 in Mississippi County. Job No.: 2I2165T R/W: Length: 84.16 MPO: N Construction: 125 0 0 Fund Cat: Statewide Interstate And Major Bridge Fed: State: 136 Local: FFOS: 0 0 0 0 **Preventive Maint** Awd Date: **Spring 13** Anticipated Fed Cat: State Payments: 0 TIP #: Estimate Total 136 Future Cost: Ste. Genevieve Pavement improvements from Rte. C to Rte. D. County: 10 40 0 0 0 Engineering: RT EE Route: 0S2265 R/W: Job No.: Length: 11.37 MPO: N Construction: 582 0 0 Fund Cat: Taking Care Of System AC-State: State: 124 Local: FFOS: Awd Date: Winter 13 Anticipated Fed Cat: S.T.P. Sec Cat: Low Type Resurfacing Payments: 0 TIP#: Future Cost: Estimate Total: County: Ste. Genevieve Bridge improvements over Mill Creek. Project involves bridge N0635. 47 42 0 1 0 Engineering: RT P Route: 0S2225 Job No.: R/W: 2 0 0.20 MPO: N Length: 0 616 Construction: Fund Cat: Taking Care Of System Fed: 530 State: 131 Local: 0 0 FFOS: 0 Sec Cat: Rehab And Reconst Awd Date: 2014 Anticipated Fed Cat: **Bridge** Payments: 0 708 TIP#: Future Cost: Estimate Total Stoddard County: Pavement improvements on eastbound lane from Rte. 51 to Rte. F. 17 0 Engineering: 59 0 **US 60** Route: Job No.: 0P2305 R/W· 0 Length: 6.27 MPO: N Construction: 867 Fund Cat: Taking Care Of System AC-State: 742 State: 185 Local: FFOS: 0 0 0 Sec Cat: Thin Lift Overlay Awd Date: 2014 Anticipated Fed Cat: N.H.S. Payments: 0 TIP#: Future Cost: Estimate Total: Texas Pavement improvements from MO 17 to Route H. County: 10 355 0 0 0 Engineering: Route: MO 106 9P2215 R/W: Job No.: Length: 26.94 MPO: N Construction: 5,100 Fund Cat: Taking Care Of System AC-State: 4.364 State: 1.091 Local: FFOS: 0 0 0 0 Sec Cat: Low Type Resurfacing Awd Date: Summer 12 Anticipated Fed Cat: S.T.P. 0 Payments: TIP#: Future Cost: Estimate Total 5,465

Jun-25-2012 Section 4 - 16 District Southeast Dollars in Thousands

 $^{{}^*\} Subject\ to\ the\ approval\ of\ the\ Transportation\ Improvement\ Plan\ by\ the\ governing\ Metropolitan\ Planning\ Organization.$



P.O. Box 270 Jefferson City, MO 65102

Construction contingency applied to construction cost in the year the project is awarded. Three percent project growth factor compounded annually is applied to right-of-way and construction costs in program years 2, 3, 4, and 5. STATE FISCAL YEAR PROJECT BUDGETING No inflation is applied to the Funding From Other Sources (FFOS) or Payments. 7/2012- 7/2013- 7/2014- 7/2015- 7/2016-Engineering includes PE costs, CE costs and R/W incidentals. Prior Prog. 6/2013 6/2014 6/2015 6/2016 6/2017 County: Texas Pavement and safety improvements from Rte. 38 to Airport Road in Houston. 50 92 0 Engineering: Route: MO 17 Job No.: **9S2253** R/W: Length: 6.82 MPO: N Construction: 1,331 0 0 Fund Cat: Taking Care Of System AC-State: 1.139 State: 284 Local: FFOS: 0 0 0 Thin Lift Overlay Awd Date: Winter 13 Anticipated Fed Cat: S.T.P. Payments: 0 Future Cost: 1,473 TIP #: Estimate Total Texas Pavement improvements from the bridge over Brushy Creek to just north of bridge over County: 20 58 0 0 0 Engineering: **US 63** Route: Indian Creek in Houston. 9P2203 R/W: 10 Job No.: MPO: N Length: 1.46 Construction: 837 0 0 Fund Cat: Taking Care Of System AC-State: **725** State: 180 Local: FFOS: N.H.S. Sec Cat: Rehab And Reconst Awd Date: Winter 13 Anticipated Fed Cat: Payments: 0 TIP#: Future Cost: Estimate Total County: Texas Pavement improvements from Indian Creek Trails in Houston to Hogan Drive in Texas 0 0 0 Engineering: **US 63** Route: Job No.: 9P2205E R/W: 1.05 MPO: N Length: 51 0 Construction: Fund Cat: Taking Care Of System AC-State: 46 State: 11 Local: 0 0 0 FFOS: Sec Cat: Thin Lift Overlay Awd Date: Winter 13 Anticipated Fed Cat: N.H.S. Payments: 0 TIP#: Estimate Total: Future Cost: Texas Pavement improvements from Rte. 32 to Rte. E. County: 30 Engineering: 1 202 0 0 **US 63** Route: Job No.: 9P2243 R/W· Length: 10.84 MPO: N Construction: 3.011 Fund Cat: Taking Care Of System AC-State: 2,572 State: 642 Local: FFOS: 0 0 Sec Cat: Thin Lift Overlay Awd Date: 2014 Anticipated Fed Cat: N.H.S. Payments: 0 TIP#: Future Cost: Estimate Total: 3,244 Various Striping in the Southeast District. County: 11 26 0 0 0 Engineering: Route: IS 55 012233 R/W: 0 Job No.: 0.00 Length: MPO: N Construction: 357 Fund Cat: Taking Care Of System AC-State: 307 State: 76 Local: FFOS: 0 0 0 0 Sec Cat: **Routine Maintenance** Awd Date: Winter 13 Anticipated Fed Cat: N.H.S. 0 Payments: TIP#: Future Cost: Estimate Total 394

Jun-25-2012 Section 4 - 17 District Southeast Dollars in Thousands

^{*} Subject to the approval of the Transportation Improvement Plan by the governing Metropolitan Planning Organization.

7/2012- 7/2013- 7/2014- 7/2015- 7/2016-

0

0

2,122

2,000

0

0

0

STATE FISCAL YEAR PROJECT BUDGETING



0P3009

MPO: N

Awd Date:

0.00

Fund Cat: Safety

Sec Cat: Safety

Job No.:

Length:

TIP#:

2013-2017 Highway and Bridge Construction Schedule

P.O. Box 270 Jefferson City, MO 65102

Construction contingency applied to construction cost in the year the project is awarded.

Three percent project growth factor compounded annually is applied to right-of-way and construction costs in program years 2, 3, 4, and 5.

No inflation is applied to the Funding From Other Sources (FFOS) or Payments.

Engineering includes PE costs, CE costs and R/W incidentals. 6/2013 Prior Prog. 6/2014 6/2015 6/2016 6/2017 County: Various Job Order Contracting for pavement repair on various interstate routes statewide. 0 515 Engineering: Route: Various Job No.: 013000 R/W: Length: 0.00 MPO: N Construction: 0 7,957 0 Fund Cat: Statewide Interstate And Major Bridge State: 8,472 Local: Fed: FFOS: 0 A 0 2015 Anticipated Fed Cat: State **Preventive Maint** Awd Date: Payments: 0 TIP #: Estimate Total 8,472 Future Cost: Various Safety improvements at various statewide locations, Funded by Open Container Program County: Engineering: 0 2,211 0 Various Route: funds. 0P3000 R/W: Job No.: 0.00 Length: MPO: N Construction: 13,908 Fund Cat: Safety Fed: 14,507 State: 1,612 Local: FFOS: 13,110 Sec Cat: Safety Awd Date: 2015 Anticipated Fed Cat: Safety Payments: TIP#: Future Cost: Estimate Total 16,119 County: Various Safety improvements at various statewide locations. Funded by Repeat Offender funds. 3,366 3,960 3,960 0 Engineering: Route: Various Job No.: 0P3001 R/W: 0 Length: 0.00MPO: N 18,000 15,301 18,000 Construction: Fund Cat: Safety Fed: 56.328 State: 6,259 Local: 18,000 FFOS: 15,301 18,000 Sec Cat: Safety Awd Date: 2013 Anticipated Fed Cat: Safety Payments: 62,587 TIP#: Future Cost: Estimate Total Various County: Improvements at various statewide locations. Cost Share/Economic Development funds. 9,900 Engineering: 4,284 6,584 5,182 9,598 Various Route: Job No.: 0P3004 R/W· Length: 0.00 MPO: N Construction: 19,472 29,925 23,556 43,626 45,000 Fund Cat: Major Projects & Emerging Needs AC-State: 157,702 State: **39,425** Local: FFOS: 19,472 29,925 23,556 43,626 45,000 Sec Cat: **System Expansion** Awd Date: 2013 Anticipated Fed Cat: S.T.P. Payments: 0 0 TIP#: 197,127 Future Cost: Estimate Total: County: Various Safety improvements at various statewide locations. Funded by High Risk Rural Roads 0 337 0 Engineering: Route: Various funds.

Future Cost:

2015 Anticipated Fed Cat:

Estimate Total

State:

246 Local:

2,459

Fed: **2.213**

Safety

R/W:

FFOS:

Payments:

Construction:

^{*} Subject to the approval of the Transportation Improvement Plan by the governing Metropolitan Planning Organization.



0.00

Fund Cat: Safety

Sec Cat: Safety

MPO: N

Awd Date:

Length:

TIP#:

2013-2017 Highway and Bridge Construction Schedule

P.O. Box 270 Jefferson City, MO 65102

Construction contingency applied to construction cost in the year the project is awarded. Three percent project growth factor compounded annually is applied to right-of-way and construction costs in program years 2, 3, 4, and 5. STATE FISCAL YEAR PROJECT BUDGETING No inflation is applied to the Funding From Other Sources (FFOS) or Payments. 7/2012- 7/2013- 7/2014- 7/2015- 7/2016-Engineering includes PE costs, CE costs and R/W incidentals. Prior Prog. 6/2013 6/2014 6/2015 6/2016 6/2017 County: Various Job Order Contracting for pavement repair on various interstate routes statewide. 1,265 0 Engineering: Route: Various Job No.: 212166 R/W: Length: 0.00 MPO: N Construction: 7,725 0 Fund Cat: Statewide Interstate And Major Bridge State: 8,990 Local: Fed: FFOS: 0 0 0 Preventive Maint Awd Date: 2014 Anticipated Fed Cat: State Payments: 0 TIP #: 8,995 Future Cost: Estimate Total Various ADA improvements at various locations in various counties in the Southeast District. County: 5 19 0 0 Engineering: Various Route: 9P2217 R/W: Job No.: 0 0.00 MPO: N Length: Construction: 263 0 Fund Cat: Taking Care Of System 229 State: 58 Local: FFOS: 0 Awd Date: S.T.P. Sec Cat: Rehab And Reconst **2014** Anticipated Fed Cat: Payments: 0 TIP#: Future Cost: Estimate Total County: Various Pavement improvements and preventive maintenance on various major routes in various 40 281 0 1 0 Engineering: Various Route: counties in the Southeast District. Job No.: 9P2244 R/W: 0 0.00MPO: N Length: 4,202 0 Construction: Fund Cat: Taking Care Of System AC-State: **3.588** State: **896** Local: 0 0 FFOS: 0 Sec Cat: Thin Lift Overlay Awd Date: 2014 Anticipated Fed Cat: S.T.P. Payments: 4.524 TIP#: Future Cost: Estimate Total Various County: Pavement improvements on various minor routes in various counties in the Southeast 15 0 Engineering: 421 0 Various District. Route: Job No.: 9P2245 R/W· 0 Length: 0.00 MPO: N Construction: 6,304 Fund Cat: Taking Care Of System AC-State: 5,381 State: 1,345 Local: FFOS: 0 0 0 Sec Cat: Low Type Resurfacing Awd Date: 2014 Anticipated Fed Cat: S.T.P. Payments: 0 TIP#: Future Cost: Estimate Total: 6,741 County: Various Safety improvements at various statewide locations. Funded by High Risk Rural Roads 15 0 0 0 Engineering: Route: Various Program funds. 9P2261F 0 R/W: Job No.:

Future Cost:

2013 Anticipated Fed Cat:

Jun-25-2012 Section 4 - 19 District Southeast Dollars in Thousands

Estimate Total

State:

11 Local:

100

89

Safety

Construction:

FFOS:

Payments:

85

85

0

0

0

0

 $^{{}^*\} Subject\ to\ the\ approval\ of\ the\ Transportation\ Improvement\ Plan\ by\ the\ governing\ Metropolitan\ Planning\ Organization.$



Fund Cat: Safety

Fund Cat: Safety

Sec Cat: Safety

Safety

Various

Various

9P2264S

0.00

Sec Cat:

TIP#:

County:

Job No.:

Length:

TIP#:

Route:

2013-2017 Highway and Bridge Construction Schedule

P.O. Box 270 Jefferson City, MO 65102

1,046

2

0

21

0

297

288

0

0

0

0

0

0

0

Construction contingency applied to construction cost in the year the project is awarded. Three percent project growth factor compounded annually is applied to right-of-way and construction costs in program years 2, 3, 4, and 5. STATE FISCAL YEAR PROJECT BUDGETING No inflation is applied to the Funding From Other Sources (FFOS) or Payments. 7/2012- 7/2013- 7/2014- 7/2015- 7/2016-Engineering includes PE costs, CE costs and R/W incidentals. 6/2013 Prior Prog. 6/2014 6/2015 6/2016 6/2017 County: Various Safety improvements at various statewide locations. Funded by High Risk Rural Roads 43 Engineering: Route: Various Program funds. Job No.: 9P2262 R/W: Length: 0.00 MPO: N Construction: 277 0 Fund Cat: Safety Fed: 287 State: 33 Local: FFOS: A 269 0 0 Sec Cat: Safety Awd Date: 2014 Anticipated Fed Cat: Safety Payments: 0 TIP #: Future Cost: Estimate Total Various Safety improvements at various statewide locations, Funded by Open Container Program County: Engineering: 54 0 0 0 Various Route: funds. 9P2263C R/W: Job No.: 0.00 Length: MPO: N Construction: 323 0 Fund Cat: Safety 340 State: 37 Local: FFOS: 323 2013 Anticipated Fed Cat: Sec Cat: Safety Awd Date: Safety Payments: 0 0 TIP#: Future Cost: Estimate Total County: Various Safety improvements at various statewide locations. Funded by Open Container Program 504 0 0 0 Engineering: Route: Various funds. Job No.: 9P2264 R/W: 0 0.00MPO: N Length: 3,084 0 Construction: Fund Cat: Safety Fed: **3.229** State: **359** Local: 2,994 0 0 FFOS: Sec Cat: Safety Awd Date: 2014 Anticipated Fed Cat: Safety Payments: 0 0 3.588 TIP#: Future Cost: Estimate Total Improve guardrail on divided highway medians at various bridge locations within the Various County: 82 0 Engineering: 10 0 Various Southeast District. Funded by Open Container Program Funds. Route: Job No.: 9P2264H R/W· Length: 0.00 MPO: N Construction: 1.077

Future Cost:

2014 Anticipated Fed Cat:

2014 Anticipated Fed Cat:

Signing and striping improvements at various intersections in the Southeast District.

Future Cost:

Funding from Open Container funds.

Awd Date:

Awd Date:

MPO: N

Jun-25-2012 Section 4 - 20 District Southeast Dollars in Thousands

Estimate Total

State:

State: 117 Local:

32 Local:

Estimate Total:

FFOS:

R/W:

FFOS:

Payments:

Payments:

Engineering:

Construction:

1,169

320

Fed: 1,052

Safety

288

Safety

^{*} Subject to the approval of the Transportation Improvement Plan by the governing Metropolitan Planning Organization.



P.O. Box 270 Jefferson City, MO 65102

Construction contingency applied to construction cost in the year the project is awarded. Three percent project growth factor compounded annually is applied to right-of-way and construction costs in program years 2, 3, 4, and 5. STATE FISCAL YEAR PROJECT BUDGETING No inflation is applied to the Funding From Other Sources (FFOS) or Payments. 7/2012- 7/2013- 7/2014- 7/2015- 7/2016-Engineering includes PE costs, CE costs and R/W incidentals. 6/2013 6/2015 6/2016 6/2017 Prior Prog. 6/2014 County: Various Enhancement projects at various statewide locations. Funded by Statewide Enhancement Engineering: 498 0 Route: Various Program funds. Job No.: 9P2265 R/W: Length: 0.00 MPO: N Construction: 2,639 0 0 Fund Cat: Major Projects & Emerging Needs Fed: **3.074** State: 63 Local: FFOS: 2,639 0 0 0 2013 Anticipated Fed Cat: **Enhancements** Awd Date: S.T.P. Payments: 0 TIP #: Future Cost: Estimate Total 3.13 Various Enhancement projects at various statewide locations. Funded by Statewide Enhancement County: Engineering: 0 802 0 0 Various Route: Program funds. 9P2266 R/W: Job No.: 0 0.00 MPO: N Length: Construction: 4,725 Fund Cat: Major Projects & Emerging Needs Fed: 5,435 State: 92 Local: FFOS: 4,587 2014 Anticipated Fed Cat: S.T.P. Sec Cat: Enhancements Awd Date: Payments: 0 TIP#: Future Cost: Estimate Total County: Various Job Order Contracting for guard cable and guardrail repair throughout the Southeast 0 0 39 0 Engineering: Various Route: District. 9P3009 Job No.: R/W: 0.00MPO: N Length: 500 0 Construction: Fund Cat: Taking Care Of System Fed: State: **539** Local: 0 0 0 FFOS: 0 Sec Cat: **Routine Maintenance** Awd Date: **Spring 13** Anticipated Fed Cat: State Payments: 539 TIP#: Estimate Total: Future Cost: Various County: Intersection improvements at various locations. Engineering: 150 150 361 0 Various Route: Job No.: 983010 R/W· 0 Length: 0.00 MPO: N Construction: 4,716 Fund Cat: Taking Care Of System AC-State: 4,302 State: 1,075 Local: FFOS: 0 0 Sec Cat: Awd Date: 2015 Anticipated Fed Cat: S.T.P. Payments: 0 TIP#: Future Cost: Estimate Total: County: Various Pavement improvements on various routes in various counties in the Southeast District. 5 5 897 0 Engineering: Route: Various **9S3014** R/W: 0 0 Job No.: Length: 0.00 MPO: N Construction: 13,792 Fund Cat: Taking Care Of System AC-State: 11.760 State: 2,939 Local: FFOS: 0 0 0 Thin Lift Overlay 2015 Anticipated Fed Cat: Sec Cat: Awd Date: S.T.P. Payments: TIP#: Future Cost: Estimate Total 14,699

Jun-25-2012 Section 4 - 21 District Southeast Dollars in Thousands

^{*} Subject to the approval of the Transportation Improvement Plan by the governing Metropolitan Planning Organization.



P.O. Box 270 Jefferson City, MO 65102

Construction contingency applied to construction cost in the year the project is awarded. Three percent project growth factor compounded annually is applied to right-of-way and construction costs in program years 2, 3, 4, and 5. STATE FISCAL YEAR PROJECT BUDGETING No inflation is applied to the Funding From Other Sources (FFOS) or Payments. 7/2012- 7/2013- 7/2014- 7/2015- 7/2016-Engineering includes PE costs, CE costs and R/W incidentals. Prior Prog. 6/2013 6/2014 6/2015 6/2016 6/2017 County: Wavne Pavement improvements from the Reynolds County line to the City of Piedmont. 81 140 Engineering: Route: MO 34 Job No.: 0P2306 R/W: Length: 9.74 MPO: N Construction: 2,674 0 Fund Cat: Taking Care Of System AC-State: **2.252** State: **563** Local: FFOS: 0 0 0 Thin Lift Overlay N.H.S. Awd Date: 2014 Anticipated Fed Cat: Payments: 0 Estimate Total: 2,896 TIP #: Future Cost: Wavne Bridge improvements over McGee Creek. Project involves Bridge R0418. County: 15 15 50 0 Engineering: RTZRoute: **9S3013** R/W: 0 0 0 Job No.: 0.10 MPO: N Length: Construction: 0 571 0 Fund Cat: Taking Care Of System 521 State: 130 Local: FFOS: Awd Date: 2015 Anticipated Fed Cat: Bridge Sec Cat: Rehab And Reconst Payments: 0 TIP#: Future Cost: Estimate Total County: Wright Bridge improvements over Wood Creek east of Hartville. Project involves bridge A0689. 63 0 0 47 0 Engineering: MO 38 Route: Job No.: 8S2401 R/W: 0.00MPO: N Length: 560 0 0 Construction: Fund Cat: Taking Care Of System Fed: 486 State: **121** Local: 0 0 0 FFOS: 0 Sec Cat: Rehab And Reconst Awd Date: Winter 13 Anticipated Fed Cat: **Bridge** Payments: 0 670 TIP#: Future Cost: Estimate Total: Wright County: Signal and interchange ramp improvements at Rte. 95 in Mountain Grove. 82 Engineering: 148 0 0 US 60 Route: Job No.: 8P2393 R/W· Length: 0.46 MPO: N Construction: 840 Fund Cat: Major Projects & Emerging Needs AC-State: 857 State: 213 Local: FFOS: 0 0 Sec Cat: **Systems Operations** Awd Date: 2014 Anticipated Fed Cat: S.T.P. Payments: 0 TIP#: Estimate Total: 1,070 Future Cost: Wright Pavement improvements from Webster County to Route 95. County: 100 100 802 0 Engineering: US 60 Route: 9P3004 R/W: 0 0 0 Job No.: Length: 7.25 MPO: N Construction: 12,083 Fund Cat: Taking Care Of System AC-State: 10,468 State: 2,617 Local: FFOS: 0 0 0 Thin Lift Overlay Sec Cat: Awd Date: 2015 Anticipated Fed Cat: S.T.P. 0 Payments: TIP#: Future Cost: Estimate Total 13,085

Jun-25-2012 Section 4 - 22 District Southeast Dollars in Thousands

^{*} Subject to the approval of the Transportation Improvement Plan by the governing Metropolitan Planning Organization.





P.O. Box 270 Jefferson City, MO 65102

Construction contingency applied to construction cost in the year the project is awarded. Three percent project growth factor compounded annually is applied to right-of-way and construction costs in program years 2, 3, 4, and 5.

No inflation is applied to the Funding From Other Sources (FFOS) or Payments.

Engineering includes PE costs, CE costs and R/W incidentals.

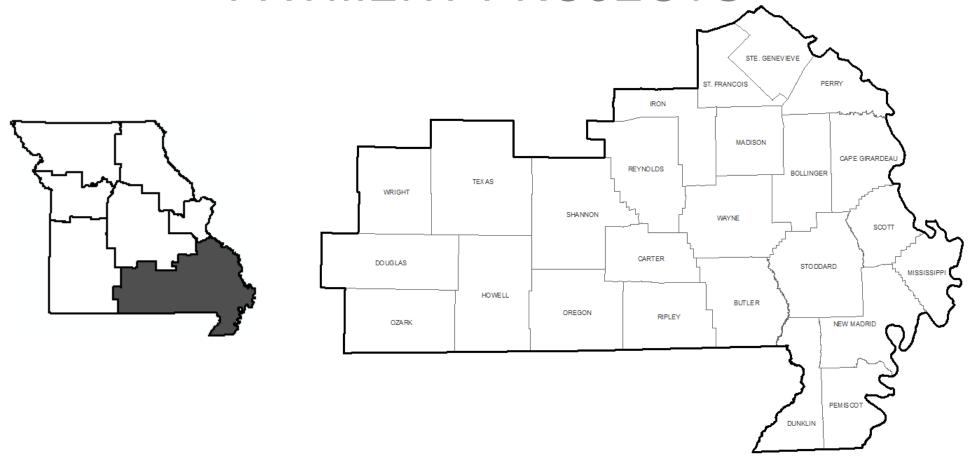
	STATE FISCAL YEAR PROJECT BUDGETING						
	Prior	7/2012-	7/2013-	7/2014-	7/2015-	7/2016-	
	Prog.	6/2013	6/2014	6/2015	6/2016	6/2017	
FFOS:	75	59,320	59,496	56,666	43,626	45,000	
Total R/W:	1,024	4,925	405	21	0	0	
Total Construction:	0	119,622	141,335	118,811	47,538	45,000	
Paybacks:	0	0	0	0	0	0	
Sub-Total:	1,024	124,547	141,740	118,832	47,538	45,000	
Total Engineering:	5,243	15,527	18,773	16,046	9,849	9,900	
Grand Total:	6,267	140,074	160,513	134,878	57,387	54,900	
		2012	2011	2015	2046	201-	
	_	2013	2014	2015	2016	2017	
	State	22,368	33,807	28,329	11,477	10,980	
	AC-State	75,947	89,353	66,321	45,910	43,920	
	Local	4,355	715	0	0	0	
Sul	b-total State	102,670	123,875	94,650	57,387	54,900	
Federal							
Sub-t	otal Federal	37,404	36,638	40,228	0	0	
G	Frand Total	140,074	160,513	134,878	57,387	54,900	

Project Count: 110

Dollars in Thousands

^{*} Subject to the approval of the Transportation Improvement Plan by the governing Metropolitan Planning Organization. Jun-25-2012 Section 4 - 1 **District Southeast**

PAYMENT PROJECTS



MoDOT's Southeast District



P.O. Box 270 Jefferson City, MO 65102

Construction contingency applied to construction cost in the year the project is awarded. Three percent project growth factor compounded annually is applied to right-of-way and construction costs in program years 2, 3, 4, and 5. STATE FISCAL YEAR PROJECT BUDGETING No inflation is applied to the Funding From Other Sources (FFOS) or Payments. 7/2012- 7/2013- 7/2014- 7/2015- 7/2016-Engineering includes PE costs, CE costs and R/W incidentals. 6/2013 Prior Prog. 6/2014 6/2015 6/2016 6/2017 County: **Butler** Payback from Cost Share/Economic Development program for the acceleration of 0 Engineering: Route: **US 67** 0P2273, 0P2273B, and 0P2274, interchange and intersection improvements at Oak Grove Job No.: 0P2273Z Rd. in Poplar Bluff. R/W: Length: 0.50 MPO: N Construction: 0 0 Fund Cat: Major Projects & Emerging Needs Fed: State: 4.594 Local: FFOS: 0 4,594 0 State **System Expansion** Awd Date: N/A Anticipated Fed Cat: 4,594 Payments: 0 4,594 TIP #: Future Cost: Estimate Total Mississippi Payment to IDOT for bridge improvements over Mississippi River at Cairo. Project County: 0 0 0 Engineering: IS 57 involves bridge A2000. Route: 913002 R/W: Job No.: 0.40 Length: MPO: N Construction: 0 0 Fund Cat: Statewide Interstate And Major Bridge Fed: State: 20 Local: FFOS: Awd Date: Sec Cat: Preventive Maint N/A Anticipated Fed Cat: **Bridge** Payments: 0 100 TIP#: Future Cost: Estimate Total County: St. Francois Payment to St. Francois County for bridge replacement from Outer road system (Vo-Tech 0 0 0 Engineering: **US 67** Road) 1 mile north of Bus. 67. Project involves bridge G0843. Route: Job No.: 0P2289 R/W: 0.01 MPO: N Length: 0 0 Construction: Fund Cat: Taking Care Of System Fed: State: **400** Local: 0 0 0 FFOS: Sec Cat: Rehab And Reconst Awd Date: N/A Anticipated Fed Cat: State 400 Payments: 0 400 TIP#: Future Cost: Estimate Total Various Payment for 3M tape installation warranty. Southeast District share. Funding from County: 0 0 Engineering: 0 0 Various Route: operations funds. Job No.: 0P0145 R/W· Length: 0.00 MPO: N Construction: State: Fund Cat: Taking Care Of System Fed: 24 Local: FFOS: 216 24 0 0 0 Sec Cat: **Systems Operations** Awd Date: N/A Anticipated Fed Cat: State Payments: 216 24 0 TIP#: Future Cost: Estimate Total: Various Payback beginning in SFY 2008 for Safe and Sound bridges for the Southeast District. County: 0 0 0 0 Engineering: Various Formerly District 9 SAS payments. Funding for right of way in 2009 from contractor. Route: Job No.: 5B0800Y Partially funded by Central District. R/W: 42 0 Length: 0.00MPO: N Construction: 0 Fund Cat: Taking Care Of System Fed: State: 8,920 Local: Awd Date: State Sec Cat: Rehab And Reconst N/A Anticipated Fed Cat: FFOS: 42 0 0 25,001 -TIP#: Future Cost: Estimate Total: 3,692 1,784 1,784 1,784 1,784 1,784 Payments: 50,000

 $^{{}^*\} Subject\ to\ the\ approval\ of\ the\ Transportation\ Improvement\ Plan\ by\ the\ governing\ Metropolitan\ Planning\ Organization.$





P.O. Box 270 Jefferson City, MO 65102

Construction contingency applied to construction cost in the year the project is awarded. Three percent project growth factor compounded annually is applied to right-of-way and construction costs in program years 2, 3, 4, and 5. STATE FISCAL YEAR PROJECT BUDGETING No inflation is applied to the Funding From Other Sources (FFOS) or Payments. 7/2012- 7/2013- 7/2014- 7/2015- 7/2016-Engineering includes PE costs, CE costs and R/W incidentals. 6/2013 6/2014 6/2015 6/2016 6/2017 Prior Prog. Payback for Safe and Sound bridges for the Southeast District. Formerly District 10 SAS County: Various Engineering: 0 Route: Various 5B0800Z Job No.: R/W: 99 Length: 0.00MPO: N Construction: 0 0 Fund Cat: Taking Care Of System Fed: State: 21.090 Local: Sec Cat: Rehab And Reconst Awd Date: N/A Anticipated Fed Cat: State FFOS: 99 0 0 0 50,001 -TIP #: Future Cost: Estimate Total: 8,737 4,218 Payments: 4,218 4,218 4,218 4,218 75,000 County: Various On-call work zone enforcement at various locations in Southeast District. Engineering: 0 0 0 0 Various Route: 9P3001 R/W: Job No.: 0.00MPO: N Length: Construction: 0 0 0 Fund Cat: Safety Fed: State: 25 Local: FFOS: 0 N/A Anticipated Fed Cat: Awd Date: State Sec Cat: Safety Payments: 25 0 TIP#: Future Cost: Estimate Total

^{*} Subject to the approval of the Transportation Improvement Plan by the governing Metropolitan Planning Organization.

Jun-25-2012 Section 4 - 2 District Southeast





P.O. Box 270 Jefferson City, MO 65102

Construction contingency applied to construction cost in the year the project is awarded. Three percent project growth factor compounded annually is applied to right-of-way and construction costs in program years 2, 3, 4, and 5.

No inflation is applied to the Funding From Other Sources (FFOS) or Payments. Engineering includes PE costs, CE costs and R/W incidentals.

	STA	STATE FISCAL YEAR PROJECT BUDGETING					
	Prior Prog.	7/2012- 6/2013	7/2013- 6/2014	7/2014- 6/2015	7/2015- 6/2016	7/2016- 6/2017	
FFOS:	357	24	0	4,594	0	0	
Total R/W:	141	0	0	0	0	0	
Total Construction:	0	0	0	0	0	0	
Paybacks:	12,645	6,051	6,402	10,696	6,002	6,002	
Sub-Total:	12,786	6,051	6,402	10,696	6,002	6,002	
Total Engineering:	0	0	0	0	0	0	
Grand Total:	12,786	6,051	6,402	10,696	6,002	6,002	
	_	2013	2014	2015	2016	2017	
	State	6,051	6,402	10,616	6,002	6,002	
	AC-State	0	0	0	0	0	
	Local	0	0	0	0	0	
Su	b-total State	6,051	6,402	10,616	6,002	6,002	
Federal							
Sub-t	otal Federal	0	0	80	0	0	
G	rand Total	6,051	6,402	10,696	6,002	6,002	

Project Count: 7

^{*} Subject to the approval of the Transportation Improvement Plan by the governing Metropolitan Planning Organization.

Jun-25-2012 Section 4 - 1 District Southeast



Transportation Planning

P.O. Box 270 Jefferson City, MO 65102

Construction contingency applied to construction cost in the year the project is awarded. Three percent inflation compounded annually is applied to right-of-way and construction costs in program years 2, 3, 4, and 5. No inflation is applied to the Funding From Other Sources (FFOS) or Payments. Engineering includes PE costs, CE costs and R/W incidentals.

	STATE FISCAL YEAR PROJECT BUDGETING					
	Prior	7/2012-	7/2013-	7/2014-	7/2015-	7/2016-
	Prog.	6/2013	6/2014	6/2015	6/2016	6/2017
FFOS:	432	59,344	59,496	61,260	43,626	45,000
Total R/W:	1,165	4,925	405	21	0	0
Total Construction:	0	119,622	141,335	118,811	47,538	45,000
Paybacks:	12,645	6,051	6,402	10,696	6,002	6,002
Sub-Total:	13,810	130,598	148,142	129,528	53,540	51,002
Total Engineering:	5,243	15,527	18,773	16,046	9,849	9,900
Grand Total:	19,053	146,125	166,915	145,574	63,389	60,902
	_	2013	2014	2015	2016	2017
	State	28,419	40,209	38,945	17,479	16,982
	AC-State	75,947	89,353	66,321	45,910	43,920
	Local	4,355	715	0	0	0
Sui	b-total State	108,721	130,277	105,266	63,389	60,902
Federal	,			,		
Sub-t	Sub-total Federal		36,638	40,308	0	0
	Grand Total	146,125	166,915	145,574	63,389	60,902

Project Count: 117

Jun-25-2012 Section 4 - 1 Dollars in Thousands

^{*} Subject to the approval of the Transportation Improvement Plan by the governing Metropolitan Planning Organization.



Safe & Sound Bridge Improvement Program

The intent of the Safe & Sound Bridge Improvement Program is to provide for the rehabilitation/replacement of 802 bridges in poor condition throughout the state. Each county in Missouri will have at least one bridge improved as a result of this project. The list of bridges includes a majority of condition 3 and 4 structures, many of which are located on supplemental routes. Condition 3 and 4 bridges are structures that are still safe for the traveling public, but warrant rehabilitation or replacement work. The budget estimate for replacing or rehabilitating these 802 bridges is \$685 million, a reduction of \$15 million from the original budget, made possible through savings generated from projects awarded and constructed to date.

Additional savings were generated by performing rehabilitation work on two bridges in Southeast Missouri, instead of total replacement as originally scoped within the design build contract. These bridges were executed under the modified-design-bid-build program, and two substitute replacement bridges are being constructed by KTU Constructors in accordance with the substitution provisions of the design build contract. The two substitute replacement bridges (Knox County, Rte. 15, Bridge No. B0580 and Butler County, Rte. 142, Bridge No. B0581) are being added to the design-build contract scope for construction this coming summer. This brings the total project bridges to be repaired or replaced within the Safe & Sound project to 804, and 556 bridges repaired/replaced within the original budget for the 554 design-build bridge project.

There are more than 550 bridge replacements included in a single design-build package. The request for qualifications for this project was issued in October 2008, and a short-listing of the most highly qualified submitters occurred in December 2008. This project was awarded in late spring 2009. This contract requires the awarded team to perform the project management, design and construction of these structures. After getting started with four bridges in Fall 2009, the design-build contractor replaced 152 structures during the first full construction season (2010), and 280 bridges in the 2011 construction season. The 342 total bridges repaired or replaced in the 2011 Construction Season surpasses all prior yearly totals for bridge replacement throughout MoDOT's history.

The remaining bridges will be rehabilitated or replaced using a modified design-bid-build approach, where projects will be grouped by type, size or location to accelerate construction schedules. Forty structures were rehabilitated in state fiscal year 2009 with an additional five culverts rehabilitated by MoDOT maintenance forces. Eighty-eight were rehabilitated in state fiscal year 2010 and 42 to date in state fiscal year 2011 (editorial – need to verify/update these figures since all jobs are awarded at present). The remaining structures have been awarded and are scheduled for completion this year. The modified design-bid-build projects have been grouped together by MoDOT districts and job number. For example job 6B0801B is identified as 6 = MoDOT district, B = Safe & Sound Bridge, 0801 = rural bridge/0802 = urban bridge, B, C, D etc. to the various number of jobs per district.

Existing cash balances allowed the Missouri Highways and Transportation Commission to begin awarding the initial 110 Modified-Design-Bid-Build bridges immediately using advanced construction and MoDOT anticipates utilizing advance construction on the majority of the 802 bridges. Advance construction conversions began in SFY 2010. Grant Anticipation Revenue Vehicle or GARVEE bonds are necessary to finance the Safe & Sound Program. MoDOT has issued multiple series of bonds totaling \$685 million in 2009

and early 2010. The annual payments on these bonds are approximately \$43 million and a payment is programmed into each district beginning in SFY 2011 and continuing until 2033. The annual payments will be adjusted to reflect actual costs instead of estimates in a future STIP. Future federal Highway Bridge Program and Surface Transportation funds will be obligated on these bridges based on their eligibility.

A budget for the three components of the revised Safe & Sound Bridge Improvement Program was established by applying a cost per square foot of bridge deck area to the bridge deck area of each component. They include various elements such as engineering, utility relocations, right-of-way, bridge rehabilitation or construction and roadway construction in order to identify programmatic level budgets for these elements.

Table 4-1 lists the bridge replacements included in the design-build package of the Safe & Sound Bridge Improvement Program. Duplicate bridge numbers represent two independent structures on the same route for both directions of traffic. Locations of each bridge are shown on a statewide map following the table. This project was awarded to KTU Constructors in a special meeting of the Missouri Highways and Transportation Commission on May 21, 2009. The project was awarded at a cost of \$487 million with a completion date by the end of 2013.

Tables 4-2 and 4-3 list the bridges being delivered through the modified design-bid-build delivery method. These tables also identify letting dates and job numbers for each bridge. Locations of each bridge are shown on a statewide map following the tables(editorial note: We plan to provide two maps – 1 for MDBB bridges and 1 for Design Build bridges). Specific projects for the bridge improvements still to be completed are included in the appropriate district project listing in Section 4. Of the remaining structures MoDOT maintenance forces have repaired the following five culverts:

District	County	Route	Bridge Number	Feature Intersected
Central	Cole	Rte. T	A0774	Grays Creek
Central	Miller	Rte. M	N0799	Burris Branch
Central	Morgan	Rte. J	R0364	Brushy Creek
St Louis	Franklin	Rte. AT	H0205	Pin Oak Creek
Southeast	Iron	Rte. 221	P0457	Branch Knob Creek

Updated information may be found at www.modot.org/safeandsound.

Table 4-1
Design-Build Project List
Awarded May 21, 2009

District	County	Route	Feature_Intersected	Job No
NW	ANDREW	RT DD S	DILLON CR	J5B0800
NW	ANDREW	RT Y S	OWL CR	J5B0800
NW	ANDREW	US 169 S	NIAGARA RVR	J5B0800
NW	ANDREW	RTHS	ARAPAHOE CR	J5B0800
NW	ANDREW	RT A E	STR	J5B0800
NW	ANDREW	MO 48 E	PLATTE RVR OVRFL	J5B0800
NW	ATCHISON	MO 46 E	HICKORY CR	J5B0800
NW	ATCHISON	MO 46 E	LIT TARKIO DRAIN D	J5B0800
NW	ATCHISON	RT B E	ROCK CR	J5B0800
NW	ATCHISON	MO 111 S	DRAIN DTCH	J5B0800
NW	ATCHISON	RT V E	MAIN DRAIN DTCH #6	J5B0800
NW	ATCHISON	MO 46 E	E FK HICKORY CR	J5B0800
NW	ATCHISON	RT B E	HALLS BR	J5B0800
NW	ATCHISON	RT C E	TARKIO RVR	J5B0800
NW	ATCHISON	RT C E	MID TARKIO CR	J5B0800
NW	ATCHISON	MO 111 S	TURKEY CR	J5B0800
NW	ATCHISON	US 136 E	COW CR	J5B0800
NW	ATCHISON	US 59 S	TARKIO RVR	J5B0800
NW	BUCHANAN	MO 116 E	LIT BEE CR	J5B0800
NW	BUCHANAN	RT DD E	MALDEN CR	J5B0800
NW	BUCHANAN	US 59 S	GAY BR	J5B0800
NW	BUCHANAN	US 59 S	CLOVERDALE DTCH	J5B0800
NW	BUCHANAN	MO 116 E	LOST CR	J5B0800
NW	BUCHANAN	MO 116 E	BEE CR	J5B0800
NW	BUCHANAN	RT P E	3RD FK OF PLATTE R	J5B0800
NW	BUCHANAN	RT KK E	PUCKETT SLU	J5B0800
NW	BUCHANAN	RTHE	WOLFPEN CR	J5B0800
NW	BUCHANAN	RT M S	SUGAR CR	J5B0800
NW	CALDWELL	RT A S	PANTHER CR	J5B0800
NW	CALDWELL	RTDS	GOOSE CR	J5B0800
NW	CALDWELL	RT W S	E SHEEP CR	J5B0800

Table 4-1
Design-Build Project List
Awarded May 21, 2009

District	County	Route	Feature_Intersected	Job No
NW	CALDWELL	US 36 W	UP RR	J5B0800
NW	CLINTON	RT PP E	NEW HOPE CR	J5B0800
NW	CLINTON	MO 121 S	DEER CR	J5B0800
NW	CLINTON	RT NN E	MCGUIRE CR BR	J5B0800
NW	DAVIESS	RTJS	DOG CR	J5B0800
NW	DAVIESS	RT E E	GRINDSTONE CR	J5B0800
NW	DAVIESS	RT K S	PILOT GROVE CR	J5B0800
NW	DAVIESS	RT K S	EAST CR	J5B0800
NW	DAVIESS	RTJS	MARROWBONE CR	J5B0800
NW	DAVIESS	RT M E	LICK FK CR	J5B0800
NW	DAVIESS	MO 13 S	LITTLE CYPRESS CR	J5B0800
NW	DAVIESS	RT CC S	DOG CR	J5B0800
NW	DAVIESS	RT P E	PILOT GROVE CR	J5B0800
NW	DAVIESS	RT P E	BIG MUDDY CR	J5B0800
NW	DEKALB	RT E E	LIT 3RD FK PLATTE	J5B0800
NW	DEKALB	RT A S	E FK LOST CR	J5B0800
NW	DEKALB	RTHS	DRY BR	J5B0800
NW	DEKALB	RT E E	EAST FK LOST CR	J5B0800
NW	DEKALB	RT E E	LOST CR	J5B0800
NW	DEKALB	US 36 W	CASTILE CR	J5B0800
NW	GENTRY	RT M E	ISLAND CR	J5B0800
NW	GENTRY	RTHS	W FK GRAND RVR	J5B0800
NW	GENTRY	US 136 E	TOWN BR	J5B0800
NW	GENTRY	MO 85 S	TOWN BR	J5B0800
NW	GENTRY	US 136 E	MOCCASIN CR	J5B0800
NW	GENTRY	RT UU S	TURKEY CR	J5B0800
NW	GENTRY	RT O E	W FK GRAND RVR	J5B0800
NW	GENTRY	RT A S	EVONA CR	J5B0800
NW	HARRISON	RTBS	PANTHER CR	J5B0800
NW	HARRISON	RT UU E	INDIAN CR	J5B0800
NW	HARRISON	RT KK E	SHAIN CR	J5B0800

Table 4-1
Design-Build Project List
Awarded May 21, 2009

District	County	Route	Feature_Intersected	Job No
NW	HARRISON	US 69 S	BIG CR	J5B0800
NW	HARRISON	US 136 E	SUGAR CR	J5B0800
NW	HARRISON	RT A E	BIG PANTHER CR	J5B0800
NW	HARRISON	RT Y E	TRAIL CR	J5B0800
NW	HARRISON	MO 46 E	SHAIN CR	J5B0800
NW	HARRISON	MO 46 E	E FK BIG CR	J5B0800
NW	HARRISON	RTBS	DTCH	J5B0800
NW	HARRISON	RT F E	PANTHER CR	J5B0800
NW	HARRISON	MO 46 E	W FK BIG CR	J5B0800
NW	HARRISON	RTOS	DONABY CR	J5B0800
NW	HARRISON	RT CC S	CAT CR	J5B0800
NW	HARRISON	RT Z E	SHAIN CR	J5B0800
NW	HARRISON	RT M E	W FK BIG CR	J5B0800
NW	HARRISON	RTBS	BR	J5B0800
NW	HARRISON	RT N E	BRUSH CR	J5B0800
NW	HARRISON	US 69 S	BIG CR OVRFL	J5B0800
NW	HARRISON	RTOS	INDIAN CR	J5B0800
NW	HOLT	MO 111 S	CORN CR	J5B0800
NW	HOLT	RTBS	NICHOLS CR	J5B0800
NW	HOLT	MO 111 S	OLD CHNL BIG TARKI	J5B0800
NW	HOLT	RTBS	LINCOLN CR	J5B0800
NW	HOLT	RTBS	NICHOLS CR	J5B0800
NW	HOLT	RTCE	SQUAW CR	J5B0800
NW	HOLT	US 59 S	LITTLE TARKIO CR	J5B0800
NW	HOLT	RT C E	MID BR SQUAW CR	J5B0800
NW	HOLT	RTNS	MID BR SQUAW CR	J5B0800
NW	HOLT	RTCE	WILDCAT CR	J5B0800
NW	HOLT	RTCE	MINNESOTA VALLEY C	J5B0800
NW	HOLT	MO 111 S	CANNON CR	J5B0800
NW	HOLT	RTNS	E BR SQUAW CR	J5B0800
NW	NODAWAY	MO 246 E	BRUSHY BR	J5B0800

Table 4-1
Design-Build Project List
Awarded May 21, 2009

District	County	Route	Feature_Intersected	Job No
NW	NODAWAY	US 71 S	WHITE CLOUD BR	J5B0800
NW	NODAWAY	US 136 E	WILDCAT CR	J5B0800
NW	NODAWAY	MO 113 S	SAND CR	J5B0800
NW	NODAWAY	RTJS	SLEEK CR	J5B0800
NW	NODAWAY	MO 246 E	HONEY CR	J5B0800
NW	NODAWAY	RTFS	MOZINGO BR	J5B0800
NW	NODAWAY	RT A E	JENKINS CR	J5B0800
NW	NODAWAY	MO 113 S	NODAWAY RVR	J5B0800
NW	NODAWAY	MO 113 S	NODAWAY RVR OVRFL	J5B0800
NW	NODAWAY	MO 113 S	BOWMAN BR	J5B0800
NW	NODAWAY	MO 113 S	NODAWAY RVR OVRFL	J5B0800
NW	NODAWAY	MO 113 S	CAYHOGA CR	J5B0800
NW	NODAWAY	MO 246 E	NORVEY CR	J5B0800
NW	WORTH	RTCS	LIT ROCK CR	J5B0800
NW	WORTH	RT W E	BEAR CR	J5B0800
NW	WORTH	RTTS	LOTTS CR	J5B0800
NW	WORTH	RT PP E	MID FK GRAND RVR	J5B0800
NW	WORTH	RT W E	OXCART CR	J5B0800
NE	ADAIR	MO 11 S	LINN CR	J5B0800
NE	ADAIR	MO 11 S	GOOSE CR	J5B0800
NE	ADAIR	MO 11 S	LIT WALNUT CR	J5B0800
NE	ADAIR	RT A S	N FK SALT RVR	J5B0800
NE	ADAIR	MO 11 S	WALNUT CR	J5B0800
NE	ADAIR	RT D E	BRUSH CR	J5B0800
NE	ADAIR	RT V S	TIMBER CR	J5B0800
NW	CARROLL	RT B E	CAMP CR	J5B0800
NW	CARROLL	MO 139 S	BIG CR DRAIN DTCH	J5B0800
NW	CARROLL	RTJE	MOUND CR	J5B0800
NW	CARROLL	RT M E	BIG CR	J5B0800
NW	CARROLL	RT E E	FISH POND CR	J5B0800
NW	CARROLL	RT E E	MCCROSKIE CR	J5B0800

Table 4-1
Design-Build Project List
Awarded May 21, 2009

District	County	Route	Feature_Intersected	Job No
NW	CARROLL	RT OO S	MCCROSKIE CR	J5B0800
NW	CARROLL	RT M E	WOLF CR	J5B0800
NW	CARROLL	RT W E	BURR OAK CR	J5B0800
NW	CARROLL	RT B E	CAMP CR	J5B0800
NW	CARROLL	MO 139 S	BIG CR OVRFL	J5B0800
NW	CARROLL	MO 139 S	BIG CR	J5B0800
NW	CHARITON	MO 11 S	BNSF RR	J5B0800
NW	CHARITON	RTPS	PUZZLE CR	J5B0800
NW	GRUNDY	RT WW E	HICKORY CR	J5B0800
NW	GRUNDY	RT E E	CROOKED CR	J5B0800
CE	HOWARD	MO 124 E	MONITEAU CR	J5B0800
NW	LINN	RT DD E	PARSONS CR	J5B0800
NW	LINN	RT E E	BIG MUDDY CR	J5B0800
NW	LIVINGSTON	RT K S	OLD MEDICINE CR CH	J5B0800
NW	LIVINGSTON	RT D S	OLD CHNL SHOAL CR	J5B0800
NE	MACON	RTJE	CHARITON RVR	J5B0800
NE	MACON	RTJE	LONG BR	J5B0800
NE	MACON	RTCS	S FK CLAYBANK CR	J5B0800
NE	MACON	MO 156 E	WALNUT CR	J5B0800
NE	MACON	RT OO S	MID FK CHARITON RV	J5B0800
NW	MERCER	RTPS	BIG BR	J5B0800
NW	PUTNAM	RT M E	SHANKTON BR	J5B0800
NW	PUTNAM	MO 5 S	S BLACKBIRD CR	J5B0800
NW	PUTNAM	US 136 E	E LOCUST CR	J5B0800
NW	PUTNAM	MO 139 S	BARBER CR	J5B0800
NE	RANDOLPH	RT M E	COON CR	J5B0800
KC	SALINE	MO 127 S	ROBERTSON CR	J5B0800
KC	SALINE	OR 70 E	COPPERAS CR	J5B0800
KC	SALINE	OR 70 E	LONG BR	J5B0800
KC	SALINE	MO 127 S	SALT PD CR	J5B0800
KC	SALINE	MO 127 S	ELMWOOD BR	J5B0800

Table 4-1
Design-Build Project List
Awarded May 21, 2009

District	County	Route	Feature_Intersected	Job No
KC	SALINE	RTMS	BUCK CR	J5B0800
KC	SALINE	RT D S	FISH CR	J5B0800
KC	SALINE	RT P E	FISH CR	J5B0800
KC	SALINE	RT C E	EDMONDSON CR	J5B0800
NE	SCHUYLER	RT E E	BRUSH CR	J5B0800
NE	SCHUYLER	RTJE	SALT RVR	J5B0800
NE	SCHUYLER	RT A S	BRUSHY CR	J5B0800
NW	SULLIVAN	MO 139 S	STREAM	J5B0800
NW	SULLIVAN	RT N E	YELLOW CR	J5B0800
NW	SULLIVAN	RT H E	MUSSEL CR	J5B0800
NW	SULLIVAN	MO 6 E	MUDDY CR	J5B0800
NW	SULLIVAN	RT C E	LIT YELLOW CR	J5B0800
NW	SULLIVAN	MO 129 S	LIT YELLOW CR	J5B0800
NW	SULLIVAN	RT O E	BR OF LONG BR	J5B0800
NW	SULLIVAN	MO 5 S	ELMWOOD CR	J5B0800
NE	AUDRAIN	RT B S	BR LICK CR	J5B0800
NE	AUDRAIN	RT Y S	REESE FK	J5B0800
NE	AUDRAIN	MO 15 S	LONG BR	J5B0800
NE	AUDRAIN	RT D E	SCATTERING FK	J5B0800
NE	AUDRAIN	US 54 E	CUIVRE RVR	J5B0800
NE	AUDRAIN	RT FF E	DAVIS CR	J5B0800
NE	CLARK	RT D E	LIT WYACONDA RVR	J5B0800
NE	CLARK	RT K S	LIT FOX RVR	J5B0800
NE	CLARK	306 S	SIDE DTCH	J5B0800
NE	CLARK	RT D E	WYACONDA RVR	J5B0800
NE	CLARK	MO 81 S	FOX RVR	J5B0800
NE	CLARK	RT AA S	LIT FOX RVR	J5B0800
NE	KNOX	RTMS	MID FABIUS RVR	J5B0800
NE	KNOX	RT E S	TROUBLESOME CR	J5B0800
NE	KNOX	MO 156 E	S FABIUS RVR	J5B0800
NE	KNOX	RT E S	S FABIUS RVR	J5B0800

Table 4-1
Design-Build Project List
Awarded May 21, 2009

District	County	Route	Feature_Intersected	Job No
NE	KNOX	RTJS	S FK FABIUS RVR	J5B0800
NE	LEWIS	MO 156 E	BIG GRASSY CR	J5B0800
NE	LEWIS	MO 16 E	SUGAR CR	J5B0800
NE	LINCOLN	MO 147 S	BIG SUGAR CR	J5B0800
NE	LINCOLN	RTEE	LIT LEAD CR	J5B0800
NE	LINCOLN	RT V E	SUGAR CR	J5B0800
NE	LINCOLN	RT D S	TURKEY CR	J5B0800
NE	LINCOLN	RT KK E	SUGAR CR	J5B0800
NE	MARION	MO 168 E	NORTH RVR	J5B0800
NE	MARION	RT MM E	BEAR CR	J5B0800
NE	MARION	RTZS	S FK NORTH RVR	J5B0800
NE	MARION	RT D S	S FABIUS RVR	J5B0800
NE	MONROE	RT CC E	CLEAR CR	J5B0800
NE	MONROE	MO 151 S	REESE FK OF SALT R	J5B0800
NE	MONTGOMERY	RT AA S	COON CR	J5B0800
NE	MONTGOMERY	MO 161 S	ELKHORN CR	J5B0800
NE	PIKE	RT D S	LIT CALUMET CR	J5B0800
NE	PIKE	MO 79 S	SMALL CR	J5B0800
NE	PIKE	US 54 E	N FK NOIX CR	J5B0800
NE	PIKE	RT W S	RAMSEY CR	J5B0800
NE	PIKE	RT V E	INDIAN CR	J5B0800
NE	PIKE	RTHE	LIT RAMSEY CR	J5B0800
NE	PIKE	RTMS	S BR INDIAN CR	J5B0800
NE	PIKE	RT W S	GUINS CR	J5B0800
NE	PIKE	US 54 E	NOIX CR	J5B0800
NE	PIKE	RT AC S	SANDY CR	J5B0800
NE	RALLS	RTPS	SPENCER CR	J5B0800
NE	RALLS	MO 154 E	SPENCER CR	J5B0800
NE	RALLS	RTFS	SPENCER CR	J5B0800
NE	RALLS	MO 19 S	E LICK CR	J5B0800
NE	SCOTLAND	RTZS	LIT FOX RVR	J5B0800

Table 4-1
Design-Build Project List
Awarded May 21, 2009

District	County	Route	Feature_Intersected	Job No
NE	SHELBY	RTHS	HILTON BR	J5B0800
NE	SHELBY	RT DD E	OTTER CR	J5B0800
NE	SHELBY	RT BB S	GARNETT BR	J5B0800
NE	SHELBY	MO 151 S	OTTER CR	J5B0800
NE	WARREN	RT D E	BR OF TUQUE CR	J5B0800
NE	WARREN	RT A S	CAMP CR	J5B0800
KC	CASS	RT VV E	CRAWFORD CR	J5B0800
KC	CASS	RT D S	MASSEY CR	J5B0800
KC	CASS	MO 58 E	CRAWFORD CR	J5B0800
KC	CASS	RT B E	GRAND RVR	J5B0800
KC	CASS	PVT OUTER RD S	S GRAND RVR	J5B0800
KC	CASS	MO 58 E	CRAWFORD FK	J5B0800
KC	CASS	RT N E	WALNUT CR	J5B0800
KC	CASS	RT K S	CAMP CR	J5B0800
KC	CASS	MO 58 E	DUNCAN BR	J5B0800
KC	CASS	RT Y S	MASSEY CR	J5B0800
KC	CASS	RT E S	CRAWFORD CR	J5B0800
KC	CLAY	RTNS	FISHING RVR	J5B0800
KC	CLAY	MO 92 E	WILLIAMS CR	J5B0800
KC	CLAY	US 69 S	BNSF RR	J5B0800
KC	CLAY	RT KK E	OWENS BR	J5B0800
KC	CLAY	US 69 N	BNSF RR	J5B0800
KC	CLAY	RT A S	FISHING RVR	J5B0800
SW	HENRY	RT N E	NORRIS CR	J5B0800
SW	HENRY	RT K S	WHITE OAK CR	J5B0800
SW	HENRY	MO 2 E	MID TEBO CR	J5B0800
SW	HENRY	MO 2 E	MID TEBO CR	J5B0800
SW	HENRY	MO 2 E	TEBO CR	J5B0800
SW	HENRY	MO 2 E	E TEBO CR	J5B0800
SW	HENRY	MO 52 E	BEAR CR	J5B0800
SW	HENRY	RT N E	NORRIS BR	J5B0800

Table 4-1
Design-Build Project List
Awarded May 21, 2009

District	County	Route	Feature_Intersected	Job No
SW	HENRY	RT Y S	E TEBO CR	J5B0800
SW	HENRY	MO 52 E	BEAR CR	J5B0800
SW	HENRY	RTKS	DEEPWATER CR	J5B0800
SW	HENRY	RTKS	BRUSHY CR	J5B0800
SW	HENRY	MO 52 E	KATY TRAIL	J5B0800
KC	JACKSON	OR 70 E	SMALL CR	J5B0800
KC	JACKSON	RTHS	SNI-A-BAR CR	J5B0800
KC	JACKSON	US 24 E	WAHOO BR	J5B0800
KC	JACKSON	RTHS	TUCKERS BR	J5B0800
KC	JACKSON	RTHS	SNI-A-BAR CR	J5B0800
KC	JACKSON	BLUE RIDGE BLVD S	MO 350	J5B0800
KC	JACKSON	US 24 E	ROCK CR	J5B0800
KC	JOHNSON	MO 2 E	BIG CR	J5B0800
KC	JOHNSON	MO 58 E	UP RR	J5B0800
KC	JOHNSON	RT ZZ S	WALNUT CR	J5B0800
KC	JOHNSON	RT BB N	POST OAK CR	J5B0800
KC	JOHNSON	RT DD E	MC ADOO CR	J5B0800
KC	JOHNSON	RT DD E	CLEAR CR	J5B0800
KC	JOHNSON	RT CC S	FLAGSTAFF CR	J5B0800
KC	JOHNSON	US 50 W	BUTCHERS CR	J5B0800
KC	JOHNSON	RT CC S	PEAVINE CR	J5B0800
KC	JOHNSON	RT PP E	CLEAR CR	J5B0800
KC	JOHNSON	RTBS	WALNUT CR	J5B0800
KC	JOHNSON	RT CC S	MULKEY CR	J5B0800
KC	JOHNSON	RT E E	BLACK JACK CR	J5B0800
KC	JOHNSON	RT E E	WALNUT CR	J5B0800
KC	JOHNSON	RTTS	COON CR	J5B0800
KC	JOHNSON	MO 2 E	BEAR CR	J5B0800
KC	LAFAYETTE	RT D S	SNI-A-BAR CR	J5B0800
KC	LAFAYETTE	MO 213 S	LIT TABO CR	J5B0800
KC	LAFAYETTE	RT FF E	TABO CR	J5B0800

Table 4-1
Design-Build Project List
Awarded May 21, 2009

District	County	Route	Feature_Intersected	Job No
KC	LAFAYETTE	RTES	GARRISON CR	J5B0800
KC	LAFAYETTE	RTMS	DAVIS CR	J5B0800
KC	LAFAYETTE	RTMS	DAVIS CR	J5B0800
KC	LAFAYETTE	RTFS	LIT TABO CR	J5B0800
KC	LAFAYETTE	RT FF E	SNI-A-BAR CR	J5B0800
KC	LAFAYETTE	RT FF E	SNI-A-BAR CR	J5B0800
KC	LAFAYETTE	RT WW S	OWL CR	J5B0800
KC	LAFAYETTE	MO 224 E	LIT SNI-A-BAR CR	J5B0800
KC	LAFAYETTE	MO 224 E	DRY RUN CR	J5B0800
KC	LAFAYETTE	MO 224 E	SNI-A-BAR CR	J5B0800
KC	LAFAYETTE	MO 23 S	CROW CR	J5B0800
KC	LAFAYETTE	MO 23 S	DAVIS CR	J5B0800
KC	LAFAYETTE	MO 224 E	GRAHAM BRG	J5B0800
KC	LAFAYETTE	MO 224 E	DRY WASH	J5B0800
KC	LAFAYETTE	RT OO S	SNI-A-BAR CR	J5B0800
KC	PLATTE	MO 45 S	MISSION CR	J5B0800
KC	PLATTE	MO 45 S	SUGAR CR	J5B0800
KC	PLATTE	RTHS	BEE CR	J5B0800
KC	PLATTE	RTHS	BUZZARD BR	J5B0800
KC	PLATTE	DRY LAKE RD E	DTCH	J5B0800
KC	PLATTE	MO 45 S	BEAR CR	J5B0800
KC	PLATTE	MO 45 S	SHORT CR	J5B0800
KC	PLATTE	RTNS	PRAIRIE BR	J5B0800
KC	PLATTE	RT E E	JOWLER CR	J5B0800
KC	PLATTE	RTBS	DICKS CR	J5B0800
KC	PLATTE	RTHS	JORDAN CR	J5B0800
KC	RAY	RT AA E	WAKENDA CR	J5B0800
KC	RAY	RT A S	WAKENDA CR	J5B0800
KC	RAY	RTBS	COTTONWOOD CR	J5B0800
KC	RAY	MO 10 E	CROOKED RVR OVRFL	J5B0800
KC	RAY	RT FF E	MCDONALD BR	J5B0800

Table 4-1
Design-Build Project List
Awarded May 21, 2009

District	County	Route	Feature_Intersected	Job No
KC	RAY	MO 10 E	CROOKED RVR OVRFL	J5B0800
KC	RAY	MO 10 E	CROOKED RVR	J5B0800
KC	RAY	MO 13 S	BR	J5B0800
KC	RAY	RTCS	CROOKED RVR	J5B0800
KC	RAY	RTES	S MUD CR	J5B0800
KC	RAY	MO 10 E	CROOKED RVR OVRFL	J5B0800
KC	RAY	RT K E	CROOKED RVR	J5B0800
KC	RAY	RT A S	DRAIN DTCH	J5B0800
KC	RAY	RT A S	CRABAPPLE CR	J5B0800
KC	RAY	RTCS	ROCKY FK CR	J5B0800
KC	RAY	RTCS	SWAFFORD BR	J5B0800
KC	RAY	RTBS	CROOKED RVR	J5B0800
KC	RAY	RT D E	CROOKED RVR	J5B0800
KC	RAY	RT BB S	CROOKED RVR	J5B0800
KC	RAY	RT T E	ROLLINS CR	J5B0800
SW	BENTON	RT AA E	BIG DEER CR	J5B0800
CE	BOONE	OR 70 E	CR	J5B0800
CE	BOONE	RT WW E	N FK CR	J5B0800
CE	BOONE	RT NN S	LICK FK CR	J5B0800
CE	BOONE	OR 70 E	CEDAR CR	J5B0800
CE	BOONE	OR 70 E	LIT CEDAR CR	J5B0800
CE	BOONE	US 63 S	TURKEY CR	J5B0800
CE	BOONE	OR 70 E	CR	J5B0800
CE	BOONE	OR 70 E	GRINDSTONE CR	J5B0800
CE	CALLAWAY	OR 70 E	MADDOX CR	J5B0800
CE	CALLAWAY	MO 94 E	EAGLE CR	J5B0800
CE	CALLAWAY	RT PP E	MIDDLE RVR	J5B0800
CE	CALLAWAY	MO 94 E	E WING CR	J5B0800
CE	CALLAWAY	U S HWY 54 OLD S	SMITH BR	J5B0800
CE	CAMDEN	RT Z S	MORRIS CR	J5B0800
CE	CAMDEN	RT W E	WATSON BR	J5B0800

Table 4-1
Design-Build Project List
Awarded May 21, 2009

District	County	Route	Feature_Intersected	Job No
CE	CAMDEN	RTTS	WET GLAIZE CR	J5B0800
CE	CAMDEN	RTJS	PRAIRIE HOLOW	J5B0800
CE	CAMDEN	RT W E	MACKS CR	J5B0800
CE	CAMDEN	RT A E	BARNETT BR	J5B0800
CE	CAMDEN	RTDS	SPENCER CR	J5B0800
CE	COLE	RT W S	SPRING CR	J5B0800
CE	COLE	RT D S	LOGAN CR	J5B0800
CE	COOPER	RT V S	PETITE SALINE CR	J5B0800
CE	COOPER	RTBS	IS 70	J5B0800
CE	COOPER	RT A S	LAMINE RVR OVRFL	J5B0800
CE	GASCONADE	RT W S	PUNCHEON CR	J5B0800
CE	GASCONADE	RT W S	SECOND CR	J5B0800
CE	MARIES	RT V S	LIT FLY CR	J5B0800
CE	MARIES	MO 42 E	MILLS SPR	J5B0800
CE	MARIES	RT BB E	LIT MARIES RVR	J5B0800
CE	MARIES	MO 42 E	MILLS SPR	J5B0800
CE	MARIES	MO 28 E	DRY FK CR	J5B0800
CE	MARIES	RT A S	SPRING CR	J5B0800
CE	MILLER	MO 52 E	HUMPHREYS CR	J5B0800
CE	MILLER	RT MM S	J BUSTER CR	J5B0800
CE	MILLER	MO 17 S	CATAIL CR	J5B0800
CE	MONITEAU	RTES	DRY FK	J5B0800
CE	MORGAN	RT BB S	RICHLAND CR	J5B0800
CE	MORGAN	MO 5 S	SOAP CR	J5B0800
CE	MORGAN	RT JJ S	RICHLAND CR	J5B0800
CE	OSAGE	MO 133 S	SUGAR CR	J5B0800
CE	OSAGE	RT HH S	FK OF BAILEY'S CR	J5B0800
CE	OSAGE	RTKS	DOOLINGS CR	J5B0800
KC	PETTIS	MO 127 S	FLAT CR	J5B0800
KC	PETTIS	MO 52 E	PERSIMMON CR	J5B0800
KC	PETTIS	RTOS	LIT SHAVER CR	J5B0800

Table 4-1
Design-Build Project List
Awarded May 21, 2009

District	County	Route	Feature_Intersected	Job No
KC	PETTIS	RT W S	FLAT CR	J5B0800
KC	PETTIS	RTUS	SPRING FK CR	J5B0800
KC	PETTIS	MO 127 S	MUDDY CR	J5B0800
KC	PETTIS	RT HH E	CEDAR CR	J5B0800
KC	PETTIS	RTTS	MUDDY CR	J5B0800
KC	PETTIS	RT B E	CAMP BR CR	J5B0800
KC	PETTIS	MO 127 S	BEAR BR BLACKWATER	J5B0800
KC	PETTIS	MO 127 S	S FK BLACKWATER RV	J5B0800
KC	PETTIS	RT M S	FLAT CR OVRFL	J5B0800
KC	PETTIS	RT V E	SPRING FK BR	J5B0800
KC	PETTIS	MO 127 S	MUDDY CR	J5B0800
KC	PETTIS	MO 127 S	BEE BR	J5B0800
SL	JEFFERSON	US 61 S	KOCHS CR	J5B0800
SL	JEFFERSON	RT AA E	MUDDY CR	J5B0800
SL	ST. LOUIS	OR 44 E	WILLIAMS CR	J5B0800
SL	ST. LOUIS	RT D E	BR RVR DES PERES	J5B0800
SL	ST. LOUIS	MO 109 S	BONHOMME CR	J5B0800
SL	ST. LOUIS	MO 180 E	COLDWATER CR	J5B0800
SW	BARRY	RT E E	SCOTTS BR	J5B0800
SW	BARTON	RTTS	PETTIS CR	J5B0800
SW	BARTON	MO 126 E	N FK SPRING RVR	J5B0800
SW	BARTON	US 160 E	BR OF LIT N FORK	J5B0800
SW	BARTON	RT C E	PATTONS BR	J5B0800
SW	BARTON	OR 71 S	BNSF RR	J5B0800
SW	BATES	MO 18 E	MIAMI CR	J5B0800
SW	BATES	MO 18 E	WILLOW BR	J5B0800
SW	BATES	RT H E	S DEEPWATER CR	J5B0800
SW	CEDAR	RT CC E	HORSE CR	J5B0800
SW	CEDAR	RTNE	TURKEY CR	J5B0800
SW	CEDAR	MO 39 S	SNAG CR	J5B0800
SW	CEDAR	MO 32 E	HORSE CR	J5B0800

Table 4-1
Design-Build Project List
Awarded May 21, 2009

District	County	Route	Feature_Intersected	Job No
SW	CEDAR	RT Z E	SNAG CR	J5B0800
SW	CEDAR	MO 97 S	HICKLIN CR	J5B0800
SW	CEDAR	MO 82 E	WALNUT CR	J5B0800
SW	DADE	MO 39 S	HONEY CR	J5B0800
SW	DADE	RT K E	TURNBACK CR	J5B0800
SW	DADE	MO 245 S	CARLOCK BR	J5B0800
SW	DADE	MO 97 S	SONS CR	J5B0800
SW	JASPER	RT D E	CR	J5B0800
SW	JASPER	RT Y S	LIT SPRING RVR	J5B0800
SW	JASPER	RT D E	BR OF SPRING RVR	J5B0800
SW	JASPER	RT P E	TURKEY CR	J5B0800
SW	JASPER	RT M E	N FK SPRING RVR	J5B0800
SW	JASPER	RT D E	SPRING RVR	J5B0800
SW	LAWRENCE	MO 97 S	CLEAR CR	J5B0800
SW	LAWRENCE	BU 60 E	SPRING RVR	J5B0800
SW	LAWRENCE	RT DD E	TURNBACK CR	J5B0800
SW	LAWRENCE	MO 97 S	CENTER CR OVRFL	J5B0800
SW	MCDONALD	MO 43 S	PATTERSON CR	J5B0800
SW	NEWTON	MO 86 E	SPRING BR	J5B0800
SW	NEWTON	RT DD E	MASON SPR BR	J5B0800
SW	NEWTON	MO 43 S	BOILING SPRINGS BR	J5B0800
SW	NEWTON	MO 37 S	WENTWORTH HOLLOW	J5B0800
SW	NEWTON	MO 43 S	BIG LOST CR	J5B0800
SW	ST. CLAIR	RTJS	TURKEY CR	J5B0800
SW	ST. CLAIR	MO 13 N	PANTHER CR	J5B0800
SW	ST. CLAIR	MO 82 E	COON CR	J5B0800
SW	VERNON	RT N E	LIT DRYWOOD CR	J5B0800
SW	CHRISTIAN	MO 125 S	FINLEY CR	J5B0800
SW	DALLAS	RT K E	NIANGUA RVR	J5B0800
SW	DALLAS	RT JJ S	DOUSINBRY CR	J5B0800
SE	DOUGLAS	MO 76 E	BEAVER CR	J5B0800

Table 4-1
Design-Build Project List
Awarded May 21, 2009

District	County	Route	Feature_Intersected	Job No
SE	DOUGLAS	MO 76 E	BRYANT CR	J5B0800
SE	DOUGLAS	MO 14 E	COWSKIN CR	J5B0800
SE	DOUGLAS	MO 14 E	FOX CR	J5B0800
SE	DOUGLAS	RTBS	BRYANT CR	J5B0800
SE	DOUGLAS	MO 76 E	RED BANK CR	J5B0800
SW	GREENE	RT BB E	ASHER CR	J5B0800
SW	GREENE	RTNS	POND CR	J5B0800
SW	GREENE	RT YY E	PEARSON CR	J5B0800
SW	HICKORY	RT PP E	HOGLES CR	J5B0800
SW	HICKORY	RT H E	COOK BR	J5B0800
SW	HICKORY	RT BB S	CHANCE CR	J5B0800
SW	HICKORY	RT D S	CRANE CR	J5B0800
CE	LACLEDE	RT PP S	BRUSH CR	J5B0800
CE	LACLEDE	MO 32 E	MILL CR	J5B0800
CE	LACLEDE	RT Z S	WALKER CR	J5B0800
CE	LACLEDE	RTNS	MILL CR	J5B0800
SE	OZARK	OO- 648 N	LICK CR	J5B0800
SE	OZARK	MO 95 S	LIT N FK WHITE RVR	J5B0800
SW	POLK	RT AC E	INGALLS CR	J5B0800
SW	POLK	MO 123 S	BRUSH CR	J5B0800
SW	POLK	MO 215 S	COATES BR	J5B0800
SW	POLK	MO 215 S	LIT SAC RVR	J5B0800
SW	STONE	MO 248 E	DRY CR	J5B0800
SW	TANEY	MO 76 E	BEAVER CR	J5B0800
SW	TANEY	MO 125 S	BRUSH CR	J5B0800
SW	TANEY	MO 76 E	SPRING BR	J5B0800
SW	WEBSTER	RT KK S	PANTHER CR	J5B0800
SE	WRIGHT	MO 38 E	LITTLE CR	J5B0800
SE	WRIGHT	RTFS	WOODS FK	J5B0800
SE	CARTER	MO 21 S	LIT BLACK RVR	J5B0800
CE	CRAWFORD	RTOS	PINE BR	J5B0800

Table 4-1
Design-Build Project List
Awarded May 21, 2009

District	County	Route	Feature_Intersected	Job No
CE	CRAWFORD	RT N E	BOURBON RVR	J5B0800
CE	CRAWFORD	RT BB S	CHERRY VALLEY CR	J5B0800
CE	DENT	MO 32 E	SPRING CR	J5B0800
CE	DENT	RT NN E	DRY FK	J5B0800
CE	DENT	RT H E	DRY FK	J5B0800
SE	HOWELL	US 60 E	SIMMS VALLEY	J5B0800
SE	IRON	MO 21 S	REEDS CR	J5B0800
SE	OREGON	RT Y S	FREDERICK CR	J5B0800
CE	PHELPS	RTBS	ROBINSON CR	J5B0800
CE	PHELPS	RT JJ E	NORMAN CR	J5B0800
CE	PULASKI	RTUS	BRANCH	J5B0800
SE	REYNOLDS	MO 49 S	OTTERY CR	J5B0800
SE	REYNOLDS	MO 49 S	OTTERY CR OVRFL	J5B0800
SE	RIPLEY	RT A S	HURRICANE CR	J5B0800
SE	RIPLEY	RTBS	BUZZARD CR	J5B0800
SE	RIPLEY	RT K S	LIT BLACK RVR, GREENVILL	J5B0800
SE	SHANNON	US 60 E	JAM UP CR	J5B0800
SE	SHANNON	RTES	PINE HOLLOW	J5B0800
SE	TEXAS	MO 137 S	N FK JACKS FK RVR	J5B0800
CE	WASHINGTON	RTME	WALLEN CR	J5B0800
CE	WASHINGTON	RT M E	MILL CR	J5B0800
SE	BOLLINGER	RT V S	DRAIN DTCH NO 101	J5B0800
SE	BOLLINGER	RT BB S	LIT RVR DTCH #11	J5B0800
SE	BOLLINGER	RT BB S	LIT RVR DTCH #11	J5B0800
SE	BUTLER	RT OO E	INTER RVR DRAIN DT	J5B0800
SE	BUTLER	RT AA S	DRAIN DTCH NO 10	J5B0800
SE	CAPE GIRARDEAU	RT EE E	DRAIN DTCH NO 1	J5B0800
SE	CAPE GIRARDEAU	MO 34 E	WHITEWATER RVR	J5B0800
SE	CAPE GIRARDEAU	MO 34 E	WHITEWATER RVR	J5B0800
SE	CAPE GIRARDEAU	RT A E	BEAM BR	J5B0800
SE	CAPE GIRARDEAU	MO 34 E	BYRD CR	J5B0800

Table 4-1
Design-Build Project List
Awarded May 21, 2009

District	County	Route	Feature_Intersected	Job No
SE	CAPE GIRARDEAU	US 61 S	BUCKEYE CR	J5B0800
SE	CAPE GIRARDEAU	US 61 S	RAMSEY CR	J5B0800
SE	CAPE GIRARDEAU	RT U S	ALLEN CR	J5B0800
SE	CAPE GIRARDEAU	RT V S	INDIAN CR	J5B0800
SE	DUNKLIN	RT P E	HONEY CYPRESS DTCH	J5B0800
SE	DUNKLIN	RT P E	KINNAMORE DTCH	J5B0800
SE	DUNKLIN	RT F S	DRAIN DTCH NO 25	J5B0800
SW	MADISON	RT E E	CEDAR CR	J5B0800
SW	MADISON	MO 72 E	US 67	J5B0800
SW	MADISON	RT E E	MATTHES CR	J5B0800
SE	MISSISSIPPI	RT CC S	ASH SLU DTCH	J5B0800
SE	MISSISSIPPI	RTJS	DREDGE DTCH #23	J5B0800
SE	MISSISSIPPI	RT OO E	DRAIN DTCH #29	J5B0800
SE	MISSISSIPPI	RT AA E	DRAIN DTCH #29	J5B0800
SE	MISSISSIPPI	RT K E	STEVENSONS BYU	J5B0800
SE	MISSISSIPPI	RT JJ S	GOV DIVERSION DTCH	J5B0800
SE	NEW MADRID	MO 153 S	DRAIN DTCH #7	J5B0800
SE	NEW MADRID	RT F S	DRAIN DTCH #18	J5B0800
SE	NEW MADRID	US 62 E	DRAIN DTCH #41	J5B0800
SE	PEMISCOT	RTPS	LATERAL DTCH NO 26	J5B0800
SE	PEMISCOT	MO 153 S	DRAIN DTCH NO 85	J5B0800
SE	PERRY	US 61 S	APPLE CR	J5B0800
SE	SCOTT	RTPS	WHITEWATER RVR	J5B0800
SE	SCOTT	RT ZZ E	DRAIN DTCH 2, DIST	J5B0800
SE	SCOTT	RT W E	DRAIN DTCH NO 291	J5B0800
SE	SCOTT	RT Z S	DRAIN DTCH 2, DIST	J5B0800
SE	SCOTT	RT DD E	LIT RVR DTCH NO 36	J5B0800
SE	SCOTT	MO 77 S	CANEY CR	J5B0800
SE	SCOTT	MO 91 S	DRAIN DTCH NO 1	J5B0800
SE	SCOTT	RT W E	MAIN DTCH, DIST 3	J5B0800
SE	SCOTT	RT EE E	LIT RVR DTCH NO 11	J5B0800

Table 4-1
Design-Build Project List
Awarded May 21, 2009

District	County	Route	Feature_Intersected	Job No
SE	SCOTT	RT EE E	LIT RVR DTCH NO 1	J5B0800
SE	SCOTT	RT Z S	DRAIN DTCH 4, DIST	J5B0800
SE	SCOTT	RTHS	IS 55	J5B0800
SE	SCOTT	RT W E	DRAIN DTCH NO 1	J5B0800
SE	STE. GENEVIEVE	RT D S	SALEM CR	J5B0800
SE	STODDARD	US 60 E	DRAIN DTCH	J5B0800
SE	STODDARD	US 60 E	LICK CR DRAIN DTCH	J5B0800
SE	STODDARD	US 60 W	LATERAL DTCH #2	J5B0800
SE	STODDARD	US 60 W	DRAIN DTCH #37	J5B0800
SE	STODDARD	RT HH E	LIT RVR DRAIN DTCH	J5B0800
SE	STODDARD	MO 114 E	DRAIN DTCH	J5B0800
SE	STODDARD	RT BB S	CASTOR RVR	J5B0800
SE	STODDARD	RT E E	DRAIN DTCH DIST #4	J5B0800
SE	STODDARD	MO 114 E	DRAIN DTCH	J5B0800
SE	STODDARD	RT HH E	DRAIN DTCH #41	J5B0800
SE	STODDARD	RT PP E	GOOSE POND DTCH	J5B0800
SE	STODDARD	MO 91 S	LITTLE RVR	J5B0800
SE	STODDARD	RT Y E	DRAIN DTCH #33	J5B0800
SE	STODDARD	RT K E	WOLF CR	J5B0800
SE	STODDARD	RT Y E	DRAIN DTCH #1	J5B0800
SE	STODDARD	PVT BRIDGE T1027 S	ROAD SIDE DTCH	J5B0800
SE	STODDARD	RT E E	BUCK BR	J5B0800
SE	STODDARD	RT Y E	LIT RVR	J5B0800
SE	STODDARD	RTPS	DRAIN DTCH #33	J5B0800
SE	WAYNE	RT P E	GRIBLER CR	J5B0800

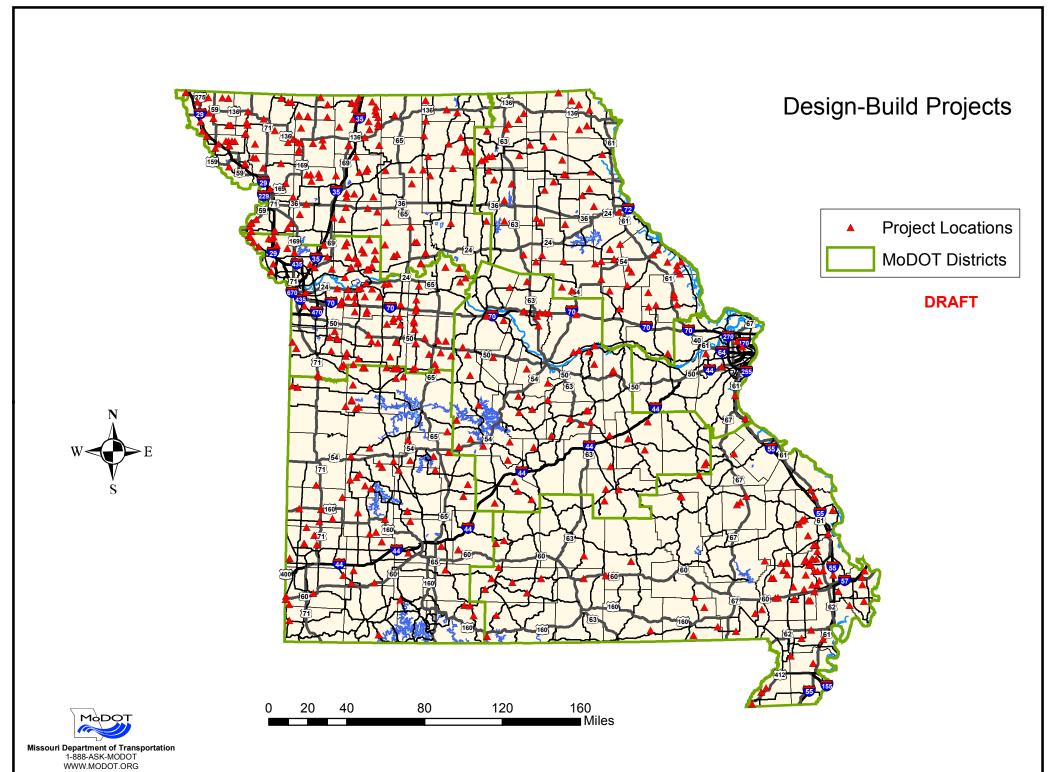


Table 4-2 Modified Design-Bid-Build Projects Awarded

District	County	Route	Feature_Intersected	Job No
NW	ANDREW	BU 71 S	IS 29	1B0801R
NW	ANDREW	RTHS	PEDLAR CR	1B0801B
NW	ANDREW	US 59 N	IS 29	1B0801R
NW	ATCHISON	RT M S	LONG BR	1B0801C
NW	ATCHISON	US 275 S	KINGS BR	1B0801C
NW	BUCHANAN	RT CC S	S FK OF BEE CR	1B0801F
NW	BUCHANAN	RT O E	IS 29	1B0801F
NW	BUCHANAN	US 169 S	IS 29	1B0801F
NW	CALDWELL	MO 116 E	N MUD CR	1B0801H
NW	CALDWELL	RT A S	DEAD OAK CR	1B0801H
NW	CALDWELL	RT HH E	PLUM CR	1B0801Q
NW	CALDWELL	RT N E	MUD CR	1B0801H
NW	CALDWELL	RT U E	OTTER CR	1B0801Q
NW	CARROLL	RT M E	BRIDGE CR	2B0801D
NW	CLINTON	RT K S	CASTILE CR	1B0801Q
NW	CLINTON	RT V E	IS 35	1B0801Q
NW	DAVIESS	RT HH E	MARROWBONE CR	1B0801N
NW	DAVIESS	RT RA E	E BRUSHY CR	1B0801G
NW	DAVIESS	RTTE	SAMPSON CR	1B0801T
NW	DAVIESS	RT V E	MUDDY CR	1B0801N
NW	DAVIESS	RT Z E	DTCH	1B0801N
NW	DEKALB	MO 33 S	BR LOST CR	1B0801L
NW	DEKALB	MO 33 S	W FK LOST CR	1B0801L
NW	DEKALB	RT C S	GRINDSTONE CR	1B0801E
NW	DEKALB	RT E E	N FK LOST CR	1B0801E
NW	DEKALB	RT F S	CROOKED CR	1B0801P
NW	DEKALB	RTJS	ABANDONED RR	1B0801M
NW	DEKALB	RT V E	3RD FK PLATTE RVR	1B0801E
NW	DEKALB	US 36 E	CASTILE CR	1B0801S
NW	DEKALB	US 36 W	GRINDSTONE CR	1B0801S

Table 4-2 Modified Design-Bid-Build Projects Awarded

District	County	Route	Feature_Intersected	Job No
NW	GENTRY	MO 85 S	THOMPSON BR	1B0801O
NW	GENTRY	RT BB E	ISLAND CR	1B0801G
NW	GENTRY	US 169 S	OLD CHNL ISLAND CR	1B0801U
NW	HARRISON	RT AA E	BIG CR	1B0801I
NW	HARRISON	RT HH E	LOTTS CR	1B0801D
NW	HARRISON	RT M E	BIG MUDDY CR	1B0801D
NW	HARRISON	RT MM E	FOX CR	1B0801I
NW	HARRISON	RT MM E	SUGAR CR	1B0801I
NW	NODAWAY	RT A E	ELKHORN CR	1B0801K
NW	NODAWAY	RT JJ E	W FK 102 RVR	1B0801C
NW	NODAWAY	RT NN E	BRUSHY CR	1B0801D
NW	NODAWAY	RT NN E	HONEY CR	1B0801D
NW	NODAWAY	RT PP S	HUFF CR	1B0801J
NW	NODAWAY	RT PP S	MAUPIN BR	1B0801J
NW	NODAWAY	RT VV E	LONG BR	1B0801K
NW	PUTNAM	RT EE S	W LOCUST CR	2B0801H
NE	ADAIR	MO 11 S	N FK SALT RVR	2B0801B
NE	ADAIR	RTJS	S FK FABIUS RVR	2B0801B
NE	AUDRAIN	RT E S	YOUNGS CR	3B0801G
NE	AUDRAIN	RT K E	SANDY CR	3B0801F
NE	CLARK	RT C E	BNSF RR	3B0801I
NE	CLARK	RT NN E	FOX RVR	3B0801I
NE	KNOX	RT 15	N. FORK FABIOUS RIVER	5B0800
NE	KNOX	RT C E	N FK S FABIUS RVR	3B0801B
NE	LEWIS	RT E E	WYACONDA RVR	3B0801E
NE	LINCOLN	RT DD E	BEAR CR	3B0801D
NE	LINCOLN	RT M E	LOST CR DIVERSION	3B0801F
NE	LINCOLN	RT W S	BRYANTS CR	3B0801K
NE	MACON	MO 156 E	BEAR CR	2B0801E
NE	MARION	BU 61 N	US 24	3B0801M

Table 4-2 Modified Design-Bid-Build Projects Awarded

District	County	Route	Feature_Intersected	Job No
NE	MARION	RT CC E	RT CC E S FK NORTH RVR	
NE	MARION	US 24 E	NORTH RVR	3B0801M
NE	MONROE	RT A S	MID FK SALT RVR	3B0801G
NE	MONROE	RTCS	ELK FK SALT RVR	3B0801E
NE	MONROE	RT D E	LONG BR CR	3B0801G
NE	MONTGOMERY	RT AC S	CUIVRE RVR	3B0801D
NE	MONTGOMERY	RTFS	BEAR CR	3B0801D
NE	PIKE	RT C E	S SPENCER CR	3B0801C
NE	PIKE	RT WW E	MUD CR	3B0801K
NE	RALLS	RT E E	MALARUNI CR	3B0801K
NE	RALLS	RTJS	ELY CR	3B0801K
NE	RALLS	RTPS	RT P S SPENCER CR	
NE	SCHUYLER	RT C E	RT C E N FABIUS RVR	
NE	SCHUYLER	RT V E	N FK MID FABIUS RV	2B0801B
NE	SCOTLAND	MO 15 S	ABANDONED RR	3B0801H
NE	SCOTLAND	RT D E	N FK MID FABIUS RV	3B0801J
NE	SCOTLAND	RT H E	S WYACONDA RVR	3B0801B
NE	SHELBY	RTTS	SALT RVR	3B0801L
KC	CASS	MO 2 E	GRAND RVR	4B0802B
KC	CASS	MO7S	BR	4B0801I
KC	CASS	RT B E	KNOB CR	4B0802C
KC	CASS	RT O S	GRAND RVR	4B0802B
KC	CASS	RTOS	OWENS CR	4B0802E
KC	CASS	RTOS	PONEY CR	4B0802B
KC	CASS	RT W E	GRAND RVR	4B0802E
KC	CASS	RT Z S	CLEAR CR	4B0802E
KC	CLAY	MO 10 W	US 69	4B0801J
KC	CLAY	MO 92 E	FIRST CR	4B0801M
KC	CLAY	RT CC E	CLEAR CR	4B0801B
KC	CLAY	US 69 S	BR WILLIAMS CR	4B0801I

Table 4-2 Modified Design-Bid-Build Projects Awarded

District	County	Route	Feature_Intersected	Job No
KC	JACKSON	BLUE RIDGE BLVD N	MO 350	4B0802H
KC	JACKSON	MO 150 E	E BR BIG CR	4B0802G
KC	JACKSON	MO7S	BIG ROCK CR	4B0802G
KC	JACKSON	OR 71 S	BR	4B0802D
KC	JACKSON	RT W E	UP RR	4B0802F
KC	JACKSON	RT W W	UP RR	4B0802F
KC	JOHNSON	RTBS	BIG CR	4B0801L
KC	JOHNSON	RT OO E	HONEY CR	4B0801F
KC	JOHNSON	RT ZZ S	PANTHER CR	4B0801F
KC	LAFAYETTE	MO 13 S	DAVIS CR	4B0801N
KC	LAFAYETTE	RTOS	KCS RR	4B0801N
KC	LAFAYETTE	US 24 E	BIG SNI-A-BAR CR	4B0801O
KC	LAFAYETTE	US 24 E	LIT SNI-A-BAR CR	4B0801O
KC	PETTIS	RTES	BASIN FK	5B0801D
KC	PETTIS	RTES	FLAT CR	5B0801D
KC	PETTIS	RTHS	MUDDY CR	5B0801D
KC	PETTIS	RT Y E	MUDDY CR	5B0801D
KC	PETTIS	US 65 N	HEATHS CR	5B0801O
KC	PETTIS	US 65 S	CEDAR CR	5B0801O
KC	PETTIS	US 65 S	HEATHS CR	5B0801O
KC	PLATTE	RTBS	PLATTE RVR	4B0801M
KC	PLATTE	RT E E	PLATTE RVR	4B0801E
KC	PLATTE	RT H N	IS 29	4B0801C
KC	PLATTE	RT V S	JORDAN BR	4B0801B
KC	RAY	MO 10 E	FISHING RVR	4B0801J
KC	RAY	RT H E	WILLOW CR	4B0801E
KC	SALINE	MO 127 S	BLACKWATER RVR	2B0801C
KC	SALINE	MO 127 S	KCS RR	2B0801F
KC	SALINE	MO 127 S	SALT FK CR	2B0801C
KC	SALINE	RT AC S	PIERRE FLECHE CR	2B0801I

Table 4-2 Modified Design-Bid-Build Projects Awarded

District	County	Route	Feature_Intersected	Job No
KC	SALINE	RT F E	EDMONDSON CR	2B0801D
KC	SALINE	RT TT S	SLOUGH CR	2B0801D
KC	SALINE	RT VV S	BRUSHY CR	2B0801G
KC	SALINE	RT YY S	FINNEY CR	2B0801C
CE	BOONE	MO 124 E	PERCHE CR	5B0801J
CE	BOONE	RTFS	SUGAR CR	5B0801F
CE	BOONE	RT NN S	PERCHE CR	5B0801J
CE	BOONE	US 40 E	IS 70	5B0801I
CE	CALLAWAY	MO 94 E	AUXVASSE CR	5B0801M
CE	CALLAWAY	RT D S	IS 70	5B0801B
CE	CALLAWAY	RT E E	FOUR MILE BR	5B0801E
CE	CALLAWAY	RTJS	IS 70	5B0801B
CE	CALLAWAY	RT JJ S IS 70		5B0801B
CE	CALLAWAY	RT M S	RT M S IS 70	
CE	CALLAWAY	RT Z S	IS 70	5B0801L
CE	CALLAWAY	US 63 N	CEDAR CREEK	5B0801H
CE	COOPER	MO 179 S	IS 70	5B0801C
CE	COOPER	MO 41 S	IS 70	5B0801C
CE	COOPER	MO 5 S	IS 70	5B0801C
CE	COOPER	RT BB S	HARLAN BR	5B0801F
CE	COOPER	RT M S	CHOUTEAU CR	5B0801G
CE	CRAWFORD	RT M S	MERAMEC RVR	9B0801B
CE	HOWARD	RT W E	MONITEAU CR	2B0801D
CE	LACLEDE	RT A S	IS 44	8B0801E
CE	MONITEAU	RT D S	MONITEAU CR	5B0801E
CE	MORGAN	RT D S	RICHLAND CR	5B0801N
CE	MORGAN	RT HH E	SMITH FK CR	5B0801E
CE	PHELPS	RT K E	SPRING CR	9B0801D
CE	PHELPS	RT M E	CORN CR	9B0801D
CE	WASHINGTON	MO 185 S	INDIAN CR	9B0801B

Table 4-2 Modified Design-Bid-Build Projects Awarded

District	County	Route	Feature_Intersected	Job No
CE	WASHINGTON	RT U S	BIG RVR	9B0801E
CE	WASHINGTON	RT W S	BRAZIL CR	9B0801F
SL	FRANKLIN	IS 44 E	RT O, PIN OAK CR	6B0801E
SL	FRANKLIN	IS 44 W	RT O, PIN OAK CR	6B0801E
SL	FRANKLIN	RTCS	BOEUF CR	6B0801L
SL	FRANKLIN	RT PP S	HOOSIER CR	6B0801C
SL	JEFFERSON	IS 55 N	CST HILLSBORO RD, BNSF R	6B0801H
SL	JEFFERSON	IS 55 N	ISLE DUBOIS CR	6B0801B
SL	JEFFERSON	IS 55 N	US 61	6B0801B
SL	JEFFERSON	IS 55 S	CST HILLSBORO RD, BNSF R	6B0801H
SL	JEFFERSON	IS 55 S	ISLE DUBOIS CR	6B0801B
SL	JEFFERSON	IS 55 S	US 61	6B0801B
SL	JEFFERSON	MO 141 S	MO 21	6B0801I
SL	JEFFERSON	MO 30 W	DULIN CR	6B0801D
SL	JEFFERSON	RT V S	JOACHIM CR	6B0801G
SL	JEFFERSON	RT Y S	DRY CR	6B0801G
SL	ST. CHARLES	RT B E	DARDENNE CR	6B0801J
SL	ST. LOUIS	OR 270 E	COLDWATER CR	6B0801K
SW	BARTON	MO 126 E	N FK SPRING RVR	7B0801S
SW	BARTON	US 71 N	BNSF RR	7B0801K
SW	BATES	RT D E	STEWART CR	7B0801B
SW	BATES	RTNS	DOUBLE BR	7B0801R
SW	BATES	US 71 N	MIAMI CR	7B0801H
SW	BATES	US 71 N	MO 52, MO 52, OR 71	7B0801H
SW	BATES	US 71 S	MO 52, MO 52, MO 52	7B0801H
SW	BENTON	RT C E	BRUSH CR	5B0801D
SW	DADE	RT N S	FK OF MUDDY CR	7B0801E
SW	DADE	RT O E	TURNBACK CR	7B0801C
SW	DADE	RT U E	BIG SAC RVR	7B0801M
SW	DADE	RT Z E	GLASS HOLLOW BR	7B0801D

Section 4 SAS - 27

Table 4-2 Modified Design-Bid-Build Projects Awarded

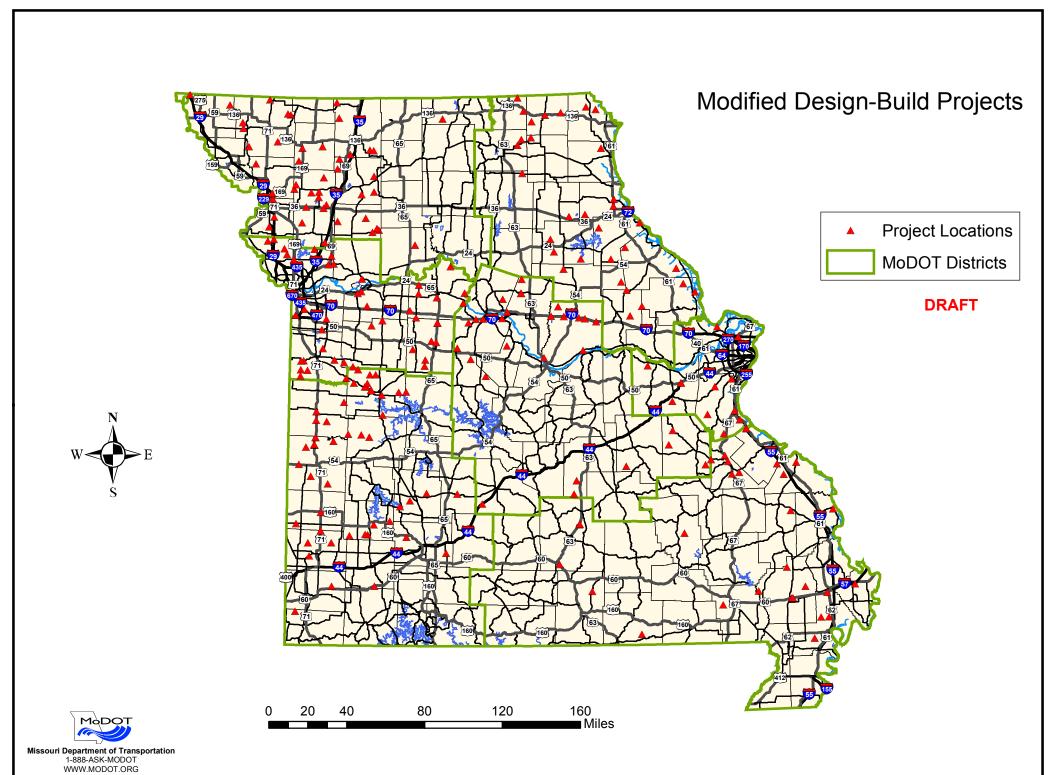
District	County	Route	Feature_Intersected	Job No
SW	DADE	RT Z E	LIMESTONE CR	7B0801D
SW	DALLAS	MO 32 E	MO 32 E NIANGUA RVR	
SW	GREENE	MO 125 S	JAMES RVR	8B0802B
SW	GREENE	RT UU S	CLEAR CR	8B0801D
SW	HENRY	MO 7 N	FIELDS CR	4B0801H
SW	HENRY	MO 7 N	FIELDS CR OVRFL	4B0801H
SW	HENRY	MO 7 S	BIG CR OVRFL	4B0801H
SW	HENRY	MO 7 S	BIG RVR	4B0801H
SW	HENRY	MO 7 S	DEER CR	4B0801H
SW	HENRY	RT C E	BARKER CR	4B0801K
SW	HENRY	RT K S	S GRAND RVR	4B0801L
SW	HENRY	RT M E	HONEY CR	4B0801I
SW	HENRY	RT N E	BIG CR	4B0801L
SW	HENRY	RT N E	HONEY CR	
SW	HENRY	RTOS	HONEY CR	
SW	HENRY	RT Z E	BIG OTTER CR	4B0801K
SW	JASPER	MO 171 N	MNA RR	7B0801N
SW	JASPER	RT BB S	DEER CR	7B0801O
SW	JASPER	RTOS	BUCK BR	7B0801E
SW	JASPER	US 71 S	COON CR	7B0801K
SW	JASPER	US 71 S	MNA RR	7B0801K
SW	LAWRENCE	US 60 E	CRD 1150, SPRING RVR	7B0801P
SW	MCDONALD	RT B E	BUFFALO CR	7B0801Q
SW	NEWTON	RT W S	SHOAL CR	7B0801C
SW	POLK	MO 123 S	LIT SAC RVR	8B0801C
SW	POLK	RT AA S	HOMINY CR	8B0801B
SW	POLK	RTTE	BEAR CR	8B0801C
SW	ST. CLAIR	RT B E	CAMPBELL BR	7B0801D
SW	ST. CLAIR	RT B E	LIT MONEGAW CR	7B0801G
SW	ST. CLAIR	RT B E	MONEGAW CR	7B0801G

Table 4-2 Modified Design-Bid-Build Projects Awarded

District	County Route		Feature_Intersected	Job No
SW	VERNON	RT DD E	CLEAR CR	7B0801L
SW	VERNON	RT F E	LIT DRYWOOD CR	7B0801L
SW	VERNON	RT H E	MARMATON RVR	7B0801L
SW	VERNON	RTMS	LADIES BR	7B0801B
SW	VERNON	RT WW S	TOWNSEND SLU	7B0801F
SW	VERNON	US 71 N	LIT OSAGE RVR	7B0801J
SW	VERNON	US 71 N	LIT OSAGE RVR	7B0801J
SW	VERNON	US 71 N	LIT OSAGE RVR	7B0801J
SW	VERNON	US 71 N	MNA RR	7B0801I
SW	VERNON	US 71 S	MNA RR	7B0801I
SE	BOLLINGER	RT B S	LITTLE MUDDY CR	0B0801G
SE	BUTLER	RT 142	MAIN DRAINAGE DITCH	5B0800
SE	BUTLER	RT TT S	TEN MILE CR	0B0801B
SE	CAPE GIRARDEAU	MO 177 S	INDIAN CR	0B0801E
SE	HOWELL	MO 17 S	ELEVEN POINT RVR	9B0801C
SE	MISSISSIPPI	RT UU S	IS 57	0B0801I
SE	NEW MADRID	RT EE E	LIT RVR DTCH #29	0B0801G
SE	NEW MADRID	RT W E	DRAIN DTCH #45	0B0801G
SE	NEW MADRID	RT W E	LIT RVR DTCH	0B0801G
SE	NEW MADRID	US 60 W	BNSF RR	0B0801K
SE	OREGON	RT E S	LOUSE CR	9B0801F
SE	PERRY	MO 51 S	BOIS BRULE CR	0B0801H
SE	PERRY	RT N E	GOOSE CR	0B0801F
SE	REYNOLDS	RT O E	HARRISON BR	9B0801C
SE	ST. FRANCOIS	MO 8 E	BIG RVR	0B0801C
SE	ST. FRANCOIS	RT F E	WOLF CR	0B0801D
SE	ST. FRANCOIS	RT O E	KOEN CR	0B0801D
SE	ST. FRANCOIS	US 67 N	BIG RVR	0B0801D
SE	ST. FRANCOIS	US 67 N	ST FRANCIS RVR	0B0801D
SE	STE. GENEVIEVE	RT N S	SALINE CR	0B0801E

Table 4-2 Modified Design-Bid-Build Projects Awarded

District	County	Route Feature_Intersected		Job No
SE	STODDARD	RT AE E	DRAIN DTCH #14	0B0801F
SE	STODDARD	RT BB S	MAIN DRAIN DTCH DI	0B0801F
SE	STODDARD	RTNS	CASTOR RVR	0B0801J
SE	STODDARD	US 60 W	UP RR	5B0801L
SE	TEXAS	US 60 E	BEELER CR	9B0801I
SE	TEXAS	US 63 S	ARTHUR CR	9B0801H



Other Transportation Modes RSMo 21.795.2(3)

Introduction

The information in this section is in accordance with the highlighted portion in the following section of the reporting statute. "(3) The proposed allocation and expenditure of moneys and the proposed work plan for the current fiscal year, at least the next four years, and for any period of time expressed in any public transportation plan approved by either the general assembly or by the voters of Missouri. This proposed allocation and expenditure of money shall include the amounts of proposed allocation and expenditure of moneys in each of the categories listed in subdivision (1) of this subsection; …" Section 21.795.2(3), RSMo (A.L. 2009 HB 795) (emphasis added).

It's not just about highways and bridges anymore! The 2013-2017 Statewide Transportation Improvement Program for MoDOT incorporates data on aviation, rail, water, and transit modes. With these measures the STIP provides a complete image of transportation programs administered by MoDOT. However, unlike highways, MoDOT does not own or operate any non-highway transportation facility. This requires in-depth coordination with local officials, normally a city or county government. The STIP is included in the first part of section 3 to implement the requirements of RSMo 21.795.2(3).

During fiscal year 2012, \$61.5 million in capital, maintenance, and operating assistance was administered by MoDOT to aviation, rail, water, and transit facilities. The funding sources came from a variety of federal and state government entities. This amount does not include local funding because it rarely passes through MoDOT. In addition, the local amount shown on the attached overview sheet reflects only that of the local match, which is required for federal/state grants. The overview does not mirror that of the total local amount expended, as it is usually significantly higher.

During FY 2012, 43 highway/rail crossings were equipped or upgraded with motorist warning systems and 8 crossings were closed. MoDOT has partnered with railroads to complete "corridor projects" whereas crossings on 50-75 mile sections of track are evaluated at one time for possible improvements. This also allows for greater financial participation from railroads.

Improvements include \$7.9 million for the state's share of Amtrak funding for operations and railroad station upgrades. Waterways funding included \$884,000 for operating and capital grants to 14 public port authorities, one port commission, and assistance for two river ferry systems.

Just over \$16 million in state and federal aviation funding was provided to develop and preserve Missouri's system of 111 general aviation airports. The Federal Aviation Administration administers funding and works directly with commercial passenger airports such as Lambert Airport in St. Louis. MoDOT completed four airfield capital improvement projects while three airfield pavement maintenance projects were fulfilled. Additionally, funds were provided to help operate three air traffic control towers.

MoDOT procured 249 new vehicles for rural and urban public transportation providers. Nearly \$561,000 in state transit operating assistance supported more than 63 million passenger trips

statewide. State aid was made available to 170 non-profit transportation providers and specialized organizations serving the elderly or disabled.

Multimodal Operations is the only area of MoDOT that administers programs funded with state general revenue. This funding has been uncertain and not a reliable source of funds to keep up with the pace of needs. There has been little increase in federal funding for rural transit and aviation programs. Significant improvement depends on establishing a more substantial, dependable, and consistent source of funding for the other modes.

OVERVIEW OF MULTIMODAL OPERATIONS PROGRAM EXPENDITURES

FY 2012 Cash Expenditures

	FEDERAL		STAT State	E ,		ROAD	LOCAL	TOTAL
	(\$)	Aviation Trust Fund (\$)	Transportation Fund (\$)	General Revenue (\$)	Grade Crossing (\$)	(\$)	(\$)	(\$)
AVIATION	(17	(.,	(1)	(' '	(.,	(.,	(1)	(.,
FAA State Block Grant	14,637,426						1,626,381	16,263,807
FAA System Plan	323,892	17,055					, ,	340,947
Small Community Air Service Develop Prog	58,643	15,080					1,675	75,398
State Airport Capital	,	1,211,692					134,632	1,346,324
Improvement/Maintenance							ŕ	, ,
RAILROADS								
Passenger Rail				7,900,000				7,900,000
High-speed Rail Corridor	404,295			, ,				404,295
High-speed Rail Corridor(ARRA)	399,379							399,379
Hwy. /Railroad Safety Funds	2,434,844							2,434,844
Grade Crossing Safety	,				1,903,847			1,903,847
Transit					,			, ,
FTA-Section 5303	5,410,541						1,352,635	6,763,176
FTA-Section 5309	4,668,418						1,167,105	5,835,523
FTA-Section 5310	810,098						202,525	1,012,623
FTA-Section 5311	13,625,432						12,143,758	25,769,190
FTA-Section 5311-ARRA	2,245,251							2,245,251
FTA-Section 5316	1,314,817						1,314,817	2,629,634
FTA-Section 5317	255,104						255,104	510,208
State Operating Assistance			560,875					560,875
Missouri Elderly and Handicapped			1,274,478	1,158,305				2,432,783
Transportation Assistance Program								
Waterways								
Administrative Port Program			359,747					359,747
Capital Improvement Program				97,767				97,767
Ferryboat Program						176,000		176,000
Maritime Agreement	250,277							250,277
TOTAL	46,838,417	1,243,827	2,195,100	9,156,072	1,903,847	176,000	18,198,632	79,711,895

Multimodal Operations

The Multimodal Operations Division performs statewide planning; grant administration, and technical assistance, in the areas of aviation, railroads, transit, freight development and waterways. In addition, MoDOT does have regulatory responsibility over railroads.

This section begins with an estimated financial summary for the next five state fiscal years. Financial information for fiscal year 2013 is based on the best available information. Changes in any fiscal year may occur depending on the availability of state, federal or local funds; federal or state laws and regulations; local goals and objectives; or unforeseen changes in planning variables.

Program descriptions, funding priorities and associated projects are described within the appropriate modal area of responsibility. The programs and projects identified in this section are based on the best information available at the time of printing. Projects that exceed the estimated cost by 10 percent or \$75,000 will be brought to the Missouri Highways and Transportation Commission (MHTC) for approval, except as prescribed in federally funded program guidelines. MoDOT will handle lesser amounts. The inclusion of any specific project in this section does not constitute final approval of or the commitment of any funds by the Missouri Highways Transportation Commission.

Multimodal Operations Estimated Financial Summary – FY 2013-2017

		STATE FISCAL YEAR PROJECT BUDGETING				
		7/2012-	7/2013-	7/2014-	7/2015-	7/2016-
		6/2013	6/2014	6/2015	6/2016	6/2017
STAR Fund	State Cost	500,000	500,000	500,000	500,000	500,000
STAR Fulld	Total	500,000	500,000	500,000	500,000	500,000
A	Federal Cost	27,027,974	22,329,653	24,344,474	23,725,974	20,494,874
Aviation Program	State Cost	5,955,000	9,030,800	6,894,750	5,360,500	5,739,500
	Total	32,982,974	31,360,453	31,239,224	29,086,474	26,234,374
Railroad Program	State Cost	8,500,000	8,600,000	8,800,000	9,000,000	9,200,000
State Supported Passenger Rail Service	Total	8,500,000	8,600,000	8,800,000	9,000,000	9,200,000
Railroad Program	State Cost	125,000	125,000	125,000	125,000	125,000
Amtrak Advertising	Total	125,000	125,000	125,000	125,000	125,000
Railroad Program	State Cost	25,000	25,000	25,000	25,000	25,000
Station Improvements	Total	25,000	25,000	25,000	25,000	25,000
Railroad Program	State Cost	3,145,671	4,071,500	837,000	70,000	70,000
Rail Crossing Safety Program	Federal Cost	12,697,686	16,286,000	3,348,000	280,000	280,000
	Total	15,843,357	20,357,500	4,185,000	350,000	350,000
Railroad Program	Federal Cost	2,000,000	2,000,000	2,000,000	2,000,000	2,000,000
High Speed Rail Corridor Planning	Total:	2,000,000	2,000,000	2,000,000	2,000,000	2,000,000
Transit Program – FTA	Federal Cost	1,390,000	1,390,000	1,390,000	1,390,000	1,390,000
Section 5303 and 5305	Total	1,390,000	1,390,000	1,390,000	1,390,000	1,390,000
Transit Program – FTA	Federal Cost	300,000	300,000	300,000	300,000	300,000
Section 5304	Total	300,000	300,000	300,000	300,000	300,000
	Federal Cost	58,800,000	58,800,000	58,800,000	58,800,000	58,800,000
Transit Program – FTA	State Cost	400,000	400,000	400,000	400,000	400,000
Section 5307	Total	59,200,000	59,200,000	59,200,000	59,200,000	59,200,000
Transit Program – FTA	Federal Cost	10,000,000	10,000,000	10,000,000	10,000,000	10,000,000
Section 5309	Total	10,000,000	10,000,000	10,000,000	10,000,000	10,000,000
Transit Program – FTA	Federal Cost	2,850,000	2,850,000	2,850,000	2,850,000	2,850,000
Section 5310	Total	2,850,000	2,850,000	2,850,000	2,850,000	2,850,000

		STATE FISCAL YEAR PROJECT BUDGETING				
		7/2012-	7/2013-	7/2014-	7/2015-	7/2016-
		6/2013	6/2014	6/2015	6/2016	6/2017
Transit Program – FTA	Federal Cost	14,000,000	14,000,000	14,000,000	14,000,000	14,000,000
Section 5311	State Cost	100,000	100,000	100,000	100,000	100,000
Section 3311	Total	14,100,000	14,100,000	14,100,000	14,100,000	14,100,000
Transit Program – FTA	Federal Cost	210,000	210,000	210,000	210,000	210,000
Section 5311 (b)	Total	210,000	210,000	210,000	210,000	210,000
Transit Program – FTA	Federal Cost	1,575,000	1,575,000	1,575,000	1,575,000	1,575,000
Section 5316	Total	1,575,000	1,575,000	1,575,000	1,575,000	1,575,000
Transit Program – FTA	Federal Cost	800,000	800,000	800,000	800,000	800,000
Section 5317	Total	800,000	800,000	800,000	800,000	800,000
Transit Program	State Cost	2,500,000	2,500,000	2,500,000	2,500,000	2,500,000
MEHTAP	Total	2,500,000	2,500,000	2,500,000	2,500,000	2,500,000
Waterways Program	State Cost	3,675,747	3,690,000	3,538,000	3,606,000	3,723,000
Administrative Port	Total	3,675,747	3,690,000	3,538,000	3,606,000	3,723,000
TOTAL	Federal Total	122,282,645	118,326,153	117,106,474	115,930,974	112,699,874
TOTAL	State Total	34,294,433	41,256,800	26,230,750	21,686,500	22,382,500
	Total	156,577,078	159,582,953	143,337,224	137,617,474	135,082,374

State Transportation Assistance Revolving Fund

In 1996, Senate Bill 780 established the State Transportation Assistance Revolving Fund, and an initial appropriation of \$2.5 million was made in 1997. Provisions are contained in state statute 226.191. The Missouri Highways and Transportation Commission administers the fund, which assists political subdivisions or not-for-profit organizations in the development of non-highway related transportation facilities. This includes aviation, rail, water, freight or mass transit facilities. Funds cannot be used for operating expenses or for the construction or maintenance of state highways. The following are the specific eligibility requirements:

- The planning, acquisition, development and construction of facilities for transportation by air, water, rail, freight or mass transit;
- The purchase of vehicles for the transportation of elderly or handicapped persons; or
- The purchase of rolling stock for transit purposes.

Applications are received at any time; however, they are reviewed twice a year on March 1 and September 1. Loans are awarded based on the type of project, the benefit to the public, the financial viability and the local sponsor's willingness and ability to complete the project. Loan repayments and any interest earned go back into the fund for additional transportation projects. Since its inception, this program has been primarily used to help local public airports finance improvements not eligible for federal or state grant programs. This includes a number of T-hangar, terminal building and fuel facility projects. The program also assisted in financing a multimodal facility in St. Louis to bring together passenger rail, MetroLink and public transit modes.

Aviation

<u>Grant Program Funding</u> - Aviation grant programs assist eligible sponsors in the planning, purchase, construction, maintenance and improvement of airports.

Federal funding is appropriated by the U.S. Congress through the Federal Airport Improvement Program and provides up to 90 percent of eligible project costs. Missouri is one of ten states currently participating in the State Block Grant Program under which MoDOT administers federal aviation funding to general aviation airports. The FAA programs and administers federal funding to the larger airports with commercial passenger service over 10,000 annual passenger enplanements.

There is a significant amount of uncertainty associated with federal aviation funding. Notification of the amount to be received and the actual transfer of funds often do not occur until several months into the federal fiscal year. Also, programs such as the non-primary airport entitlement program can significantly impact funding available for MoDOT programming, but it is only implemented if Congress appropriates funding above a threshold level. There are currently 70 airports participating in this entitlement program. Eligible airports may receive federal funding of up to \$150,000 annually. MoDOT is basically a pass-through agency for the non-primary airport entitlement program. Current federal legislation for the extension of the non-primary entitlement program expires in 2016. There are also opportunities for additional federal funding through discretionary grants. MoDOT staff will continue to aggressively pursue this additional funding whenever possible.

State funding comes from the State Aviation Trust Fund, which derives its revenue from a portion of the state sales tax on jet fuel and a 9-cent per gallon tax on aviation gasoline. On state/local projects, the state can provide up to 90 percent of eligible project costs. The state can also provide up to 50 percent of the local share on federally funded projects. Safety-related equipment and services do not require cost sharing.

<u>Project Priorities</u> - The primary sources for prioritizing airport projects are the FAA National Plan of Integrated Airport Systems, MoDOT State Airport System Plan, and coordination with East-West Gateway Council of Governments and Mid-America Regional Council. The National Plan of Integrated Airport Systems establishes basic criteria for airports to be eligible for federal aviation funds. The State Airport System Plan is a working document updated regularly to reflect current activity levels and changes to airport facilities and air navigation aids.

Project applications are reviewed and funds are distributed based on an established priority system that considers items such as the number of based aircraft, activity levels and the type of project requested. Other factors considered are the political subdivision's willingness and ability to complete the project, commitment of local matching funds, prior maintenance and support of the airport, and aviation staff knowledge of airport needs. While this part is subjective, it is based upon facts and experience.

LOCATION	MoDOT DISTRICT	PROJECT DESCRIPTION	7/2012- 6/2013	7/2013- 6/2014	7/2014- 6/2015	7/2015- 6/2016	7/2016- 6/2017
Aurora	sw	Construct new terminal apron with t-hangar taxilanes		1,050,000			
Bolivar	SW	Acquire land for runway extension					1,000,000
Boonville	CD	Construct runway extension and partial parallel taxiway		1,820,000			
Butler	SW	Land acquisition					260,000
Butler	SW	AWOS					300,000
Camdenton	SW	Taxilane reconstruction		370,000			
Camdenton	SW	Land acquisition for partial parallel taxiway		600,000			
Cape Girardeau	SE	Operate air traffic control tower	167,000	167,000	167,000	167,000	167,000
Cape Girardeau	SE	Rehabilitate taxiway A			2,300,000		
Cape Girardeau	SE	Construct air rescue fire-fighting (ARFF) access road				750,000	
Cape Girardeau	SE	Acquire snow removal equipment	175,000				
Cape Girardeau	SE	Construct T-hangar taxi lanes		400,000			
Cape Girardeau	SE	Acquire air rescue fire-fighting (ARFF) vehicle		500,000			
Caruthersville	SE	Construct hangar taxilanes	300,000				
Charleston/Mississippi	SE	Overlay runway			650,000		
Columbia	CD	Apron and taxilane rehabilitation			350,000		
Cuba	SE	Land acquisition			500,000		
Doniphan	SE	Airport layout plan					70,000
El Dorado Springs	SW	Airfield pavement maintenance and rehab	500,000				
Excelsior Springs	KC	Runway pavement maintenance					180,000
Farmington	SE	Acquire land for runway extension					1,302,179
Fredericktown	SE	Runway pavement maintenance	900,000				

LOCATION	M ₀ DOT DISTRICT	PROJECT DESCRIPTION	7/2012- 6/2013	7/2013- 6/2014	7/2014- 6/2015	7/2015- 6/2016	7/2016- 6/2017
				0/2014	0/2015	0/2010	0/2017
Gideon	SE	Airfield pavement rehab	750,000				
Harrisonville	KC	Acquire land for runway extension				5,300,000	
Houston	SE	Taxilanes				470,000	
Jefferson City	CD	Operate air traffic control tower	100,000	100,000	100,000	100,000	100,000
Jefferson City	CD	Construct taxiway B	3,340,000				
Jefferson City	CD	Pavement maintenance			1,600,000		
Jefferson City	CD	Acquire snow removal equipment			187,500		
Joplin	SW	Operate air traffic control tower	40,000	40,000	40,000	40,000	40,000
Joplin	SW	Rehabilitate apron	500,000				
Kennett	SE	Install AWOS		300,000			
Kirksville	NE	Airport entrance road and parking lot	350,000				
Kirksville	NE	Apron rehabilitation			1,200,000		
Kirksville	NE	Upgrade runway lights (HIRL)		600,000			
Kirksville	NE	Acquire snow removal equipment				700,000	
Lamar	SW	Construct new runway, connecting taxiways; and obstruction removal	4,000,000				
Lebanon	SW	Acquire land For runway extension		1,900,000			
Lebanon	SW	Construct runway extension and parallel taxiway			5,000,000		
Lee's Summit	KC	Acquire land for runway extension (Phase 2)	4,325,000				
Lee's Summit	KC	Grade runway extension (A2, B1, BC10, BC12 only)		4,000,000			
Lee's Summit	KC	Grade runway extension and taxiway (A1, A2, BC11, BC13, E1)			4,000,000		
Lewis County	NE	AWOS		300,000			
Macon	NE	Rehab, extend and widen runway (Phase 2)	3,800,000				
Macon	NE	Gas line relocation and associated grading	800,000				

LOCATION	MoDOT DISTRICT	PROJECT DESCRIPTION	7/2012- 6/2013	7/2013- 6/2014	7/2014- 6/2015	7/2015- 6/2016	7/2016- 6/2017
Malden	SE	Install runway 18/36 REILs, PAPIs and rehab edge lights				760,000	
Maryville	NW	Pavement maintenance		200,000			
Memphis	NE	Runway rehabilitation	1,100,000				
Memphis	NE	Expand apron; Construct taxilanes					400,000
Mexico	NE	Relocate runway 6 end			300,000		
Moberly	NE	Runway 5/23 pavement rehabilitation					1,056,000
Monett	SW	AWOS		300,000			
Mosby	KC	Pavement maintenance		400,000			
Mosby	KC	Construct T-hangar taxilanes					520,000
Mount Vernon	SW	Airport layout plan			60,000		
Mountain View	SE	Rehab runway				1,100,000	
New Madrid County	SE	Acquire land and obstruction removal for runway extension		300,000			
New Madrid County	SE	Extend runway and construct partial parallel taxiway			1,200,000		
Perryville	SE	Runway safety area grading & runway lights		1,462,179			
Perryville	SE	AWOS					300,000
Poplar Bluff	SE	T-hangar pavement maintenance; Improve drainage		210,000			
Poplar Bluff	SE	Apron rehabilitation			850,000		
Rolla	CD	Pavement maintenance		800,000			
Rolla	CD	Construct hangar taxilanes					360,000
Salem	SE	Land acquisition and obstruction removal		400,000			
Sedalia	CD	Reconstruct runway 18/36			5,000,000		
Sikeston	SE	Apron expansion		800,000			
Spirit of St. Louis	SL	Land acquisition	1,675,000				
Spirit of St. Louis	SL	Land acquisition				1,675,000	

LOCATION	MoDOT DISTRICT	PROJECT DESCRIPTION	7/2012- 6/2013	7/2013- 6/2014	7/2014- 6/2015	7/2015- 6/2016	7/2016- 6/2017
Springfield/Bran Nat'l	SW	General aviation apron				5,000,000	
St. Joseph	NW	Taxiway rehab & apron; Taxiway expansion				1,900,000	
St. Joseph	NW	Construct air traffic control tower					5,000,000
St. Joseph	NW	Airport perimeter fencing					880,000
St. Louis-Lambert	SL	Apron reconstruction		5,000,000			
Statewide		Aircraft rescue fire-fighting (ARFF) training	50,000	50,000	50,000	50,000	50,000
Statewide		5010 airport inspections	53,000	53,000	53,000	53,000	53,000
Statewide		Automated weather observing system ongoing maintenance	75,000	75,000	75,000	75,000	75,000
Statewide		Non-primary airport entitlement program	10,257,193	9,423,860	10,590,527	10,257,193	10,757,193
Statewide		Scoping and design	500,000	500,000	500,000	500,000	500,000
Steele	SE	Runway Pavement Maintenance					110,000
Stockton	SW	Airport layout plan			50,000		
Stockton	SW	Runway safety area grading				400,000	
Sullivan	SL	Acquire land for runway protection zone				2,500,000	
Sullivan	SL	Pavement maintenance		200,000			
Taney County	SW	Rehabilitate runway lights	350,000				
Tarkio	NW	Pavement maintenance	200,000				
Tarkio	NW	Land acquisition & obstruction removal		175,000			
Thayer	SE	Runway Pavement Maintenance					125,000
Unionville	NE	Airfield pavement rehab	700,000				
Van Buren	SE	Airfield pavement rehab	720,000				
Warrensburg	NW	Extend runway 18/36					4,600,000
Warrensburg	NW	Runway 13/31 pavement maintenance					350,000
Washington Regional	NE	Land acquisition and obstruction removal					620,000

MISSOURI STATEWIDE TRANSPORTATION PROGRAM FY 2013- 2017 AVIATION PROGRAM

		AVIATION I ROO	IVAIVI				
LOCATION	M ₀ DOT DISTRICT	PROJECT DESCRIPTION	7/2012- 6/2013	7/2013- 6/2014	7/2014- 6/2015	7/2015- 6/2016	7/2016- 6/2017
Washington Regional	NE	T-hangar taxilanes				545,000	
Washington County	CD	Airport layout plan updates	150,000				
Waynesville	CD	GA apron rehab		1,100,000			
West Plains	SE	Reconstruct hangar area pavement	350,000				
West Plains	SE	Perimeter fencing		577,000			
West Plains	SE	Runway pavement maintenance		700,000			
TOTAL			36,227,193	34,873,039	34,823,027	32,342,193	29,175,372

Railroads

Missouri is located in the central corridors of the nation's railroad transportation system, with St. Louis and Kansas City being the second and third largest rail hubs in the nation, behind only Chicago, IL. Approximately 60 percent of the freight products entering Missouri, both raw materials and finished products, are moved into Missouri on the rail system. The rail system is also critical to the nation's passenger rail transportation and Missouri's passenger service between St. Louis and Kansas City.

The MoDOT Multimodal Division administers the state's railroad program. This program includes freight rail regulation, passenger rail, light rail safety regulation, highway/rail crossing safety, rail/highway construction, and railroad safety inspection and outreach.

<u>Passenger Rail</u> — Two round-trips per day are currently provided between St. Louis and Kansas City (*Missouri River Runner*), with stops in Kirkwood, Washington, Hermann, Jefferson City, Sedalia, Warrensburg, Lee's Summit and Independence. In FY 11, service was provided to more than 191,000 passengers. There is not a dedicated funding source for passenger rail. Passenger rail is subject to legislative general revenue appropriation each year.

The passenger rail route is owned and maintained by Union Pacific Railroad. MoDOT, Union Pacific Railroad, and Amtrak have focused recent attention on improving passenger train on-time performance through improved coordination, efficient dispatching, bottleneck removal and capacity enhancements.

Missouri has secured nearly \$50 million in Federal Railroad Administration funding to improve passenger rail services. These funds have leveraged nearly \$20 million in private investment. Projects funded target improvements in on-time performance and travel time reduction. Notable projects are a new Osage River Bridge, a universal crossover near Kirkwood, a third main line in St. Louis Terminal Railroad, a new approach to Merchant's Bridge, and upgrade 15 crossings. Projects are located along the state sponsored passenger rail line from St. Louis to Kansas City.

Missouri has also secured funding from the Federal Railroad Administration to purchase new train sets. Missouri was part of a multi-state competitive grant application to procure new train sets for Midwest passenger rail services. The four states will share the awarded \$268 million to buy new passenger cars and locomotives.

<u>Highway/Rail Crossing Safety Program</u> - There are approximately 3,800 public highway/rail crossings in Missouri. These crossings are evaluated and ranked annually according to a hazard exposure index which considers train traffic and speed, vehicle traffic and speed, crossing accident history, and sight distance. Each year, there are approximately \$5.9 million of FHWA Surface Transportation Program Safety Funds, and approximately \$1.2 million state funds from the state Grade Crossing Safety Account available to address safety issues at these crossings. The Grade Crossing Safety Account funds are created from a state motor vehicle licensing fee. On the average, highway/rail crossing projects cost \$200,000 - \$250,000, resulting in improvement to approximately 30 to 35 crossings per year. Project improvements typically include the installation of railroad crossing signal devices, and may vary in scope and completion dates depending on funding availability and programming

restrictions each fiscal year. Project completion typically takes one year. Since 1976, this program has resulted in an 81 percent decrease in crashes; a 76 percent decrease in fatalities; and an 83 percent decrease in injuries.

Railroad Acronyms

AM Arkansas and Missouri Railroad Company

BGKX Belton-Grandview Railway

BJN Burlington Junction Switching Railroad

BSR Branson Scenic Railway BNSF BNSF Railway Company

CMR Central Midland Railway Company
COLT Columbia Terminal Railroad Company

DM&E Dakota, Minnesota & Eastern Railroad Corporation

KAW Kaw River Railroad

KCS Kansas City Southern Railway Company KCT Kansas City Terminal Railway Company

MRS Manufacturers' Railway Company

MNA Missouri & Northern Arkansas Railroad Company

NS Norfolk Southern Railway Company

OVA Ozark Valley Railroad

SLIM St. Louis Iron Mountain Railroad

SE SEMO Port Railroad, Inc.

TRRA Terminal Railroad Association of St. Louis

UP Union Pacific Railroad Company

MISSOURI STATEWIDE TRANSPORTATION PROGRAM FY 2013- 2017 PASSENGER RAIL AND HIGHWAY/RAIL CROSSING SAFETY PROGRAM

MoDOT T/2012- 7/2013- 7/2014- 7/2015- 7/2016-									
LOCATION	DISTRICT	PROJECT DESCRIPTION	6/2013	6/2014	6/2014-	6/2016	6/2016-		
St. Louis to Kansas City State Supported Passenger Rail Service Amtrak (National Railroad Passenger Corporation)	KC,CD,STL	Continue operation and provide equipment capital share cost of service between St. Louis-Kansas City (Missouri River Runner) trains	8,500,000	8,600,000	8,800,000	9,000,000	9,200,000		
St. Louis to Kansas City	110,02,512		0,500,000	0,000,000	0,000,000	2,000,000	<i>></i> ,200,000		
State Supported Passenger Rail Service Amtrak (National Railroad Passenger Corporation)	All	Advertising/promotional costs for the St. Louis - Kansas City corridor	125,000	125,000	125,000	125,000	125,000		
Missouri Amtrak passenger stations (Kansas City-Independence-Lee's Summit-Warrensburg Sedalia-Jefferson City-Hermann-Washington-Kirkwood		Station repairs/improvements to Missouri Amtrak passenger	120,000	120,000	120,000	120,000	120,000		
St. Louis-La Plata-Poplar Bluff)	KC,CD,STL	stations	25,000	25,000	25,000	25,000	25,000		
St. Louis to Kansas City Planning funds for high speed rail corridor	KC,CD,STL	Rail/highway crossing hazard elimination; feasibility study; environmental & preliminary engineering study; infrastructure improvements; equipment acquisition for St. Louis to Kansas City route	2,000,000	2,000,000	2,000,000	2,000,000	2,000,000		
60 th Ln – in Halls, Buchanan Co – BNSF DOT# 095 227F	NW	Install active warning devices			200,000				
Bethel Rd – near Halls, Buchanan Co – BNSF DOT# 095 228M	NW	Install active warning devices			200,000				
Cotton Wood Rd- near French, Buchanan Co-BNSF DOT# 095 230N	NW	Install active warning devices			200,000				
Pettit St – near French, Buchanan Co – BNSF DOT# 095 232C	NW	Install active warning devices			200,000				
Prairie Rd – near Forbes, Holt Co – BNSF DOT# 070 160E	NW	Install active warning devices, close one crossing	325,000						
Route O – near Forbes, Holt Co – BNSF DOT# 070 158D	NW	Upgrade active warning devices	200,000						

LOCATION	MoDOT DISTRICT	PROJECT DESCRIPTION	7/2012- 6/2013	7/2013- 6/2014	7/2014- 6/2015	7/2015- 6/2016	7/2016- 6/2017
Route C – near Spickard, Grundy Co – UP DOT# 605 650E	NW	Upgrade active warning devices		200,000			
Route D – near Persons, Carroll Co – BNSF DOT# 068 811P	NW	Upgrade active warning devices		200,000			
Rt 139 – near Powersville, Putnam, Co – DME DOT# 375 644N	NW	Upgrade active warning devices		200,000			
Rt F – near Jamesport, Grundy Co – UP DOT# 605 598C	NW	Install active warning devices		250,000			
Rt T – near Forbes, Holt, Co – BNSF DOT# 078 379H	NW	Upgrade active warning devices		200,000			
Diamond Ln – near Fortescue, Holt, Co – BNSF DOT# 083 706B	NW	Upgrade active warning devices		200,000			
Banner Ln – near Gibbs, Adair Co – BNSF DOT# 005 081U	NE	Install active warning devices			200,000		
Indiana Pl – near La Plata, Macon Co – BNSF DOT# 005 092G	NE	Install active warning devices			200,000		
Route B – near Rush Hill, Audrain Co – KCS DOT# 293 315L	NE	Upgrade active warning devices		200,000			
Paris Gravel Rd – near Hannibal, Ralls Co – NS DOT# 480 623G	NE	Upgrade active warning devices		200,000			
Rt EE – near Hunnewell, Monroe Co – BNSF DOT# 072 697Y	NE	Upgrade active warning devices		200,000			
CR 935 - near Thompson, Audrain Co – NS DOT# 483 646Y	NE	Install active warning devices		200,000			
Main St – near Thompson, Audrain Co – NS DOT# 483 648M	NE	Upgrade active warning devices		200,000			
Monroe City, Monroe Co - BNSF	NE	7 crossing projects					
Oak St – DOT# 072 691H		Upgrade active warning devices	338,049				
Chestnut St – DOT# 072 690B		Close crossing					
Vine St – DOT# 072 689G		Upgrade active warning devices	105,960				
Main St – DOT# 072 688A		Upgrade active warning devices	325,408				
Washington St – DOT# 072 687T		Upgrade active warning devices	407,208				
E Border St – DOT# 072 686L		Upgrade active warning devices	243,232				

LOCATION	MoDOT DISTRICT	PROJECT DESCRIPTION	7/2012- 6/2013	7/2013- 6/2014	7/2014- 6/2015	7/2015- 6/2016	7/2016- 6/2017
County Line Rd – DOT# 072 783V		Upgrade active warning devices	200,000				
Rt 151 - in Madison, Monroe, Co - NS	NE	Upgrade active warning device & close crossing		250,000			
DOT# 480 713F – Rt 151, upgrade							
DOT# 480 712Y - Main St, close crossing							
CR 12 – near Martinsburg, Montgomery Co – NS DOT# 483 617N	NE	Install active warning devices		200,000			
CR 116 – near Louisiana, Pike Co – BNSF DOT# 078 174P	NE	Install active warning devices		250,000			
Rt TT – near Ashburn, Pike Co – BNSF DOT# 078 173H	NE	Upgrade active warning devices		200,000			
CR 165 – near Ashburn, Pike Co – BNSF DOT# 078 172B	NE	Close crossing		7,500			
CR 724 – near Benton City, Audrain CO – NS DOT# 483 627U	NE	Close crossing – build connecting road		300,000			
CR 725 – near Benton City, Audrain CO – NS DOT# 483 626M	NE	Install active warning devices		200,000			
Walnut St - Winfield, Lincoln Co – BNSF DOT# 072 871F	NE	Upgrade active warning devices		200,000			
Cherry St - Winfield, Lincoln Co – BNSF DOT# 072 870Y	NE	Upgrade active warning devices		200,000			
Taylor St - Alexandria, Clark Co – BNSF DOT# 078 379H	NE	Upgrade active warning devices		200,000			
Washington St - La Grange, Lewis Co – BNSF DOT# 063 911C	NE	Upgrade active warning devices		200,000			
Odell St - in Marshall, Saline Co – KCS DOT# 293 465U	KC	Upgrade active warning devices		180,000			
Miami St - in Marshall, Saline Co - KCS DOT# 293 471X	KC	Upgrade active warning devices		180,000			
Benton St - in Marshall, Saline Co – KCS DOT# 293 470R	KC	Upgrade active warning devices		180,000			
Boyd St - in Marshall, Saline Co – KCS DOT# 293 468P	KC	Upgrade active warning devices		180,000			

LOCATION	MoDOT DISTRICT	PROJECT DESCRIPTION	7/2012- 6/2013	7/2013- 6/2014	7/2014- 6/2015	7/2015- 6/2016	7/2016- 6/2017
Marshall, Saline Co – KCS DOT# 293 467H – English St DOT# 293 466B – Jefferson St – close DOT#293 469W – Lyons St - close	KC	Upgrade active warning devices	0,2010	500,000	0,2010	0/2010	0,2017
Rt A - near Richmond, Ray, Co – BNSF DOT# 068 956B	KC	Upgrade active warning devices		200,000			
Rt F - near Richmond, Ray, Co – BNSF DOT# 068 955U	KC	Upgrade active warning devices		200,000			
Co Rd 241 - near Richmond, Ray, Co – BNSF DOT# 068 948J	KC	Upgrade active warning devices		200,000			
Rogers Rd - near Strasburg, Cass Co – UP DOT# 441 994L	KC	Install active warning devices		200,000			
MO 58/W. Wye - in Pleasant Hill, Cass Co – MNA DOT# 442 989T	KC	Upgrade active warning devices		25,000			
92 nd St - in Hardin, Ray Co – NS DOT# 483 834N	KC	Install active warning devices			180,000		
CR 307 - near Henrietta, Ray Co – NS DOT# 483 837J	KC	Install active warning devices			200,000		
Pryor Rd - near Henrietta, Ray Co – NS DOT# 483 844U	KC	Install active warning devices			200,000		
CR 336 - near Camden, Ray Co – NS DOT# 483 850X	KC	Install active warning devices			200,000		
Spore Rd - near Missouri City, Clay Co – NS DOT# 916 974R	KC	Install active warning devices			200,000		
Walnut St – in La Monte, Pettis Co – UP DOT# 442 089C	KC	Upgrade active warning devices		200,000			
Sand Pit Road - near Flemington, Ray Co – BNSF DOT# 005 355T	KC	Close crossing	50,000				
Old Lexington Rd - near Buckner, Jackson Co – UP DOT# 442 296W	KC	Close crossing	93,500				
Randolph Rd - in Randolph, Clay Co - BNSF & NS DOT# 079 371G & 483 897T	KC	Upgrade active warning devices	275,000				
Adams St - in Knobnoster, Johnson Co – UP DOT# 442 072Y	KC	Upgrade active warning devices	200,000				

LOCATION	MoDOT DISTRICT	PROJECT DESCRIPTION	7/2012- 6/2013	7/2013- 6/2014	7/2014- 6/2015	7/2015- 6/2016	7/2016- 6/2017
Route Z - in Bates City, Lafayette Co – KCS DOT# 293 565Y	KC	Upgrade active warning devices		200,000			
Co Rd 103 - near Marshall, Saline Co – UP DOT# 442 398P	KC	Install active warning devices		200,000			
CR 425 - near Malta Bend, Saline Co – UP DOT# 442 387C	KC	Install active warning devices		200,000			
5th St - in Wellington, Lafayette Co – UP DOT# 442 319B	KC	Install active warning devices		200,000			
Oak St – in Centertown, Cole Co—UP DOT# 442249N	Central	Close crossing	70,000				
MFA – near Syracuse, Moniteau Co—UP DOT# 442 184X	Central	Close crossing	160,000				
Rt N - near Blosser, Lafayette Co- UP DO# 442 384G T	Central	Upgrade active warning devices		200,000			
Rt H - near Nelson, Saline Co- UP DOT# 442 439S	Central	Upgrade active warning devices		200,000			
Mason St - Odessa, Lafayette Co- KCS DOT# 293 556A	Central	Upgrade active warning devices		200,000			
CR 214 - in Glasgow, Howard Co – KCS DOT# 293 421U	Central	Install active warning devices		180,000			
Cedar St - in Bourbon, Crawford Co- BNSF DOT# 664 411P	Central	Upgrade active warning devices	200,000				
Rt N - in Bourbon, Crawford Co- BNSF DOT# 664 412W	Central	Upgrade active warning devices	200,000				
Rt 133 - in Richland, Pulaski Co- BNSF DOT# 673 045A	Central	Upgrade active warning devices	200,000				
Walnut St - in Richland, Pulaski Co- BNSF DOT# 673 047D	Central	Upgrade active warning devices	200,000				
Rt 7 - near Richland, Pulaski Co- BNSF DOT# 673 042U	Central	Upgrade active warning devices	200,000				
Rawlins Rd - near Richland, Pulaski Co- BNSF DOT# 673 040F	Central	Install active warning devices	200,000				
Resort Rd - near Richland, Pulaski Co- BNSF DOT# 673 027S	Central	Install active warning devices	200,000				

LOCATION	MoDOT DISTRICT	PROJECT DESCRIPTION	7/2012- 6/2013	7/2013- 6/2014	7/2014- 6/2015	7/2015- 6/2016	7/2016- 6/2017
Beaufort St - near Crocker, Pulaski Co- BNSF DOT# 673 023P	Central	Install active warning devices	200,000				
Rt T - in Swedeborg, Pulaski Co- BNSF DOT# 673 033V	Central	Upgrade active warning devices	200,000				
Rt HH - near Crocker, Pulaski Co- BNSF DOT# 673 022H	Central	Upgrade active warning devices	200,000				
Mark St - in Crocker, Pulaski Co- BNSF DOT# 673 020U	Central	Upgrade active warning devices	200,000				
College Ave – in Columbia, Boone Co-COLT DOT# 480 800J	Central	Upgrade/relocate active warning devices	175,000				
Madison St - in Lebanon, Laclede Co- BNSF DOT# 673 173X	Central	Upgrade active warning devices		200,000			
Rt J- in Conway, Laclede Co- BNSF DOT# 673 173X	Central	Upgrade active warning devices		200,000			
Normandy St- near Phillipsburg, Laclede Co-BNSF DOT# 673 195X	Central	Install active warning devices		200,000			
Co Rd 3110- near Dillon, Phelps Co- BNSF DOT# 664 592W	Central	Upgrade active warning devices		200,000			
Rt H - near Leasburg, Crawford Co- BNSF DOT# 664 402R	Central	Upgrade active warning devices		200,000			
Rt KK- near Rosati, Phelps Co- BNSF DOT# 664 568V	Central	Upgrade active warning devices		200,000			
Rt 98- near Overton, Cooper Co- UP DOT# 442 496F	Central	Upgrade active warning devices		200,000			
Rt 87- near Glasgow, Howard Co- KCS DOT# 293 423H	Central	Upgrade active warning devices		200,000			
McDonnell Blvd - in Hazelwood, St. Louis Co – NS DOT# 480 292W	STL	Upgrade active warning devices	230,000				
E Grand Ave - in St. Louis City – TRRA DOT# 480 221A	STL	Upgrade active warning devices	50,000				
Pasadena St - in St. Clair, Franklin Co – BNSF DOT #664 371U	STL	Upgrade active warning devices	200,000				
Anaconda Rd- near Stanton, Franklin Co – BNSF DOT #664 381A	STL	Upgrade active warning devices	200,000				

LOCATION	MoDOT DISTRICT	PROJECT DESCRIPTION	7/2012- 6/2013	7/2013- 6/2014	7/2014- 6/2015	7/2015- 6/2016	7/2016- 6/2017
Baxter Rd - in Chesterfield, St. Louis County – CMR DOT# 596 256A	STL	Upgrade active warning devices	125,000				
North & South Rd - in University City, St. Louis Co-TRRA DOT# 803 293A	STL	Upgrade active warning devices	175,000				
North Hall - in St. Louis City – TRRA DOT# 803 321B	STL	Upgrade active warning devices	50,000				
Various crossings in St. Louis City; Jefferson, Washington, St. Francois, Iron and Butler Counties – UP	STL, SE	Install LEDs on existing active warning devices on UP De Soto Subdivision	110,000				
Karmill Rd - in Old Monroe, St Charles Co – BNSF DOT# 068 778S	STL	Upgrade active warning devices		200,000			
Dailey St - in Pacific, Franklin Co – BNSF DOT# 664 345E	STL	Upgrade active warning devices		200,000			
Market St - near Festus, Jefferson Co – BNSF DOT# 663 876X	STL	Upgrade active warning devices		200,000			
Route Y - near Amsterdam, Bates Co – KCS DOT# 329 876F	SW	Upgrade active warning devices			200,000		
Main St - in Amsterdam, Bates Co – KCS DOT# 329 880V	SW	Upgrade active warning devices			200,000		
Rt. A/Hume St - in Hume, Bates Co – KCS DOT# 329 904G	SW	Upgrade active warning devices			200,000		
Co Rd 12807 - near Amoret Bates Co – KCS DOT# 329 894D	SW	Roadway Improvements		50,000			
Route V/Main St - in Stotesbury, Vernon Co – KCS DOT# 329 929C	SW	Upgrade active warning devices		200,000			
Route H/8 th St - in Richards, Vernon Co – KCS DOT# 329 937U	SW	Upgrade active warning devices		200,000			
3 rd St - in Richards, Vernon Co – KCS DOT# 329 939H	SW	Install active warning devices		200,000			
Route KK - near Richards, Vernon Co – KCS DOT# 329 956Y	SW	Upgrade active warning devices		200,000			
3 rd St - in Richards, Vernon Co – KCS DOT# 329 939H	SW	Upgrade active warning devices		200,000			

LOCATION	MoDOT DISTRICT	PROJECT DESCRIPTION	7/2012- 6/2013	7/2013- 6/2014	7/2014- 6/2015	7/2015- 6/2016	7/2016- 6/2017
Route KK - near Oskaloosa, Barton Co – KCS DOT# 329 972H	SW	Upgrade active warning devices		200,000			
Oak/33 Rd - in Mulberry, Barton Co – KCS DOT# 329 981G	SW	Install active warning devices		200,000			
Route M - near Everton, Dade Co – BNSF DOT# 669 781K	SW	Upgrade active warning devices		200,000			
Farm Rd 2200 – near Marionville, Lawrence Co – BNSF DOT# 673 308B	SW	Install active warning devices		200,000			
Farm Rd 1220 – near Marionville, Lawrence Co – BNSF DOT# 673 307U	SW	Permanent closure		50,000			
Main St – near Jasper, Jasper, Co – MNA DOT# 443 241M	SW	Install active warning devices; make roadway improvements	300,000				
Appleton City – St. Clair, Co – MNA Various crossings	SW	Various crossing improvements	500,000				
Chapel Rd - near Carthage, Jasper, CO – MNA DOT# 434 795S	SW	Install active warning devices		200,000			
Rt FF - near Crane, Stone CO – MNA DOT# 435 075C	SW	Upgrade active warning devices		200,000			
Rt 173 - near Crane, Stone CO – MNA DOT# 435 074V	SW	Upgrade active warning devices		200,000			
Porter Rd - near Rogersville, Webster Co – BNSF DOT# 667 623D	SW	Install active warning devices			200,000		
Box School Loop West - near Diggins, Webster Co - BNSF DOT# 667 652N	SW	Install active warning devices and improve roadway, move crossing			200,000		
Greene and Webster Co – BNSF Various crossings	SW	Various improvements		200,000	100,000	100,000	100,000
Chestnut Expressway - in Springfield, Greene Co - BNSF DOT# 664 146C	SW	Upgrade active warning devices	50,000				
Division St - in Springfield, Greene Co – BNSF DOT# 664 151Y	SW	Upgrade active warning devices	100,000				
Royal Road - near Norwood, Wright Co – BNSF DOT# 667 694A	SW	Install active warning devices			200,000		
Mansfield, Wright Co – BNSF Quiet Zone	SW	LED upgrades	50,000				

LOCATION	MoDOT DISTRICT	PROJECT DESCRIPTION	7/2012- 6/2013	7/2013- 6/2014	7/2014- 6/2015	7/2015- 6/2016	7/2016- 6/2017
Route F – in Sleeper, Phelps Co – BNSF DOT# 673 163S	SW	Upgrade active warning devices		300,000			
Evans Rd / Kissick Rd – near Springfield, Greene, Co – BNSF DOT# 664 265L	SW	Permanent yield signs			5,000		
FR 170 – near Republic, Greene Co – BNSF DOT# 673 275R	SW	Upgrade active warning devices	200,000				
Rt 125– in Strafford, Greene, CO – BNSF DOT# 673 257T	SW	Upgrade active warning devices	500,000				
Murphy Blvd - in Joplin, Jasper Co – MNA DOT# 434 857M	SW	Upgrade active warning devices	100,000				
Springfield, Greene, CO – MNA Various crossings	SW	LED upgrade active warning devices	100,000				
Grand St – in Springfield, Greene, CO – BNSF DOT# 664 247N	SW	Upgrade active warning devices	200,000				
Sunshine St – in Springfield, Greene, CO – BNSF DOT# 664 251D	SW	Upgrade active warning devices	200,000				
Southern Hills Blvd – in Springfield, Greene, CO – BNSF DOT# 664 253S	SW	Upgrade active warning devices	200,000				
Walnut St – in Springfield, Greene, CO – BNSF DOT# 664 241X	SW	Upgrade active warning devices	200,000				
Cherry St – in Springfield, Greene, CO – BNSF DOT# 664 243L	SW	Upgrade active warning devices	200,000				
Elm St – in Springfield, Greene, CO – BNSF DOT# 664 242E	SW	Upgrade active warning devices	200,000				
Madison St – in Springfield, Greene, CO – BNSF DOT# 664 245A	SW	xb	200,000				
Campbell Ave – in Springfield, Greene, CO – BNSF DOT# 664 182X	SW	Upgrade active warning devices	200,000				
National St - in Springfield, Greene Co – BNSF DOT# 664 116K	SW	Upgrade active warning devices	300,000				
Farm Rd 47 - near Ash Grove – BNSF DOT# 669 807K	SW	Install active warning devices	200,000				
Farm Rd 33 - near Ash Grove – BNSF DOT# 669 805W	SW	Install active warning devices or close crossing	200,000				

LOCATION	MoDOT DISTRICT	PROJECT DESCRIPTION	7/2012- 6/2013	7/2013- 6/2014	7/2014- 6/2015	7/2015- 6/2016	7/2016- 6/2017
Farm Rd 59 - near Ash Grove – BNSF DOT# 669 805W	SW	Upgrade active warning device	200,000				
20th St - near Joplin, Jasper CO – BNSF DOT# 672 795U	SW	Upgrade active warning device		25,000			
Rt T - near Golden City, Barton CO – BNSF DOT# 669 012V	SW	Upgrade active warning device		200,000			
Beaver St - near Anderson, McDonald CO – KCS DOT# 330 156J	SW	Upgrade active warning device		200,000			
Rt W - near Lamar, Barton CO – BNSF DOT# 668 983E	SW	Upgrade active warning device		200,000			
Mill St - near Butler, Bates CO – MNA DOT# 443 041D	SW	Upgrade active warning device		200,000			
Rt B - Sheldon, Vernon CO – MNA DOT# 443 184B	SW	Upgrade active warning device		200,000			
Western St - near Marionville, Lawrence CO – BNSF DOT# 673 306M	SW	Upgrade active warning device		200,000			
Falcon Rd - near Seneca, Newton CO – BNSF DOT# 668 384J	SW	Install active warning device		200,000			
Farm Rd 1020 - near Pierce City, Lawrence CO – BNSF DOT# 668 328C	SW	Install active warning device		200,000			
Kastedieck Rd - near Billings, Christian CO – BNSF DOT# 673 296J	SW	Install active warning device		200,000			
Pine Grove Rd - in Willow Springs, Howell Co – BNSF DOT# 667 860P	SE	Upgrade active warning devices			200,000		
Rt ZZ – near West Plains, Howell Co – BNSF DOT# 667 827P	SE	Upgrade active warning devices	200,000				
Rt VV – near Brandsville, Howell Co – BNSF DOT# 667 821Y	SE	Upgrade active warning devices	200,000				
CR 5900 – near Willow Springs, Howell Co – BNSF DOT# 667 861W	SE	Install active warning devices		200,000			
CR 266 - near Hayti, Pemiscot Co – BNSF DOT# 665 542W	SE	Install active warning devices		200,000			
Sikeston, Scott Co – BNSF	SE	Various upgrades and closures - QZ					

LOCATION	MoDOT DISTRICT	PROJECT DESCRIPTION	7/2012- 6/2013	7/2013- 6/2014	7/2014- 6/2015	7/2015- 6/2016	7/2016- 6/2017
Murray Lane- DOT #665 622P	SE	Upgrade active warning devices		200,000			
Williams St- DOT #665 623W	SE	Close crossing		50,000			
Malone - DOT #665 625K	SE	Upgrade active warning devices		200,000			
Malone - DOT #665 625K	SE	Upgrade active warning devices		200,000			
CR 411 - near Oran, Scott Co – BNSF DOT# 665 641U	SE	Install active warning devices	200,000				
CR 331 - near Bell City, Stoddard Co – UP DOT# 789 076M	SE	Install active warning devices	200,000				
CR 708 - near Dexter, Stoddard Co – UP DOT# 789 114U	SE	Install active warning devices	200,000				
CR 708 - near Dexter, Stoddard Co – UP DOT# 789 112F	SE	Install active warning devices	200,000				
CR 567 - near Dexter, Stoddard Co – UP DOT# 789 099U	SE	Install active warning devices	200,000				
CR 551 - near Bloomfield, Stoddard Co – UP DOT# 789 078B	SE	Install active warning devices	200,000				
Vine St - in Poplar Bluff, Butler CO – UP DOT# 446 318H	SE	Upgrade active warning devices	250,000				
Second St - in Poplar Bluff, Butler CO – UP DOT# 446 259H	SE	Upgrade active warning devices	200,000				
B St - in Poplar Bluff, Butler CO – UP DOT# 446 260C	SE	Upgrade active warning devices	200,000				
C St - in Poplar Bluff, Butler CO – UP DOT# 446 262R	SE	Upgrade active warning devices	200,000				
Co Rd 697 - near Dudley, Stoddard CO – UP DOT# 436 611W	SE	Install active warning devices	200,000				
Cotton Woods - near St. Marys, Ste. Genevieve Co – BNSF DOT# 663 916T	SE	Install active warning devices			200,000		
Sargent Rd-near Cabool, Texas County – BNSF DOT# 667 873R	SE	Install active warning devices	200,000				
CR 9030-near West Plains, Howell County – BNSF DOT# 667 826H	SE	Install active warning devices	200,000				

LOCATION	MoDOT DISTRICT	PROJECT DESCRIPTION	7/2012- 6/2013	7/2013- 6/2014	7/2014- 6/2015	7/2015- 6/2016	7/2016- 6/2017
Rt F-in Koshkonong, Oregon County – BNSF DOT# 667 815V	SE	Upgrade active warning devices	200,000				
CR 359-near Thayer, Oregon County – BNSF DOT# 667 811T	SE	Install active warning devices		200,000			
CR 360-near Thayer, Oregon County – BNSF DOT# 667 808K	SE	Closure		50,000			
CR 357-near Thayer, Oregon County – BNSF DOT# 667 807D	SE	Install active warning devices		200,000			
CR 627-near Fisk, Butler County DOT# 446 286E	SE	Install active warning devices	200,000				
Upper Blackwell Rd - near Cadet, St. Francois, Co – UP DOT# 446 448E	SE	Install active warning devices		200,000			
Elm St - Marston, New Madrid Co – BNSF DOT# 665 580F	SE	Upgrade active warning devices		200,000			
Rt D - Dexter, Stoddard Co – UP DOT# 788 965M	SE	Upgrade active warning devices		200,000			
Co Rd 450 - near Sikeston, Scott Co – BNSF DOT# 665 634J	SE	Install active warning devices		200,000			
Rt 34 - Mill Spring, Wayne Co – UP DOT# 446 037Y	SE	Upgrade active warning devices		200,000			
Rt 49 - near WIlliamsville, Wayne, Co – UP DOT# 446 027T	SE	Upgrade active warning devices		200,000			
Rt H - St Marys, Perry Co – BNSF DOT# 663 932C	SE	Upgrade active warning devices		200,000			
Rt U - Arcadia, Iron Co – UP DOT# 446 417F	SE	Upgrade active warning devices		200,000			
Rt M - McBride, Perry Co – BNSF DOT# 663 933J	SE	Upgrade active warning devices		200,000			
Lake St - Mountain Grove, Wright Co – BNSF DOT# 667 701H	SE	Upgrade active warning devices		200,000			
Co Rd 4990 - near Willow Springs, Howell Co – BNSF DOT# 667 850J	SE	Install active warning devices		200,000			
Nevill Rd - near Cabool, Texas Co – BNSF DOT# 667 715R	SE	Install active warning devices		200,000			

LOCATION	M ₀ DOT DISTRICT	PROJECT DESCRIPTION	7/2012- 6/2013	7/2013- 6/2014	7/2014- 6/2015	7/2015- 6/2016	7/2016- 6/2017
Various crossings in Stoddard and Butler Counties – UP	SE	Install LEDs on existing active warning devices on UP Hoxie Subdivision	40,000				
Various crossings in Stoddard and Dunklin Counties – UP	SE	Install LEDs on existing active warning devices on UP Jonesboro Subdivision	45,000				
Statewide – all railroads Various LED upgrades	Various	LED Upgrades	250,000	250,000	50,000	50,000	50,000
Statewide – all railroads Preliminary/engineering	Various	Engineering projects	50,000	50,000	50,000	50,000	50,000
Statewide – all railroads Crossing closures	Various	Close crossings	500,000	500,000	50,000	50,000	50,000
Statewide – all railroads Crossing stop/yield signs/batteries/gates/misc	Various	Install stop/yield signs; battery backup; roadway gates; misc	300,000	300,000	100,000	50,000	50,000
Statewide – all railroads Connecting roads	Various	Construct connecting roads from closed crossings	300,000	50,000	50,000	50,000	50,000
TOTAL			26,493,357	31,107,500	15,135,000	11,500,000	11,700,000

Transit

Transit Metropolitan Planning Grants Section 5303 and Section 5305

<u>Section 5303 and Section 5305 of Chapter 53, Title 49, U.S.C. Federal Transit Administration</u> – The department administers Federal Transit Administration Section 5303 and Section 5305 planning grants for transit planning activities of the seven metropolitan planning areas of St. Louis, Kansas City, Springfield, Joplin, St. Joseph, Columbia and Jefferson City.

Funds are distributed to metropolitan planning organizations based on a federal census population formula. There is no discretion in the initial distribution of funds, although funds must address identified transit planning activities in a Metropolitan Planning Organization's Unified Planning Work Program. Unused funds can be reallocated to any urbanized area as the department determines.

MoDOT combines their funds in a consolidated planning grant to MPO's with Federal Highway Administration planning funds to simplify grant administration. Only the Section 5303 and 5305 metropolitan transit planning funds are shown on this page.

		STATE FISCAL YEAR PROJECT BUDGETING							
		7/2012- 6/2013	7/2013- 6/2014	7/2014- 6/2015	7/2015- 6/2016	7/2016- 6/2017			
Section 5303 and 5305	Federal Asst Local Match	1,390,000 347,500	1,390,000 347,500	1,390,000 347,500	1,390,000 347,500	1,390,000 347,500			
	TOTAL	1,737,500	1,737,500	1,737,500	1,737,500	1,737,500			

Statewide Transit Planning Grants Section 5304

<u>Section 5304 of Chapter 53, Title 49, U.S.C. Federal Transit Administration</u> - The department administers Federal Transit Administration statewide transit planning and other technical assistance activities grants that can be used for planning support, research, development and demonstration projects, fellowships for training in the public transportation field, university research and human resource development.

Federal Transit Administration distributes funds to the department based on the latest census information and the state's urbanized area as compared to the urbanized area of all states. However, a state must receive at least 0.5 percent of the amount annually apportioned. For these planning and technical assistance activities, the federal share is 80 percent, and the local non-federal share is 20 percent. A majority of this funding is used by the Department for statewide transit planning with a lesser amount allocated to the state transit association for transit related technical assistance activities.

	STATE FISCAL YEAR PROJECT BUDGETING						
	7/2012- 6/2013	7/2013- 6/2014	7/2014- 6/2015	7/2015- 6/2016	7/2016- 6/2017		
Section 5304							
Federal Assistance	300,000	300,000	300,000	300,000	300,000		
Non-Federal Match	75,000	75,000	75,000	75,000	75,000		
TOTAL	375,000	375,000	375,000	375,000	375,000		

Urbanized Transit Systems Formula Grants Federal Transit Administration Section 5307 and State Financial Assistance

<u>Section 5307 of Chapter 53, Title 49, U.S.C. Federal Transit Administration</u> – Funds come to Missouri on the basis of a national formula that provides capital assistance to transit systems in urban areas over 200,000 population and both capital assistance and operating assistance to transit systems in small urbanized areas with populations between 50,000 – 200,000. The department allocates funds on behalf of the Governor for the small-urbanized areas of Columbia, Joplin, St. Joseph, Jefferson City and Lee's Summit based on the same formula. The Federal Transit Administration allocates funds directly to the St. Louis, Kansas City, and Springfield urbanized areas.

		7/2012- 6/2013	7/2013- 6/2014	7/2014- 6/2015	7/2015- 6/2016	7/2016- 6/2017
	Federal Cost	35,000,000	35,000,000	35,000,000	35,000,000	35,000,000
Section 5307	State Cost	196,670	196,670	196,670	196,670	196,670
St. Louis	Local Cost	152,803,330	152,803,330	152,803,330	152,803,330	152,803,330
SW 20015	Total	188,000,000	188,000,000	188,000,000	188,000,000	188,000,000
	Federal Cost	16,000,000	16,000,000	16,000,000	16,000,000	16,000,000
Section 5307	State Cost	117,000	117,000	117,000	117,000	117,000
Kansas City	Local Cost	55,283,000	55,283,000	55,283,000	55,283,000	55,283,000
	Total	71,400,000	71,400,000	71,400,000	71,400,000	71,400,000
	Federal Cost	2,300,000	2,300,000	2,300,000	2,300,000	2,300,000
Section 5307	State Cost	35,660	35,660	35,660	35,660	35,660
Springfield	Local Cost	5,914,340	5,914,340	5,914,340	5,914,340	5,914,340
	Total	8,250,000	8,250,000	8,250,000	8,250,000	8,250,000
	Federal Cost	5,500,000	5,500,000	5,500,000	5,500,000	5,500,000
Section 5307	State Cost	50,670	50,670	50,670	50,670	50,670
Small Urbanized	Local Cost	7,929,330	7,929,330	7,929,330	7,929,330	7,929,330
	Total	13,480,000	13,480,000	13,480,000	13,480,000	13,480,000
g	Federal Cost	58,800,000	58,800,000	58,800,000	58,800,000	58,800,000
Section 5307	State Cost	400,000	400,000	400,000	400,000	400,000
	Local Cost	221,930,000	221,930,000	221,930,000	221,930,000	221,930,000
TOTAL	Total	281,130,000	281,130,000	281,130,000	281,130,000	281,130,000

This federal assistance does not flow through MoDOT. Federal regulations on the use of capital funds for maintenance have been relaxed. Many traditional operating expenses such as major preventative maintenance are now eligible for capital funding. Amounts of Sec. 5307 funds for St. Louis may include some formula funding for Illinois population and funding for Kansas City and St. Joseph for their Kansas populations.

Discretionary Transit Capital Grants Section 5309 – Bus and Bus Facilities

<u>Section 5309 of Chapter 53, Title 49, U.S.C. Federal Transit Administration</u> – Section 5309 is a national discretionary capital grant program funded from the Mass Transit Account of the Highway Trust Fund. It restricts funds to capital assistance for general public transportation systems and/or systems that provide community-wide assistance to all persons with disabilities. These funds are applicable statewide. Eligible recipients of Section 5309 assistance are public entities and not-for-profit organizations that provide general public transit services. Section 5309 assistance has become the major source of funding transit capital projects throughout the state. Capital purchases are funded with 80 percent federal and 20 percent local funds.

			STATE FISCAL YEAR PROJECT BUDGETING					
			7/2012- 6/2013	7/2013- 6/2014	7/2014- 6/2015	7/2015- 6/2016	7/2016- 6/2017	
Section 5309	Federal Asst Local Match		10,000,000 2,500,000	10,000,000 2,500,000	10,000,000 2,500,000	10,000,000 2,500,000	10,000,000 2,500,000	
	TOT	TAL	12,500,000	12,500,000	12,500,000	12,500,000	12,500,000	

From 1993 - 2010 (with the exceptions of 2002, 2006 and 2007), Missouri's Congressional delegation had been able to earmark appropriations of Section 5309 funds on a statewide basis to Missouri for buses and bus facilities. MoDOT administers funding from the statewide appropriation as well as funding specifically designated for rural transit providers. In 2007 and from 2010 onwards, Congress relinquished this designation of project funding function to the USDOT and these discretionary projects have more recently been selected through a nationwide proposal submission process. The themes or initiatives that USDOT has undertaken with these funds include: Livability Grants, Sustainability Grants, the Transit Investments for Greenhouse Gas and Energy Reduction (TIGGER) Initiative, as well as State of Good Repair Grants.

Availability of local matching funds and sufficient funds to operate vehicles over their useful life must be demonstrated prior to award.

Elderly and Persons with Disabilities Capital Assistance Program Federal Transit Administration – Section 5310

<u>Section 5310 of Chapter 53, Title 49, U.S.C. Federal Transit Administration</u> – Section 5310 funds provide capital assistance for non-profit organizations that provide service to senior citizens and persons with disabilities. Missouri receives an annual statewide allocation of federal assistance to purchase vehicles, primarily vans. Capital assistance is 80 percent federal and 20 percent local. Beginning in state FY 2008 with FFY 2007 funds, projects to be funded by Section 5310 must be derived from a locally developed, coordinated public transit – human services transportation plan.

		STATE FISCAL YEAR PROJECT BUDGETING						
		7/2012- 6/2013	7/2013- 6/2014	7/2014- 6/2015	7/2015- 6/2016	7/2016- 6/2017		
Section 5310	MoDOT Administered Federal Funds Local Match	2,850,000 712,500	2,850,000 712,500	2,850,000 712,500	2,850,000 712,500	2,850,000 712,500		
	TOTAL	3,562,500	3,562,500	3,562,500	3,562,500	3,562,500		

MoDOT sub-allocates this funding to out-state and to the urbanized areas of Columbia, Joplin, Jefferson City, Kansas City, Springfield, St. Joseph and St. Louis based on their respective elderly and disabled persons populations. Each of the urbanized areas has established their own project evaluation criteria.

Non-urbanized funds are programmed directly by the department on the basis of trips provided by the recipient organizations with extra weight given to medical, nutritional and other necessary trips. Replacement vehicles are given a priority over expansion vehicles. Financial capability to provide the local match and operate the vehicles must be demonstrated.

Non-Urbanized Area Public Transportation Formula Grants Federal Transit Administration Section 5311 and State Funds

<u>Section 5311 of Chapter 53, Title 49, U.S.C. Federal Transit Administration</u> — Section 5311 provides capital and operating assistance to public transportation systems in non-urbanized areas. A non-urbanized area is an area outside a city of 50,000 or more inhabitants and its densely settled fringe areas. Section 5311 projects include planning and technical studies, system design, capital acquisition, and assistance in defraying operating losses. Intercity over-the-road bus services are also eligible for funding.

Eligible recipients of Section 5311 assistance include public bodies, private not-for-profit corporations and operators of service that provide general public transportation services. Private for-profit providers of service are eligible through purchase of service agreements with a local public body for the provision of public transportation services. For-profit intercity carriers are also eligible.

Capital projects are funded 80 percent federal and 20 percent local. Operating assistance projects may receive up to 50 percent of their net loss from this program. As federally required, 15% of the Section 5311 funds are reserved to support intercity bus service. In the event that eligible applicants do not express an interest in supporting intercity bus service or, if the requests received are less than the reserved amount, then the funding reserved for intercity bus will be transferred to the rural public transit service. The Department may use up to 15% of its Section 5311 apportionment for program administration, planning and technical assistance, with no state match required. Ten percent of Section 5311 funds will be reserved at the discretion of the department to allow funding for emerging services. Forty percent of the remaining funds are allocated to non-urbanized city systems, with 60 percent going to county and regional operations. Increases in federal funds will be allocated proportionately to the 40% / 60% categories, then by population served by the applicant transit service organization within each category.

		STA	STATE FISCAL YEAR PROJECT BUDGETING						
		7/2012- 6/2013	7/2013- 6/2014	7/2014- 6/2015	7/2015- 6/2016	7/2016- 6/2017			
	Federal Asst	14.000.000	14.000.000	14.000.000	14.000.000	14,000,000			
	State Asst	100,000	100,000	100,000	100,000	100,000			
Section 5311	Passenger Revenue	262,000	262,000	262,000	262,000	262,000			
Section 5311	Local Govt Revenue	5,000,000	5,000,000	5,000,000	5,000,000	5,000,000			
	TOTAL	19,362,000	19,362,000	19,362,000	19,362,000	19,362,000			

MoDOT administers these Sec. 5311 federal funds for eligible transit program costs. State funds are 100 percent of the appropriation with 3 percent held in the governor's reserve. MoDOT does not receive local matching funds. Changes in individual contract amounts up to 10 percent may be made as circumstances warrant.

Section 5311 Grantees	MoDOT Dist	Federal (\$)	State (\$)	Total (\$)
Cape Girardeau County Transit Authority	SE	625,000	4,000	629,000
City of Bloomfield	SE	40,000	111	40,111
City of Carthage	SW	25,000	743	25,743
City of Clinton	SW	60,000	538	60,538
City of El Dorado Springs	SW	53,000	221	53,221
City of Excelsior Springs	KC	60,000	632	60,632
City of Houston	SW	60,000	111	60,111
City of Lamar	SW	48,000	253	48,253
City of Marshfield	SW	42,000	332	42,332
City of Mt. Vernon	SW	51,000	237	51,237
City of Nevada	SW	59,000	506	59,506
City of New Madrid	SE	48,000	190	48,190
City of West Plains	SE	76,000	632	76,632
Dunklin County Transit Service, Inc.	SE	210,000	1,929	211,929
Franklin County Transportation Council, Inc.	SL	170,000	2,735	172,735
Licking Bridge Builders, Inc.	SE	30,000	79	30,079
Macon Area Chamber of Commerce	NE	22,000	316	22,316
Mississippi County Transit System	SE	135,000	775	135,775
OATS, Inc.	All	6,880,000	114,053	6,994,053
Ray County Transportation, Inc.	KC	180,000	1,423	181,423
Ripley County Transit, Inc.	SE	120,000	791	120,791
Scott County Transportation System	SE	118,000	2,356	120,356
SERVE, Inc.	CD	157,000	711	157,711
Southeast Missouri State University	SE	136,000	775	136,775
Southeast Missouri Transportation Service, Inc.	CD, SE	1,690,000	22,039	1,712,039
Stoddard County Transit Services, Inc.	SE	136,000	1,613	137,613
Program Reserve	All	842,027	0	842,027
Section 5311(f) Grantees	MoDOT Dist	Federal (\$)	State (\$)	Total (\$)
Burlington Trailways	NE, SL	55,160	0	55,160
Greyhound	KC, CD,NE, SW, SE, SL	1,220,534		
Jefferson Lines	NW, KC, SW	452,000		
Southeast Missouri Transportation Service, Inc.	SE, SL	84,320	0	84,320
Totals:		13,885,041	158,101	12,370,608

Rural Transit Assistance Program Section 5311 (b)

<u>Section 5311 (b) of Chapter 53, Title 49, U.S.C. Federal Transit Administration</u>- The department administers the Federal Transit Administration Section 5311 (b) Rural Transit Assistance Program for the development and implementation of training, technical assistance and other support services for use by local transit providers in non-urbanized areas. No matching funds are required.

Federal Transit Administration allocates Rural Transit Assistance Program funds to each state based on an administrative formula. Federal Transit Administration first allocates \$65,000 to each state, and then distributes the balance of the annual funding according to the non-urbanized population of each state.

		STATE FISCAL YEAR PROJECT BUDGETING						
		7/2012- 6/2013	7/2013- 6/2014	7/2014- 6/2015	7/2015- 6/2016	7/2016- 6/2017		
C	Federal Assistance	210,000	210,000	210,000	210,000	210,000		
Section 5311 (b)	TOTAL	210,000	210,000	210,000	210,000	210,000		

Transit Jobs Access and Reverse Commute Grant Program Section 5316

Section 5316 of Chapter 53, Title 49, U.S.C. - Federal Transit Administration — The department administers Federal Transit Administration Section 5316 Jobs Access and Reverse Commute (JARC) program grants either earmarked to the state or designated to rural and small urban recipients prior to 2006 or appropriated to rural and small urbanized areas by formula in FFY 2006 and thereafter. This grant category funds up to 50 percent of the net cost to provide mobility services designed for new employees and low-income workers. This program will also fund up to 80 percent of capital costs for vehicles, equipment and facilities that support transit services providing mobility to new employees and low-income workers.

Prior to FFY 2006, Job Access and Reverse Commute grants were awarded by both a Congressional discretionary process as well as by a nationwide competitive process. Starting in FFY 2006, Job Access and Reverse Commute funds have been appropriated to each state by formula with formula sub-allocations to direct recipient large urbanized areas (St. Louis, Kansas City and Springfield), as well as formula allocation in aggregate for a state's small urbanized areas and formula allocation for the rural area of each state. Projects in both small urbanized areas and projects in rural areas must be competitively selected on a statewide basis and be derived from locally developed, coordinated public transit – human services transportation plans. The two focuses of these grants are either the transport of low-income or formerly jobless persons to employment and/or the transport of low-income city dwellers to job sites located in suburban areas (reverse commute), such as industrial parks.

		STATE FISCAL YEAR PROJECT BUDGETING					
		7/2012- 7/2013- 7/2014- 7/2015- 7/201			7/2016-		
		6/2013	6/2014	6/2015	6/2016	6/2017	
	Federal Asst	1,575,000	1,575,000	1,575,000	1,575,000	1,575,000	
Section 5316	Local Match	1,575,000	1,575,000	1,575,000	1,575,000	1,575,000	
	TOTAL	3,150,000	3,150,000	3,150,000	3,150,000	3,150,000	

New Freedom Transit Grant Program Section 5317

Section 5317 of Chapter 53, Title 49, U.S.C. - Federal Transit Administration — The department administers Federal Transit Administration Section 5317 New Freedom formula program grants in a program created by Congress in the federal transportation reauthorization legislation, SAFETEA-LU as appropriated for rural and small urbanized areas by formula. This grant category funds up to 50 percent of the net cost to provide new mobility services, primarily for persons with disabilities when those mobility services are beyond the requirements of the Americans with Disabilities Act (ADA). This program will also fund up to 80 percent of capital costs for vehicles, equipment and facilities that support new transit services, primarily for persons with disabilities, for services beyond the requirements of ADA, or facility accessibility improvements beyond the requirements of the ADA not otherwise incorporated in an existing or planned project.

Starting in FFY 2006, New Freedom funds are appropriated to each state by formula with formula sub-allocations to direct recipient large urbanized areas, as well as formula allocations for a state's small urbanized areas and formula allocations for the rural area of each state. New Freedom projects in small urbanized areas and projects in rural areas must be competitively selected on a statewide basis and be derived from locally developed, coordinated public transit – human services transportation plans.

		STATE FISCAL YEAR PROJECT BUDGETING					
		7/2012- 7/2013- 7/2014- 7/2015- 7/2016-					
		6/2013	6/2014	6/2015	6/2016	6/2017	
	Federal Asst	800,000	800,000	800,000	800,000	800,000	
Section 5317	Local Match	800,000	800,000	800,000	800,000	800,000	
	TOTAL	1,600,000	1,600,000	1,600,000	1,600,000	1,600,000	

Missouri Elderly and Handicapped Transportation Assistance Program

The Missouri Elderly and Handicapped Transportation Assistance Program (MEHTAP) provides state funds to approximately 200 non-profit organizations statewide who offer transportation services to the senior citizens and persons with disabilities at below-cost rates. State general revenue funds are divided among grantees taking into account ridership, costs and alternative services available (208.250 RSMo). Trips weighted by type (medical, essential services, recreation) determine total ridership. Costs are estimated by total vehicle miles operated by each recipient. Weighted trips and vehicle miles are given equal weights in computing a preliminary formula division of funds.

The preliminary formula division is adjusted for alternative services available, local resources and special client needs. Some discretion is exercised to adjust for inequities stemming from longevity in the program. MEHTAP funding is allocated by the Department in accordance with 208.250 - 208.265 RSMo and it state regulation 7 CSR 10-7.010 based on the following criteria: need for service, trip purpose, cost effectiveness, and cost and availability of alternative service.

Each year, project funding is contingent upon receipt of applications from eligible providers and an appropriation from the state legislature. Federal, local and private matching funds of over \$28,000,000 do not flow through MoDOT.

	STATE FISCAL YEAR PROJECT BUDGETING				
	7/2012-	7/2013-	7/2014-	7/2015-	7/2016-
	6/2013	6/2014	6/2015	6/2016	6/2017
MEHTAP State Funds Non-State (other) funds	2,500,000	2,500,000	2,500,000	2,500,000	2,500,000
	28,700,000	28,700,000	28,700,000	28,700,000	28,700,000
TOTAL	31,200,000	31,200,000	31,200,000	31,200,000	31,200,000

Missouri Elderly and Handicapped Transportation Assistance Program Fiscal Year 2012 Allocation

MoDOT		
District	MEHTAP Grantee	Amount
SW	Area Agency on Aging, Region X	\$32,000
NW	Association of Group Homes - Nodaway County	\$3,096
SW	Barton County Memorial Hospital	\$1,200
SL	BEVO Area Community Improvement Corporation	\$6,504
KC	Bi-County Service, Inc.	\$2,340
SE	Big Springs Sheltered Workshop, Inc.	\$3,996
SE	Bootheel Counseling Services	\$10,200
SW	Burrell, Inc.	\$10,500
SE	Butler County Community Resource Council	\$3,000
NE	Butterfield Youth Services, Inc.	\$11,004
CD	Camden County Heart	\$2,400
CD	Camden County SB40 Board	\$3,000
SE	Cape Girardeau Community Sheltered Workshop	\$14,280
CD	Capital City Area Council for Special Services	\$4,000
SL	Cardinal Ritter Senior Services	\$9,000
KC	Casco Area Workshop	\$1,764
KC	Center for Developmentally Disabled	\$6,516
CD	Central Missouri Area Agency on Aging	\$102,000
CD	Central Missouri Community Action	\$4,020
SW	Cerebral Palsy of Tri-County	\$4,020
KC	Child Advocacy Service Center, Inc.	\$5,100
KC	Children's Therapy Center of Pettis County	\$10,020
SE	Choices for People Center	\$9,000
SW	Christian County Enterprises, Inc.	\$3,300
SE	County of Dent Senior Citizens Services Fund Board	\$3,250

MoDOT		
District	MEHTAP Grantee	Amount
SE	Community Counseling Center	\$8,100
SL	Community Living, Inc.	\$13,200
KC	Community of the Good Shepherd	\$7,020
NE	Community Opp for People with Dev. Disabilities	\$5,880
SE	Community Sheltered Workshop	\$8,220
SW	Community Support Services, Inc.	\$10,020
KC	Comprehensive Mental Health Services	\$6,900
NE	Concerned Christians/Community	\$2,100
SW	Council of Churches-Ozarks	\$8,220
NW	County of Chariton Sheltered Workshop	\$2,520
KC	County of Platte Senior Citizens Service Fund	\$2,676
SE	County of Stoddard Sheltered Facilities	\$11,100
CD	Crawford County Board for Developmental Disabilities	\$4,020
SE	Current River Sheltered Workshop	\$6,360
KC	Developmental Disabilities Resource Board of Clay County	\$12,372
KC	Della C. Lamb, Inc.	\$34,200
SL	Delta Center for Independent Living	\$1,500
SE	Disabled Citizens Alliance-Independence	\$2,460
KC	District III Area Agency on Aging	\$115,600
NE	Douglass Community Services	\$2,100
NE	Earthwise Industries	\$5,000
KC	EITAS - Dev. Disabilities Resource Board of Jackson County	\$45,540
SL	Emmaus Homes, Inc.	\$15,744
CD	Enrichment Services of Dent County	\$17,000
SL	Franklin County Transportation Council	\$14,700
SE	Fun & Friends - Thayer Area	\$1,500
SL	Gateway Chapter - Paralyzed Veterans	\$3,996
CD	Gateway Industries of Eldon	\$3,600
CD	Golden Echoes of Steelville, Inc.	\$1,200
SL	Good Samaritan Independent Living, Inc.	\$3,600

MoDOT		
District	MEHTAP Grantee	Amount
NW	Grundy County Senate Bill 40 Board	\$2,100
KC	Guadalupe Center, Inc.	\$2,496
SL	Guardian Angel Settlement Association	\$3,720
NW	Harrison County Sheltered Workshop	\$4,200
NW	High Hope Employment Services, Inc.	\$5,940
KC	HST Children's Neurological Center	\$2,976
KC	I-70 Medical Center Auxillary	\$3,600
KC	Ideal Industries, Inc.	\$12,000
KC	Immacolata Manor, Inc.	\$2,976
SL	Independence Center	\$21,000
CD	Independent Living Center	\$3,600
SL	Jefferson County Dev. Disabilities Resource Board	\$25,020
SL	Jefferson County Community Partnership	\$6,180
KC	Johnson County Board of Services	\$4,878
KC	KCATA Share-A-Fare	\$67,500
SL	Kingdom House	\$2,400
CD	Laclede County Association of Retarded Citizens	\$6,000
CD	Laclede Early Education Program	\$2,496
CD	Laclede Industries	\$5,460
KC	Lafayette County Board of Sheltered Services	\$8,544
SW	Lamar Community Betterment Council	\$4,500
SW	Lawrence County Council on Aging	\$1,200
NE	Learning Opportunities	\$18,000
SE	LIFE, Inc	\$2,136
NW	Livingston County SB 40 Board	\$5,100
NE	Macon County Sheltered Workshop	\$2,496
SE	Madison County Council for Developmenetal Disabilities	\$2,496
SE	Manufacturers Assistance Group	\$9,000
KC	MARC - Area Agency on Aging	\$160,000
NE	Mark Twain Association for Mental Health	\$24,000

MoDOT		
District	MEHTAP Grantee	Amount
NE	Mennonite Home Association, Inc.	\$2,136
SL	Mid-East Area Agency on Aging	\$170,000
SE	Mississippi County Transit	\$15,000
CD	Moniteau County SB40 Board	\$4,800
NE	Monroe City Sheltered Workshop	\$5,460
NE	Montgomery County SB 40 / Dev Disab Assistance Board	\$7,140
KC	Mu'min Transportation Service Association	\$6,360
SE	My Camp, Inc.	\$3,300
CD	New Horizons Community Support Service	\$5,460
NW	NoCoMo Industries, Inc.	\$4,500
NE	North Central Missouri Mental Health Center	\$1,848
NE	Northeast Missouri Area Agency on Aging	\$85,000
KC	Northland Foundation, Inc.	\$1,416
SL	Northside Community Center	\$1,740
NW	Northwest Missouri Area Agency on Aging	\$120,000
NW	Northwest Missouri Industries	\$5,460
CD	OATS, Inc.	\$63,000
SE	Opportunity Sheltered Industries	\$6,180
NW	Opportunity Workshop - Gentry County	\$3,084
SE	Oregon County Board for the Senior Service Fund	\$1,000
SE	Oregon County Sheltered Workshop	\$2,340
CD	Osage County Special Services	\$5,460
SW	Ozark Center	\$7,584
SW	Ozark Independent Living	\$2,604
SE	Ozark Sheltered Industries	\$6,360
SW	Ozarks Area Community Action Corporation	\$8,304
SL	Paraquad, Inc.	\$3,324
KC	Pathways Community Behavioral Healthcare	\$11,496
SE	Pemiscot Progressive Industries	\$14,400
SE	Perry County Services	\$2,220

MoDOT		
District	MEHTAP Grantee	Amount
NE	Pike County Agency for Developmental Disabilities	\$14,400
KC	Platte County Boardd of Services for Dev. Disabilities	\$18,000
SL	Pony Bird, Inc.	\$4,260
SL	Productive Living Board - St. Louis County	\$12,000
CD	Pulaski County Board for the Handicapped	\$4,500
CD	Quality Industries - Lake Ozarks	\$3,792
KC	Rainbow Center	\$8,100
KC	Rediscover	\$9,480
SE	Reynolds County Sheltered Workshop	\$3,564
SE	Ripley County Transit, Inc.	\$4,000
NW	Rolling Hills Creative Living	\$6,264
SW	Royal Oaks Hospital	\$15,600
SE	RSVP Cape Girardeau/New Madrid/Pemiscot Scott Co.	\$1,200
SL	Saint Louis ConnectCare	\$6,000
SE	Scenic Rivers Industries	\$2,604
SE	SEMO Alliance for Disability	\$3,084
SE	Southeast Missouri State University - Hoover Center	\$4,500
NE	Senior Adult Services, Inc.	\$5,700
SE	Services For Extended Employment	\$5,220
CD	Serve, Inc	\$1,344
SE	Shannon County Council on Aging	\$1,200
KC	Sherwood Center for the Exceptional Child	\$2,400
SE	Southeast Missouri Area Agency on Aging	\$200,000
SW	Southwest Center for Independent Living	\$1,800
SW	Southwest Missouri Office on Aging	\$110,000
NW	Specialty Industries of St. Joseph	\$3,084
SW	Springfield Workshop Transit Co.	\$3,564
SE	Sr. Citizens of Mountain View	\$1,200
SL	St. Anthony's Medical Center	\$3,312
SL	St. Elizabeth Adult Day Care Center	\$18,060

MoDOT		
District	MEHTAP Grantee	Amount
SE	St. Francois County Board For Developmental Disabilities	\$6,888
SL	St. Louis Area Agency on Aging	\$175,000
SL	St. Louis Care & Counseling Services	\$3,480
SL	St. Louis Life	\$2,760
SL	St. Louis Office for Developmental Disability Resources	\$14,244
SL	St. Louis Society for the Physically Disabled	\$3,084
SE	Ste. Genevieve County Senior Citizens Services	\$10,000
SE	Ste. Genevieve County Sheltered Workshop	\$4,896
SW	Stone County Council on Aging	\$1,500
KC	Swope Health Services	\$7,200
SE	Terrace Gardens Retirement Center	\$2,604
SE	Three Rivers Sheltered Industries	\$3,564
SE	Unique Services, Inc.	\$4,500
CD	Unlimited Opportunities	\$13,320
NE	Warren County Handicapped Services, Inc.	\$12,000
CD	Washington County Board for the Handicapped	\$5,700
CD	Washington County Senior Citizens Service Fund	\$5,424
SW	Web-Co Custom Industries, Inc.	\$9,000
SE	West Vue	\$2,400
NE	Wider Opportunities, Inc.	\$5,424
SE	Willow Health Care, Inc.	\$1,800
SL	Young Women's Christian Association	\$3,084
SL	Zion Housing, Inc.	\$2,136
	Total:	\$2,419,188

Waterways

Missouri is fortunate to have over 1,000 miles of navigable waterways on the Mississippi and Missouri rivers, which provide tremendous opportunities for waterborne commerce. Currently, approximately 2.3 million tons of material, worth an estimated \$4.1 billion, is handled through Missouri's public port authorities annually. Barge transport provides an environmentally friendly way to transport large amounts of material at a lower cost compared to other modes. One barge can hold the equivalent of 15 railcars or 60 trucks. The Missouri General Assembly appropriates funding for waterway programs from general revenue and/or the State Transportation Fund.

Port Authority Administrative Grants - Ports apply for the administrative grants annually. The administrative grants are used to reimburse public port authorities for administrative costs, such as salaries, benefits, travel, office expenses and utilities. These grants are subject to an annual audit and do not require a match. The administrative grants were established to assist public port authorities as they establish their economic base (i.e. "keep the lights on"). New language was added to allow funds to be used for either administrative expenses or capital projects. This program has received an annual appropriation of \$450,000 from FY 2005 through FY 2010. The appropriation for FY 2011 was \$359,747 and FY2012 is \$374,747 and currently provides assistance to the following port authorities:

Howard/Cooper County Regional Jefferson County Kansas City

Lewis County/CantonMarion CountyMississippi CountyNew Bourbon RegionalNew Madrid CountyPemiscot CountySt. Joseph RegionalSt. Louis CountySt. Louis City

Southeast Missouri Regional Mid-America Port Commission Pike/Lincoln Regional

Ferry Boat Operating Assistance - The State of Missouri currently subsidizes two public ferry boat operations in Ste. Genevieve and Mississippi Counties. In 2010, they provided transport to over 44,866 passengers and 22,839 vehicles across the Mississippi River. Annually \$75,000 was appropriated to support each ferryboat operation from FY 1999 through FY 2007; an increase to \$80,000 was approved for FY 2008 and FY 2009. There was another increase to \$88,000 for FY 2010 through FY 2012. The State of Kentucky also matches dollar for dollar support for the Mississippi County ferry boat.

Port Capital Improvement Program — Capital improvement grants assist ports with capital expenditures, such as dock construction, mooring dolphins, access improvements, utility extensions, and general site development. Grants require a 20 percent local match and are subject to audit. There was little state funding support for port capital projects until FY 2007 when \$1,500,000 was appropriated from the State Transportation Fund. In FY 2008 there was no funding for the program but in FY 2009 the program received \$6,650,000 from General Revenue and the MHTC allocated \$4,500,000 from America Recovery and Reinvestment Act discretionary funds for port capital improvements. It is difficult to predict funding in future years. The Missouri Port Authority Association and MoDOT have cooperatively completed an assessment of port infrastructure needs detailing approximately \$15.3 million in critical/immediate port capital improvement needs. Should additional capital

funds be appropriated, grants will be awarded based on the applications submitted, respective budgets, audit reports, and viability and opportunity of growth at each port authority.

MISSOURI STATEWIDE TRANSPORTATION PROGRAM FY 2013-2017							
LOCATION	MoDOT DISTRICT	WATERWAYS PR PROJECT DESCRIPTION	7/2012- 6/2013	7/2013- 6/2014	7/2014- 6/2015	7/2015- 6/2016	7/2016- 6/2017
Statewide		Administrative Grants	374,747	450,000	450,000	450,000	450,000
New Bourbon	SE	Ferry Boat Operating Assistance	88,000	90,000	90,000	90,000	94,000
Mississippi County	SE	Ferry Boat Operating Assistance	88,000	90,000	90,000	90,000	94,000
Mississippi County	SE	Port site improvements	40,000				
St. Joseph Regional	NW	Fire hydrant	16,000				
St. Joseph Regional	NW	Hardstand expansion	80,000				
SEMO Regional	SE	Railroad improvements, liquid terminal construction, warehouse, dock and street paving	475,000		708,000	800,000	800,000
New Bourbon Regional	SE	Water, sewer & electric extensions, mooring dolphins, road improvements, truck scale, loading/unloading cells		2,650,000			
New Bourbon Regional	SE	Phases II and III harbor construction	354,000			1,246,000	1,000,000
New Madrid County	SE	Warehouse Land acquisition, road paving	750,000	410,000	700,000		
New Madrid County	SE	Dolphins, truck scales, road improvements				602,000	660,000
New Madrid County	SE	Land purchase				328,000	
Pemiscot County	SE	Cargo dock/tank barge facility, rail and utility extensions	1,410,000		1,200,000		600,000
Howard/Cooper	CD	Grain storage bin			300,000		25,000
County		Land purchase					
		TOTAL	\$3,675,747	\$3,690,000	\$3,538,000	\$3,606,000	\$3,723,000

Proposed Allocation of Expenditures for remainder of 1992 Plan RSMo 21.795.2(3)

The information in this section is in accordance with the highlighted portion in the following section of the reporting statute. "(3) The proposed allocation and expenditure of moneys and the proposed work plan for the current fiscal year, at least the next four years, and for any period of time expressed in any public transportation plan approved by either the general assembly or by the voters of Missouri. This proposed allocation and expenditure of moneys shall include the amounts of proposed allocation and expenditure of moneys in each of the categories listed in subdivision (1) of this subsection; ..." Section 21.795.2(3), RSMo 2009 (L. 2009 HB 683 merged with HB 752). (emphasis added).

The 2012 Proposed Allocation and Expenditure of Moneys for the 1992 15-Year Plan reports that the total construction funds available for the period 1992-2010 were \$18.3 billion as compared to the original 1992 Plan estimated revenues of \$12.6 billion. The increase in revenue is attributable primarily from federal receipts due to increased apportionments from the Transportation Equity Act for the 21st Century Act (TEA-21) and the Safe, Accountable, Flexible, Efficient Transportation Equity Act: A Legacy for Users (SAFETEA-LU) and the passage of the American Recovery and Reinvestment Act of 2009 (ARRA). In addition, \$3.9 billion of bond proceeds and additional motor vehicle sales tax revenues were added to construction funding available, which was not anticipated in the original 1992 plan.

2012 Proposed Allocation and Expenditure of Moneys - 1992 Fifteen Year Plan - RSMo 21.795.2 Millions of Dollars

										A	ctual																Total	Total
	1992	1993	1994	1995	1996	1997	1998	1999	2000	2001	2002	2003	2004	2005	2006	2007	2008	2009	2010	2011	2012	2013	2014	2015	2016	2017	1992-2010 2	2011-2017
Revenue:																												
Motor Fuel Tax Receipts	304	354	374	424	440	499	510	512	536	522	527	531	547	560	561	556	558	535	536	538	528	536	538	537	534	531	9,386	3,742
Less: Fuel Refunds	(27)	(30)	(30)	(37)	(37)	(39)	(46)	(42)	(42)	(44)	(34)	(34)	(35)	(40)	(40)	(41)	(38)	(36)	(34)	(36)	(32)	(35)	(35)	(35)	(35)	(35)	(949)	(243)
Net Motor Fuel	277	324	344	387	403	460	464	470	494	478	493	497	512	520	521	515	520	499	502	502	496	501	503	502	499	496	8,437	3,499
Licenses, Fees & Permits	195	200	203	215	222	228	229	239	241	274	255	256	257	266	282	252	272	265	265	266	269	273	275	279	281	282	6,541	1,925
M.V. Sales & Use Tax	88	95	114	123	130	136	147	156	178	163	180	171	177	174	170	257	257	234	244	263	277	271	278	285	293	299	5,160	1,966
Incidental Income	23	37	36	55	36	35	34	54	101	101	89	110	97	81	74	115	101	162	174	158	163	137	92	86	88	88	2,327	812
Road Fund Interest	4	2	3	5	6	6	8	9	9	16	12	12	7	9	23	37	44	25	10	12	9	17	21	17	18	11	352	105
Total State Funds	587	658	700	785	797	865	882	928	1,023	1,032	1,029	1,046	1,050	1,050	1,070	1,176	1,194	1,185	1,195	1,201	1,214	1,199	1,169	1,169	1,179	1,176	22,817	8,307
Bond Proceeds	0	0	0	0	0	0	0	0	0	256	413	0	263	0	370	830	541	136	1,108	0	0	0	0	0	0		3,917	0
Federal Reimbursement to MoDOT Program	270	317	339	373	338	360	372	394	563	551	740	664	594	682	670	696	796	731	1,028	1,473	954	938	782	796	822	808	10,477	6,573
Total Funds Available	857	975	1,039	1,158	1,135	1,225	1,254	1,322	1,586	1,839	2,182	1,710	1,907	1,732	2,110	2,702	2,531	2,052	3,331	2,674	2,168	2,137	1,951	1,965	2,001	1,984	37,211	14,880
Non Construction Disbursements:																												
Administration	27	28	26	27	28	26	24	25	ЛЛ	53	47	47	41	41	43	45	47	49	49	40	47	45	45	46	47	40	1,045	328
Fleet, Facilities, & Information Systems	0	0	0	0	<u> 1</u> 0	20 N	<u> </u>	0	103	101	99	110	105	107	99	108	106	105	112	97	70	80	79	80	81	81	1,723	568
Maintenance	244	254	326	301	284	299	273	277	284	291	264	290	339	394	401	417	437	470	471	470	430	436	437	447	453	463	9,452	3,136
Other State Agencies	122	130	139	137	169	173	175	167	171	196	182	176	181	197	170	188	199	197	198	226	241	223	225	231	234	241	4,888	1,621
Article X Refunds		0	0	0	n	0	36	31	17	10	0	1	0	0		n	0	n	n	0		0	0	0	0		95	0
Debt Service	0	0	0	0	0	0	0	0	0	1	25	44	55	76	114	155	168	198	219	283	274	290	292	293	284	304	3,075	2,020
Accelerated Program Payments	0	0	0	0	0	0	0	1	7	23	21	16	17	24	15	23	17	7	5	20	5	18	16	13	1	1	250	74
Total Non Construction	393	412	491	465	481	498	508	501	626	675	638	684	738	839	842	936	974	1,026	1,054	1,145	1,067	1.092	1,094		1.100	1.139	12,781	7,747
Total Holl Collection	000		101	100	101	100	000	001	020	010	000	001	100	000	0.12	000	011	1,020	1,001	1,110	1,001	1,002	1,001	1,110	1,100	1,100	12,101	.,
Available For Construction	464	563	548	693	654	727	746	821	960	1,164	1,544	1,026	1,169	893	1,268	1,766	1,557	1,026	2,277	1,529	1,101	1,045	857	855	901	845	19,866	7,133
Construction Program:										Δι	ctual																	
Preliminary & Construction Engineering	97	108	110	132	124	137	145	167	152	178	210	204	178	179	193	209	189	207	197	174	151	155	149	155	156	162	3,116	1,102
ROW Parcels	39	42	45	51	47	81	63	102	57	69	71	88	53	54	61	84	60	80	46	18	37	20	20	20	20	20	1,348	155
Awards & Utilities	356	347	400	458	496	488	522	519	698	727	962	917	914	730	1,009	1,112	1.004	1,113	1,245	1,155	1,071	876	682	697	706	715	19,919	5,902
Total	492	497	555	641	667	706	730	788	907	974	1,243	1.209	1.145	963	1,263	1,405	1,253	1,400	1,488	1,347	1,259	1,051	851	872	882	897	18,326	7,159
1544	102	101	000	011	001	100	700	100	001	011	1,210	1,200	1,110	000	1,200	1,100	1,200	1,100	1,100	1,011	1,200	1,001	001	0.2	002	001	10,020	1,100
Available For Construction	464	563	548	693	654	727	746	821	960	1.164	1.544	1.026	1,169	893	1,268	1,766	1,557	1,026	2,277	1,529	1,101	1,045	857	855	901	845	19,866	7,133
Funding from Cash Balances	28	(66)	7	(52)	13	(21)		(33)	(53)	(190)		183	(24)	70	(5)	(361)	(304)	374	(789)	(182)	158	1,043	(6)	17	(19)	52	(1,540)	7,133 26
Total Planned For Construction	492	497	555	641	667	706	(16) 730	788	907	974	(301) 1,243	1,209	1,145	963	1,263	1,405	, ,	1,400	1,488	1,347	1,259	1,051	851	872	882	897	18,326	7,159
i otal Flatilleu Foi Collstruction	492	491	บบบ	041	007	100	130	100	907	914	1,243	1,209	1,140	903	1,203	1,400	1,203	1,400	1,400	1,347	1,209	1,001	100	012	002	091	10,320	1,109

Notes:

- Motor fuel, licenses fees and permits, and m.v. sales and use taxes reflect inclusion of Hancock refund amounts for base revenue projections.
- Original 1992 Plan Projections did not include amounts for incidental income (which includes Local Fund & Innovative Finance construction). Contractor payments reflect amounts funded with incidental income.
- Federal reimbursement/construction contracts do not include federal pass-through work.
- Administration, Fleet, Facilities, & Information Systems, Maintenance, and Preliminary & Construction Engineering include fringe benefits.
- Maintenance includes Motorist Assist expenditures.

Schedule of Funds Expended by Project for Construction Work in Progress in FY 2012 RSMo 21.795.2(4)

Introduction

The information in this section is in accordance with the following section of the reporting statute. "(4) The amounts which were planned, estimated and expended for projects in the state highway and bridge construction program or any other projects relating to other modes of transportation in the preceding state fiscal year and amounts which have been planned, estimated or expended by project for construction work in progress;" Section 21.795.2(4), RSMo (A.L. 2009 H.B. 752)

Information in this section compares the cost estimates and expenditures for highway improvements currently in progress. The figures show MoDOT is practicing good fiscal management and is delivering good value for funds taxpayers invest in transportation. Cost estimates at the time projects appeared on the most recent Five-Year Highway and Bridge Construction Schedule are compared with costs, through the end of state fiscal year 2012, of projects that have been put under contract but have not been closed out. Included in the estimate and award costs are costs for preliminary engineering (developing the roadway and bridge plans), right of way, construction engineering (inspecting the project during construction) and construction.

The 833 projects in progress were estimated to cost \$4,546,237,000. The total project costs at award for those projects were \$4,285,637,000, which represents a difference of \$260,600,000 or 5.7 percent under estimate. These projects are not complete and additional changes will occur before the projects are finished, which in turn will affect the percentage difference.

For other modes of transportation, the estimate for capital projects in progress during state fiscal year 2012 totaled \$88,485,759. The actual contract cost for these projects is \$80,024,695 which represents a difference of \$8,461,064 or 9.6 percent under estimate. However, these projects are not complete and additional charges will occur before the projects are finished. These numbers do not include operating assistance for the other modes, such as Amtrak, State Transit Assistance Program, Missouri Elderly and Handicapped Transportation Assistance Program and traffic control tower operating assistance.

County location of project		Job number used to track project costs			Project estimate from the most recent program		Dollars spent on project through SFY 2012
County	Route	Job No.	Award Date	Description of Location/Improvement	Estimate *	Project Cost at Award *	Cost through SFY 2012
	Route location of project		Month and year in which work was started	Details of project description, improvement and location of project		Total project cost at award stage	

(Dollars are in Thousands)

Page 1 of 105

						iais are ili Tilot	<u>, , , , , , , , , , , , , , , , , , , </u>
County	Route	Job No.	Award Date	Description of Improvement / Location	Estimate *	Project Cost at Award *	Cost through SFY 2012
Andrew	29	2l2163C	5/2011	On-call preventive maintenance and pavement repair from Rte. K to Rte. 92 in Platte County. Includes I-229 in Andrew and Buchanan counties.	\$250	\$416	\$0
Andrew	29	2l2164C	5/2012	Job Order Contracting for pavement repair from Rte. K to Rte. 92 in Platte County. Includes I-229 in Andrew and Buchanan counties.	\$268	\$402	\$0
Andrew	0	1L1103	12/2010	Pavement improvements from Rte. W to Rte. Z near Cosby.	\$277	\$233	\$239
Andrew	W	1L1102	12/2010	Pavement improvements from Rte. 169 to Rte. 6 near St. Joseph.	\$363	\$312	\$314
Atchison	111	1L1200B	4/2011	Pavement improvements from I-29, near Rock Port, to Rte. W.	\$594	\$816	\$824
Atchison	136	1P0980	2/2011	Resurface driving lanes and improve shoulders from Rte. M to Rte. 71 near Burlington Junction.	\$3,747	\$3,578	\$3,543
Atchison	136	1P1047	5/2012	Replace bridge over Little Tarkio Creek, 0.4 mile east of Rte. M near Tarkio.	\$1,518	\$1,270	\$161
Atchison	136	1P2161	8/2009	Painting, redeck and bridge repairs of Missouri River bridge at Brownville, NE. (ARRA Funds providing \$9 million, \$5,654 million funded by other sources) *Economic Recovery Project*	\$15,710	\$9,533	\$9,766

^{*}Includes preliminary engineering, right of way, construction, and construction engineering. 10/17/2012

MoDOT

(Dollars are III Thousanus)											
County	Route	Job No.	Award Date	Description of Improvement / Location	Estimate *	Project Cost at Award *	Cost through SFY 2012				
Atchison	136	1P2199	2/2011	Install edgeline and centerline rumble stripes from Rte. M (Atchison Co.) to Rte. 71 (Nodaway Co.) near Burlington Junction.	\$74	\$65	\$59				
Atchison	136	1P3021	4/2012	Road repair and resurfacing work due to flooding from near Missouri River bridge to G Avenue, near Phelps City.	\$1,037	\$1,384	\$5				
Atchison	29	112155	6/2011	Grading, drainage, pavement, utilities and structure work to construct a new Welcome Center along southbound lane 0.9 mile south of Rte. 136 near Rock Port.	\$5,199	\$5,885	\$5,158				
Atchison	29	2l2163B	5/2011	On-call preventive maintenance and pavement repair from the Iowa State line to Rte. K in Andrew County.	\$250	\$430	\$121				
Atchison	29	2l2164B	5/2012	Job Order Contracting for pavement repair from the Iowa State line to Rte. K in Andrew County.	\$268	\$415	\$0				
Atchison	С	1L1200C	4/2011	Pavement improvements from Rte. 59 to Rte. O (north) in Westboro.	\$297	\$482	\$472				
Atchison	D	1\$3020	4/2012	Resurface roadways from damage due to flooding in Atchison County on Rte. D, Rte. E, and on Rte. U near the cities of Rock Port and Phelps City.	\$645	\$565	\$0				
Buchanan	169	1P2189	7/2010	Pavement improvements from Loop 29 (Belt Hwy.) to Rte. YY (Mitchell Ave.). Also includes Rte. 6 (Frederick Blvd.) from Rte. 169 (Belt Hwy.) east to I-29 in St. Joseph.	\$1,108	\$850	\$947				

(Dollars are in Thousands)

					(DOING	ars are ili Tilot	usanus)		
County	Route	Job No.	Award Date	Description of Improvement / Location	Estimate *	Project Cost at Award *	Cost through SFY 2012		
Buchanan	169	1P2196	7/2010	Pavement improvements from Rte. YY (Mitchell Ave.) to Loop 29 (Pear St.) in St. Joseph.	\$455	\$478	\$424		
Buchanan	29	112181	12/2011	Pavement and shoulder improvements 1.5 miles south of Rte. O, near Faucett, to Platte County line.	\$2,684	\$3,332	\$133		
Buchanan	45	1P2171	3/2012	Pavement improvements from Rte. 59 near Rushville to the Platte County line.	\$467	\$398	\$16		
Buchanan	59	1P0910Z	1/2004	Bridge deck repair for the Missouri River bridge at Atchison, Kansas.	\$244	\$175	\$0		
Buchanan	59	1P1013	5/2012	Intersection lighting at the intersection with Rte. 45, near Winthrop.	\$115	\$62	\$24		
Buchanan	FF	1L1100B	12/2010	Pavement improvements from Rte. 169 to Rte. H in Agency.	\$397	\$321	\$313		
Buchanan	0	1L1100C	12/2010	Pavement improvements from Rte. A to Rte. FF near Agency.	\$136	\$120	\$125		
Buchanan	Tyronne St.	1W0001	3/2010	Truck staging area along stockyard expressway, intersection improvements. Actual projects costs are charged to ARRA-ES00(001). *Economic Recovery Project*	\$1,300	\$987	\$0		
1			1			1			

MoDOT

					(Done	is are ili Tilot	iouriuo,
County	Route	Job No.	Award Date	Description of Improvement / Location	Estimate *	Project Cost at Award *	Cost through SFY 2012
Carroll	24	2P0779	1/2011	Roadway improvements from Carrollton to De Witt.	\$3,285	\$2,638	\$2,733
Clinton	35	111040	2/2009	Resurface north and southbound lanes from north of Shoal Creek to north of Rte. 116 near Lathrop. *Economic Recovery Project*	\$19,911	\$16,288	\$17,327
Clinton	A	1S1007	3/2011	Intersection improvements at Rte. T near Turney.	\$211	\$199	\$262
Daviess	13	1L1201	2/2012	Thin lift overlays in Daviess and Caldwell counties on Rte. 13 (Gallatin to Hamilton) and Bus. 36 in Hamilton.	\$1,079	\$1,091	\$1
Daviess	35	2l2163E	5/2011	On-call preventive maintenance and pavement repair from Rte. 6 in Daviess County to Rte. 92 in Clay County.	\$268	\$419	\$391
Daviess	35	2l2164E	5/2012	Job Order Contracting for pavement repair from Rte. 6 in Daviess County to Rte. 92 in Clay County.	\$268	\$394	\$0
Daviess	6	1P1037	2/2010	Resurface pavement and improve shoulders from Rte. 69 near Winston to east of Rte. CC near Gallatin.	\$2,581	\$1,780	\$1,737
Daviess	69	1S1038	2/2010	Resurface pavement and improve shoulders from I-35 to Rte. 6 near Winston.	\$1,005	\$773	\$773

^{*}Includes preliminary engineering, right of way, construction, and construction engineering. 10/17/2012

					(Done	ars are ili Tilot	acarrac,
County	Route	Job No.	Award Date	Description of Improvement / Location	Estimate *	Project Cost at Award *	Cost through SFY 2012
Dekalb	36	1B0801S	6/2011	Bridge improvements on Rte. 36 over Castile Creek and Grindstone Creek.	\$1,418	\$1,283	\$1,295
Dekalb	36	1P2217	2/2012	Pavement improvements on driving lanes and shoulders on the westbound lane from Rte. 31 South to 0.7 mile east of Rte. 31 North.	\$3,691	\$2,470	\$246
Dekalb	E	1L1111D	2/2011	Pavement improvements from Rte. 169 to Rte. D near Fairport.	\$806	\$724	\$807
Gentry	136	1P1016	3/2011	Resurface driving lanes and improve shoulders from west of Rte. C near Albany to the Harrison County line.	\$2,809	\$1,674	\$1,591
Gentry	169	1B0801U	12/2011	Replace bridge 0.6 mile north of Rte. E over old channel of Island Creek, near Stanberry.	\$957	\$289	\$286
Gentry	85	1B0801O	12/2011	Replace bridge on Rte. 85 over the Thompson River near Albany.	\$506	\$358	\$372
Gentry	A	1L1203	2/2012	Thin lift overlay from Evona to Rte. Z.	\$804	\$839	\$0
Grundy	65	2P0777	1/2010	Resurface pavement and improve shoulders from Rte. 6 to Rte. 190. Project will also improve sight distance at Rte. WW in Carroll County.	\$6,429	\$5,714	\$5,513

^{*}Includes preliminary engineering, right of way, construction, and construction engineering. 10/17/2012



						ars are ili Tilot	
County	Route	Job No.	Award Date	Description of Improvement / Location	Estimate *	Project Cost at Award *	Cost through SFY 2012
Grundy	65	2P2187	1/2010	Construct turn lanes and entrance upgrades on Route 65, one mile south of Route 6 in Trenton.	\$738	\$537	\$542
Harrison	35	2l2163D	5/2011	On-call preventive maintenance and pavement repair from the Iowa State line to Rte. 6 in Daviess County.	\$250	\$449	\$0
Harrison	35	2I2164D	5/2012	Job Order Contracting for pavement repair from the Iowa State line to Rte. 6 in Daviess County.	\$268	\$426	\$0
Harrison	69	1L1202	3/2012	Thin lift overlays on Rte. 69 from Rte. A to Rte. 136 in Bethany and on Rte. A from Rte. 69 to Rte. B near Ridgeway.	\$1,079	\$1,928	\$1,793
Harrison	M	1L1111E	2/2011	Pavement improvements from Rte. 169 to Rte. D near Eagleville.	\$431	\$362	\$355
Harrison	Т	1L1205D	4/2012	Pavement treatment from Iowa State line to Rte. 136.	\$550	\$431	\$0
Holt	111	1S3019	1/2012	Grading to repair scour hole due to flooding from Rte. 118 west 0.5 mile, near Big Lake.	\$329	\$440	\$734
Holt	111	1S3019B	4/2012	Roadway repair and resurfacing work due to flooding from Craig, south to Rte. 118 and from Rte. 159 south one mile.	\$1,800	\$1,006	\$11

^{*}Includes preliminary engineering, right of way, construction, and construction engineering. 10/17/2012

(Dollars are in Thousands)

				(Donars are in Thouse									
Route	Job No.	Award Date	Description of Improvement / Location	Estimate *	Project Cost at Award *	Cost through SFY 2012							
159	1L1105	12/2010	Pavement improvements from Rte. 59 to I-29 near Mound City.	\$195	\$189	\$176							
159	1P0777	7/2010	Payback to Nebraska for roadway and approaches for a new bridge over the Missouri River.	\$5,254	\$6,730	\$4,737							
159	1P0777B	7/2010	Construct main bridge span for new bridge over the Missouri River.	\$7,445	\$9,083	\$3,999							
159	1S3004	10/2011	Repair damaged sections of roadway due to flooding 0.7 mile west of Rte. 111 N to 0.7 mile east of Rte. 111 N.	\$4,797	\$2,901	\$3,784							
29	112162	1/2011	Pavement improvements from Rte. W to Rte. 59 intersection at Craig.	\$2,255	\$1,916	\$2,139							
29	112163	1/2011	Pavement improvements from Rte. 59 interchange to Rte. 118 at Mound City.	\$2,610	\$1,960	\$2,063							
E	1L1104	12/2010	Pavement improvements from Rte. 59 to Rte. 159 near Mound City.	\$258	\$263	\$283							
P	1S3018	4/2012	Resurface sections of roadways due to flooding in Holt County on Rte. P (near Big Lake), Rte. 113 (near Mound City) and Rte. 159 (near Big Lake).	\$1,401	\$1,108	\$7							
	159 159 159 29 29	159 1L1105 159 1P0777 159 1P0777B 159 1S3004 29 1I2162 29 1I2163	159 1L1105 12/2010 159 1P0777 7/2010 159 1P0777B 7/2010 159 1S3004 10/2011 29 112162 1/2011 29 112163 1/2011 E 1L1104 12/2010	159 1P0777 7/2010 Payback to Nebraska for roadway and approaches for a new bridge over the Missouri River. 159 1P0777 7/2010 Construct main bridge span for new bridge over the Missouri River. 159 1S3004 10/2011 Repair damaged sections of roadway due to flooding 0.7 mile west of Rte. 111 N to 0.7 mile east of Rte. 111 N. 29 112162 1/2011 Payement improvements from Rte. W to Rte. 59 intersection at Craig. 29 112163 1/2011 Payement improvements from Rte. 59 interchange to Rte. 118 at Mound City. E 1L1104 12/2010 Payement improvements from Rte. 59 to Rte. 159 near Mound City.	159 1L1105 12/2010 Pavement improvements from Rte. 59 to I-29 near Mound City. \$195 159 1P0777 7/2010 Payback to Nebraska for roadway and approaches for a new bridge over the Missouri River. \$5,254 159 1P0777B 7/2010 Construct main bridge span for new bridge over the Missouri River. \$7,445 159 1S3004 10/2011 Repair damaged sections of roadway due to flooding 0.7 mile west of Rte. 111 N to 0.7 mile east of Rte. 111 N. 29 112162 1/2011 Pavement improvements from Rte. W to Rte. 59 intersection at Craig. \$2,255 29 112163 1/2011 Pavement improvements from Rte. 59 interchange to Rte. 118 at Mound City. \$2,610 E 1L1104 12/2010 Pavement improvements from Rte. 59 to Rte. 159 near Mound City. \$258	159							

MoDOT

^{*}Includes preliminary engineering, right of way, construction, and construction engineering. 10/17/2012

(Dollars are in Thousands)							usurius)
County	Route	Job No.	Award Date	Description of Improvement / Location	Estimate *	Project Cost at Award *	Cost through SFY 2012
Linn	11	2L1111G	2/2011	Pavement improvements from Rte. 129 to Bus. 36.	\$1,688	\$1,411	\$1,384
Linn	F	2L1111H	2/2011	Pavement improvements from Rte. 11 to Rte. 36.	\$132	\$100	\$130
Mercer	136	2L1200I	3/2012	Pavement improvements from Rte. C to Rte. 139 South.	\$601	\$622	\$0
Mercer	65	2P0780	12/2009	Resurface pavement and improve shoulders from Iowa State line to Rte. 6 on Rte. 65; resurface Rte. M from Rte. 65 easterly 0.248 miles and Main Street from Rte. 65 easterly 0.112 miles.	\$8,440	\$7,408	\$7,047
Mercer	M	2L1200K	3/2012	Pavement improvements from Rte. 65 to Rte. W.	\$251	\$249	\$0
Mercer	W	2L1200J	3/2012	Pavement improvements from Rte. M to Rte. 136.	\$234	\$260	\$0
Nodaway	A	1B0801K	6/2011	Bridge improvements on Rte. A over Elkhorn Creek and on Rte. VV over Long Branch.	\$973	\$593	\$288
Nodaway	A	1B0803C	11/2011	Bridge painting on Rte. A over Elkhorn Creek and on Rte. VV over Long Branch in Nodaway County.	\$197	\$174	\$155

^{*}Includes preliminary engineering, right of way, construction, and construction engineering. 10/17/2012

					(= 0	ars are in Tho	
County	Route	Job No.	Award Date	Description of Improvement / Location	Estimate *	Project Cost at Award *	Cost through SFY 2012
Nodaway	Н	1L1200	11/2011	Thin lift overlays on Rte. H (Nodaway and Andrew counties) and Rte. VV (Nodaway County).	\$1,643	\$1,851	\$1,729
Nodaway	W	1L1111F	2/2011	Pavement improvements from Rte. 46 to Rte. YY near Worth.	\$571	\$529	\$529
Sullivan	E	2\$0792	11/2010	Bridge improvements over Medicine Creek drainage ditch 0.5 mile east of Rte. 139. Project involves bridge T0485.	\$627	\$612	\$621
Various	Various	1P0145	7/2010	Payment for 3M tape installation warranty. Northwest District share.	\$127	\$140	\$111
Various	Various	1P2145	0/2007	3M tape installation at various locations throughout the Northwest District.	\$455	\$430	\$1,111
Various	Various	1P2184	6/2010	On-call guardcable and guardrail repair contract on various major routes in the Northwest District.	\$323	\$233	\$21
Various	Various	2P2145	0/2007	3M tape installation at various locations throughout the Northwest District.	\$831	\$861	\$1,127
Worth	169	1P1980	12/2011	Pavement and shoulder improvements from Rte. 46 in Grant City to Rte. 136 in Gentry County.	\$4,416	\$4,320	\$59

^{*}Includes preliminary engineering, right of way, construction, and construction engineering. 10/17/2012



(Dollars are in Thousands)

Route	Job No.	Award Date	Description of Improvement / Location	Estimate *	Decises Cost	0 441 1
		Awara Date	Description of improvement/Location	Estillate	Project Cost at Award *	Cost through SFY 2012
YY	1L1111G	2/2011	Pavement improvements from Rte. W to Rte. 169 near Worth.	\$162	\$160	\$156
63	2P0483H	6/2009	Construct 6 miles of new two-lane roadway on four-lane right of way on the east side of Kirksville from Benton Way to the Rte. 6 connection. *Economic Recovery Project*	\$20,702	\$20,445	\$22,108
63	2P0483I	7/2010	Construct new two-lane roadway on four-lane right of way east of Kirksville from 0.25 mile south of Rte. 6 to 2 miles south of Rte. 6.	\$10,834	\$10,714	\$11,468
63	2P2204	4/2012	Drainage and sidewalk improvements in Kirksville.	\$753	\$437	\$123
В	3L1201	12/2011	Thin lift overlay from Rte. J West junction to Rte. 54.	\$418	\$450	\$1
IJ	3L1200D	12/2011	Thin lift overlay from Rte. 54 in Mexico to end of state maintenance.	\$355	\$387	\$1
КК	3L1201B	12/2011	Thin lift overlay from Rte. B North junction to Rtes. 19/54 in Laddonia.	\$212	\$214	\$1
W	3S2010E	1/2010	Thin lift overlay from Rte. V in Vandalia to Rte. K east junction.	\$294	\$414	\$424
	63 63 B JJ	63 2P0483H 63 2P0483I 63 2P2204 B 3L1201 JJ 3L1200D KK 3L1201B	63 2P0483H 6/2009 63 2P0483I 7/2010 63 2P2204 4/2012 B 3L1201 12/2011 JJ 3L1200D 12/2011 KK 3L1201B 12/2011	63 2P0483H 6/2009 Construct 6 miles of new two-lane roadway on four-lane right of way on the east side of Kirksville from Benton Way to the Rte. 6 connection. "Economic Recovery Project" 63 2P0483I 7/2010 Construct new two-lane roadway on four-lane right of way east of Kirksville from 0.25 mile south of Rte. 6 to 2 miles south of Rte. 6. 63 2P2204 4/2012 Drainage and sidewalk improvements in Kirksville. B 3L1201 12/2011 Thin lift overlay from Rte. J West junction to Rte. 54. JJ 3L1200D 12/2011 Thin lift overlay from Rte. 54 in Mexico to end of state maintenance. KK 3L1201B 12/2011 Thin lift overlay from Rte. B North junction to Rtes. 19/54 in Laddonia.	63 2P0483H 6/2009 Construct 6 miles of new two-lane roadway on four-lane right of way on the east side of Kirksville from Benton Way to the Rte. 6 connection. *Economic Recovery Project* 63 2P0483I 7/2010 Construct new two-lane roadway on four-lane right of way east of Kirksville from 0.25 mile south of Rte. 6 to 2 miles south of Rte. 6. 63 2P2204 4/2012 Drainage and sidewalk improvements in Kirksville. 8753 B 3L1201 12/2011 Thin lift overlay from Rte. J West junction to Rte. 54. \$418 JJ 3L1200D 12/2011 Thin lift overlay from Rte. 54 in Mexico to end of state maintenance. \$355 KK 3L1201B 12/2011 Thin lift overlay from Rte. B North junction to Rtes. 19/54 in Laddonia.	63 2P0483H 6/2009 Construct 6 miles of new two-lane roadway on four-lane right of way on the east side of Kirksville from Benton Way to the Rte. 6 connection. "Economic Recovery Project" \$20,702 \$20,445 63 2P0483I 7/2010 Construct new two-lane roadway on four-lane right of way east of Kirksville from 0.25 \$10,834 \$10,714 mile south of Rte. 6 to 2 miles south of Rte. 6. 63 2P2204 4/2012 Drainage and sidewalk improvements in Kirksville. \$753 \$437 B 3L1201 12/2011 Thin lift overlay from Rte. J West junction to Rte. 54. \$418 \$450 JJ 3L1200D 12/2011 Thin lift overlay from Rte. 54 in Mexico to end of state maintenance. \$355 \$387 KK 3L1201B 12/2011 Thin lift overlay from Rte. B North junction to Rtes. 19/54 in Laddonia. \$212 \$214

^{*}Includes preliminary engineering, right of way, construction, and construction engineering. 10/17/2012

MoDOT

	Joh No Award Da				ollars are in Thousands)	
Route	Job No.	Award Date	Description of Improvement / Location	Estimate *	Project Cost at Award *	Cost through SFY 2012
С	3B0801I	5/2010	Bridge rehabilitation on Rte. C over BNSF railroad and Rte. NN over Fox River.	\$1,221	\$1,341	\$1,322
47	3P2174	8/2011	Intersection improvements at Fairgrounds Road and Ellis Avenue in Troy.	\$847	\$991	\$980
47	3P2208	1/2011	Pavement treatment from 0.7 mile east of Rte. 61 to 0.1 mile west of Main Street in Troy.	\$969	\$881	\$974
47	3P2208B	11/2011	Pavement improvements from 0.1 mile west of Main Street to 0.3 mile west of Rtes. H and J in Troy.	\$646	\$624	\$427
61	3P2147	2/2012	Pavement improvements on northbound lanes from 0.2 mile south of Rtes. K and V to 1.5 miles north of Rte. Z near Eolia.	\$2,146	\$2,004	\$44
79	3P0460	4/2012	Replace bridge over Sandy Creek 1 mile north of Rte. Y.	\$2,312	\$2,831	\$283
A	2L1205C	2/2012	Pavement treatment from Rte. DD in Lincoln County to I-70 near Pendleton in Warren County.	\$284	\$276	\$0
В	2L1205G	2/2012	Pavement treatment from Rte. 61 to Rte. 79 in Elsberry.	\$253	\$275	\$0
	C 47 47 47 A7 A	C 3B0801I 47 3P2174 47 3P2208 47 3P2208B 61 3P2147 79 3P0460 A 2L1205C	C 3B0801I 5/2010 47 3P2174 8/2011 47 3P2208 1/2011 47 3P2208B 11/2011 61 3P2147 2/2012 79 3P0460 4/2012 A 2L1205C 2/2012	C 3B08011 5/2010 Bridge rehabilitation on Rte. C over BNSF railroad and Rte. NN over Fox River. 47 3P2174 8/2011 Intersection improvements at Fairgrounds Road and Ellis Avenue in Troy. 47 3P2208 1/2011 Pavement treatment from 0.7 mile east of Rte. 61 to 0.1 mile west of Main Street in Troy. 47 3P2208B 11/2011 Pavement improvements from 0.1 mile west of Main Street to 0.3 mile west of Rtes. H and J in Troy. 61 3P2147 2/2012 Pavement improvements on northbound lanes from 0.2 mile south of Rtes. K and V to 1.5 miles north of Rte. Z near Eolia. 79 3P0460 4/2012 Replace bridge over Sandy Creek 1 mile north of Rte. Y. A 2L1205C 2/2012 Pavement treatment from Rte. DD in Lincoln County to I-70 near Pendleton in Warren County.	C 3B08011 5/2010 Bridge rehabilitation on Rte. C over BNSF railroad and Rte. NN over Fox River. \$1,221 47 3P2174 8/2011 Intersection improvements at Fairgrounds Road and Ellis Avenue in Troy. \$847 47 3P2208 1/2011 Pavement treatment from 0.7 mile east of Rte. 61 to 0.1 mile west of Main Street in Troy. \$969 47 3P2208B 11/2011 Pavement improvements from 0.1 mile west of Main Street to 0.3 mile west of Rtes. H and J in Troy. \$646 61 3P2147 2/2012 Pavement improvements on northbound lanes from 0.2 mile south of Rtes. K and V to 1.5 miles north of Rte. Z near Eolia. \$2,146 79 3P0460 4/2012 Replace bridge over Sandy Creek 1 mile north of Rte. Y. \$2,312 A 2L1205C 2/2012 Pavement treatment from Rte. DD in Lincoln County to I-70 near Pendleton in Warren County.	A 2L1205C 2/2012 Bridge rehabilitation on Rte. C over BNSF railroad and Rte. NN over Fox River. \$1,221 \$1,341

^{*}Includes preliminary engineering, right of way, construction, and construction engineering. 10/17/2012

	(Dollars are III Thousand						
County	Route	Job No.	Award Date	Description of Improvement / Location	Estimate *	Project Cost at Award *	Cost through SFY 2012
Lincoln	E	3S2010C	1/2010	Thin lift overlay from Rte. O North junction to Rte. UU in Silex.	\$585	\$526	\$552
Lincoln	JJ	2L1205F	2/2012	Pavement treatment from Rte. W to Rte. 79 near Elsberry.	\$182	\$173	\$0
Lincoln	Old Cap Au Gris	3P2171E	2/2011	Bridge improvements on Old Cap Aus Gris Road over Rte. 61 in Troy.	\$99	\$62	\$63
Lincoln	UU	3S2010F	1/2010	Thin lift overlay from Rte. Z to Rte. E in Silex.	\$247	\$219	\$228
Macon	36	2L1200D	3/2012	Pavement improvements from Gantz Street to Long Branch Lake Road in Macon.	\$114	\$146	\$167
Macon	36	2L1200E	3/2012	Pavement improvements from old Rte. 36 to Sunset Drive in Macon.	\$217	\$232	\$227
Macon	36	2L1200H	3/2012	Pavement improvements from Prospect Drive to Rte. 36 in Macon.	\$142	\$165	\$152
Macon	36	2P0772	2/2010	Resurface pavement and improve shoulders on westbound lanes from Kellogg Street in Macon to Shelby County line.	\$2,520	\$2,352	\$2,284

^{*}Includes preliminary engineering, right of way, construction, and construction engineering. 10/17/2012

(Dollars are in Thousands)

(Dollars are III Thousands)							
County	Route	Job No.	Award Date	Description of Improvement / Location	Estimate *	Project Cost at Award *	Cost through SFY 2012
Macon	Adair St.	2L1200C	3/2012	Pavement improvements on old Rte. O in Bevier.	\$30	\$42	\$42
Macon	Various	2P0483J	1/2011	Wetland mitigation for Alternate Rte. 63 project in Kirksville. Mitigation project located near the intersection of Mesquite St. and Bear Creek in Macon County.	\$596	\$653	\$632
Marion	168	3S0781	3/2012	Replace bridge over North River 1.4 miles west of Rte. C.	\$2,556	\$2,023	\$446
Marion	24	3B0801M	2/2010	Rehabilitate bridge on Rte. 24 over North River and Bus. Rte. 61 over Rte. 24.	\$3,233	\$2,075	\$2,123
Marion	24	3P2197	10/2010	Payment in SFY 2011 for joint repair on Quincy Memorial Bridge.	\$128	\$109	\$62
Marion	24	3P2211	3/2012	Intersection improvements at various locations through Palmyra.	\$831	\$1,469	\$94
Marion	36	3P0791	11/2010	Pavement surface treatment on eastbound lanes from 0.4 mile west of Bus. 36 West junction to Old Hwy. 36.	\$693	\$459	\$647
Marion	61	3P0714	6/2012	Intersection improvements at West Ely Road and Pleasant Street in Hannibal.	\$705	\$1,757	\$608
	-1	1	1	ı	I .	1	(

MoDOT

(Dollars are in Thousands)

CC D	Job No. 3B0801L 3S2231	5/2011	Description of Improvement / Location Bridge improvements on Rte. CC over South Fork North River in Marion County and Rte. T over Salt River in Shelby County.	Estimate * \$1,477	Project Cost at Award * \$1,379	Cost through SFY 2012 \$1,433
			Bridge improvements on Rte. CC over South Fork North River in Marion County and Rte. T over Salt River in Shelby County.	\$1,477	\$1,379	\$1,433
D	3S2231					
		5/2012	Pedestrian improvements on east side of road from County Road 14 to Rte. 168.	\$28	\$27	\$3
Т	3L1200B	11/2011	Thin lift overlay from 0.8 mile south of Rte. 79 in Hannibal to Rte. N.	\$326	\$376	\$7
107	3S2190B	6/2011	Pavement and bridge improvements on Rte. 107 over Mark Twain Lake near Florida (2 bridges) and Rte. FF over N. Fork Salt River near Stoutsville.	\$3,808	\$3,042	\$2,861
24	3P0784	11/2010	Pavement surface treatment from 1.6 miles east of Rte. U east to 0.5 mile east of Rte. HH, near Stoutsville (2 disconnected sections).	\$951	\$749	\$753
24	3P2153	11/2011	Pavement improvements from Randolph County line to 1.1 miles west of Rte. U near Paris.	\$4,394	\$4,323	\$2,919
70	3L1100H	12/2010	Pavement treatment from Rte. F at High Hill to Rte. A in Warren County.	\$517	\$454	\$471
70	3P2224	5/2012	Job Order Contracting for guard cable repair on I-70 in Montgomery and Warren counties, Rte. 47 in Warren County and Rte. T in Ralls County.	\$755	\$302	\$250
	70	24 3P2153 70 3L1100H	24 3P2153 11/2011 70 3L1100H 12/2010	HH, near Stoutsville (2 disconnected sections). 24 3P2153 11/2011 Pavement improvements from Randolph County line to 1.1 miles west of Rte. U near Paris. 70 3L1100H 12/2010 Pavement treatment from Rte. F at High Hill to Rte. A in Warren County.	HH, near Stoutsville (2 disconnected sections). Pavement improvements from Randolph County line to 1.1 miles west of Rte. U near Paris. \$4,394 Pavement treatment from Rte. F at High Hill to Rte. A in Warren County. \$517	HH, near Stoutsville (2 disconnected sections). HH, near Stoutsville (2 disconnected sections). HH, near Stoutsville (2 disconnected sections). Pavement improvements from Randolph County line to 1.1 miles west of Rte. U near Paris. \$4,394 \$4,323 Pavement treatment from Rte. F at High Hill to Rte. A in Warren County. \$517 \$454

^{*}Includes preliminary engineering, right of way, construction, and construction engineering. 10/17/2012

MoDOT Page 14 of 105

(Dollars are in Thousands)

Page 15 of 105

			1		(DOILE	isarius)	
County	Route	Job No.	Award Date	Description of Improvement / Location	Estimate *	Project Cost at Award *	Cost through SFY 2012
Montgomery	94	2L1205B	3/2012	Pavement treatment from Rte. 19 in Montgomery County to Rte. T, near Augusta, in St. Charles County (2 disconnected sections).	\$727	\$690	\$0
Montgomery	94	3L1100E	12/2010	Pavement treatment from Rte. P to 0.1 mile west of Rte. 19 near McKittrick.	\$253	\$213	\$232
Montgomery	Y	3L1200F	11/2011	Thin lift overlay from Rte. 19 to Rte. E in Jonesburg.	\$768	\$683	\$694
Pike	54	2P3005	3/2012	Bridge repair on the Champ Clark Mississippi River bridge at Louisiana.	\$228	\$284	\$364
Pike	61	3P2210B	2/2012	Pavement improvements on southbound lanes from 0.2 mile north of Rte. OO in Pike County to Rtes. B and E in Lincoln County and on northbound lanes from 1.5 miles north of Rte. Z in Lincoln County to 0.2 mile north of Rte. OO in Pike County.	\$1,135	\$1,245	\$27
Pike	79	3P2177	4/2011	Grading, drainage and paving to correct slide areas from 0.3 mile south of Rte. TT, south 0.7 mile.	\$3,518	\$3,042	\$3,234
Pike	Н	2L1205I	2/2012	Pavement treatment from Rte. W South junction to Rte. 79 in Annada.	\$89	\$89	\$85
Pike	UU	3L1200C	11/2011	Thin lift overlay from Rte. 61 to Rte. 54 near Louisiana.	\$449	\$456	\$458

(Dollars are in Thousands)

						ars are in Thou	
County	Route	Job No.	Award Date	Description of Improvement / Location	Estimate *	Project Cost at Award *	Cost through SFY 2012
Pike	Y	3S2010D	1/2010	Thin lift overlay from Bus. 61 in Bowling Green to County Road 486.	\$132	\$144	\$145
Pike	Z	2L1205H	2/2012	Pavement treatment from Rte. 161 in Pike County to Rte. 61, near Whiteside, in Lincoln County.	\$369	\$355	\$340
Ralls	154	3L1200E	12/2011	Thin lift overlay from Rte. 19 South junction to Rte. 54 near Vandalia.	\$637	\$627	\$1
Ralls	19	3P2152	2/2012	Pavement improvements from 0.2 mile east of Rte. 61 in Ralls County to Rte. J in Audrain County.	\$4,157	\$4,657	\$142
Randolph	3	2L1200B	3/2012	Pavement improvements from Rte. T to Rte. 24.	\$752	\$681	\$653
Randolph	В	2L1200F	3/2012	Pavement improvements from Rte. A to Rte. 63.	\$480	\$454	\$446
Randolph	М	2L1200G	3/2012	Pavement improvements from Rte. 63 in Randolph County to Rte. 151 North junction in Monroe County, near Madison.	\$587	\$586	\$578
Scotland	136	3S2222	5/2012	Pedestrian improvements on both sides of road from bridge over abandoned railroad to Rte. 136 in Memphis.	\$95	\$53	\$6

^{*}Includes preliminary engineering, right of way, construction, and construction engineering. 10/17/2012

MoDOT Page 16 of 105

36 /arious /arious	Job No. 3P0792 2P0145 3P0145	7/2010 7/2010	Pavement treatments on eastbound lanes from 0.3 mile east of Macon Co. line east to 1.7 miles west of Rte. Z (3 disconnected sections). Payment beginning in SFY 2011 for 3M tape installation warranty. Northeast District share. Payment beginning in SFY 2011 for 3M tape installation warranty. Funding by operations funds.	\$7,125 \$7,125 \$16	Project Cost at Award * \$6,034 \$19	\$6,135 \$14
/arious /arious	2P0145 3P0145	7/2010	1.7 miles west of Rte. Z (3 disconnected sections). Payment beginning in SFY 2011 for 3M tape installation warranty. Northeast District share. Payment beginning in SFY 2011 for 3M tape installation warranty. Funding by	\$16	\$19	\$14
/arious	3P0145	7/2010	Payment beginning in SFY 2011 for 3M tape installation warranty. Funding by			
				\$60	\$66	\$54
/arious	3P2145			1		
		0/2007	3M tape installation at various locations throughout the Northeast District.	\$341	\$314	\$897
/arious	3P2223	5/2012	Job Order Contracting for guardrail repair at various locations in the Northeast District.	\$305	\$164	\$100
47	3P0513	4/2011	Bridge improvements over Tuque Creek 1.3 miles south of Rte. 94 north junction.	\$1,295	\$1,249	\$1,297
70	3l2149	11/2010	Pavement treatment on westbound lanes from the St. Charles County line to 1 mile east of Rte. F (2 disconnected sections).	\$4,371	\$3,769	\$4,458
	312175	11/2011	Pavement improvements on eastbound lanes from 0.5 mile west of Rte. 47 to the St. Charles County line.	\$2,867	\$2,718	\$2,469
7	70			east of Rte. F (2 disconnected sections). ro 3 2175	east of Rte. F (2 disconnected sections). east of Rte. F (2 disconnected sections). page 11/2011 Pavement improvements on eastbound lanes from 0.5 mile west of Rte. 47 to the St. \$2.867	east of Rte. F (2 disconnected sections). payment improvements on eastbound lanes from 0.5 mile west of Rte. 47 to the St. \$2,718

^{*}Includes preliminary engineering, right of way, construction, and construction engineering. 10/17/2012

(Dollars are ill Thousands)							asarras _j
County	Route	Job No.	Award Date	Description of Improvement / Location	Estimate *	Project Cost at Award *	Cost through SFY 2012
Warren	70	3L1100I	12/2010	Pavement treatment from Rte. B to end of state maintenance in Warrenton.	\$250	\$222	\$242
Warren	94	3P2171D	2/2011	Bridge improvements over Charrette Creek 0.4 mile west of Rte. 47 near Marthasville.	\$178	\$97	\$92
Warren	AA	3L1200G	11/2011	Thin lift overlay from I-70 north outer road in Warrenton to end of state maintenance.	\$225	\$174	\$0
Warren	Н	2L1205D	2/2012	Pavement treatment from I-70 to Rte. M near Innsbrook.	\$92	\$88	\$0
Warren	ММ	3L1100J	11/2011	Pavement improvements from Old Rte. 40 to Rte. M in Warrenton.	\$158	\$268	\$20
Warren	W	2L1205E	2/2012	Pavement treatment from Rte. A to Rte. 47 in Warrenton.	\$227	\$214	\$0
Cass	58	4 \$2390	12/2011	Pavement improvements from Prairie Road to Rte. 291 and from Rte. 291 to the Johnson County line.	\$3,739	\$2,426	\$118
Cass	7	4B0801I	12/2011	Bridge improvements on Rte. 7 north of 227th Street in Cass County, Rte. 69 over Branch Williams Creek in Clay County, and Rte. M over Honey Creek in Henry County.	\$1,502	\$1,181	\$1,208
-	1	1	1	1	I.	1	1

^{*}Includes preliminary engineering, right of way, construction, and construction engineering. 10/17/2012

(Donars are in Thousands)							
County	Route	Job No.	Award Date	Description of Improvement / Location	Estimate *	Project Cost at Award *	Cost through SFY 2012
Cass	71	4P1707	7/2008	Replace bridges and upgrade interchange at 163rd Street.	\$13,977	\$15,107	\$14,714
Cass	71	4P1708	7/2008	Construct new interchange 2 miles south of Rte. 58.	\$16,727	\$11,252	\$11,256
Cass	71	4P1989	9/2011	Construct new overpass at 283rd Street near Harrisonville as part of the upgrade to I-49.	\$1,809	\$1,741	\$1,195
Cass	71	4P1989B	9/2011	Construct new interchange at 307th Street near Harrisonville as part of the upgrade to I-49.	\$3,671	\$3,493	\$1,804
Cass	71	4P1989C	9/2011	Construct new overpass at 327th Street near Harrisonville as part of the upgrade to I-49.	\$2,209	\$1,958	\$1,532
Cass	71	4P1989D	11/2011	Upgrade signage for conversion to interstate standards at various locations in Cass and Jackson counties as part of the upgrade to I-49.	\$2,538	\$1,302	\$679
Cass	С	4S2401	3/2012	Bridge improvements over Rte. 71 in Peculiar.	\$1,266	\$2,200	\$19
Cass	J	4S2179	12/2010	Pavement improvements from Rte. 58 to Rte. 71 near Raymore.	\$1,781	\$1,372	\$1,709

^{*}Includes preliminary engineering, right of way, construction, and construction engineering. 10/17/2012

					1=	ars are in Tho	
County	Route	Job No.	Award Date	Description of Improvement / Location	Estimate *	Project Cost at Award *	Cost through SFY 2012
Cass	Т	4\$2391	3/2012	Contract chip seal treatments on various lettered routes in Cass County.	\$752	\$746	\$682
Cass	W	4B0802E	2/2011	Bridge improvements on Rte. W over Grand River, on Rte. Z over Clear Creek and Rte. O over Owens Creek.	\$1,058	\$1,343	\$1,377
Cass	West Outer Rd.	4\$2030	6/2011	Pavement improvements on Rte. 71 outer road from north of bridge over South Grand River to Rte. A near the city of Archie.	\$408	\$439	\$369
Cass	Y	4S2391B	3/2012	Thin pavement treatments on various routes in Cass County.	\$1,448	\$1,314	\$444
Clay	10	4B0801J	5/2010	Bridge rehabilitation on Rte. 10 over Rte. 69 in Clay County and over Fishing River in Ray County.	\$1,361	\$942	\$980
Clay	169	4P2026	9/2010	Median protection from 68th St. to the city of Smithville.	\$2,694	\$1,949	\$2,182
Clay	169	4S1670	2/2012	Pavement improvements from I-29 South to the north end of the Broadway Bridge.	\$3,723	\$1,833	\$1,423
Clay	169	4S1670B	5/2012	Bridge improvements over the Missouri River levee within the limits of Kansas City.	\$4,817	\$5,887	\$2

^{*}Includes preliminary engineering, right of way, construction, and construction engineering. 10/17/2012

					(DOIN	ars are ili Tilot	usurius,
County	Route	Job No.	Award Date	Description of Improvement / Location	Estimate *	Project Cost at Award *	Cost through SFY 2012
Clay	169	4U1165	11/2011	Construction of a new interchange at NW 96th Street and connecting into city streets at North Oak and North Summit Streets within Kansas City.	\$13,070	\$11,154	\$5,205
Clay	169	4U1166	11/2011	Construction of a new interchange at NW 108th Street and city street connections to North Oak Street within Kansas City.	\$15,266	\$13,923	\$2,294
Clay	169	4U1314B	5/2012	Pavement improvements, median drainage, and metal wall rehabilitation along northbound lanes from north of downtown airport to south of Rte. 9 interchange in North Kansas City.	\$18,015	\$10,582	\$1,471
Clay	169	4U1314C	5/2011	Test project for metal bin wall repairs along northbound lanes from north of downtown airport to south of Rte. 9 interchange.	\$410	\$476	\$432
Clay	210	412370B	6/2012	Double box culvert repair and extention at the southeast corner of Route 210 and Searcy Creek Parkway.	\$513	\$418	\$0
Clay	210	4S2165	11/2011	Pavement improvements from Walker Road to east of I-435 in Kansas City.	\$3,241	\$3,573	\$3,111
Clay	210	4S2326	11/2011	Pavement improvements from Ameristar Dr. to Rte. 291.	\$3,300	\$2,133	\$2,406
Clay	29	411507	12/2007	Reconstruct and widen the corridor including the bridge over the MO River from Rte. 210 to north leg of downtown loop.	\$253,837	\$270,914	\$270,057
]							

^{*}Includes preliminary engineering, right of way, construction, and construction engineering. 10/17/2012



					(DOIN	ars are ili ililoi	usurius _j
County	Route	Job No.	Award Date	Description of Improvement / Location	Estimate *	Project Cost at Award *	Cost through SFY 2012
Clay	29	412328	1/2011	Pavement improvements from Vivion Rd. to Parvin Rd. in the City of Kansas City.	\$1,787	\$1,428	\$1,443
Clay	35	411382	1/2010	Pavement treatments and bridge rehabilitation from Clinton County line to Fishing River.	\$24,598	\$21,190	\$20,875
Clay	35	412305	12/2010	Bridge improvements over Lightburne Street.	\$1,280	\$1,144	\$656
Clay	69	4P1963	11/2009	Pavement treatments from I-35 to the Fishing River.	\$2,035	\$1,728	\$1,979
Clay	92	4B0801M	3/2011	Bridge improvements on Rte. 92 over First Creek in Clay County and Rte. B over Platte River in Platte County.	\$1,355	\$1,200	\$1,651
Clay	92	4P2332D	11/2011	Pavement improvements from Rte. DD to Nations Road and from Platte/Clay Way to Rte. 33.	\$1,423	\$1,417	\$1,247
Clay	W	4S2372	3/2012	Bridge improvements over Smithville Reservoir.	\$341	\$496	\$471
Jackson	150	402397	3/2012	Construct a shared use path between Prospect Road and Thunderbird Road in Kansas City.	\$682	\$569	\$2

^{*}Includes preliminary engineering, right of way, construction, and construction engineering. 10/17/2012

					(2011)	ars are in Tho	1041140)
County	Route	Job No.	Award Date	Description of Improvement / Location	Estimate *	Project Cost at Award *	Cost through SFY 2012
Jackson	150	4P2205	6/2008	Water line relocation from Colorado Street to east of White Street in Kansas City.	\$1,603	\$1,811	\$1,772
Jackson	150	4P2225	6/2008	Installation of water line from US 71 to Lumpkins Fork Creek.	\$4,275	\$3,522	\$3,188
Jackson	150	4P2251	9/2010	Construction of a new interchange at Botts Road in the city of Kansas City.	\$24,799	\$14,962	\$11,630
Jackson	150	4P2251B	3/2012	Construction of a new interchange at Thunderbird Road at Thunderbird Road in Kansas City.	\$5,197	\$3,840	\$748
Jackson	150	4U1130B	6/2008	Widen to four lanes from Rte. 71 to Lumpkins Fork Creek in the City of Grandview. First phase of construction of job 4U1130.	\$11,075	\$14,226	\$13,953
Jackson	24	4P2234	3/2011	Pavement improvements from Blue Mills Road to the Lafayette County line.	\$6,495	\$4,695	\$4,337
Jackson	291	4P1956	6/2010	Pavement improvements from Rte. 210 to south of Rte. 78 in the cities of Sugar Creek and Independence.	\$2,063	\$1,553	\$1,475
Jackson	291	4P2161	11/2011	Pavement improvements from 39th Street to just south of Rte. 78 in Independence.	\$1,257	\$2,729	\$2,135

^{*}Includes preliminary engineering, right of way, construction, and construction engineering. 10/17/2012

					1-0	ars are in Tho	,
County	Route	Job No.	Award Date	Description of Improvement / Location	Estimate *	Project Cost at Award *	Cost through SFY 2012
Jackson	35	402349	4/2012	Improve drainage grates, sidewalk condition and accessibility to the Wyandotte Bridge over I-70 in downtown Kansas City.	\$130	\$81	\$20
Jackson	350	4S2195	2/2011	Median protection from I-470 to approximately 1.5 miles west near the cities of Raytown and Lee's Summit.	\$309	\$291	\$259
Jackson	40	4P1669	2/2012	Pavement improvements from Sterling Avenue to Rte. BB.	\$5,952	\$5,160	\$88
Jackson	40	4S1965	1/2010	Pavement and shoulder treatments from 31st Street to Harvard Avenue in the City of Kansas City.	\$1,409	\$2,203	\$1,576
Jackson	40	4\$2029	6/2012	Cost Share project with City of Grain Valley for intersection and roadway improvements to Rte. 40 and Rtes. AA/BB in the City of Grain Valley.	\$18,190	\$13,461	\$991
Jackson	435	4l1121B	3/2011	Interchange improvements at Front Street in the City of Kansas City.	\$11,653	\$10,879	\$11,190
Jackson	435	4l1597B	1/2010	Utility relocation at Rte. 40/I-435.	\$766	\$1,074	\$1,150
Jackson	435	411964	1/2010	Resurfacing from Rte. 78 to Rte. 24 in the City of Kansas City.	\$2,838	\$1,888	\$1,707

^{*}Includes preliminary engineering, right of way, construction, and construction engineering. 10/17/2012

(Dollars are in Thousands)

					(2011)	ars are ili Tilot	iouriuo,
County	Route	Job No.	Award Date	Description of Improvement / Location	Estimate *	Project Cost at Award *	Cost through SFY 2012
Jackson	435	4l2155	1/2011	Pavement improvements from Rte. 78 to south of Bannister Rd. in Kansas City.	\$9,430	\$4,674	\$3,924
Jackson	435	412189	2/2011	Guard cable upgrades at various locations in or near the city of Kansas City.	\$1,837	\$1,278	\$1,260
Jackson	435	412355	12/2011	Pavement improvements from State Line Road to Bannister Road within Kansas City.	\$3,172	\$1,751	\$1,717
Jackson	470	410766J	6/2005	Reconstruct I-435/I-470/US 71 interchange, new SB 71 and 435 ramps, finish NB 435, add lane EB 435 at US 71, 470/435 from I-435 at US 71 to I-470 at Hillcrest Overpass.	\$8,429	\$11,595	\$11,231
Jackson	470	4l1679	1/2011	Pavement improvements from west of Raytown Rd. to I-70 in the city of Lee's Summit.	\$5,292	\$3,653	\$4,022
Jackson	50	4P2025	2/2011	Median protection from 2nd Street to Chipman Road in the city of Lee's Summit.	\$381	\$519	\$543
Jackson	50	4P2281	11/2010	Pavement improvements from Rte. RA to the Johnson County line.	\$3,389	\$2,653	\$2,851
Jackson	670	4I2023B	5/2011	Bridge improvements at Broadway Street within Kansas City.	\$6,726	\$6,190	\$6,174
<u> </u>							

MoDOT

					(DOIIC	ars are ili ililoi	usanus)
County	Route	Job No.	Award Date	Description of Improvement / Location	Estimate *	Project Cost at Award *	Cost through SFY 2012
Jackson	7	4S1752	4/2011	Payback to Blue Springs in SFY 2011 for intersection improvements at Colbern Road.	\$3,160	\$3,261	\$3,170
Jackson	7	4S1842	5/2010	Resurfacing and shoulder treatments from Rte. 24 to Pink Hill Road in the City of Independence.	\$3,624	\$3,094	\$3,300
Jackson	7	4S1962	6/2010	Construction of shoulders and turn lanes from Colbern Road to Rte. 50 near the City of Lake Lotowana.	\$3,855	\$1,966	\$1,699
Jackson	70	411574	1/2011	Pavement improvements from I-435 to I-470.	\$8,368	\$3,845	\$3,302
Jackson	70	411597	1/2010	Construct new half diamond interchange at Route 40/I-435, replace Blue Ridge Cut-off bridge over I-70, add lanes to I-70 and modify some ramps.	\$39,706	\$50,638	\$50,687
Jackson	70	411790	1/2010	Rehabilitate eastbound bridges from Troost to Rte. 40.	\$12,121	\$7,409	\$5,819
Jackson	70	4I1790B	3/2011	Bridge improvements at Rte. 40 and Sterling Avenue in Independence.	\$6,823	\$4,206	\$4,171
Jackson	70	412228	6/2012	North outer road relocation from Jefferson Court to west of Sunny Lane Drive in Grain Valley.	\$3,719	\$4,601	\$2,479
		1					

_	1					
Route	Job No.	Award Date	Description of Improvement / Location	Estimate *	Project Cost at Award *	Cost through SFY 2012
70	412259	2/2012	Pavement and shoulder improvements from I-35 to I-435 in Kansas City.	\$9,267	\$4,922	\$4,663
70	412357	2/2012	Pavement repair from the Kansas State line to I-435 within Kansas City.	\$5,112	\$611	\$542
70	412377	2/2012	Job Order Contracting for bridge repair at the Manchester Bridge over the Big Blue River within Kansas City.	\$612	\$722	\$28
71	410766G	6/2005	Reconstruct I-435/I-470/US 71 interchange and construct new US 71 service roads on both sides of US 71 from Red Bridge Road south to Blue Ridge Blvd.	\$11,724	\$15,146	\$15,331
71	4I0766K	6/2005	Reconstruct I-435/I-470/US 71 interchange. Relocate Red Bridge Rd., Transit Cntr, widen Hickman Mills Dr., from I-470 to a half mile south of Red Bridge Road.	\$16,412	\$18,919	\$18,316
71	410766L	6/2005	Reconstruct I-435/I-470/US 71 interchange. New ramp from WB 470 to NB 71 and add lane to WB 470 from I-470 over US 71 north to I-435 over US 71.	\$12,680	\$16,641	\$15,758
71	4P1429	6/2008	Interchange revisions, including widening to add lanes, replace bridges, and new bridges at Rte. 150 in the cities of Grandview and Kansas City.	\$33,170	\$37,310	\$37,452
71	4P2027	2/2011	Median protection at various locations from 63rd Street in Kansas City to Rte. 7 in Harrisonville.	\$3,586	\$2,182	\$2,065
	70 70 71 71 71	70 412259 70 412357 70 412377 71 410766G 71 410766L 71 4P1429	70 412259 2/2012 70 412357 2/2012 70 412377 2/2012 71 410766G 6/2005 71 410766L 6/2005 71 4P1429 6/2008	70 4I2357 2/2012 Pavement and shoulder improvements from I-35 to I-435 in Kansas City. 70 4I2357 2/2012 Pavement repair from the Kansas State line to I-435 within Kansas City. 70 4I2377 2/2012 Job Order Contracting for bridge repair at the Manchester Bridge over the Big Blue River within Kansas City. 71 4I0766G 6/2005 Reconstruct I-435/I-470/US 71 interchange and construct new US 71 service roads on both sides of US 71 from Red Bridge Road south to Blue Ridge Blvd. 71 4I0766K 6/2005 Reconstruct I-435/I-470/US 71 interchange. Relocate Red Bridge Rd., Transit Cntr, widen Hickman Mills Dr., from I-470 to a half mile south of Red Bridge Road. 71 4I0766L 6/2005 Reconstruct I-435/I-470/US 71 interchange. New ramp from WB 470 to NB 71 and add lane to WB 470 from I-470 over US 71 north to I-435 over US 71. 71 4P1429 6/2008 Interchange revisions, including widening to add lanes, replace bridges, and new bridges at Rte. 150 in the cities of Grandview and Kansas City.	70 4l2357 2/2012 Pavement and shoulder improvements from I-35 to I-435 in Kansas City. \$9,267 70 4l2357 2/2012 Pavement repair from the Kansas State line to I-435 within Kansas City. \$5,112 70 4l2377 2/2012 Job Order Contracting for bridge repair at the Manchester Bridge over the Big Blue River within Kansas City. 71 4l0766G 6/2005 Reconstruct I-435/I-470/US 71 interchange and construct new US 71 service roads on both sides of US 71 from Red Bridge Road south to Blue Ridge Blvd. 71 4l0766K 6/2005 Reconstruct I-435/I-470/US 71 interchange. Relocate Red Bridge Rd., Transit Cntr, widen Hickman Mills Dr., from I-470 to a half mile south of Red Bridge Road. 71 4l0766L 6/2005 Reconstruct I-435/I-470/US 71 interchange. New ramp from WB 470 to NB 71 and add lane to WB 470 from I-470 over US 71 north to I-435 over US 71. 71 4P1429 6/2008 Interchange revisions, including widening to add lanes, replace bridges, and new bridges at Rte. 150 in the cities of Grandview and Kansas City to Rte. 7 in \$3,586	

^{*}Includes preliminary engineering, right of way, construction, and construction engineering. 10/17/2012

(Dollars are in Thousands)

Page 28 of 105

				,	(2011)	isanus)	
County	Route	Job No.	Award Date	Description of Improvement / Location	Estimate *	Project Cost at Award *	Cost through SFY 2012
Jackson	71	4P2331B	12/2011	Pavement improvements including pedestrian upgrades on crossovers and outer roads from Blue Ridge to 163rd Street in Grandview.	\$4,045	\$4,633	\$1
Jackson	71	4Q1769D	6/2011	Intelligent Transportation System (ITS) expansion from I-70 to Rte. 7.	\$1,256	\$1,325	\$1,498
Jackson	71	4S1936	6/2010	Pavement treatments from Swope Parkway to 75th Street in the City of Kansas City.	\$817	\$1,229	\$1,251
Jackson	71	4U0011X	8/2004	Landscaping on Bruce R. Watkins Drive from Truman Road to 31st Street in Kansas City.	\$2,247	\$1,704	\$0
Jackson	Blue Ridge Blvd.	4B0802H	5/2011	Bridge improvements on Blue Ridge Blvd. over Rte. 350.	\$1,727	\$1,066	\$1,120
Jackson	FF	4S1868	5/2010	Thin pavement treatment from Rte. 7 near Independence to the Lafayette County line.	\$666	\$774	\$816
Jackson	Troost Ave.	400048	3/2010	Replace bridge over Brush Creek. To be awarded by Kansas City. State ARRA funds-\$5M, MARC ARRA funds-\$8M, Kansas City funds-\$12.206M. Total cost-\$25.206M, cost reflects MoDOT and MARC's share.	\$13,000	\$10,878	\$4,605
Jackson	V	4P2329	4/2011	Corridor improvements, including the addition of shoulders and rumbles, from Rte. 40 to Rte. 350 within the limits of Kansas City.	\$2,826	\$2,131	\$2,093

^{*}Includes preliminary engineering, right of way, construction, and construction engineering. 10/17/2012

(Dollars are in Thousands)

						ars are in Thou	
County	Route	Job No.	Award Date	Description of Improvement / Location	Estimate *	Project Cost at Award *	Cost through SFY 2012
Jackson	Various	4P2332F	12/2011	Pavement improvements on various routes in Jackson County.	\$2,772	\$2,794	\$1
Johnson	13	4P1138	12/2011	Two-lane roadway relocation east of Warrensburg from north of Rtes. V and OO intersections to north of Rtes. 50 and HH intersection.	\$22,837	\$20,712	\$13,408
Johnson	13	4P1339	1/2011	Pavement improvements from south of Rte. BB in Johnson County to south of Rte. N in Henry County.	\$2,458	\$2,039	\$2,029
Johnson	13	4P2178	12/2011	Pavement improvements on Rte. 13 from NW County Road 400 to Rte. 50; Bus. 13 from Rte. 50 to Bus. 50; and state right of way on Simpson Drive, Stahl Drive and Pride Avenue in Warrensburg.	\$920	\$1,226	\$39
Johnson	13	4P2184	4/2011	Pavement improvements from Bus. 50 to Rte. DD in the city of Warrensburg.	\$559	\$443	\$408
Johnson	2	3\$3001	3/2012	Pavement improvements from the Cass County line to the Henry County line.	\$1,394	\$1,153	\$1,183
Johnson	50	4P1674	11/2011	Pavement improvements from Jackson County line to County Road 1501.	\$2,862	\$2,690	\$163
Johnson	50	4P1973	6/2010	Resurfacing and shoulder treatments on the westbound lanes from Jackson County line to Rte. HH.	\$5,227	\$3,167	\$3,155

^{*}Includes preliminary engineering, right of way, construction, and construction engineering. 10/17/2012

MoDOT Page 29 of 105

					(DOIL	(Dollars are III Thousands)	
County	Route	Job No.	Award Date	Description of Improvement / Location	Estimate *	Project Cost at Award *	Cost through SFY 2012
Lafayette	13	4L1111C	3/2011	Pavement improvements on Bus. 13 from Rte. 13 to Rte. 20; Rte. 213 from Rte. 24 to Rte. 20; Rte. 23 from Rte. 20 to I-70; Old Rte. 40 from Runge Rd to Rte 23.	\$2,452	\$2,419	\$2,278
Lafayette	13	4P1103	11/2008	Two-lane relocation on four-lane right of way from Rte. 24 to County Road 113 (existing Rte. 13).	\$8,784	\$10,732	\$11,163
Lafayette	13	4P1103C	5/2012	Pave on-ramp from eastbound Rte. 224 to southbound Rte. 13 in Lexington, includes signing and striping modifications.	\$192	\$249	\$0
Lafayette	131	4L1111D	3/2011	Pavement and shoulder improvements from Rte. 224 to Rte. 50.	\$2,504	\$2,647	\$2,580
Lafayette	24	4P1334B	3/2011	Pavement improvements from the Jackson County line to 24th Street in Lexington.	\$3,752	\$3,009	\$3,668
Pettis	50	5P2217	12/2011	Sidewalk improvements from Massachusetts Avenue to Prospect Avenue in Sedalia.	\$321	\$302	\$336
Pettis	65	5P0967	10/2010	Pavement improvements on southbound lanes from Rte. B in Sedalia to Rte. 52 north junction.	\$1,738	\$1,302	\$1,333
Pettis	65	5P0968	10/2010	Pavement improvements on northbound lanes from the Rte. 52 north junction at the Benton County line to Rte. B in Sedalia.	\$2,160	\$1,521	\$1,502
L							

^{*}Includes preliminary engineering, right of way, construction, and construction engineering. 10/17/2012

(Dollars are in Thousands)

					120110	is are ili Tilot	1041140)
County	Route	Job No.	Award Date	Description of Improvement / Location	Estimate *	Project Cost at Award *	Cost through SFY 2012
Platte	152	4S1926	12/2010	Pavement improvements from Rte. N to Rte. 1.	\$6,392	\$5,862	\$5,880
Platte	435	412327	5/2011	Pavement repair and drainage improvements from I-29 to Cookingham Drive in Kansas City.	\$2,732	\$1,631	\$2,193
Platte	435	4l2327B	5/2011	Pavement improvements from I-29 to Cookingham Drive in Kansas City.	\$5,442	\$5,331	\$4,611
Platte	45	4P1927	5/2010	Pavement and shoulder treatments from Rte. K to I-435 near the City of Parkville.	\$684	\$777	\$633
Platte	45	4P2203	6/2011	Bridge replacement over the Platte River near Farley.	\$7,820	\$4,714	\$2,784
Platte	45	4P2358	3/2012	Pavement improvements from the Buchanan County line to just south of Rte. 273.	\$2,624	\$2,230	\$16
Platte	45	4U1108B	5/2010	Safety and capacity improvements from Rte. K to Rte. 9 in the City of Parkville and Platte County. MARC Suballocated FY 2011-2012 funds.	\$35,239	\$22,267	\$18,960
Platte	635	412014	3/2012	Bridge improvements over Union Pacific Railroad and Missouri River. KDOT to reimburse 50% of costs in SFY 2012.	\$4,548	\$1,028	\$10

^{*}Includes preliminary engineering, right of way, construction, and construction engineering. 10/17/2012

Route	Job No.	Award Date	Description of Improvement / Leasting	Estimate *	D	0 44
	005 110.	Awaru Date	Description of Improvement / Location	Estimate *	Project Cost at Award *	Cost through SFY 2012
635	412271	3/2012	Bridge improvements over Union Pacific Railroad and Missouri River. KDOT to reimburse 50% of costs in SFY 2012.	\$1,852	\$1,400	\$13
635	412382	3/2012	Bridge painting on various bridges along I-29, I-435 and I-635.	\$2,368	\$1,377	\$3
9	4S1780	11/2009	Interchange improvements, build ramps and roundabout from SB Rte. 9 to Briarcliff.	\$4,220	\$3,374	\$3,882
9	4S1780B	11/2009	Interchange Improvements, build ramps and roundabout from SB Rte. 9 to Briarcliff.	\$7,523	\$3,717	\$4,034
9	4U1192	12/2009	Replace bridge over White Aloe Branch 0.2 mile south of Rte. FF. Suballocated MARC ARRA providing \$105,000 and \$599,000 provided by other sources. Project is a cost participation with the city of Parkville.	\$904	\$1,012	\$1,192
92	4P3003	2/2012	Slope repair due to flood damage at the Platte River just south of Rte. 273 near the city of Tracy.	\$384	\$138	\$136
N	4S1778	12/2011	Intersection improvements at 136th Street.	\$1,417	\$1,249	\$1,181
10	4P2173	11/2011	Pavement and shoulder improvements from west of Rte. C to Rte. 13 and two sections of Old Rte. 10 east of Richmond.	\$838	\$1,085	\$838
	9 9 9	9 4S1780 9 4S1780B 9 4U1192 92 4P3003 N 4S1778	635 412382 3/2012 9 4S1780 11/2009 9 4S1780B 11/2009 9 4U1192 12/2009 92 4P3003 2/2012 N 4S1778 12/2011	reimburse 50% of costs in SFY 2012. 835 4I2382 3/2012 Bridge painting on various bridges along I-29, I-435 and I-635. 9 4S1780 11/2009 Interchange improvements, build ramps and roundabout from SB Rte. 9 to Briarcliff. 9 4S1780B 11/2009 Interchange Improvements, build ramps and roundabout from SB Rte. 9 to Briarcliff. 9 4U1192 12/2009 Replace bridge over White Aloe Branch 0.2 mile south of Rte. FF. Suballocated MARC ARRA providing \$105,000 and \$599,000 provided by other sources. Project is a cost participation with the city of Parkville. 92 4P3003 2/2012 Slope repair due to flood damage at the Platte River just south of Rte. 273 near the city of Tracy. N 4S1778 12/2011 Intersection improvements at 136th Street.	reimburse 50% of costs in SFY 2012. Bridge painting on various bridges along I-29, I-435 and I-635. \$2,368 9	835 412271 3/2012 Bridge improvements over Union Pacific Railroad and Missouri River. KDOT to reimburse 50% of costs in SFY 2012. 81,400 81,852 \$1,400 \$1,400 \$1,852 \$1,852 \$1,8

^{*}Includes preliminary engineering, right of way, construction, and construction engineering. 10/17/2012

(Dollars are in Thousands)

Page 33 of 105

					(Donars are in Thousands)		
County	Route	Job No.	Award Date	Description of Improvement / Location	Estimate *	Project Cost at Award *	Cost through SFY 2012
Saline	127	2B0801F	6/2011	Bridge improvements on Rte. 127 over KCS railroad.	\$1,465	\$1,346	\$347
Saline	70	2l2152	11/2011	Pavement improvements under overpasses at Rtes. YY, K/EE, and 127. Resurface eastbound and westbound lanes including shoulders from Lafayette County line to the Blackwater River.	\$10,545	\$8,035	\$1,877
Various	Various	2l2163F	5/2011	On-call interstate asphalt repair at various interstate locations in the urban Kansas City District.	\$1,070	\$1,100	\$564
Various	Various	2l2163G	5/2011	On-call preventive concrete pavement repair at various interstate locations in the urban Kansas City District.	\$1,070	\$1,100	\$958
Various	Various	2l2164F	5/2012	Job Order Contracting for asphalt repair at various interstate locations in the urban Kansas City District.	\$1,080	\$1,364	\$0
Various	Various	2l2164G	5/2012	Job Order Contracting for preventive concrete pavement repair at various interstate locations in the urban Kansas City District.	\$1,080	\$1,142	\$0
Various	Various	411566	8/2002	KC Scout and Transit Interface, Clay County ITS deployment and ramp metering on I-435 at various locations in Kansas City region.	\$1,431	\$1,528	\$566
Various	Various	411854	5/2012	Pavement repair on major routes at various locations in the urban Kansas City District.	\$542	\$669	\$0

^{*}Includes preliminary engineering, right of way, construction, and construction engineering. 10/17/2012

					(2011)	ars are ili Tilot	acarrac,
County	Route	Job No.	Award Date	Description of Improvement / Location	Estimate *	Project Cost at Award *	Cost through SFY 2012
Various	Various	412370	4/2012	Repair slides along I-70 from Lee's Summit Road to Blue Ridge Cutoff, at I-29 and Davidson Road, at Rte. 210 and Searcy Creek Parkway, I-29/35 interchange and other various locations in urban Kansas City District.	\$237	\$394	\$149
Various	Various	412376	6/2012	Bridge approach repairs at various locations in the urban Kansas City District.	\$587	\$582	\$1
Various	Various	402347	6/2011	Construct a 10' shared use path along Rte. 150 from Rte. 71 to Horridge Road in Lee's Summit.	\$1,755	\$1,093	\$1,106
Various	Various	4P0145	7/2010	Payment beginning in SFY 2011 for 3M tape installation warranty. Kansas City District rural share.	\$125	\$138	\$97
Various	Various	4P0145B	7/2010	Payment beginning in SFY 2011 for 3M tape installation warranty. Urban Kansas City District share.	\$90	\$99	\$67
Various	Various	4P1760	3/2008	Pavement treatment to improve safety at various urban locations.	\$431	\$427	\$100
Various	Various	4P1761	3/2008	Pavement treatment to improve safety at various rural locations.	\$216	\$252	\$124
Various	Various	4P1909	6/2010	Guardcable and guardrail repair at various locations in the rural Kansas City District.	\$489	\$220	\$2

^{*}Includes preliminary engineering, right of way, construction, and construction engineering. 10/17/2012

(Dollars are in Thousands)

					(Dollars are III Thousands)		
County	Route	Job No.	Award Date	Description of Improvement / Location	Estimate *	Project Cost at Award *	Cost through SFY 2012
Various	Various	4P1910	6/2011	On-call guard cable and guardrail repair in the rural Kansas City District.	\$371	\$368	\$3
Various	Various	4P1913	6/2010	Guardcable and guardrail repair at various locations in the urban Kansas City District.	\$1,414	\$850	\$2
Various	Various	4P1914	6/2011	On-call guard cable and guardrail repair at various locations in the urban Kansas City District.	\$1,541	\$1,530	\$3
Various	Various	4P1915	6/2009	Guardcable and guardrail repair in the rural Kansas City District.	\$562	\$360	\$1
Various	Various	4P2145	0/2007	3M tape installation at various locations throughout the urban Kansas City District.	\$715	\$663	\$1,400
Various	Various	4P2145B	0/2007	3M tape installation at various locations throughout the rural Kansas City District.	\$374	\$354	\$1,020
Various	Various	4P2299	6/2010	On-call pavement treatments at various locations in the urban area.	\$483	\$433	\$19
Various	Various	4P2301	7/2010	On-call pavement improvements in the rural Kansas City District.	\$162	\$167	\$0

^{*}Includes preliminary engineering, right of way, construction, and construction engineering. 10/17/2012

	(Donars are in Triousands)						•
County	Route	Job No.	Award Date	Description of Improvement / Location	Estimate *	Project Cost at Award *	Cost through SFY 2012
Various	Various	4P2308	3/2011	Pavement improvements on various minor routes in the urban Kansas City District.	\$3,236	\$3,406	\$3,230
Various	Various	4P2319	2/2012	Job Order Contracting for preventive maintenance on various bridges in the urban Kansas City District.	\$2,157	\$2,588	\$272
Various	Various	4P2321	2/2011	Preventive maintenance on various bridges in the urban Kansas City District.	\$2,196	\$2,112	\$2,058
Various	Various	4P2323	2/2012	Pavement improvements on various minor routes in the urban Kansas City District.	\$2,010	\$2,155	\$1,111
Various	Various	4P2323B	4/2012	Pavement improvements on various routes in Platte and Cass County.	\$1,207	\$1,123	\$556
Various	Various	4P2324	2/2011	Pavement improvements on various ramps at various locations in the urban Kansas City District.	\$3,231	\$3,229	\$2,319
Various	Various	4P2330	2/2012	Repair slides at various locations in the urban Kansas City District.	\$831	\$606	\$149
Various	Various	4P2331	11/2011	Pavement improvements on Rtes. 50, 350, 7 and 291 in Jackson County.	\$3,664	\$3,218	\$2,368
		1	1	ı	l .	1	i e

^{*}Includes preliminary engineering, right of way, construction, and construction engineering. 10/17/2012

	(Donars are in Thousa						isaiius)	
County	Route	Job No.	Award Date	Description of Improvement / Location	Estimate *	Project Cost at Award *	Cost through SFY 2012	
Various	Various	4P2332	5/2012	On-call concrete pavement repair on various major routes in the urban Kansas City District.	\$1,363	\$1,155	\$0	
Various	Various	4P2378	4/2012	Improve sign trusses at various locations in the urban Kansas City District.	\$762	\$682	\$202	
Various	Various	4P2386	5/2012	Traffic signal communication and coordination upgrades on various routes at various locations in the urban Kansas City District.	\$764	\$555	\$8	
Various	Various	4Q1948B	9/2011	KC Scout ITS expansion on I-29, I-635, Rte. 169 and Rte. 9 in Platte and Clay counties.	\$964	\$1,102	\$677	
Various	Various	4Q1948C	9/2011	KC Scout ITS expansion along various routes in various counties in the Kansas City District.	\$1,141	\$1,441	\$723	
Various	Various	4S2296	12/2010	Resurfacing of various minor routes in Platte and Clay Counties.	\$2,895	\$3,086	\$3,118	
Various	Various	4S2297	11/2010	Pavement improvements of various minor routes in Jackson and Cass Counties.	\$1,409	\$1,262	\$1,197	
Various	Various	4S2394	12/2011	Pavement improvements on various minor routes in the rural Kansas City District.	\$2,280	\$2,027	\$1,013	

^{*}Includes preliminary engineering, right of way, construction, and construction engineering. 10/17/2012

				(Bollars are in Thousands			
Route	Job No.	Award Date	Description of Improvement / Location	Estimate *	Project Cost at Award *	Cost through SFY 2012	
Various	4U1130C	4/2009	Capacity improvements from Lumpkins Fork Creek to Horridge Road in the City of Kansas City. Second phase of construction of job 4U1130.	\$8,638	\$8,013	\$9,281	
Various	4U1130D	8/2009	Widen from two lanes to four lanes from Horridge Road to Rte. 291. *Economic Recovery Project*	\$18,435	\$15,593	\$16,846	
124	5B0803C	2/2011	Bridge painting on Rte. 124 and Rte. NN over Perche Creek in Boone County and on Rte. D over Richland Creek in Morgan County.	\$340	\$203	\$190	
163	5S2218	12/2011	Sidewalk improvements from Bus. 70 to Worley Street in Columbia.	\$247	\$211	\$6	
63	5P0738	6/2011	Construction of a new interchange at Rte. H intersection.	\$15,758	\$11,261	\$7,908	
63	5P0806	7/2009	Build a railroad bridge over Rte. 63 north of Rte. B in Columbia. Project actual costs charged to ARRA-ES05(003)*Economic Recovery Project*	\$8,564	\$4,127	\$0	
63	5P2191	1/2011	Pavement improvements on the southbound lanes from Silver Fork Creek to Rte. 763.	\$2,549	\$1,822	\$2,056	
70	5l2164B	3/2012	Pavement improvements on the westbound lanes from the Callaway County line to 1 mile east of Lake of the Woods interchange.	\$580	\$478	\$394	
	Various Various 124 163 63	Various 4U1130C Various 4U1130D 124 5B0803C 163 5S2218 63 5P0738 63 5P0806	Various 4U1130C 4/2009 Various 4U1130D 8/2009 124 5B0803C 2/2011 163 5S2218 12/2011 63 5P0738 6/2011 63 5P0806 7/2009 63 5P2191 1/2011	Various 4U1130C 4/2009 Capacity improvements from Lumpkins Fork Creek to Horridge Road in the City of Kansas City. Second phase of construction of job 4U1130. Various 4U1130D 8/2009 Widen from two lanes to four lanes from Horridge Road to Rte. 291. *Economic Recovery Project* 124 5B0803C 2/2011 Bridge painting on Rte. 124 and Rte. NN over Perche Creek in Boone County and on Rte. D over Richland Creek in Morgan County. 163 5S2218 12/2011 Sidewalk improvements from Bus. 70 to Worley Street in Columbia. 63 5P0738 6/2011 Construction of a new interchange at Rte. H intersection. 63 5P0806 7/2009 Build a railroad bridge over Rte. 63 north of Rte. B in Columbia. Project actual costs charged to ARRA-ES05(003)*Economic Recovery Project* 63 5P2191 1/2011 Pavement improvements on the southbound lanes from Silver Fork Creek to Rte. 763.	Various 4U1130C 4/2009 Capacity improvements from Lumpkins Fork Creek to Horridge Road in the City of Kansas City. Second phase of construction of job 4U1130. Various 4U1130D 8/2009 Widen from two lanes to four lanes from Horridge Road to Rte. 291. 'Economic Recovery Project' 5B0803C 2/2011 Bridge painting on Rte. 124 and Rte. NN over Perche Creek in Boone County and on Rte. D over Richland Creek in Morgan County. 5S2218 12/2011 Sidewalk improvements from Bus. 70 to Worley Street in Columbia. \$247 63 5P0738 6/2011 Construction of a new interchange at Rte. H intersection. \$15,758 63 5P0806 7/2009 Build a railroad bridge over Rte. 63 north of Rte. B in Columbia. Project actual costs charged to ARRA-ES05(003) Economic Recovery Project' 63 5P2191 1/2011 Pavement improvements on the southbound lanes from Silver Fork Creek to Rte. 763. \$2,549	Various 4U1130C 4/2009 Capacity improvements from Lumpkins Fork Creek to Horridge Road in the City of Kansas City. Second phase of construction of job 4U1130. \$8,638 \$8,013 Various 4U1130D 8/2009 Widen from two lanes to four lanes from Horridge Road to Rte. 291. *Economic \$18,435 \$15,593 124 5B0803C 2/2011 Bridge painting on Rte. 124 and Rte. NN over Perche Creek in Boone County and on Rte. D over Richland Creek in Morgan County. 163 5S2218 12/2011 Sidewalk improvements from Bus. 70 to Worley Street in Columbia. \$247 \$211 63 5P0738 6/2011 Construction of a new interchange at Rte. H intersection. \$15,758 \$11,261 63 5P0806 7/2009 Build a railroad bridge over Rte. 63 north of Rte. B in Columbia. Project actual costs charged to ARRA-ES05(003)*Economic Recovery Project* 63 5P2191 1/2011 Pavement improvements on the southbound lanes from Silver Fork Creek to Rte. 763. \$2,549 \$1,822	

^{*}Includes preliminary engineering, right of way, construction, and construction engineering. 10/17/2012

(Dollars are in Thousands)

	Donars are in Thousands						usunus
County	Route	Job No.	Award Date	Description of Improvement / Location	Estimate *	Project Cost at Award *	Cost through SFY 2012
Boone	К	5L1200H	5/2012	Pavement improvements from state maintenance ends to Rte. 163.	\$367	\$469	\$14
Boone	К	5S2215	5/2012	Add shoulders on both sides of Rte. K for bicycle lanes from the Katy Trail in McBaine to Rte. 163 in Columbia.	\$2,078	\$1,931	\$139
Callaway	54	5P2175	2/2010	Resurfacing westbound lanes from Holts Summit to the Missouri River Bridge in Jefferson City.	\$1,084	\$1,649	\$1,626
Callaway	70	2l2163J	5/2011	On-call preventive maintenance and pavement repair from Rte. YY (Williamsburg exit) to Rte. T in Foristell.	\$535	\$550	\$657
Callaway	70	5l2168B	3/2012	Pavement improvements on westbound lanes from 0.3 mile east of Rte. 54 to the Boone County line.	\$2,514	\$2,190	\$1,168
Callaway	D	5L1205B	3/2012	Pavement improvements from I-70 to Rte. 94.	\$408	\$396	\$0
Callaway	К	5L1205C	3/2012	Pavement improvements from Rte. D to Montgomery County line.	\$119	\$130	\$0
Camden	5	5P0590	1/2008	Grading, drainage and paving for 4 lanes from 1.7 miles south of Niangua Arm of Lake of the Ozarks to 1 mile north of Camdenton.	\$13,178	\$10,673	\$13,108
L.	1	1					l

^{*}Includes preliminary engineering, right of way, construction, and construction engineering. 10/17/2012

(Dollars are in Thousands)

	(Dollars are in Thousands)						iouriuo,
County	Route	Job No.	Award Date	Description of Improvement / Location	Estimate *	Project Cost at Award *	Cost through SFY 2012
Camden	5	5P2159	8/2009	Widen to three lanes through Sunrise Beach.	\$927	\$1,254	\$1,423
Camden	5	5P2188	1/2012	Replace bridge over Lake of the Ozarks (Hurricane Deck). Project involves bridge K0961.	\$29,336	\$39,814	\$8,080
Camden	54	5P0309A	9/2007	Grading, drainage, bridges, retaining walls, paving and utilities for four-lane Osage Beach expressway from Grand Glaize bridge to west of Rte. 42.	\$23,209	\$16,992	\$18,315
Camden	54	5P0347A	2/2009	Grading, bridges and drainage for four-lane pavement and interchanges on relocation from the Grand Glaize Bridge to Nichols Road. Includes paving for outer and side roads. Adds grading and drainage from Rte. KK to 1.3 miles west of Rte. KK.	\$21,876	\$18,029	\$18,950
Camden	54	5P0648A	9/2007	Right of way acquisition, grading, drainage, bridges and paving for four lanes on Osage Beach Expressway from 0.6 mile east of Bus. 54 south junction to 0.3 west of Rte. 42.	\$30,552	\$23,675	\$25,119
Camden	54	5P2228	2/2012	Construction of a bicycle/pedestrian bridge attachment and sidewalks over Rte. 5 from 3rd Street to 0.1 mile west of Elm Street in Camdenton.	\$488	\$551	\$560
Camden	7	5P0591	1/2008	Grading, drainage and paving 4 lanes in part and 2 lanes in part from 1 mile north of Camdenton city limits to 0.2 mile south of new relocated Rte. 5 and Rte. 7 junction.	\$17,213	\$15,482	\$15,475
Camden	West Osage Beach Pkwy.	5P0347G	6/2010	Grading, bridges and drainage for four-lane pavement and interchanges on relocation from Nichols Road to Rte. KK and paving from Grand Glaize to 1.3 miles west of Rte. KK.	\$23,398	\$19,030	\$21,222

^{*}Includes preliminary engineering, right of way, construction, and construction engineering. 10/17/2012

(Donars are III Thousands)							
County	Route	Job No.	Award Date	Description of Improvement / Location	Estimate *	Project Cost at Award *	Cost through SFY 2012
Cole	179	5\$0906	6/2011	Construct new interchange from south of Edgewood Drive to north of Rte. C in Jefferson City.	\$8,463	\$6,355	\$6,535
Cole	50	5P0969	12/2011	Pavement improvements on eastbound lanes from 0.1 mile west of Lisletown Road to the concrete pavement just west of Big Meadows Road.	\$564	\$522	\$16
Cole	50	5P2219	12/2011	Intersection improvements at Broadway, Jefferson, Madison, and Monroe streets in Jefferson City.	\$143	\$152	\$104
Cole	54	5P2156	4/2010	Construction of a bicycle/pedestrian bridge attachment across the Missouri River at the Cole/Callaway County line. Includes bridge A4497. \$5.6 million from Enhancement funds. Remainder from local sources.	\$7,797	\$7,498	\$7,258
Cole	54	5P2185	6/2011	Safety improvements at various median crossovers from Rte. 17 to Rte. 179/B in Jefferson City.	\$5,672	\$4,289	\$3,224
Cole	Mission Drive	502221	6/2011	Roadway improvements from new interchange, between Edgewood Drive and Rte. C, east to new St. Mary's Hospital.	\$2,279	\$1,794	\$1,625
Cooper	70	2l2163H	5/2011	On-call preventive maintenance and pavement repair from Rte. F near Oak Grove to Rte. K in Cooper County.	\$268	\$275	\$0
Cooper	70	2 2163	5/2011	On-call preventive maintenance and pavement repair from Rte. K to Rte. YY (Williamsburg exit) in Callaway County.	\$268	\$275	\$601
L							

(Dollars are in Thousands)

Route	Job No.	Assessed Date				
	30b No.	Award Date	Description of Improvement / Location	Estimate *	Project Cost at Award *	Cost through SFY 2012
19	9P2189	5/2012	Pavement improvements from I-44 to 0.5 mile south of Rte. PP.	\$412	\$524	\$4
19	9S2240	5/2012	Pavement and safety improvements from Rte. 8 to Rte. 49.	\$1,322	\$1,230	\$234
44	912153	7/2010	Pavement improvements on eastbound lanes from 0.6 mile west of Rte. H to Rte. J.	\$1,377	\$1,472	\$1,438
44	912213	11/2010	Pavement improvements on westbound lanes from 0.6 mile west of Rte. H to Phelps County line.	\$8,030	\$6,540	\$7,030
JJ	9S2216F	5/2012	Pavement improvements from Rte. N to Turkeyfoot Road.	\$170	\$187	\$1
119	9S2216B	12/2011	Pavement improvements from Rte. 32 to end of route.	\$493	\$607	\$607
100	5L1100I	12/2010	Pavement improvements from Rte. N to Rte. 19.	\$682	\$541	\$573
В	5L1205G	2/2012	Pavement improvements from Rte. 28 to Phelps County.	\$221	\$241	\$0
	19 44 44 JJ 119	19 9S2240 44 9I2153 44 9I2213 JJ 9S2216F 119 9S2216B	19 9S2240 5/2012 44 9I2153 7/2010 44 9I2213 11/2010 JJ 9S2216F 5/2012 119 9S2216B 12/2011 100 5L1100I 12/2010	19 9S2240 5/2012 Pavement and safety improvements from Rte. 8 to Rte. 49. 44 9I2153 7/2010 Pavement improvements on eastbound lanes from 0.6 mile west of Rte. H to Rte. J. 44 9I2213 11/2010 Pavement improvements on westbound lanes from 0.6 mile west of Rte. H to Phelps County line. JJ 9S2216F 5/2012 Pavement improvements from Rte. N to Turkeyfoot Road. 119 9S2216B 12/2011 Pavement improvements from Rte. 32 to end of route. 100 5L1100I 12/2010 Pavement improvements from Rte. N to Rte. 19.	19 9S2240 5/2012 Pavement and safety improvements from Rte. 8 to Rte. 49. \$1,322 44 9I2153 7/2010 Pavement improvements on eastbound lanes from 0.6 mile west of Rte. H to Rte. J. \$1,377 44 9I2213 11/2010 Pavement improvements on westbound lanes from 0.6 mile west of Rte. H to Phelps County line. \$8,030 JJ 9S2216F 5/2012 Pavement improvements from Rte. N to Turkeyfoot Road. \$170 119 9S2216B 12/2011 Pavement improvements from Rte. 32 to end of route. \$493	19 9P2189 5/2012 Pavement improvements from I-44 to 0.5 mile south of Rte. PP. \$412 \$524 19 9S2240 5/2012 Pavement and safety improvements from Rte. 8 to Rte. 49. \$1,322 \$1,332 \$1,230 44 9I2153 7/2010 Pavement improvements on eastbound lanes from 0.6 mile west of Rte. H to Rte. J. \$1,377 \$1,472 44 9I2213 11/2010 Pavement improvements on westbound lanes from 0.6 mile west of Rte. H to Phelps \$8,030 \$6,540 JJ 9S2216F 5/2012 Pavement improvements from Rte. N to Turkeyfoot Road. \$170 \$187 119 9S2216B 12/2011 Pavement improvements from Rte. 32 to end of route. \$493 \$607 100 5L1100I 12/2010 Pavement improvements from Rte. N to Rte. 19. \$682 \$541

^{*}Includes preliminary engineering, right of way, construction, and construction engineering. 10/17/2012

(Dollars are in Thousands)

						ars are iii iiiot	
County	Route	Job No.	Award Date	Description of Improvement / Location	Estimate *	Project Cost at Award *	Cost through SFY 2012
Gasconade	Р	5L1205I	2/2012	Pavement improvements from Rte. 50 to Rte. 28.	\$296	\$289	\$0
Gasconade	V	5L1205H	2/2012	Pavement improvements from Rte. 19 to Rte. T.	\$116	\$120	\$0
Gasconade	Y	5L1205F	2/2012	Pavement improvements from Rte. A to Rte. 28.	\$208	\$206	\$0
Laclede	32	8P2307	1/2011	Pavement improvements from Rte. N to the Texas County line.	\$1,327	\$1,179	\$1,224
Laclede	44	812159	6/2012	Intersection improvements and provide pedestrian accommodations at Rte. 5 in Lebanon.	\$975	\$1,454	\$156
Laclede	44	8l2167	11/2010	Bridge improvements over Gasconade River.	\$2,965	\$3,636	\$4,453
Laclede	44	812200	4/2012	Pavement improvements through the urban limits of Lebanon.	\$2,542	\$2,172	\$22
Laclede	44	812202	4/2012	Pavement improvements on the westbound lanes between the Gasconade River and Bear Creek.	\$977	\$921	\$8

^{*}Includes preliminary engineering, right of way, construction, and construction engineering. 10/17/2012

44 5	Job No. 812436 8P0854C	4/2012	Description of Improvement / Location Pavement and drainage improvements on the eastbound lanes at the Morgan Street interchange in Lebanon.	Estimate * \$386	Project Cost at Award * \$424	Cost through SFY 2012 \$31
			Pavement and drainage improvements on the eastbound lanes at the Morgan Street interchange in Lebanon.	\$386	\$424	\$31
5	8P0854C	4/0046		1		
		1/2010	Construct five lanes in Lebanon. *Economic Recovery Project*	\$4,805	\$3,336	\$3,415
5	8P2374	6/2012	Bridge improvements over I-44 in Lebanon. Project involves bridge A3617.	\$955	\$774	\$20
CC	8S2346	3/2012	Pavement improvements from Rte. 38 to Rte. C.	\$1,156	\$1,090	\$9
133	5L1200I	3/2012	Pavement improvements from Rte. 52 to Rte. BB.	\$1,153	\$1,278	\$2
42	5L1111B	2/2011	Pavement improvements from Rte. 17 in Iberia to Rte. 133.	\$615	\$563	\$595
42	5L1111C	2/2011	Pavement improvements from Rte. 133 to Rte. 63 in Vienna.	\$535	\$537	\$565
С	5L1205E	2/2012	Pavement improvements from Rte. 28 to Rte. B.	\$148	\$148	\$0
4	42	42 5L1111C	42 5L1111C 2/2011	5L1111C 2/2011 Pavement improvements from Rte. 133 to Rte. 63 in Vienna.	5L1111C 2/2011 Pavement improvements from Rte. 133 to Rte. 63 in Vienna. \$535	5L1111C 2/2011 Pavement improvements from Rte. 133 to Rte. 63 in Vienna. \$535 \$537

^{*}Includes preliminary engineering, right of way, construction, and construction engineering. 10/17/2012

					(201	ars are ili Tilot	วนจสเเนจ)		
County	Route	Job No.	Award Date	Description of Improvement / Location	Estimate *	Project Cost at Award *	Cost through SFY 2012		
Maries	Н	5L1205D	2/2012	Pavement improvements from Rte. C to Rte. 68.	\$235	\$191	\$0		
Miller	134	5L1111D	2/2011	Pavement improvements from the State Park Road to Rte. 42.	\$257	\$213	\$232		
Miller	17	5P0928	4/2012	Bridge improvements over Saline Creek 3.2 miles north of Rte. 52 near Tuscumbia.	\$2,312	\$1,704	\$386		
Miller	242	5S2179	1/2011	Construct new four-lane roadway from the Lake of the Ozarks Community Bridge to Rte. 54.	\$12,619	\$10,301	\$10,599		
Miller	42	5L1111E	2/2011	Pavement improvements from Rte. 54 in Osage Beach to Rte. 17 in Iberia.	\$1,092	\$882	\$884		
Miller	52	5L1200F	2/2012	Pavement improvements from Rte. 17 to Rte. E.	\$653	\$667	\$4		
Miller	52	5L1200G	2/2012	Pavement improvements from Rte. E to Rte. 133.	\$347	\$387	\$5		
Miller	54	5P0962	12/2010	Pavement improvements on the eastbound lanes from Bus. 54 near Eldon east to the Cole County line.	\$2,010	\$1,297	\$1,525		

^{*}Includes preliminary engineering, right of way, construction, and construction engineering. 10/17/2012

						ars are iii iiiot	•
County	Route	Job No.	Award Date	Description of Improvement / Location	Estimate *	Project Cost at Award *	Cost through SFY 2012
Miller	87	5S0010G	2/2010	Resurfacing from Salem Rd. to Rte. 54 in the City of Eldon.	\$119	\$133	\$135
Miller	CC	5S0010F	2/2010	Resurfacing from Salem Rd. to Rte. 52. in the City of Eldon.	\$58	\$80	\$90
Moniteau	5	5P2158	3/2011	Pavement improvements from Rte. 50 in Tipton to north of Rte. 52 in Versailles.	\$4,229	\$3,240	\$3,649
Moniteau	50	5P0961	11/2010	Pavement improvements from 1 mile west of Syracuse to the east city limit of Tipton.	\$2,423	\$2,286	\$2,707
Morgan	135	5L1200C	10/2011	Pavement improvements from Rte. 50 to Rte. 52.	\$987	\$1,135	\$1,144
Morgan	50	5P0916	11/2010	Pavement improvements from east of Rte. TT to 1 mile west of Syracuse.	\$5,406	\$4,437	\$4,744
Osage	63	5P2157	12/2011	Pavement improvements from 0.5 mile south of Rte. 50 to Rte. P in Freeburg.	\$4,278	\$4,084	\$52
Osage	89	5L1200D	11/2011	Pavement improvements from Rte. 100 to Rte. 50. Includes the Rte. 89 Spur.	\$993	\$1,013	\$0

^{*}Includes preliminary engineering, right of way, construction, and construction engineering. 10/17/2012

(Dollars are in Thousands)

					(Done	isarius)	
County	Route	Job No.	Award Date	Description of Improvement / Location	Estimate *	Project Cost at Award *	Cost through SFY 2012
Osage	89	5L1200E	11/2011	Pavement improvements from Rte. 50 to Rte. E.	\$338	\$359	\$0
Phelps	44	2I2163R	5/2011	On-call preventive maintenance and pavement repair from Rte. 63 in Phelps County to Rte. 30 in Franklin County.	\$214	\$220	\$394
Phelps	44	912183	3/2012	Pavement improvements on eastbound lanes from Sugartree Road interchange to Loop 44 (Rolla).	\$2,666	\$2,606	\$30
Phelps	44	9P2200	6/2011	Intersection improvements at I-44 and Bus. 44.	\$2,023	\$1,782	\$1,909
Phelps	44	9S2216N	5/2012	Pavement improvement on the South Outer Road between County Road 7000 and Loop 44 and on the North Outer Road between County Road 8160 and Loop 44.	\$264	\$287	\$0
Phelps	63	9P0597	6/2010	Resurface from Cedar Street to south of Rte. CC in Rolla.	\$1,111	\$1,111	\$1,203
Phelps	63	9P2190	12/2011	Pavement improvements from Maries County line to just north of I-44.	\$2,527	\$2,875	\$335
Phelps	63	9P2231	6/2011	Upgrade sidewalks on both sides of Rte. 63 from I-44 south to 10th St. through Rolla.	\$487	\$317	\$466
		1					

^{*}Includes preliminary engineering, right of way, construction, and construction engineering. 10/17/2012

MoDOT Page 47 of 105

(Dollars are in Thousands)

				(Bollars are III Thousands)			
Route	Job No.	Award Date	Description of Improvement / Location	Estimate *	Project Cost at Award *	Cost through SFY 2012	
8	9P2182	5/2012	Pavement improvements from I-44 to Rte. 68 in St. James.	\$1,334	\$1,581	\$41	
DD	9S2216E	5/2012	Pavement improvements from Rte. 68 to County Road 3620.	\$89	\$108	\$1	
44	2l2163Q	5/2011	On-call preventive maintenance and pavement repair from Laclede County to Rte. 63 in Phelps County.	\$214	\$220	\$220	
44	2l2164Q	5/2012	Job Order Contracting for pavement repair from Laclede County to Rte. 63 in Phelps County.	\$214	\$257	\$0	
44	910585	10/2010	Outer road extension improvements in northwest quadrant of Rte. H and I-44.	\$1,977	\$1,708	\$1,823	
44	912149	11/2010	Pavement improvements on westbound lanes from 1.4 miles west of Rte. 28 to 0.8 mile east of Rte. 17.	\$13,644	\$8,818	\$9,666	
DD	9S2216D	3/2012	Pavement improvements on Rte. DD and Rte. F in Pulaski County (entire routes).	\$234	\$292	\$1	
Various	5B0800	7/2009	Design-Build Safe and Sound Project. Includes 554 bridge replacement projects around the state.	\$495,500	\$537,903	\$476,226	
	8 DD DD 44 44 44 DDD	8 9P2182 DD 9S2216E 44 2I2163Q 44 2I2164Q 44 9I0585 44 9I2149 DD 9S2216D	8 9P2182 5/2012 DD 9S2216E 5/2012 44 2I2163Q 5/2011 44 2I2164Q 5/2012 44 9I0585 10/2010 DD 9S2216D 3/2012	8 9P2182 5/2012 Pavement improvements from I-44 to Rte. 68 in St. James. DD 9S2216E 5/2012 Pavement improvements from Rte. 68 to County Road 3620. 44 2I2163Q 5/2011 On-call preventive maintenance and pavement repair from Laclede County to Rte. 63 in Phelps County. 44 2I2164Q 5/2012 Job Order Contracting for pavement repair from Laclede County to Rte. 63 in Phelps County. 44 9I0585 10/2010 Outer road extension improvements in northwest quadrant of Rte. H and I-44. 44 9I2149 11/2010 Pavement improvements on westbound lanes from 1.4 miles west of Rte. 28 to 0.8 mile east of Rte. 17. DD 9S2216D 3/2012 Pavement improvements on Rte. DD and Rte. F in Pulaski County (entire routes).	8 9P2182 5/2012 Pavement improvements from I-44 to Rte. 68 in St. James. \$1,334 DD 9S2216E 5/2012 Pavement improvements from Rte. 68 to County Road 3620. \$89 44 2I2163Q 5/2011 On-call preventive maintenance and pavement repair from Laclede County to Rte. 63 in Phelps County. \$214 44 2I2164Q 5/2012 Job Order Contracting for pavement repair from Laclede County to Rte. 63 in Phelps County. \$214 44 9I0585 10/2010 Outer road extension improvements in northwest quadrant of Rte. H and I-44. \$1,977 44 9I2149 11/2010 Pavement improvements on westbound lanes from 1.4 miles west of Rte. 28 to 0.8 mile east of Rte. 17. DD 9S2216D 3/2012 Pavement improvements on Rte. DD and Rte. F in Pulaski County (entire routes). \$234	8 9P2182 5/2012 Pavement improvements from I-44 to Rte. 68 in St. James. \$1,334 \$1,581	

^{*}Includes preliminary engineering, right of way, construction, and construction engineering. 10/17/2012

MoDOT Page 48 of 105

(Dollars are in Thousands)

					(Done	is are ili Tilot	
County	Route	Job No.	Award Date	Description of Improvement / Location	Estimate *	Project Cost at Award *	Cost through SFY 2012
Various	Various	5P0145	7/2010	Payment beginning in SFY 2011 for 3M tape installation warranty. Central District share.	\$207	\$228	\$183
Various	Various	5P2145	0/2007	3M tape installation at various locations throughout the Central District.	\$188	\$110	\$763
Various	Various	5P3000	6/2012	Job Order Contracting for guard cable and guardrail repair in the northern portion of the Central District.	\$555	\$515	\$0
Various	Various	9P0145	7/2010	Payment beginning in SFY 2011 for 3M tape installation warranty. Central District share.	\$100	\$110	\$89
Washington	32	5L1205K	3/2012	Pavement improvements from Rte. 21 to 0.8 miles east of the St. Francois County line.	\$194	\$180	\$0
Washington	8	9P0577F	1/2011	Shoulder construction from Rte. AA to Potosi city limits.	\$615	\$601	\$664
Washington	С	5L1205J	3/2012	Pavement improvements from Rte. Y to Rte. DD.	\$317	\$296	\$0
Washington	E	9S0010D	2/2010	Resurfacing from Route 8 to Route 21 in Potosi. *Economic Recovery Project*	\$101	\$160	\$164

^{*}Includes preliminary engineering, right of way, construction, and construction engineering. 10/17/2012

(Dollars are in Thousands)

County	Route	Job No.	Award Date	Description of Improvement / Location	Estimate *	Project Cost at Award *	Cost through SFY 2012
Washington	E	9S2216G	2/2012	Pavement improvements on Rte. F from Kingston Road to Sunset Lane and on Rte. E from Rte. CC to Rte. 47.	\$747	\$770	\$746
Washington	M	9S2216H	2/2012	Pavement improvements from Rte. 21 South in Washington County to Rte. 8 in St. Francois County.	\$587	\$621	\$51
Franklin	100	6P2140	2/2012	Pavement improvements from Rte. KK to west of High Street and west of Rte. 47 to Washington Heights Drive.	\$572	\$746	\$558
Franklin	100	6P2204	12/2011	Pavement improvements from Rte. 19 in Gasconade County to Rte. KK in Franklin County.	\$3,448	\$3,125	\$1,210
Franklin	100	6P2206	6/2011	Pavement improvements from Dubois Creek to I-44 in Gray Summit.	\$1,984	\$1,483	\$1,403
Franklin	100	6P2372	3/2012	Bridge improvements over I-44.	\$2,336	\$1,704	\$520
Franklin	44	6I0735D	6/2009	Interchange improvements and Osage Street capacity improvements.	\$16,923	\$13,356	\$13,383
Franklin	44	611690	12/2009	Replace westbound bridge and rehabilitate eastbound bridge 2 miles east of Rte. 185 at Winsel Creek.	\$3,400	\$2,183	\$2,341

^{*}Includes preliminary engineering, right of way, construction, and construction engineering. 10/17/2012

(Dollars are in Thousands)

	(Donars are in Thousands)						asarras _j
County	Route	Job No.	Award Date	Description of Improvement / Location	Estimate *	Project Cost at Award *	Cost through SFY 2012
Franklin	44	612084	9/2010	Bridge improvements at Rte. 185 in Sullivan.	\$3,029	\$3,082	\$3,084
Franklin	47	6P2138	2/2012	Pavement improvements from south of Steutermann Road to the Missouri River Bridge.	\$1,852	\$2,202	\$1,697
Franklin	47	6P2286	2/2012	Relocate north outer road and the signalization of Rte. 47 at the I-44 interchange in St. Clair.	\$4,566	\$4,970	\$1,680
Franklin	50	6P1948	12/2010	Pavement and ADA improvements from 0.5 mile east of Rte. UU to Rte. 47 South in Union.	\$1,269	\$1,111	\$1,190
Franklin	50	6P2141	12/2010	Pavement improvements from Denmark Road to I-44.	\$557	\$533	\$537
Franklin	North Loop Rd.	6S2118	9/2010	Relocate South Outer Road, construct turn lanes and widening from I-44 to Springfield Road.	\$2,951	\$2,354	\$2,290
Franklin	Various	613006	5/2012	On-call guardrail repair on various routes and at various locations throughout Franklin and Jefferson Counties.	\$372	\$385	\$0
Jefferson	21	6P2312	1/2011	Pavement improvements from Rte. 141 to Old Rte. 21 (Schenk Road).	\$6,890	\$4,370	\$3,667

^{*}Includes preliminary engineering, right of way, construction, and construction engineering. 10/17/2012

(Dollars are in Thousands)

					(DOIL	ars are ili Tilot	usarius)
County	Route	Job No.	Award Date	Description of Improvement / Location	Estimate *	Project Cost at Award *	Cost through SFY 2012
Jefferson	21	6P2361	3/2012	Pavement improvements from Rte. H to the Washington County line.	\$1,849	\$771	\$35
Jefferson	30	6P2373	2/2012	Intersection improvements at Main Street/Redwood Drive.	\$716	\$680	\$416
Jefferson	30	6P2373B	5/2012	Intersection improvements at Wolf Road/S. Industrial Drive, Gravois Road/Old Gravois Road, Gravois Road/Cedar Hill Road, Scenic View Drive/Gravois Road, Scotsdale Road and Wild Cherry Drive.	\$1,218	\$1,341	\$51
Jefferson	30	6P2373D	5/2012	Geometric improvements at Lower Byrnes Mill Road, Upper Byrnes Mill Road/Osage Executive Drive, and LaKenny Drive.	\$1,065	\$1,436	\$256
Jefferson	30	6P2373E	5/2012	Add dual left turn southbound Rte. 30 to eastbound Rte. MM and move signal posts out of median at Rte. MM/W intersection.	\$610	\$525	\$7
Jefferson	30	6S2077	5/2012	Pavement improvements from Rte. PP to Rte. B.	\$4,119	\$3,950	\$76
Jefferson	55	6B0801H	4/2011	Bridge improvements on I-55 over Hillsboro Road/North Fifth Street in Festus.	\$4,432	\$5,045	\$3,551
Jefferson	55	6I1010B	1/2010	Add lanes and widen/replace two bridges between north of Rte. M and north of Rte. Z. *Economic Recovery Project*	\$19,046	\$17,833	\$17,800

^{*}Includes preliminary engineering, right of way, construction, and construction engineering. 10/17/2012

(Dollars are in Thousands)

				,	(Done	usanus)		
County	Route	Job No.	Award Date	Description of Improvement / Location	Estimate *	Project Cost at Award *	Cost through SFY 2012	
Jefferson	55	6I1010D	11/2009	Interchange improvements at Rte. M.	\$6,840	\$2,759	\$3,232	
Jefferson	55	6l1010H	2/2012	Construct loop ramp from Rte. M to northbound I-55 and off ramp from I-55 to Rte. M at Rte. M interchange.	\$12,009	\$8,298	\$4,259	
Jefferson	61	6S2262	2/2012	Widen McNutt Road (Rte. 61 Spur) from I-55 to Rte. 61/67 to provide two additional lanes and relocate the Scenic Drive signalized intersection to the east.	\$9,458	\$6,026	\$2,858	
Jefferson	61	6S2414	2/2012	Scenic Drive relocation at McNutt Road (Rte. 61 Spur) at existing Scenic Drive.	\$1,370	\$1,239	\$357	
Jefferson	Р	6L1000C	8/2011	Pavement improvements from Rte. A to Rte. 110.	\$577	\$507	\$537	
Jefferson	V	6B0803	2/2011	Bridge improvements over Joachim Creek.	\$40	\$82	\$84	
St. Charles	364	6P2367D	6/2011	Ramp widening and signal improvement at the off-ramp to Muegge Road.	\$481	\$500	\$528	
St. Charles	364	6U1028B	7/2010	Grading, paving, lighting, signals, one way outer roads and bridges Rte. 94 at Mid Rivers Mall Dr. to 0.3 mile west of Central School Rd.	\$85,039	\$74,864	\$70,967	

^{*}Includes preliminary engineering, right of way, construction, and construction engineering. 10/17/2012

				•	ars are iii iiiot	
Route	Job No.	Award Date	Description of Improvement / Location	Estimate *	Project Cost at Award *	Cost through SFY 2012
70	612002	12/2011	Add westbound auxiliary lane from TR Hughes Boulevard interchange to east of Rte. K.	\$2,581	\$2,356	\$786
70	612120	6/2010	Pavement treatment from west of Rte. C to west of Rte. 94.	\$2,179	\$1,599	\$1,625
70	612277	5/2011	Pavement improvements from Rte. Z to Lake St. Louis Boulevard.	\$1,943	\$1,918	\$1,711
70	612324	11/2011	Bridge improvements at Fifth Street (westbound only).	\$784	\$358	\$33
79	6P2201	4/2012	Add left-turn lanes at Rte. Y, Hackmann Road, Vomund Road, and Dyer Road.	\$1,735	\$1,729	\$219
79	6P2362	4/2012	Pavement improvements from I-70 to 0.75 mile south of the Lincoln County line.	\$1,619	\$1,909	\$245
94	3S2009J	12/2010	Pavement improvements and shoulder widening from west of Rte. D to Walnut Springs Drive.	\$2,279	\$1,144	\$1,186
94	6P2410	5/2012	Signal improvements from I-64 to Mid Rivers Mall Drive.	\$625	\$205	\$7
94		6P2410	6P2410 5/2012	6P2410 5/2012 Signal improvements from I-64 to Mid Rivers Mall Drive.	6P2410 5/2012 Signal improvements from I-64 to Mid Rivers Mall Drive. \$625	6P2410 5/2012 Signal improvements from I-64 to Mid Rivers Mall Drive. \$625 \$205

(Dollars are in Thousands)

Route	Job No.	Award Date	Description of Improvement / Location	Estimate *	Project Cost at Award *	Cost through SFY 2012
94	6U1028P	9/2009	Extend Page Ave. from Rte. 94 (0.3 mile west of Harvester) to 0.6 mile east of Central School Rd. at Woodstream. \$245,000 '08 Appropriation. *Economic Recovery proje	\$20,745	\$23,016	\$22,049
94	6U1028Q	9/2009	Extend Page Ave. from 0.6 mile east of Central School Road at Woodstream to 0.3 mile west of Central School Road. *Economic Recovery Project*	\$26,713	\$25,561	\$17,560
D	6S2192	12/2010	Pavement improvements from Rte. DD to Rte. 94.	\$3,140	\$2,063	\$1,968
D	6S2192B	5/2011	Pavement improvements and shoulder widening from 1.4 mile east of Rte. Z to Rte. DD.	\$744	\$875	\$778
DD	6S2281	6/2010	Widen pavement and add shoulders from 0.25 mile west of Rte. 40/61 to 0.2 west of Sommers Road.	\$1,197	\$1,355	\$1,329
DD	6S2310	5/2011	Pavement improvements and shoulder widening from 0.2 mile west of Sommers Road to Rte. D.	\$1,651	\$1,728	\$1,518
Katy Trail	600029	2/2010	MDNR bridge replacement on Katy Trail over Little Femme Osage Creek, near Defiance.	\$284	\$275	\$281
N	6S1988	5/2011	Pavement improvements on Rte. N from Meadowlake Drive to Eagle Hill Drive.	\$1,917	\$1,380	\$1,516
	94 94 D D DD Katy Trail	94 6U1028P 94 6U1028Q D 6S2192 D 6S2192B DD 6S2281 DD 6S2310 Katy Trail 6O0029	94 6U1028P 9/2009 94 6U1028Q 9/2009 D 6S2192 12/2010 D 6S2192B 5/2011 DD 6S2281 6/2010 DD 6S2310 5/2011 Katy Trail 6O0029 2/2010	94 6U1028P 9/2009 Extend Page Ave. from Rte. 94 (0.3 mile west of Harvester) to 0.6 mile east of Central School Rd. at Woodstream. \$245,000 '08 Appropriation. 'Economic Recovery proje 94 6U1028Q 9/2009 Extend Page Ave. from 0.6 mile east of Central School Road at Woodstream to 0.3 mile west of Central School Road. 'Economic Recovery Project' D 6S2192 12/2010 Pavement improvements from Rte. DD to Rte. 94. D 6S2192B 5/2011 Pavement improvements and shoulder widening from 1.4 mile east of Rte. Z to Rte. DD. DD 6S2281 6/2010 Widen pavement and add shoulders from 0.25 mile west of Rte. 40/61 to 0.2 west of Sommers Road. DD 6S2310 5/2011 Pavement improvements and shoulder widening from 0.2 mile west of Sommers Road to Rte. D. Katy Trail 6O0029 2/2010 MDNR bridge replacement on Katy Trail over Little Femme Osage Creek, near Defiance.	Bixtend Page Ave. from Rte. 94 (0.3 mile west of Harvester) to 0.6 mile east of Central School Rd. at Woodstream. \$245,000 '08 Appropriation. "Economic Recovery projee \$20,745 94 6U1028Q 9/2009 Extend Page Ave. from 0.6 mile east of Central School Road at Woodstream to 0.3 mile west of Central School Road. "Economic Recovery Project" \$26,713 D 6S2192 12/2010 Pavement improvements from Rte. DD to Rte. 94. \$3,140 D 6S2192B 5/2011 Pavement improvements and shoulder widening from 1.4 mile east of Rte. Z to Rte. DD. \$744 DD 6S2281 6/2010 Widen pavement and add shoulders from 0.25 mile west of Rte. 40/61 to 0.2 west of Sommers Road. \$1,197 DD 6S2310 5/2011 Pavement improvements and shoulder widening from 0.2 mile west of Sommers Road to Rte. D. MDNR bridge replacement on Katy Trail over Little Femme Osage Creek, near \$284	Section Sect

^{*}Includes preliminary engineering, right of way, construction, and construction engineering. 10/17/2012

MoDOT Page 55 of 105

(Dollars are in Thousands)

					(Bone	ars are ili Tilot	
County	Route	Job No.	Award Date	Description of Improvement / Location	Estimate *	Project Cost at Award *	Cost through SFY 2012
St. Charles	Р	6L1100	3/2012	Pavement improvements on Rte. P from Hoff Road to Rte. M and on Rte. F from Rte. D to Rte. 94.	\$1,221	\$1,046	\$576
St. Charles	Р	6S2391	5/2011	Pavement improvements and shoulder widening from Rte. 61 to east of Hoff Road.	\$1,307	\$1,363	\$1,264
St. Charles	Various	613007	5/2012	On-call guardrail repair on various routes and at various locations throughout St. Charles County.	\$234	\$260	\$0
St. Louis	100	6S2154	4/2010	Pavement treatment from west of Mason Road to Rte. JJ.	\$1,955	\$1,940	\$2,199
St. Louis	141	6U0807	2/2010	Relocate/construct Rte. 141 from Rte. 40 to Rte. 340, (Olive Blvd). In cooperation with St. Louis County, construct Rte. 141 from Rte. 340 (Olive Blvd) to Rte. 364 (Page Ave.) \$3M County, \$2.88M SAFETEA-LU, \$245K '08 earmarks. *Economic Recovery Project*	\$100,804	\$86,280	\$80,736
St. Louis	141	6U0807D	2/2010	Relocate the Metropolitan St. Louis Sewer District (MSD) sewer facilities from north of St. Luke's Hospital Drive to north of Rte. AB.	\$9,836	\$11,202	\$9,987
St. Louis	170	611924	3/2011	Bridge improvements on eight bridges from Nyflot to Scudder Road.	\$3,361	\$2,637	\$2,514
St. Louis	170	611954	3/2011	Bridge improvements on 10 bridges from Nyflot to Scudder Road.	\$5,028	\$5,135	\$4,901

^{*}Includes preliminary engineering, right of way, construction, and construction engineering. 10/17/2012

MoDOT Page 56 of 105

(Dollars are III Thousands)							asarras _j
County	Route	Job No.	Award Date	Description of Improvement / Location	Estimate *	Project Cost at Award *	Cost through SFY 2012
St. Louis	170	612308	6/2012	Guardrail and guard cable improvements from I-270 to Page Avenue.	\$1,323	\$1,187	\$65
St. Louis	255	6I2359B	6/2011	Bridge improvements on the Jefferson Barracks Bridge.	\$5,279	\$5,748	\$5,439
St. Louis	267	6P2374	9/2011	Install sidewalks on the east side of Rte. 267 from south of Reavis Barracks to Rte. 61/67 (Lindbergh Blvd.) intersection in Lemay and Mehlville.	\$1,271	\$1,103	\$1,075
St. Louis	270	6l1830B	7/2009	Replace bridge and rebuild interchange at Dorsett Road.	\$18,026	\$11,671	\$12,782
St. Louis	270	611978	7/2009	Rehabilitate bridge over Marine Avenue.	\$1,378	\$2,087	\$2,059
St. Louis	270	612010	6/2010	Pavement treatment from south of Rte. 100 to Rte. HH (Clayton Road).	\$561	\$881	\$856
St. Louis	270	6l2010B	4/2011	Pavement improvements from north of Rte. 340 to I-70.	\$4,066	\$3,307	\$3,294
St. Louis	270	6l2010C	6/2010	Resurfacing from north of Rte HH (Clayton Rd) to north of Rte. 340.	\$1,582	\$1,259	\$1,269

Route	Job No.	Award Date	Description of Improvement / Location	Estimate *	Project Cost at Award *	Cost through SFY 2012
270	6l2010D	3/2012	Capacity and pavement improvements, pavement and shoulder widening and soundwalls from north of I-44 to south of Rte. 100.	\$12,963	\$12,262	\$2,339
270	612082	4/2011	Pavement improvements at I-270 and I-70 ramps.	\$506	\$588	\$723
270	612099	6/2011	Bridge improvements over Coldwater Creek west of I-170 interchange.	\$2,505	\$1,396	\$1,296
270	612130	3/2011	Pavement improvements on I-270 from east of I-170 to west of I-170 and west of Lilac to east of Bellefontaine Road and Rte. 67 from Cinder Road to south of the Missouri River Bridge.	\$1,508	\$1,451	\$1,475
270	612393	5/2012	Construct right turn lane at I-270 eastbound exit ramp to eastbound Rte. 340.	\$191	\$213	\$50
270	612397	6/2012	Widen eastbound I-270 exit ramp, lengthen eastbound I-270 acceleration lane, and remove I-270 eastbound to Rte. 67 northbound loop at Rte. 67.	\$1,017	\$821	\$115
340	6P2363	4/2011	Pavement improvements from Woodcrest Executive Drive to Rte. JJ (Ballas Road).	\$467	\$449	\$489
364	6P2364	2/2012	Pavement improvements from Bennington Place to east of Schuetz Road.	\$1,408	\$1,636	\$1,486
	270 270 270 270 270	270 6I2010D 270 6I2082 270 6I2099 270 6I2130 270 6I2393 270 6I2397 340 6P2363	270 6I2010D 3/2012 270 6I2082 4/2011 270 6I2099 6/2011 270 6I2130 3/2011 270 6I2393 5/2012 270 6I2397 6/2012	270 6I2010D 3/2012 Capacity and pavement improvements, pavement and shoulder widening and soundwalls from north of I-44 to south of Rte. 100. 270 6I2082 4/2011 Pavement improvements at I-270 and I-70 ramps. 270 6I2099 6/2011 Bridge improvements over Coldwater Creek west of I-170 interchange. 270 6I2130 3/2011 Pavement improvements on I-270 from east of I-170 to west of I-170 and west of Lilac to east of Bellefontaine Road and Rte. 67 from Cinder Road to south of the Missouri River Bridge. 270 6I2393 5/2012 Construct right turn lane at I-270 eastbound exit ramp to eastbound Rte. 340. 270 6I2397 6/2012 Widen eastbound I-270 exit ramp, lengthen eastbound I-270 acceleration lane, and remove I-270 eastbound to Rte. 67 northbound loop at Rte. 67. 340 6P2363 4/2011 Pavement improvements from Woodcrest Executive Drive to Rte. JJ (Ballas Road).	270 6I2010D 3/2012 Capacity and pavement improvements, pavement and shoulder widening and soundwalls from north of I-44 to south of Rte. 100. 270 6I2082 4/2011 Pavement improvements at I-270 and I-70 ramps. \$506 270 6I2099 6/2011 Bridge improvements over Coldwater Creek west of I-170 interchange. \$2,505 270 6I2130 3/2011 Pavement improvements on I-270 from east of I-170 to west of I-170 and west of Lilac to east of Bellefontaine Road and Rte. 67 from Cinder Road to south of the Missouri River Bridge. 270 6I2393 5/2012 Construct right turn lane at I-270 eastbound exit ramp to eastbound Rte. 340. \$191 270 6I2397 6/2012 Widen eastbound I-270 exit ramp, lengthen eastbound I-270 acceleration lane, and remove I-270 eastbound to Rte. 67 northbound loop at Rte. 67. 340 6P2363 4/2011 Pavement improvements from Woodcrest Executive Drive to Rte. JJ (Ballas Road). \$467	270 6 2010D 3/2012 Capacity and pavement improvements, pavement and shoulder widening and soundwalls from north of I-44 to south of Rte. 100. \$12,963 \$12,262

					(Done	ars are ili Tilot	usarius)
County	Route	Job No.	Award Date	Description of Improvement / Location	Estimate *	Project Cost at Award *	Cost through SFY 2012
St. Louis	364	6U1045B	7/2009	Grading, paving and bridges from Bennington Road to I-270.	\$27,561	\$28,881	\$26,388
St. Louis	370	6P2367B	6/2011	Add a temporary lane eastbound and westbound during the westbound I-70 Missouri River (Blanchette) Bridge rehabilitation between Earth City Expressway and Rte. 94.	\$551	\$759	\$770
St. Louis	44	611967	6/2012	Pavement improvements from east of Williams Creek to the commuter parking lot entrance.	\$562	\$472	\$73
St. Louis	44	612009	11/2009	Resurface pavement and restripe existing roadway back to 4 lanes in each direction from the Meramec River to I-55.	\$8,317	\$7,286	\$7,776
St. Louis	44	612026	11/2011	Pavement improvements from east of Lewis Road to west of Williams Creek.	\$6,794	\$8,288	\$1,742
St. Louis	44	612239	4/2012	Rehabilitate retaining wall from Big Bend Blvd. to west of Elm Avenue.	\$1,174	\$796	\$101
St. Louis	44	612392	3/2012	Extend eastbound off-ramp deceleration lane, extend and widen right and left turn lanes at Rte. 141.	\$580	\$462	\$361
St. Louis	44	6P2306	6/2012	Remove bridge deck over the Meramec River.	\$392	\$431	\$51
<u> </u>	1	1	1			1	l .

					12011	ars are in Thou	aourrao,
County	Route	Job No.	Award Date	Description of Improvement / Location	Estimate *	Project Cost at Award *	Cost through SFY 2012
St. Louis	55	612218	6/2011	Signal, lighting and ADA facilities improvements at Bayless Avenue.	\$665	\$433	\$433
St. Louis	64	610978	12/2006	Design/Build project. 15 interchanges, 41 bridges, bike/ped on cross st., ITS, urban design, soundwalls, retaining walls and arterial route improvemen from west of Spoede to west of Sarah. Project costs for the Design/Build project total \$535 million.	\$548,694	\$532,734	\$532,479
St. Louis	64	6P2199	6/2012	Pavement improvements from east of Boone's Crossing to east of Spirit Blvd. in the Chesterfield Valley.	\$2,326	\$1,092	\$36
St. Louis	67	6P2396	4/2012	Ramp improvements at I-270.	\$447	\$404	\$306
St. Louis	67	6P2436	5/2012	Slide repairs on Rte. 67 between Missouri Bottom Rd. and Rte. B, and on Rte. 370 at I-270 interchange.	\$574	\$605	\$21
St. Louis	70	612004	11/2011	Bridge improvements at Earth City Expressway.	\$998	\$730	\$80
St. Louis	70	612005	11/2011	Bridge improvements on westbound Blanchette Bridge over the Missouri River.	\$68,134	\$71,055	\$7,822
St. Louis	70	612024	4/2010	Pavement treatment from I-270 to Fee Fee Road.	\$1,998	\$1,688	\$1,818

^{*}Includes preliminary engineering, right of way, construction, and construction engineering. 10/17/2012



		1			(Donars are in Thousa				
County	Route	Job No.	Award Date	Description of Improvement / Location	Estimate *	Project Cost at Award *	Cost through SFY 2012		
St. Louis	70	6I2106B	4/2010	Restripe roadway to provide 3 lanes each direction from I-270 to I-170.	\$1,908	\$1,744	\$1,646		
St. Louis	70	612238	12/2011	Pavement improvements on the Earth City interchange.	\$1,476	\$1,082	\$633		
St. Louis	70	612244	4/2010	Guardrail upgrades at I-170 interchange.	\$116	\$134	\$126		
St. Louis	70	612366B	4/2012	ADA and drainage grate improvements from west of Bermuda Road to east of St. Louis Avenue.	\$585	\$363	\$0		
St. Louis	70	6P2367	10/2011	ITS improvements on the Blanchette Bridge.	\$786	\$635	\$685		
St. Louis	70	6P2367C	4/2011	Add a temporary exit lane from westbound I-70 ramp to I-270.	\$516	\$585	\$523		
St. Louis	AC	6S2230	2/2011	Pavement improvements from Coldwater Creek to Rte. 67.	\$786	\$645	\$732		
St. Louis	EE	6S1973	6/2010	Resurfacing from Rte. 115 (Natural Bridge Road) to Rte. 180 (St. Charles Rock Road).	\$1,262	\$1,124	\$1,223		

^{*}Includes preliminary engineering, right of way, construction, and construction engineering. 10/17/2012

(Dollars are in Thousands)

				(Donars are in Thousands)				
Route	Job No.	Award Date	Description of Improvement / Location	Estimate *	Project Cost at Award *	Cost through SFY 2012		
JJ	6S1859	6/2011	Pavement improvements from Conway Road to Rte. 100.	\$3,836	\$1,837	\$1,944		
U	6S2389	12/2011	Install sidewalks on both sides of Rte. U from West Florissant Rd. to Woodrow Ave. in Northwooods, Pasadena Hills, Country Club Hills and Jennings.	\$1,716	\$1,868	\$925		
Various	613008	5/2012	On-call guardrail repair on various routes and at various locations throughout St. Louis County and St. Louis City.	\$754	\$808	\$0		
115	6P2237	6/2011	Pavement improvements on Rte. 115 from the St. Louis City limits to Salisbury Street, Salisbury Street from Natural Bridge Road to I-70 and at the intersection of Rte. H and Adelaide.	\$2,567	\$2,527	\$2,365		
44	612089	6/2011	Bridge and pavement improvements from east of Jamison Avenue to Shrewsbury Avenue.	\$4,654	\$4,305	\$3,901		
44	612390	2/2012	Improve pedestrian and sidewalk facilities on both sides of Rte. 30 from St. Louis City limits to I-55; and I-44 from Shrewsbury Avenue to the I-44/I-55 interchange.	\$874	\$885	\$487		
64	610985J	2/2010	Seismic retrofit and replace drainage system from west of 11th Street to west of 7th Street.	\$13,701	\$14,049	\$14,553		
64	610985M	2/2010	Seismic retrofit work next to General Services Administration federal building between 11th Street and 14th Street.	\$6,356	\$7,025	\$6,485		
	JJ U Various 115 44 44	JJ 6S1859 U 6S2389 Various 6I3008 115 6P2237 44 6I2089 44 6I2390 64 6I0985J	JJ 6S1859 6/2011 U 6S2389 12/2011 Various 6I3008 5/2012 115 6P2237 6/2011 44 6I2089 6/2011 44 6I2390 2/2012	JJ 6S1859 6/2011 Pavement improvements from Conway Road to Rte. 100. U 6S2389 12/2011 Install sidewalks on both sides of Rte. U from West Florissant Rd. to Woodrow Ave. in Northwooods, Pasadena Hills, Country Club Hills and Jennings. Various 6I3008 5/2012 On-call guardrail repair on various routes and at various locations throughout St. Louis Country and St. Louis City. Pavement improvements on Rte. 115 from the St. Louis City limits to Salisbury Street, Salisbury Street from Natural Bridge Road to I-70 and at the intersection of Rte. H and Adelaide. 44 6I2089 6/2011 Bridge and pavement improvements from east of Jamison Avenue to Shrewsbury Avenue. 44 6I2390 2/2012 Improve pedestrian and sidewalk facilities on both sides of Rte. 30 from St. Louis City limits to I-55; and I-44 from Shrewsbury Avenue to the I-44/I-55 interchange.	U 6S2389 12/2011 Install sidewalks on both sides of Rte. U from West Florissant Rd. to Woodrow Ave. in Northwoods, Pasadena Hills, Country Club Hills and Jennings. Various 6I3008 5/2012 On-call guardrail repair on various routes and at various locations throughout St. Louis Country and St. Louis City. S754 6P2237 6/2011 Pavement improvements on Rte. 115 from the St. Louis City limits to Salisbury Street, Salisbury Street from Natural Bridge Road to I-70 and at the intersection of Rte. H and Adelaide. 44 6I2089 6/2011 Bridge and pavement improvements from east of Jamison Avenue to Shrewsbury Avenue. 45 6I2390 2/2012 Improve pedestrian and sidewalk facilities on both sides of Rte. 30 from St. Louis City limits to I-55; and I-44 from Shrewsbury Avenue to the I-44/I-55 interchange. 64 6I0985J 2/2010 Seismic retrofit and replace drainage system from west of 11th Street to west of 7th Street.	At Award * JJ 6S1859 6/2011 Pavement improvements from Conway Road to Rte. 100. \$3,836 \$1.837 U 6S2389 12/2011 Install sidewalks on both sides of Rte. U from West Florissant Rd. to Woodrow Ave. in Northwoods, Pasadena Hills, Country Club Hills and Jennings. Various 6I3008 5/2012 On-call guardrail repair on various routes and at various locations throughout St. Louis Country and St. Louis City. 115 6P2237 6/2011 Pavement improvements on Rte. 115 from the St. Louis City limits to Salisbury Street, Salisbury Street from Natural Bridge Road to I-70 and at the Intersection of Rte. H and Adelaide. 44 6I2089 6/2011 Bridge and pavement improvements from east of Jamison Avenue to Shrewsbury Avenue. 44 6I2390 2/2012 Improve pedestrian and sidewalk facilities on both sides of Rte. 30 from St. Louis City limits to I-55; and I-44 from Shrewsbury Avenue to the I-44/I-55 interchange. 55 885 885 886 887 885		

^{*}Includes preliminary engineering, right of way, construction, and construction engineering. 10/17/2012

	1			T	(Done	ars are ili Tilot	usurius,
County	Route	Job No.	Award Date	Description of Improvement / Location	Estimate *	Project Cost at Award *	Cost through SFY 2012
St. Louis City	64	610985O	12/2010	Seismic retrofit, replace drainage system and bridge maintenance from 8th Street to 21st Street. Includes retrofit at Ramp O.	\$6,809	\$6,344	\$6,207
St. Louis City	64	6I0985P	12/2010	Bridge maintenance from 7th Street to 21st Street.	\$5,035	\$4,102	\$3,808
St. Louis City	64	610985Q	2/2010	Bridge maintenance from west of 7th Street to 14th Street.	\$4,761	\$8,050	\$7,617
St. Louis City	64	612020	6/2011	Bridge improvements on Poplar Street bridge and approaches from 21st Street to the Poplar Street Bridge.	\$23,245	\$14,857	\$3,441
St. Louis City	70	610984	1/2010	Construct new Mississippi River Bridge over Mississippi River.	\$234,094	\$292,787	\$194,060
St. Louis City	70	612366	6/2011	Pavement improvements on I-70 from Bermuda Road to west of Union Boulevard, east of Kinghighway to St. Louis Avenue and east of I-170 to North Hanley Road and on I-270 from North Hanley Road to Bellefontaine Road and from Lilac to Mississippi River.	\$4,187	\$5,436	\$5,022
St. Louis City	70	6U1086	5/2011	Construction of connections from the new Mississippi River Bridge to I-70 west and to St. Louis City at Cass Avenue.	\$73,050	\$49,931	\$36,747
St. Louis City	Н	612231	5/2012	Pavement improvements at the I-270 interchange.	\$450	\$431	\$37

					(Donai's are in Thous		
County	Route	Job No.	Award Date	Description of Improvement / Location	Estimate *	Project Cost at Award *	Cost through SFY 2012
St. Louis City	Tucker Blvd.	600013	3/2010	New structures, pavement and roadway improvements between O'Fallon St. and Washington Ave. (In cooperation with St. Louis City and the Mississippi River Bridge Team). To be awarded by St. Louis City.	\$20,536	\$18,215	\$20,494
St. Louis City	Washingt on Ave.	6W0001	3/2010	Municipal dock improvements. Actual costs are charged to project ARRA-ES06(040). *Economic Recovery Project*	\$400	\$392	\$0
Various	Various	2I2163K	5/2011	On-call preventive maintenance and pavement repair at various interstate locations in the St. Louis metro area.	\$642	\$660	\$271
Various	Various	2l2163L	5/2011	On-call preventive maintenance and pavement repair at various interstate locations in Franklin and Jefferson Counties.	\$642	\$660	\$759
Various	Various	2l2163M	5/2011	On-call asphalt pavement repair at various locations in St. Charles and St. Louis Counties and St. Louis City.	\$856	\$880	\$217
Various	Various	612408	11/2011	ITS improvements on various locations on I-170, I-255, I-270 and I-44.	\$861	\$380	\$471
Various	Various	612409	5/2012	ITS improvements on various locations on I-55, I-64, I-70, and I-270.	\$885	\$336	\$46
Various	Various	613009	5/2012	On-call guard cable repair on various routes and locations in the St. Louis District.	\$316	\$594	\$0

^{*}Includes preliminary engineering, right of way, construction, and construction engineering. 10/17/2012

	(Dollars are in Thousands)						
County	Route	Job No.	Award Date	Description of Improvement / Location	Estimate *	Project Cost at Award *	Cost through SFY 2012
Various	Various	613010	5/2012	On-call fence repair at various routes and locations in the St. Louis District.	\$316	\$327	\$0
Various	Various	6P0145	7/2010	Payment for 3M tape installation warranty. St. Louis District share.	\$338	\$372	\$290
Various	Various	6P2145	0/2007	3M tape installation at various locations throughout the St. Louis District.	\$666	\$504	\$895
Various	Various	6P2307	3/2011	Bridge maintenance on various routes in Franklin County, Jefferson County, St. Charles County, St. Louis County, and St. Louis City.	\$1,180	\$1,120	\$946
Various	Various	6P2356	5/2011	Pavement improvements (non-interstate/asphalt) at various locations in Franklin County, Jefferson County, St. Charles County, St. Louis County and St. Louis City.	\$411	\$412	\$481
Various	Various	6P2356B	5/2011	Pavement improvements (non-interstate/concrete) at various locations in Franklin County, Jefferson County, St. Charles County, St. Louis County and St. Louis City.	\$411	\$412	\$234
Various	Various	6P2404	6/2012	Install flashing left-turn arrow at various locations.	\$1,026	\$538	\$36
Various	Various	6P2407	11/2011	Signal improvements on various locations in Franklin, Jefferson, St. Charles and St. Louis Counties.	\$1,282	\$506	\$472
l .	1		1			1	

^{*}Includes preliminary engineering, right of way, construction, and construction engineering. 10/17/2012

(Dollars are In Thousands)							
County	Route	Job No.	Award Date	Description of Improvement / Location	Estimate *	Project Cost at Award *	Cost through SFY 2012
Various	Various	6S2402	5/2012	ITS improvements on Rte. 180 from I-270 to I-170, Rte. 115 from I-70 to Salisbury, Rte. 340 from Rte. 100 to Pennsylvania, Rte. 231 from Kingston to Becker and Rte. K from I-70 north outer road to I-64.	\$1,779	\$956	\$14
Various	Various	6S2403	10/2011	ITS improvements Rte. 366 from Geyer to MacKenzie, Rte. 100 from Rte. 109 to Big Bend, on Rte. D from I-270 to Skinker, Rte. 21 from Rte. 141 to Baptist Church Road, and Rte. 30 from Rte. 141 to I-55.	\$1,716	\$981	\$1,124
Barry	37	7P0859B	10/2011	Pavement and passing lane improvements on disconnected sections from south of Rte. 60 to the Arkansas State line.	\$10,735	\$7,369	\$5,537
Barry	39	7S0808	4/2012	Bridge improvements over Table Rock Lake 0.4 mile south of Rte. YY.	\$9,861	\$6,061	\$100
Barton	160	7S2209H	10/2011	Pavement improvements on disconnected sections of Rte. 160 from Rte. M to Rte. 71 and on Rte. 126 from the Kansas State line to Rte. 160.	\$1,853	\$1,905	\$1,917
Barton	71	7P0824H	10/2009	Resurface disconnected sections of southbound lanes from 2.7 miles south of Rte. 126 to Rte. 96.	\$5,740	\$3,166	\$3,314
Bates	52	7P0802B	3/2012	Bridge improvements over Miami Creek and Mulberry Creek on Rte. 52 in Bates County and over the Little Osage River on Rte. V in Vernon County.	\$2,271	\$2,303	\$673
Bates	71	7B0801H	5/2010	Bridge rehabilitation on Rte. 71 over Miami Creek and over Rte. 52	\$5,102	\$4,670	\$4,414

^{*}Includes preliminary engineering, right of way, construction, and construction engineering. 10/17/2012

(Dollars are in Thousands)

Page 67 of 105

(Dollars are in Thousands)							asarras _j
County	Route	Job No.	Award Date	Description of Improvement / Location	Estimate *	Project Cost at Award *	Cost through SFY 2012
Bates	71	7P0659	2/2012	Construct outer roads on disconnected sections from 3.1 miles south of Rte. 52 (east) to Rtes. A/B as part of the upgrade to I-49.	\$7,909	\$6,878	\$2,764
Bates	71	7P0797K	2/2011	Replace at-grade intersection with interchange at Rtes. AA/E as part of the upgrade to I-49.	\$4,268	\$3,034	\$2,995
Bates	71	7P0824C	10/2009	Resurface disconnected sections of southbound and northbound lanes from Rtes. A and B in Bates County to 2 miles north of Rtes. V and C in Barton County.	\$12,780	\$8,160	\$7,996
Bates	71	7P0825	11/2011	Upgrade signage for conversion to I-49 from Cass County to 1 mile south of Rte. H in McDonald County.	\$4,000	\$2,857	\$1,617
Bates	Various	7P0797P	6/2011	Outer road improvements on disconnected sections west of Rte. 71 and on County Road 52 as part of the upgrade to I-49.	\$1,995	\$1,604	\$1,998
Benton	65	5P0892	6/2010	Grading, drainage, paving and right of way acquisition from south of Rte. 52 (Cole Camp Junction) to 0.3 mile north of Lincoln.	\$8,570	\$7,880	\$7,584
Benton	65	5P0892B	6/2010	Grading, bridge, drainage, paving and right of way acquisition from 0.6 mile south of Lincoln near Rte. H to Warsaw.	\$24,173	\$19,856	\$17,657
Benton	65	5P0892C	9/2009	Grading, drainage, paving and right of way acquisition from 0.3 mile north of Lincoln to 0.6 mile south of Lincoln near Rte. H.	\$7,037	\$4,938	\$4,922

^{*}Includes preliminary engineering, right of way, construction, and construction engineering. 10/17/2012

					(20//0	is are ili Tilot	acarrac,
County	Route	Job No.	Award Date	Description of Improvement / Location	Estimate *	Project Cost at Award *	Cost through SFY 2012
Benton	65	5P0904	4/2012	Bridge improvements over Osage River south of Warsaw.	\$871	\$306	\$2
Benton	65	5P0960	10/2010	Pavement improvements from 0.2 mile south of Rte. MM to Rte. AA.	\$1,695	\$1,220	\$1,322
Benton	7	5P0903	4/2012	Bridge improvements over Truman Lake.	\$2,293	\$1,136	\$59
Benton	7	5P0918	4/2012	Bridge improvements over Truman Lake. Project involves bridge A3465.	\$1,292	\$456	\$2
Benton	Z	5L1200B	3/2012	Pavement improvements from Henry County to Rte. 7.	\$182	\$218	\$197
Cedar	32	7S2209B	10/2011	Pavement improvements on disconnected sections of Rte. 32 from Rte. 54 to Rte. 245 and on Rte. J from Rte. N to Rte. 32.	\$1,403	\$2,969	\$2,924
Cedar	J	7S0818B	3/2012	Bridge improvements over Sac River on Rte. J in Cedar Co., Osage River on Rte. H, Weaubleau Creek on Rte. TT, Little Clear Creek on Rte. O and Truman Reservoir on Rte. E	\$5,979	\$3,977	\$205
Christian	125	8S2453	12/2011	Pavement improvements from Rte. 14 in Christian County to Rte. 76 in Taney County.	\$1,589	\$1,305	\$1,229

^{*}Includes preliminary engineering, right of way, construction, and construction engineering. 10/17/2012

(Dollars are in Thousands)

Route 14	Job No. 8S2380	Award Date	Description of Improvement / Location	Estimate *	Project Cost at Award *	Cost through SFY 2012
14	8S2380					01 1 2012
		5/2012	Signal improvements at various locations in Christian County.	\$1,152	\$526	\$22
160	8P2420	5/2012	Turn lane improvements at various intersections from the Ozarks Transportation Organization boundary, 1.0 mile south of the Finley River, to Rte. 248 north of Reeds Spring.	\$1,195	\$1,252	\$27
176	8S2349	4/2012	Pavement improvements from Rtes. 13/160 to Rte. 65.	\$369	\$507	\$56
413	8S2355	4/2012	Pavement improvements on Rte. 413 from Rte. 60 west of Billings to 0.3 mile south of Crane.	\$2,552	\$1,359	\$16
65	8P0893	12/2009	Pavement improvement from Ozarks Transportation Organization boundary south of Ozark to Rte. EE.	\$1,811	\$1,036	\$1,006
65	8P2268	12/2011	Pavement improvements from Rte. EE to south of Rte. 465.	\$5,435	\$3,969	\$131
65	8P2363	12/2011	Bridge improvements over Woods Fork and Camp Creek near Saddlebrooke.	\$1,506	\$1,421	\$1,363
N	8L1300E	2/2012	Pavement improvements from Rte. 14 to end of route.	\$309	\$264	\$261
	176 413 65 65	176 8S2349 413 8S2355 65 8P0893 65 8P2268 65 8P2363	176 8S2349 4/2012 413 8S2355 4/2012 65 8P0893 12/2009 65 8P2268 12/2011	Organization boundary, 1.0 mile south of the Finley River, to Rte. 248 north of Reeds Spring. 176 8S2349 4/2012 Pavement improvements from Rtes. 13/160 to Rte. 65. 413 8S2355 4/2012 Pavement improvements on Rte. 413 from Rte. 60 west of Billings to 0.3 mile south of Crane. 65 8P0893 12/2009 Pavement improvement from Ozarks Transportation Organization boundary south of Ozark to Rte. EE. 65 8P2268 12/2011 Pavement improvements from Rte. EE to south of Rte. 465. 65 8P2363 12/2011 Bridge improvements over Woods Fork and Camp Creek near Saddlebrooke.	Organization boundary, 1.0 mile south of the Finley River, to Rte. 248 north of Reeds Spring. Pavement improvements from Rtes. 13/160 to Rte. 65. \$369 4/2012 Pavement improvements on Rte. 413 from Rte. 60 west of Billings to 0.3 mile south of Crane. \$2,552 8P0893 12/2009 Pavement improvement from Ozarks Transportation Organization boundary south of Ozark to Rte. EE. \$1,811 8P2268 12/2011 Pavement improvements from Rte. EE to south of Rte. 465. \$5,435	176 852349 4/2012 Pavement improvements from Rtes. 13/160 to Rte. 65. \$369 \$507 413 8S2349 4/2012 Pavement improvements from Rtes. 13/160 to Rte. 65. \$369 \$507 413 8S2355 4/2012 Pavement improvements on Rte. 413 from Rte. 60 west of Billings to 0.3 mile south of Crane. \$2,552 \$1,359 65 8P0893 12/2009 Pavement improvement from Ozarks Transportation Organization boundary south of Ozark to Rte. EE. \$1,811 \$1,036 65 8P2268 12/2011 Pavement improvements from Rte. EE to south of Rte. 465. \$5,435 \$3,969 65 8P2363 12/2011 Bridge improvements over Woods Fork and Camp Creek near Saddlebrooke. \$1,506 \$1,421

^{*}Includes preliminary engineering, right of way, construction, and construction engineering. 10/17/2012

MoDOT Page 69 of 105

(Dollars are in Thousands)

39 CC	Job No. 7S2209C 7S0818C	10/2011	Pavement improvements on disconnected sections of Rte. 39 from Rte. Y in Cedar County to Loop 44 in Mt. Vernon and of Rte. 160 from Rte. 39 to 1.9 miles east of Rte. MM.	Estimate * \$1,886	Project Cost at Award * \$4,343	Cost through SFY 2012 \$902
			County to Loop 44 in Mt. Vernon and of Rte. 160 from Rte. 39 to 1.9 miles east of Rte.	\$1,886	\$4,343	\$902
CC	7S0818C					
		4/2012	Bridge improvements over Stockton Lake 1.8 miles north of Rte. 160.	\$2,164	\$969	\$7
38	8S2344	6/2011	Pavement improvements from Rte. 65 to Rte. M.	\$332	\$340	\$312
65	8P0591	12/2007	Grading, paving, bridges, and upgrade to expressway from 0.2 mile north of Rte. EE to Rte. 125.	\$32,431	\$22,100	\$21,441
65	8P0844	12/2007	Improve pavement on existing two lanes (future northbound lanes) from 0.2 mile north of Rte. AA in Dallas County to Rte. 125 in Greene County.	\$258	\$218	\$193
65	8P0894B	12/2009	Thin pavement treatment from Rte. 32 to end of three-lane pavement in Buffalo.	\$203	\$235	\$242
65	8P2215	12/2009	Add center turn lane for 1.0 mile north of Route 32. *Economic Recovery Project*	\$1,298	\$1,137	\$1,139
С	8S2409	5/2012	Bridge improvement over Lindley Creek branch at low-water crossing 2.8 miles west of Rte. 65.	\$619	\$520	\$109
	65	65 8P2215	65 8P2215 12/2009	8P0894B 12/2009 Thin pavement treatment from Rte. 32 to end of three-lane pavement in Buffalo. 8P2215 12/2009 Add center turn lane for 1.0 mile north of Route 32. *Economic Recovery Project* C 8S2409 5/2012 Bridge improvement over Lindley Creek branch at low-water crossing 2.8 miles west of	8P0894B 12/2009 Thin pavement treatment from Rte. 32 to end of three-lane pavement in Buffalo. \$203 8P2215 12/2009 Add center turn lane for 1.0 mile north of Route 32. *Economic Recovery Project* \$1,298 C 8S2409 5/2012 Bridge improvement over Lindley Creek branch at low-water crossing 2.8 miles west of \$619	8P0894B 12/2009 Thin pavement treatment from Rte. 32 to end of three-lane pavement in Buffalo. \$203 \$235 65 8P2215 12/2009 Add center turn lane for 1.0 mile north of Route 32. *Economic Recovery Project* \$1,298 \$1,137 C 8S2409 5/2012 Bridge improvement over Lindley Creek branch at low-water crossing 2.8 miles west of \$619 \$520

						usanas)	
Route	Job No.	Award Date	Description of Improvement / Location	Estimate *	Project Cost at Award *	Cost through SFY 2012	
F	8S2430	4/2012	Pavement improvements from Rte. 65 to Rte. 38.	\$453	\$424	\$2	
Н	8\$2431	4/2012	Pavement improvements from Rte. 32 to Rte. M.	\$433	\$442	\$2	
M	8S2345	6/2011	Pavement improvements from Rte. 38 to Rte. B.	\$612	\$619	\$530	
13	8P0881B	2/2011	Pavement improvements on Kansas Expressway from Chestnut Expressway to Mt. Vernon Ave. in Springfield.	\$406	\$333	\$374	
13	8P2395	5/2012	Bridge improvements over Jordan Creek on Kansas Expressway in Springfield.	\$661	\$688	\$7	
13	8P2405	3/2012	Pavement improvements at various locations between I-44 and Rte. WW.	\$1,615	\$1,047	\$119	
160	8P0792	11/2010	Improve interchange safety and capacity at James River Freeway and Rte. 160 (Campbell Avenue) in Springfield.	\$8,049	\$5,924	\$5,915	
160	8P0881D	2/2011	Pavement improvements from Chestnut Expressway to Sunshine Street in Springfield.	\$564	\$508	\$494	
	H M 13 13 160	F 8S2430 H 8S2431 M 8S2345 13 8P0881B 13 8P2395 13 8P2405	F 8S2430 4/2012 H 8S2431 4/2012 M 8S2345 6/2011 13 8P0881B 2/2011 13 8P2395 5/2012 13 8P2405 3/2012	F 8S2430 4/2012 Pavement improvements from Rte. 65 to Rte. 38. H 8S2431 4/2012 Pavement improvements from Rte. 32 to Rte. M. M 8S2345 6/2011 Pavement improvements from Rte. 38 to Rte. B. 13 8P0881B 2/2011 Pavement improvements on Kansas Expressway from Chestnut Expressway to Mt. Vernon Ave. in Springfield. 13 8P2395 5/2012 Bridge improvements over Jordan Creek on Kansas Expressway in Springfield. 13 8P2405 3/2012 Pavement improvements at various locations between I-44 and Rte. WW.	F 8S2430 4/2012 Pavement improvements from Rte. 65 to Rte. 38. \$453 H 8S2431 4/2012 Pavement improvements from Rte. 32 to Rte. M. \$433 M 8S2345 6/2011 Pavement improvements from Rte. 38 to Rte. B. \$612 13 8P0881B 2/2011 Pavement improvements on Kansas Expressway from Chestnut Expressway to Mt. Vernon Ave. in Springfield. \$406 13 8P2395 5/2012 Bridge improvements over Jordan Creek on Kansas Expressway in Springfield. \$661 13 8P2405 3/2012 Pavement improvements at various locations between I-44 and Rte. WW. \$1,615 160 8P0792 11/2010 Improve interchange safety and capacity at James River Freeway and Rte. 160 (Campbell Avenue) in Springfield. \$8,049	### ### ##############################	

^{*}Includes preliminary engineering, right of way, construction, and construction engineering. 10/17/2012

(Dollars are in Thousands)

					(Dollars are in Thousands)		
County	Route	Job No.	Award Date	Description of Improvement / Location	Estimate *	Project Cost at Award *	Cost through SFY 2012
Greene	160	8P2231	6/2012	Bridge improvements over I-44.	\$3,828	\$2,958	\$300
Greene	160	8P2382	6/2012	Signal and ramp improvements at I-44.	\$1,256	\$1,210	\$2
Greene	174	8S2282	10/2010	Pavement improvements from County Road 59 to west of the BNSF railway in Republic.	\$920	\$545	\$583
Greene	266	8S2275	6/2011	Pavement improvements from County Road 97 to Rte. AB in Greene County.	\$69	\$66	\$58
Greene	44	2121640	5/2012	Job Order Contracting for pavement repair in Greene County.	\$214	\$319	\$0
Greene	44	810754	2/2010	Resurface all lanes from west of Rte. 13 (Kansas Expressway) to Rte. H (Glenstone Ave.) in Springfield.	\$2,038	\$1,740	\$1,754
Greene	44	810755	2/2010	Resurface eastbound and westbound lanes from Rte H (Glenstone Ave.) to east of Rte. 65 in Springfield.	\$1,378	\$1,083	\$1,186
Greene	44	812172	2/2010	Bridge improvements on interstate bridges over Broadway, Grant and National streets in Springfield.	\$1,349	\$1,326	\$1,127

^{*}Includes preliminary engineering, right of way, construction, and construction engineering. 10/17/2012

(Dollars are in Thousands)

(Dollars are in Tho							
County	Route	Job No.	Award Date	Description of Improvement / Location	Estimate *	Project Cost at Award *	Cost through SFY 2012
Greene	44	812198	2/2012	Pavement improvements from Lawrence County to the Ozarks Transportation Organization boundary near Rte. 360.	\$4,733	\$4,265	\$14
Greene	44	8I2198B	2/2012	Pavement improvements from the Ozarks Transportation Organization's boundary near Rte. 360 to west of Chestnut Expressway in Springfield. Relates to 8l2198.	\$1,324	\$1,300	\$0
Greene	44	8P0881C	5/2011	Pavement improvements on Chestnut Expressway from Kansas Expressway to Glenstone Avenue in Springfield.	\$1,016	\$1,417	\$1,273
Greene	44	8P2371	6/2011	Pavement improvement from Haseltine Rd. to College St. in Springfield.	\$1,159	\$1,221	\$1,137
Greene	44	8S2296	4/2011	Pavement improvements from Rte. 125 to the Webster County line.	\$281	\$105	\$112
Greene	60	8P0683C	3/2009	Construct flyover ramps, bridges over the BNSF railway at the Rte. 60 (James River Freeway) and Rte. 65 interchange.	\$55,124	\$52,303	\$49,592
Greene	60	8P0898	3/2009	Rebuild WB bridge L5142 bridge deck and widen EB bridge A1218 over the James River/Lake Springfield.	\$11,788	\$8,355	\$7,079
Greene	60	8P2154	3/2012	Intersection improvements at Oakwood Avenue/County Road 93 in Republic.	\$961	\$692	\$31

^{*}Includes preliminary engineering, right of way, construction, and construction engineering. 10/17/2012

(Dollars are in Thousands)

County	Route	Job No.	Award Date	Description of Improvement / Location	Estimate *	Project Cost at Award *	Cost through SFY 2012
Greene	60	8P2411	2/2012	Pavement repairs at various locations from Rte. 65 to Rte. 125.	\$63	\$72	\$2
Greene	60	8P2412	2/2012	Pavement repairs at various locations from Rte. 125 in Greene County to Rte. 95 in Wright County.	\$770	\$513	\$3
Greene	65	8P0605B	7/2009	Grading, paving to add lanes for divided six-lanes from Rte. D (Sunshine Street) to Rte. 60 (James River Freeway). *Economic Recovery Project*	\$11,556	\$9,676	\$9,566
Greene	65	8P0605D	7/2009	Grading and paving to add lanes for divided six-lanes from Bus. 65 (Chestnut Expressway) to Rte. D (Sunshine Street) in Springfield. Amendment 3 will fund 4.6 million and ARRA will fund 6.2 million. *Economic Recovery Project*	\$12,741	\$10,562	\$10,750
Greene	65	8P0605E	7/2009	Grading, paving to add lanes for divided six-lanes from I-44 to Bus. Rte. 65 (Chestnut Expressway) in Springfield. *Economic Recovery Project*	\$13,078	\$10,831	\$10,862
Greene	65	8P0605F	4/2011	Construct sound abatement at five locations from I-44 to Rte. 60.	\$5,136	\$4,761	\$4,554
Greene	65	8P0850	3/2012	Cost share project with Springfield and Greene County for interchange improvements at Rte. 65 / Bus. 65 (Chestnut Expressway).	\$5,586	\$3,203	\$1,208
Greene	65	8P0880	12/2009	Pavement improvement from Rte. 60 to the Ozarks Transportation Organization boundary.	\$6,328	\$3,782	\$4,038

^{*}Includes preliminary engineering, right of way, construction, and construction engineering. 10/17/2012

(Dollars are in Thousands)

(Dollars are III Thousands)							
County	Route	Job No.	Award Date	Description of Improvement / Location	Estimate *	Project Cost at Award *	Cost through SFY 2012
Greene	65	8P0897	3/2009	Rebuild NB bridge A0647 to replace a deficient bridge and replace deck and superstructure on SB bridge A2072 to improve vertical clearance at the Route 60 interchange in Springfield.	\$6,916	\$6,784	\$5,828
Greene	65	8P2427	5/2012	Shoulder improvements from 0.1 mile north of Rte. KK in Greene County to Rte. AA in Dallas County.	\$934	\$579	\$4
Greene	65	8P2428	5/2012	Shoulder improvements from I-44 to 0.1 mile north of Rte. KK.	\$816	\$655	\$3
Greene	65	8P2450	6/2012	Bridge improvements over the Pomme de Terre River near the Dallas/Greene County line.	\$937	\$891	\$26
Greene	D	8S2369	4/2011	Thin pavement treatment from Blackman Road to Rte. 125.	\$886	\$423	\$394
Greene	DD	8S2466	3/2012	Pavement improvements from Rte. 125 to end of route.	\$159	\$135	\$0
Greene	IS44E TO RTMM	812445	2/2012	Pavement improvements on various interchanges on I-44 in Greene County.	\$551	\$441	\$3
Greene	IS44E TO US65S	8P0881E	2/2010	Pavement treatment on I-44 exit ramps to southbound Rte. 65 in Springfield.	\$331	\$274	\$235
		1					

^{*}Includes preliminary engineering, right of way, construction, and construction engineering. 10/17/2012

(Dollars are in Thousands)

Page 76 of 105

(Dollars are in Thousand								
County	Route	Job No.	Award Date	Description of Improvement / Location	Estimate *	Project Cost at Award *	Cost through SFY 2012	
Greene	IS44W TO RTHN	8P0881F	2/2010	Pavement treatment on outer ramps at I-44/Rte. H interchange in Springfield.	\$248	\$67	\$64	
Greene	J	8S2467	2/2012	Pavement improvements from Rte. D to end of route.	\$376	\$265	\$264	
Greene	NN	8S2468	2/2012	Pavement improvements from Rte. 60 in Greene County to Rte. J in Christian County.	\$290	\$350	\$351	
Greene	Various	8P2394	2/2012	Deck sealing on various bridges in and around Springfield.	\$222	\$221	\$4	
Greene	Various	8Q0830B	6/2011	Phase II of field device deployment of the Intelligent Transportation System on various routes in the urban Southwest District.	\$1,448	\$1,416	\$1,175	
Henry	13	4P2345	4/2011	Pavement improvements from County Road NW 550 to just north of Rte. 7 in Clinton.	\$1,344	\$1,234	\$1,192	
Henry	13	4S1935	12/2010	Pavement improvements from Rte. 7 to Bodine Street in the city of Clinton.	\$396	\$336	\$254	
Henry	2	7S3004	6/2012	Sidewalk improvements along Rtes. 2, 52, WW and connecting to the Katy Trail in the city of Windsor.	\$138	\$102	\$0	

^{*}Includes preliminary engineering, right of way, construction, and construction engineering. 10/17/2012

Route	Job No.	Award Date	Description of Improvement / Location	Estimate *	Project Cost	Cost through
			F 1 1 1 1 1 1 1 1 1 1 1 1 1 1 1 1 1 1 1		at Award *	SFY 2012
7	4P2402	4/2012	Pavement improvements from bridge over Deer Creek to Rte. PP in Tightwad.	\$1,372	\$1,237	\$8
123	8S2341	3/2012	Pavement improvements from Rte. 54 to Rte. 32.	\$1,478	\$1,093	\$26
83	8S2432	3/2012	Pavement improvements from Rte. 54 in Wheatland to Rte. V in Polk County.	\$834	\$714	\$623
D	8S2461	3/2012	Pavement improvements from Rte. 54 to Rte. 64.	\$359	\$269	\$260
171	7B0801N	8/2011	Bridge improvements over MNA Railroad.	\$1,797	\$2,610	\$922
249	7P0859F	10/2011	Pavement improvements on disconnected sections from Rte. 171 to I-44.	\$1,719	\$960	\$1,019
249	7U2221	2/2012	On-call slide repair from Rte. 171 to I-44.	\$576	\$2,854	\$4
43	7P2171B	2/2012	Intersection improvements at Rte. 96.	\$781	\$946	\$12
	123 83 D 171 249	123 8S2341 83 8S2432 D 8S2461 171 7B0801N 249 7P0859F 249 7U2221	123 8S2341 3/2012 83 8S2432 3/2012 D 8S2461 3/2012 171 7B0801N 8/2011 249 7P0859F 10/2011 249 7U2221 2/2012	123	123 852341 3/2012 Pavement improvements from Rte. 54 to Rte. 32. \$1,478 83 852432 3/2012 Pavement improvements from Rte. 54 in Wheatland to Rte. V in Polk County. \$834 D 852461 3/2012 Pavement improvements from Rte. 54 to Rte. 64. \$359 171 7B0801N 8/2011 Bridge improvements over MNA Railroad. \$1,797 249 7P0859F 10/2011 Pavement improvements on disconnected sections from Rte. 171 to I-44. \$1,719	123 8S2341 3/2012 Pavement improvements from Rte. 54 to Rte. 32. \$1,478 \$1,093 83 8S2432 3/2012 Pavement improvements from Rte. 54 in Wheatland to Rte. V in Polk County. \$834 \$714 D 8S2461 3/2012 Pavement improvements from Rte. 54 to Rte. 64. \$359 \$269 171 7B0801N 8/2011 Bridge improvements over MNA Railroad. \$1,797 \$2,610 249 7P0859F 10/2011 Pavement improvements on disconnected sections from Rte. 171 to I-44. \$1,719 \$960

^{*}Includes preliminary engineering, right of way, construction, and construction engineering. 10/17/2012

					•	ars are iii iiiot	
County	Route	Job No.	Award Date	Description of Improvement / Location	Estimate *	Project Cost at Award *	Cost through SFY 2012
Jasper	43	7S0788	12/2011	Construct interchange to replace at-grade intersection at Zora Street in Joplin.	\$8,012	\$11,221	\$3,488
Jasper	44	710875	10/2011	Pavement improvements from 0.9 mile east of Rte. 71/Rte. 249 interchange to 1.5 miles east of Rte. 37.	\$5,814	\$4,763	\$14
Jasper	71	7P0797R	3/2012	Ramp improvements on disconnected sections from I-435 to I-44 as part of the upgrade to I-49.	\$1,151	\$1,198	\$24
Jasper	71	7P0824G	10/2009	Resurface disconnected sections of northbound lanes from 1.8 miles north of Rte. 160 to 0.6 mile south of Rte. K in Jasper County.	\$5,087	\$2,787	\$2,821
Jasper	71	7P0842F	7/2010	Pavement improvements on disconnected sections of northbound lanes from 0.3 mile south of Rte. H and Rte. K to 0.2 mile north of I-44.	\$4,521	\$4,560	\$4,685
Jasper	71	7P0859C	10/2011	Pavement improvements on disconnected sections from 10th Street in Webb City to south of Hammons Boulevard in Joplin.	\$2,295	\$2,044	\$6
Jasper	71	7P2193C	10/2011	ADA improvements on disconnected sections of Business 71 and Rte. FF in the Joplin metro area.	\$128	\$122	\$23
Jasper	96	7S0818D	4/2012	Bridge improvements over Spring River 0.6 mile west of Rte. V.	\$2,725	\$1,773	\$323

^{*}Includes preliminary engineering, right of way, construction, and construction engineering. 10/17/2012

(Dollars are III Thousands)							
County	Route	Job No.	Award Date	Description of Improvement / Location	Estimate *	Project Cost at Award *	Cost through SFY 2012
Jasper	E	7S2209F	10/2011	Pavement improvements on disconnected sections of Rte. E from east of Rte. 571 to Rte. 37 and on Rte. V from Rte. 71 to Rte. 96.	\$389	\$541	\$2
Jasper	FF	7P0859E	10/2011	Pavement improvements on disconnected sections from Rte. 43 to Bus. 71 in Joplin.	\$673	\$577	\$503
Jasper	FF	7S0811	10/2010	Intersection improvements from 0.2 mile west of Rte. 71 to Rte. 71.	\$957	\$819	\$949
Jasper	FF	7S2161	6/2009	Construct turn lanes and improved geometrics at the intersection of Rte. FF and Prigmor Avenue and widen Rte. FF to include a center two-way left-turn lane from US 71 to Prigmor Avenue.	\$2,285	\$2,031	\$2,288
Jasper	FF	7U0605B	6/2009	Construct turn lanes and improved geometrics at the intersection of Rte. FF and Prigmor Avenue and widen Rte. FF to include a center two-way left-turn lane from US 71 to Prigmor Avenue. *Economic Recovery Project*	\$2,235	\$1,532	\$2,056
Jasper	0	7S0818E	4/2012	Bridge improvements over Spring River 1.9 miles north of Rte. 96.	\$1,087	\$827	\$47
Lawrence	174	7S2197	10/2010	Pavement improvements on disconnected sections from Rtes. K and N in Lawrence County to west of County Road 59 in Greene County.	\$2,530	\$1,496	\$1,688
Lawrence	174	7\$2219	10/2010	Shoulder improvements from I-44 to west of County Road 59 in Greene County.	\$616	\$348	\$405

(Dollars are in Thousands)

(Donars are in Thousands)							
County	Route	Job No.	Award Date	Description of Improvement / Location	Estimate *	Project Cost at Award *	Cost through SFY 2012
Lawrence	266	8S2275B	6/2011	Pavement improvements from Rte. 96 to Rte. AB.	\$1,769	\$1,839	\$1,629
McDonald	71	7P0797S	3/2012	Guardrail improvements on disconnected sections from I-435 to 1 mile south of Rte. H in McDonald County as part of the upgrade to I-49.	\$294	\$1,656	\$1,237
McDonald	71	7P0859G	10/2011	Pavement improvements on disconnected sections of southbound lanes from Elk River to Rte. H.	\$69	\$88	\$2
Newton	44	2l2164N	5/2012	Job Order Contracting for pavement repair from the Oklahoma State line to Greene County.	\$214	\$321	\$0
Newton	44	710691	6/2012	Interchange improvements at Bus. 71 (Range Line Road) in Joplin.	\$10,625	\$9,312	\$444
Newton	71	7P0842D	10/2011	Pavement improvements on disconnected sections from Rte. 60 to Rte. 59.	\$703	\$880	\$835
Newton	71	7P0859D	10/2011	Pavement improvements on disconnected sections from south of 44th Street in Joplin to Rte. 71.	\$892	\$1,098	\$12
Newton	71	7\$0710	10/2011	ADA improvements on disconnected sections from south of Rte. FF (32nd Street) to Hammons Boulevard in Joplin.	\$754	\$739	\$633
	1	1					

^{*}Includes preliminary engineering, right of way, construction, and construction engineering. 10/17/2012

Route 86 FF	Job No. 7S2209D 7P2175C	10/2011 10/2011	Pavement improvements on disconnected sections from Rte. 60 to 0.5 mile east of Rte. T. Pavement improvements on disconnected sections from east of Bus. 71 to Rte. 71 in	Estimate * \$1,283	Project Cost at Award * \$1,407	Cost through SFY 2012 \$4
FF			T.		\$1,407	\$4
	7P2175C	10/2011	Pavement improvements on disconnected sections from east of Bus. 71 to Rte. 71 in	*		1
			Joplin.	\$1,337	\$1,106	\$7
NN	7S2209E	10/2011	Pavement improvements on disconnected sections of Rte. NN and Rte. U in Newton County, Rte. H in McDonald County, and Rte. 43 in Newton and McDonald counties.	\$972	\$2,606	\$379
13	8P2410	3/2012	Pavement improvements from Rte. 123 in Polk County to Rte. WW in Greene County.	\$2,228	\$1,441	\$3
13	8P2417	5/2012	Safety improvements at the Rtes. U and Y intersection.	\$584	\$647	\$11
13	8P2435	3/2012	Drainage improvement north of Bolivar, south of County Road 433.	\$71	\$84	\$47
13	8S2284	3/2012	Pavement improvements from east of Rte. 13 to Rte. 123.	\$279	\$78	\$25
32	8P2297	2/2011	Pavement improvements from Rte. D to Rte. 65.	\$1,334	\$1,078	\$1,124
					VETO 1 1 1 1 1 1 1 1 1 1 1 1 1 1 1 1 1 1 1	

^{*}Includes preliminary engineering, right of way, construction, and construction engineering. 10/17/2012

(Dollars are in Thousands)							
County	Route	Job No.	Award Date	Description of Improvement / Location	Estimate *	Project Cost at Award *	Cost through SFY 2012
Polk	U	8L1111B	2/2011	Pavement improvements from Rte. 13 to end of route.	\$269	\$209	\$231
St. Clair	13	7P0842E	10/2011	Pavement improvements on disconnected sections of northbound and southbound lanes from 4.3 miles north of Rte. A/C to 4.4 miles south of Rte. V.	\$801	\$798	\$719
Stone	13	8P2188	4/2011	Capacity and safety improvements from 1 mile south of Rte. 76 near Branson West to Kimberling Blvd. in Kimberling City.	\$18,560	\$19,566	\$16,146
Stone	173	8S2354	4/2012	Pavement improvements from Rte. 413 to Rte. 76.	\$1,081	\$865	\$772
Stone	176	8\$2348	4/2012	Pavement improvements from Rtes. 265/413 to Rte. 13.	\$872	\$514	\$395
Stone	248	8S2347	4/2012	Pavement improvements from Barry County to Rtes. 265/413 in Stone County.	\$898	\$944	\$14
Stone	248	8S2429	4/2012	Pavement improvements from Rte. 413 to Rte. 13 in Reeds Spring.	\$79	\$68	\$61
Stone	265	8S2451	4/2012	Pavement improvements from 0.3 mile south of Crane to Rte. 13 in Branson West.	\$2,498	\$1,071	\$0

(Dollars are III Thousands)							
County	Route	Job No.	Award Date	Description of Improvement / Location	Estimate *	Project Cost at Award *	Cost through SFY 2012
Stone	39	8S2351	3/2012	Pavement improvements from Rte. H to Arkansas State line.	\$571	\$492	\$7
Stone	86	8S2300	4/2011	Pavement improvements from Rte. 13 to Rte. 65.	\$1,200	\$860	\$851
Stone	86	8S2350	3/2012	Pavement improvements from 2.9 miles east of Rte. H in Barry County to Rte. 13 in Stone County.	\$1,558	\$1,214	\$15
Stone	Н	8S2352	3/2012	Pavement improvements from Rte. 39 to end of route.	\$219	\$214	\$6
Stone	Н	8S2353	3/2012	Pavement improvements from Rte. 13 to end of route.	\$254	\$264	\$1
Stone	JJ	8S2302	4/2011	Pavement improvements from Rte. 86 to the end of route.	\$330	\$240	\$236
Stone	M	8L1300F	2/2012	Pavement improvements from Rte. U to Shelvin Rock Road.	\$478	\$331	\$325
Stone	M	8S2433	2/2012	Pavement improvements from Rte. K to Rte. U.	\$338	\$271	\$264

^{*}Includes preliminary engineering, right of way, construction, and construction engineering. 10/17/2012

Route UU	Job No.	Award Date	Description of Improvement / Location	Estimate *	Project Cost	Cost through
LILI					at Award *	SFY 2012
	8S2301	4/2011	Pavement improvements from Rte. 86 to the end of route.	\$118	\$90	\$88
125	8S2462	12/2011	Pavement improvements from Rte. 76 to the Arkansas State line.	\$1,453	\$1,315	\$6
160	8P2276	12/2011	Pavement improvements from Rte. 76 in Forsyth to Rte. 5 west of Gainsville.	\$5,669	\$2,303	\$12
248	8S2370	5/2011	Bridge maintenance on bridge A3064 over Rte. 65.	\$690	\$390	\$362
248	8S2447	4/2012	Pavement improvements from north of Shepherd of the Hills Expressway to Rte. 65 in Branson.	\$745	\$858	\$205
65	8P0798	5/2011	Interchange improvements at Rte. 248 (Shepherd of the Hills Expressway/Branson Landing Boulevard).	\$8,168	\$7,021	\$6,846
65	8P0894C	2/2011	Pavement improvements at the Rte. 65/Rte. 160 interchange and on the ramps at the interchanges with Rtes. 160, F, Bee Creek Road, 248 and 76.	\$1,452	\$1,196	\$1,329
65	8P2365	6/2012	Intersection improvements at St. James Street in Hollister.	\$541	\$536	\$24
	160 248 248 65	160 8P2276 248 8S2370 248 8S2447 65 8P0798 65 8P0894C	160 8P2276 12/2011 248 8S2370 5/2011 248 8S2447 4/2012 65 8P0798 5/2011 65 8P0894C 2/2011	160 8P2276 12/2011 Pavement improvements from Rte. 76 in Forsyth to Rte. 5 west of Gainsville. 248 8S2370 5/2011 Bridge maintenance on bridge A3064 over Rte. 65. 248 8S2447 4/2012 Pavement improvements from north of Shepherd of the Hills Expressway to Rte. 65 in Branson. 65 8P0798 5/2011 Interchange improvements at Rte. 248 (Shepherd of the Hills Expressway/Branson Landing Boulevard). 65 8P0894C 2/2011 Pavement improvements at the Rte. 65/Rte. 160 interchange and on the ramps at the interchanges with Rtes. 160, F, Bee Creek Road, 248 and 76.	160 8P2276 12/2011 Pavement improvements from Rte. 76 in Forsyth to Rte. 5 west of Gainsville. \$5,669 248 8S2370 5/2011 Bridge maintenance on bridge A3064 over Rte. 65. \$690 248 8S2447 4/2012 Pavement improvements from north of Shepherd of the Hills Expressway to Rte. 65 in \$745 65 8P0798 5/2011 Interchange improvements at Rte. 248 (Shepherd of the Hills Expressway/Branson Landing Boulevard). \$8,168 65 8P0894C 2/2011 Pavement improvements at the Rte. 65/Rte. 160 interchange and on the ramps at the interchanges with Rtes. 160, F, Bee Creek Road, 248 and 76.	160 8P2276 12/2011 Pavement improvements from Rte. 76 in Forsyth to Rte. 5 west of Gainsville. \$5,669 \$2,303 248 8S2370 5/2011 Bridge maintenance on bridge A3064 over Rte. 65. \$690 \$390 248 8S2447 4/2012 Pavement improvements from north of Shepherd of the Hills Expressway to Rte. 65 in Branson. \$745 \$858 65 8P0798 5/2011 Interchange improvements at Rte. 248 (Shepherd of the Hills Expressway/Branson Landing Boulevard). \$8,168 \$7,021 65 8P0894C 2/2011 Pavement improvements at the Rte. 65/Rte. 160 interchange and on the ramps at the interchanges with Rtes. 160, F, Bee Creek Road, 248 and 76. \$1,452 \$1,196

^{*}Includes preliminary engineering, right of way, construction, and construction engineering. 10/17/2012

(Donars are in Thousands)							
County	Route	Job No.	Award Date	Description of Improvement / Location	Estimate *	Project Cost at Award *	Cost through SFY 2012
Taney	65	8P2398	5/2012	Bridge improvements over Cahill Road north of Rte. 76 in Branson.	\$560	\$582	\$36
Taney	65	8P2415	6/2012	Intersection improvements at Rochester Road.	\$594	\$903	\$29
Taney	76	8P0764	11/2009	Rehabilitate bridge over the White River and Missouri and North Arkansas Railroad at Lake Taneycomo. Project involves bridge number J0705.	\$5,250	\$5,752	\$5,374
Taney	76	8P0799	11/2009	Construct roundabout and new bridge over Lake Taneycomo.	\$12,847	\$10,342	\$10,487
Taney	76	8P2309	4/2011	Pavement improvement from Rte. 160 in Taney County to Rte. T in Douglas County.	\$1,735	\$1,598	\$1,644
Taney	76	8S2368	3/2012	Turn lane improvements at Rte. T.	\$411	\$445	\$342
Taney	J	8L1111F	4/2011	Pavement improvements from Rte. 76 to end of route.	\$284	\$240	\$261
Various	44	812446	2/2012	Pavement improvements on various interchanges on I-44 and Rte. 60 in Greene, Webster, Laclede and Wright Counties.	\$1,001	\$563	\$9
L]					

^{*}Includes preliminary engineering, right of way, construction, and construction engineering. 10/17/2012

(Dollars are in Thousands)

Route	Job No.	Award Date	Description of Improvement / Location	Estimate *	Project Cost at Award *	Cost through SFY 2012
Various	7P0145	7/2010	Payment beginning in SFY 2011 for 3M tape installation warranty. Rural Southwest District share.	\$118	\$130	\$93
Various	7P2145	0/2007	3M tape installation at various locations throughout the Southwest District.	\$462	\$433	\$1,528
Various	8P0145	7/2010	Payment beginning in SFY 2011 for 3M tape installation warranty. Rural Southwest District share.	\$88	\$97	\$75
Various	8P0145B	7/2010	Payment beginning in SFY 2011 for 3M tape installation warranty. Urban Southwest District share.	\$68	\$75	\$61
Various	8P2145	0/2007	3M tape installation at various locations throughout the urban Southwest District.	\$131	\$118	\$387
Various	8P2145B	0/2007	3M tape installation at various locations throughout the rural Southwest District.	\$225	\$186	\$464
Various	8P2179	3/2012	Installation of guardrail and replacement of nonstandard guardrail in the rural Southwest District.	\$826	\$272	\$266
Various	8P2190	4/2009	SFY 2009 on-call asphalt pavement repair on major routes in the Ozarks Transportation Organization area.	\$219	\$221	\$110
	Various Various Various Various Various Various	Various 7P0145 Various 7P2145 Various 8P0145 Various 8P0145B Various 8P2145 Various 8P21479	Various 7P0145 7/2010 Various 7P2145 0/2007 Various 8P0145 7/2010 Various 8P0145B 7/2010 Various 8P2145 0/2007 Various 8P2145B 0/2007 Various 8P2179 3/2012	Various 7P0145 7/2010 Payment beginning in SFY 2011 for 3M tape installation warranty. Rural Southwest District share. Various 7P2145 0/2007 3M tape installation at various locations throughout the Southwest District. Various 8P0145 7/2010 Payment beginning in SFY 2011 for 3M tape installation warranty. Rural Southwest District share. Various 8P0145B 7/2010 Payment beginning in SFY 2011 for 3M tape installation warranty. Urban Southwest District share. Various 8P2145 0/2007 3M tape installation at various locations throughout the urban Southwest District. Various 8P2145B 0/2007 3M tape installation at various locations throughout the rural Southwest District. Various 8P2179 3/2012 Installation of guardrail and replacement of nonstandard guardrail in the rural Southwest District. Various 8P2190 4/2009 SFY 2009 on-call asphalt pavement repair on major routes in the Ozarks Transportation	Various 7P0145 7/2010 Payment beginning in SFY 2011 for 3M tape installation warranty. Rural Southwest District. \$118 Various 7P2145 0/2007 3M tape installation at various locations throughout the Southwest District. \$462 Various 8P0145 7/2010 Payment beginning in SFY 2011 for 3M tape installation warranty. Rural Southwest District share. \$88 Various 8P0145B 7/2010 Payment beginning in SFY 2011 for 3M tape installation warranty. Urban Southwest District share. \$68 Various 8P2145 0/2007 3M tape installation at various locations throughout the urban Southwest District. \$131 Various 8P2145B 0/2007 3M tape installation at various locations throughout the rural Southwest District. \$225 Various 8P2179 3/2012 Installation of guardrail and replacement of nonstandard guardrail in the rural Southwest District. \$826 Various 8P2190 4/2009 SFY 2009 on-call asphalt pavement repair on major routes in the Ozarks Transportation \$219	Various 7P0145 7/2010 Payment beginning in SFY 2011 for 3M tape installation warranty. Rural Southwest District. \$118 \$130 Various 7P2145 0/2007 3M tape installation at various locations throughout the Southwest District. \$462 \$433 Various 8P0145 7/2010 Payment beginning in SFY 2011 for 3M tape installation warranty. Rural Southwest District share. \$88 \$97 Various 8P0145B 7/2010 Payment beginning in SFY 2011 for 3M tape installation warranty. Urban Southwest District share. \$68 \$75 Various 8P2145 0/2007 3M tape installation at various locations throughout the urban Southwest District. \$131 \$118 Various 8P2145B 0/2007 3M tape installation at various locations throughout the rural Southwest District. \$25 \$186 Various 8P2179 3/2012 Installation of guardrail and replacement of nonstandard guardrail in the rural Southwest District. \$826 \$272 Various 8P2190 4/2009 SFY 2009 on-call asphalt payement repair on major routes in the Ozarks Transportation \$219 \$221

^{*}Includes preliminary engineering, right of way, construction, and construction engineering. 10/17/2012

				,	(201	ars are ili Tilot	asarras _j
County	Route	Job No.	Award Date	Description of Improvement / Location	Estimate *	Project Cost at Award *	Cost through SFY 2012
Various	Various	8P2238	5/2012	Job Order Contracting for guardrail and guard cable repair throughout rural Southwest District.	\$272	\$275	\$1
Various	Various	8P2241	5/2012	Job Order Contracting for guardrail repair in urban Southwest District.	\$191	\$189	\$1
Various	Various	8P2384	3/2012	Removal of obstructions at various locations in the rural Southwest District.	\$539	\$306	\$90
Vernon	54	7P0842B	10/2010	Pavement improvements on disconnected sections from the Kansas State line to 3.2 miles east of Rte. 43.	\$1,423	\$2,318	\$2,495
Vernon	54	7P2155G	10/2011	Pavement improvements on disconnected sections of Rte. 54 and Bus. 71 through Nevada.	\$2,427	\$1,363	\$8
Vernon	54	7P2222	11/2011	ADA improvements on disconnected sections of Rte. 54 and Bus. 71 through Nevada.	\$344	\$301	\$3
Vernon	71	7B0801I	4/2011	Bridge improvements over MNA Railroad.	\$6,869	\$5,458	\$3,314
Vernon	71	7P0797E	11/2010	Replace at-grade intersection with interchange at Rte. DD as part of the upgrade to I-49.	\$5,795	\$4,573	\$4,298

^{*}Includes preliminary engineering, right of way, construction, and construction engineering. 10/17/2012

(Dollars are in Thousands)

				T	(2011)	ars are ili Tilot	isanas _j
County	Route	Job No.	Award Date	Description of Improvement / Location	Estimate *	Project Cost at Award *	Cost through SFY 2012
Vernon	71	7P0797F	11/2010	Replace at-grade intersection with interchange at Rte. E as part of the upgrade to I-49.	\$6,187	\$4,387	\$4,251
Vernon	71	7P0797G	11/2010	Replace at-grade intersection with interchange at Rte. M as part of the upgrade to I-49.	\$5,071	\$3,722	\$3,616
Vernon	71	7P0797H	11/2010	Replace at-grade intersection with interchange at Rte. D as part of the upgrade to I-49.	\$4,894	\$3,650	\$3,501
Vernon	71	7P0797I	10/2011	Replace at-grade intersection with interchange at relocated Rte. TT as part of the upgrade to I-49.	\$8,749	\$7,510	\$3,951
Vernon	71	7P0797L	11/2010	Replace at-grade intersection with overpass at County Road 290 1.3 miles north of Rte. M as part of the upgrade to I-49.	\$2,295	\$1,915	\$1,832
Vernon	71	7P0799	2/2012	Bridge improvements over Douglas Branch 2.6 miles north of Rte. M.	\$2,209	\$1,574	\$1,261
Vernon	71	7P0824E	10/2009	Resurface disconnected sections of southbound lanes from 4.2 miles north of Rte. V in Barton County to 2.8 miles north of Rte. 126.	\$5,637	\$3,186	\$3,222
Vernon	В	7\$0546	4/2012	Bridge improvements over Horse Creek 3.7 miles east of Rte. NN.	\$1,075	\$1,156	\$229

^{*}Includes preliminary engineering, right of way, construction, and construction engineering. 10/17/2012

(Dollars are in Thousands)

	1	1		,	Done	jusarius)	
County	Route	Job No.	Award Date	Description of Improvement / Location	Estimate *	Project Cost at Award *	Cost through SFY 2012
Vernon	Н	7B0803B	2/2011	Bridge maintenance on Rte H over Marmaton River, on Rte DD over Clear Cr., over Rte F over Little Drywood Cr. in Vernon Co, Rte U over Big Sac River in Dade Co, Rte BB over Deer Cr. in Jasper Co.	\$343	\$399	\$333
Vernon	К	7S0818F	4/2012	Bridge improvements over West Fork of Clear Creek 0.6 mile south of Rte. 54.	\$855	\$787	\$97
Webster	38	8S2274	2/2011	Pavement improvements from Rte. E to I-44.	\$567	\$390	\$462
Webster	44	2l2161T	4/2009	On-call preventive maintenance and pavement repair in Webster and Laclede counties.	\$270	\$273	\$158
Webster	44	2l2163P	5/2011	On-call preventive maintenance and pavement repair in Webster and Laclede Counties.	\$214	\$220	\$118
Webster	44	2l2164P	5/2012	Job Order Contracting for pavement repair in Webster and Laclede Counties.	\$214	\$264	\$0
Webster	44	812440	6/2012	Shoulder improvements on the westbound lanes west of the Niangua River.	\$321	\$150	\$21
Webster	44	8S2295	4/2011	Pavement improvements from Greene County to the end of the state route near Cologna Road.	\$598	\$627	\$590

^{*}Includes preliminary engineering, right of way, construction, and construction engineering. 10/17/2012

(Dollars are in Thousands)

					(Done	usanus)	
County	Route	Job No.	Award Date	Description of Improvement / Location	Estimate *	Project Cost at Award *	Cost through SFY 2012
Webster	A	8L1111H	4/2011	Pavement improvements from Rte. FF to Rte. 60.	\$365	\$230	\$247
Webster	W	8S2308	4/2011	Pavement improvements from Rte. Y North Jct. to Rte. 38.	\$367	\$302	\$298
Bollinger	91	0S2261	12/2011	Pavement improvements from Rte. 51 to Rte. 25.	\$348	\$316	\$319
Bollinger	С	0S2254	4/2012	Pavement improvements from Rte. 51 to Rte. 91.	\$529	\$483	\$0
Bollinger	С	0S2291	4/2012	Install shoulders and rumble stripes from Rte. 25 to Rte. 51.	\$870	\$459	\$3
Butler	142	0S2246	2/2011	Pavement improvements from Rte. HH to Rte. 158.	\$379	\$248	\$292
Butler	53	0P0826	1/2010	Resurface existing pavement and stabilize shoulders from Poplar Bluff to Qulin and Campbell to Holcomb.	\$4,475	\$4,740	\$4,686
Butler	67	0P0877	12/2010	Pavement improvements from Madison County line to 4.1 miles south of Butler County line.	\$4,751	\$3,955	\$4,154
	1						

^{*}Includes preliminary engineering, right of way, construction, and construction engineering. 10/17/2012

					(2011)	jusarius)	
County	Route	Job No.	Award Date	Description of Improvement / Location	Estimate *	Project Cost at Award *	Cost through SFY 2012
Butler	67	0P0959	6/2012	Capacity improvements 1.5 miles south of Rte. M to 1 mile south of Rte. 160.	\$27,518	\$23,931	\$5,210
Butler	67	0P2238	6/2012	Bridge improvements over Epps Ditch.	\$1,268	\$1,254	\$90
Butler	67	0P2273	4/2012	Construction of interchange at Rte. 67 and Oak Grove Road in Poplar Bluff.	\$7,506	\$6,400	\$1,827
Butler	PP	0S2215	12/2011	Bridge improvements over Cane Creek.	\$1,667	\$1,015	\$270
Butler	W	0S2245	2/2011	Pavement improvements from Rte. O to Bus. 60.	\$214	\$411	\$372
Cape Girardeau	25	0S2222	4/2011	Pavement improvements from Rte. 77 to Rte. NN.	\$2,646	\$1,450	\$1,406
Cape Girardeau	55	010010B	9/2011	Bridge improvements on the southbound bridge over the Headwater Diversion Channel.	\$1,571	\$1,685	\$16
Cape Girardeau	55	012300	12/2011	Install median guard cable from Rte. E in Cape Girardeau County to Rte. 67 in Jefferson County.	\$8,726	\$6,926	\$1,932

^{*}Includes preliminary engineering, right of way, construction, and construction engineering. 10/17/2012

Route	Job No.	Award Date	Description of Improvement / Location	Estimate *	Project Cost at Award *	Cost through SFY 2012
Fifth St.	0W0001	1/2010	Construction of high water rail line that will allow port rail to operate during high water events. Actual project costs are charged to ARRA-ES10(001). *Economic Recovery Project*	\$1,100	\$883	\$0
00	0S2256	4/2012	Pavement improvements from Rte. 34 to Rte. Z.	\$1,109	\$1,482	\$45
Z	0S2255	4/2012	Pavement improvements from Rte. F to Rte. 25.	\$724	\$537	\$13
M	9L1111B	2/2011	Pavement improvements on Rtes. M, N and V in Carter County, Rte. Y in Reynolds County, and Rte. U in Ripley County. (Entire routes)	\$1,277	\$1,166	\$1,225
14	8S2399	6/2012	Bridge improvements over White River and Spring Creek east of Rte. 181.	\$478	\$419	\$15
14	9L1205M	4/2012	Pavement improvements from Rte. 181 to Rte. 63.	\$448	\$345	\$0
5	8P2392	4/2012	Signal improvements at Rte. 14 in Ava.	\$327	\$252	\$50
5	8S2273	2/2011	Pavement improvements from 16th Street to Rte. A in Ava.	\$1,089	\$923	\$914
	Fifth St. OO Z M 14	Fifth St. 0W0001 OO 0S2256 Z 0S2255 M 9L1111B 14 8S2399 14 9L1205M 5 8P2392	Fifth St. 0W0001 1/2010 OO 0S2256 4/2012 Z 0S2255 4/2012 M 9L1111B 2/2011 14 8S2399 6/2012 14 9L1205M 4/2012 5 8P2392 4/2012	Fifth St. 0W0001 1/2010 Construction of high water rail line that will allow port rail to operate during high water events. Actual project costs are charged to ARRA-ES10(001). "Economic Recovery Project" OO 0S2256 4/2012 Pavement improvements from Rte. 34 to Rte. Z. Z 0S2255 4/2012 Pavement improvements from Rte. F to Rte. 25. M 9L1111B 2/2011 Pavement improvements on Rtes. M, N and V in Carter County, Rte. Y in Reynolds County, and Rte. U in Ripley County. (Entire routes) 14 8S2399 6/2012 Bridge improvements over White River and Spring Creek east of Rte. 181. 14 9L1205M 4/2012 Pavement improvements from Rte. 181 to Rte. 63.	Fifth St. 0W0001 1/2010 Construction of high water rail line that will allow port rail to operate during high water events. Actual project costs are charged to ARRA-ES10(001). "Economic Recovery Project" \$1,100 OO 0S2256 4/2012 Pavement improvements from Rte. 34 to Rte. Z. \$1,109 Z 0S2255 4/2012 Pavement improvements from Rte. F to Rte. 25. \$724 M 9L1111B 2/2011 Pavement improvements on Rtes. M, N and V in Carter County, Rte. Y in Reynolds County, and Rte. U in Ripley County. (Entire routes) \$1,277 14 8S2399 6/2012 Bridge improvements over White River and Spring Creek east of Rte. 181. \$478 14 9L1205M 4/2012 Pavement improvements from Rte. 181 to Rte. 63. \$448	Fifth St. 0W0001 1/2010 Construction of high water rail line that will allow port rail to operate during high water events. Actual project costs are charged to ARRA-ES10(001). *Economic Recovery Project* \$1,100 \$883

^{*}Includes preliminary engineering, right of way, construction, and construction engineering. 10/17/2012

		1	_		(20//0	usanus)		
County	Route	Job No.	Award Date	Description of Improvement / Location	Estimate *	Project Cost at Award *	Cost through SFY 2012	
Douglas	Y	8L1111D	2/2011	Pavement improvements from Rte. 5 to end of route.	\$252	\$194	\$225	
Howell	160	9S2204	3/2012	Pavement improvements from Rte. JJ to County Road 6070.	\$1,069	\$986	\$31	
Howell	63	9P2177	11/2011	Capacity improvements to complete four-lane undivided roadway from Rte. 160 to Bus. 63 South.	\$6,154	\$7,867	\$2,962	
Howell	63	9\$2234	3/2012	ADA sidewalk improvements on Bus. Rte. 60/63 in Willow Springs.	\$142	\$131	\$127	
Howell	E	9S2216K	3/2012	Pavement improvements from Rte. E to Howell County line and Rte. AB near West Plains (entire routes).	\$811	\$994	\$0	
Howell	JJ	9L1205L	4/2012	Pavement improvements from Rte. 160 to Rte. 142.	\$256	\$204	\$0	
Howell	Y	9S2216L	12/2011	Pavement improvements from the Texas County line to Rte. 60 East.	\$230	\$257	\$0	
HowellI	160	9P2235	3/2012	ADA sidewalk improvements on Rte. 160 in West Plains.	\$50	\$50	\$76	

^{*}Includes preliminary engineering, right of way, construction, and construction engineering. 10/17/2012

						ars are ili Tilot	
County	Route	Job No.	Award Date	Description of Improvement / Location	Estimate *	Project Cost at Award *	Cost through SFY 2012
Iron	49	9L1205J	4/2012	Pavement improvements from Rte. K to the Wayne County line.	\$206	\$186	\$0
Iron	N	9\$0593	3/2012	Pavement and safety improvements from Rte. 21 North to Rte. 21 South.	\$2,694	\$3,397	\$485
Madison	67	0P0828	12/2010	Pavement improvements on existing lanes from 1.4 miles south of Rte. C to Wayne County line.	\$2,483	\$2,117	\$1,952
Madison	67	0P0928	10/2007	Construct additional lanes (northbound) and bridges to provide divided pavement from Wayne County line to end of four-lane south of Fredericktown.	\$54,577	\$51,599	\$53,314
Madison	67	0P0929	6/2008	Construct additional lanes and bridges to provide divided highway from 0.8 mile south of Rte. 34 to the Madison Co. line.	\$36,139	\$29,087	\$29,671
Madison	67	0P0986	12/2009	Pavement treatments from Rte. 72 to St. Francois County line.	\$2,377	\$1,739	\$1,822
Madison	72	0P0010C	2/2010	Resurface through the City of Fredricktown. *Economic Recovery Project*	\$405	\$529	\$511
Madison	72	9L1205I	3/2012	Pavement improvements from the Iron County line to Rte. 67.	\$275	\$220	\$0

^{*}Includes preliminary engineering, right of way, construction, and construction engineering. 10/17/2012

(Dollars are in Thousands)

					(,
County	Route	Job No.	Award Date	Description of Improvement / Location	Estimate *	Project Cost at Award *	Cost through SFY 2012
Madison	J	9L1205H	3/2012	Pavement improvements from Rte. 72 to Rte. 51.	\$396	\$307	\$0
Mississippi	102	9\$3002	6/2012	Pavement improvements from County Road 528 to Rte. A.	\$607	\$639	\$0
Mississippi	105	0P2268	12/2010	Pavement improvements from Rte. 62 to I-57 in Charleston.	\$1,166	\$803	\$686
Mississippi	62	0S2189	12/2010	Pavement improvements from Marshall Street to I-57 in Charleston.	\$1,780	\$885	\$829
Mississippi	77	9\$3001	6/2012	Pavement improvements from US 60/62 to Dorena Ferry.	\$644	\$708	\$0
Mississippi	80	9\$3000	6/2012	Pavement improvements from 2 miles east of Rte. AA to 5.6 miles east of MO 77.	\$286	\$295	\$0
Mississippi	В	0S2258	12/2011	Pavement improvements from Rte. 62 to Rte. 80.	\$490	\$521	\$6
New Madrid	55	012147	7/2009	Construction of new Welcome Center on I-55 at Marston. *Economic Recovery Project*	\$7,671	\$6,211	\$6,719

^{*}Includes preliminary engineering, right of way, construction, and construction engineering. 10/17/2012

						_	jusarius)
County	Route	Job No.	Award Date	Description of Improvement / Location	Estimate *	Project Cost at Award *	Cost through SFY 2012
New Madrid	60	0B0801K	2/2012	Bridge improvements westbound over the BNSF railroad.	\$870	\$934	\$683
New Madrid	80	9L1205E	3/2012	Pavement improvements from Rte. 61 to Rte. B.	\$178	\$151	\$0
New Madrid	ТТ	0S2217	12/2011	Bridge improvements over Portage Bay.	\$592	\$378	\$382
New Madrid	ZZ	0S2220	2/2012	Bridge improvements over Drainage Ditch 53.	\$417	\$254	\$194
Oregon	142	9S2241	3/2012	Pavement and safety improvements from Rte. 63 to Rte. EE.	\$1,190	\$1,217	\$83
Oregon	W	9S2216M	3/2012	Pavement improvements from Rte. 19 South to end of route.	\$276	\$321	\$1
Ozark	160	8P2303	4/2011	Pavement improvements from Rte. 181 to Rte. V.	\$1,292	\$1,312	\$1,289
Ozark	J	8S2304	4/2011	Pavement improvements from Rte. 160 to the Arkansas State line.	\$480	\$378	\$356

^{*}Includes preliminary engineering, right of way, construction, and construction engineering. 10/17/2012

						iiousarius)		
County	Route	Job No.	Award Date	Description of Improvement / Location	Estimate *	Project Cost at Award *	Cost through SFY 2012	
Ozark	W	8S2305	4/2011	Pavement improvements from Rte. 5 to the Arkansas State line.	\$510	\$380	\$374	
Pemiscot	55	010972	7/2009	Grading, drainage, paving and structure(s) for rest area/welcome center adjacent to northbound lane, north of the Arkansas State line at Hayti.	\$8,240	\$7,620	\$8,156	
Pemiscot	55	012171	5/2009	Pavement rehabilitation of north bound lane of Rte. I-55 in Pemiscot County. Arkansas state line to 2.0 miles south of Rte. I-155. *Economic Recovery Project*	\$16,270	\$17,706	\$17,268	
Pemiscot	55	012173	2/2009	Pavement rehabilitation of north and south bound lanes from Rte. 84 to Scott County. *Economic Recovery Project*	\$18,550	\$20,276	\$20,208	
Pemiscot	D	0\$0742	10/2009	Grading and paving from Rte. I-155 to Rte. 84.	\$2,242	\$2,208	\$2,140	
Pemiscot	J	9L1205D	2/2012	Pavement improvements from Rte. 412 to I-44.	\$144	\$122	\$0	
Perry	51	0B0803B	2/2011	Bridge improvements over Bois Brule Creek.	\$93	\$64	\$66	
Perry	55	012176	6/2011	Pavement improvements from Perryville to Benton.	\$18,146	\$17,372	\$8,035	
	1		1	1	1	1	1	

^{*}Includes preliminary engineering, right of way, construction, and construction engineering. 10/17/2012



					•	ars are iii Tiiot	
County	Route	Job No.	Award Date	Description of Improvement / Location	Estimate *	Project Cost at Award *	Cost through SFY 2012
Perry	55	012200	1/2010	Pavement improvements from Rte. 61 interchange in Cape Girardeau County to Rte. B interchange in Perry County.	\$16,899	\$15,076	\$15,856
Perry	Т	0S2230	2/2012	Bridge improvements over Saline Creek.	\$1,122	\$1,194	\$310
Reynolds	21	9P2147	3/2011	Pavement improvements and safety improvements from Rte. 21 north to Rte. 60.	\$2,333	\$1,872	\$1,906
Reynolds	D	9L1205K	4/2012	Pavement improvements from Rte. 21 to Bus. Rte. 60.	\$263	\$234	\$0
Reynolds	MM	9\$22161	3/2012	Pavement improvements from County Road 218 to Rte. N.	\$109	\$130	\$0
Scott	55	010943	6/2010	Construct outer road connection from Rte. K in Scott City north to existing outer road south of Rte. AB.	\$5,844	\$6,299	\$6,274
Scott	55	2I2163U	5/2011	On-call preventive maintenance and pavement repair (concrete only) from Rte. 60 in Scott County to the Arkansas State line and all of I-155.	\$134	\$138	\$0
Scott	55	2I2163V	5/2011	On-call preventive maintenance and pavement repair (asphalt only) from Rte. 60 in Scott County to the Arkansas State line and all of I-155.	\$134	\$138	\$273

^{*}Includes preliminary engineering, right of way, construction, and construction engineering. 10/17/2012

(Dollars are in Thousands)

					(Done	usanus)	
County	Route	Job No.	Award Date	Description of Improvement / Location	Estimate *	Project Cost at Award *	Cost through SFY 2012
Scott	91	0P2239	4/2012	Bridge improvements over Drainage Ditch 2.	\$543	\$635	\$225
Scott	A	0S2257	12/2011	Pavement improvements from Rte. 77 to Rte. 61.	\$501	\$534	\$561
Scott	ВВ	0S2252	12/2011	Pavement improvements from Rte. ZZ to Rte. 114.	\$231	\$212	\$5
Scott	M	9L1205F	3/2012	Pavement improvements from Rte. A to Rte. 61.	\$164	\$180	\$0
Scott	U	0S2253	12/2011	Pavement improvements from Rte. 61 to Rte. H.	\$322	\$267	\$266
Scott	Z	0S2259	12/2011	Pavement improvements from Rte. 61 to Rte. 114.	\$742	\$694	\$21
Scott	ZZ	0S2251	12/2011	Pavement improvements from Rte. Z to Rte. 61.	\$254	\$244	\$10
Shannon	60	9P0596	2/2010	Partial resurfacing and construct paved shoulders from Rte. M in Shannon County to Rte. C in Carter County.	\$6,151	\$5,192	\$5,368
1	_i	1	1	I	I .	L	1

(Dollars are in Thousands)

22	Job No. 0S0010C 0S2282	2/2010 4/2012	Description of Improvement / Location Rehabilitate the existing pavement on Rte. 32 (Karsh Blvd.) from Rte. OO to Rte. 67 in the City of Farmington.	Estimate * \$1,457	Project Cost at Award * \$1,157	Cost through SFY 2012 \$1,083
				\$1,457	\$1,157	\$1,083
.7	0S2282	4/2012				ì
		,,	Adding paved shoulders and rumble stripes from Rte. 21 to Rte. 67.	\$1,444	\$1,026	\$0
57	0P2159	8/2011	Interchange improvements at the intersection of Rtes. 67, 221, and W in Farmington.	\$5,004	\$4,278	\$2,436
57	0P2209	3/2012	Interchange ramp improvements at Rte. 47 and Bonne Terre interchange.	\$974	\$991	\$344
57	0P2270	3/2012	Median crossover improvements from Declue Lane to Rte. JJ.	\$967	\$903	\$335
57	0S2185	4/2010	Construct east outer road from Northwood Drive in Bonne Terre to Hedgeapple Road.	\$1,617	\$1,163	\$1,112
Г	9L1205G	3/2012	Pavement improvements from Rte. OO to the Perry County line.	\$255	\$208	\$0
55	012175	12/2011	Pavement improvements on north and south bound lanes from the Jefferson County line to Rte. O.	\$8,185	\$8,065	\$1,849
				0/2012 Pavement improvements on north and south bound lanes from the Jefferson County	0/2175 12/2011 Pavement improvements on north and south bound lanes from the Jefferson County \$8.185	0/2175 12/2011 Pavement improvements on north and south bound lanes from the Jefferson County \$8.185 \$8.065

MoDOT Page 100 of 105

						n Inousanas)	
Route	Job No.	Award Date	Description of Improvement / Location	Estimate *	Project Cost at Award *	Cost through SFY 2012	
te. Genevieve 55 0I2178 12/2011			Pavement improvements from Rte. O to Rte. M.	\$9,032	\$8,882	\$2,379	
55	2l2162S	4/2010	On-call preventive maintenance and pavement repair (concrete only) from Rte. 32 in Ste. Genevieve County to Rte. 60 in Scott County, also all of I-57 in Mississippi County.	\$316	\$324	\$831	
55	2l2163S	5/2011	Job Order Contracting for preventive maintenance and pavement repair (concrete only) from Rte. 32 in Ste. Genevieve County to Rte. 60 in Scott County, also all of I-57 in Mississippi County.	\$134	\$138	\$449	
55	2l2163T	5/2011	On-call preventive maintenance and pavement repair (asphalt only) from Rte. 32 in Ste. Genevieve County to Rte. 60 in Scott County, also all of I-57 in Mississippi County.	\$134	\$138	\$0	
В	0S2198	1/2010	Bridge replacement, asphalt overlay, widening, and shoulders from Rte. 32 to Coffman. *Economic Recovery Project*	\$4,285	\$5,431	\$5,437	
Marina Rd.	0W0003	2/2010	Dock and dolphin construction, site development. Actual project costs are charged to ARRA-ES10(003). *Economic Recovery Project*	\$1,433	\$1,367	\$0	
0	0S2281	4/2012	Adding paved shoulders and rumble stripes from Rte. 61 to Rte. 32.	\$589	\$733	\$0	
25	0P0941	4/2011	Pavement improvements from the north urban limits of Bernie to Rte. 53 in Holcomb.	\$3,533	\$2,438	\$2,484	
	55 55 B Marina Rd.	55 012178 55 212162S 55 212163S 55 212163T B 0S2198 Marina Rd. 0W0003 O 0S2281	55 0I2178 12/2011 55 2I2162S 4/2010 55 2I2163S 5/2011 55 2I2163T 5/2011 B 0S2198 1/2010 Marina Rd. 0W0003 2/2010 O 0S2281 4/2012	55 0l2178 12/2011 Pavement improvements from Rte. O to Rte. M. 56 2l2162S 4/2010 On-call preventive maintenance and pavement repair (concrete only) from Rte. 32 in Ste. Genevieve County to Rte. 60 in Scott County, also all of I-57 in Mississippi County. 57 2l2163S 5/2011 Job Order Contracting for preventive maintenance and pavement repair (concrete only) from Rte. 32 in Ste. Genevieve County to Rte. 60 in Scott County, also all of I-57 in Mississippi County. 58 2l2163T 5/2011 On-call preventive maintenance and pavement repair (asphalt only) from Rte. 32 in Ste. Genevieve County to Rte. 60 in Scott County, also all of I-57 in Mississippi County. 59 Bridge replacement, asphalt overlay, widening, and shoulders from Rte. 32 to Coffman. 50 **Economic Recovery Project** The Adding paved shoulders and rumble stripes from Rte. 61 to Rte. 32.	55 012178 12/2011 Pavement improvements from Rte. O to Rte. M. \$9,032 55 212162S 4/2010 On-call preventive maintenance and pavement repair (concrete only) from Rte. 32 in Ste. Genevieve County to Rte. 60 in Scott County, also all of I-57 in Mississippi County. 55 212163S 5/2011 Job Order Contracting for preventive maintenance and pavement repair (concrete only) from Rte. 32 in Ste. Genevieve County to Rte. 60 in Scott County, also all of I-57 in Mississippi County. 55 212163T 5/2011 On-call preventive maintenance and pavement repair (asphalt only) from Rte. 32 in Ste. Genevieve County to Rte. 60 in Scott County, also all of I-57 in Mississippi County. B 0S2198 1/2010 Bridge replacement, asphalt overlay, widening, and shoulders from Rte. 32 to Coffman. *Economic Recovery Project* Marina Rd. 0W0003 2/2010 Dock and dolphin construction, site development. Actual project costs are charged to ARRA-ES10(003). *Economic Recovery Project* S 589	at Award* 55 012178 12/2011 Pavement improvements from Rte. O to Rte. M. \$9,032 \$8,882 55 212162S 4/2010 On-call preventive maintenance and pavement repair (concrete only) from Rte. 32 in Ste. Genevieve County to Rte. 60 in Scott County, also all of I-57 in Mississippi County. 55 212163S 5/2011 Job Order Contracting for preventive maintenance and pavement repair (concrete only) from Rte. 32 in Ste. Genevieve County to Rte. 60 in Scott County, also all of I-57 in Mississippi County. 55 212163T 5/2011 On-call preventive maintenance and pavement repair (asphalt only) from Rte. 32 in Ste. Genevieve County to Rte. 60 in Scott County, also all of I-57 in Mississippi County. 55 212163T 5/2011 On-call preventive maintenance and pavement repair (asphalt only) from Rte. 32 in Ste. Genevieve County to Rte. 60 in Scott County, also all of I-57 in Mississippi County. 56 212163T 5/2011 Bridge replacement, asphalt overlay, widening, and shoulders from Rte. 32 to Coffman. \$4,285 \$1.34 57 2010 Dock and dolphin construction, site development. Actual project costs are charged to ARRA-ES10(003). "Economic Recovery Project" \$1.433 \$1.433 \$1.437 57 2010 OS2281 4/2012 Adding paved shoulders and rumble stripes from Rte. 61 to Rte. 32. \$589 \$733	

^{*}Includes preliminary engineering, right of way, construction, and construction engineering. 10/17/2012

			(Bolidis are ill Thousands)				,
County	Route	Job No.	Award Date	Description of Improvement / Location	Estimate *	Project Cost at Award *	Cost through SFY 2012
Stoddard	60	0B0801L	2/2012	Bridge improvements westbound over Union Pacific railroad.	\$818	\$923	\$781
Texas	17	9L1205B	2/2012	Pavement improvements from Rte. U in Laclede County to Rte. 38.	\$601	\$498	\$0
Texas	181	9S2216C	12/2011	Pavement improvements from Rte. AD in Texas County to Rte. 76 in Douglas County.	\$494	\$591	\$0
Texas	60	9P2205B	12/2011	Pavement improvements on the westbound lanes from the Texas County line to just west of Beeler Creek.	\$1,243	\$1,103	\$0
Texas	60	9S0010C	1/2010	Resurfacing from Route 181 to Route 60 in Cabool.	\$162	\$162	\$150
Texas	В	9S2216J	12/2011	Pavement improvements on Rte. B from Rte. 63 in Houston to Rte. 137 in Raymondville and all of Rte. F in Houston.	\$294	\$361	\$365
Various	55	012224	12/2011	Striping in the Southeast District.	\$393	\$438	\$327
Various	Various	0P0145	7/2010	Payment for 3M tape installation warranty. Southeast District share.	\$240	\$264	\$216

^{*}Includes preliminary engineering, right of way, construction, and construction engineering. 10/17/2012

					(,
County	Route	Job No.	Award Date	Description of Improvement / Location	Estimate *	Project Cost at Award *	Cost through SFY 2012
Various	Various	0P2145	0/2007	3M tape installation at various locations throughout the Southeast District.	\$712	\$691	\$1,090
Various	Various	8P2191	4/2009	SFY 2009 on-call asphalt pavement repair on major routes throughout the Southeast District.	\$83	\$83	\$35
Various	Various	9P2145	0/2007	3M tape installation at various locations throughout the Southeast District.	\$220	\$172	\$1,137
Various	Various	9P2160	9/2010	On-call guard cable and guardrail repair in the Southeast District 9.	\$584	\$557	\$4
Various	Various	9P2236	6/2012	Job Order Contracting for guard cable and guardrail repair in the Southeast District.	\$555	\$578	\$0
Wayne	34	0P0876	7/2009	Widen, build shoulders, and straighten two locations between Rte. 67 and Piedmont.	\$18,254	\$14,219	\$14,071
Wayne	67	0P0877C	10/2010	Rumble stripe new pavement from Madison County line to Butler County line.	\$602	\$572	\$439
Wayne	67	0P0931	3/2008	Construct additional lanes (involves grading, paving, and bridges) to provide divided pavement 0.1 mile north of Frazier Creek to 1.6 miles south of Rte. F.	\$45,972	\$43,118	\$42,844

^{*}Includes preliminary engineering, right of way, construction, and construction engineering. 10/17/2012

(Dollars are in Thousands)

	(Dollars are III Tribusarius						asarras _j
County	Route	Job No.	Award Date	Description of Improvement / Location	Estimate *	Project Cost at Award *	Cost through SFY 2012
Wayne	67	0P0931F	6/2011	Demolition of existing bridge over Wappapello Lake 1 mile south of Rte. D at Old Greenville. Project involves bridge J0021.	\$435	\$525	\$479
Wayne	67	0P0931H	4/2010	Grading, paving and construct bridge south of Silva from County Rd. 219 to County Rd. 220.	\$654	\$765	\$882
Wayne	67	0P0988	6/2008	Grading and bridge construction for new interchange of Routes 67 and 34 in Wayne County near Silva. Part of a \$15 million SAFETEA-LU earmark applied to fully fund this project.	\$9,861	\$10,499	\$10,835
Wayne	67	9P3000	12/2011	Repair slides in various locations from Frazier Creek in Wayne County to Rte. O in Butler County.	\$2,241	\$1,591	\$1,904
Wayne	Т	9\$3003	6/2012	Reconstruct roadway from 0.5 mile south of Lake Wappapello Dam.	\$2,005	\$1,665	\$11
Wright	38	8S2010B	1/2010	Thin lift overlay from Hartville to Rte. 95.	\$699	\$625	\$676
Wright	95	8P2306	6/2011	Pavement improvements from Rte. 38 to 0.1 mile north of Rte. N.	\$727	\$1,219	\$1,123
Wright	F	9L1205C	2/2012	Pavement improvements from Rte. V to Rte. EE.	\$217	\$154	\$0

^{*}Includes preliminary engineering, right of way, construction, and construction engineering. 10/17/2012

MoDOT

(Dollars are in Thousands)

County	Route	Job No.	Award Date	Description of Improvement / Location	Estimate *	Project Cost at Award *	Cost through SFY 2012
Wright	Н	8S2262	4/2012	Bridge improvements over the Gasconade River.	\$1,818	\$1,872	\$535

Total Count of Projects: 833 \$4,546,237 \$4,285,637 \$3,502,917

The completion date of a project is determined by the date the final transaction has been made on a project. This date is determined by the Controller's office and is captured in the construction database, Site Manager.

The completion date of a project is determined by , the field "LASTMODDATE' from site manager, which is determined by FMS. A project is not considered to be completed until the final approval.

Estimate: Estimate is the sum of preliminary engineering, construction engineering, construction contingencies, right of way incidentals, right of way acquired, utilities, and construction estimate.

Award Cost: Award cost is the sum of the award cost plus 10% (for the construction engineering and construction contingencies) and the actual costs of both right of way and preliminary engineering.

*The Missouri Department of Transportation has implemented Statement No. 34 of the Governmental Accounting Standards Board as required by accounting principles generally accepted in the United States of America. Accordingly, the Department has developed a capitalization policy defining costs to be capitalized.

*Depreciable assets (roads and bridges) are valued separate from other assets (right of way land).

*The STIP report covers the right of way and construction program. Some STIP projects are for the purpose of maintaining pavement condition to reach the original useful life of the asset (ex. bridge painting). The STIP also includes projects not capitalized that provide safety improvements and other off-system enhancements (local system improvements).

MoDOT

AVIATION							
County	Airport	Project No.	Award Year	Description	STIP Estimate	Award Cost	Cost thru SFY12
Gentry	Albany	AIR 096-04A	2009	Master Plan/Airport Layout Plan	108,000	40,500	0
Gentry	Albany	AIR 106-04A	2010	Pavement maintenance	108,000	102,420	92,142
Douglas	Ava	AIR 106-102A	2010	Land acquisition	90,000	96,255	26,344
Stone	Branson West	AIR 035-99A1 AIRS 0354-99A1	2005	Land acquisition, site preparation, grading for new airport, grading contract dispute	6,602,933	6,653,924	7,725,715
		AIR 065-99A					
		AIR 066-99A					
		08-099A-7					
	AIR 106-99A1						
Linn	Brookfield	AIR 076-30C1	2007	Relocate communication tower	540,000	513,810	410,718
Camden	Camdenton	AIR 106-45B	2010	Design and install Automated Weather Observation System; land acquisition	315,000	315,000	275,564
Camden	Camdenton	AIR 106-45B1	2010	Master Plan/Airport Layout Plan	135,000	182,970	140,374
Statewide	Commercial Service		2009	Air service promotion	2,000,000	2,000,000	1,607,935
Statewide	Commercial Service		2010	Air service promotion	2,000,000	2,000,000	920,928
Henry	Clinton	08-022A-4	2008	Construct new runway	5,570,500	5,319,109	1,538,502
Miller	Eldon	AIR 095-46A	2006	Design and construct taxiway and runway	3,125,000	3,788,508	3,746,818
		AIRE 055-46A		18/36 extension			
		AIRE 065-46A					
		AIRE 075-46A					
		AIRE 085-46A					
		AIRE 095-46A					
St. Francois	Farmington	AIR 086-61C	2008	Land acquisition	1,300,000	484,200	406,477
St. Francois	Farmington	AIR 095-61C	2009	Construct partial parallel taxiway and expand apron	1,765,000	1,851,578	1,929,901
Marion	Hannibal	AIR 106-49A	2010	Access road	166,500	180,098	92,077
Cass	Harrisonville	AIR 106-110C	2011	Environmental Assessment	90,000	134,910	0
Dunklin	Hornersville	AIR 096-79D	2009	Airport Layout Plan	45,000	54,000	51,615
Dunklin	Kennett	AIR 096-79C	2009	Seal coat runway 18/36, partial parallel taxiways, connector taxiways, rehabilitate apron, t-hangar taxilanes	1,352,500	1,250,351	1,200,972
		AIRE 065-79C					
		AIRE 075-79C					
		AIRE 085-79C					
		AIRE 095-79CC					
Jackson	Lee's Summit	AIR 025-109A	2002	Extend, mark, light runway 18/36; design, land,	23,190,000	24,035,984	21,307,861
		AIR 025-109A2		grading, site prep, AWOS installation. Land			
		AIRE 015-109A		acquisition is on-going and dependent on federal discretionary funding.			
		AIRE 025-109A					
		AIRE 035-109A					

		AIR 035-109A		1			
		AIR 045-109A					
		AIRE 045-109A					
		AIRE 055-109A					
Jackson	Lee's Summit	11-109A-1	2011	Widen and extend runway 18-36	585,000	455,537	142,010
		AIR 116-109A			555,555	100,000	,
Jackson	Lee's Summit	11-109A-2	2011	Land acquisition	4,436,026	162,873	808
		AIR 116-109A1			,,,,,,,,,,,,,,,,,,,,,,,,,,,,,,,,,,,,,,,		
Lincoln				Airport feasibility and site selection study, Airport			
	Lincoln County	AIR 076-53A	2007	Master Plan	180,000	180,000	128,684
Lincoln	Lincoln County	AIR 096-53A	2009	Airport master plan	171,000	45,000	102,363
Macon	Macon	10-031A-1	2010	Acquire land, extend and widen runway, grading	1,915,000	1,223,322	951,898
		10-031A-1A					
		10-031A-1B					
		10-031A-2					
Saline	Marshall	AIR 086-18B	2008	Rehabilitate and expand apron, seal coat taxiways;	1,985,000	1,725,861	1,694,204
		AIR 055-18B		taxilane rehabilitation; fuel system			
		AIRE 075-18B					
Randolph	Moberly	10-034A-2	2010	Construct apron rehabilitation	1,080,000	993,572	853,146
Wright	Mountain Grove	10-094B-1	2010	Runway rehabilitation	1,115,000	1,654,057	165,920
Vernon	Nevada	10-082A-1	2010	Apron reconstruction	1,273,000	1,141,448	59,066
Scott	Sikeston		2010	Relocate parallel taxiway and rehabilitate runway	2,327,500	1,522,943	1,366,862
		10-077B-1					
_				edge lights			
Buchanan	St. Joseph	06-012A-1	2006	Alphas taxiway rehabilitation	4,750,000	3,125,918	2,864,559
Saint Louis	Saint Louis (Spirit)	AIR 086-113A	2008	Update Master Plan	270,000	288,000	296,087
Saint Louis	Saint Louis (Spirit)	AIR 096-113A1	2009	Land acquisition	1,542,800	213,300	115,185
Saint Louis	Saint Louis (Spirit)	09-113A-1	2009	Ground run-up enclosure	3,250,000	3,268,905	3,075,824
Saint Louis	Saint Louis (Spirit)	10-113A-1	2010	Relocate localizer	575,000	591,278	437,864
Saint Louis	Saint Louis (Spirit)	10-113A-3	2010	Wildlife study	47,500	47,500	47,426
Atchison	Steele	AIR 106-81B	2010	Airport Layout Plan	117,000	51,840	51,835
Taney	Taney County (M. Graham Clark Downtown)	AIR 096-101A	2009	Runway, taxiway and apron pavement maintenance	270,000	194,400	256,356
Oregon	Thayer	AIR 075-105A	2007	Sealcoat and mark runway, taxiway and apron	81,000	17,672	12,540
Putnam	Unionville	AIR 096-24A	2009	Airport Layout Plan	58,500	35,730	48,309
Johnson	UCM Max B Swisher	AIR 086-19A	2008	Terminal area relocation	270,000	261,122	244,541
	Skyhaven	AIRE 055-19A					
Johnson	UCM Max B Swisher Skyhaven	AIR 086-19A2	2008	Land acquisition	1,350,000	1,350,000	974,795
Benton	Warsaw	10-023A-1	2010	Design and construct Runway 18/36 extension	1,400,000	1,415,346	176,110
		10-057B-1			855,000	742,165	707,035

Pulaski	Waynesville (US Army)	11-057B-1	2012	Fuel storage facility	598,500	599,070	0
Pulaski	Waynesville (US Army)	11-057B-2	2012	Community hangar	950,000	932,835	0
<u></u>				AVIATION TOTAL	76,152,759	67,553,895	55,364,225

The STIP estimate reflects the federal and state funding share programmed for the project.

MoDOT aviation also administers a general aviation airport entitlement program. MoDOT acts as a pass through agency for these funds.

RAIL							
COUNTY	DOT#	URO Case No.	Award Year	Description	STIP Estimate	Award Cost	Cost thru SFY 12
Macon	005 097R	09-62	2010	New lights and gates installation	250,000	158,950	0
Macon	005 118G	11-3	2011	Rebuild grade separation	500,000	427,630	0
Buchanan	063 108H	10-60	2011	LED upgrade, new crossing surface	50,000	113,179	84,952
St Charles	068 775W	10-44A	2011	New lights and gates installation	200,000	235,355	125,566
St Charles	068 788X	10-44	2011	New lights and gates installation	200,000	170,011	136,470
Holt	070 163A	08-0021	2010	PSS, new crossing surface	22,000	22,000	0
Marion	072 682J	10-74	2011	New lights and gates installation	200,000	179,064	103,650
Marion	072 683R	10-75	2011	New lights and gates installation	200,000	180,013	76,598
Ralls	072 700E	11-63	2012	New lights and gates installation		200,826	47,445
Platte	079 383B	10-6	2011	Upgrade lights from incandescent to LEDs	50,000	11,862	6,773
Buchanan	095 211J	07-0168	2011	New lights and gates installation	700,000	606,513	263,283
Buchanan	095 214E	10-82	2011	Close crossing	7,500	7,860	0
Vernon	411 028B	07-0137	2007	Permanent Yield Sign	500	195	0
Vernon	411 029H	07-0136	2007	Permanent Yield Sign	500	195	0
Vernon	411 032R	07-0135	2007	Permanent Stop Sign	500	195	0
Vernon	411 034E	07-0134	2007	Permanent Yield Sign	500	195	0
Vernon	411 035L	07-0133	2007	Permanent Yield Sign	500	195	0
Vernon	411 038G	07-0145	2007	Permanent Yield Sign	500	195	0
Vernon	411 040H	07-0144	2007	Permanent Yield Sign	500	195	0
Vernon	411 043D	07-0143	2007	Permanent Yield Sign	500	195	0
Vernon	411 044K	07-0142	2007	Permanent Yield Sign	500	195	0
Vernon	411 046Y	07-0141	2007	Permanent Yield Sign	500	195	0
Vernon	411 051V	07-0140	2007	Permanent Yield Sign	500	195	0
Vernon	411 052C	07-0139	2007	Permanent Yield Sign	500	195	0
Vernon	411 053J	07-0138	2007	Closure	5,000	2,500	0
Jasper	434 841R	10-43	2012	New lights and gates installation	275,000	278,213	82,664
Jasper	435 217R	09-37	2011	New lights and gates installation	250,000	241,402	77,814
Johnson	442 005E	10-32	2011	Close crossing	200,000	168,000	0
Johnson	442 034P	09-33	2010	Upgrade lights from incandescent to LEDs	50,000	1,187	0

				RAIL TOTAL	8,483,000	8,620,800	3,970,840
Macon	919 937Y	10-52	2011	Permanent Stop Sign	1,500	1,057	0
Macon	919 936S	10-49	2011	Permanent Stop Sign	1,500	1,021	609
Macon	861 093X	10-59	2011	Upgrade lights from incandescent to LEDs	50,000	32,928	20,368
Macon	861 088B	10-58	2011	Upgrade lights from incandescent to LEDs	50,000	31,666	18,919
Randolph	861 087U	10-53	2011	Permanent Yield Sign	1,500	1,057	0
Randolph	861 085F	10-54	2011	Permanent Stop Sign	1,500	1,034	0
Macon	844 049R	10-51	2011	Permanent Yield Sign	1,500	1,021	609
Macon	844 048J	10-50	2011	Permanent Yield Sign	1,500	1,021	609
Macon	844 043A	10-48	2011	Permanent Stop Sign	1,500	1,057	1,086
Macon	844 040E	10-57	2011	New lights and gates installation	200,000	127,338	66,084
Macon	844 039K	10-56	2011	Upgrade lights from incandescent to LEDs	50,000	32,347	7,155
Macon	844 037W	10-55	2011	New lights, gates and cantilevers installation	275,000	175,462	117,977
Macon	844 036P	10-46	2011	Permanent Yield Sign	1,500	915	600
Barry	673 326Y	09-75	2011	New lights and gates installation	350,000	316,618	187,986
Greene	673 265K	10-68	2011	incandescent to LEDs	200,000	190,438	111,069
Greene	673 255E	10-34	2011	New lights and gates installation	250,000	199,423	146,816
Jasper	669 557A	09-40	2010	New lights and gates installation	200,000	130,000	132,379
Howell	667 829D	10-81	2011	LED lights, circuitry, crossing surfaces	200,000	103,834	41,415
Scott	665 639T	10-64	2011	New lights and gates installation	200,000	244,703	189,346
Scott	665 636X	10-65	2011	New lights and gates installation	200,000	167,442	138,540
New Madrid	665 586W	10-63	2011	New lights and gates installation	200,000	248,476	190,798
New Madrid	665 571G	09-50	2010	New lights and gates installation	82,000	138,190	118,715
Crawford	664 398D	11-04	2011	New lights and gates installation	200,000	177,580	125,979
Franklin	664 386J	10-41	2011	New lights and gates installation	50,000	337,875	147,255
Franklin	664 373H	10-39	2011	New lights and gates installation	300,000	299,705	61,340
Franklin	664 366X	10-38	2011	New lights and gates installation	200,000	169,098	116,648
Franklin	664 354D	10-40	2011	New lights and gates installation	200,000	206,121	219,849
St. Louis	596 264S	10-20	2011	New lights and gates installation	200,000	136,916	26,485
St. Charles	483 499N	09-24	2010	New lights and gates installation	250,000	288,226	184,625
Monroe	480 658H	11-7	2011	New lights and gates installation		224,910	0
Monroe	480 657B	11-6	2011	New lights and gates installation		183,595	0
St. Louis	480 292W	07-0017	2011	New lights and gates installation	230,000	212,355	0
Wayne	446 020V	07-0057	2010	New lights and gates installation	200,000	311,918	288,826
Cass	443 025U	10-19	2011	New lights and gates installation	200,000	268,159	0
Cooper	442 448R	10-45	2011	New lights and gates installation	200,000	210,967	148,485
Saline	442 442A	10-9	2011	New lights and gates installation	250,000	158,520	8,957
Saline	442 430F	10-8	2011	New lights and gates installation	225,000	187,408	146,099
Jackson	442 296W	11-15	2012	Close crossing	93,500	93,500	0

County	Transit Agency	Project/Purchase No.	Award Year	Description	STIP Estimate	Award Cost	Cost thru SFY12
				Construct transit administration and maintenance			
Macon	OATS, Inc.	TM86001SOA1	2010	facility in Macon for OATS, Inc.	2,650,000	2,650,000	2,081,468
				Construct transit administrative facility in Poplar Bluff			
Butler	SMTS, Inc.	TM86001SSM	2010	for SMTS.	1,200,000	1,200,000	131,739
			•	TRANSIT TOTAL	3,850,000	3,850,000	2,213,207

WATERWA	WATERWAYS													
County	Transit Agency	Project/Purchase No.	Award Year	Description	STIP Estimate	Award Cost	Cost thru SFY12							
			No con	struction work currently in progress for Waterways.										
				WATERWAYS TOTAL	0	0	0							
AVIATION				TOTAL	\$76,152,759	\$67,553,895	\$55,364,225							
RAIL				TOTAL	\$8,483,000	\$8,620,800	\$3,970,840							
TRANSIT				TOTAL	\$3,850,000	\$3,850,000	\$2,213,207							

\$0

\$80,024,695

\$0

\$61,548,272

\$0

\$88,485,759

TOTAL

WATERWAYS

Division Totals

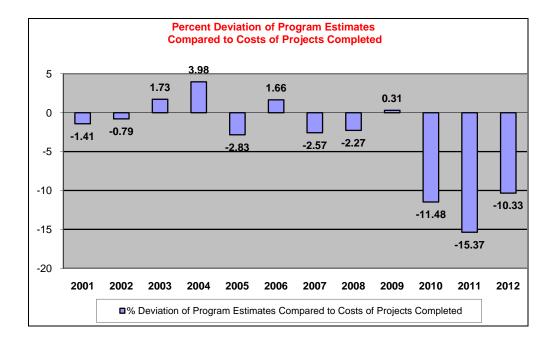
Introduction

The information in this section is in accordance with the following sections of the reporting statute. "(5) The current status as to completion, by project, of the fifteen-year road and bridge program adopted in 1992. The first written report submitted pursuant to this section shall include the original cost estimate, updated estimate and final completed cost by project. Each written report submitted thereafter shall include the cost estimate at the time the project was placed on the most recent five-year highway and bridge construction plan and the final completed cost by project; (6) The reasons for cost increases or decreases exceeding five million dollars or ten percent relative to cost estimates and final completed costs for projects in the state highway and bridge construction program or any other projects relating to other modes of transportation completed in the preceding state fiscal year. Cost increases or decreases shall be determined by comparing the cost estimate at the time the project was placed on the most recent fiveyear highway and bridge construction plan and the final completed cost by project. The reasons shall include the amounts resulting from inflation, department-wide design changes, changes in project scope, federal mandates, or other factors;" Section 21.795.2(5) and (6), RSMo (A.L. 2009 H.B. 752)

The programmed cost estimates and completed costs are compared in this section. Included in the estimate and award costs are costs for preliminary engineering (developing the roadway and bridge plans), right of way, construction engineering (inspecting the project during construction) and construction. The programmed cost on the most recent Five-Year Highway and Bridge Schedule is compared with the total cost of each project completed in fiscal year 2012. Explanations are provided for projects that indicate a difference of more than 10 percent or \$5 million between the programmed cost estimate and the actual amount spent on the project.

A total of 392 projects were completed in fiscal year 2012. The project estimates equaled \$1,094,343,000. The actual cost to complete these projects is \$981,324,000, which is a savings of \$113,019,000 or 10.33% less than the project estimate. Most of the projects completed in fiscal year 2012 were awarded in fiscal years 2008, 2009, 2010, 2011 and 2012 - years in which projects were awarded for substantially less than the programmed amount. The historical deviations over the last twelve years are shown below.

For projects completed in the five-year period from 2008-2012, final costs of \$6.025 billion were within -7.32 percent of programmed costs or \$476 million less than the programmed cost of \$6.501 billion.



For other modes of transportation, the estimate for capital projects in progress completed in state fiscal year 2012 equaled \$31,888,820. The actual cost to complete these projects is \$28,671,389 which is a savings of \$3,217,431 or 10 percent less than the project estimate. These numbers do not include operating assistance for the other modes, such as Amtrak, State Transit Assistance Program, Missouri Elderly and Handicapped Transportation Assistance Program and traffic control tower operating assistance.

County location of project		Job number used to track project costs				Project estimate from the most recent program	Γhousands)	Percent difference between estimate and cost to complete
County	Route	Job Number	Award Date	De	scription of Location/Improvement	Estimate	Cost to Complete	Percent Difference
				Reas	son(s):			\$ Difference
	Route location of project		Month and year in which work was started		Project description and location		Project cost to complete	Dollar difference between estimate and cost to complete

Reason for increase or decrease, if cost to complete varies from estimate by more than 10% or \$5 million

(Dollars in Thousands)

County	Route	Job Number	SFY Award Date	Description of Improvement / Location	Estimate	Cost to Complete	Percent Difference		
Andrew	Н	1B0803	5/2010	Bridge painting on Rte. H, Andrew Co. over Pedlar Cr., Rte. M, Atchison Co. over	\$1,	010 \$827	-18.12%		
				Long Branch, Rtes. E, V, C, Dekalb Co. over N Fork Lost Cr., Third Fork of Platte River and Grindstone Cr., Rtes. M, HH, Harrison Co. over Big Muddy Cr. and Lotts	PE:	\$2 \$31	\$ Difference		
				Cr. Rtes. JJ, NN, Nodaway Co. over West Fork 102 Rvr., Honey Cr. and Brushy Cr.	CE Inc:	\$64 \$37	-\$183		
				Involves bridges L0633, L0736, N0274, P0979, P0980, N0036, N0215, N0353,	CN: \$	944 \$759			
		Completion		N0874, P0216. Part of the Safe and Sound Program.	RW Inc:	\$0 \$0			
		Completion	Reason(s):	Reason(s):	RW:	\$0 \$0	CN Award		
		5/18/2012	5/18/2012	5/10/2012		The cost estimate deviated from the actual cost due to recent changes in market	Utilities:	\$0 \$0	Cost + Cont. \$778
					prices for project components and changes made to project during construction.	NonContract:	\$0 \$0	\$776	
					Other:	\$0			
					Budget Transfer:	\$0			
Atchison	136	1P3001	9/2011	Repair damaged sections of roadway due to flooding from Rte. D to east of	\$2,	961 \$2,201	-25.67%		
				bridge over Drainage Ditch #3, near Phelps City. \$2,000,000 in Emergency Relief		\$80 \$5	\$ Difference		
				funds.		185 \$55	-\$760		
		Completion Reason(s):			596 \$2,141				
			Completion	Completion			RW Inc:	\$0 \$0	
			Reason(s):	Reason(s):	RW:	\$0 \$0	CN Award		
		4/5/2012		The cost estimate deviated from the actual cost due to changes made to project during construction and lower than expected engineering costs.	Utilities:	\$0 \$0	Cost + Cont.		
				can be constituted and to the can be precised on general riggers.	NonContract:	\$0 \$0	\$3,347		
					Other:	\$0			
					Budget Transfer:	\$0			
Atchison	136	1P3003	10/2011	Repair sections of roadway damaged due to flooding from 1 mile west of Rte. D	_	960 \$4,673	18.01%		
				to Rte. D.		\$10 \$1	\$ Difference		
						350 \$104	<u>\$713</u>		
						\$4,567			
	Completion 5/18/2012 Re	Paggan(s):	The sect estimate deviated from the actual sect due to changes made to project	RW Inc:	\$0 \$0	CN Award			
		Reason(s):	The cost estimate deviated from the actual cost due to changes made to project during construction.	RW: Utilities:	\$0 \$0 \$0 \$0	Cost + Cont.			
					NonContract:	\$0 \$0 \$0	\$3,592		
					Other:	\$0			
					Budget Transfer:	\$0			

 Sep 27, 2012
 MoDOT
 Page 1 of 132

(Dollars in Thousands)

County	Route	Job Number	SFY Award Date	Description of Improvement / Location	Estimate	Cost to Complete	Percent Difference
Buchanan	169	1P0852	6/2009	Intersection improvements at Rte. A in St. Joseph. Funds provided from local	\$1,295	<i>\$1,779</i>	37.37%
				developer for improvements.	PE: \$77	\$253	\$ Difference
					CE Inc: \$55	\$193	\$484
					CN: \$807	\$880	
		Completion			RW Inc: \$4	\$41	
		9/7/2011	Reason(s):	The cost estimate deviated from the actual cost due to redesigns, higher than expected engineering costs and higher than expected right of way costs.	RW: \$330	\$412	CN Award Cost + Cont.
		3,7,2011			Utilities: \$22	\$0	\$844
					NonContract: \$0	\$0	
					Other:	\$0	
					Budget Transfer:	\$0	
Buchanan	169	1P1021	6/2010	Resurface pavement and improve shoulders from I-29 north exit to Loop 29 (Belt	\$1,323	\$1,123	-15.12%
				Hwy.) in St. Joseph.	PE: \$34	\$39	\$ Difference
				CE Inc: \$83	\$88	-\$200	
					CN: \$1,206	\$996	
		Completion				\$0	
		4/5/2012	Reason(s):	Reason(s): The cost estimate deviated from the actual cost due to changing conditions after the estimate was established and changes made to project during construction.	RW: \$0	\$0	CN Award
		4/3/2012			Utilities: \$0	\$0	Cost + Cont. \$1,100
					NonContract: \$0	\$0	
					Other:	\$0	
					Budget Transfer:	\$0	
Buchanan	169	150977	6/2010	Resurface driving lanes and shoulders from Loop 29 (Pear St.) to Rte. FF in St.	\$726	\$632	-12.95%
				Joseph.	PE: \$30	\$42	\$ Difference
					CE Inc: \$45	\$64	
				CN: \$651 RW Inc: \$0	\$527 \$0		
		Completion Reason(s):	The cost estimate deviated from the actual cost due to changes made to project	RW: \$0	\$0	CN Award	
	4/5/2012 Reason(s):	during construction and changing conditions after the estimate was established.	Utilities: \$0	\$0	Cost + Cont.		
				NonContract: \$0	\$0	\$616	
					Other:	\$0	
					Budget Transfer:	\$0	

Sep 27, 2012 **MoDOT** Page 2 of 132

County	Route	Job Number	SFY Award Date	Description of Improvement / Location	Estimate	Cost to Complete	Percent Difference
Buchanan	59	1P3000	9/2011	Repair damaged sections of roadway due to flooding from Rte. 45 to Winthrop.	\$1,259	\$1,320	4.85%
				Emergency repair project.	PE: \$11	\$1	\$ Difference
					CE Inc: \$80	\$44	\$61
					CN: \$1,168	\$1,276	
		Completion			RW Inc: \$0	\$0	
		4/5/2012	Reason(s):	The project cost to complete was within +/- 10 percent of the estimate.	RW: \$0	\$0	CN Award
		4/3/2012			Utilities: \$0	\$0	Cost + Cont. \$1,313
					NonContract: \$0	\$0	
					Other:	\$0	
					Budget Transfer:	\$0	
Buchanan	YY	152209	3/2011	Construct right-turn lane on Mitchell Avenue, westbound lane, at the intersection	\$142	\$213	50.00%
				with Woodbine Road in St. Joseph.	PE: \$12	\$14	\$ Difference
				CE Inc: \$6	\$40	\$71	
			ompletion Reason(s):		CN: \$94	\$159	
		Completion		Reason(s): The cost estimate deviated from the actual cost due to recent changes in market prices for project components and higher than expected inspection costs.	RW Inc: \$2	\$0	
		4/5/2012			RW: \$5	\$0	CN Award
		4/3/2012			Utilities: \$23	\$0	Cost + Cont. \$169
					NonContract: \$0	\$0	
					Other:	\$0	
					Budget Transfer:	\$0	
Caldwell	116	1B0803B	1/2011	Bridge maintenance: Caldwell Co. Rte. 116 over North Mud Cr., Rte. N over Mud	\$760	\$491	-35.39%
				Cr., Harrison Co. Rte. MM over Fox and Sugar Cr. Rte. AA over Big Cr., Dekalb Co.	PE: \$10	\$0	\$ Difference
				Rte. 33 over Maysville Branch of Lost Cr. and W.F. Lost Cr. Funded by GARVEE. Part of Safe and Sound Program.	CE Inc: \$48	\$9	
				CN: \$702 RW Inc: \$0	\$482 \$0		
		Completion Reason(s):		RW: \$0	\$0	CN Award	
		12/20/2011	/20/2011	The cost estimate deviated from the actual cost due to competition among	Utilities: \$0	\$0	Cost + Cont.
				contractors and lower than expected inspection costs.	NonContract: \$0	\$0	.04.70
					Other:	\$0	
					Budget Transfer:	\$0	

(Dollars in Thousands)

County	Route	Job Number	SFY Award Date	Description of Improvement / Location	Estimate	Cost to Complete	Percent Difference
Caldwell	Α	1L1111H	2/2011	Pavement improvements from Rte. 36 to Rte. 116 in Braymer.	\$ 576	\$479	-16.84%
					PE: \$6	\$0	\$ Difference
					CE Inc: \$37	\$22	-\$97
					CN: \$533	<i>\$457</i>	
		Completion		The cost estimate deviated from the actual cost due to competition among	RW Inc: \$0	\$0	
		3/21/2012	Reason(s):	contractors, recent changes in market prices for project components and lower	RW: \$0	\$0	CN Award Cost + Cont.
		3/21/2012		than expected engineering costs.	Utilities: \$0	\$0	\$425
					NonContract: \$0	\$0	
					Other:	\$0	
					Budget Transfer:	\$0	
Caldwell	Α	152147	11/2010	Replace bridge deck over Shoal Creek 4.1 miles north of Rte. F near Braymer.	\$545	\$453	-16.88%
				Project involves bridge A1784.	PE: \$37	\$29	\$ Difference
				<i>CE Inc:</i> \$33	\$50	-\$92	
				Reason(s): The cost estimate deviated from the actual cost due to competition among contractors and changes made to project during construction.	CN: \$475	\$374	
		Completion			RW Inc: \$0	\$0	
		3/21/2012	Reason(s):		RW: \$0	\$0	CN Award
		3/21/2012			Utilities: \$0	\$0	Cost + Cont. \$383
					NonContract: \$0	\$0	
					Other:	\$0	
					Budget Transfer:	\$0	
Caldwell	U	1B0801Q	1/2011	Bridge improvements on Rte. U over Otter Creek, Rte. HH over Plum Creek in	\$1,284	<i>\$1,117</i>	-13.01%
				Caldwell County, on Rte. V over I-35 and Rte. K over Castile Creek in Clinton County. Funded by GARVEE. Involves bridges N0735, R0526, R0226, and N0736.	PE: \$68	\$59	\$ Difference
				Part of Safe and Sound program.	CE Inc: \$78	\$106	
	Completion 12/7/2011 Reason(s):			CN: \$1,138 RW Inc: \$0	\$951 \$0		
			RW: \$0	\$0	CN Award		
			The cost estimate deviated from the actual cost due to competition among	Utilities: \$0	\$0	Cost + Cont. \$974	
			contractors and changes made to project during construction.	NonContract: \$0	\$0	<i>\$9/4</i>	
					Other:	\$0	
					Budget Transfer:	\$0	

Sep 27, 2012 **MoDOT** Page 4 of 132

(Dollars in Thousands)

County	Route	Job Number	SFY Award Date	Description of Improvement / Location	Estimate		Cost to Complete	Percent Difference
Carroll	41	2P0755	3/2009	Replace existing superstructure of bridge K0999 over Missouri River at Miami.	\$	19,715	<i>\$16,236</i>	-17.65%
					PE:	<i>\$76</i>	\$671	\$ Difference
					CE Inc:	\$1,260	<i>\$703</i>	-\$3479
					CN: \$1	18,360	\$14,858	
		Completion		The cost etimate deviated from the actual cost due to changing conditions after	RW Inc:	\$1	\$2	
		9/21/2011	Reason(s):	the estimate was established, lower than expected inspection costs and changes	RW:	\$5	\$1	CN Award
		3/21/2011		made to project during construction.	Utilities:	\$13	\$0	Cost + Cont. \$15,198
					NonContract:	\$0	\$0	, , , , ,
					Other:		\$0	
					Budget Transfer:		\$0	
Clinton	Α	1L1111B	2/2011	Pavement improvements from Rte. H to Rte. 116 near Lathrop.		\$ 363	\$ 325	-10.47%
					PE:	\$3	\$0	\$ Difference
					CE Inc:	\$23	\$15	-\$38
					CN:	\$337	\$310	
		Completion	Completion Reason(s):	The cost estimate deviated from the actual cost due to competition among contractors, recent changes in market prices for project components and lower than expected inspection costs.	RW Inc:	\$0	\$0	
		·			RW:	\$0	\$0	CN Award Cost + Cont. \$284
		3/21/2012			Utilities:	\$0	\$0	
					NonContract:	\$0	\$0	
					Other:		\$0	
					Budget Transfer:		\$0	
Clinton	PP	1L1111C	2/2011	Pavement improvements from Rte. 33 to Rte. 69 near Holt.		\$324	\$241	-25.62%
					PE:	\$3	\$1	\$ Difference
					CE Inc:	\$21	\$13 #227	
	Completion 3/21/2012			The cost estimate deviated from the actual cost due to competition among	CN: RW Inc:	\$300 \$0	<i>\$227</i> <i>\$0</i>	
		·	Reason(s):	contractors, recent changes in market prices for project components and lower	RW:	\$0	<i>\$0</i>	CN Award
		3/21/2012		than expected inspection costs.	Utilities:	\$0	\$0	0 \$206 0
					NonContract:	\$0	\$0	
					Other:		\$0 \$0	
					Budget Transfer:		\$ <i>0</i>	

Sep 27, 2012 **MoDOT** Page 5 of 132

(Dollars in Thousands)

County	Route	Job Number	SFY Award Date	Description of Improvement / Location	Estimate	Cost to Complete	Percent Difference
Clinton	PP	1S1005	2/2011	Shoulder improvements from 0.9 to 1.9 miles east of I-35, near Holt. \$100,000	\$154	\$100	-35.06%
				from Open-Container Funds.	PE: \$5	\$4	\$ Difference
					CE Inc: \$10	\$2	-\$54
					CN: \$139	\$94	
		Completion			RW Inc: \$0	\$0	
		3/21/2012	Reason(s):	The cost estimate deviated from the actual cost due to competition among	RW: \$0	\$0	CN Award
		3/21/2012		contractors and lower than expected inspection costs.	Utilities: \$0	\$0	Cost + Cont. \$85
					NonContract: \$0	\$0	
					Other:	\$0	
					Budget Transfer:	\$0	
Daviess	НН	1B0801N	3/2011	Bridge improvements on Rte. HH over Marrowbone Creek, on Rte. V over Muddy	\$923	\$1,121	21.45%
				Creek, and on Rte. Z over drainage ditch. Funded by GARVEE. Project involves bridges R0378, P0830, and R0073. Part of Safe and Sound program.	PE: \$113	\$154	\$ Difference
			bridges (0570, 1 0050, and (0075. Tart of Safe and Sound program.	CE Inc: \$52	\$17	\$198	
					CN: \$758	\$904	
		C				\$0	
		Completion	Reason(s):	• • •	RW: \$0	\$0	CN Award
		6/6/2012		prices for project components, changing conditions after the estimate was established and higher than expected design costs.	Utilities: \$0	\$0	Cost + Cont. \$920
				established and higher than expected design costs.	NonContract: \$0	\$0	
					Other:	\$45	
					Budget Transfer:	\$0	
Daviess	Т	1B0801T	11/2010	Bridge improvements on Rte. T over Sampson Creek. Project involves bridge	\$2,017	\$832	-58.75%
				N0262. Funded by GARVEE. Part of the Safe and Sound program.	PE: \$245	\$0	\$ Difference
					CE Inc: \$108	\$74	
					CN: \$1,576	\$758	
		Completion Person(s):	The sest estimate deviated from the estual sest due to semination among	RW Inc: \$0	\$0	CN Award	
	11/21/2011 Reason(s):	The cost estimate deviated from the actual cost due to competition among contractors and lower than expected engineering and right of way costs.	RW: \$88 Utilities: \$0	\$0 \$0	Cost + Cont.		
				NonContract: \$0	\$0	<i>\$782</i>	
					Other:	\$0	
					Budget Transfer:	\$0	

Sep 27, 2012 **MoDOT** Page 6 of 132

County	Route	Job Number	SFY Award Date	Description of Improvement / Location	Estimate		Cost to Complete	Percent Difference	
Dekalb	33	1L1200G	4/2011	Pavement improvements from Rte. 36 to Rte. 116 near Plattsburg.		\$939	<i>\$837</i>	-10.86%	
					PE:	\$9	\$11	\$ Difference	
					CE Inc:	\$60	<i>\$17</i>	-\$102	
					CN:	\$870	\$809		
		Completion			RW Inc:	\$0	\$0		
		4/5/2012	Reason(s):	The cost estimate deviated from the actual cost due to competition among contractors and lower than expected inspection costs.	RW:	\$0	\$0	CN Award	
		4/3/2012	4/3/2012	Solitations and terror attant expected inspection costs.	Utilities:	\$0	\$0	Cost + Cont. \$787	
					NonContract:	\$0	\$0	4,0,	
					Other:		\$0		
					Budget Transfer:		\$0		
Dekalb	F	1B0801P	5/2011	Bridge improvements on Rte. F over Crooked Creek in Dekalb County. Funded by		\$308	\$392	27.27%	
				GARVEE. Project involves bridges N0870. Part of the Safe and Sound program.	PE:	\$23	<i>\$73</i>	\$ Difference	
		Completion Reason(s):			CE Inc:	\$18	<i>\$27</i>	\$84	
					CN:	\$262	\$291		
			Completion			RW Inc:	\$5	\$0	
				RW:	\$0	\$0	CN Award		
		5/18/2012	18/2012	engineering costs and recent changes in market prices for project components.	Utilities:	\$0	\$0	Cost + Cont. \$297	
					NonContract:	\$0	\$0		
					Other:		\$0		
					Budget Transfer:		\$0		
Gentry	136	1P0979B	2/2011	Replace pavement, construct curb and gutters and sidewalks from west city limits		\$827	\$1,202	45.34%	
				of Stanberry to the Rte. 169 intersection.	PE:	\$65	\$72	\$ Difference	
					CE Inc:	\$48	<i>\$97</i>	\$375	
					CN:	\$694	\$988		
		Completion	Pagente).	The cost estimate deviated from the actual cost due to changing conditions after	RW Inc:	\$0 #20	\$42	CN Award	
		6/6/2012	Reason(s):	the estimate was established, higher than expected inspection costs and higher	RW: Utilities:	\$20 \$0	\$3 \$0	Cost + Cont.	
				than expected right of way costs.	NonContract:	\$0 \$0	\$0 \$0	\$980	
					Other:	<i>\$0</i>	\$0 \$0		
				Budget Transfer:		\$0 \$0			

(Dollars in Thousands)

County	Route	Job Number	SFY Award Date	Description of Improvement / Location	Estimate	Cost to Complete	Percent Difference
Grundy	Α	252200	12/2010	Emergency bridge repairs over Wild Fork Thompson River. Project involves bridge	\$1,399	<i>\$1,727</i>	23.45%
				L0340.	PE: \$70	\$177	\$ Difference
					CE Inc: \$85	\$277	\$328
					CN: \$1,244	\$1,273	
		Completion			RW Inc: \$0	\$0	
		11/4/2011	Reason(s):	The cost estimate deviated from the actual cost due to higher than expected	RW: \$0	\$0	CN Award Cost + Cont.
		.,,,,=		engineering costs and additional requirements after estimates were established.	Utilities: \$0	\$0	\$1,320
					NonContract: \$0	\$0	
					Other:	\$0	
					Budget Transfer:	\$0	
Harrison	13	1L1101	12/2010	Pavement improvements from Rte. 136 in Bethany to Rte. 6 near Gallatin.	\$1,434	<i>\$1,207</i>	-15.83%
					PE: \$13	\$3	\$ Difference
				CE Inc: \$91	<i>\$51</i>	-\$227	
					CN: \$1,330	\$1,153	
		Completion		The cost estimate deviated from the actual cost due to recent changes in market	RW Inc: \$0	\$0	
		3/21/2012	Reason(s):	prices for project components, competition among contractors, lower than	RW: \$0	\$0	CN Award Cost + Cont.
		3/21/2012		expected engineering costs, and changes made to project during construction.	Utilities: \$0	\$0	\$1,205
					NonContract: \$0	\$0	
					Other:	\$0	
					Budget Transfer:	\$0	
Harrison	MM	1B0801I	10/2009	Bridge rehabilitation on Rte. MM over Sugar Creek and Fox Creek and Rte. AA	<i>\$1,179</i>	\$802	-31.98%
				over Big Creek. Funded by GARVEE. Project involves bridges N0925, N0270 and R0009. Part of the Safe and Sound program.	PE: \$86	\$16	\$ Difference -\$377
				Roods. Fact of the Sale and Sound program.	CE Inc: \$58 CN: \$844	<i>\$110</i> <i>\$676</i>	-\$3//
		C			RW Inc: \$0	\$070 \$0	
		Completion	Reason(s):	The cost estimate deviated from the actual cost due to lower than expected non- contractual costs, competition among contractors, and lower than expected	RW: \$0	\$0	CN Award
	7/21/2011		design costs. The project estimate included costs for painting, which was	Utilities: \$0	\$0	\$680	
			completed with another project.	NonContract: \$191	\$0		
					Other:	\$0 \$0	
					Budget Transfer:	3 0	

Sep 27, 2012 **MoDOT** Page 8 of 132

County	Route	Job Number	SFY Award Date	Description of Improvement / Location	Estimate		Cost to Complete	Percent Difference
Harrison	N	1L1100E	12/2010	Pavement improvements from I-35 to Rte. V near Cainsville.		<i>\$772</i>	<i>\$797</i>	3.24%
					PE:	\$35	\$6	\$ Difference
					CE Inc:	\$47	\$37	\$25
					CN:	\$690	<i>\$753</i>	
		Completion			RW Inc:	\$0	\$0	
		3/21/2012	Reason(s):	The project cost to complete was within +/- 10 percent of the estimate.	RW:	\$0	\$0	CN Award
		3/21/2012			Utilities:	\$0	\$0	Cost + Cont. \$650
					NonContract:	\$0	\$0	
					Other:		\$0	
					Budget Transfer:		\$0	
Livingston	36	2L11111	4/2011	Pavement repair from the Macon/Linn county line to Chillicothe. Funded from		\$ 523	\$509	-2.68%
				D-2 Operations budget.	PE:	\$5	\$2	\$ Difference
					CE Inc:	\$33	\$24	-\$14
					CN:	\$485	\$483	
		Completion			RW Inc:	\$0	\$0	
		12/7/2011	Reason(s):	The project cost to complete was within +/- 10 percent of the estimate.	RW:	\$0	\$0	CN Award
		12///2011			Utilities:	\$0	\$0	Cost + Cont. \$487
					NonContract:	\$0	\$0	
					Other:		\$0	
					Budget Transfer:		\$0	
Mercer	E	2L1100	11/2010	Resurface pavement to provide smoother pavement from Rte. 65 to Rte. 5 at		<i>\$1,527</i>	<i>\$1,752</i>	14.73%
				Milan.	PE:	\$10	\$20	\$ Difference
					CE Inc:	\$97	\$53	\$225
					CN: RW Inc:	\$1,420	<i>\$1,678</i> <i>\$0</i>	
		Completion	Reason(s):	The cost estimate deviated from the actual cost due to changing conditions after	RW:	\$0 \$0	\$0 \$0	CN Award
		11/21/2011		the estimate was established and changes made to project during construction.	Utilities:	<i>\$0</i>	\$0 \$0	Cost + Cont.
					NonContract:	\$0	\$0	\$1,566
					Other:		\$0	
					Budget Transfer:		\$0	

(Dollars in Thousands)

County	Route	Job Number	SFY Award Date	Description of Improvement / Location	Estimate		Cost to Complete	Percent Difference
Nodaway	СС	1L1200E	4/2011	Pavement improvements from Rte. 71 to Rte. 148 near Maryville.		\$ 81	\$83	2.47%
					PE:	\$1	\$0	\$ Difference
					CE Inc:	<i>\$5</i>	\$2	\$2
					CN:	<i>\$75</i>	\$81	
		Completion			RW Inc:	\$0	\$0	
		5/18/2012	Reason(s):	The project cost to complete was within +/- 10 percent of the estimate.	RW:	\$0	\$0	CN Award
		3/10/2012			Utilities:	\$0	\$0	Cost + Cont. \$88
					NonContract:	\$0	\$0	,
					Other:		\$0	
					Budget Transfer:		\$0	
Nodaway	Т	1L1200F	4/2011	Pavement improvements from Rte. 136 to end of state maintenance in		\$54	\$43	-20.37%
				Conception Junction.	PE:	\$1	\$0	\$ Difference
					CE Inc:	\$3	\$1	-\$11
					CN:	\$50	\$41	
		C			RW Inc:	\$0	\$0	
		Completion	Reason(s):	The cost estimate deviated from the actual cost due to changes made to project during construction, recent changes in market prices for project components and	RW:	\$0	\$0	CN Award
		5/18/2012		lower than expected engineering costs.	Utilities:	\$0	\$0	Cost + Cont. \$47
					NonContract:	\$0	\$0	447
					Other:		\$0	
					Budget Transfer:		\$0	
Nodaway	U	1L1200D	4/2011	Pavement improvements from Rte. 71 to Rte. N, near Arkoe.		\$276	<i>\$337</i>	22.10%
					PE:	\$3	\$1	\$ Difference
					CE Inc:	\$18	\$10	<u>\$61</u>
					CN:	<i>\$255</i>	\$326	
		Completion		The cost estimate deviated from the actual cost due to additional requirements	RW Inc:	\$0	\$0	CN Award
		5/18/2012	Reason(s):	after estimates were established and changes made to the project during	RW:	\$0	\$0	Cost + Cont.
				construction.	Utilities:	\$0	\$0	\$309
					NonContract:	\$0	\$0	
					Other:		\$0	
					Budget Transfer:		\$0	

Sep 27, 2012 MoDOT Page 10 of 132

County	Route	Job Number	SFY Award Date	Description of Improvement / Location	Estimate		Cost to Complete	Percent Difference
Various	Various	1P0898	6/2009	On-call guardcable and guardrail repair contract on various major routes in the		\$413	\$55	-86.68%
				Northwest District.	PE:	\$13	\$0	\$ Difference
					CE Inc:	\$0	\$0	-\$358
					CN:	\$400	\$54	
		Completion			RW Inc:	\$0	\$0	
		5/17/2012	Reason(s):	The cost estimate deviated from the actual cost due to this being an on-call	RW:	\$0	\$0	CN Award
		3/1//2012		repair project. The need for repairs was not as high as estimated.	Utilities:	\$0	\$0	Cost + Cont. \$163
					NonContract:	\$0	\$0	7.55
					Other:		\$0	
					Budget Transfer:		\$0	
Various	Various	1P1032	6/2008	On-call contract to repair damaged sections of guardcable and guardrail on		\$433	\$430	-0.69%
				major routes.	PE:	\$5	\$4	\$ Difference
					CE Inc:	\$28	\$26	-\$3
					CN:	\$400	\$0	
					RW Inc:	\$0	\$0	
		Completion	Reason(s):	The project cost to complete was within +/- 10 percent of the estimate.	RW:	\$0	\$0	CN Award
		7/13/2011		The project cost to complete was within +/- To percent of the estimate.	Utilities:	\$0	\$0	Cost + Cont. \$289
					NonContract:	\$0	\$0	\$209
					Other:		\$0	
					Budget Transfer:		\$400	
Various	Various	1P2200	6/2011	On-call guard cable and guardrail repair contract on various major routes in the		\$302	<i>\$15</i>	-95.03%
				Northwest District.	PE:	\$2	\$0	\$ Difference
					CE Inc:	\$0	\$0	\$287
					CN:	\$300	\$15	
		Completion			RW Inc:	\$0	\$0	CN Award
		6/13/2012	Reason(s):	The cost estimate deviated from the actual cost due to this being an on-call repair project. The need for repairs was not as high as estimated.	RW:	\$0	\$0	Cost + Cont.
				repair project. The need for repairs was not as figh as estimated.	Utilities:	\$0	\$0	\$300
					NonContract:	\$0	\$0	
					Other:		\$0 \$0	
					Budget Transfer:		\$0	

(Dollars in Thousands)

County	Route	Job Number	SFY Award Date	Description of Improvement / Location	Estimate		Cost to Complete	Percent Difference
Various	Various	1P2223	6/2012	Job Order Contracting for guard cable and guardrail repair on major routes in the		\$301	\$300	-0.33%
				Northwest District.	PE:	\$1	\$0	\$ Difference
					CE Inc:	\$0	\$0	-\$1
					CN:	\$300	\$0	
		Completion			RW Inc:	\$0	\$0	
		6/13/2012	Reason(s):	The project cost to complete was within +/- 10 percent of the estimate.	RW:	\$0	\$0	CN Award Cost + Cont.
		0, 13, 2012			Utilities:	\$0	\$0	\$242
					NonContract:	\$0	\$0	
					Other:		\$0	
					Budget Transfer:		\$300	
Various	Various	2P2170	0/0	On-call guardrail repair at various locations throughout Northwest District.		<i>\$54</i>	\$ 50	-7.41%
					PE:	\$1	\$0	\$ Difference
					CE Inc:	\$3	\$0	-\$4
					CN:	\$50	\$0	
		Completion			RW Inc:	\$0	\$0	
		5/23/2012	Reason(s):	The project cost to complete was within +/- 10 percent of the estimate.	RW:	\$0	\$0	CN Award
		3/23/2012			Utilities:	\$0	\$0	Cost + Cont. \$0
					NonContract:	\$0	\$0	
					Other:		\$0	
					Budget Transfer:		\$50	
Adair	11	2B0803	5/2010	Bridge painting on Rtes. 11 and J in Adair Co. over North Fk. Salt Rvr. and N		\$ 325	\$284	-12.62%
				Fabius Rvr. and Rtes. V and C in Schuyler Co. over North Fk. Middle Fabius Rvr. and North Fabius Rvr. Project involves bridges A0117, N0228, N0239, N0706. Part	PE:	\$2	\$14	\$ Difference -\$41
				of the Safe and Sound Program.	CE Inc: CN:	\$21 \$302	\$46 \$225	-\$41
				-	RW Inc:	\$302 \$0	\$223 \$0	
		Completion	Reason(s):		RW:	\$0	\$0	CN Award
		11/4/2011		The cost estimate deviated from the actual cost due to competition among	Utilities:	\$0	\$0	Cost + Cont. \$170
				contractors.	NonContract:	\$0	\$0	4110
					Other:		\$0	
					Budget Transfer:		\$0	

Sep 27, 2012 **MoDOT** Page 12 of 132

County	Route	Job Number	SFY Award Date	Description of Improvement / Location	Estimate	Cost to Complete	Percent Difference		
Knox	С	3B0803	5/2010	Bridge painting on Rte C, E, DD in Knox, Lewis, Lincoln Co, Rte C in Monroe Co,	\$1,45	0 \$988	-31.86%		
				Rte AC & F in Montgomery Co, Rte C in Pike Co, Rte P in Ralls Co, and Rte H in Scotland Co. Bridges L0295, N0457, R0322, A2050, N0862, R0550, A2298, R0495,	PE:	\$201	\$ Difference		
				T0880. Part of the Safe and Sound Program.	CE Inc: \$5	\$77	-\$462		
					CN: \$1,35	\$709			
		Completion			RW Inc:	50			
		9/7/2011	Reason(s):		RW:	50	CN Award		
		3///2011		The cost estimate deviated from the actual cost due to competition among contractors.	Utilities:	50	Cost + Cont. \$692		
				conductors.	NonContract:	50	,		
					Other:	\$0			
					Budget Transfer:	\$0			
Lewis	61	3P2180B	4/2011	Bridge improvements on Rte. 61 southbound lanes over Wyaconda River and	\$15	\$162	-15.18%		
				northbound and southbound lanes over Rte. B. Project involves bridges A3384, A3426 and A3427.	PE: \$2	\$5	\$ Difference		
		Completion 4/5/2012		7.5425 drid 7.5427.	CE Inc:	\$17	-\$29		
					CN: \$12	\$140			
					RW Inc:	\$0	CN Award Cost + Cont. \$138		
			Reason(s):	The cost estimate deviated from the actual cost due to competition among	RW:	\$0			
				contractors and lower than expected design cost.	Utilities:	50			
								NonContract:	\$0
					Other:	\$0			
					Budget Transfer:	\$0			
Lincoln	79	3L1100B	12/2010	Pavement treatment from Rte. 47 to 0.7 mile south of Rte. C, near Old Monroe.	\$25	5 \$228	-10.59%		
				Let in required combination with 3L1100A, 3L1100C, 3L1100D, 3L1100F,		\$9	\$ Difference		
				3L1100G, 3L1100K, 3L1100L, 3M0063, 3M0064 and 3M0065.	CE Inc: \$1		-\$27		
					CN: \$22 RW Inc:	6 \$210 0 \$0			
		Completion	Reason(s):		1	0 \$0	CN Award Cost + Cont. \$196		
		4/5/2012		The cost estimate deviated from the actual cost due to competition among contractors.	· ·	50			
				Conductors.	NonContract:	\$0			
					Other:	\$0			
					Budget Transfer:	\$0			

(Dollars in Thousands)

County	Route	Job Number	SFY Award Date	Description of Improvement / Location	Estimate		Cost to Complete	Percent Difference
Lincoln	79	3P2171B	4/2011	Bridge improvements on Rte. 79 over Bob's Creek south of Winfield and on Old		\$330	<i>\$371</i>	12.42%
				Cap Aus Gris Road over Rte. 61 in Troy. Project involves bridges A3926 and A2606.	PE:	\$2	\$21	\$ Difference
				7.2000.	CE Inc:	\$21	\$7	\$41
					CN:	\$306	\$343	
		Completion			RW Inc:	\$0	\$0	
		2/6/2012	Reason(s):	The cost estimate deviated from the actual cost due to additional requirements	RW:	\$0	\$0	CN Award Cost + Cont.
		2, 3, 2312		after estimates were established, higher than expected design cost and changes made to project during construction.	Utilities:	\$0	\$0	\$328
					NonContract:	\$1	\$0	
					Other:		\$0	
					Budget Transfer:		\$0	
Lincoln	С	3L1100K	12/2010	Pavement treatment from 0.4 mile east of Rte. 61 to 0.3 mile east of Rte. 79 at		\$ 551	<i>\$470</i>	-14.70%
				Old Monroe. Let in required combination with 3L1100A, 3L1100B, 3L1100C, 3L1100D, 3L1100F, 3L1100G, 3L1100L, 3M0063, 3M0064 and 3M0065.	PE:	\$2	\$6	\$ Difference
				52.7005, 52.7000, 52.7000, 52.7000, 52.7000	CE Inc:	\$35	\$21	-\$81
					CN:	\$513	\$442	
		Completion			RW Inc:	\$0	\$0	
		4/5/2012	Reason(s):	The cost estimate deviated from the actual cost due to competition among	RW:	\$0	\$0	CN Award Cost + Cont.
		1,3,2012		contractors and lower than expected inspection costs.	Utilities:	\$0	\$0	\$395
					NonContract:	\$1	\$0	
					Other:		\$0	
					Budget Transfer:		\$0	
Lincoln	ММ	3L1100L	12/2010	Pavement treatment from Rte. C to end of state maintenance. Let in required		\$224	\$203	-9.38%
				combination with 3L1100A, 3L1100B, 3L1100C, 3L1100D, 3L1100F, 3L1100G, 3L1100K, 3M0063, 3M0064 and 3M0065.	PE:	\$2	\$5	\$ Difference
				3L1100K, 3M10003, 3M10004 and 3M10005.	CE Inc:	\$14	\$7	
					CN: RW Inc:	\$207 \$0	\$192 \$0	
		Completion	Reason(s):		RW:	\$0 \$0	\$0 \$0	CN Award
		4/5/2012		The project cost to complete was within +/- 10 percent of the estimate.	Utilities:	\$0	\$0	Cost + Cont.
					NonContract:	\$1	\$0	\$171
					Other:		\$0	
					Budget Transfer:		\$0	

Sep 27, 2012 **MoDOT** Page 14 of 132

County	Route	Job Number	SFY Award Date	Description of Improvement / Location	Estimate	Cost to Complete	Percent Difference
Lincoln	V	3L1100A	12/2010	Pavement treatment from Rte. 61 to Rte. W. Let in required combination with	\$292	<i>\$273</i>	-6.51%
				3L1100B, 3L1100C, 3L1100D, 3L1100F, 3L1100G, 3L1100K, 3L1100L, 3M0063, 3M0064 and 3M0065.	PE: \$6	\$0	\$ Difference
				SWOOD and SWOODS.	CE Inc: \$18	\$9	-\$19
					CN: \$267	\$264	
		Completion			RW Inc: \$0	\$0	
		4/5/2012	Reason(s):		RW: \$0	\$0	CN Award
		4/3/2012		The project cost to complete was within +/- 10 percent of the estimate.	Utilities: \$0	\$0	Cost + Cont. \$237
					NonContract: \$1	\$0	
					Other:	\$0	
					Budget Transfer:	\$0	
Lincoln	W	3B0801K	2/2011	Bridge improvements on Rte. W over Bryants Cr. in Lincoln Co., Rte. WW over	\$1,278	\$1,621	26.84%
				Mud Cr. in Pike Co., Rte. J over Ely Cr. and Rte. E over Malaruni Cr. in Ralls Co. Funded by GARVEE. Project involves bridges R0437, A0502, R0503, and K0443.	PE: \$65	\$0	\$ Difference
				Part of the Safe and Sound program.	CE Inc: \$78	\$275	\$343
					CN: \$1,132	\$1,345	
		Completion			RW Inc: \$2	\$0	
		6/20/2012	Reason(s):		RW: \$1	\$0	CN Award Cost + Cont.
		0/20/2012		The cost estimate deviated from the actual cost due to additional requirements after estimates were established and higher than expected inspection costs.	Utilities: \$0	\$0	\$1,404
				9	NonContract: \$0	\$0	
					Other:	\$0	
					Budget Transfer:	\$0	
Lincoln	ww	3L1100C	12/2010	Pavement treatment from Rte. J to end of state maintenance. Let in required	\$142	\$133	-6.34%
				combination with 3L1100A, 3L1100B, 3L1100D, 3L1100F, 3L1100G, 3L1100K,	PE: \$2	\$0	\$ Difference
				3L1100L, 3M0063, 3M0064 and 3M0065.	CE Inc: \$9	\$5	
					CN: \$130	\$128 \$0	
		Completion	Reason(s):		RW Inc: \$0 RW: \$0	\$0	CN Award
		4/5/2012		The project cost to complete was within +/- 10 percent of the estimate.	Utilities: \$0	\$0	Cost + Cont.
					NonContract: \$1	\$0	\$114
					Other:	\$0	
					Budget Transfer:	\$0	

(Dollars in Thousands)

County	Route	Job Number	SFY Award Date	Description of Improvement / Location	Estimate	Cost to Complete	Percent Difference
Marion	24	3P0752	0/0	Rehabilitate bridge on Quincy Bayview Bridge. Cost represents Missouri's share.	\$1,781	<i>\$1,774</i>	-0.39%
				Illinois will award in SFY 2009. Payback in SFY 2010. Project involves bridge A4274.	PE: \$3	\$0	\$ Difference
					CE Inc: \$0	\$0	-\$7
					CN: \$0	\$0	
		Completion			RW Inc: \$0	\$0	
		12/28/2011	Reason(s):		RW: \$0	\$0	CN Award
		12/20/2011		The project cost to complete was within +/- 10 percent of the estimate.	Utilities: \$0	\$0	Cost + Cont. \$0
					NonContract: \$1,778	\$1,774	
					Other:	\$0	
					Budget Transfer:	\$0	
Marion	24	3P2158	1/2010	Rehabilitate bridges over North Fabius River 0.9 mile north of Rte. 6 (near	\$2,860	\$2,386	-16.57%
				Taylor). *Economic Recovery Project*	PE: \$135	\$38	\$ Difference
					CE Inc: \$175	\$318	-\$474
					CN: \$2,546	\$2,030	
					RW Inc: \$0	\$0	
		Completion	Reason(s):	The cost estimate deviated from the actual cost due to competition among	RW: \$0	\$0	CN Award
		9/21/2011		contractors.	Utilities: \$0	\$0	Cost + Cont. \$1,893
					NonContract: \$4	\$0	\$1,033
					Other:	\$0	
					Budget Transfer:	\$0	
Marion	24	3P2180C	4/2011	Bridge improvements on Rte. 24/61 westbound lanes over North River near	\$72	\$ 59	-18.06%
				Palmyra. Project involves bridges A3869.	PE: \$3	\$3	\$ Difference
					CE Inc: \$4	\$9	
					CN: \$64	\$47	
		Completion	D (2)		RW Inc: \$0	\$0	CN Award
		4/5/2012	Reason(s):	The cost estimate deviated from the actual cost due to competition among contractors and changes made to project during construction.	RW: \$0	\$0	Cost + Cont.
				constructions and changes made to project during construction.	Utilities: \$0 NonContract: \$1	\$0 \$0	\$49
					Other:	\$0 \$0	
					Budget Transfer:	\$0 \$0	
						, -	

Sep 27, 2012 MoDOT Page 16 of 132

(Dollars in Thousands)

County	Route	Job Number	SFY Award Date	Description of Improvement / Location	Estimate		Cost to Complete	Percent Difference
Monroe	А	3B0801G	4/2011	Bridge improvements on Rte. A over Mid Fork Salt River, Rte. D over Long Branch		\$1,507	\$1,902	26.21%
				Creek in Monroe County and Rte. E over Youngs Creek in Audrain County. Funded by GARVEE. Project involves bridges R0468, T0916, and R0478. Part of	PE:	<i>\$79</i>	\$70	\$ Difference
				the Safe and Sound program.	CE Inc:	\$92	\$149	\$395
					CN:	\$1,336	\$1,683	
		Completion			RW Inc:	\$0	\$0	
		3/21/2012	Reason(s):		RW:	\$0	\$0	CN Award
				The cost estimate deviated from the actual cost due to redesigns, changes made to project during construction and higher than expected inspection costs.	Utilities:	\$0	\$0	Cost + Cont. \$1,610
					NonContract:	\$0	\$0	
					Other:		\$0	
					Budget Transfer:	•	\$0	
Montgomery	161	3L1100D	12/2010	Pavement treatment from Rte. 19 South junction in Montgomery City to Rte. I-70.		<i>\$327</i>	\$293	-10.40%
				Let in required combination with 3L1100A, 3L1100B, 3L1100C, 3L1100F, 3L1100G, 3L1100K, 3L1100L, 3M0063, 3M0064 and 3M0065.	PE:	\$6	\$1	\$ Difference
					CE Inc:	\$21	\$11	-\$34
					CN:	\$299	\$281	
		Completion			RW Inc:	\$0	\$0	
		· ·	/5/2012 Reason(s):	The cost estimate deviated from the actual cost due to competition among	RW:	\$0	\$0	CN Award
		17 37 2012		contractors and lower than expected engineering costs.	Utilities:	\$0	\$0	Cost + Cont. \$258
					NonContract:	\$1	\$0	
					Other:		\$0	
					Budget Transfer:		\$0	
Montgomery	СС	3S2165	12/2010	Bridge improvements over Elkhorn Creek 0.6 mile west of Rte. E. Project involves		\$ 605	\$492	-18.68%
				bridge N0312. Project funded by FHWA 2009 Highway Bridge Program.	PE:	\$64	\$39	\$ Difference -\$113
					CE Inc: CN:	\$35 \$506	\$33 \$419	-\$113
		Commission			RW Inc:	\$300 \$0	\$0	
		Completion	Reason(s):	The cost estimate deviated from the actual cost due to competition among contractors, lower than expected design costs and changes made to project	RW:	\$0	\$0	CN Award
		12/20/2011		during construction.	Utilities:	\$0	\$0	Cost + Cont. \$429
					NonContract:	\$0	\$0)
					Other: Budget Transfer:		\$0 \$0	
					Dauget Hallstel.		\$0	

 Sep 27, 2012
 MoDOT
 Page 17 of 132

(Dollars in Thousands)

County	Route	Job Number	SFY Award Date	Description of Improvement / Location	Estimate		Cost to Complete	Percent Difference
Montgomery	E	3L1100G	12/2010	Pavement treatment from Rte. DD to Rte. V in Bellflower. Let in required		\$143	<i>\$130</i>	-9.09%
				combination with 3L1100A, 3L1100B, 3L1100C, 3L1100D, 3L1100F, 3L1100K, 3L1100L, 3M0063, 3M0064 and 3M0065.	PE:	\$2	\$1	\$ Difference
				services, since of and since of	CE Inc:	\$9	\$6	-\$13
					CN:	\$131	\$123	
		Completion			RW Inc:	\$0	\$0	
		4/5/2012	Reason(s):		RW:	\$0	\$0	CN Award
		4/3/2012		The project cost to complete was within +/- 10 percent of the estimate.	Utilities:	\$0	\$0	Cost + Cont. \$112
					NonContract:	\$1	\$0	
					Other:		\$0	
					Budget Transfer:		\$0	
Montgomery	V	3L1100F	12/2010	Pavement treatment from Rte. 161 to Rte. E near Bellflower. Let in required		\$233	\$219	-6.01%
				combination with 3L1100A, 3L1100B, 3L1100C, 3L1100D, 3L1100G, 3L1100K, 3L1100L, 3M0063, 3M0064 and 3M0065.	PE:	\$2	\$1	\$ Difference
				SETTOOL, SINIOUS, SINIOUS and SINIOUS.	CE Inc:	\$15	<i>\$5</i>	-\$14
					CN:	\$215	\$213	
		Completion			RW Inc:	\$0	\$0	
		4/5/2012	Reason(s):		RW:	\$0	\$0	CN Award
		4/3/2012		The project cost to complete was within +/- 10 percent of the estimate.	Utilities:	\$0	\$0	Cost + Cont. \$196
					NonContract:	\$1	\$0	,
					Other:		\$0	
					Budget Transfer:		\$0	
Scotland	136	3B0801H	4/2011	Remove bridge on Bus. 136 over abandoned CB&Q railroad. Funded by GARVEE.		\$299	<i>\$317</i>	6.02%
				Project involves bridge L0130. Part of the Safe and Sound program.	PE:	\$21	\$68	\$ Difference
					CE Inc:	\$17	\$68	\$18
					CN: RW Inc:	\$245 \$3	\$181 \$0	
		Completion	Reason(s):		RW:	\$3 \$13	\$0 \$0	CN Award
		4/19/2012		The project cost to complete was within +/- 10 percent of the estimate.	Utilities:	\$0	<i>\$0</i>	Cost + Cont.
					NonContract:	\$0	\$0	\$193
					Other:		\$0	
					Budget Transfer:		\$0	

Sep 27, 2012 MoDOT Page 18 of 132

County	Route	Job Number	SFY Award Date	Description of Improvement / Location	Estimate	•	Cost to Complete	Percent Difference
Scotland	D	3B0803B	12/2010	Bridge painting on Rte. D over North Fork Middle Fabius River. Project involves		\$ 97	<i>\$117</i>	20.62%
				bridge N0465. Part of the Safe and Sound program. Funded by GARVEE.	PE:	\$2	\$0	\$ Difference
					CE Inc:	\$6	\$5	\$20
					CN:	\$89	\$112	
		Completion			RW Inc:	\$0	\$0	
		9/7/2011	Reason(s):	The cost estimate deviated from the actual cost due to recent changes in market	RW:	\$0	\$0	CN Award
		3///2011		prices for project components.	Utilities:	\$0	\$0	Cost + Cont. \$114
					NonContract:	\$0	\$0	,
					Other:		\$0	
					Budget Transfer	:	\$0	
Shelby	168	3L1111C	2/2011	Pavement improvements on Rte. 168 from Rte. 15 in Shelby County to Bus. 61 in		\$1,605	\$1,846	15.02%
				Palmyra in Marion County and on Rte. V from Rte. 6 in Marion County to Rte. 61 in Lewis County. Pavement treatment on Rte. V is an "add alternate".	PE:	\$2	\$2	\$ Difference
				in Lewis county. Favernent treatment on Rec. V is all add atternate.	CE Inc:	\$103	\$84	\$241
					CN:	\$1,499	\$1,760	
		Completion			RW Inc:	\$0	\$0	
		9/7/2011	Reason(s):	The cost estimate deviated from the actual cost due to performing project as an	RW:	\$0	\$0	CN Award
		9///2011		add alternate and changes made to project during construction.	Utilities:	\$0	\$0	Cost + Cont. \$1,695
					NonContract:	\$1	\$0	4 1,100
					Other:		\$0	
					Budget Transfer	:	\$0	
Shelby	36	3P0792B	6/2010	Pavement treatments on eastbound lanes from 1.7 miles west of Rte. Z (Shelby		\$3,691	\$3,321	-10.02%
				County) to 0.7 mile west of Bus. 36 West junction at Monroe City (Marion	PE:	\$3	\$68	\$ Difference
				County).	CE Inc:	\$237	\$163	
					CN: RW Inc:	\$3,450	\$3,090 \$0	
		Completion	Reason(s):		RW:	\$0 \$0	\$0 \$0	CN Award
		9/21/2011		The cost estimate deviated from the actual cost due to competition among contractors and lower than expected inspection costs.	Utilities:	<i>\$0</i>	\$0 \$0	Cost + Cont.
				contractors and tower trian expected inspection costs.	NonContract:	\$1	\$0	⊅3,00 3
					Other:		\$0	
					Budget Transfer	:	\$0	

(Dollars in Thousands)

County	Route	Job Number	SFY Award Date	Description of Improvement / Location	Estimate		Cost to Complete	Percent Difference
Various	Various	3P2203	0/0	Payback in SFY 2011 for on-call guardrail and guard cable repair at various		\$350	<i>\$350</i>	0.00%
				locations in the Northeast District. Transferring funds to operating budget.	PE:	\$0	\$0	\$ Difference
					CE Inc:	\$0	\$0	\$0
					CN:	\$0	\$0	
		Completion			RW Inc:	\$0	\$0	
		11/14/2011	Reason(s):	The project cost to complete was within +/- 10 percent of the estimate.	RW:	\$0	\$0	CN Award
		11/14/2011			Utilities:	\$0	\$0	Cost + Cont. \$0
					NonContract:	\$350	\$0	
					Other:		\$0	
					Budget Transfer:		\$350	
Cass	2	4B0803B	6/2010	Bridge painting on Rte. 2 over W Fork of South Grand Rvr. and over Poney Creek		\$ 579	\$446	-22.97%
				and S Fork of South Grand Rvr. on Rte. O. Project involves bridges A0627, A1391, N0777. Funded by GARVEE.	PE:	\$2	\$11	\$ Difference
				NO777. Fullded by GARVEE.	CE Inc:	<i>\$37</i>	\$14	-\$133
					CN:	\$540	\$421	
		Completion	8/18/2011 Reason(s):		RW Inc:	\$0	\$0	
				The cost estimate deviated from the actual cost due to competition among contractors and lower than expected inspection costs.	RW:	\$0	\$0	CN Award Cost + Cont. \$432
		8/18/2011			Utilities:	\$0	\$0	
					NonContract:	\$0	\$0	
					Other:		\$0	
					Budget Transfer:		\$0	
Cass	7	452344	6/2011	Upgrade traffic signal at Elm Street in Harrisonville.		<i>\$213</i>	\$234	9.86%
					PE:	\$2	\$3	\$ Difference
					CE Inc:	\$14	\$34	\$21
					CN:	\$197	\$198	
		Completion	Danas (a).	The ansiest costs consists were within 1/10 consists of the action to	RW Inc:	\$0	\$0	CN Award
		4/5/2012	Reason(s):	The project cost to complete was within +/- 10 percent of the estimate.	RW:	\$0 #0	\$0 #0	Cost + Cont.
					Utilities: NonContract:	\$0 \$0	\$0 \$0	<i>\$198</i>
					Other:	Þυ	\$0 \$0	
					Budget Transfer:		\$0 \$0	

 Sep 27, 2012
 MoDOT
 Page 20 of 132

County	Route	Job Number	SFY Award Date	Description of Improvement / Location	Estimate	Cost to Complete	Percent Difference
Clay	169	4P1602	12/2010	Pavement improvements on southbound lanes from south of Commercial St. to	\$1,192	<i>\$1,357</i>	13.84%
				north of I-435 and south of Northwest Cookingham to south of Barry Rd.	PE: \$57	\$54	\$ Difference
					CE Inc: \$73	\$74	\$165
					CN: \$1,062	\$1,230	
		Completion			RW Inc: \$0	\$0	
		5/18/2012	Reason(s):	The cost estimate deviated from the actual cost due to changing conditions after	RW: \$0	\$0	CN Award
		3/10/2012		the estimate was established.	Utilities: \$0	\$0	Cost + Cont. \$1,370
					NonContract: \$0	\$0	, ,,
					Other:	\$0	
					Budget Transfer:	\$0	
Clay	210	4P2317	12/2010	Repair slide within the limits of the I-435 interchange in Kansas City.	\$606	\$272	-55.12%
					PE: \$30	\$11	\$ Difference
					CE Inc: \$37	\$26	-\$334
					CN: \$539	\$235	
		Camaniatian			RW Inc: \$0	\$0	
		Completion	Reason(s):	The cost estimate deviated from the actual cost due to practical design after the project was programmed.	RW: \$0	\$0	CN Award
		10/5/2011		project was programmed.	Utilities: \$0	\$0	Cost + Cont. \$240
					NonContract: \$0	\$0	4270
					Other:	\$0	
					Budget Transfer:	\$0	
Clay	269	4U1303E	6/2010	Bridge repairs on the Chouteau Bridge. Funding from unobligated Federal	\$2,078	<i>\$1,457</i>	-29.88%
				Earmark balance.	PE: \$7	\$258	\$ Difference
					CE Inc: \$133	\$42	\$621
					CN: \$1,938	\$1,157	
		Completion	Reason(s):	The cost estimate deviated from the actual cost due to changing conditions after	RW Inc: \$0 RW: \$0	\$0 \$0	CN Award
		12/7/2011	iveasoni(s).	the estimate was established.	Utilities: \$0	\$0 \$0	Cost + Cont.
					NonContract: \$0	\$0	\$1,162
					Other:	\$0	
					Budget Transfer:	\$0	

(Dollars in Thousands)

County	Route	Job Number	SFY Award Date	Description of Improvement / Location	Estimate	Cost to Complete	Percent Difference
Clay	269	4U1303F	6/2010	Bicycle/pedestrian improvements on the Chouteau bridge. Involves bridge	\$2,830	<i>\$1,702</i>	-39.86%
				A5817. TEA-21 Earmark for up to \$4.7 million. Will be let in combination with 4U1303E.	PE: \$194	\$2	\$ Difference
				4013032.	CE Inc: \$165	\$82	-\$1128
					CN: \$2,471	\$1,617	
		Completion			RW Inc: \$0	\$0	
		12/7/2011	Reason(s):	The cost estimate deviated from the actual cost due to changing conditions after	RW: \$0	\$0	CN Award
		12///2011		the estimate was established and lower than expected engineering costs.	Utilities: \$0	\$0	Cost + Cont. \$1,658
					NonContract: \$0	\$0	41,020
					Other:	\$0	
					Budget Transfer:	\$0	
Clay	69	4P1393	5/2007	Mill and resurface, rehabilitate bridges and add safety enhancements from I-35	\$ 5,443	\$7,034	29.23%
				west junction to Platte County line. Project involves bridges L757 and L758.	PE: \$384	\$332	\$ Difference
					CE Inc: \$325	\$461	\$1591
					CN: \$4,734	\$6,240	
					RW Inc: \$0	\$0	
		Completion	Reason(s):	The cost estimate deviated from the actual cost due to changes made to project	RW: \$0	\$0	CN Award
		9/7/2011		during construction and conditions deteriorating faster than expected.	Utilities: \$0	\$0	Cost + Cont. \$5,247
					NonContract: \$0	\$0	<i>⊅5,24/</i>
					Other:	\$1	
					Budget Transfer:	\$0	
Clay	69	4P2000	5/2007	Relocate water line under pavement from Highland to North Oak in the City of	\$2,475	\$2,720	9.90%
0.0)		2000	3,200,	Kansas City. To be paid for by the City of Kansas City.	PE: \$0	\$0	\$ Difference
					CE Inc: \$0	\$200	\$245
					CN: \$2,475	\$2,521	
		Completion	Decem(s):		RW Inc: \$0	\$0	CN Award
		9/7/2011	Reason(s):	The project cost to complete was within +/- 10 percent of the estimate.	RW: \$0 Utilities: \$0	\$0 \$0	Cost + Cont.
					NonContract: \$0	\$0 \$0	\$2,739
					Other:	\$0	
					Budget Transfer:	\$0	

Sep 27, 2012 MoDOT Page 22 of 132

County	Route	Job Number	SFY Award Date	Description of Improvement / Location	Estimate		Cost to Complete	Percent Difference
Clay	69	4S1727	5/2007	Geometric improvements, signal upgrades and median improvements in select		\$564	\$ 581	3.01%
				locations from I-35 west junction to Platte County line. To be let in combination with 4P1393.	PE:	\$10	\$1	\$ Difference
				mar ii 1333.	CE Inc:	\$36	\$142	\$17
					CN:	\$518	\$439	
		Completion			RW Inc:	\$0	\$0	
		9/7/2011	Reason(s):	The contract of the contract o	RW:	\$0	\$0	CN Award Cost + Cont.
		3,7,2011		The project cost to complete was within +/- 10 percent of the estimate.	Utilities:	\$0	\$0	\$392
					NonContract:	\$0	\$0	
					Other:		\$0	
					Budget Transfer:		\$0	
Clay	9	451921	12/2009	Rehabilitate Heart of America bridge structure over the Missouri River, including	\$.	7,860	<i>\$3,887</i>	-50.55%
				addition of a bicycle & pedestrian facility. (Balance of project being funded by other sources; total project costs are \$7.1 million) *Economic Recovery Project*	PE:	\$219	\$581	\$ Difference
				other sources, total project costs are \$7.1 million, 2 continue receivery respect	CE Inc:	\$492	\$338	-\$3973
					CN: \$	7,148	\$2,968	
		Completion			RW Inc:	\$1	\$0	
		2/21/2012	Reason(s):	The cost estimate deviated from the actual cost due to competition among	RW:	\$0	\$0	CN Award
		2/21/2012		contractors and recent changes in market prices for project components.	Utilities:	\$0	\$0	Cost + Cont. \$3,006
					NonContract:	\$0	\$0	
					Other:		\$0	
					Budget Transfer:		\$0	
Clay	СС	4B0803	5/2010	Bridge painting on Rte. CC in Clay Co. over Clear Cr., on Rtes. V and E in Platte Co.		\$668	<i>\$503</i>	-24.70%
				over Jordan Branch and Platte Rvr., and Rte. H in Ray Co. over Willow Cr. Project	PE:	\$2	\$28	\$ Difference
				involves bridges N0711, A0525, N0713, T0575. Part of the Safe and Sound program.	CE Inc:	\$42	\$83	
				program.		\$624	\$392	
		Completion	Reason(s):		RW Inc: RW:	\$0 \$0	\$0 \$0	CN Award
		2/21/2012		The cost estimate deviated from the actual cost due to performing projects in	Utilities:	\$0	\$0 \$0	Cost + Cont.
				combination.	NonContract:	\$0	\$0	\$351
					Other:		\$0	
					Budget Transfer:		\$0	

(Dollars in Thousands)

County	Route	Job Number	SFY Award Date	Description of Improvement / Location	Estimate	:	Cost to Complete	Percent Difference
Jackson	150	4B0802G	5/2011	Bridge improvements on Rte. 150 over East Branch Big Creek and Rte. 7 over Big		\$1,403	<i>\$951</i>	-32.22%
				Rock Creek. Funded by GARVEE. Project involves bridges A2262 and A2447. Part of the Safe and Sound program.	PE:	\$74	\$36	\$ Difference
				of the safe and sound program.	CE Inc:	\$85	\$39	-\$452
					CN:	\$1,244	\$877	
		Completion			RW Inc:	\$0	\$0	
		Completion 4/5/2012	Reason(s):	The cost estimate deviated from the actual cost due to competition among	RW:	\$0	\$0	CN Award
		4/5/2012		contractors, lower than expected engineering costs and changes made to project during construction.	Utilities:	\$0	\$0	Cost + Cont. \$922
				during construction.	NonContract:	\$0	\$0	¥322
					Other:		\$0	
					Budget Transfer.		\$0	
Jackson 2	24	4P1364	4/2008	Replace bridge over Missouri Pacific Railroad between Overton Avenue and	-	\$8,167	\$8,849	8.35%
				Huttig Avenue in Independence. Project involves bridge K0462. Cost	PE:	\$1,000	\$728	\$ Difference
				participation with the City of Independence.	CE Inc:	\$395	\$681	\$682
					CN:	\$5,752	\$6,749	
					RW Inc:	\$61	\$97	
		Completion	Reason(s):		RW:	\$779	\$494	CN Award
		8/18/2011		The project cost to complete was within +/- 10 percent of the estimate.	Utilities:	\$179	\$100	Cost + Cont.
					NonContract:	\$1	\$0	\$6,727
					Other:	**	\$0	
					Budget Transfer.		\$0	
Jackson 4	435	4Q1768B	6/2010	Intelligent Transportation System (ITS) expansion on I-435 in Jackson and Clay	zuaget rransrer.	\$2,024	<i>\$1,593</i>	-21.29%
Jackson	433	4Q1700b	0/2010	counties.	PE:	\$2,024 \$2	\$1,393 \$14	\$ Difference
					CE Inc:	\$130	\$189	-\$431
					CN:	\$1,892	\$1,369	
		Completion	_ ,		RW Inc:	\$0	\$0	CN Award
		6/20/2012	Reason(s):	The cost estimate deviated from the actual cost due to changing conditions after the estimate was established.	RW: Utilities:	\$0 \$0	\$0 \$0	Cost + Cont.
				are estimate was established.	NonContract:	\$0 \$0	\$0 \$21	\$1,210
					Other:	Ψ0	\$0	
					Budget Transfer.	:	\$0	

Sep 27, 2012 MoDOT Page 24 of 132

County	Route	Job Number	SFY Award Date	Description of Improvement / Location	Estimate	Cost to Complete	Percent Difference
Jackson	470	4I1571B	10/2006	ITS Deployment on I-470 from Hillcrest Road to Colbern Road and on US-71 from	\$1,307	\$964	-26.24%
				Red Bridge Road to Main Street. Let in required combination with 410766N, 410766Q, 4P1577 and 411714.	PE: \$0	\$0	\$ Difference
				increase, in terrain and in the	CE Inc: \$67	\$125	-\$343
					CN: \$982	\$830	
		Completion			RW Inc: \$0	\$0	
		7/21/2011	Reason(s):	The cost estimate deviated from the actual cost due to lower than expected non-	RW: \$0	\$0	CN Award Cost + Cont.
		.,		contractual costs, changing conditions after the estimate was established and changes made to project during construction.	Utilities: \$0	\$0	\$876
					NonContract: \$258	\$9	
					Other:	\$0	
					Budget Transfer:	\$0	
Jackson	470	4I1641D	8/2008	Construct a half diamond interchange at Blue Parkway and install a collector	\$25,960	\$31,996	23.25%
				distributor lane on EB I-470 and WB I-470. This project represents the 2nd phase of construction at this interchange and is an Innovative Finance Program project	PE: \$101	\$106	\$ Difference
				with the City of Lee's Summit.	CE Inc: \$1,555	\$1,486	\$6036
					CN: \$22,656	\$26,846	
		Completion			RW Inc: \$15	\$28	
		4/19/2012	Reason(s):	The early articular decision of force the early least due to the entire conditions of the	RW: \$1,495	\$3,024	CN Award Cost + Cont.
		., ., ., .		The cost estimate deviated from the actual cost due to changing conditions after the estimate was established and higher than expected right of way costs.	Utilities: \$138	\$343	\$27,443
					NonContract: \$0	\$0	
					Other:	\$164	
					Budget Transfer:	\$0	
Jackson	470	411650	10/2008	Construct a new interchange at Strother Road and improvements including	<i>\$21,176</i>	<i>\$16,348</i>	-22.80%
				auxiliary lanes on I-470. Funded by TDD, Lee's Summit and federal funds. MoDOT's contribution for project capped at obligation limitation of federal	PE: \$1,800	\$25	\$ Difference
				funds. Earmarks MO031 and MO144.	CE Inc: \$1,153	\$1,162	-\$4828
					CN: \$16,794 RW Inc: \$0	\$15,148 \$9	
		Completion	Reason(s):		RW: \$924	\$3	CN Award
		6/6/2012		The cost estimate deviated from the actual cost due to competition among	Utilities: \$503	\$0	Cost + Cont. \$14,668
				contractors and lower than expected design, right of way and utility costs.	NonContract: \$2	\$0	φ1 4 ,000
					Other:	\$1	
					Budget Transfer:	\$0	

(Dollars in Thousands)

County	Route	Job Number	SFY Award Date	Description of Improvement / Location	Estimate	Cost to Complete	Percent Difference
Jackson	470	411714	10/2006	Rehabilitate Hillcrest Road bridge over I-470. Project involves bridge A2199. To	\$99.	\$700	-29.93%
				be let in combination with 410766N, 4P1577, and 4I1571B.	PE: \$12.	\$15	\$ Difference
					CE Inc: \$50	\$22	-\$299
					CN: \$81	\$663	
		Completion			RW Inc: \$6	\$0	
		7/21/2011	Reason(s):	The cost estimate deviated from the actual cost due to performing projects in	RW: \$6	\$0	CN Award Cost + Cont.
		7,21,2011		combination and lower than expected engineering costs.	Utilities: \$6	\$0	\$679
					NonContract: \$6	\$0	
					Other:	\$0	
					Budget Transfer:	\$0	
Jackson	470	412341	7/2010	Repair wall and pavement failure at I-435 within the Three Trails Memorial	\$5,45	\$6,331	16.17%
				Crossing.	PE: \$6	\$588	\$ Difference
					CE Inc: \$350	\$75	\$881
					CN: \$5,100	\$5,669	
		Completion			RW Inc: \$6	\$0	
		9/7/2011	Reason(s):	The cost estimate deviated from the actual cost due to higher than expected design cost, additional requirements after estimates were established and	RW: \$6	\$0	CN Award Cost + Cont.
		3///2011		utilizing incentives/disincentives with the contract.	Utilities: \$6	\$0	\$5,566
					NonContract: \$6	\$0	
					Other:	\$0	
					Budget Transfer:	\$0	
Jackson	470	4Q1769C	12/2010	Intelligent Transportation System (ITS) expansion of dynamic message sign	\$1,03	\$1,302	25.43%
				boards and cameras along I-470 from Raytown Road to Rte. 40 and along Rte. 50 from I-470 to 3rd Street.	PE: \$.		\$ Difference \$264
				Holl 1-4/0 to 3rd 3treet.	CE Inc: \$6. CN: \$96.		<u> \$264</u>
					RW Inc: \$965		
		Completion	Reason(s):	The cost estimate deviated from the actual cost due to changes made to project	RW: \$6		CN Award
		6/6/2012		during construction, recent changes in market prices for project components and	Utilities: \$6		Cost + Cont. \$997
				higher than expected engineering costs.	NonContract: \$6		4551
					Other:	\$0	
					Budget Transfer:	\$0	

Sep 27, 2012 MoDOT Page 26 of 132

County	Route	Job Number	SFY Award Date	Description of Improvement / Location	Estimate	Cost to Complete	Percent Difference
Jackson	50	4P1959	5/2011	Intersection improvements at Harris Road, Buckner Tarsney Road, Hutt/Lone	\$1,838	<i>\$1,655</i>	-9.96%
				Jack Road, Lee's Summit Road, Rte. F, and Sam Moore Road near Lee's Summit. \$1,524,000 from Repeat Offender funds.	PE: \$177	\$180	\$ Difference
				41,52 1,000 from Repeat Offender famas.	CE Inc: \$107	\$83	-\$183
					CN: \$1,554	<i>\$1,379</i>	
		Completion			RW Inc: \$0	\$0	
		6/20/2012	Reason(s):		RW: \$0	\$0	CN Award
		0/20/2012		The project cost to complete was within +/- 10 percent of the estimate.	Utilities: \$0	\$0	Cost + Cont. \$1,445
					NonContract: \$0	\$13	
					Other:	\$0	
					Budget Transfer:	\$0	
Jackson	7	452162	11/2010	Pavement improvements from south of Rte. 40 to Moreland School Road in Blue	\$954	\$826	-13.42%
				Springs.	PE: \$29	\$16	\$ Difference
					CE Inc: \$59	\$84	-\$128
					CN: \$866	<i>\$727</i>	
		Completion			RW Inc: \$0	\$0	
		4/5/2012	Reason(s):	The cost estimate deviated from the actual cost due to recent changes in market	RW: \$0	\$0	CN Award
		4/3/2012		prices for project components.	Utilities: \$0	\$0	Cost + Cont. \$714
					NonContract: \$0	\$0	
					Other:	\$0	
					Budget Transfer:	\$0	
Jackson	7	452325	11/2010	Pavement improvements from Moreland School Road to Wyatt Road in Blue	\$1,073	\$500	-53.40%
				Springs.	PE: \$15	\$0	\$ Difference
					CE Inc: \$68	\$24	
					CN: \$990	\$475	
		Completion	Reason(s):	The cost estimate deviated from the actual cost due to changing conditions after	RW Inc: \$0 RW: \$0	\$0 \$0	CN Award
		4/5/2012	reason(s).	the estimate was established, lower than expected engineering costs and changes	Utilities: \$0	\$0 \$0	Cost + Cont.
				made to project during construction.	NonContract: \$0	\$0	\$526
					Other:	\$0	
					Budget Transfer:	\$0	

(Dollars in Thousands)

County	Route	Job Number	SFY Award Date	Description of Improvement / Location	Estimat	e	Cost to Complete	Percent Difference
Jackson	70	411402	12/2007	Replace bridge and interchange improvements at Noland Road in the City of		<i>\$13,734</i>	\$13,008	-5.29%
				Independence. Project involves bridge L0976R.	PE:	\$1,774	\$2,110	\$ Difference
					CE Inc:	<i>\$721</i>	\$481	-\$726
					CN:	\$10,505	\$10,355	
		Completion			RW Inc:	\$47	\$0	
		Completion 1/5/2012	Reason(s):	The project cost to complete was within +/- 10 percent of the estimate.	RW:	\$353	\$0	CN Award
		1/5/2012		The project cost to complete was within 17 To percent of the estimate.	Utilities:	\$334	\$0	Cost + Cont. \$9,470
					NonContract:	\$0	\$0	\$3,470
					Other:		\$62	
					Budget Transfei		\$0	
Jackson	70	4I1916B	9/2010	Bridge improvements at the Manchester Bridge over the Big Blue River in Kansas	_	<i>\$1,268</i>	\$774	-38.96%
				City. Project involves bridge L0967.	PE:	\$86	\$0	\$ Difference
					CE Inc:	\$76	\$62	-\$494
					CN:	\$1,104	\$713	
			uplation		RW Inc:	\$1,104	\$0	
		Completion	Reason(s):	The cost estimate deviated from the actual cost due to changing conditions after	RW:	\$0 \$0	\$0 \$0	CN Award
		3/21/2012	110000111071	the estimate was established, changes made to project during construction and lower than expected engineering costs.	Utilities:			Cost + Cont.
				tower than expected engineering costs.		<i>\$0</i>	\$0	\$810
					NonContract:	\$2	\$0	
					Other:		\$0	
					Budget Transfer		\$0	
Jackson	70	4I1916C	9/2010	On-call bridge repairs at the Manchester Bridge over the Big Blue River in Kansas City. Project involves bridge L0967.		\$399	\$326	<u>-18.30%</u>
				City. Project involves bridge 10967.	PE: CE Inc:	\$25 \$24	\$1 \$6	\$ Difference -\$73
					CE INC:	\$24 \$350	\$6 \$319	
		C			RW Inc:	\$0	\$0	
		Completion	Reason(s):	The cost estimate deviated from the actual cost due to this being an on-call	RW:	\$0	\$0	CN Award
		1/5/2012		repair project. The need for repairs was not as high as estimated.	Utilities:	\$0	\$0	Cost + Cont. \$537
					NonContract:	\$0	\$0	1664
					Other:		\$0	
					Budget Transfer	7	\$0	

Sep 27, 2012 MoDOT Page 28 of 132

			(2)	ulais III THUUSAN			
County	Route	Job Number	SFY Award Date	Description of Improvement / Location	Estimate	Cost to Complete	Percent Difference
Jackson	71	4B0802D	8/2011	Bridge improvements on Rte. 71 in Grandview. Funded by GARVEE. Project	\$690	\$485	-29.71%
				involves bridge H0595. Part of the Safe and Sound program.	PE: \$36	\$65	\$ Difference
					CE Inc: \$42	\$54	-\$205
					CN: \$612	\$366	
		Completion			RW Inc: \$0	\$0	
		5/4/2012	Reason(s):	The cost estimate deviated from the actual cost due to competition among	RW: \$0	\$0	CN Award Cost + Cont.
		37 17 2012		contractors.	Utilities: \$0	\$0	\$378
					NonContract: \$0	\$0	
					Other:	\$0	
					Budget Transfer:	\$0	
ackson	71	410766N	10/2006	Rebuild US 71 from Red Bridge Rd. south to Blue Ridge Blvd., complete ramp	\$23,834	\$28,739	20.58%
				from EB I-435 to NB US 71, new US 71 pavement from Rte. W to 0.1 mile south of I-470. Project involves bridges L998 and A6259. Let in combination with 410766Q,	PE: \$20	\$87	\$ Difference
			4P1577, 4l1714, and 4l1571B.	CE Inc: \$1,529	\$1,418	\$4905	
					CN: \$22,285	\$27,206	
		Completion _		RW Inc: \$0	\$0		
		7/21/2011 Reason(s):	son(s): The cost estimate deviated from the actual cost due to changing conditions after	RW: \$0	\$0	CN Award Cost + Cont.	
				the estimate was established.	Utilities: \$0	\$14	\$29,134
					NonContract: \$0	\$0	
					Other:	\$14	
					Budget Transfer:	\$0	
ackson	71	410766Q	10/2006	Widening Longview Road and adding Round-a-bout at Hickman Mills Road. To be	\$1,256	\$2,185	73.96%
				let in required combination with 4I0766N, 4P1577, 4I1714, and 4I1571B.	PE: \$0	\$0	\$ Difference \$929
					CE Inc: \$81 CN: \$1,175	\$134 \$2,051	<u> </u>
					RW Inc: \$0	\$2,031	
		Completion	Reason(s):	The cost estimate deviated from the actual cost due to changing conditions after	RW: \$0	\$0	CN Award
		7/21/2011		the estimate was established.	Utilities: \$0	\$0	Cost + Cont. \$2,135
					NonContract: \$0	\$0	0 \$2,133
					Other:	\$0	
					Budget Transfer:	\$0	

(Dollars in Thousands)

County	Route	Job Number	SFY Award Date	Description of Improvement / Location	Estimate		Cost to Complete	Percent Difference
Jackson	71	4P1577	10/2006	Resurface roadway and rehabilitate bridges from 87th Street (beginning of Bruce		\$840	<i>\$722</i>	-14.05%
				R Watkins Drive) to the bridge over Rte. W. Project involves bridge L842. To be let in combination with 410766N, 410766Q, 411714, and 411571B.	PE:	\$242	\$56	\$ Difference
				term combination with no your, no young, my m, and my m.	CE Inc:	\$38	\$20	-\$118
					CN:	\$560	\$646	
		Completion			RW Inc:	\$0	\$0	
		7/21/2011	Reason(s):	The cost estimate deviated from the actual cost due to lower than expected	RW:	\$0	\$0	CN Award
		772172011		engineering costs.	Utilities:	\$0	\$0	Cost + Cont. \$640
					NonContract:	\$0	\$0	
					Other:		\$0	
					Budget Transfer:		\$0	
Jackson	OLD 50	4P2211	2/2010	Complete diamond interchange at Bynum Rd. (Balance of project being funded		\$ 9,127	\$ 6,025	-33.99%
				by other sources; total project costs are \$7.4 million) *Economic Recovery Project*	PE:	\$15	\$431	\$ Difference
				Tioject .	CE Inc:	\$505	\$407	-\$3102
					CN:	\$8,553	\$5,186	
		Completion			RW Inc:	\$0	\$0	
		12/20/2011	Reason(s):	The cost estimate deviated from the actual cost due to competition among	RW:	\$0	\$0	CN Award Cost + Cont.
		12/20/2011		contractors.	Utilities:	\$54	\$0	\$5,317
					NonContract:	\$0	\$1	
					Other:		\$0	
					Budget Transfer:		\$0	
Jackson	RA	452272	4/2010	Thin pavement treatments from Todd George Road to Ranson Road in the City of		\$100	\$111	11.00%
				Lee's Summit.	PE:	\$2	\$0	\$ Difference
					CE Inc:	\$6	\$9	<u>\$11</u>
					CN:	\$86	\$102	
		Completion	Reason(s):	The cost estimate deviated from the actual cost due to changes made to project	RW Inc: RW:	\$0 \$0	\$0 \$0	CN Award
		4/19/2012	1.00011(3).	during construction.	Utilities:	\$0 \$0	\$0 \$0	Cost + Cont.
				_	NonContract:	<i>\$6</i>	\$0	\$85
					Other:		\$0	
					Budget Transfer:		\$0	

Sep 27, 2012 MoDOT Page 30 of 132

County	Route	Job Number	SFY Award Date	Description of Improvement / Location	Estimate		Cost to Complete	Percent Difference
Jackson	w	4B0802F	1/2010	Bridge rehabilitation on Rte. W over Union Pacific railroad. Funded by GARVEE.		\$1,541	<i>\$1,791</i>	16.22%
				Project involves twin bridges A2350. Part of the Safe and Sound program. Project to be let in combination with 4B0802F.	PE:	\$106	\$54	\$ Difference
				Troject to be let in combination that 1900021.	CE Inc:	\$92	\$124	\$250
					CN:	\$1,343	\$1,613	
		Completion			RW Inc:	\$0	\$0	
		6/6/2012	Reason(s):	The cost estimate deviated from the actual cost due to recent changes in market	RW:	\$0	\$0	CN Award
		0/0/2012		prices for project components, changes made to project during construction and higher than expected inspection costs.	Utilities:	\$0	\$0	Cost + Cont. \$1,518
				inglet that expected inspection costs.	NonContract:	\$0	\$0	
					Other:		\$0	
					Budget Transfer:		\$0	
Jackson	W	4P2272	1/2010	Bridge improvements over Blue River. Project involves bridge A2351. Project will		\$2,374	\$2,311	-2.65%
				be let in combination with 4B0802F.	PE:	\$237	\$32	\$ Difference
					CE Inc:	\$137	\$103	-\$63
					CN:	\$2,000	\$2,176	
		Completion			RW Inc:	\$0	\$0	
		6/6/2012	Reason(s):	The project cost to complete was within +/- 10 percent of the estimate.	RW:	\$0	\$0	CN Award
		0/0/2012			Utilities:	\$0	\$0	Cost + Cont. \$1,931
					NonContract:	\$0	\$0	
					Other:		\$0	
					Budget Transfer:		\$0	
Johnson	13	4P1138B	12/2008	Two-lane relocation on four-lane right of way from 0.6 mile north of Rte. 50 to	\$.	20,847	\$21,859	4.85%
				south of Rte. DD. Project to be let in required combination with 4P1138C.	PE:	\$2,300	\$1,530	\$ Difference
					CE Inc:	\$965	\$1,383	\$1012
					CN: \$	14,068 \$87	<i>\$15,292</i> <i>\$136</i>	
		Completion	Reason(s):			\$07 \$1,822	\$136 \$3,370	CN Award
		5/18/2012		The project cost to complete was within +/- 10 percent of the estimate.		\$1,603	\$148	Cost + Cont.
					NonContract:	\$2	\$0	\$15,829
					Other:		\$0	
					Budget Transfer:		\$0	

(Dollars in Thousands)

County	Route	Job Number	SFY Award Date	Description of Improvement / Location	Estimate	Cost to Complete	Percent Difference
Johnson	13	4P1138C	12/2008	Two lane roadway on four lanes of right of way from south of Rte. DD to north of	\$19,562	\$18,174	-7.10%
				Rte. Y south of Warrensburg. \$10 million in additional funds from SAFETEA-LU. \$2.205 million will be paid for by Federal Earmark #MO 204.	PE: \$1,076	\$178	\$ Difference
				\$2.205 million will be paid for by rederal Earmank #MO 204.	CE Inc: \$890	\$883	-\$1388
					CN: \$12,973	\$11,989	
		Completion			RW Inc: \$236	\$410	
		5/18/2012	Reason(s):		RW: \$2,726	\$2,538	CN Award Cost + Cont.
		37 107 2012		The project cost to complete was within +/- 10 percent of the estimate.	Utilities: \$1,659	\$1,046	\$11,855
					NonContract: \$2	\$0	
					Other:	\$1,130	
					Budget Transfer:	\$0	
Johnson	50	4P1969	5/2011	Intersection improvements at the intersections of Rtes. W and Z, Rte. 131, and	\$1,391	\$1,300	-6.54%
				County Road 1601. \$1,176,000 from Repeat Offender funds.	PE: \$109	\$99	\$ Difference
					CE Inc: \$82	\$76	-\$91
					CN: \$1,200	\$1,124	
		Completion			RW Inc: \$0	\$0	
		6/20/2012	Reason(s):	The project cost to complete was within +/- 10 percent of the estimate.	RW: \$0	\$0	CN Award
		0/20/2012			Utilities: \$0	\$0	Cost + Cont. \$1,106
					NonContract: \$0	\$0	
					Other:	\$0	
					Budget Transfer:	\$0	
Lafayette	13	4B0801N	7/2010	Bridge improvements on Rte. 13 over Davis Creek, and Rte. O over KCS Railroad.	\$2,010	\$1,588	-21.00%
				Funded by GARVEE. Project involves bridges G0818 and A0660. Part of the Safe and Sound program.	PE: \$72	\$94	\$ Difference
				and Sound program.	CE Inc: \$124	\$166	
					CN: \$1,814 RW Inc: \$0	\$1,328 \$0	
		Completion	Reason(s):	The goat estimate deviated from the actual and due to accurately	RW: \$0	\$0	CN Award
		9/21/2011		The cost estimate deviated from the actual cost due to competition among contractors.	Utilities: \$0	\$0	Cost + Cont. \$1,316
				55.13.33.53.53	NonContract: \$0	\$0	νι,υ
					Other:	\$0	
					Budget Transfer:	\$0	

Sep 27, 2012 MoDOT Page 32 of 132

County	Route	Job Number	SFY Award Date	Description of Improvement / Location	Estimate		Cost to Complete	Percent Difference
Lafayette	13	4P2172	5/2011	Pavement improvements from Rte. 24 to the Lexington city limits.		<i>\$163</i>	\$228	39.88%
					PE:	\$12	\$12	\$ Difference
					CE Inc:	\$0	\$60	\$65
					CN:	\$151	<i>\$156</i>	
		Completion			RW Inc:	\$0	\$0	
		4/5/2012	Reason(s):	The cost estimate deviated from the actual cost due to higher than expected inspection costs and changing conditions after the estimate was established.	RW:	\$0	\$0	CN Award
		4/3/2012			Utilities:	\$0	\$0	Cost + Cont. \$188
					NonContract:	\$0	\$0	
					Other:		\$0	
					Budget Transfer:		\$0	
Lafayette	13	4P2172B	5/2011	Pavement improvements from the Lexington city limits to 1.3 miles east of Rte. E.		\$262	\$281	7.25%
					PE:	\$3	\$8	\$ Difference
					CE Inc:	\$0	\$14	\$ 19
					CN:	\$259	\$259	
		Completion			RW Inc:	\$0	\$0	
		4/5/2012	Reason(s):	The project cost to complete was within +/- 10 percent of the estimate.	RW:	\$0	\$0	CN Award Cost + Cont. \$255
		4/3/2012			Utilities:	\$0	\$0	
					NonContract:	\$0	\$0	
					Other:		\$0	
					Budget Transfer:		\$0	
Lafayette	24	4B0801O	4/2011	Bridge improvements on Rte. 24 over Big Sni-A-Bar Creek and Little Sni-A-Bar		\$2,777	\$2,082	-25.03%
				Creek. Project involves bridges L0610 and L0597. Funded by GARVEE. Part of the	PE:	\$99	\$10	\$ Difference
				Safe and Sound program.	CE Inc:	\$172	\$172	
					CN: RW Inc:	\$2,506 \$0	\$1,900 \$0	
		Completion	Reason(s):	The cost estimate deviated from the actual cost due to performing projects in	RW:	\$0	<i>\$0</i>	CN Award
		5/18/2012		combination, competition among contractors and lower than expected design	Utilities:	\$0	\$0	Cost + Cont. \$1,927
				costs.	NonContract:	\$0 \$0	۱,32/	
					Other:		\$0	
					Budget Transfer:		\$0	

(Dollars in Thousands)

County	Route	Job Number	SFY Award Date	Description of Improvement / Location	Estimate	Cost to Complete	Percent Difference
Pettis	65	5B0801O	11/2009	Bridge rehabilitation on Rte. 65 over Heaths Creek and Cedar Creek. Project	\$3,0	2 \$1,995	-35.48%
				funded by GARVEE. Project involves bridges A2294 & A0812 (twin bridges) and A0811. Part of the Safe and Sound program.	PE: \$2	\$110	\$ Difference
				7.0011. Factor the safe and sound programs	CE Inc: \$1	\$79	-\$1097
					CN: \$2,6	\$1,807	
		Completion			RW Inc:	50 \$0	
		7/6/2011	Reason(s):	The cost estimate deviated from the actual cost due to competition among	RW:	50 \$0	CN Award
		77072011		contractors and lower than expected engineering costs.	Utilities:	50 \$0	Cost + Cont. \$1,853
					NonContract:	50 \$0	
					Other:	\$0	
					Budget Transfer:	\$0	
Platte	29	4Q1767B	7/2009	ITS expansion at various locations on I-29 and I-35 and I-435 in Kansas City.	\$2,3	9 \$3,186	37.98%
					PE: \$	55 \$0	\$ Difference
					CE Inc: \$1	\$96	\$877
					CN: \$2,1	90 \$2,238	
		Completion		The control of the late of the	RW Inc:	50 \$0	
		1/5/2012	Reason(s):	The cost estimate deviated from the actual cost due to higher than expected non-contractual costs and changes made to project during construction.	RW:	50 \$0	CN Award Cost + Cont.
		17372012		, , , , , , , , , , , , , , , , , , ,	Utilities:	50 \$0	\$1,789
					NonContract:	50 \$841	
					Other:	\$11	
					Budget Transfer:	\$0	
Platte	45	4P1567	9/2008	Construct a roundabout to relocate Rte. K and Union Chapel Road 600 feet west	\$6,7	95 \$7,308	7.55%
				of the intersection of existing Rte. 45 and Rte. K near the City of Parkville.	PE: \$7		\$ Difference
					CE Inc: \$2		<u>\$513</u>
					CN: \$4,0 RW Inc: \$		
		Completion	Reason(s):		RW: \$3		CN Award
		10/20/2011		The project cost to complete was within +/- 10 percent of the estimate.	Utilities: \$1,2		Cost + Cont. \$3,574
					NonContract:	52 \$1	Ψ,3,7/4
					Other:	\$390	
					Budget Transfer:	\$0	

Sep 27, 2012 MoDOT Page 34 of 132

County	Route	Job Number	SFY Award Date	Description of Improvement / Location	Estimate	Cost to Complete	Percent Difference
Platte	45	4P2148	1/2010	Replace bridge and approach over the BNSF Railroad near latan. Project involves	\$4,699	\$4,836	2.92%
				bridge K0698. Cost share project with Kansas City Power & Light. MoDOT's portion of the project is a total of \$2,281,862 for 4P2148 and 4P2148B.	PE: \$447	<i>\$733</i>	\$ Difference
					CE Inc: \$269	\$101	\$137
					CN: \$3,922	\$3,581	
		Completion			RW Inc: \$1	\$106	
		3/7/2012	Reason(s):		RW: \$25	\$141	CN Award
		3///2012		The project cost to complete was within +/- 10 percent of the estimate.	Utilities: \$35	\$111	Cost + Cont. \$3,862
					NonContract: \$0	\$63	
					Other:	\$0	
					Budget Transfer:	\$0	
Platte	69	452287	2/2010	Construction of left turn lanes at Rte. AA in the city of Riverside. Maximum	\$411	\$450	9.49%
				MARC ARRA funds \$378,000. *Economic Recovery Project*	PE: \$25	\$36	\$ Difference
					CE Inc: \$8	\$72	\$39
					CN: \$378	\$343	
		Completion			RW Inc: \$0	\$0	
		8/5/2011	Reason(s):	The project cost to complete was within +/- 10 percent of the estimate.	RW: \$0	\$0	CN Award
		6/3/2011			Utilities: \$0	\$0	Cost + Cont. \$342
					NonContract: \$0	\$0	, ,
					Other:	\$0	
					Budget Transfer:	\$0	
Saline	127	2B0803B	12/2010	Bridge maintenance on Rtes. 127, YY, TT, F, AC in Saline Co; Rte. M in Carrol Co;	\$1,219	<i>\$1,352</i>	10.91%
				Rte. W in Moniteau Co; Rte. 156 in Macon Co; and Rte. EE in Putnam Co. Involves	PE: \$5	\$1	\$ Difference
				bridges A1066, X0916, L0890, N0595, R0474, N0662, N0631, N0919, R0408, N0860. Safe & Sound, funded by GARVEE.	CE Inc: \$78	\$113	<u>\$133</u>
					CN: \$1,136 RW Inc: \$0	\$1,238 \$0	
		Completion	Reason(s):		RW: \$0	\$0	CN Award
		5/18/2012		The cost estimate deviated from the actual cost due to changing conditions after	Utilities: \$0	\$0	Cost + Cont. \$1,260
			the estimate was established and higher than expected inspection costs.	NonContract: \$0	\$0	\$1,200	
					Other:	\$0	
					Budget Transfer:	\$0	

(Dollars in Thousands)

County	Route	Job Number	SFY Award Date	Description of Improvement / Location	Estimate		Cost to Complete	Percent Difference
Saline	VV	2B0801G	12/2010	Bridge improvements on Rte. VV over Brushy Creek. Funded by GARVEE. Project		\$397	\$514	29.47%
				involves bridge N0423. Part of the Safe and Sound program.	PE:	\$21	\$82	\$ Difference
					CE Inc:	\$23	\$92	\$117
					CN:	\$338	\$340	
		Completion			RW Inc:	\$0	\$0	
		5/18/2012	Reason(s):	The cost estimate deviated from the actual cost due to higher than expected	RW:	\$0	\$0	CN Award
		3/10/2012		engineering costs.	Utilities:	\$15	\$0	Cost + Cont. \$346
					NonContract:	\$0	\$0	
					Other:		\$0	
					Budget Transfer:		\$0	
Various	Various	2I2162F	4/2010	On-call interstate asphalt repair at various locations in the Kansas City District.		\$423	\$ 933	120.57%
					PE:	\$0	\$0	\$ Difference
					CE Inc:	\$28	\$12	\$510
					CN:	\$395	\$921	
		Completion			RW Inc:	\$0	\$0	
		9/7/2011	Reason(s):	The cost estimate deviated from the actual cost due to this being an on-call repair project. The need for repairs was higher than estimated.	RW:	\$0	\$0	CN Award
		3///2011		The property of the control of the c	Utilities:	\$0	\$0	Cost + Cont. \$395
					NonContract:	\$0	\$0	·
					Other:		\$0	
					Budget Transfer:		\$0	
Various	Various	2I2162G	4/2010	On-call interstate concrete pavement repair at various locations in the Kansas		\$423	\$628	48.46%
				City District.	PE:	\$0	\$0	\$ Difference
					CE Inc:	\$28	\$8	\$205
					CN:	\$395	\$620	
		Completion	Reason(s):	The cost estimate deviated from the actual cost due to this being an on-call	RW Inc: RW:	\$0 \$0	\$0 \$0	CN Award
		8/18/2011	iveason(s).	repair project. The need for repairs was higher than estimated.	Utilities:	\$0 \$0	\$0 \$0	Cost + Cont.
					NonContract:	\$0 \$0	\$0 \$0	\$395
					Other:	70	\$ <i>0</i>	
					Budget Transfer:		\$0	
					buuget Hansiel.		φU	

Sep 27, 2012 MoDOT Page 36 of 132

County	Route	Job Number	SFY Award Date	Description of Improvement / Location	Estimate		Cost to Complete	Percent Difference
Various	Various	4P1912	6/2009	Guardrail and guardcable repair at various locations in the urban Kansas City		\$909	\$850	-6.49%
				District area.	PE:	\$1	\$1	\$ Difference
					CE Inc:	\$58	\$0	-\$59
					CN:	\$850	\$0	
		Completion			RW Inc:	\$0	\$0	
		Completion	Reason(s):	The project cost to complete was within +/- 10 percent of the estimate.	RW:	\$0	\$0	CN Award
		5/17/2012		The project cost to complete was warm 17 To percent of the estimate.	Utilities:	\$0	\$0	Cost + Cont. \$983
					NonContract:	\$0	\$0	4505
					Other:		\$0	
					Budget Transfer:		\$849	
Various	Various	4P1915	6/2009	Guardcable and guardrail repair in the rural Kansas City District.		<i>\$562</i>	\$ 525	-6.58%
					PE:	\$1	\$1	\$ Difference
					CE Inc:	\$36	\$0	-\$37
					CN:	\$525	\$0	
					RW Inc:	\$0	\$0	
		Completion	Reason(s):	The project cost to complete was within +/- 10 percent of the estimate.	RW:	\$0	\$0	CN Award
		6/30/2012			Utilities:	\$0	\$0	Cost + Cont. \$336
					NonContract:	\$0	\$0	4330
					Other:		\$0	
					Budget Transfer:		\$524	
Various	Various	4P1994	6/2012	Job Order Contracting for guard cable and guardrail repair in the rural Kansas		\$391	<i>\$151</i>	-61.38%
				City District.	PE:	\$9	\$1	\$ Difference
					CE Inc:	\$25	\$0	-\$240
					CN:	<i>\$357</i>	\$0	
		Completion	D (a).		RW Inc:	\$0	\$0	CN Award
		6/13/2012	Reason(s):	The cost estimate deviated from the actual cost due to this being an on-call repair project. The need for repairs was not as high as estimated.	RW:	\$0 #0	\$0	Cost + Cont.
				repair project. The need for repairs was not as high as estimated.	Utilities:	\$0 #0	\$0	\$270
					NonContract: Other:	\$0	\$0 \$0	
					Budget Transfer:		\$0 \$150	
					Dauget Hansiel.		0.21 پ	

(Dollars in Thousands)

County	Route	Job Number	SFY Award Date	Description of Improvement / Location	Estimate	Cost to Complete	Percent Difference
Various	Various	4P1995	6/2012	Job Order Contracting for guard cable and guardrail repair at various locations in	\$1,742	\$1,351	-22.45%
				the urban Kansas City District.	PE: \$27	\$1	\$ Difference
					CE Inc: \$110	\$0	-\$391
					CN: \$1,605	\$0	
		Completion			RW Inc: \$0	\$0	
		6/13/2012	Reason(s):	The cost estimate deviated from the actual cost due to this being an on-call	RW: \$0	\$0	CN Award
		0/13/2012		repair project. The need for repairs was not as high as estimated.	Utilities: \$0	\$0	Cost + Cont. \$1,495
					NonContract: \$0	\$0	, , , , ,
					Other:	\$0	
					Budget Transfer:	\$1,350	
Various	Various	4P2241	6/2011	Pavement improvements at various locations in the urban Kansas City District.	\$540	\$374	-31.50%
					PE: \$12	\$14	\$ Difference
					CE Inc: \$34	\$7	-\$172
					CN: \$500	\$353	
		Completion			RW Inc: \$6	\$0	
		2/21/2012	Reason(s):	The cost estimate deviated from the actual cost due to this being an on-call repair project. The need for repairs was not as high as estimated.	RW: \$6	\$0	CN Award
		2/21/2012		Topas project the second of th	Utilities: \$0	\$0	Cost + Cont. \$365
					NonContract: \$0	\$0	7232
					Other:	\$0	
					Budget Transfer:	\$0	
Various	Various	4P2273	4/2010	Pavement repair on major routes at various locations in the urban Kansas City	\$565	\$506	-11.07%
				District area.	PE: \$35		\$ Difference
					CE Inc: \$34		-\$63
					CN: \$500		
		Completion	Reason(s):	The cost estimate deviated from the actual cost due to lower than expected	RW Inc: \$0		CN Award
		9/7/2011	iveasoli(s).	engineering costs.	RW: \$0 Utilities: \$0		Cost + Cont.
					NonContract: \$6		\$880
					Other:	\$0	
					Budget Transfer:	\$0	
						, ,	

Sep 27, 2012 MoDOT Page 38 of 132

County	Route	Job Number	SFY Award Date	Description of Improvement / Location	Estimate		Cost to Complete	Percent Difference
Various	Various	4P2274	6/2010	On-call bridge deck repairs at various locations in Jackson and Cass Counties.		\$482	\$421	-12.66%
					PE:	\$1	\$0	\$ Difference
					CE Inc:	\$31	\$8	-\$61
					CN:	\$450	\$413	
		Completion			RW Inc:	\$0	\$0	
		8/18/2011	Reason(s):	The cost estimate deviated from the actual cost due to this being an on-call repair project. The need for repairs was not as high as estimated.	RW:	\$0	\$0	CN Award
		0/10/2011		Topan project me necessor repairs mas not as mg. as estimated	Utilities:	\$0	\$0	Cost + Cont. \$427
					NonContract:	\$0	\$0	4 .= ?
					Other:		\$0	
					Budget Transfer:		\$0	
Various	Various	4P2300	4/2010	On-call preventive maintenance on various bridges in the urban area. Clay,		\$540	<i>\$505</i>	-6.48%
				Jackson, Platte, Cass Counties.	PE:	\$6	\$0	\$ Difference
					CE Inc:	\$34	\$9	-\$35
					CN:	\$500	\$497	
					RW Inc:	\$0	\$0	
		Completion	Reason(s):	The project cost to complete was within +/- 10 percent of the estimate.	RW:	\$0	\$0	CN Award
		8/18/2011		The project cost to complete was within +7- to percent of the estimate.	Utilities:	\$0	\$0	Cost + Cont. \$650
					NonContract:	\$0	\$0	<i>\$050</i>
					Other:		\$0	
					Budget Transfer:		\$0	
Boone	124	5L1100C	12/2010	Pavement improvements from Howard County line to Rte. 63.		\$483	\$500	3.52%
					PE:	\$2	\$3	\$ Difference
					CE Inc:	\$31	\$23	\$17
					CN:	\$450	<i>\$475</i>	
		Completion			RW Inc:	\$0	\$0	CN Award
		3/7/2012	Reason(s):	The project cost to complete was within +/- 10 percent of the estimate.	RW:	\$0	\$0	Cost + Cont.
		3,7,2012			Utilities:	\$0	\$0	\$425
					NonContract:	\$0	\$0	
					Other:		\$0	
					Budget Transfer:		\$0	

(Dollars in Thousands)

County	Route	Job Number	SFY Award Date	Description of Improvement / Location	Estimate	Cost to Complete	Percent Difference
Boone	124	5L1100D	12/2010	Pavement improvements from Rte. 63 to Rte. CC in Centralia.	\$693	\$662	-4.47%
					PE: \$2	\$4	\$ Difference
					CE Inc: \$44	\$22	-\$31
					CN: \$647	\$636	
		Completion			RW Inc: \$0	\$0	
		3/7/2012	Reason(s):	The project cost to complete was within +/- 10 percent of the estimate.	RW: \$0	\$0	CN Award Cost + Cont.
		3,7,2012			Utilities: \$0	\$0	\$607
					NonContract: \$0	\$0	
					Other:	\$0	
					Budget Transfer:	\$0	
Boone	40	5B0801I	2/2010	Bridge rehabilitation on Rte. 40 over I-70. Funded by GARVEE. Project involves	\$1,084	\$804	-25.83%
				bridge A0172. Part of the Safe and Sound program.	PE: \$74	\$21	\$ Difference
					CE Inc: \$65	\$65	-\$280
					CN: \$945	\$718	
		Completion			RW Inc: \$0	\$0	
		12/20/2011	Reason(s):	The cost estimate deviated from the actual cost due to competition among contractors, lower than expected design costs and changes made to project	RW: \$0	\$0	CN Award
		12/20/2011		during construction.	Utilities: \$0	\$0	Cost + Cont. \$757
					NonContract: \$0	\$0	·
					Other:	\$0	
					Budget Transfer:	\$0	
Boone	70	512202	3/2011	Slide repair adjacent to the eastbound and westbound lanes from Rte. BB	\$1,037	\$835	-19.48%
				(Rocheport Exit) to 0.1 mile west of Rtes. O and J.	PE: \$50	\$1	\$ Difference
					CE Inc: \$63	\$167	
					CN: \$924 RW Inc: \$0	\$667 \$0	
		Completion	Reason(s):	The cost estimate deviated from the actual cost due to competition among	RW: \$0	\$0	CN Award
		5/4/2012		contractors, changes made to project during construction and lower than expected design costs.	Utilities: \$0	\$0	Cost + Cont. \$748
				expected design costs.	NonContract: \$0	\$0	\$/40
					Other:	\$0	
					Budget Transfer:	\$0	

Sep 27, 2012 MoDOT Page 40 of 132

County	Route	Job Number	SFY Award Date	Description of Improvement / Location	Estimat	e	Cost to Complete	Percent Difference
Boone	763	5U0675	3/2008	Grading, drainage, paving and right of way acquisition to widen to four lanes with		\$27,900	<i>\$22,837</i>	-18.15%
				left turn lanes from Big Bear Boulevard to Rte. 63 in Columbia.	PE:	\$1,465	\$1,589	\$ Difference
					CE Inc:	\$1,055	\$1,534	-\$5063
					CN:	\$15,373	\$14,231	
		Completion			RW Inc:	\$295	\$331	
		-	Reason(s):	The cost estimate deviated from the actual cost due to lower than expected right of way costs, changing conditions after the estimate was established and lower	RW:	\$6,639	\$2,797	CN Award
		7/6/2011		than expected utilitiy costs.	Utilities:	\$3,073	\$2,353	Cost + Cont. \$14,225
					NonContract:	\$0	\$2	<i>\$14,223</i>
					Other:		\$0	
					Budget Transfe	r:	\$0	
Boone	В	5S2165	8/2011	Pavement improvements at the intersection of Brown Station Road.		<i>\$277</i>	<i>\$329</i>	18.77%
					PE:	\$14	\$24	\$ Difference
					CE Inc:	\$17	\$50	\$52
					CN:	\$246	\$254	
					RW Inc:	\$0	\$0	
		Completion	Reason(s):	The cost estimate deviated from the actual cost due to recent changes in market prices for project components and higher than expected engineering costs.	RW:	\$0	\$0	CN Award
		3/7/2012		prices for project components and higher than expected engineering costs.	Utilities:	\$0	\$0	Cost + Cont. \$264
					NonContract:	\$0	\$0	\$204
					Other:	, .	\$0	
					Budget Transfe	r:	\$0	
Boone	E	5L1100B	12/2010	Pavement improvements from Rte. 124 to I-70.		\$682	\$ 639	-6.30%
					PE:	\$2	\$2	\$ Difference
					CE Inc:	\$44	\$25	
					CN:	\$636	\$612	
		Completion	D (2)		RW Inc:	\$0	\$0	CN Award
		3/7/2012	Reason(s):	The project cost to complete was within +/- 10 percent of the estimate.	RW:	\$0 \$0	\$0	Cost + Cont.
					Utilities: NonContract:	\$0 \$0	\$0 \$0	\$543
					Other:	Þυ	\$0 \$0	
					Budget Transfe	r:	\$0 \$0	
					Budget Transfe	r:	\$0	

(Dollars in Thousands)

County	Route	Job Number	SFY Award Date	Description of Improvement / Location	Estimate	Cost to Complete	Percent Difference
Boone	Katy Trail	500013	2/2010	MDNR bridge rehabilitation on Katy Trail over Moniteau Creek near Rocheport.	\$483	\$620	28.36%
				Economic Recovery Project	PE: \$3	\$2	\$ Difference
					CE Inc: \$20	\$92	\$137
					CN: \$460	\$526	
		Completion		The sest estimate deviated from the estual sest due to higher them are seted	RW Inc: \$0	\$0	
		6/20/2012	Reason(s):	The cost estimate deviated from the actual cost due to higher than expected inspection costs, recent changes in market prices for project components and	RW: \$0	\$0	CN Award Cost + Cont.
		0,20,2012		changes made to project during construction.	Utilities: \$0	\$0	\$496
					NonContract: \$0	\$0	
					Other:	\$0	
					Budget Transfer:	\$0	
Boone	TT	550917	0/0	Payment to the City of Columbia for capacity improvements from Rollins Road to	\$10,015	\$ 9,875	-1.40%
				Brookview Terrace. Project to be let by the City of Columbia. SAFETEA-LU earmark of \$3.5 million.	PE: \$15	\$4	\$ Difference
					CE Inc: \$0	\$85	-\$140
					CN: \$0	\$0	
		Completion			RW Inc: \$0	\$0	
		12/28/2011	Reason(s):		RW: \$0	\$0	CN Award
		, ,		The project cost to complete was within +/- 10 percent of the estimate.	Utilities: \$0	\$0	Cost + Cont. \$0
					NonContract: \$10,000	\$9,786	
					Other:	\$0	
					Budget Transfer:	\$0	
Callaway	54	550927	6/2010	Construct roundabout and replace bridges over Stinson Creek. Cost share project	\$2,027	\$2,464	21.56%
				with the City of Fulton. Project involves bridges H0645 and 1555013 (maintained	PE: \$305	\$364	\$ Difference
				by City of Fulton).	CE Inc: \$101	\$288	\$437
					CN: \$1,618 RW Inc: \$0	\$1,689 \$51	
		Completion	Reason(s):	The cost estimate deviated from the actual cost due to higher than expected	RW: \$3	\$72	CN Award
		12/7/2011		engineering costs, higher right of way costs and additional requirements after	Utilities: \$0	\$0	Cost + Cont. \$1,691
				estimates were established.	NonContract: \$0	\$0	\$1,031
					Other:	\$0	
					Budget Transfer:	\$0	

Sep 27, 2012 MoDOT Page 42 of 132

(Dollars in Thousands)

County	Route	Job Number	SFY Award Date	Description of Improvement / Location	Estimate		Cost to Complete	Percent Difference
Callaway	63	5B0801H	3/2011	Bridge improvements over Cedar Creek. Funded by GARVEE. Project involves		\$1,105	\$999	-9.59%
				bridge G0488. Part of the Safe and Sound program.	PE:	\$58	\$0	\$ Difference
					CE Inc:	\$67	\$95	-\$106
					CN:	\$980	\$904	
		Completion			RW Inc:	\$0	\$0	
		12/20/2011	Reason(s):	The project cost to complete was within +/- 10 percent of the estimate.	RW:	\$0	\$0	CN Award
		12/20/2011		.,,,	Utilities:	\$0	\$0	Cost + Cont. \$920
					NonContract:	\$0	\$0	
					Other:		\$0	
					Budget Transfer:		\$0	
Callaway	70	212162J	4/2010	On-call preventive maintenance and pavement repair from Rte. YY (Williamsburg		\$423	\$ 971	129.55%
				exit) to Rte. T in Foristell.	PE:	\$0	\$0	\$ Difference
					CE Inc:	\$28	\$13	\$548
					CN:	\$395	\$958	
		Completion			RW Inc:	\$0	\$0	
		5/18/2012	Reason(s):	The cost estimate deviated from the actual cost due to this being an on-call	RW:	\$0	\$0	CN Award
		3/10/2012		repair project. The need for repairs was higher than estimated.	Utilities:	\$0	\$0	Cost + Cont. \$395
					NonContract:	\$0	\$0	•
					Other:		\$0	
					Budget Transfer:		\$0	
Callaway	70	5I2153L	4/2008	On-call statewide preventive maintenance and pavement repair from the		\$358	<i>\$133</i>	-62.85%
				Williamsburg exit (Rte. YY) to Rte. T in Foristell. The interchange at Foristell is	PE:	\$0	\$0	\$ Difference
				covered in the St. Louis District contract.	CE Inc:	\$23	\$6	-\$225
					CN: RW Inc:	\$335 \$0	\$127 \$0	
		Completion	Reason(s):		RW:	\$0 \$0	\$0 \$0	CN Award
		7/21/2011		The cost estimate deviated from the actual cost due to this being an on-call repair project. The need for repairs was not as high as estimated.	Utilities:	<i>\$0</i>	\$0 \$0	Cost + Cont.
				repair project. The need for repairs was not as flight as estimated.	NonContract:	\$0	\$0	\$522
					Other:		\$0	
					Budget Transfer:		\$0	

Sep 27, 2012 MoDOT Page 43 of 132

(Dollars in Thousands)

5B0801M Completion 5/18/2012	1/2011 Reason(s):	Bridge improvements on Rte. 94 over Auxvasse Creek. Funded by GARVEE. Project involves bridge A0989. Part of the Safe and Sound program. The cost estimate deviated from the actual cost due to changing conditions after the estimate was established and higher than expected engineering costs. Widen to 3-lane to add capacity and improve safety in Holts Summit. *Economic Recovery Project*	PE: CE Inc: CN: \$ RW Inc: RW: Utilities: NonContract: Other: Budget Transfer:	\$560 \$29 \$34 \$497 \$0 \$0 \$0 \$0	\$811 \$38 \$78 \$695 \$0 \$0 \$0 \$0 \$0	44.82% \$ Difference \$251 CN Award Cost + Cont. \$698
5/18/2012	,,	The cost estimate deviated from the actual cost due to changing conditions after the estimate was established and higher than expected engineering costs. Widen to 3-lane to add capacity and improve safety in Holts Summit. *Economic	CE Inc: CN: \$ RW Inc: RW: Utilities: NonContract: Other: Budget Transfer:	\$34 \$497 \$0 \$0 \$0 \$0 \$0	\$78 \$695 \$0 \$0 \$0 \$0 \$0 \$0	CN Award Cost + Cont. \$698
5/18/2012	,,	the estimate was established and higher than expected engineering costs. Widen to 3-lane to add capacity and improve safety in Holts Summit. *Economic	CN: \$ RW Inc: RW: Utilities: NonContract: Other: Budget Transfer:	\$497 \$0 \$0 \$0 \$0 \$0	\$695 \$0 \$0 \$0 \$0 \$0 \$0	CN Award Cost + Cont. \$698
5/18/2012	,,	the estimate was established and higher than expected engineering costs. Widen to 3-lane to add capacity and improve safety in Holts Summit. *Economic	RW Inc: RW: Utilities: NonContract: Other: Budget Transfer:	\$0 \$0 \$0 \$0 \$0	\$0 \$0 \$0 \$0 \$0 \$0 \$0	Cost + Cont. \$698
5/18/2012	,,	the estimate was established and higher than expected engineering costs. Widen to 3-lane to add capacity and improve safety in Holts Summit. *Economic	RW: Utilities: NonContract: Other: Budget Transfer:	\$0 \$0 \$0	\$0 \$0 \$0 \$0 \$0	Cost + Cont. \$698
5/18/2012	,,	the estimate was established and higher than expected engineering costs. Widen to 3-lane to add capacity and improve safety in Holts Summit. *Economic	Utilities: NonContract: Other: Budget Transfer:	\$0 \$0	\$0 \$0 \$0 \$0	Cost + Cont. \$698
	1/2010	Widen to 3-lane to add capacity and improve safety in Holts Summit. *Economic	NonContract: Other: Budget Transfer:	\$0 \$995	\$0 \$0 \$0	\$698
552171	1/2010		Other: Budget Transfer:	\$995	\$0 \$0	
552171	1/2010		Budget Transfer:		\$0	-35.38%
552171	1/2010					-35.38%
552171	1/2010				\$ 643	-35.38%
		Recovery Project*	PE:	¢15		
				213	<i>\$53</i>	\$ Difference
			CE Inc:	\$57	<i>\$117</i>	-\$352
			CN: \$	\$826	\$448	
Completion 9/21/2011 Reason(s):	ompletion _		RW Inc:	\$30	\$5	
	Reason(s):	The cost estimate deviated from the actual cost due to changing conditions after the estimate was established, lower than expected right of way costs and changes	RW:	\$67	\$20	CN Award
	made to project during construction.	Utilities:	\$0	\$0	Cost + Cont. \$482	
			NonContract:	\$0	\$0	,
			Other:		\$0	
			Budget Transfer:		\$0	
5L1100G	12/2010	Pavement improvements from Bus. Rte. 54 in Fulton to I-70.	9	\$493	\$498	1.01%
			PE:	\$2	\$6	\$ Difference
				\$32		<u>\$5</u>
Completion	D (a).	The project cost to consider the consideration of the cotion to				CN Award
4/19/2012	keason(s):	The project cost to complete was within +/- 10 percent of the estimate.				Cost + Cont.
						\$419
				<i>30</i>		
	Completion	Completion Reason(s):	5L1100G 12/2010 Pavement improvements from Bus. Rte. 54 in Fulton to I-70. Completion Reason(s): The project cost to complete was within +/- 10 percent of the estimate	NonContract: Other: Budget Transfer: 5L1100G 12/2010 Pavement improvements from Bus. Rte. 54 in Fulton to I-70. PE: CE Inc: CN: RW Inc: RW Inc: RW Inc: RW/	Completion 4/19/2012 Reason(s): NonContract: \$0 Other: Budget Transfer: \$493 PE: \$2 CE Inc: \$32 CN: \$459 RW Inc: \$0 Utilities: \$0 NonContract: \$0 Other:	NonContract: \$0 \$0

Sep 27, 2012 **MoDOT** Page 44 of 132

County	Route	Job Number	SFY Award Date	Description of Improvement / Location	Estima	te	Cost to Complete	Percent Difference
Camden	5	5P0590B	4/2006	Build bridges for new four-lane highway from 1.7 miles south of Niangua Arm to		<i>\$3,773</i>	\$3,206	-15.03%
				1.0 mile north of Camdenton. Involves bridges LR5-89 interchange. Relates to 5P0590, C, D and E and LR5-92. Project involves four-lane relocation with	PE:	<i>\$721</i>	\$143	\$ Difference
				freeway right of way.	CE Inc:	\$196	\$206	-\$567
					CN:	\$2,856	\$2,857	
		Completion			RW Inc:	\$0	\$0	
		6/20/2012	Reason(s):		RW:	\$0	\$0	CN Award
		0,20,2012		The cost estimate deviated from the actual cost due to lower than expected design cost.	Utilities:	\$0	\$0	Cost + Cont. \$2,926
					NonContract:	\$0	\$0	
					Other:		\$0	
					Budget Transfe	er:	\$0	
Camden	5	5P0590C	4/2006	Grading for 4 lane highway, outer roads and crossroads from 1.7 miles south of		\$20,465	\$25,822	26.18%
				Niangua Bridge to 1.0 mile north of Camdenton. Relates TO 5P0590 and 5P0590B. Split from 5P0590 (Paving-only). 5P0590C is grading and drainage only.	PE:	\$377	\$146	\$ Difference
				Accelerated by Amendment 3.	CE Inc:	\$1,290	\$731	\$ 5357
					CN:	\$18,798	\$24,299	
		Completion 6/20/2012	Completion 6/20/2012 Reason(s):		RW Inc:	\$0	\$0	
					RW:	\$0	\$0	CN Award Cost + Cont.
		0/20/2012		The cost estimate deviated from the actual cost due to recent changes in market prices for project components and higher than expected utilities.	Utilities:	\$0	\$646	\$24,761
				F	NonContract:	\$0	\$0	
					Other:		\$0	
					Budget Transfe	er:	\$0	
Camden	5	5P0592A	4/2008	Grading and drainage for shared four lane pavement on relocation from 1.1 miles		\$24,461	\$18,202	-25.59%
				south of new Rte. 54 / Rte. 5 interchange to 0.8 mile south of Laclede County line. Relates to 8P0902 and 5P0592F.	PE:	\$170	\$350	\$ Difference
				Relates to 6r0902 and 5r0592r.	CE Inc:	\$1,334	\$457	
					CN: RW Inc:	\$19,444 \$204	\$11,160 \$391	
		Completion	Reason(s):		RW:	\$2,591	\$5,331	CN Award
		5/18/2012		The cost estimate deviated from the actual cost due to competition among contractors and lower than expected inspection costs.	Utilities:	\$718	\$514	Cost + Cont. \$11,759
				and the state of t	NonContract:	\$0	\$0	رد ۱,۱۱۴
					Other:		\$0	
					Budget Transfe	er:	\$0	

(Dollars in Thousands)

County	Route	Job Number	SFY Award Date	Description of Improvement / Location	Estimate	Cost to Complete	Percent Difference
Camden	5	5P0592F	7/2009	Paving for shared-four lane pavement on relocation from 1.1 miles south of new	\$14,790	\$9,992	-32.44%
				Rte. 54 / Rte. 5 interchange to 0.8 mile south of Laclede County line. Relates to 8P0902 and 5P0592A. Amendment 3 new major project.	PE: \$71	\$10	\$ Difference
				of 6502 and 51 65527t. Afficialitient 5 flew major project.	CE Inc: \$945	\$409	-\$4798
					CN: \$13,773	\$9,573	
		Completion			RW Inc: \$0	\$0	
		12/7/2011	Reason(s):	The cost estimate deviated from the actual cost due to competition among	RW: \$0	\$0	CN Award
		12///2011		contractors and lower than expected engineering costs.	Utilities: \$0	\$0	Cost + Cont. \$9,231
					NonContract: \$1	\$0	43,231
					Other:	\$0	
					Budget Transfer:	\$0	
Camden	5	5P0914	11/2010	Pavement improvements from Rte. 7, just south of Camdenton, to 0.7 mile south	\$468	\$470	0.43%
				of Laclede County including Rte. P. Project to be completed for relinquishment of	PE: \$8	\$5	\$ Difference
				existing routes to Camden County.	CE Inc: \$30	\$15	\$2
					CN: \$430	\$449	
					RW Inc: \$0	\$0	
		Completion	Reason(s):		RW: \$0	\$0	CN Award
		12/7/2011		The project cost to complete was within +/- 10 percent of the estimate.	Utilities: \$0	\$0	Cost + Cont. \$387
					NonContract: \$0	\$0	\$307
					Other:	\$0	
					Budget Transfer:	\$0	
Camden	54	5P0309B	0/0	Right of way aquisition from the Grand Glaize Bridge to west of Rte. 42.	\$20,609	\$19,890	-3.49%
Cumacii	34	31 03035	0,0	Night of way aquisition from the Grand Glaze Bridge to West of Rec. 42.	PE: \$1,034	\$888	\$ Difference
					CE Inc: \$0	\$0	-\$719
					CN: \$0	\$0	
		Completion	B (2)		RW Inc: \$0	\$519	
		5/24/2012	Reason(s):	The project cost to complete was within +/- 10 percent of the estimate.	RW: \$19,575	\$18,473	CN Award
					Utilities: \$0 NonContract: \$0	\$0 \$0	Cost + Cont. \$0
					Other:	\$0 \$11	
					Budget Transfer:	\$0	
					zaaget mansien.		

Sep 27, 2012 **MoDOT** Page 46 of 132

County	Route	Job Number	SFY Award Date	Description of Improvement / Location	Estimate	Cost to Complete	Percent Difference
Camden	54	5P0932	9/2010	Intersection improvements at Rte. V and Lake Road 54-68.	\$1,333	<i>\$1,258</i>	-5.63%
					PE: \$84	\$138	\$ Difference
					CE Inc: \$67	\$222	-\$7 5
					CN: \$981	\$814	
		Completion			RW Inc: \$16	\$8	
		5/4/2012	Reason(s):	The project cost to complete was within +/- 10 percent of the estimate.	RW: \$125	<i>\$57</i>	CN Award
		3/4/2012			Utilities: \$60	\$3	Cost + Cont. \$788
					NonContract: \$0	\$0	
					Other:	\$17	
					Budget Transfer:	\$0	
Camden	7	5L1100F	12/2010	Pavement improvements from Rte. 5 to 3 miles north of Rte. T.	\$528	\$557	5.49%
					PE: \$2	\$3	\$ Difference
					CE Inc: \$34	\$21	\$29
					CN: \$492	\$533	
		Completion 1/5/2012 Reason			RW Inc: \$0	\$0	
				RW: \$0	\$0	CN Award	
		1/3/2012			Utilities: \$0	\$0	Cost + Cont. \$470
					NonContract: \$0	\$0	
					Other:	\$0	
					Budget Transfer:	\$0	
Camden	7	5P0591C	4/2006	Grading for 4 lanes, signals, lighting, outer roads, utilities, drainage, and bridges	\$16,823	\$20,289	20.60%
				from 1.0 mile north of Camdenton city limits to 0.2 mile south of new relocated	PE: \$688	\$128	\$ Difference
				Rte. 7 junction. Relates to 5P0591 and 5P0591B.	CE Inc: \$1,036	\$1,000	\$3466
					CN: \$15,099 RW Inc: \$0	\$18,674 \$0	
		Completion	Reason(s):	The cost estimate deviated from the actual cost due to recent changes in market	RW: \$0	\$0	CN Award
		6/20/2012		prices for project components, changes made to project during construction and	Utilities: \$0	\$487	Cost + Cont. \$17,348
				higher than expected utility costs.	NonContract: \$0	\$0	ψ17,5 1 0
					Other:	\$0	
					Budget Transfer:	\$0	

(Dollars in Thousands)

County	Route	Job Number	SFY Award Date	Description of Improvement / Location	Estimate	Cost to Complete	Percent Difference
Camden	Α	5L1100E	12/2010	Pavement improvements from Rte. 54 to Rte. 7 in Richland.	\$1,308	\$1,236	-5.50%
					PE: \$2	\$0	\$ Difference
					CE Inc: \$84	\$40	-\$72
					CN: \$1,222	\$1,196	
		Completion			RW Inc: \$0	\$0	
		1/5/2012	Reason(s):	The project cost to complete was within +/- 10 percent of the estimate.	RW: \$0	\$0	CN Award
		1/3/2012			Utilities: \$0	\$0	Cost + Cont. \$1,052
					NonContract: \$0	\$0	
					Other:	\$0	
					Budget Transfer:	\$0	
Cole	50	5P0819	2/2010	Geometric improvements at Rte. 179 interchange in Jefferson City. *Economic	\$7,136	<i>\$8,758</i>	22.73%
				Recovery Project*	PE: \$190	\$896	\$ Difference
					CE Inc: \$446	\$669	\$1622
					CN: \$6,500	<i>\$7,194</i>	
		Completion			RW Inc: \$0	\$0	
		9/7/2011	Reason(s):	The cost estimate deviated from the actual cost due to higher than expected engineering costs, excavation changes and changes made to project during	RW: \$0	\$0	CN Award
		3///2011		construction.	Utilities: \$0	\$0	Cost + Cont. \$6,923
					NonContract: \$0	\$0	7 3,2 =2
					Other:	\$0	
					Budget Transfer:	\$0	
Cole	50	5P0820B	0/0	Scoping for an environmental impact statement and hardship right-of-way	\$1,808	\$2,643	46.18%
				purchases from Missouri Blvd. to Eastland Drive in Jefferson City. Funding from	PE: \$800	\$893	\$ Difference
				the 2010 Annual Fund Appropriation.	CE Inc: \$0	\$0	\$835
					CN: \$0 RW Inc: \$8	\$0 \$6	
		Completion	Reason(s):	The cost estimate deviated from the actual cost due to higher than expected	RW: \$1,000	\$1,745	CN Award
		5/24/2012		right of way and design costs.	Utilities: \$0	\$0	Cost + Cont. \$0
					NonContract: \$0	\$0	
					Other:	\$0	
					Budget Transfer:	\$0	

Sep 27, 2012 MoDOT Page 48 of 132

County	Route	Job Number	SFY Award Date	Description of Improvement / Location	Estimate		Cost to Complete	Percent Difference
Cooper	70	2I2162H	4/2010	On-call preventive maintenance and pavement repair from Rte. F near Oak Grove		\$423	\$0	-100.00%
				to Rte. K in Cooper County.	PE:	\$0	\$0	\$ Difference
					CE Inc:	\$28	\$0	-\$423
					CN:	\$395	\$0	
		Completion			RW Inc:	\$0	\$0	
		5/18/2012	Reason(s):	The cost estimate deviated from the actual cost due to this being an on-call	RW:	\$0	\$0	CN Award
		3/10/2012		repair project. The need for repairs was not as high as estimated.	Utilities:	\$0	\$0	Cost + Cont. \$395
					NonContract:	\$0	\$0	, , , , ,
					Other:		\$0	
					Budget Transfer:		\$0	
Cooper	70	2121621	4/2010	On-call preventive maintenance and pavement repair from Rte. K to Rte. YY		\$423	<i>\$133</i>	-68.56%
				(Williamsburg exit) in Callaway County.	PE:	\$0	\$0	\$ Difference
					CE Inc:	\$28	\$3	-\$290
					CN:	\$395	\$130	
		Completion		RW Inc:	\$0	\$0		
		-	Reason(s):	The cost estimate deviated from the actual cost due to this being an on-call	RW:	\$0	\$0	CN Award
		9/21/2011		repair project. The need for repairs was not as high as estimated.	Utilities:	\$0	\$0	Cost + Cont. \$395
					NonContract:	\$0	\$0	\$393
					Other:		\$0	
					Budget Transfer:		\$0	
Cooper	70	5I2153J	4/2008	On-call preventive maintenance and pavement repair from Rte. F near Oak Grove		\$381	<i>\$476</i>	24.93%
		,		to Rte. K in Cooper County. Includes all ramps at Oak Grove interchange.	PE:	\$0	\$0	\$ Difference
					CE Inc:	\$25	\$6	\$95
					CN:	\$356	\$470	
		Completion	B		RW Inc:	\$0	\$0	CN Award
		9/7/2011	Reason(s):	The cost estimate deviated from the actual cost due to this being an on-call repair project. The need for repairs was higher than estimated.	RW:	\$0 #0	\$0	Cost + Cont.
				repair project. The need for repairs was higher than estimated.	Utilities: NonContract:	\$0 \$0	\$0 \$0	\$554
					Other:	φU	\$0 \$0	
					Budget Transfer:		\$0	
					-			

(Dollars in Thousands)

County	Route	Job Number	SFY Award Date	Description of Improvement / Location	Estimate		Cost to Complete	Percent Difference
Cooper	70	5I2153K	4/2008	On-call statewide preventive maintenance and pavement repair from Rte. K to		\$ 331	\$44 5	34.44%
				the Williamsburg exit (Rte. YY) in Callaway County.	PE:	\$0	\$0	\$ Difference
					CE Inc:	\$22	\$5	\$114
					CN:	\$309	\$440	
		Completion			RW Inc:	\$0	\$0	
		9/7/2011	Reason(s):	The cost estimate deviated from the actual cost due to this being an on-call	RW:	\$0	\$0	CN Award
		3///2011		repair project. The need for repairs was higher than estimated.	Utilities:	\$0	\$0	Cost + Cont. \$481
					NonContract:	\$0	\$0	,
					Other:		\$0	
					Budget Transfer:		\$0	
Cooper	Katy Trail	500014	2/2010	MDNR culvert rehabilitation on Katy Trail over an unnamed creek, near Pleasant		<i>\$197</i>	\$236	19.80%
				Green.	PE:	\$13	\$0	\$ Difference
				CE Inc:	\$20	\$36	\$39	
				CN:	\$164	\$200		
		Completion 7/6/2011 Reason(s):	Reason(s):		RW Inc:	\$0	\$0	
				ason(s): The cost estimate deviated from the actual cost due to additional requirements after estimates were established and higher than expected inspection costs. The project was designed by MDNR.	RW:	\$0	\$0	CN Award
					Utilities:	\$0	\$0	Cost + Cont. \$203
					NonContract:	\$0	\$0	42 00
					Other:		\$0	
					Budget Transfer:		\$0	
Crawford	19	9P0515	1/2011	Provide safety improvements from Rte. PP to 2.5 miles south of Cuba.		<i>\$721</i>	<i>\$712</i>	-1.25%
					PE:	\$102	\$11	\$ Difference
					CE Inc:	\$36	<i>\$77</i>	\$9
						\$528	\$585	
		Completion	Reason(s):	The project cost to complete was within +/- 10 percent of the estimate.	RW Inc: RW:	\$0 455	\$10 \$28	CN Award
		12/7/2011	1.00011(3).	The project cost to complete was within 177- to percent of the estimate.	Utilities:	\$55 \$0	\$28 \$0	Cost + Cont.
					NonContract:	\$0 \$0	\$0 \$2	\$591
					Other:	40	\$0	
					Budget Transfer:		\$0	

 Sep 27, 2012
 MoDOT
 Page 50 of 132

County	Route	Job Number	SFY Award Date	Description of Improvement / Location	Estimate		Cost to Complete	Percent Difference
Crawford	49	9L1111C	2/2011	Pavement improvements from Rte. 19 to Rte. 32.		\$986	\$1,092	10.75%
					PE:	\$2	\$0	\$ Difference
					CE Inc:	\$63	\$69	\$106
					CN:	\$921	\$1,024	
		Completion			RW Inc:	\$0	\$0	
		5/4/2012	Reason(s):	The cost estimate deviated from the actual cost due to changes made to project during construction.	RW:	\$0	\$0	CN Award
		3/4/2012			Utilities:	\$0	\$0	Cost + Cont. \$907
					NonContract:	\$0	\$0	4307
					Other:		\$0	
					Budget Transfer:		\$0	
Crawford	М	9B0803	6/2010	Bridge painting on Rte. M in Crawford Co. over Meramec Rvr., on Rte. 17 in		\$869	\$ 551	-36.59%
				Howell Co. over Eleven Point Rvr., on Rte. K in Phelps Co. over Spring Cr. and Rte. 185 and U in Washington Co. over Indian Cr. and Big Rvr. Project involves bridges	PE:	\$2	\$12	\$ Difference
				X0758, A0509, A0524, A0763 and A0460. Part of the Safe and Sound program.	CE Inc:	\$56	\$59	-\$318
					CN:	\$811	\$480	
					RW Inc:	\$0	\$0	
		Completion	Reason(s):		RW:	\$0	\$0	CN Award
		9/7/2011		The cost estimate deviated from the actual cost due to competition among	Utilities:	\$0	\$0	Cost + Cont. \$496
				contractors.	NonContract:	\$0	\$0	\$450
					Other:	,	\$0	
					Budget Transfer:		\$0	
Gasconade	19	5L1100H	2/2011	Pavement improvements from Rte. 50 to Rte. 28 in Owensville.		\$402	\$406	1.00%
Gasconade	13	JETTOOTT	2/2011	Tavenient improvements from Rec. 30 to Rec. 20 in Owensynte.	PE:	\$402 \$2	\$3	\$ Difference
					CE Inc:	\$26	\$16	\$4
					CN:	\$374	\$388	
		Completion			RW Inc:	\$0	\$0	CN Award
		12/20/2011	Reason(s):	The project cost to complete was within +/- 10 percent of the estimate.	RW:	\$0	\$0	Cost + Cont.
					Utilities:	<i>\$0</i>	\$0	\$360
					NonContract: Other:	\$0	\$0	
					Budget Transfer:		\$0 \$0	
					Dauget Hallstel.		<i>\$0</i>	

(Dollars in Thousands)

County	Route	Job Number	SFY Award Date	Description of Improvement / Location	Estimate	Cost to Complete	Percent Difference
Howard	240	2P0724	1/2011	Bridge improvements over Bonne Femme Creek and construct left-turn lane at	\$2,974	\$2,639	-11.26%
				Rte. 124/240 intersection near Fayette. Project involves bridges J0950 and J0902.	PE: \$180	\$427	\$ Difference
					CE Inc: \$172	\$245	-\$335
					CN: \$2,505	\$1,864	
		Completion			RW Inc: \$10	\$10	
		5/4/2012	Reason(s):	The cost estimate deviated from the actual cost due to competition among	RW: \$19	\$5	CN Award
		3/4/2012		contractors and changes made to project during construction.	Utilities: \$88	\$88	Cost + Cont. \$1,920
					NonContract: \$0	\$0	4 1,5=5
					Other:	\$0	
					Budget Transfer:	\$0	
Laclede	44	810905	4/2010	Resurface eastbound and westbound lanes from east of Conway to 4.0 miles east	<i>\$7,871</i>	\$5,990	-23.90%
				of Phillipsburg. To be let in combination with project 8P0894D.	PE: \$11	\$12	\$ Difference
				CE Inc: \$505	\$265	-\$1881	
				CN: \$7,355	\$5,714		
		Completion S/4/2012 Reason(s):			RW Inc: \$0	\$0	
			The cost estimate deviated from the actual cost due to competition among	RW: \$0	\$0	CN Award	
		5/4/2012	5/4/2012	contractors and lower than expected inspection costs.	Utilities: \$0	\$0	Cost + Cont. \$5,173
					NonContract: \$0	\$0	
					Other:	\$0	
					Budget Transfer:	\$0	
Laclede	5	8P0902	7/2009	Grading and paving for shared four-lane roadway, turn lanes between Camden	\$10,826	<i>\$7,958</i>	-26.49%
				County line and Lebanon. To be let in combination with project 5P0592F.	PE: \$31	\$435	\$ Difference
					CE Inc: \$693	\$333	
					CN: \$10,101 RW Inc: \$0	\$7,164 \$0	
		Completion	Reason(s):	The cost estimate deviated from the actual cost due to competition among	RW: \$1	\$0 \$0	CN Award
		12/7/2011		contractors and lower than expected inspection costs.	Utilities: \$0	\$26	Cost + Cont. \$7,388
					NonContract: \$0	\$0	Ψ1,500
					Other:	\$0	
					Budget Transfer:	\$0	

 Sep 27, 2012
 MoDOT
 Page 52 of 132

County	Route	Job Number	SFY Award Date	Description of Improvement / Location	Estimate	Cost to Complete	Percent Difference
Laclede	IS44E TO	8P0894D	4/2010	Thin pavement treatment on the ramps at the interchanges with Rtes. Y/J, A/C	\$684	<i>\$153</i>	-77.63%
	RTJ			and Dove Road. To be let in combination with project 810905.	PE: \$63	\$9	\$ Difference
					CE Inc: \$40	\$14	-\$531
					CN: \$581	\$129	
		Completion			RW Inc: \$0	\$0	
		5/4/2012	Reason(s):	The cost estimate deviated from the actual cost due to redesigns and lower than	RW: \$0	\$0	CN Award
		37 17 2012		expected engineering costs.	Utilities: \$0	\$0	Cost + Cont. \$161
					NonContract: \$0	\$0	
					Other:	\$0	
					Budget Transfer:	\$0	
Maries	63	5P2204	11/2010	Rock slide repair 0.5 mile north of the Gasconade River adjacent to the	\$218	<i>\$172</i>	-21.10%
				northbound lane.	PE: \$10	\$20	\$ Difference
					CE Inc: \$13	\$2	-\$46
	Co				CN: \$195	\$151	
		Completion 7/21/2011 Reason(s):	Completion Research		RW Inc: \$0	\$0	
			, ,	RW: \$0	\$0	CN Award	
				contractors and lower than expected inspection costs.	Utilities: \$0	\$0	Cost + Cont. \$150
					NonContract: \$0	\$0	
					Other:	\$0	
					Budget Transfer:	\$0	
Miller	54	5P0648C	3/2009	Right of way acquisition, grading, drainage and utility relocation for four lanes on	\$11,059	<i>\$13,179</i>	19.17%
				Osage Beach Expressway from the Osage River Bridge to just east of Bus. 54. Paving and bridges to be completed under 5P0648D. Amendment 3 new major	PE: \$512	\$505	\$ Difference
				project.	CE Inc: \$420	\$297	\$2120
					CN: \$6,000 RW Inc: \$385	\$6,000 \$62	
		Completion	Reason(s):		RW: \$2,692	\$6,002	CN Award
		5/23/2012		The cost estimate deviated from the actual cost due to higher than expected	Utilities: \$500	\$314	Cost + Cont. \$6,000
			right of way costs.	NonContract: \$550	\$0	\$6,000	
						Other: Budget Transfer:	\$0 \$0
					Duuget Hansier.	30	

(Dollars in Thousands)

County	Route	Job Number	SFY Award Date	Description of Improvement / Location	Estimate	Cost to Complete	Percent Difference
Miller	54	5P0648D	12/2009	Capacity improvements to add bridges and pave four lanes on Osage Beach	\$5,771	\$ 5,875	1.80%
				Expressway from the Osage River Bridge to just east of Bus. 54. Relates to 5P0648C. Amendment 3 new major project.	PE: \$30	\$82	\$ Difference
				si do loc. Alliciamento nell'imajor project.	CE Inc: \$369	\$451	\$104
					CN: \$5,372	\$5,318	
		Completion			RW Inc: \$0	\$0	
		12/20/2011	Reason(s):		RW: \$0	\$0	CN Award
		12/20/2011		The project cost to complete was within +/- 10 percent of the estimate.	Utilities: \$0	\$0	Cost + Cont. \$5,332
					NonContract: \$0	\$25	
					Other:	\$0	
					Budget Transfer:	\$0	
Miller	w	5L1111F	2/2011	Pavement improvements from Rte. Y in Morgan County to Bus. 54.	\$368	<i>\$333</i>	-9.51%
					PE: \$3	\$1	\$ Difference
					CE Inc: \$23	\$14	-\$35
					CN: \$342	\$319	
		Completion			RW Inc: \$0	\$0	
		11/4/2011	Reason(s):	The project cost to complete was within +/- 10 percent of the estimate.	RW: \$0	\$0	CN Award
		11/4/2011			Utilities: \$0	\$0	Cost + Cont. \$298
					NonContract: \$0	\$0	
					Other:	\$0	
					Budget Transfer:	\$0	
Moniteau	50	5P0631A	7/2008	Right of way acquisition, grading, bridge, drainage, and paving for bypass south	\$38,864	<i>\$34,528</i>	-11.16%
				of California from west of California near Flag Springs Road to east of California near Rte. K.	PE: \$200	\$1,276	\$ Difference
				near Rte. K.	CE Inc: \$1,973	<i>\$1,761</i>	
					CN: \$28,749 RW Inc: \$175	<i>\$23,241</i> <i>\$343</i>	
		Completion	Reason(s):	The seak estimate decided from the set of cost 1 at a cost 22 at	RW: \$5,100	\$5,134	CN Award
		6/6/2012		The cost estimate deviated from the actual cost due to competition among contractors and changes made to project during construction.	<i>Utilities:</i> \$2,662	\$2,770	Cost + Cont. \$24,698
				constructions and changes made to project during construction.	NonContract: \$5	\$2	<i>Ψ24,030</i>
					Other:	\$0	
					Budget Transfer:	\$0	

Sep 27, 2012 MoDOT Page 54 of 132

County	Route	Job Number	SFY Award Date	Description of Improvement / Location	Estimate		Cost to Complete	Percent Difference
Moniteau	50	5P0631F	7/2008	Grading and drainage for widening a portion of Jacket Factory Road from new		\$443	<i>\$798</i>	80.14%
				Rte. 50 north approximately 1 mile to existing Rte. 50. Paving to be completed under 5P0631A. Project is funded by Moniteau County and City of California.	PE:	<i>\$5</i>	\$1	\$ Difference
				under 51 005 17t. 1 Tojece is funded by Monticau county and city of California.	CE Inc:	\$28	\$9	\$355
					CN:	\$410	\$788	
		Completion			RW Inc:	\$0	\$0	
		6/6/2012	Reason(s):	The cost estimate deviated from the actual cost due to recent changes in market	RW:	\$0	\$0	CN Award
		6/6/2012		prices for project components and changes made to project during construction.	Utilities:	\$0	\$0	Cost + Cont. \$751
					NonContract:	\$0	\$0	4,3,
					Other:		\$0	
					Budget Transfer:		\$0	
Moniteau	OLD RTE	552216	9/2011	Grade crossing improvements at Rte. PP and the Union Pacific railway crossing in		\$96	<i>\$136</i>	41.67%
	50			McGirk. Fully funded by MoDOT Railroad Section.	PE:	\$ 5	\$0	\$ Difference
					CE Inc:	\$0	\$19	\$40
					CN:	\$91	\$117	
					RW Inc:	\$0	\$0	
		Completion	Reason(s):	The cost estimate deviated from the actual cost due to recent changes in market	RW:	\$0	\$0	CN Award
		5/4/2012		prices for project components and higher than expected inspection costs.	Utilities:	\$0	\$0	Cost + Cont.
					NonContract:	\$0	\$0	\$122
					Other:	70	\$0	
					Budget Transfer:		\$0	
Morgan	W	5L1111H	2/2011	Pavement improvements from 1 mile south of Rte. 5 in Versailles to Rte. Y.	Judget Transferr	\$665	\$988	48.57%
iviorgan	VV	JEITITI	2/2011	ravement improvements from 1 finite south of kie. 3 in versalites to kie. 1.	PE:	\$5	\$900 \$1	\$ Difference
					CE Inc:	\$42	\$26	\$323
					CN:	\$618	\$961	
		Completion		The cost estimate deviated from the actual cost due to recent changes in market	RW Inc:	\$0	\$0	CN Award
		11/4/2011	Reason(s):	prices for project components and changes made to project during construction.	RW:	\$0	\$0	Cost + Cont.
					Utilities:	\$0 #0	\$0	\$880
					NonContract: Other:	\$0	\$0 \$0	
					Budget Transfer:		\$0 \$0	
					_ auget mansier.		40	

(Dollars in Thousands)

County	Route	Job Number	SFY Award Date	Description of Improvement / Location	Estimate		Cost to Complete	Percent Difference
Osage	CRD 521	5P0951C	4/2011	Replace low water crossing over the Maries River, 2.7 miles west of Rte. 63. This		\$704	<i>\$557</i>	-20.88%
				project provides stream mitigation for 5P0951B. Amendment 3 new major project.	PE:	\$20	\$26	\$ Difference
				project	CE Inc:	\$44	\$71	-\$147
					CN:	\$640	\$461	
		Completion			RW Inc:	\$0	\$0	
		2/6/2012	Reason(s):	The cost estimate deviated from the actual cost due to competition among	RW:	\$0	\$0	CN Award
		2/0/2012		contractors.	Utilities:	\$0	\$0	Cost + Cont. \$473
					NonContract:	\$0	\$0	
					Other:		\$0	
					Budget Transfer:		\$0	
Phelps	44	2I2162R	4/2010	On-call pavement repair from Rte. 63 in Phelps County to Rte. 30 in Franklin		\$423	\$354	-16.31%
				County.	PE:	\$0	\$0	\$ Difference
					CE Inc:	\$28	\$14	-\$69
					CN:	\$395	\$340	
		Completion			RW Inc:	\$0	\$0	
		8/18/2011	Reason(s):	The cost estimate deviated from the actual cost due to this being an on-call	RW:	\$0	\$0	CN Award
		0/10/2011		repair project. The need for repairs was not as high as estimated.	Utilities:	\$0	\$0	Cost + Cont. \$395
					NonContract:	\$0	\$0	
					Other:		\$0	
					Budget Transfer:		\$0	
Phelps	44	952232	3/2011	Resurface north outer road from Rte. V to Rte. 68 at St. James (entire route).		<i>\$323</i>	<i>\$323</i>	0.00%
					PE:	\$2	\$0	\$ Difference
					CE Inc:	\$21	\$20	\$0
					CN: RW Inc:	\$300 \$0	\$303 \$0	
		Completion	Reason(s):	The project cost to complete was within +/- 10 percent of the estimate.	RW:	\$0 \$0	\$0 \$0	CN Award
		9/21/2011			Utilities:	\$0	\$0	Cost + Cont. \$294
					NonContract:	\$0	\$0	9234
					Other:		\$0	
					Budget Transfer:		\$0	

Sep 27, 2012 MoDOT Page 56 of 132

County	Route	Job Number	SFY Award Date	Description of Improvement / Location	Estimate	:	Cost to Complete	Percent Difference
Phelps	72	9P0577B	1/2011	Pavement improvements from County Road 5220 to County Road 209.		\$ 1,705	<i>\$1,512</i>	-11.32%
					PE:	\$60	\$3	\$ Difference
					CE Inc:	\$106	\$71	-\$193
					CN:	\$1,539	\$1,437	
		Completion			RW Inc:	\$0	\$0	
		9/21/2011	Reason(s):	The cost estimate deviated from the actual cost due to competition among contractors and lower than expected engineering costs.	RW:	\$0	\$0	CN Award
		9/21/2011		contractors and tower than expected engineering costs.	Utilities:	\$0	\$0	Cost + Cont. \$1,436
					NonContract:	\$0	\$0	41,130
					Other:		\$0	
					Budget Transfer	:	\$0	
Pulaski	17	9L1111E	2/2011	Pavement improvements on Rte. 17 north of Rte. 133 in Pulaski County, Rte. 133		\$1,562	\$2,308	47.76%
				from the Maries County line to Richland in Pulaski County, and all of Rte. AB in	PE:	\$5	\$4	\$ Difference
				Pulaski County. \$650,000 from High Risk Rural Roads.	CE Inc:	\$100	\$118	\$746
					CN:	<i>\$1,457</i>	\$2,185	
					RW Inc:	\$0	\$0	
		Completion	Reason(s):	The seak estimate desirated forms the seak of seak does to account the season in months.	RW:	\$0	\$0	CN Award
		1/20/2012		The cost estimate deviated from the actual cost due to recent changes in market prices for project components and changes made to project during construction.	Utilities:	\$0	\$0	Cost + Cont. \$2,009
					NonContract:	\$0	\$0	\$2,009
					Other:	40	\$0	
					Budget Transfer	.	\$0	
Pulaski	44	2l2162Q	4/2010	On-call pavement repair from Laclede County to Rte. 63 in Phelps County.		<i>\$423</i>	\$269	-36.41%
				and the parameter product of the parameter and t	PE:	\$0	\$0	\$ Difference
					CE Inc:	\$28	\$18	
					CN:	\$395	\$250	
		Completion	Pageon(s):	The cost estimate deviated from the actual cost due to this being an on-call	RW Inc:	\$0 #0	\$0	CN Award
		7/21/2011	Reason(s):	repair project. The need for repairs was not as high as estimated.	RW: Utilities:	\$0 \$0	\$0 \$0	Cost + Cont.
					NonContract:	\$0 \$0	\$0 \$0) \$395
					Other:	40	\$0	
					Budget Transfer	:	\$0	

(Dollars in Thousands)

County	Route	Job Number	SFY Award Date	Description of Improvement / Location	Estimate	Cost to Complete	Percent Difference
Various	Various	8P2252	5/2011	On-call asphalt pavement repair on major routes throughout Central District.	\$10	\$55	-49.07%
					PE: \$	\$0	\$ Difference
					CE Inc: \$	7 \$6	-\$53
					CN: \$10	\$49	
		Completion			RW Inc: \$	\$0	
		2/21/2012	Reason(s):	The cost estimate deviated from the actual cost due to this being an on-call repair project. The need for repairs was not as high as estimated.	RW: \$	\$0	CN Award
		2/21/2012			Utilities: \$	\$0	Cost + Cont. \$100
					NonContract: \$	\$0	
					Other:	\$0	
					Budget Transfer:	\$0	
Washington	185	9L1111F	2/2011	Pavement improvements from Rte. K in Franklin County to Rte. T in Washington	\$83	7 \$790	-5.62%
				County.	PE: \$	\$7	\$ Difference
					CE Inc: \$5	\$42	-\$47
					CN: \$78	\$741	
		Completion			RW Inc: \$	\$0	
		2/21/2012	Reason(s):	The project cost to complete was within +/- 10 percent of the estimate.	RW: \$	\$0	CN Award
		2/21/2012		., ,	Utilities: \$	\$0	Cost + Cont. \$670
					NonContract: \$	\$0	
					Other:	\$0	
					Budget Transfer:	\$0	
Washington	Р	9L1111G	2/2011	Pavement improvements on Rtes. O and P in Washington County, Rtes. JJ and U in	\$1,23	\$1,169	5.11%
				Iron County. (Entire routes)	PE: \$		\$ Difference
					CE Inc: \$7		
					CN: \$1,14		
		Completion	Passan(s):		RW Inc:		CN Award
		5/4/2012	Reason(s):	The project cost to complete was within +/- 10 percent of the estimate.	RW: \$ Utilities: \$		Cost + Cont.
					NonContract: \$		\$1,011
					Other:	\$0	
					Budget Transfer:	\$0	
						70	

Sep 27, 2012 MoDOT Page 58 of 132

(Dollars in Thousands)

County	Route	Job Number	SFY Award Date	Description of Improvement / Location	Estima	te	Cost to Complete	Percent Difference
Franklin	100	6P1004	5/2008	Widen from 2 lanes to 4 lanes on same alignment from east of South Point Road		\$43,991	\$36,188	-17.74%
				to I-44. Cost share project with City of Washington. Cost share funds limited to \$20 million. Cost for B includes - r/w \$395,000 and construction \$6,168,000.	PE:	\$4,351	\$3,903	\$ Difference
				Cost for C includes - construction \$817	CE Inc:	\$2,028	\$1,833	-\$7803
					CN:	\$29,550	\$20,753	
		Commission			RW Inc:	\$720	\$482	
		Completion	Reason(s):	The cost estimate deviated from the actual cost due to practical design after the	RW:	\$5,519	\$7,690	CN Award
		8/5/2011		project was programmed, changes made to project during construction and	Utilities:	\$1,811	\$883	Cost + Cont. \$21,705
				lower than expected utilities.	NonContract:	\$12	\$45	<i>\$21,703</i>
					Other:		\$600	
					Budget Transfe	er:	\$0	
Franklin	44	612011	7/2009	Rebuild pavement from Viaduct Street to Route 100 West. *Economic Recovery		\$28,111	<i>\$18,781</i>	-33.19%
				Project*	PE:	\$861	\$980	\$ Difference
					CE Inc:	\$1,750	\$716	-\$9330
					CN:	\$25,500	\$17,070	
					RW Inc:	\$0	\$0	
		Completion	Reason(s):	The cost estimate deviated from the actual cost due to competition among	RW:	\$0	\$0	CN Award
		7/21/2011		contractors, a value engineering study (cost savings), lower than expected inspection costs and changes made to project during construction.	Utilities:	\$0	\$0	Cost + Cont. \$17,877
					NonContract:	\$0	\$15	\$17,677
					Other:	,	\$0	
					Budget Transfe	er:	\$0	
Franklin	50	6P1993	6/2009	Construct turn lanes at the intersection of Denmark Road/Progress Parkway.		\$988	\$1,027	3.95%
- Turnen		01 1333	0,2003	construct tarm takes at the intersection of Berman Road, Frogress Farking.	PE:	<i>\$100</i>	\$29	\$ Difference
					CE Inc:	<i>\$57</i>	\$212	\$39
					CN:	\$831	<i>\$786</i>	
		Completion	Posson(s):	The project cost to complete was within ±/ 10 percent of the estimate	RW Inc:	\$0 #0	\$0	CN Award
		7/6/2011	Reason(s):	The project cost to complete was within +/- 10 percent of the estimate.	RW: Utilities:	\$0 \$0	\$0 \$0	Cost + Cont.
					NonContract:	\$0 \$0	\$0	\$777
					Other:		\$0	
					Budget Transfe	er:	\$0	

Sep 27, 2012 **MoDOT** Page 59 of 132

(Dollars in Thousands)

County	Route	Job Number	SFY Award Date	Description of Improvement / Location	Estimate	Cost to Complete	Percent Difference
Franklin	50	6P2075	6/2009	Widen from two to five lanes from Rte. 47 South to west of Denmark Road. MoDOT Economic Development/Cost Share project with the City of Union. Maximum MoDOT share is \$3.5 million. City 50% share consists of \$1,888,800 EW STP funds, \$960,000 CMAQ, \$712,200 City.	\$7,705 PE: \$432 CE Inc: \$313	\$6,363 \$485 \$301	-17.42% \$ Difference -\$1342
		Completion 7/6/2011	Reason(s):	The cost estimate deviated from the actual cost due to lower than expected right of way costs and practical design after the project was programmed.	CN: \$4,567 RW Inc: \$5 RW: \$2,100 Utilities: \$278 NonContract: \$10 Other: Budget Transfer:	\$4,450 \$67 \$764 \$282 \$15 \$0 \$0	CN Award Cost + Cont. \$4,405
Jefferson	110	6S1905 Completion 2/21/2012	10/2009 Reason(s):	Rehabilitate 3 bridges on Rte. 110 at Rte. 67, Rte. E at Joachim Creek and Rte. W at Big River. Project includes bridges A2401, A2593, and A2895. The cost estimate deviated from the actual cost due to changing conditions after the estimate was established, changes made to project during construction and lower than expected engineering costs.	\$3,937 PE: \$260 CE Inc: \$236 CN: \$3,441 RW Inc: \$0 RW: \$0 Utilities: \$0 NonContract: \$0 Other: Budget Transfer:	\$2,256 \$47 \$186 \$2,023 \$0 \$0 \$0 \$0 \$0 \$0	-42.70% \$ Difference -\$1681 CN Award Cost + Cont. \$2,285
Jefferson	141	6B08011 Completion 6/6/2012	12/2010 Reason(s):	Bridge improvements on Rte. 141 over Rte. 21. Funded by GARVEE. Project involves bridge A2672. Part of the Safe and Sound program. The project cost to complete was within +/- 10 percent of the estimate.	### ### #### #########################	\$2,028 \$0 \$379 \$1,649 \$0 \$0 \$0 \$0 \$0	2.37% \$ Difference \$47 CN Award Cost + Cont. \$1,629

Sep 27, 2012 MoDOT Page 60 of 132

County	Route	Job Number	SFY Award Date	Description of Improvement / Location	Estimate	Cost to Complete	Percent Difference
Jefferson	30	6S1910	10/2009	Bridge rehabilitation (westbound lanes) over Heads Creek. Project involves bridge	\$1,195	\$887	-25.77%
				A3045.	PE: \$50	\$18	\$ Difference
					CE Inc: \$74	\$299	-\$308
					CN: \$1,077	\$570	
		Completion			RW Inc: \$0	\$0	
		2/21/2012	Reason(s):	The cost estimate deviated from the actual cost due to changing conditions after	RW: \$0	\$0	CN Award Cost + Cont.
				the estimate was established.	Utilities: \$0	\$0	\$579
					NonContract: \$0	\$0	
					Other:	\$0	
					Budget Transfer:	\$0	
Jefferson	P	651904	2/2010	Replace box culverts and pipes at various locations from north of Rte. 110 to	\$1,236	\$1,338	8.25%
				south of Rte. A.	PE: \$115	\$469	\$ Difference
					CE Inc: \$66	\$213	\$102
					CN: \$958	\$570	
		Completion			RW Inc: \$5	\$39	
		2/6/2012	Reason(s):	The project cost to complete was within +/- 10 percent of the estimate.	RW: \$7	\$45	CN Award Cost + Cont.
					Utilities: \$85	\$1	\$681
					NonContract: \$0	\$0	
					Other:	\$0	
					Budget Transfer:	\$0	
Jefferson	Various	6P2261	11/2009	Provide traffic signal interconnect and networking system on Rte. 21 at Rte. B and	\$1,029		-34.79%
				Rte. A, Rte. 61/67 from Rte. 61 to Meyer Road and Rte. Z from I-55 to Rte. 61/67. Maximum EW Gateway STP funds - \$858,200.	PE: \$100		\$ Difference -\$358
				waxiiiuiii Ew Gateway 311 Tulius - \$030,200.	CE Inc: \$54 CN: \$786		-\$330
					RW Inc: \$700		
		Completion	Reason(s):		RW: \$0		CN Award
		8/18/2011		The cost estimate deviated from the actual cost due to practical design after the project was programmed and lower than expected non-contractual costs.	Utilities: \$0		Cost + Cont. \$392
				project was programmed and tower than expected non-contractual costs.	NonContract: \$89		9332
					Other:	\$0	
					Budget Transfer:	\$0	

(Dollars in Thousands)

County	Route	Job Number	SFY Award Date	Description of Improvement / Location	Estimate		Cost to Complete	Percent Difference
St. Charles 3	364	6U1028S	2/2010	Grading, paving, bridge and one-way outer roads from .3 mile west of Central		\$7,244	<i>\$7,638</i>	5.44%
				School Road to Mid Rivers Mall Drive. Economic Recovery and Amendment 3 funded project. *Economic Recovery Project*	PE:	\$50	\$15	\$ Difference
				Tanded project. Economic Recovery Project	CE Inc:	\$462	\$458	\$394
					CN:	\$6,732	\$7,131	
		Completion			RW Inc:	\$0	\$0	
		1/5/2012	Reason(s):		RW:	\$0	\$0	CN Award
		1/3/2012		The project cost to complete was within +/- 10 percent of the estimate.	Utilities:	\$0	\$25	Cost + Cont. \$7,192
					NonContract:	\$0	\$8	, , ,
					Other:		\$0	
					Budget Transfer:		\$0	
St. Charles 6	64	6I2123B	9/2011	Pavement improvements 0.5 mile east of Rte. DD to west of Rte. K.		\$345	\$ 192	-44.35%
					PE:	\$20	\$4	\$ Difference
					CE Inc:	\$21	\$34	-\$153
					CN:	\$304	\$154	
		Completion			RW Inc:	\$0	\$0	
		6/20/2012	Reason(s):	The cost estimate deviated from the actual cost due to practical design after the project was programmed.	RW:	\$0	\$0	CN Award
		0/20/2012		, ,,	Utilities:	\$0	\$0	Cost + Cont. \$116
					NonContract:	\$0	\$0	·
					Other:		\$0	
					Budget Transfer:		\$0	
St. Charles 6	64	6P2311	6/2010	Correct erosion problems at Rte. K interchange.		\$224	<i>\$205</i>	-8.48%
					PE:	\$10	\$15	\$ Difference
1					CE Inc:	\$14	\$17	
1					CN:	\$200	\$173	
		Completion	Reason(s):	The project cost to complete was within +/- 10 percent of the estimate.	RW Inc: RW:	\$0 \$0	\$0 \$0	CN Award
		7/21/2011	1.Ca3U11(3).	The project cost to complete was within +7- to percent of the estimate.	Utilities:	\$0 \$0	\$0 \$0	Cost + Cont.
					NonContract:	\$0 \$0	\$0 \$0	\$166
					Other:	7.	\$0	
					Budget Transfer:		\$0	

Sep 27, 2012 MoDOT Page 62 of 132

County	Route	Job Number	SFY Award Date	Description of Improvement / Location	Estimate	.	Cost to Complete	Percent Difference
St. Charles	70	612083	12/2009	Resurfacing ramps and outer roads at Fifth St., Zumbehl Rd., Cave Springs Blvd.,		\$7,394	\$ 5,111	-30.88%
				and Mid Rivers Mall Drive interchanges.	PE:	\$652	\$40	\$ Difference
					CE Inc:	\$433	\$277	-\$2283
					CN:	\$6,309	<i>\$4,795</i>	
		Completion			RW Inc:	\$0	\$0	
		8/18/2011	Reason(s):	The cost estimate deviated from the actual cost due practical design after the project was programmed, lower than expected engineering costs and changes	RW:	\$0	\$0	CN Award
		0/10/2011		made to project during construction.	Utilities:	\$0	\$0	Cost + Cont. \$5,289
					NonContract:	\$0	\$0	¥3, <u>2</u> 63
					Other:		\$0	
					Budget Transfer	<i>:</i>	\$0	
St. Charles	94	6P2260	10/2009	Provide traffic signal interconnect and networking system Rte. 94 from 5th		\$2,199	\$1,339	-39.11%
				Street to Kingshighway, I-70 to Rte. 364 and Jungs Station Road to Rte. D. Maximum EW Gateway STP funds - \$1,514,000.	PE:	\$190	\$43	\$ Difference
				Waxiiiaii Ev daceway 511 Tailas \$1,514,000.	CE Inc:	\$68	\$105	-\$860
					CN:	\$989	\$1,191	
		Completion			RW Inc:	\$0	\$0	
		9/7/2011	Reason(s):	The cost estimate deviated from the actual cost due to lower than expected non-	RW:	\$0	\$0	CN Award
		3///2011		contractual costs.	Utilities:	\$0	\$0	Cost + Cont. \$652
					NonContract:	\$952	\$0	,
					Other:		\$0	
					Budget Transfer		\$0	
St. Charles	94	6Q2036	10/2009	Provide ITS devices from I-64 to north of I-70.		<i>\$721</i>	\$646	-10.40%
					PE:	\$100	\$82	\$ Difference
					CE Inc:	\$40	\$15	
					CN:	\$581	\$545	
		Completion	Reason(s):	The cost estimate deviated from the actual cost due to lower than expected engineering costs, changes made to project during construction and practical	RW Inc: RW:	\$0 \$0	\$0 \$0	CN Award
		9/7/2011		design after the project was programmed.	Utilities:	<i>\$0</i>	\$0 \$0	Cost + Cont.
					NonContract:	\$0	\$4	<i>\$565</i>
					Other:		\$0	
					Budget Transfer	:	\$0	

(Dollars in Thousands)

County	Route	Job Number	SFY Award Date	Description of Improvement / Location	Estimate	Cost to Complete	Percent Difference
St. Charles	94	6S2395	10/2011	Signal improvements at Rte. 94 east from Portwest Dr. to I-70 and Rte. 67 from	\$1,433	\$ 590	-58.83%
				Elm Grove Lane to 0.2 miles north of Rte. AC. Maximum CMAQ funds \$992,570.	PE: \$112	\$17	\$ Difference
					CE Inc: \$62	\$11	-\$843
					CN: \$907	\$418	
		Completion			RW Inc: \$0	\$0	
		6/20/2012	Reason(s):	The cost estimate deviated from the actual cost due to changing conditions after the estimate was established, competition among contractors, lower than	RW: \$0	\$0	CN Award
		6/20/2012		expected non-contractual costs, and lower than expected engineering costs.	Utilities: \$0	\$0	Cost + Cont. \$419
					NonContract: \$352	\$143	4 5
					Other:	\$0	
					Budget Transfer:	\$0	
St. Charles	94	6U1028E	7/2007	Grading, drainage, paving, one-way outer roads, bridges, retaining walls, signing,	<i>\$38,471</i>	<i>\$26,735</i>	-30.51%
				signals and lighting 0.5 mile west of Harvester Drive to 0.4 mile east of Harvester Drive. Page extension phase 2. Project involves new bridges.	PE: \$1,503	\$694	\$ Difference
				Drive. rage extension phase 2. Project involves new bridges.	CE Inc: \$1,691	\$1,216	-\$11736
					CN: \$26,077	\$19,262	
					RW Inc: \$700	\$60	
		Completion	Reason(s):	The cost estimate deviated from the actual cost due to practical design after the	RW: \$4,000	\$2,563	CN Award
		9/7/2011		project was programmed, competition among contractors and lower than expected utility, right of way and engineering costs.	Utilities: \$4,500	\$2,894	Cost + Cont. \$20,132
				expected utility, right of way and lengineering costs.	NonContract: \$0	\$14	<i>\$20,132</i>
					Other:	\$31	
					Budget Transfer:	\$0	
St. Charles	В	6B0801J	3/2011	Bridge improvements on Rte. B over Dardenne Creek. Funded by GARVEE.	\$568	\$636	11.97%
				Project involves bridge A0873. Part of the Safe and Sound program.	PE: \$25	\$14	\$ Difference
					CE Inc: \$35	\$84	\$68
					CN: \$508 RW Inc: \$0	\$539 \$0	
		Completion	Reason(s):	The cost estimate deviated from the actual cost due to recent changes in market	RW: \$0	\$0	CN Award
		2/21/2012		prices for project components and higher than expected inspection costs.	Utilities: \$0	\$0	Cost + Cont. \$568
				NonContract: \$0	\$0	4500	
					Other:	\$0	
					Budget Transfer:	\$0	

Sep 27, 2012 MoDOT Page 64 of 132

(Dollars in Thousands)

County	Route	Job Number	SFY Award Date	Description of Improvement / Location	Estimat	e	Cost to Complete	Percent Difference
St. Charles	Katy Trail	600030	2/2010	MDNR construction of approximately 2.5 miles of new Katy Trail from St. Charles		\$680	\$452	-33.53%
				to Machens. This project will complete the Katy Trail State Park. *Economic Recovery Project*	PE:	\$4	\$0	\$ Difference
				necovery Project	CE Inc:	\$20	\$56	-\$228
					CN:	\$656	\$396	
		Completion			RW Inc:	\$0	\$0	
		9/21/2011	Reason(s):	The cost estimate deviated from the actual cost due to practical design after the	RW:	\$0	\$0	CN Award
		3/21/2011		project was programmed.	Utilities:	\$0	\$0	Cost + Cont. \$383
					NonContract:	\$0	\$0	•
					Other:		\$0	
					Budget Transfer	r:	\$0	
St. Charles	MAIN ST	652358	0/0	Payment to St. Peters for pavement improvements from Dardenne Creek to		\$64	\$ 65	1.56%
				south of Park Street/Depot Avenue.	PE:	\$0	\$0	\$ Difference
					CE Inc:	\$0	\$1	\$1
					CN:	\$0	\$0	
		Completion			RW Inc:	\$0	\$0	
		5/30/2012	Reason(s):	The project cost to complete was within +/- 10 percent of the estimate.	RW:	\$0	\$0	CN Award
		3/30/2012			Utilities:	\$0	\$0	Cost + Cont. \$0
					NonContract:	\$64	\$64	
					Other:		\$0	
					Budget Transfer	r:	\$0	
St. Charles	MO 364	6U1028O	0/0	Payback for the right of way revolving fund loan for Page Avenue Phase 2 and 3		\$15,000	\$14,998	-0.01%
				(Rte. 40 at Rte. N to Rte. 94 to Jungs Station Road). Total amount of the payback is \$15 million.	PE:	\$0	\$0	\$ Difference
				is \$15 million.	CE Inc:	\$0	\$0	
					CN: RW Inc:	\$0 \$0	\$0 \$0	
		Completion	Reason(s):		RW:	<i>\$0</i>	\$0 \$0	CN Award
		1/3/2012		The project cost to complete was within +/- 10 percent of the estimate.	Utilities:	\$0	\$0	Cost + Cont. \$0
					NonContract:	\$15,000	\$14,998	
					Other:		\$0	
					Budget Transfer	r:	\$0	

Sep 27, 2012 MoDOT Page 65 of 132

(Dollars in Thousands)

County	Route	Job Number	SFY Award Date	Description of Improvement / Location	Estimate	Cost to Complete	Percent Difference
St. Louis	109	6S2370	3/2011	Repair slide south of Turkey Track Road. \$500,000 from Operating Budget.	\$564	\$970	71.99%
					PE: \$30	\$89	\$ Difference
					CE Inc: \$34	\$10	\$406
					CN: \$500	\$871	
		Completion		The cost estimate deviated from the actual cost due to changing conditions after	RW Inc: \$0	\$0	
		12/7/2011	Reason(s):	the estimate was established, excavation changes, higher than	RW: \$0	\$0	CN Award
		12///2011		expected design costs, and changes made to project during construction.	Utilities: \$0	\$0	Cost + Cont. \$828
					NonContract: \$0	\$0	,
					Other:	\$0	
					Budget Transfer:	\$0	
St. Louis	141	6P2259	10/2009	Provide traffic signal interconnect and networking system from north of I-64 to	\$747	\$671	-10.17%
				Rte. 61/67. Maximum EW Gateway STP funds - \$452,000.	PE: \$45	\$25	\$ Difference
					CE Inc: \$44	\$91	-\$76
					CN: \$643	\$555	
		Camaniatian			RW Inc: \$0	\$0	
		Completion 3/7/2012	Reason(s):	The cost estimate deviated from the actual cost due to competition among contractors, lower than expected design and utility costs, and changes made to	RW: \$0	\$0	CN Award
		3///2012		project during construction.	Utilities: \$15	\$0	Cost + Cont. \$569
					NonContract: \$0	\$0	7202
					Other:	\$0	
					Budget Transfer:	\$0	
St. Louis	141	6Q2037	10/2009	Provide ITS devices from north of I-64 to Rte. 61/67. CMAQ funds - \$35,000.	\$1,464	\$1,277	-12.77%
					PE: \$420	\$133	\$ Difference
					CE Inc: \$67	\$40	
					CN: \$977	\$1,084	
		Completion	Reason(s):	The cost estimate deviated from the actual cost due to lower than expected	RW Inc: \$0 RW: \$0	\$0	CN Award
		3/7/2012	neason(s).	engineering costs.	RW: \$0 Utilities: \$0	\$0 \$0	Cost + Cont.
					NonContract: \$0	\$21	\$983
					Other:	\$0	
					Budget Transfer:	\$0	

Sep 27, 2012 **MoDOT** Page 66 of 132

				K3W0.Z1.733.Z(3,0)			(D)	ollars in Thousan
County	Route	Job Number	SFY Award Date	Description of Improvement / Location	Estimate		Cost to Complete	Percent Difference
St. Louis	170	612251	3/2011	Bridge improvements at the Delmar Boulevard overpass.		<i>\$2,736</i>	<i>\$3,229</i>	18.02%
					PE:	\$265	\$360	\$ Difference
					CE Inc:	\$159	\$382	\$493
					CN:	\$2,311	\$2,486	
		Completion			RW Inc:	\$0	\$0	
		6/20/2012	Reason(s):	The cost estimate deviated from the actual cost due to higher than expected engineering costs and changes made to project during construction.	RW:	\$0	\$0	CN Award
		0/20/2012			Utilities:	\$0	\$0	Cost + Cont. \$2,174
					NonContract:	\$1	\$0	, , , , ,
					Other:		\$0	
					Budget Transfer:		\$0	
St. Louis	170	6Q1833	6/2008	Install ITS devices from I-270 to I-64.		\$6,968	\$7,814	12.14%
					PE:	\$1,300	\$34	\$ Difference
				CE Inc:	\$364	\$1,851	\$846	
					CN:	\$5,304	\$5,836	CN Award Cost + Cont. \$4,776
		Completion		Reason(s): The cost estimate deviated from the actual cost due to changes made to project during construction and higher than expected inspection costs.	RW Inc:	\$0	\$0	
		12/7/2011	Reason(s):		RW:	\$0	\$0	
		12///2011			Utilities:	\$0	\$0	
					NonContract:	\$0	\$94	
					Other:		\$0	
					Budget Transfer:		\$0	
St. Louis	180	652214	6/2010	Signal and lighting reconstruction Rte. 180 at Hanley Road Rte. N at McCluer High		<i>\$637</i>	<i>\$727</i>	14.13%
				School and Rte. AC at Parker Road.	PE:	<i>\$57</i>	\$58	\$ Difference
					CE Inc:	\$37	\$137	\$90
					CN:	\$543	\$532	
	Completion 9/7/2011	Reason(s).	The cost estimate deviated from the actual cost due to higher than expected	RW Inc: RW:	\$0 \$0	\$0 \$0	CN Award	
		icason(s).	inspection costs.	Utilities:	\$0 \$0	\$0 \$0	Cost + Cont.	
					NonContract:	\$0 \$0	\$0 \$0	\$574
				Other:	70	<i>\$0</i>		
					Budget Transfer:		\$0	

(Dollars in Thousands)

County	Route	Job Number	SFY Award Date	Description of Improvement / Location	Estimate	Cost to Complete	Percent Difference
St. Louis	21	6P2257	11/2009	Provide traffic signal interconnect and networking system on Rte. 21 from Baptist	\$1,09	\$697	-36.41%
				Church Road to Rte. 141, Rte. 61/67 from Lindbergh to Mehl Avenue and Rte. 50 from Rte. 61/67 to Barracksview Road. Maximum EW Gateway STP funds -	PE: \$11	\$78	\$ Difference
				\$972,000.	CE Inc: \$5	\$16	-\$399
					CN: \$75	\$603	
		Completion			RW Inc:	\$0	
		7/6/2011	Reason(s):	The cost estimate deviated from the actual cost due to practical design after the	RW:	\$0	CN Award
		77072011		project was programmed and lower than expected non-contractual and utility	Utilities: \$8	\$0	Cost + Cont. \$527
				costs.	NonContract: \$9	\$0	, ,
					Other:	\$0	
					Budget Transfer:	\$0	
St. Louis	231	6P2352	2/2011	School signal installation at Oakville Middle School. Cost participation with	\$25	\$243	-2.80%
				Mehlville School District for \$80,000.	PE: \$1	\$19	\$ Difference
					CE Inc: \$1	\$68	-\$7
					CN: \$20	\$156	
		Completion			RW Inc:	\$0	
		12/7/2011	Reason(s):	The project cost to complete was within +/- 10 percent of the estimate.	RW: \$	\$0	CN Award
		12///2011		., ,	Utilities: \$	\$0	Cost + Cont. \$160
					NonContract: \$2	\$0	·
					Other:	\$0	
					Budget Transfer:	\$0	
St. Louis	270	6B0801K	10/2010	Bridge improvements on south outer road I-270 over Coldwater Creek. Funded	\$41	9 \$482	15.04%
				by GARVEE. Project involves bridge A0210. Part of the Safe and Sound program.	PE: \$2		\$ Difference
					CE Inc: \$2		\$63
					CN: \$35 RW Inc: \$		
		Completion	Reason(s):	The cost estimate deviated from the actual cost due to recent changes in market	RW:		CN Award
		11/4/2011		prices for project components and higher than expected engineering costs.	Utilities: \$		Cost + Cont. \$410
					NonContract: \$2	· ·	Ψ 7 10
					Other:	\$0	
					Budget Transfer:	\$0	

Sep 27, 2012 MoDOT Page 68 of 132

County	Route	Job Number	SFY Award Date	Description of Improvement / Location	Estimate		Cost to Complete	Percent Difference
St. Louis	270	611885	5/2010	Rehabilitate bridges at the I-64 directional interchange. Project involves bridges		\$ 5,071	<i>\$3,015</i>	-40.54%
				A4581, A4580, A4650, A4651, A4652, A4653, A4654, and A4657.	PE:	\$394	<i>\$187</i>	\$ Difference
					CE Inc:	\$300	\$210	-\$2056
					CN:	\$4,377	\$2,617	
		Completion			RW Inc:	\$0	\$0	
		11/21/2011	Reason(s):	The cost estimate deviated from the actual cost due to practical design after the project was programmed, lower than expected engineering costs and changes	RW:	\$0	\$0	CN Award
		11/21/2011		made to project during construction.	Utilities:	\$0	\$0	Cost + Cont. \$2,834
					NonContract:	\$0	\$0	, , , , ,
					Other:		\$0	
					Budget Transfer.	:	\$0	
St. Louis	270	611965	5/2010	Rehabilitate bridge decks over Rott Road and I-44. Project involves bridges A1026		\$3,894	\$ 3,557	-8.65%
				and A1006.	PE:	\$285	\$52	\$ Difference
					CE Inc:	\$232	\$280	-\$337
					CN:	\$3,377	\$3,224	
		Completion			RW Inc:	\$0	\$0	
		4/19/2012	Reason(s):	The project cost to complete was within +/- 10 percent of the estimate.	RW:	\$0	\$0	CN Award
		4/13/2012		., ,	Utilities:	\$0	\$0	Cost + Cont. \$3,377
					NonContract:	\$0	\$0	
					Other:		\$0	
					Budget Transfer.	:	\$0	
St. Louis	30	6S2054	11/2009	Add left turn lane for dual westbound lanes on Rte. 30, add left turn lane for dual		\$3,139	\$3,223	2.68%
				northbound lanes on Rte. 21, and add right turn lane on eastbound Rte. 30.	PE:	\$350	\$386	\$ Difference
				Maximum EW Gateway STP funds - \$2.52 million.	CE Inc:	\$112	\$38	\$84
					CN: RW Inc:	\$1,631 \$0	\$826 \$346	
		Completion	Reason(s):		RW:	\$1,040	\$1,627	CN Award
		11/4/2011		The project cost to complete was within +/- 10 percent of the estimate.	Utilities:	\$5	\$0	Cost + Cont. \$773
					NonContract:	\$1	\$0	41,5
					Other:		\$0	
					Budget Transfer.		\$0	

(Dollars in Thousands)

County	Route	Job Number	SFY Award Date	Description of Improvement / Location	Estimate	Cost to Complete	Percent Difference
St. Louis	367	652334	6/2011	Signal, lighting and ADA improvements at Comet Drive, Berwyn Drive and St. Cyr	\$624	\$578	-7.37%
				Road. \$500,000 from Operating Budget.	PE: \$90	\$37	\$ Difference
					CE Inc: \$34	\$73	-\$46
					CN: \$500	\$468	
		Completion			RW Inc: \$0	\$0	
		6/6/2012	Reason(s):	The project cost to complete was within +/- 10 percent of the estimate.	RW: \$0	\$0	CN Award Cost + Cont.
		0, 0, 2012			Utilities: \$0	\$0	\$490
					NonContract: \$0	\$0	
					Other:	\$0	
					Budget Transfer:	\$0	
St. Louis	44	612107	7/2007	Restripe existing roadway to provide five lanes in each direction from I-270 to	\$2,940	\$3,738	27.14%
				Grand Avenue.	PE: \$55	\$80	\$ Difference
					CE Inc: \$185	\$415	\$798
					CN: \$2,700	\$3,243	
		Completion			RW Inc: \$0	\$0	
		10/20/2011	Reason(s):	The cost estimate deviated from the actual cost due to changes made to project	RW: \$0	\$0	CN Award
		10/20/2011		during construction and higher than expected engineering costs.	Utilities: \$0	\$0	Cost + Cont. \$2,733
					NonContract: \$0	\$0	
					Other:	\$0	
					Budget Transfer:	\$0	
St. Louis	44	612299	7/2010	Pavement improvements to eliminate ponding from west of Central Ave. to east	\$1,363	\$727	-46.66%
				of Six Flags Rd.	PE: \$30	\$73	\$ Difference
					CE Inc: \$86	\$82	
					CN: \$1,247 RW Inc: \$0	\$572 \$0	
		Completion	Reason(s):	The cost estimate deviated from the actual cost due to a value engineering study	RW: \$0	\$0	CN Award
		8/18/2011		(cost savings) and changes made to project during construction.	Utilities: \$0	\$0	Cost + Cont. \$729
					NonContract: \$0	\$0	Ψ, Σ,
					Other:	\$0	
					Budget Transfer:	\$0	

Sep 27, 2012 MoDOT Page 70 of 132

County	Route	Job Number	SFY Award Date	Description of Improvement / Location	Estimate	Cost to Complete	Percent Difference
St. Louis	55	6I1541B	6/2009	Replace 3 bridges and rehabilitate 3 bridges, resurface ramps, upgrade signals,	\$11	,871 \$8,414	-29.12%
				lighting, fencing, signing and sidewalks from Rte. 61/67 (Lindbergh Blvd.) to 4500 Broadway. Involves bridges A1182, A1081, A1189, A1078, A594, & A594R.	PE: \$1	\$1,086	\$ Difference
				\$2,155,000 from sale of right of way.	CE Inc:	\$671 \$493	-\$3457
					CN: \$9	9,784 \$6,835	
		Completion			RW Inc:	\$0 \$0	
		2/21/2012	Reason(s):	The cost estimate deviated from the actual cost due to a value engineering study	RW:	\$0 \$0	CN Award
		2/21/2012		(cost savings), practical design after the project was programmed and lower than	Utilities:	\$0 \$0	Cost + Cont. \$6,824
				expected engineering costs.	NonContract:	\$16 \$0	\$ 0,02 T
					Other:	\$0	
					Budget Transfer:	\$0	
St. Louis	55	612399	10/2011	ITS improvements on I-55 and Rte. 67 from I-255 to American Legion/Rte. 61.		\$251 \$170	-32.27%
				Maximum CMAQ funds \$176,880.	PE:	\$20 \$12	\$ Difference
					CE Inc:	\$8 \$22	#04
						\$123 \$136	
					RW Inc:	\$0 \$0	
		Completion	Reason(s):	The cost estimate deviated from the actual cost due to lower than expected non-	RW:	\$0 \$0	CN Award
		6/20/2012		contractual costs and competition among contractors.	Utilities:	\$0 \$0	Cost + Cont. \$84
						\$100 \$0	, -
					Other:	\$0	
					Budget Transfer:	\$0	
St. Louis	61	6P2062G	0/0	Signal optimization on Rte. 61 from Big Bend Boulevard to Rte. 21 (Tesson Ferry	-	\$100 \$77	-23.00%
St. Louis		01 20020	0,0	Road) and Rte. 366 from Geyer Road to Cheshire Lane. Funded with CMAQ funds	PE:	\$0 \$0	\$ Difference
				(80%).	CE Inc:	\$0 \$0	-\$23
						\$100 \$77	
		Completion	D (2)		RW Inc:	\$0 \$0	
		9/28/2011	Reason(s):	The cost estimate deviated from the actual cost due to changing conditions after	RW: Utilities:	\$0 \$0 \$0 \$0	CN Award Cost + Cont. \$0
				the estimate was established.	NonContract:	\$0 \$0	Cost + Com. \$0
					Other:	\$0	
					Budget Transfer:	\$0	

(Dollars in Thousands)

County	Route	Job Number	SFY Award Date	Description of Improvement / Location	Estimate	Cost to Complete	Percent Difference
St. Louis	61	6P2400	10/2011	Install flashing left turn arrow on Rte. 61 from Kirkwood Commons to Meramec	\$74	\$448	-39.78%
				Bottom Road, Rte. 67 from St. Ferdinand Street to Flower Valley, and Rte. 100 from South Mason to Best Buy (near Clarkson Road). Maximum CMAQ funds	PE: \$5	\$17	\$ Difference
				\$504,000.	CE Inc: \$4	\$53	-\$296
					CN: \$64	\$ \$378	
		Completion			RW Inc: \$	\$0	
		6/20/2012	Reason(s):	The cost estimate deviated from the actual cost due to changing conditions after	RW: \$	\$0	CN Award
		0/20/2012		the estimate was established, competition among contractors and lower than	Utilities: \$	\$0	Cost + Cont. \$400
				expected design cost.	NonContract: \$	\$0	, , , , ,
					Other:	\$0	
					Budget Transfer:	\$0	
St. Louis	61	6S2165	4/2010	Pavement improvements from Rte. 21 to Mehl.	\$1,29	\$1,317	1.39%
					PE: \$8	\$113	\$ Difference
					CE Inc: \$7	\$102	\$18
					CN: \$1,13	\$1,101	
		Completion			RW Inc: \$	\$0	
		7/6/2011	Reason(s):	The project cost to complete was within +/- 10 percent of the estimate.	RW: \$	\$0	CN Award
		77072011			Utilities: \$	\$0	Cost + Cont. \$1,104
					NonContract: \$	\$0	
					Other:	\$0	
					Budget Transfer:	\$0	
St. Louis	64	6P1884	7/2010	Bridge improvements at Rte. 40 westbound on-ramp from Chesterfield Airport	\$72	\$584	-19.45%
				Road. Project involves bridge A2168.	PE: \$30		\$ Difference
					CE Inc: \$2		-\$141
					CN: \$39 RW Inc: \$		
		Completion	Reason(s):	The cost estimate deviated from the actual cost due to lower than expected	RW: \$		CN Award
		10/20/2011		design costs.	Utilities: \$		Cost + Cont. \$411
					NonContract: \$		Ψ ~ 11
					Other:	\$0	
					Budget Transfer:	\$0	

 Sep 27, 2012
 MoDOT
 Page 72 of 132

County	Route	Job Number	SFY Award Date	Description of Improvement / Location	Estimate		Cost to Complete	Percent Difference
St. Louis	64	6P1900	7/2010	Bridge improvements at Rte. 340. Project involves bridge A1681.		\$300	\$228	-24.00%
					PE:	\$80	\$41	\$ Difference
					CE Inc:	\$14	\$7	-\$72
					CN:	\$206	\$179	
		Completion		The cost estimate deviated from the actual cost due to changes made to project	RW Inc:	\$0	\$0	
		10/20/2011	Reason(s):	during construction and lower than expected engineering costs.	RW:	\$0	\$0	CN Award Cost + Cont.
		10/20/2011			Utilities:	\$0	\$0	\$256
					NonContract:	\$0	\$0	
					Other:		\$0	
					Budget Transfer:		\$0	
St. Louis	64	6P1901	7/2010	Bridge improvements at the Spirit of St. Louis Boulevard overpass. Project		\$1,552	<i>\$1,701</i>	9.60%
				involves bridge A2169.	PE:	\$64	\$81	\$ Difference
					CE Inc:	\$96	\$50	\$149
					CN:	1,392	\$1,570	
		Completion			RW Inc:	\$0	\$0	
		10/20/2011	Reason(s):	The project cost to complete was within +/- 10 percent of the estimate.	RW:	\$0	\$0	CN Award Cost + Cont.
		10/20/2011			Utilities:	\$0	\$0	\$1,587
					NonContract:	\$0	\$0	
					Other:		\$0	
					Budget Transfer:		\$0	
St. Louis	64	6P1977	7/2010	Westbound bridge improvements over Missouri River. Project involves bridge		\$1,723	<i>\$3,585</i>	108.07%
				J1000R.	PE:	\$145	<i>\$125</i>	\$ Difference
					CE Inc:	\$101	\$160	\$1862
					CN: \$ RW Inc:	\$1,477 \$0	\$3,300 \$0	
		Completion	Reason(s):	The cost estimate deviated from the actual cost due to additional requirements	RW:	\$0 \$0	\$0 \$0	CN Award
		10/20/2011		after estimates were established and changes made to project during	Utilities:	\$0	\$0	Cost + Cont.
				construction.	NonContract:	\$0	\$0	\$3,093
					Other:		\$0	
					Budget Transfer:		\$0	

(Dollars in Thousands)

County	Route	Job Number	SFY Award Date	Description of Improvement / Location	Estimate		Cost to Complete	Percent Difference
St. Louis	64	6Q2037C	0/0	ITS operation, staff and equipment at the Transportation Management Center		\$851	\$191	-77.56%
				(TMC) building.	PE:	\$1	\$0	\$ Difference
					CE Inc:	\$0	\$0	-\$660
					CN:	\$0	\$0	
		Completion			RW Inc:	\$0	\$0	
		5/30/2012	Reason(s):	The cost estimate deviated from the actual cost due to expenses being charged	RW:	\$0	\$0	CN Award
		3/30/2012		to the District Operations budget.	Utilities:	\$0	\$0	Cost + Cont. \$0
					NonContract:	\$850	\$191	
					Other:		\$0	
					Budget Transfer.	•	\$0	
St. Louis	64	6Q2037F	0/0	ITS system upgrades at the Transportation Management Center (TMC) building.		\$ 751	\$ 979	30.36%
					PE:	\$1	\$0	\$ Difference
					CE Inc:	\$0	\$0	\$228
					CN:	\$0	\$0	
		Completion			RW Inc:	\$0	\$0	
		5/30/2012	Reason(s):	The cost estimate deviated from the actual cost due to higher than expected non-contractual costs.	RW:	\$0	\$0	CN Award
		3/30/2012			Utilities:	\$0	\$0	Cost + Cont. \$0
					NonContract:	\$750	\$979	
					Other:		\$0	
					Budget Transfer.	•	\$0	
St. Louis	64	6Q2038D	0/0	ITS operations at the Transportation Management Center (TMC) building.		\$1,401	\$940	-32.91%
					PE:	\$1	\$0	\$ Difference
					CE Inc:	\$0	\$0	\$461
					CN:	\$0 #0	\$0	
		Completion	Reason(s):	The cost estimate deviated from the actual cost due to lower than expected cost	RW Inc: RW:	\$0 \$0	\$0 \$0	CN Award
		5/30/2012		for ITS operations.	Utilities:	\$0 \$0	\$0 \$0	Cost + Cont. \$0
					NonContract:	\$1,400	<i>\$940</i>	2220 2011 40
					Other:		\$0	
					Budget Transfer.		\$0	

Sep 27, 2012 **MoDOT** Page 74 of 132

County	Route	Job Number	SFY Award Date	Description of Improvement / Location	Estimate	Cost to Complete	Percent Difference
St. Louis	67	6Q2037H	11/2009	Provide ITS devices from Rte. 267 to the Missouri River.	\$1,366	\$1,136	-16.84%
					PE: \$50	\$78	\$ Difference
					CE Inc: \$82	\$151	-\$230
					CN: \$1,191	\$897	
		Completion		The cost estimate deviated from the actual cost due to competition among	RW Inc: \$0	\$0	
		11/21/2011	Reason(s):	contractors, changes made to project during construction and lower than	RW: \$0	\$0	CN Award
		11,21,2011		expected non-contractual costs.	Utilities: \$0	\$0	Cost + Cont. \$942
					NonContract: \$43	\$11	
					Other:	\$0	
					Budget Transfer:	\$0	
St. Louis City	115	6P2305B	0/0	Signal optimization on Rte. 115 from Goodfellow to N. Florissant, Rte. 367 from	\$153	\$154	0.65%
				MO Veteran's Home to Jennings Station Road and Rte. AC from Hazelwood Central to Lucas & Hunt. Maximum EW STP funds - \$279,000 for 6P2305 and	PE: \$0	\$0	\$ Difference
				6P2305B.	CE Inc: \$0	\$0	\$1
					CN: \$153	\$154	
		Completion			RW Inc: \$0	\$0	
		5/30/2012	Reason(s):		RW: \$0	\$0	CN Award
		3/30/2012		The project cost to complete was within +/- 10 percent of the estimate.	Utilities: \$0	\$0	Cost + Cont. \$0
					NonContract: \$0	\$0	
					Other:	\$0	
					Budget Transfer:	\$0	
St. Louis City	44	611968	1/2010	Rehabilitate bridge over Arsenal Street. Project involves bridge A2304.	\$3,210	\$1,640	-48.91%
					PE: \$410	\$102	\$ Difference
					CE Inc: \$176	\$118	
					CN: \$2,568 RW Inc: \$0	\$1,420 \$0	
		Completion	Reason(s):	The cost estimate deviated from the actual cost due to practical design after the	RW Inc: \$0 RW: \$0	\$0	CN Award
		9/7/2011	11000011(0)	project was programmed and lower than expected engineering.	Utilities: \$55	\$0	Cost + Cont.
					NonContract: \$1	\$0	\$1,493
					Other:	\$0	
					Budget Transfer:	\$0	

(Dollars in Thousands)

County	Route	Job Number	SFY Award Date	Description of Improvement / Location	Estimate	Cost to Complete	Percent Difference
St. Louis City	55	6I1541C	6/2010	Replace bridges at Delor Street and Holly Hills Road over I-55. Project involves	\$3,533	\$3,448	-2.41%
				bridges A1081R and A1078R.	PE: \$270	\$259	\$ Difference
					CE Inc: \$210	\$331	-\$85
					CN: \$3,053	<i>\$2,827</i>	
		Completion			RW Inc: \$0	\$0	
		3/7/2012	Reason(s):	The project cost to complete was within +/- 10 percent of the estimate.	RW: \$0	\$0	CN Award Cost + Cont.
		3,7,2012			Utilities: \$0	\$31	\$2,758
					NonContract: \$0	\$0	
					Other:	\$0	
					Budget Transfer:	\$0	
St. Louis City	55	612080	4/2010	Roadway improvements on I-55 from south of the Poplar Street Bridge to	<i>\$1,358</i>	<i>\$1,279</i>	-5.82%
				I-44/I-55 interchange and on I-44 from I-44/I-55 interchange to west of Grand Avenue.	PE: \$132	\$53	\$ Difference
				/venue.	CE Inc: \$79	<i>\$97</i>	-\$79
					CN: \$1,146	\$1,128	
		Completion			RW Inc: \$0	\$0	
		8/18/2011	Reason(s):		RW: \$0	\$0	CN Award
		0/10/2011		The project cost to complete was within +/- 10 percent of the estimate.	Utilities: \$0	\$0	Cost + Cont. \$1,203
					NonContract: \$1	\$0	
					Other:	\$0	
					Budget Transfer:	\$0	
St. Louis City	55	612302	10/2010	Bridge improvements on the Poplar Street bridge. Project involves bridge A1500.	\$3,218	\$2,840	-11.75%
				Cost participation project with IDOT.	PE: \$100	\$7	\$ Difference
					CE Inc: \$200	<i>\$106</i>	
					CN: \$2,918 RW Inc: \$0	<i>\$2,727</i> <i>\$0</i>	
		Completion	Reason(s):	The cost estimate deviated from the actual cost due to practical design after the	RW: \$0	\$0	CN Award
		11/21/2011		project was programmed and lower than expected engineering costs.	Utilities: \$0	\$0	Cost + Cont. \$2,549
					NonContract: \$0	\$0	7-,5 /5
					Other:	\$0 \$0	
					Budget Transfer:	⊅ <i>U</i>	

Sep 27, 2012 MoDOT Page 76 of 132

County	Route	Job Number	SFY Award Date	Description of Improvement / Location	Estimate	Cost to Complete	Percent Difference
St. Louis City	70	610984B	1/2010	Construct new Mississippi River Bridge from North Broadway to the Missouri	\$19,409	<i>\$12,570</i>	-35.24%
				approach of the Mississippi River. Project let by MoDOT with \$213 million in funding from IDOT, a SAFETEA-LU earmark of \$75 million for Missouri and a	PE: \$672	\$202	\$ Difference
				GARVEE loan.	CE Inc: \$1,302	\$379	-\$6839
					CN: \$15,435	\$10,876	
		Completion			RW Inc: \$0	\$0	
		5/4/2012	Reason(s):	The cost estimate deviated from the actual cost due to practical design after the	RW: \$0	\$0	CN Award
		3/4/2012		project was programmed, lower than expected engineering and lower utility	Utilities: \$2,000	\$708	Cost + Cont. \$11,203
				costs.	NonContract: \$0	\$6	, , , , ,
					Other:	\$399	
					Budget Transfer:	\$0	
St. Louis City	70	611636	0/0	Develop R/W plans for purchase of temporary construction easements for rehab	<i>\$125</i>	\$21	-83.20%
				of McKinley Bridge at the approach to McKinley Bridge on the Missouri side. No bridge number. Project will be let by IDOT. IDOT is responsible for design and	PE: \$15	\$4	\$ Difference
				construction of project.	CE Inc: \$0	\$0	-\$104
					CN: \$0	\$0	
		Completion			RW Inc: \$10	\$13	
		5/30/2012	Reason(s):		RW: \$100	\$3	CN Award
		3/30/2012		The cost estimate deviated from the actual cost due to lower than expected right of way and design costs.	Utilities: \$0	\$0	Cost + Cont. \$0
				of way and design costs.	NonContract: \$0	\$0	
					Other:	\$0	
					Budget Transfer:	\$0	
St. Louis City	70	611996	3/2011	Bridge improvements on Poplar Street Bridge. Project involves bridge A15007.	\$5,900	\$3,417	-42.08%
				Cost participation project with IDOT.	PE: \$1,100	\$32	\$ Difference
					CE Inc: \$308	\$96	
					CN: \$4,491 RW Inc: \$0	\$3,288	
		Completion	Reason(s):	The cost estimate deviated from the actual cost due to changing conditions after	RW: \$0	\$0 \$0	CN Award
		3/7/2012		the estimate was established and lower than expected engineering costs.	Utilities: \$0	\$0	Cost + Cont.
					NonContract: \$1	\$0	\$2,855
					Other:	\$0	
					Budget Transfer:	\$0	

(Dollars in Thousands)

County	Route	Job Number	SFY Award Date	Description of Improvement / Location	Estimate	Cost to Complete	Percent Difference
St. Louis City	70	6U1086C	11/2010	Bridge improvements over I-70 at Cass Avenue and pavement, drainage, signals,	<i>\$18,795</i>	\$4,764	-74.65%
				and lighting at Broadway and Cass Avenue intersection. Involves bridge A6426. Funded by GARVEE.	PE: \$11,575	\$133	\$ Difference
				Tunded by GARVEE.	CE Inc: \$444	\$3	-\$14031
					CN: \$6,476	\$3,978	
		Completion			RW Inc: \$0	\$0	
		5/4/2012	Reason(s):	The cost estimate deviated from the actual cost due to lower than expected	RW: \$0	\$0	CN Award
		3/4/2012		engineering costs and practical design after the project was programmed.	Utilities: \$300	\$442	Cost + Cont. \$4,078
					NonContract: \$0	\$147	7 3,21 2
					Other:	\$61	
					Budget Transfer:	\$0	
Ste.	55	6110101	6/2010	Construct new weigh station at Bloomsdale. Major project made possible by	\$2,230	\$2,628	17.85%
Genevieve				Amendment 3 and Motor Carrier Grant \$80,000.	PE: \$50	\$0	\$ Difference
					CE Inc: \$140	\$159	\$398
					CN: \$2,040	\$2,443	
					RW Inc: \$0	\$0	
		Completion	Reason(s):	The cost estimate deviated from the actual cost due to additional requirements	RW: \$0	\$0	CN Award
		9/7/2011		after estimates were established.	Utilities: \$0	\$0	Cost + Cont. \$2,610
					NonContract: \$0	\$25	\$2,010
					Other:	\$0	
					Budget Transfer:	\$0	
Various	Various	2I2162K	4/2010	On-call interstate concrete pavement repair at various locations in St. Louis	\$395	\$440	11.39%
				metro area.	PE: \$0	\$0	\$ Difference
					CE Inc: \$0	\$35	\$45
					CN: \$390	\$405	
		Completion	_ ,		RW Inc: \$0	\$0	CN Award
		1/20/2012	Reason(s):	The cost estimate deviated from the actual cost due to this being an on-call repair project. The need for repairs was higher than estimated.	RW: \$0	\$0	Cost + Cont.
				repair project. The need for repairs was nighter than estimated.	Utilities:\$0NonContract:\$5	\$0 \$0	\$390
					Other:	\$0 \$0	
					Budget Transfer:	\$0 \$0	
						-	

Sep 27, 2012 MoDOT Page 78 of 132

County	Route	Job Number	SFY Award Date	Description of Improvement / Location	Estimate		Cost to Complete	Percent Difference
Various	Various	2I2162L	4/2010	On-call interstate asphalt pavement repair at various locations in Franklin and		\$ 395	\$803	103.29%
				Jefferson Counties.	PE:	\$0	\$0	\$ Difference
					CE Inc:	\$0	\$46	\$408
					CN:	\$390	<i>\$757</i>	
		Completion			RW Inc:	\$0	\$0	
		2/6/2012	Reason(s):	The cost estimate deviated from the actual cost due to this being an on-call	RW:	\$0	\$0	CN Award
		2/0/2012		repair project. The need for repairs was higher than estimated.	Utilities:	\$0	\$0	Cost + Cont. \$390
					NonContract:	\$5	\$0	,
					Other:		\$0	
					Budget Transfer:		\$0	
Various	Various	2I2162M	4/2010	On-call interstate asphalt pavement repair at various locations in St. Charles and		\$395	<i>\$1,593</i>	303.29%
				St. Louis Counties and St. Louis City.	PE:	\$0	\$0	\$ Difference
					CE Inc:	\$0	\$231	\$1198
					CN:	\$390	\$1,362	
		Completion			RW Inc:	\$0	\$0	
		2/6/2012	Reason(s):	The cost estimate deviated from the actual cost due to this being an on-call	RW:	\$0	\$0	CN Award
		2/6/2012		repair project. The need for repairs was higher than estimated.	Utilities:	\$0	\$0	Cost + Cont. \$390
					NonContract:	\$5	\$0	4550
					Other:		\$0	
					Budget Transfer:		\$0	
Various	Various	612171	6/2010	Bridge maintenance at various locations in St. Louis County, St. Louis City and		\$1,180	\$1,839	55.85%
				Jefferson County.	PE:	\$90	\$12	\$ Difference
					CE Inc:	\$70	\$164	\$659
					CN: RW Inc:	\$1,020 \$0	<i>\$1,597</i> <i>\$0</i>	
		Completion	Reason(s):	The cost estimate deviated from the actual cost due to changing conditions after	RW:	\$0 \$0	\$0 \$0	CN Award
		1/5/2012		the estimate was established, changes made to project during construction and higher than expected non-contractual costs.	Utilities:	\$0	\$0	Cost + Cont.
				nigher than expected non-contractual costs.	NonContract:	\$0	\$66	\$1,294
					Other:		\$0	
					Budget Transfer:		\$0	

(Dollars in Thousands)

County	Route	Job Number	SFY Award Date	Description of Improvement / Location	Estimate	.	Cost to Complete	Percent Difference
Various	Various	6P2258	11/2009	Provide traffic signal interconnect and networking system Rte. 67 from Rte. 94 to		\$2,469	\$1,616	-34.55%
				Rte. 367, Rte. AC from Hazelwood Central to Rte. 67 and Rte. 367 from I-270 to Jennings Station Road. Maximum EW Gateway STP funds - \$1.680 million.	PE:	\$210	\$47	\$ Difference
				Jennings Station Road. Maximum Ew Gateway 511 Tunus - \$1.000 million.	CE Inc:	\$120	\$205	-\$853
					CN:	\$1,748	\$1,353	
		Completion			RW Inc:	\$0	\$0	
			Reason(s):	The cost estimate deviated from the actual cost due to performing projects in	RW:	\$0	\$0	CN Award
		11/21/2011		combination and lower than expected design, non-contractual and utility costs.	Utilities:	\$144	\$0	Cost + Cont. \$1,405
					NonContract:	\$247	\$11	\$1,405
					Other:		\$0	
					Budget Transfer	;	\$0	
Various	Various	6Q2038E	0/0	ITS maintenance and operations at various locations in the St. Louis District.		\$901	\$1,511	67.70%
					PE:	\$1	\$0	\$ Difference
					CE Inc:	\$0	\$0	\$ Difference \$610
					CN:	\$0	\$0	
				RW Inc:	\$0	\$0		
		Completion	Reason(s):	Reason(s): The cost estimate deviated from the actual cost due to the contract being extended an additional year.	RW:	\$0	\$0	CN Award Cost + Cont. \$0
		5/30/2012		extended an additional year.	Utilities:	\$0 \$0	\$0	
					NonContract:	\$900	\$1,511	
					Other:	<i>\$500</i>	\$1,511	
							,	
Mania	\/i	6020200	0.40	Managina Agrica aggregations and shaff in the Callestic District. These founds will be	Budget Transfer		\$0	0.000
Various	Various	6Q2039B	0/0	Motorist Assist operations and staff in the St. Louis District. These funds will be transferred to the District Operations budget.	PE:	\$2,085 \$0	\$2,085 \$0	0.00% \$ Difference
					CE Inc:	<i>\$0</i>	\$0	\$ Difference \$0
					CN:	\$0	\$0	
		Completion			RW Inc:	\$0	\$0	
	6/30/20 ⁻		Reason(s):	The project cost to complete was within +/- 10 percent of the estimate.	RW:	\$0	\$0	CN Award
		0/30/2012		The project court to complete has main 17. To percent of the commute.	Utilities:	\$0	\$0	Cost + Cont. \$0
					NonContract:	\$2,085	\$0	
					Other:		\$0)
					Budget Transfer	•	\$2,085	

Sep 27, 2012 MoDOT Page 80 of 132

County	Route	Job Number	SFY Award Date	Description of Improvement / Location	Estimate		Cost to Complete	Percent Difference
Barry	112	7L1111B	3/2011	Pavement improvements on disconnected sections from Rte. F to Rte. 76. Project		\$228	\$218	-4.39%
				to be let in combination with 7P2171G.	PE:	\$6	\$0	\$ Difference
					CE Inc:	\$16	<i>\$5</i>	-\$10
					CN:	\$206	\$213	
		Completion			RW Inc:	\$0	\$0	
		10/5/2011	Reason(s):	The project cost to complete was within +/- 10 percent of the estimate.	RW:	\$0	\$0	CN Award
		10/5/2011		The project cost to complete has main 17. To percent of the estimate.	Utilities:	\$0	\$0	Cost + Cont. \$200
					NonContract:	\$0	\$0	7200
					Other:		\$0	
					Budget Transfer:		\$0	
Barry	112	7P2171G	3/2011	Shoulder improvements on disconnected sections from Spur 112 to Rte. 76.		<i>\$215</i>	<i>\$179</i>	-16.74%
				Project funded with High Risk Rural Roads Program Funds and to be let in	PE:	\$6	\$16	\$ Difference
				combination with 7L1111B.	CE Inc:	\$15	\$7 \$7	-\$36
				CN:	\$194	\$156		
			Reason(s):		RW Inc:	\$154	\$0	
		Completion		Reason(s):		RW:	\$0 \$0	\$0 \$0
		10/5/2011	11000011(0)	The cost estimate deviated from the actual cost due to competition among contractors.	Utilities:	<i>\$0</i>	\$0 \$0	Cost + Cont.
				Contractors.	NonContract:	\$0 \$0		\$148
						<i>⊅U</i>	\$0	
					Other:		\$0	
					Budget Transfer:		\$0	
Barry	112	7S2195	4/2011	Pavement improvements and shoulder widening from Rte. 37 to Rte. F.	95	<i>\$796</i>	\$631	-20.73%
					PE: CE Inc:	\$21 \$56	\$0 \$23	\$ Difference -\$165
					CN:	\$718	\$23 \$608	
		Completion			RW Inc:	\$0	\$0	
		Completion	Reason(s):	The cost estimate deviated from the actual cost due to competition among contractors and lower than expected engineering costs.	RW:	\$0	\$0	CN Award
		1/5/2012		contractors and tower than expected engineering costs.	Utilities:	\$0	\$0	Cost + Cont. \$603
				NonContract:	\$1	\$0	4003	
					Other:		\$0	
					Budget Transfer:		\$0	

(Dollars in Thousands)

County	Route	Job Number	SFY Award Date	Description of Improvement / Location	Estimate		Cost to Complete	Percent Difference
Barry	39	7L1111C	3/2011	Pavement improvements on disconnected sections from Rte. 248 to Rte. H in		\$687	\$866	26.06%
				Stone County. Project to be let in combination with 7P2171C, 7P2171D, and 7P2171E.	PE:	\$19	\$0	\$ Difference
				7727712	CE Inc:	\$49	\$30	\$179
					CN:	\$619	\$836	
		Completion			RW Inc:	\$0	\$0	
		11/4/2011	Reason(s):	The cost estimate deviated from the actual cost due to additional requirements	RW:	\$0	\$0	CN Award
		117-472011		after estimates were established and changes made to project during construction.	Utilities:	\$0	\$0	Cost + Cont. \$757
					NonContract:	\$0	\$0	
					Other:		\$0	
					Budget Transfer:		\$0	
Barry	39	7P2171C	3/2011	Shoulder improvements on disconnected sections from 3.7 miles north of Rte. 76		\$144	<i>\$135</i>	-6.25%
				(west) to Rte. 76 (west). Project funded with Open Container Penalty Funds and to be let in combination with 7L1111C, 7P2171D, and 7P2171E.	PE:	\$4	\$0	\$ Difference
				CE Inc:	\$10	\$3	-\$9	
					CN:	\$130	\$132	
		Completion		Reason(s):	RW Inc:	\$0	\$0	CN Award Cost + Cont. \$126
		11/4/2011	Reason(s):		RW:	\$0	\$0	
		117-472011		The project cost to complete was within +/- 10 percent of the estimate.	Utilities:	\$0	\$0	
					NonContract:	\$0	\$0	
					Other:		\$0	
					Budget Transfer:		\$0	
Barry	39	7P2171D	3/2011	Shoulder improvements on disconnected sections from 0.6 mile south of Rte.		\$221	<i>\$136</i>	-38.46%
				WW to 2.8 miles south of Rte. WW. Project funded with Open Container Penalty	PE:	\$6	\$0	\$ Difference
				Funds and to be let in combination with 7L1111C, 7P2171C, and 7P2171E.	CE Inc:	\$15	\$5	
						\$200	\$130	
		Completion	December.		RW Inc:	\$0	\$0	CN Award
		11/4/2011	Reason(s):	The cost estimate deviated from the actual cost due to competition among	RW: Utilities:	\$0 \$0	\$0 \$0	Cost + Cont.
	11/4/2011		contractors and lower than expected engineering costs.	NonContract:	\$0 \$0	\$0 \$0	\$124	
				Other:	40	\$0 \$0		
					Budget Transfer:		\$0	
	-						, -	

Sep 27, 2012 MoDOT Page 82 of 132

County	Route	Job Number	SFY Award Date	Description of Improvement / Location	Estimate		Cost to Complete	Percent Difference
Barry	39	7P2171E	3/2011	Shoulder improvements on disconnected sections from 0.2 mile north of Rte. EE		\$189	\$139	-26.46%
				to Rte. 76 (east). Project to be let in combination with 7L1111C, 7P2171C, and 7P2171D.	PE:	<i>\$5</i>	\$0	\$ Difference
				7121715.	CE Inc:	\$13	\$4	-\$50
					CN:	\$171	\$135	
		Completion			RW Inc:	\$0	\$0	
		11/4/2011	Reason(s):	The cost estimate deviated from the actual cost due to competition among	RW:	\$0	\$0	CN Award
		11/4/2011		contractors and lower than expected engineering costs.	Utilities:	\$0	\$0	Cost + Cont. \$126
					NonContract:	\$0	\$0	7
					Other:		\$0	
					Budget Transfer:		\$0	
Barry	W	7S2172K	3/2011	Pavement improvements on disconnected sections of Rte. W from Rte. 86 to 0.5		\$361	\$862	138.78%
				mile east of Rte. 37 and of Rte. 86 from east of Fairview to Rte. 76.	PE:	\$10	\$0	\$ Difference
					CE Inc:	\$26	\$30	\$501
				CN:	\$325	\$833		
		Completion	npletion Reason(s):	The cost estimate deviated from the actual cost due to additional requirements	RW Inc:	\$0	\$0	
		10/5/2011		Reason(s): The cost estimate deviated from the actual cost due to additional requirements after estimates were established and changes made to project during	RW:	\$0	\$0	CN Award Cost + Cont. \$770
		10/3/2011		construction.	Utilities:	\$0	\$0	
					NonContract:	\$0	\$0	,
					Other:		\$0	
					Budget Transfer:		\$0	
Barton	126	7B0801S	3/2011	Bridge improvements on Rte. 126 over north Fork Spring River. Funded by		\$ 355	\$366	3.10%
				GARVEE. Project involves bridge A0730. Part of the Safe and Sound program.	PE:	\$18	\$10	\$ Difference
					CE Inc:	\$22	\$34	<u>\$11</u>
					CN: RW Inc:	\$315 \$0	\$322 \$0	
		Completion	Reason(s):		RW:	\$0 \$0	\$0 \$0	CN Award
		10/20/2011		The project cost to complete was within +/- 10 percent of the estimate.	Utilities:	\$0	\$0	Cost + Cont. \$325
					NonContract:	\$0	\$0	<i>φ323</i>
					Other:		\$0	
					Budget Transfer:		\$0	

(Dollars in Thousands)

County	Route	Job Number	SFY Award Date	Description of Improvement / Location	Estimate	Cost to Complete	Percent Difference
Barton	160	7S2172J	3/2011	Pavement improvements on disconnected sections from 3.1 miles east of Rte. 71	\$1,174	\$1,086	-7.50%
				to Rte. 39.	PE: \$31	\$0	\$ Difference
					CE Inc: \$83	\$42	-\$88
					CN: \$1,060	\$1,044	
		Completion			RW Inc: \$0	\$0	
		9/7/2011	Reason(s):	The project cost to complete was within +/- 10 percent of the estimate.	RW: \$0	\$0	CN Award Cost + Cont.
		3,7,2011			Utilities: \$0	\$0	\$983
					NonContract: \$0	\$0	
					Other:	\$0	
					Budget Transfer:	\$0	
Barton	71	7B0801K	5/2011	Bridge improvements on Rte. 71 over Coon Creek and BNSF and MNA Railroads.	\$5,415	\$5,859	8.20%
				Funded by GARVEE. Project involves bridges A2701, A0686, and A0685. Part of the Safe and Sound program.	PE: \$449	\$655	\$ Difference
			the sale and sound program.	CE Inc: \$319	\$217	\$444	
					CN: \$4,647	<i>\$4,987</i>	
		Completion		··	RW Inc: \$0	\$0	
		6/20/2012	Reason(s):		RW: \$0	\$0	CN Award Cost + Cont. \$4,970
		0/20/2012		The project cost to complete was within +/- 10 percent of the estimate.	Utilities: \$0	\$0	
					NonContract: \$0	\$0	
					Other:	\$0	
					Budget Transfer:	\$0	
Barton	71	7P0797B	12/2010	Replace at-grade intersection with overpass at 30th Road 2.6 miles south of Rte.	\$2,567	\$2,051	-20.10%
				160 as part of the upgrade to I-49. Construction funding from 7P2157.	PE: \$268	<i>\$175</i>	\$ Difference
					CE Inc: \$167	\$125	
		C			CN: \$2,126 RW Inc: \$0	<i>\$1,745</i> <i>\$0</i>	
		Completion	Reason(s):	The cost estimate deviated from the actual cost due to competition among	RW: \$0	\$0	CN Award
	5/4/2012		contractors and lower than expected engineering costs.	Utilities: \$5	\$ 5	Cost + Cont. \$1,718	
				NonContract: \$1	\$0		
					Other: Budget Transfer:	\$0 \$0	
					buuget Hallster.	<i>\$0</i>	

Sep 27, 2012 MoDOT Page 84 of 132

County	Route	Job Number	SFY Award Date	Description of Improvement / Location	Estimate	Cost to Complete	Percent Difference
Barton	71	7P0797C	5/2009	Convert at-grade intersections at Rtes. DD and EE interchanges as part of the	\$6,490	\$4,216	-35.04%
				upgrade to I-49. *Economic Recovery Project*	PE: \$627	\$206	\$ Difference
					CE Inc: \$376	\$282	-\$2274
					CN: \$5,486	\$3,728	
		Completion			RW Inc: \$0	\$0	
		5/18/2012	Reason(s):	The cost estimate deviated from the actual cost due to competition among	RW: \$0	\$0	CN Award
		3/10/2012		contractors and lower then expected engineering costs.	Utilities: \$0	\$0	Cost + Cont. \$3,775
					NonContract: \$1	\$0	42,772
					Other:	\$0	
					Budget Transfer:	\$0	
Barton	71	7P0797D	5/2009	Convert at-grade intersections at Rtes. V and C to interchanges as part of the	\$5,706	\$4,303	-24.59%
				upgrade to I-49. *Economic Recovery Project*	PE: \$207	\$248	\$ Difference
					CE Inc: \$353	\$265	-\$1403
				CN: \$5,145	\$3,790		
			Reason(s): The cost estimate deviated from the actual cost due to competition among		RW Inc: \$0	\$0	
		Completion		RW: \$0	\$0	CN Award	
		5/18/2012		contractors.	Utilities: \$0	\$0	Cost + Cont. \$3,783
					NonContract: \$1	\$0	
					Other:	\$0	
					Budget Transfer:	\$0	
Barton	71 Outer	7P0797O	3/2011	Outer road improvements on disconnected sections east of Rte. 71 from	\$327	\$268	-18.04%
	Road			Southeast 60th Road to Rte. 126 as part of the upgrade to I-49.	PE: \$9	\$4	\$ Difference
					CE Inc: \$23	\$14	
					CN: \$295	\$250	
		Completion	D (a).	The cost estimate deviated from the actual cost due to competition among	RW Inc: \$0	\$0	CN Award
	1/5/2012 Re	Reason(s):	contractors, changes made to project during construction and lower than	RW: \$0 Utilities: \$0	\$0	Cost + Cont.	
				expected engineering costs.	Utilities: \$0 NonContract: \$0	\$0 \$0	\$265
					Other:	\$0	
						Budget Transfer:	\$0

(Dollars in Thousands)

County	Route	Job Number	SFY Award Date	Description of Improvement / Location	Estimate		Cost to Complete	Percent Difference
Barton	Various	7P0797N	12/2010	Outer road improvements on disconnected sections of Northwest 20th Lane and		\$88	\$88	0.00%
				Northwest 90th Road as part of the upgrade to I-49. Construction funding from 7P2157.	PE:	\$4	\$19	\$ Difference
				772.37.	CE Inc:	\$6	\$1	\$0
					CN:	\$77	\$60	
		Completion			RW Inc:	\$1	\$0	
		5/4/2012	Reason(s):		RW:	\$0	\$0	CN Award
		3/4/2012		The project cost to complete was within +/- 10 percent of the estimate.	Utilities:	\$0	\$0	Cost + Cont. \$74
					NonContract:	\$0	\$0	
					Other:		\$7	
					Budget Transfer:		\$0	
Bates	52	7P2213	10/2010	Shoulder improvements from the Kansas state line to Rte. 71 (north). Project		<i>\$732</i>	\$662	-9.56%
				relates to 7S2172D.	PE:	\$32	\$0	\$ Difference
				CE Inc:	\$51	\$21	-\$70	
					CN:	\$649	\$641	
		Completion			RW Inc:	\$0	\$0	
		9/21/2011	Reason(s):	The project cost to complete was within +/- 10 percent of the estimate.	RW:	\$0	\$0	CN Award
		3/21/2011			Utilities:	\$0	\$0	Cost + Cont. \$517
					NonContract:	\$0	\$0	
					Other:		\$0	
					Budget Transfer:		\$0	
Bates	52	7S2172D	10/2010	Pavement improvements on disconnected sections from the Kansas State line to	3	1,266	<i>\$1,239</i>	2.13%
				Rte. BB. Project relates to 7P2213.	PE:	\$34	\$0	\$ Difference
					CE Inc:	\$90	\$42	
						51,142	\$1,197	
		Completion	Reason(s):		RW Inc: RW:	\$0 \$0	\$0 \$0	CN Award
		9/21/2011		The project cost to complete was within +/- 10 percent of the estimate.	Utilities:	\$0 \$0	\$0 \$0	Cost + Cont.
	3,21,2311			NonContract:	\$0	\$0	\$1,177	
					Other:		\$0	
					Budget Transfer:		\$0	

Sep 27, 2012 MoDOT Page 86 of 132

County	Route	Job Number	SFY Award Date	Description of Improvement / Location	Estimate	Cost to Complete	Percent Difference
Bates	71	7P0590	5/2009	Convert at-grade intersection at Rte. 52 (south) to interchange as part of the	\$7,868	\$5,847	-25.69%
				upgrade to I-49. *Economic Recovery Project*	PE: \$790	\$448	\$ Difference
					CE Inc: \$453	\$315	-\$2021
					CN: \$6,602	\$5,067	
		Completion			RW Inc: \$2	\$0	
		8/5/2011	Reason(s):	The cost estimate deviated from the actual cost due to competition among	RW: \$20	\$5	CN Award
		6/5/2011		contractors and lower than expected engineering costs.	Utilities: \$0	\$13	Cost + Cont. \$5,226
					NonContract: \$1	\$0	<i>\$3,220</i>
					Other:	\$0	
					Budget Transfer:	\$0	
Bates	N	7B0801R	3/2011	Bridge improvements over Double Branch Creek. Project funded by GARVEE.	\$393	\$322	-18.07%
				Project involves bridge R0205. Part of the Safe and Sound program.	PE: \$20	\$73	\$ Difference
					CE Inc: \$24	\$11	-\$71
					CN: \$349	\$238	
			Completion 7/21/2011 Reason(s):		RW Inc: \$0	\$0	
				1	RW: \$0	\$0	CN Award Cost + Cont. \$249
		//21/2011		contractors and changes made to project during construction.	Utilities: \$0	\$0	
					NonContract: \$0	\$0	72.73
					Other:	\$0	
					Budget Transfer:	\$0	
Benton	С	5B0803B	6/2010	Bridge painting on Rte C in Benton Co, Rte E in Callaway Co, Rte D in Moniteau	\$903	\$887	-1.77%
				Co, Rte HH in Morgan Co, and Rtes H, E, and Y in Pettis Co. Project involves	PE: \$2	\$82	\$ Difference
				bridges A3691, A1833, N0477, A1868, A0732, N0723, N0724 and P0611. Part of the Safe and Sound program.	CE Inc: \$58	\$84	
					CN: \$843	\$721	
	Completion 9/21/2011	Reason(s):		RW Inc: \$0 RW: \$0	\$0 \$0	CN Award	
		icason(s).		Utilities: \$0	\$0	Cost + Cont.	
				The project cost to complete was within +/- 10 percent of the estimate.	NonContract: \$0	\$0	\$737
				Other:	\$0		
					Budget Transfer:	\$0	

(Dollars in Thousands)

County	Route	Job Number	SFY Award Date	Description of Improvement / Location	Estimate		Cost to Complete	Percent Difference
Cedar	39	7S2172B	10/2010	Pavement improvements on disconnected sections from Rte. 32 to Rte. Y.		\$427	\$413	-3.28%
					PE:	\$11	\$0	\$ Difference
					CE Inc:	\$30	\$16	-\$14
					CN:	\$386	<i>\$397</i>	
		Completion			RW Inc:	\$0	\$0	
		8/18/2011	Reason(s):	The project cost to complete was within +/- 10 percent of the estimate.	RW:	\$0	\$0	CN Award Cost + Cont.
		0, 10, 2011			Utilities:	\$0	\$0	\$386
					NonContract:	\$0	\$0	
					Other:		\$0	
					Budget Transfer:		\$0	
Christian	60	8P2221	1/2011	Pedestrian improvements/ADA accommodations and signal modifications at		\$205	\$ 205	0.00%
				Washington Avenue in downtown Billings.	PE:	\$12	<i>\$75</i>	\$ Difference
				CE Inc:	\$12	\$2	\$0	
				CN:	\$170	\$128		
		Completion			RW Inc:	\$1	\$0	
		12/7/2011	Reason(s):	The project cost to complete was within +/- 10 percent of the estimate.	RW:	<i>\$5</i>	\$0	CN Award
		12///2011			Utilities:	<i>\$5</i>	\$0	Cost + Cont. \$128
					NonContract:	\$0	\$0	
					Other:		\$0	
					Budget Transfer:		\$0	
Christian	65	8P2218	6/2010	Install median guard cable from south of Rte. 60 (James River Freeway) in		\$664	\$404	-39.16%
				Springfield to the Finley River bridge in Ozark. To be paid with Section 154 (Open Container Transfer) funding.	PE:	\$10	\$2	\$ Difference
				Container Transfer) funding.	CE Inc:	\$42	<i>\$17</i>	
					CN: RW Inc:	\$612 \$0	<i>\$385</i> <i>\$0</i>	
		Completion	Reason(s):		RW:	\$0 \$0	\$0 \$0	CN Award
		10/5/2011		The cost estimate deviated from the actual cost due to redesigns and lower than	Utilities:	\$0	\$0	Cost + Cont.
	100,526.			expected engineering costs.	NonContract:	\$0	\$0	\$399
					Other:		\$0	
					Budget Transfer:		\$0	

Sep 27, 2012 MoDOT Page 88 of 132

			Ť	131410.21.733.2(3,0)			(DI	ouars in i nousand
County	Route	Job Number	SFY Award Date	Description of Improvement / Location	Estimate		Cost to Complete	Percent Difference
Christian	М	852251	4/2011	Pavement improvements from Gooch Road in Nixa to Shelvin Rock Road. To be		\$500	<i>\$145</i>	-71.00%
				let in combination with projects 8M0096, 8S2282B, 8S2298, 8S2299 and 8S2362.	PE:	\$38	\$1	\$ Difference
					CE Inc:	\$0	\$3	-\$355
					CN:	\$462	\$142	
		Completion			RW Inc:	\$0	\$0	
		4/5/2012	Reason(s):	The cost estimate deviated from the actual cost due to competition among contractors, performing projects in combination and lower than expected design	RW:	\$0	\$0	CN Award
		4/3/2012		costs.	Utilities:	\$0	\$0	Cost + Cont. \$141
					NonContract:	\$0	\$0	
					Other:		\$0	
					Budget Transfer:		\$0	
Christian	P	852299	4/2011	Pavement improvements from the Greene County line to Rte. 14 in Clever. To be		\$390	\$213	-45.38%
				let in combination with projects 852298, 8M0096, 8S2282B, 8S2251 and 8S2362.	PE:	<i>\$7</i>	\$9	\$ Difference
					CE Inc:	\$25	25 \$9	-\$177
				CN:	\$358	\$195		
		Completion			RW Inc:	\$0	\$0	
		4/5/2012	Reason(s):	The cost estimate deviated from the actual cost due to competition among	RW:	\$0	\$0	CN Award Cost + Cont. \$189
		., .,		contractors and performing projects in combination.	Utilities:	\$0	\$0	
					NonContract:	\$0	\$0	
					Other:		\$0	
					Budget Transfer:		\$0	
Dade	97	7521721	3/2011	Pavement improvements on disconnected sections from Rte. 160 to I-44.		\$ 907	<i>\$782</i>	-13.78%
					PE:	\$24	\$0	\$ Difference
					CE Inc:	\$64	\$30	
					CN: RW Inc:	\$819 \$0	\$753 \$0	
	Completion 8/18/2011 Reason(s):	The cost estimate deviated from the actual cost due to competition among	RW:	\$0 \$0	\$0 \$0	CN Award		
			contractors and lower than expected engineering costs.	Utilities:	\$0	\$0	Cost + Cont. \$727	
					NonContract:	\$0	\$0	4121
					Other:		\$0	
					Budget Transfer:		\$0	

(Dollars in Thousands)

County	Route	Job Number	SFY Award Date	Description of Improvement / Location	Estimate	Cost to Complete	Percent Difference
Dade	Υ	752167	4/2011	Bridge improvements over Stockton Lake 0.4 mile east of Rte. H. Project involves	\$4,967	\$5,306	6.83%
				bridge A2085. Project funded by FHWA 2009 Highway Bridge Program.	PE: \$483	\$42	\$ Difference
					CE Inc: \$308	\$129	\$339
					CN: \$3,925	\$5,136	
		Completion			RW Inc: \$0	\$0	
		4/19/2012	Reason(s):	The project cost to complete was within +/- 10 percent of the estimate.	RW: \$0	\$0	CN Award Cost + Cont. \$5,107
		4/15/2012			Utilities: \$0	\$0	
					NonContract: \$251	\$0	
					Other:	\$0	
					Budget Transfer:	\$0	
Dallas	32	8B0803	6/2010	Bridge painting on Rte. 32 in Dallas Co. over Niangua Rvr. and Rte. AA in Polk Co.	\$324	<i>\$217</i>	-33.02%
				over Hominy Cr. Project involves bridges A2008 and L0339. Part of the Safe and Sound Program.	PE: \$2	\$22	\$ Difference
				Sound Frogram.	CE Inc: \$21	\$16	-\$107
				CN: \$301	\$179		
		Camalakian			RW Inc: \$0	\$0	
		Completion 10/5/2011	Reason(s):	The cost estimate deviated from the actual cost due to competition among	RW: \$0	\$0	CN Award Cost + Cont. \$185
		10/3/2011		contractors.	Utilities: \$0	\$0	
					NonContract: \$0	\$0	
					Other:	\$0	
					Budget Transfer:	\$0	
Dallas	65	8P0833	7/2008	Construct four-lane roadway to improve congestion and safety from south of	\$18,385	\$15,618	-15.05%
				Truman Road in Buffalo to Rte. EE near Foose.	PE: \$2,053	\$1,025	\$ Difference
					CE Inc: \$972	\$663	
					CN: \$14,158	\$11,807	
	Completion 11/21/2011 Reason	Reason(s):	The cost estimate deviated from the actual cost due to competition among	RW Inc: \$77 RW: \$825	\$185 \$1,314	CN Award	
		11.00011(3).	contractors, lower than expected engineering costs and changes made to project	Utilities: \$300	\$623	Cost + Cont.	
				during construction.	NonContract: \$0	\$0	\$12,522
					Other:	\$0	
					Budget Transfer:	\$0	

 Sep 27, 2012
 MoDOT
 Page 90 of 132

County	Route	Job Number	SFY Award Date	Description of Improvement / Location	Estimate		Cost to Complete	Percent Difference
Dallas	AA	852235	12/2010	Bridge improvements over the Pomme de Terre River. Project involves bridge		\$291	\$270	-7.22%
				A2065. Project funded by FHWA 2009 Highway Bridge Program.	PE:	\$5	\$12	\$ Difference
					CE Inc:	\$18	\$30	-\$21
					CN:	\$268	\$228	
		Completion			RW Inc:	\$0	\$0	
		11/4/2011	Reason(s):	The project cost to complete was within +/- 10 percent of the estimate.	RW:	\$0	\$0	CN Award
		11/4/2011		.,,,,,,,,,,,,,,,,,,,,,,,,,,,,,,,,,,,,,,	Utilities:	\$0	\$0	Cost + Cont. \$239
					NonContract:	\$0	\$0	,
					Other:		\$0	
					Budget Transfer:		\$0	
Greene	125	8B0802B	5/2010	Replace bridge on Rte. 125 over James River. Funded by GARVEE. Project		\$2,725	<i>\$1,767</i>	-35.16%
				involves bridge X0710. Part of the Safe and Sound program.	PE:	\$202	\$289	\$ Difference
					CE Inc:	\$162	\$208	-\$958
				CN:	\$2,361	\$1,270		
		Completion			RW Inc:	\$0	\$0	
		10/20/2011	Reason(s):	The cost estimate deviated from the actual cost due to competition among	RW:	\$0	\$0	CN Award
		10/20/2011		contractors.	Utilities:	\$0	\$0	Cost + Cont. \$1,342
					NonContract:	\$0	\$0	
					Other:		\$0	
					Budget Transfer:		\$0	
Greene	13	8S2157	2/2011	Bridge improvements over the BNSF Railway Kansas Avenue Yards in Springfield.		\$7,619	<i>\$7,995</i>	4.94%
				Funding from the City of Springfield. Project involves bridge A2126.	PE:	\$344	<i>\$776</i>	\$ Difference
					CE Inc:	\$467	\$121	\$376
						\$6,802	\$6,897	
		Completion	Reason(s):		RW Inc: RW:	\$0 \$6	\$2 \$2	CN Award
		5/4/2012	icason(s).	The project cost to complete was within +/- 10 percent of the estimate.	Utilities:	\$0 \$0	\$2 \$0	Cost + Cont.
					NonContract:	\$0	<i>\$197</i>	\$6,850
					Other:	, .	\$0	
					Budget Transfer:		\$0	

(Dollars in Thousands)

County	Route	Job Number	SFY Award Date	Description of Improvement / Location	Estimate		Cost to Complete	Percent Difference
Greene	174	8S2282B	4/2011	Pavement treatment and drainage improvement from west of the BNSF railway		<i>\$273</i>	\$190	-30.40%
				to Rte. 60 in Republic. To be let in combination with projects 852298, 852299, 8M0096, 852362 and 852251.	PE:	\$4	\$30	\$ Difference
				01V10030, 032302 and 032231.	CE Inc:	<i>\$17</i>	\$3	-\$83
					CN:	\$252	<i>\$157</i>	
		Completion			RW Inc:	\$0	\$0	
		4/5/2012	Reason(s):	The cost estimate deviated from the actual cost due to competition among	RW:	\$0	\$0	CN Award
		4/5/2012		contractors, performing projects in combination and lower than expected inspection costs.	Utilities:	\$0	\$0	Cost + Cont. \$162
				inspection costs.	NonContract:	\$0	\$0	7,02
					Other:		\$0	
					Budget Transfer:		\$0	
Greene	44	2I2161Y	4/2009	On-call preventive maintenance and pavement repair in Greene County.		<i>\$152</i>	<i>\$96</i>	-36.84%
					PE:	\$0	\$0	\$ Difference
					CE Inc:	\$10	\$1	-\$56
					CN:	\$142	\$95	
					RW Inc:	\$0	\$0	
		Completion	Reason(s):	The cost estimate deviated from the actual cost due to this being an on-call repair project. The need for repairs was not as high as estimated.	RW:	\$0	\$0	CN Award
		12/20/2011		repair project. The freed for repairs was not as fright as estimated.	Utilities:	\$0	\$0	Cost + Cont. \$142
					NonContract:	\$0	\$0	\$142
					Other:	,	\$0	
					Budget Transfer:		\$0	
Greene	44	2121620	4/2010	On-call preventive maintenance and pavement repair in Greene County.		<i>\$152</i>	<i>\$132</i>	-13.16%
				,,	PE:	\$0	\$0	\$ Difference
					CE Inc:	\$10	\$2	
					CN:	\$142	\$130	
		Completion	_ ,,	The cost estimate deviated from the actual cost due to this being an on-call	RW Inc:	\$0	\$0	CN Award
		2/21/2012	Reason(s):	repair project. The need for repairs was not as high as estimated.	RW:	\$0	\$0	Cost + Cont.
					Utilities:	\$0 #0	\$0	\$142
					NonContract: Other:	\$0	\$0 \$0	
					Budget Transfer:		\$0 \$0	
					Zauget Hansiel.		40	

Sep 27, 2012 MoDOT Page 92 of 132

County	Route	Job Number	SFY Award Date	Description of Improvement / Location	Estimate	:	Cost to Complete	Percent Difference
Greene	44	2121630	5/2011	On-call preventive maintenance and pavement repair in Greene County.		\$214	\$109	-49.07%
					PE:	\$0	\$0	\$ Difference
					CE Inc:	\$14	\$2	-\$105
					CN:	\$200	<i>\$107</i>	
		Completion			RW Inc:	\$0	\$0	
		6/6/2012	Reason(s):	The cost estimate deviated from the actual cost due to this being an on-call repair project. The need for repairs was not as high as estimated.	RW:	\$0	\$0	CN Award
		0/0/2012			Utilities:	\$0	\$0	Cost + Cont. \$200
					NonContract:	\$0	\$0	
					Other:		\$0	
					Budget Transfer	:	\$0	
Greene	44	812358	6/2011	Pavement improvement on the eastbound lanes from Rte. H (Glenstone Ave.) to		<i>\$789</i>	<i>\$788</i>	-0.13%
				Rte. 65 in Springfield.	PE:	\$5	\$10	\$ Difference
					CE Inc:	\$50	\$36	
					CN:	\$734	\$741	
		Completion			RW Inc:	\$0	\$0	
		2/21/2012	Reason(s):	The project cost to complete was within +/- 10 percent of the estimate.	RW:	\$0	\$0	CN Award
		2/21/2012		The project cost to complete maximum, to particular, and commuted	Utilities:	\$0	\$0	Cost + Cont. \$1,159
					NonContract:	\$0	\$0	
					Other:		\$0	
					Budget Transfer	:	\$0	
Greene	60	8P0791	8/2009	Interchange improvements at James River Freeway and National Avenue in		\$12,403	\$8,404	-32.24%
				Springfield. *Economic Recovery Project*	PE:	\$925	\$44	\$ Difference
					CE Inc:	\$614	\$573	
					CN: RW Inc:	\$9,894 \$50	<i>\$7,756</i> <i>\$0</i>	
		Completion	Reason(s):	The cost estimate deviated from the actual cost due to redesigns and lower than	RW:	\$850 \$850	\$0 \$0	CN Award
		11/4/2011		expected engineering and right of way costs.	Utilities:	\$50	\$31	Cost + Cont.
			expected engineering and right of way costs.	NonContract:	\$20	\$0	1 3/./0/	
					Other:		\$0	
					Budget Transfer	:	\$0	

(Dollars in Thousands)

County	Route	Job Number	SFY Award Date	Description of Improvement / Location	Estimate	Cost to Complete	Percent Difference
Greene	65	8S2150	1/2011	Pedestrian accommodations on Bus. 65/Loop 44 (Glenstone Avenue). Funded by	\$4	90 \$432	-10.00%
				Transportation Enhancement funds allocated by the Ozarks Transportation Organization.	PE: \$.	\$127	\$ Difference
					CE Inc: \$2	\$5	-\$48
					CN: \$4.	\$300	
		Completion			RW Inc:	50	
		2/6/2012	Reason(s):		RW:	50	CN Award Cost + Cont.
		2, 3, 2312		The project cost to complete was within +/- 10 percent of the estimate.	Utilities:	50	\$321
					NonContract:	\$0	
					Other:	\$0	
					Budget Transfer:	\$0	
Greene	744	850919	9/2008	Widen to five lanes between Rte. 65 and LeCompte Avenue. MoDOT Econ	\$2,1:	9 \$3,309	50.48%
				Dev/Cost Share with City of Springfield contributing \$300,000 and \$320,000 from City Utilities of Springfield. Springfield Underground, Inc. will fund in SFY 09 with	PE: \$.	\$200	\$ Difference
				reimbursement by MHTC in SFY 11 in project 8S0919B. To be let with project	CE Inc: \$10	\$396	\$1110
				8S2152.	CN: \$1,4	\$2,620	
		Completion			RW Inc: \$4	\$5	
		11/21/2011	Reason(s):		RW: \$6	\$87	CN Award
		11/21/2011		The cost estimate deviated from the actual cost due to recent changes in market	Utilities: \$50	\$0	Cost + Cont. \$2,566
				prices for project components and higher than expected engineering costs.	NonContract:	50	, ,,,,,,,
					Other:	\$0	
					Budget Transfer:	\$0	
Greene	744	852152	9/2008	Rehabilitate Kearney Street bridge over Rte. 65. Project involves bridge A1648. To	\$50	\$1,009	98.23%
				be let in combination with project 8S0919.	PE:	\$5	\$ Difference
					CE Inc: \$.		\$500
					CN: \$4		
		Completion	D(a).	The cost estimate deviated from the actual cost due to changes made to project		50 \$0	CN Award
		11/21/2011	Reason(s):	during construction, higher than expected inspection costs and recent changes in		\$0	Cost + Cont.
				market prices for project components.		50 \$0 50 \$0	\$553
					Other:	\$0	
					Budget Transfer:	\$0	
						-	

Sep 27, 2012 MoDOT Page 94 of 132

County	Route	Job Number	SFY Award Date	Description of Improvement / Location	Estimate	Cost to Complete	Percent Difference
Greene	В	852362	4/2011	Pavement improvements from Rte. 266 to I-44. To be let in combination with	\$1	\$81	-42.14%
				projects 852298, 852299, 8M0096, 852251 and 852282B.	PE:	3 \$3	\$ Difference
					CE Inc:	59 \$1	-\$59
					CN: \$1.	\$77	
		Completion			RW Inc:	50 \$0	
		4/5/2012	Reason(s):	The cost estimate deviated from the actual cost due to being let in combination,	RW:	50 \$0	CN Award
		4/3/2012		competition among contractors and lower than expected inspection costs.	Utilities:	50 \$0	Cost + Cont. \$77
					NonContract:	50 \$0	ĺ
					Other:	\$0	
					Budget Transfer:	\$0	
Greene	D	852195	5/2010	Hydro demolition and low slump overlay on bridges over the BNSF railway and	\$1,0	59 \$1,020	-3.68%
				Pearson Creek east of Springfield.	PE: \$	\$27	\$ Difference
					CE Inc: \$	\$149	-\$39
					CN: \$9	\$790	
		Completion			RW Inc:	50 \$0	
		10/20/2011	Reason(s):	The project cost to complete was within +/- 10 percent of the estimate.	RW:	50 \$0	CN Award
		10/20/2011			Utilities:	50 \$0	Cost + Cont. \$925
					NonContract:	50 \$54	ĺ
					Other:	\$0	
					Budget Transfer:	\$0	
Greene	FF	852233	11/2010	Pavement improvements from south of Weaver Road to end of route. Cost	\$2	52 \$152	-39.68%
				Participation with the city of Battlefield. Involves STP-Urban funds sub-allocated		50	\$ Difference
				to the Ozarks Transportation Organization.	CE Inc: \$		
					CN: \$2.	\$140 \$0 \$0	
		Completion	Reason(s):			50 \$0	CN Award
		2/21/2012		The cost estimate deviated from the actual cost due to redesigns.		50 \$0	Cost + Cont. \$145
					NonContract:	\$0	Ψ14J
					Other:	\$0	
					Budget Transfer:	\$0	

(Dollars in Thousands)

County	Route	Job Number	SFY Award Date	Description of Improvement / Location	Estimate		Cost to Complete	Percent Difference
Greene	Н	850724	11/2008	Replace bridges, reconstruct as standard diamond interchange and widen	\$1	11,607	\$11,181	-3.67%
				Glenstone Avenue from north of Valley Water Mill Road to I-44. Replace bridge A0061. Cost Share project with Greene County and the City of Springfield.	PE:	<i>\$175</i>	\$880	\$ Difference
				7.000 cost share project man orecare county and the city of springheta.	CE Inc:	\$612	\$1,050	-\$426
					CN:	\$8,923	\$8,538	
		Completion			RW Inc:	\$42	\$69	
		7/21/2011	Reason(s):		RW: \$	\$1,555	<i>\$637</i>	CN Award
		772172011		The project cost to complete was within +/- 10 percent of the estimate.	Utilities:	\$300	\$0	Cost + Cont. \$8,501
					NonContract:	\$0	\$6	
					Other:		\$0	
					Budget Transfer:		\$0	
Greene	Р	852298	4/2011	Pavement improvements from Rte. 60 in Republic to the Christian County line. To		\$109	\$160	46.79%
				be let in combination with projects 852299, 8M0096, 8S2282B, 8S2251 and 8S2362.	PE:	\$2	\$10	\$ Difference
				032302.	CE Inc:	\$7	<i>\$5</i>	\$ 51
					CN:	\$100	\$145	
		Completion			RW Inc:	\$0	\$0	
		4/5/2012	Reason(s):	The cost estimate deviated from the actual cost due to changing conditions after	RW:	\$0	\$0	CN Award
		4/3/2012		the estimate was established, higher than expected design costs, and changes made to project during construction.	Utilities:	\$0	\$0	Cost + Cont. \$140
				The state of project daming constitution.	NonContract:	\$0	\$0	
					Other:		\$0	
					Budget Transfer:		\$0	
Greene	UU	8B0801D	12/2009	Bridge rehabilitation on Rte. UU over Clear Creek. Funded by GARVEE. Project		\$405	<i>\$275</i>	-32.10%
				involves bridge N0471. Part of the Safe and Sound program.	PE:	\$28	\$10	\$ Difference
					CE Inc:	\$24	\$85	
					CN: RW Inc:	\$353 \$0	\$179 \$0	
		Completion	Reason(s):	The cost estimate deviated from the actual cost due to competition among	RW:	\$0 \$0	\$0 \$0	CN Award
		10/5/2011		contractors and changes made to project during construction.	Utilities:	\$0	\$0	Cost + Cont. \$199
					NonContract:	\$0	\$0	4.55
					Other:		\$0	
					Budget Transfer:		\$0	

Sep 27, 2012 MoDOT Page 96 of 132

County	Route	Job Number	SFY Award Date	Description of Improvement / Location	Estimate		Cost to Complete	Percent Difference
Greene	UU	8B0803B	2/2011	Bridge painting over Clear Creek. Project involves bridge N0471. Funded by		\$ 67	<i>\$125</i>	86.57%
				GARVEE. Part of the Safe and Sound program.	PE:	\$2	\$3	\$ Difference
					CE Inc:	\$4	\$1	\$58
					CN:	\$61	\$122	
		Completion		The cost estimate deviated from the estual cost due to changes made to project	RW Inc:	\$0	\$0	
		11/4/2011	Reason(s):	The cost estimate deviated from the actual cost due to changes made to project during construction and additional requirements after estimates were	RW:	\$0	\$0	CN Award Cost + Cont.
		117 17 2011		established.	Utilities:	\$0	\$0	\$80
					NonContract:	\$0	\$0	
					Other:		\$0	
					Budget Transfer:		\$0	
Henry	52	4L1111B	2/2011	Pavement improvements from Rte. 13 to the Windsor City limits.		\$594	\$664	11.78%
					PE:	\$6	\$3	\$ Difference
					CE Inc:	\$38	\$21	\$70
					CN:	\$550	\$640	
		Completion		The cost estimate deviated from the actual cost due to additional requirements	RW Inc:	\$0	\$0	
		10/5/2011	Reason(s):	after estimates were established and changes made to project during	RW:	\$0	\$0	CN Award
		10/3/2011		construction.	Utilities:	\$0	\$0	Cost + Cont. \$623
					NonContract:	\$0	\$0	
					Other:		\$0	
					Budget Transfer:		\$0	
Henry	7	4B0801H	9/2009	Bridge rehabilitation on Rte. 7 over Deer Creek, Fields Creek overflow, Fields	\$	7,356	\$4,385	-40.39%
				Creek, Big Creek overflow, and Big River. Funded by GARVEE. Project involves bridges A1663, A3698, A3699, A3832 and A3702. Part of the Safe and Sound	PE:	\$504	\$39	\$ Difference
				program.	CE Inc:	\$440	\$335	\$2971
					CN: \$ RW Inc:	\$6,412 \$0	<i>\$4,010</i> <i>\$0</i>	
		Completion	Reason(s):		RW:	\$0 \$0	\$0 \$0	CN Award
		9/7/2011		The cost estimate deviated from the actual cost due to competition among	Utilities:	\$0	\$0	Cost + Cont. \$4,041
				contractors and lower than expected engineering costs.	NonContract:	\$0	\$0	.p4,U41
					Other:		\$0	
					Budget Transfer:		\$0	

(Dollars in Thousands)

County	Route	Job Number	SFY Award Date	Description of Improvement / Location	Estimate	Cost to Complete	Percent Difference
Henry	С	4B0801K	5/2011	Bridge improvements on Rte. C over Barker Creek and Rte. Z over Big Otter	\$1,650	\$1,566	-5.09%
				Creek. Funded by GARVEE. Project involves bridges A3881 and A3695. Part of the Safe and Sound program.	PE: \$86	\$153	\$ Difference
				and and and adding programs	CE Inc: \$100	\$102	-\$84
					CN: \$1,464	\$1,311	
		Completion			RW Inc: \$0	\$0	
		5/4/2012	Reason(s):		RW: \$0	\$0	CN Award Cost + Cont.
		37 17 20 12		The project cost to complete was within +/- 10 percent of the estimate.	Utilities: \$0	\$0	\$1,395
					NonContract: \$0	\$0	
					Other:	\$0	
					Budget Transfer:	\$0	
Henry	К	4B0801L	5/2011	Bridge improvements on Rte. K over South Grand River, Rte. N over Big Cr., Rte.	\$2,158	\$4,069	88.55%
				O over Honey Cr. in Henry County and Rte. B over Big Cr. in Johnson County. Funded by GARVEE. Project involves bridges K0792, P0795, A0287 and N0963.	PE: \$113	\$111	\$ Difference
				Part of the Safe and Sound program.	CE Inc: \$131	\$192	\$1911
					CN: \$1,914	\$3,766	
		Completion			RW Inc: \$0	\$0	
		5/4/2012	Reason(s):		RW: \$0	\$0	CN Award
		3/4/2012		The cost estimate deviated from the actual cost due to changing conditions after the estimate was established.	Utilities: \$0	\$0	Cost + Cont. \$3,979
					NonContract: \$0	\$0	
					Other:	\$0	
					Budget Transfer:	\$0	
Jasper	249	7P0802C	6/2011	Bridge repair at Rte. 171. Project involves bridges A6148 and A6149.	\$651	\$851	30.72%
					PE: \$100	\$99	\$ Difference
					CE Inc: \$40 CN: \$510	\$53	\$200
					CN: \$510 RW Inc: \$0	\$699 \$0	
		Completion	Reason(s):	The cost estimate deviated from the actual cost due to lack of historical data to use in the estimate. The required repairs were unusual and specialized.	RW: \$0	\$0	CN Award
		3/7/2012		use in the estimate. The required repairs were unusual and specialized.	Utilities: \$0	\$0	Cost + Cont. \$760
					NonContract: \$1	\$0	7,00
					Other:	\$0	
					Budget Transfer:	\$0	

Sep 27, 2012 MoDOT Page 98 of 132

County	Route	Job Number	SFY Award Date	Description of Improvement / Location	Estimate	e	Cost to Complete	Percent Difference
Jasper	249	7P2158	10/2010	Repair slides from Rte. 171 to Zora Street.		\$3,439	\$1,801	-47.63%
					PE:	\$282	\$132	\$ Difference
					CE Inc:	\$226	\$134	-\$1638
					CN:	\$2,875	\$1,488	
		Commission			RW Inc:	\$13	\$5	
		Completion	Reason(s):	The cost estimate deviated from the actual cost due to lack of historical data to use in the estimate. The required repairs were unusual and specialized.	RW:	\$42	\$43	CN Award
		5/18/2012		use in the estimate. The required repairs were unusual and specialized.	Utilities:	\$0	\$0	Cost + Cont. \$1,383
					NonContract:	\$1	\$0	\$1,505
					Other:		\$0	
					Budget Transfer	.	\$0	
lacnor	66	750594	10/2009	Canacity improvements from Duguesna Boad to Pto 240 Project involves bridge	-			42.25%
Jasper	90	/30394	10/2009	Capacity improvements from Duquesne Road to Rte. 249. Project involves bridge J0427. \$8 million in funds from Section 1702 and 1934 of SAFETEA-LU.		\$15,045	\$13,035	-13.36%
					PE:	\$950	\$994	\$ Difference -\$2010
				CE Inc:	\$692	\$449	-\$2010	
				CN:	\$8,827	\$7,072		
		Completion			RW Inc:	\$348	\$416	
		3/7/2012	Reason(s):	The cost estimate deviated from the actual cost due to competition among contractors and lower than expected right of way and inspection costs.	RW:	\$4,006	\$3,451	CN Award Cost + Cont.
				contractors and lower than expected right of way and inspection costs.	Utilities:	\$221	\$647	\$6,951
					NonContract:	\$1	\$0	
					Other:		\$6	
					Budget Transfer	:	\$0	
Jasper	FF	752190	10/2010	Pavement improvements from east of Prigmor Avenue to Rte. 59.		\$326	<i>\$317</i>	-2.76%
					PE:	\$14	\$0	\$ Difference
					CE Inc:	\$23	\$14	
					CN:	\$288	\$302	
		Completion	Reason(s):	The project cost to complete was within +/- 10 percent of the estimate.	RW Inc:	\$0 \$0	\$0	CN Award
		9/21/2011	icasoff(s).	The project cost to complete was within 77- to percent of the estimate.	RW: Utilities:	\$0 \$0	\$0 \$0	Cost + Cont.
					NonContract:	\$0 \$1	\$0	\$265
					Other:	7,	\$0	
					Budget Transfer	.	\$0	

(Dollars in Thousands)

County	Route	Job Number	SFY Award Date	Description of Improvement / Location	Estimate	Cost to Complete	Percent Difference
Lawrence	174	7P2171F	3/2011	Shoulder improvements on disconnected sections from Rte. 39 to I-44. Project	\$157	\$101	-35.67%
				funded with High Risk Rural Roads Program Funds and to be let in combination with 7S2172H.	PE: \$4	\$0	\$ Difference
					CE Inc: \$11	\$11	-\$56
					CN: \$142	\$90	
		Completion			RW Inc: \$0	\$0	
		7/21/2011	Reason(s):	The cost estimate deviated from the actual cost due to competition among	RW: \$0	\$0	CN Award Cost + Cont.
		,,,,,,,,,,,,,,,,,,,,,,,,,,,,,,,,,,,,,,,		contractors.	Utilities: \$0	\$0	\$87
					NonContract: \$0	\$0	
					Other:	\$0	
					Budget Transfer:	\$0	
Lawrence	174	7S2172H	3/2011	Pavement improvements on disconnected sections from Rte. 39 to I-44. Project	\$159	\$141	-11.32%
				to be let in combination with 7P2171F.	PE: \$4	\$0	\$ Difference
					CE Inc: \$11	\$6	-\$18
					CN: \$144	\$135	
		Completion			RW Inc: \$0	\$0	
		7/21/2011	Reason(s):	The cost estimate deviated from the actual cost due to competition among	RW: \$0	\$0	CN Award
		7/21/2011		contractors and lower than expected engineering costs.	Utilities: \$0	\$0	Cost + Cont. \$133
					NonContract: \$0	\$0	,
					Other:	\$0	
					Budget Transfer:	\$0	
Lawrence	60	7B0801P	12/2010	Bridge improvements over Spring River. Funded by GARVEE. Project involves	\$1,188	\$481	-59.51%
				bridge A0871. Part of the Safe and Sound program.	PE: \$62	\$24	\$ Difference
					<i>CE Inc:</i> \$72	\$27	
					CN: \$1,054	\$429	
		Completion	Page m(s).	The cost estimate deviated from the actual cost due to changing conditions after	RW Inc: \$0	\$0	CN Award
		2/6/2012	Reason(s):	the estimate was established, competition among contractors and lower than	RW: \$0 Utilities: \$0	\$0 \$0	Cost + Cont.
				expected engineering costs.	Utilities:\$0NonContract:\$0	\$0 \$0	<i>\$453</i>
					Other:	\$0	
					Budget Transfer:	\$0	
						1	

Sep 27, 2012 **MoDOT** Page 100 of 132

(Dollars in Thousands)

County	Route	Job Number	SFY Award Date	Description of Improvement / Location	Estimate		Cost to Complete	Percent Difference
Lawrence	96	7S2172F	10/2010	Pavement improvements on disconnected sections from Rte. YY to 0.3 mile west		\$780	\$600	-23.08%
				of Rte. UU.	PE:	\$21	\$0	\$ Difference
					CE Inc:	\$55	\$16	-\$180
					CN:	\$703	\$583	
		Completion			RW Inc:	\$0	\$0	
		2/6/2012	Reason(s):	The cost estimate deviated from the actual cost due to competition among	RW:	\$0	\$0	CN Award
		2/0/2012		contractors and lower than expected engineering costs.	Utilities:	\$0	\$0	Cost + Cont. \$519
					NonContract:	\$1	\$0	70.0
					Other:		\$0	
					Budget Transfer:		\$0	
Lawrence	Н	7S2172E	10/2010	Pavement improvements on disconnected sections from south of I-44 to		\$695	\$ 643	-7.48%
				Cleveland Street in Monett.	PE:	\$18	\$0	\$ Difference
					CE Inc:	\$49	\$21	-\$52
					CN:	\$627	\$621	
		Completion			RW Inc:	\$0	\$0	
		1/5/2012	Reason(s):	The project cost to complete was within +/- 10 percent of the estimate.	RW:	\$0	\$0	CN Award
		1/3/2012		.,,,,,,,,,,,,,,,,,,,,,,,,,,,,,,,,,,,,,,	Utilities:	\$0	\$0	Cost + Cont. \$561
					NonContract:	\$1	\$0	
					Other:		\$0	
					Budget Transfer:		\$0	
Lawrence	К	7S2209G	10/2011	Pavement improvements on disconnected sections of Rte. K and Rte. ZZ in		\$1,050	\$1,012	-3.62%
				Lawrence County and Rte. F in Barry County.	PE:	\$19	\$0	\$ Difference
					CE Inc:	<i>\$75</i>	\$18	
					CN:	\$955	\$994	
		Completion	Reason(s):		RW Inc: RW:	\$0 \$0	\$0 \$0	CN Award
		2/6/2012	icason(s).	The project cost to complete was within +/- 10 percent of the estimate.	Utilities:	\$0 \$0	\$0 \$0	Cost + Cont.
					NonContract:	\$1	\$0	\$1,027
					Other:	7.	\$0	
					Budget Transfer:		\$0	

 Sep 27, 2012
 MoDOT
 Page 101 of 132

(Dollars in Thousands)

County	Route	Job Number	SFY Award Date	Description of Improvement / Location	Estimate	Cost to Complete	Percent Difference
McDonald	76	7S2172C	10/2010	Pavement improvements on disconnected sections of Rte. 76, Rte. 43, and Rte.	\$1,6	36 \$1,487	-11.80%
				90.	PE: \$	\$0	\$ Difference
					CE Inc: \$1	9 \$51	-\$199
					CN: \$1,5.	\$1,435	
		Completion			RW Inc:	50 \$0	
		12/20/2011	Reason(s):	The cost estimate deviated from the actual cost due to competition among	RW:	50 \$0	CN Award
		12/20/2011		contractors and lower than expected engineering costs.	Utilities:	50 \$0	Cost + Cont. \$1,355
					NonContract:	50 \$0	
					Other:	\$0	
					Budget Transfer:	\$0	
McDonald	В	7B0801Q	12/2010	Bridge improvements over Buffalo Creek. Funded by GARVEE. Project involves	\$3.	\$300	-8.54%
				bridge X0567. Part of the Safe and Sound program.	PE: \$	7 \$8	\$ Difference
					CE Inc: \$.	\$32	-\$28
					CN: \$2.	\$261	
		Completion			RW Inc:	50 \$0	
		9/21/2011	Reason(s):	The project cost to complete was within +/- 10 percent of the estimate.	RW:	50 \$0	CN Award
		3/21/2011		.,,,,,,,,,,,,,,,,,,,,,,,,,,,,,,,,,,,,,,	Utilities:	50 \$0	Cost + Cont. \$269
					NonContract:	50 \$0	,
					Other:	\$0	
					Budget Transfer:	\$0	
Newton	175	752172G	10/2010	Pavement improvements on disconnected sections from Rte. 71 to Rte. 86.	\$9.	3 \$808	-16.96%
					PE: \$.		\$ Difference
					CE Inc: \$		
					CN: \$8.	77 \$770 50 \$0	
		Completion	Reason(s):	The cost estimate deviated from the actual cost due to competition among		50 50	CN Award
		2/6/2012		contractors and lower than expected engineering costs.		50 \$0	Cost + Cont. \$736
						\$0	4,50
					Other:	\$0	
					Budget Transfer:	\$0	

Sep 27, 2012 MoDOT Page 102 of 132

County	Route	Job Number	SFY Award Date	Description of Improvement / Location	Estimate		Cost to Complete	Percent Difference
Newton	44	2I2163N	5/2011	On-call preventive maintenance and pavement repair from the Oklahoma State		\$214	\$218	1.87%
				line to Greene County.	PE:	\$0	\$0	\$ Difference
					CE Inc:	\$14	\$17	<u>\$4</u>
					CN:	\$200	\$201	
		Completion			RW Inc:	\$0	\$0	
		5/18/2012	Reason(s):	The project cost to complete was within +/- 10 percent of the estimate.	RW:	\$0	\$0	CN Award Cost + Cont.
		37 107 2012			Utilities:	\$0	\$0	\$200
					NonContract:	\$0	\$0	
					Other:		\$0	
					Budget Transfer:		\$0	
Polk	13	8P0592C	9/2006	Install sleeve for sewer line 0.25 mile north of Route 32. Relates to project		<i>\$155</i>	<i>\$379</i>	144.52%
				8P0592.	PE:	\$3	\$123	\$ Difference
					CE Inc:	\$10	\$3	\$224
					CN:	\$142	\$253	
		Completion			RW Inc:	\$0	\$0	
		11/4/2011	Reason(s):	The cost estimate deviated from the actual cost due to additional requirements	RW:	\$0	\$0	CN Award
		11/4/2011		after estimates were established and higher than expected design costs.	Utilities:	\$0	\$0	Cost + Cont. \$259
					NonContract:	\$0	\$0	
					Other:		\$0	
					Budget Transfer:		\$0	
Polk	13	8P2214	6/2011	Provide safety enhancements from Pinewood Drive 6.9 miles north of Springfield		\$471	\$218	-53.72%
				to 490th County Road 2.8 miles south of Bolivar. Project to utilize remainder of	PE:	\$35	\$19	\$ Difference
				high priority SAFETEA-LU earmark M166.	CE Inc:	\$28	\$9	
					CN: RW Inc:	\$408	\$190 \$0	
		Completion	Reason(s):	The cost estimate deviated from the actual cost due to competition among	RW:	\$0 \$0	\$0 \$0	CN Award
		3/7/2012		contractors, lower than expected engineering costs and changes made to project	Utilities:	\$0 \$0	\$0 \$0	Cost + Cont.
				during construction.	NonContract:	\$0	\$0	\$220
					Other:	, -	\$0	
					Budget Transfer:		\$0	

(Dollars in Thousands)

County	Route	Job Number	SFY Award Date	Description of Improvement / Location	Estimate	Cost to Complete	Percent Difference
Polk	215	852197	1/2011	Slide repair over the Turkey Creek arm of Stockton Lake. Project involves bridge	\$345	\$222	-35.65%
				A2082.	PE: \$31	\$53	\$ Difference
					CE Inc: \$20	\$25	-\$123
					CN: \$294	\$144	
		Completion			RW Inc: \$0	\$0	
		10/5/2011	Reason(s):	The cost estimate deviated from the actual cost due to competition among	RW: \$0	\$0	CN Award Cost + Cont.
		10/3/2011		contractors and changes made to project during construction.	Utilities: \$0	\$0	\$159
					NonContract: \$0	\$0	
					Other:	\$0	
					Budget Transfer:	\$0	
Polk	Т	8B0801C	11/2010	Bridge improvements on Rte. T over Bear Creek and Rte. 123 over Little Sac River.	\$2,023	\$2,055	1.58%
				Funded by GARVEE. Project involves bridges A2009 and A2081. Part of the Safe and Sound program.	PE: \$107	\$7	\$ Difference
				and sound program.	CE Inc: \$123	\$213	\$32
				CN: \$1,793	\$1,836		
		Completion			RW Inc: \$0	\$0	
		4/5/2012	Reason(s):		RW: \$0	\$0	CN Award Cost + Cont.
		4/3/2012		The project cost to complete was within +/- 10 percent of the estimate.	Utilities: \$0	\$0	\$1,883
					NonContract: \$0	\$0	
					Other:	\$0	
					Budget Transfer:	\$0	
Stone	248	802372	6/2011	Streambank stabilization along the James River. Project involves Bridge A3821.	\$396	\$242	-38.89%
				USDA Natural Resource Conservation Service to reimburse 75 percent of costs upon completion of the project. \$278,000 from USDA in SFY 2012.	PE: \$1	\$0	\$ Difference
				apoil completion of the project. \$276,000 from OSDA in SFT 2012.	CE Inc: \$25 CN: \$370		
					RW Inc: \$0		
		Completion	Reason(s):	The cost estimate deviated from the actual cost due to competition among	RW: \$0		CN Award
	11/21/2011	1/21/2011 The cost estimate deviated from the actual cost due to competition among	contractors and lower than expected inspection costs.	Utilities: \$0		Cost + Cont. \$245	
			Contractors and tower trial expe		NonContract: \$0		\$0
					Other: Budget Transfer:	\$0 \$0	
					Duuget Halistet.	3 0	

Sep 27, 2012 **MoDOT** Page 104 of 132

County	Route	Job Number	SFY Award Date	Description of Improvement / Location	Estimate		Cost to Complete	Percent Difference
Stone	248	852469	5/2011	Slide repair 2.2 miles east of Galena.		\$165	\$120	-27.27%
					PE:	\$2	\$0	\$ Difference
					CE Inc:	\$3	\$7	-\$45
					CN:	\$160	\$113	
		Completion			RW Inc:	\$0	\$0	
		11/21/2011	Reason(s):	The cost estimate deviated from the actual cost due to excavation changes.	RW:	\$0	\$0	CN Award
		11/21/2011			Utilities:	\$0	\$0	Cost + Cont. \$112
					NonContract:	\$0	\$0	7
					Other:		\$0	
					Budget Transfer:		\$0	
Taney	465	8P0831A	0/0	Payback to Taney County for project 8P0831, traffic signals at Route 65.		\$194	\$194	0.00%
					PE:	\$0	\$0	\$ Difference
					CE Inc:	\$0	\$0	\$0
					CN:	\$194	\$194	
		Completion			RW Inc:	\$0	\$0	
		1/25/2012	Reason(s):	The project cost to complete was within +/- 10 percent of the estimate.	RW:	\$0	\$0	CN Award
		1/23/2012			Utilities:	\$0	\$0	Cost + Cont. \$0
					NonContract:	\$0	\$0	
					Other:		\$0	
					Budget Transfer:		\$0	
Taney	76	8P2216	6/2010	Pedestrian accommodations on Rte. 76 in Branson. Funded by Southwest District		\$265	\$182	-31.32%
				non-metropolitan Transportation Enhancement funds.	PE:	\$25	\$24	\$ Difference
					CE Inc:	\$15	\$41	
					CN:	\$225	\$117	
		Completion	Reason(s):	The cost estimate deviated from the actual cost due to competition among	RW Inc: RW:	\$0 #0	\$0	CN Award
		10/20/2011	1.003011(3).	contractors and changes made to project during construction.	Utilities:	\$0 \$0	\$0 \$0	Cost + Cont.
					NonContract:	\$0 \$0	\$0 \$0	\$126
					Other:	40	<i>\$0</i>	
					Budget Transfer:		\$0	

(Dollars in Thousands)

County	Route	Job Number	SFY Award Date	Description of Improvement / Location	Estimate		Cost to Complete	Percent Difference
Taney	76	8S0010B	9/2010	ADA ramps from Shepard of the Hills Expressway to Gretna Road in Branson.		\$643	\$493	-23.33%
					PE:	\$49	\$41	\$ Difference
					CE Inc:	\$38	<i>\$117</i>	-\$150
					CN:	\$556	\$335	
		Completion			RW Inc:	\$0	\$0	
		12/7/2011	Reason(s):	The cost estimate deviated from the actual cost due to competition among contractors and changes made to project during construction.	RW:	\$0	\$0	CN Award
		12/7/2011			Utilities:	\$0	\$0	Cost + Cont. \$356
					NonContract:	\$0	\$0	
					Other:		\$0	
					Budget Transfer:		\$0	
Taney	ВВ	8L1000B	2/2010	Thin pavement treatment from Bus. 65 in Hollister to end of route.		\$264	\$203	-23.11%
					PE:	<i>\$5</i>	\$0	\$ Difference
				CE Inc:	\$17	\$61	-\$61	
				CN:	\$242	\$142		
		Completion			RW Inc:	\$0	\$0	
		10/20/2011	Reason(s):	The cost estimate deviated from the actual cost due to changes made to project during construction and competition among contractors.	RW:	\$0	\$0	CN Award
		10/20/2011			Utilities:	\$0	\$0	Cost + Cont. \$204
					NonContract:	\$0	\$0	
					Other:		\$0	
					Budget Transfer:		\$0	
Taney	F	8L1000C	2/2010	Thin pavement treatment from east of Rte. 65 to Rte. 160 near Walnut Shade.		\$352	<i>\$265</i>	-24.72%
					PE:	\$5	\$0	\$ Difference
					CE Inc:	\$22	\$15	
					CN:	\$325	\$250	
		Completion	Reason(s):	The cost estimate deviated from the actual cost due to competition among contractors, changes made to project during construction and lower than	RW Inc: RW:	\$0 \$0	\$0 \$0	CN Award
		10/20/2011	iveason(s).	expected engineering costs.	Utilities:	\$0 \$0	\$0 \$0	Cost + Cont.
				, , , , , , , , , , , , , , , , , , , ,	NonContract:		\$0 \$0	\$271
					Other:	7.	\$0	
					Budget Transfer:		\$0	
					-			

Sep 27, 2012 **MoDOT** Page 106 of 132

County	Route	Job Number	SFY Award Date	Description of Improvement / Location	Estimate		Cost to Complete	Percent Difference
Taney	Various	8P2177	6/2010	SFY 2010 installation of guardrail and replacement of nonstandard guardrail		\$ 333	\$248	-25.53%
				throughout non-metropolitan Southwest District.	PE:	\$6	\$11	\$ Difference
					CE Inc:	\$21	\$3	-\$85
					CN:	\$306	\$233	
		Completion			RW Inc:	\$0	\$0	
		11/4/2011	Reason(s):	The cost estimate deviated from the actual cost due to redesigns, lower than	RW:	\$0	\$0	CN Award
		11/4/2011		expected inspection costs and changes made to project during construction.	Utilities:	\$0	\$0	Cost + Cont. \$242
					NonContract:	\$0	\$0	,
					Other:		\$0	
					Budget Transfer:		\$0	
Various	Various	452346	5/2011	Pavement improvements to various minor routes in the rural Southwest District.		\$220	\$402	82.73%
					PE:	\$2	<i>\$5</i>	\$ Difference
				CE Inc:	\$14	\$34	\$182	
				CN:	\$204	\$363		
		Camaniatian		The cost estimate deviated from the actual cost due to changes made to project	RW Inc:	\$0	\$0	
		Completion	Reason(s):	during construction, additional requirements after estimates were established	RW:	\$0	\$0	CN Award
		4/5/2012		and higher than expected engineering costs.	Utilities:	\$0	\$0	Cost + Cont. \$261
					NonContract:	\$0	\$0	420,
					Other:		\$0	
					Budget Transfer:		\$0	
Various	Various	8P2186	10/2011	Job Order Contracting for guardrail repair in the urban Southwest District.		\$191	<i>\$175</i>	-8.38%
				Combined letting includes projects 8P2186 and 8P2187.	PE:	\$4	\$0	\$ Difference
					CE Inc:	\$12	\$0	
					CN:	\$175	\$0	
		Completion	Paggar(s):		RW Inc:	\$0	\$0	CN Award
	11/17/2011 Reason(s):	reason(s):	The project cost to complete was within +/- 10 percent of the estimate.	RW: Utilities:	\$0 \$0	\$0 \$0	Cost + Cont.	
				NonContract:	\$0 \$0	\$0 \$0	\$201	
					Other:	40	\$0	
					Budget Transfer:		<i>\$175</i>	

(Dollars in Thousands)

County	Route	Job Number	SFY Award Date	Description of Improvement / Location	Estimate		Cost to Complete	Percent Difference
Various	Various	8P2187	10/2011	Job Order Contracting for guardrail and guard cable repair throughout rural		<i>\$272</i>	\$250	-8.09%
				Southwest District. Combined letting includes projects 8P2186 and 8P2187.	PE:	\$4	\$0	\$ Difference
					CE Inc:	\$18	\$0	-\$22
					CN:	\$250	\$0	
		Completion			RW Inc:	\$0	\$0	
		11/17/2011	Reason(s):	The project cost to complete was within +/- 10 percent of the estimate.	RW:	\$0	\$0	CN Award
		11/1//2011		., ,	Utilities:	\$0	\$0	Cost + Cont. \$281
					NonContract:	\$0	\$0	,
					Other:		\$0	
					Budget Transfer:		\$250	
Various	Various	8P2192	4/2010	SFY 2010 on-call asphalt pavement repair on major routes in the Ozarks		\$219	\$0	-100.00%
				Transportation Organization area.	PE:	\$1	\$0	\$ Difference
					CE Inc:	\$14	\$0	-\$219
					CN:	\$204	\$0	
			Completion			RW Inc:	\$0	\$0
		3/7/2012	Reason(s):	The cost estimate deviated from the actual cost due to this being an on-call	RW:	\$0	\$0	CN Award
		3///2012		repair project. The need for repairs was not as high as estimated.	Utilities:	\$0	\$0	Cost + Cont. \$360
					NonContract:	\$0	\$0	7500
					Other:		\$0	
					Budget Transfer:		\$0	
Various	Various	8P2205	5/2010	Deck repairs on various bridges throughout the Ozarks Transportation		\$1,026	\$664	-35.28%
				Organization area.	PE:	\$23	\$0	\$ Difference
					CE Inc:	\$64	<i>\$125</i>	
					CN:	\$939	\$539	
		Completion	Reason(s):	The cost estimate deviated from the actual cost due to changes made to project	RW Inc:	\$0	\$0	CN Award
		12/7/2011	neason(s).	during construction.	RW: Utilities:	\$0 \$0	\$0 \$0	Cost + Cont.
					NonContract:	\$0 \$0	\$0 \$0	\$934
					Other:	7	\$0	
					Budget Transfer:		\$0	

Sep 27, 2012 MoDOT Page 108 of 132

County	Route	Job Number	SFY Award Date	Description of Improvement / Location	Estimate		Cost to Complete	Percent Difference
Various	Various	8P2217	1/2011	Preventive maintenance on various bridges in the urban Southwest District.		\$300	<i>\$257</i>	-14.33%
				Project involves bridges A16501, A16502 and A2040.	PE:	\$15	\$14	\$ Difference
					CE Inc:	\$18	\$28	-\$43
					CN:	\$267	\$215	
		Completion			RW Inc:	\$0	\$0	
		2/21/2012	Reason(s):	The cost estimate deviated from the actual cost due to competition among	RW:	\$0	\$0	CN Award
		2/21/2012		contractors.	Utilities:	\$0	\$0	Cost + Cont. \$193
					NonContract:	\$0	\$0	7.55
					Other:		\$0	
					Budget Transfer:		\$0	
Various	Various	8P2253	5/2011	On-call asphalt pavement improvements on major routes in the urban Southwest		\$215	\$0	-100.00%
				District.	PE:	\$1	\$0	\$ Difference
		Completion			CE Inc:	\$14	\$0	-\$215
					CN:	\$200	\$0	
			Completion		RW Inc:	\$0		CN Award
			Reason(s):	The cost estimate deviated from the actual cost due to this being an on-call	RW:	\$0	\$0 \$0 CI	
		3/7/2012		repair project. The need for repairs was not as high as estimated.	Utilities:	\$0	\$0	Cost + Cont. \$200
					NonContract:	\$0	\$0	\$200
					Other:		\$0	
					Budget Transfer:		\$0	
Various	Various	8P2294	2/2011	Removal of obstructions along roadway clear zones at various locations in the		\$220	\$216	-1.82%
				rural Southwest District.	PE:	\$2	\$5	\$ Difference
					CE Inc:	\$14	\$18	
					CN:	\$204	\$194	
		Completion			RW Inc:	\$0	\$0	CN Award
		Reacon(c).	The project cost to complete was within +/- 10 percent of the estimate.	RW:	\$0	\$0	Cost + Cont.	
				Utilities:	\$0	\$0	\$198	
					NonContract:	\$0	\$0	50
					Other:		\$0 \$0	
					Budget Transfer:		\$0	

(Dollars in Thousands)

County	Route	Job Number	SFY Award Date	Description of Improvement / Location	Estimate		Cost to Complete	Percent Difference
Various	Various	8Q0875	0/0	SFY 2007 operation and management of the OzarksTraffic intelligent		\$258	<i>\$126</i>	-51.16%
				transportation system throughout the Ozarks Transportation Organization area.	PE:	\$1	\$0	\$ Difference
					CE Inc:	\$0	\$0	-\$132
					CN:	\$0	\$0	
		Completion			RW Inc:	\$0	\$0	
		12/27/2011	Reason(s):	The cost estimate deviated from the actual cost due to lower than expected cost	RW:	\$0	\$0	CN Award
		12/2//2011		for facility lease and staffing.	Utilities:	\$0	\$0	Cost + Cont. \$0
					NonContract: \$	\$257	\$126	
					Other:		\$0	
					Budget Transfer:		\$0	
Various	Various	8Q0876	0/0	SFY 2008 operation and management of the OzarksTraffic intelligent		\$517	\$344	-33.46%
				transportation system throughout the Ozarks Transportation Organization area.	PE:	\$1	\$0	\$ Difference
				\$510,000 of these funds will be transferred to the District Operations Budget.	CE Inc:	\$0	\$0	-\$173
					CN:	\$0	\$0	
					RW Inc:	\$0	\$0	
		Completion	Reason(s):		RW:	\$0	\$0	CN Award
		12/27/2011		The cost estimate deviated from the actual cost due to lower than expected cost for facility lease and staffing.	Utilities:	\$0	\$0	Cost + Cont. \$0
						\$516	\$344	
					Other:	,	\$0	
					Budget Transfer:		\$0	
Various	Various	8Q0882	0/0	SFY 2010 operation and management of OzarksTraffic intelligent transportation		\$519	\$280	-46.05%
				system throughout the Ozarks Transportation Organization area.	PE:	\$2	\$0	\$ Difference
					CE Inc:	\$0	\$0	-\$239
					CN:	\$0	\$0	
		Completion	December.	The cost estimate deviated from the actual cost due to lawar their avacated cost	RW Inc:	\$0	\$0	
		12/27/2011	Reason(s):	The cost estimate deviated from the actual cost due to lower than expected cost for facility lease and staffing.	RW: Utilities:	\$0	\$0 \$0	CN Award
				Tor ruently rease and starring.		\$0 \$517	\$0 \$280	Cost + Cont. \$0
					Other:	/164	\$280 \$0	
					Budget Transfer:		\$0 \$0	

 Sep 27, 2012
 MoDOT
 Page 110 of 132

(Dollars in Thousands)

County	Route	Job Number	SFY Award Date	Description of Improvement / Location	Estimate	2	Cost to Complete	Percent Difference
Various	Various	8Q0884	0/0	SFY 2009 operations and management of OzarksTraffic intelligent transportation		<i>\$467</i>	\$238	-49.04%
				system throughout the Ozarks Transportation Organization area.	PE:	\$1	\$0	\$ Difference
					CE Inc:	\$0	\$0	-\$229
					CN:	\$9	\$0	
		Completion			RW Inc:	\$0	\$0	
		12/27/2011	Reason(s):	The cost estimate deviated from the actual cost due to lower than expected cost	RW:	\$0	\$0	CN Award
		12/2//2011		for facility lease and staffing.	Utilities:	\$0	\$0	Cost + Cont. \$0
					NonContract:	<i>\$457</i>	\$238	
					Other:		\$0	
					Budget Transfer	:	\$0	
Various	Various	852376	6/2011	Deck repairs on various bridges in the rural Southwest District.		\$44 5	\$435	-2.25%
					PE:	\$8	\$0	\$ Difference
				CE Inc:	\$28	\$25	-\$10	
					CN:	\$409	\$411	
		Completion			RW Inc:	\$0	\$0	
		5/18/2012	Reason(s):	The project cost to complete was within +/- 10 percent of the estimate.	RW:	\$0	\$0	CN Award
		3/10/2012			Utilities:	\$0	\$0	Cost + Cont. \$409
					NonContract:	\$0	\$0	,
					Other:		\$0	
					Budget Transfer	:	\$0	
Vernon	71	7B0801J	10/2010	Bridge improvements over Little Osage River. Funded by GARVEE. Project		\$4,380	\$3,439	-21.48%
				involves bridges F0285, F0284, and F0283. Part of the Safe and Sound program.	PE:	\$394	\$565	\$ Difference
					CE Inc:	\$256	\$207	
					CN: RW Inc:	\$3,730	\$2,667 \$0	
		Completion	Reason(s):	The cost estimate deviated from the actual cost due to competition among	RW:	\$0 \$0	\$0 \$0	CN Award
		2/6/2012		contractors and changes made to project during construction.	Utilities:	<i>\$0</i>	\$0	Cost + Cont.
					NonContract:	\$0	\$0	⊅ ∠,0∠1
					Other:		\$0	
					Budget Transfer	:	\$0	

 Sep 27, 2012
 MoDOT
 Page 111 of 132

(Dollars in Thousands)

County	Route	Job Number	SFY Award Date	Description of Improvement / Location	Estimate		Cost to Complete	Percent Difference
Webster	38	852168	3/2011	Bridge improvements over Fork Osage Branch east of Marshfield. Project involves	\$	1,691	<i>\$1,457</i>	-13.84%
				bridge S0887. To be let in combination with project 8S2174.	PE:	\$169	\$328	\$ Difference
					CE Inc:	\$86	\$17	-\$234
					CN: \$	1,246	\$1,009	
		Completion			RW Inc:	\$11	\$5	
		2/21/2012	Reason(s):	The cost estimate deviated from the actual cost due to performing projects in	RW:	\$57	\$64	CN Award
		2/21/2012		combination and lower than expected utility and inspection costs.	Utilities:	\$122	\$34	Cost + Cont. \$1,018
					NonContract:	\$0	\$0	. , , .
					Other:		\$0	
					Budget Transfer:		\$0	
Webster	38	852174	3/2011	Bridge improvements over Greer Creek east of Marshfield. Project involves	\$	1,129	\$1,099	-2.66%
				bridge S0886. To be let in combination with project 8S2168.		\$114	\$266	\$ Difference
					CE Inc:	\$58	\$67	-\$30
				CN:	\$850	\$719		
					RW Inc:	\$8	\$3	
		Completion	Reason(s):	The project cost to complete was within +/- 10 percent of the estimate.	RW:	\$24	\$13	CN Award
		2/21/2012		The project cost to complete was within 17-10 percent of the estimate.	Utilities:	<i>\$75</i>	\$31	Cost + Cont. \$744
					NonContract:	\$0	\$0	<i>47 4 4</i>
					Other:		\$0	
					Budget Transfer:		\$0	
Webster	44	2I2162P	4/2010	On-call preventive maintenance and pavement repair in Webster and Laclede		\$271	<i>\$76</i>	-71.96%
				Counties.	PE:	\$0	\$0	\$ Difference
					CE Inc:	\$18	\$1	-\$195
						\$253	<i>\$75</i>	
		Completion	Reason(s):	The cost estimate deviated from the actual cost due to this being an on-call	RW Inc: RW:	\$0	\$0 \$0	CN Award
		2/21/2012	iveason(s).	repair project. The need for repairs was not as high as estimated.	Utilities:	\$0 \$0	\$0 \$0	Cost + Cont.
					NonContract:	\$0	<i>\$0</i>	\$243
					Other:	, -	\$0	
					Budget Transfer:		\$0	

Sep 27, 2012 MoDOT Page 112 of 132

County	Route	Job Number	SFY Award Date	Description of Improvement / Location	Estimate		Cost to Complete	Percent Difference
Webster	60	8P2184	4/2010	Improve intersection safety and capacity at Rte. VV and Rte. B in Rogersville.		<i>\$673</i>	\$518	-23.03%
					PE:	\$11	\$0	\$ Difference
					CE Inc:	\$39	\$49	-\$155
					CN:	<i>\$573</i>	\$467	
		Camplatian			RW Inc:	\$2	\$1	
		Completion	Reason(s):	The cost estimate deviated from the actual cost due to competition among contractors and lower than expected right of way costs.	RW:	\$48	\$0	CN Award
		10/5/2011		contractors and tower than expected right of way costs.	Utilities:	\$0	\$0	Cost + Cont. \$444
					NonContract:	\$0	\$0	<i>\$</i>
					Other:		\$0	
					Budget Transfer:		\$0	
Webster	60	8P2213	1/2011	Signalization of the intersection at West Clinton Avenue.		6721		-24.62%
Webster		012213	1/2011	Signalization of the intersection at West clinton / Wende.	25	<i>\$731</i>	\$551 \$133	
					PE:	\$121	\$123	\$ Difference -\$180
					CE Inc:	\$39	\$5	
					CN:	\$571	\$422	
		Completion		The cost estimate deviated from the actual cost due to competition among	RW Inc:	\$0	\$0	CN Award
		1/5/2012	Reason(s):	contractors and lower than expected inspection costs.	RW:	\$0	\$0	Cost + Cont.
					Utilities:	\$0	\$0	\$433
					NonContract:	\$0	\$0	
					Other:		\$0	
					Budget Transfer:		\$0	
Bollinger	51	0P2211	12/2010	Bridge improvements over East Fork Longs Creek. Project involves bridge G0315.		<i>\$294</i>	<i>\$355</i>	20.75%
					PE:	\$25	\$22	\$ Difference
					CE Inc:	<i>\$17</i>	\$87	\$61
					CN:	\$250	\$246	
		Completion	D (-).	The cost estimate deviated from the actual cost due to higher than expected	RW Inc:	\$0	\$0	CN Award
		10/5/2011	Reason(s):	inspection costs.	RW:	\$2	\$0	Cost + Cont.
					Utilities: NonContract:	\$0 \$0	\$0 \$0	\$254
					Other:	ÞU	\$0 \$0	
					Budget Transfer:		\$0 \$0	
					Dauget Hansiel.		\$0	

(Dollars in Thousands)

County	Route	Job Number	SFY Award Date	Description of Improvement / Location	Estimate		Cost to Complete	Percent Difference
Bollinger	91	0P2206	9/2010	Bridge improvements over Dry Creek. Project involves bridge H0673.		<i>\$107</i>	<i>\$121</i>	13.08%
					PE:	\$10	\$0	\$ Difference
					CE Inc:	\$6	\$12	\$14
					CN:	\$91	\$109	
		Completion			RW Inc:	\$0	\$0	
		8/5/2011	Reason(s):	The cost estimate deviated from the actual cost due to additional requirements after estimates were established and higher inspection costs.	RW:	\$0	\$0	CN Award
		0/3/2011		,	Utilities:	\$0	\$0	Cost + Cont. \$112
					NonContract:	\$0	\$0	,
					Other:		\$0	
					Budget Transfer:		\$0	
Bollinger	В	052249	1/2011	Pavement improvements from Rte. 72 to Rte. M.		<i>\$327</i>	\$ 263	-19.57%
					PE:	\$10	\$0	\$ Difference
					CE Inc:	\$20	\$15	-\$64
					CN:	\$297	\$247	
		Completion			RW Inc:	\$0	\$0	
		4/19/2012	Reason(s):	The cost estimate deviated from the actual cost due to performing projects in combination.	RW:	\$0	\$0	CN Award
		4/13/2012			Utilities:	\$0	\$0	Cost + Cont. \$227
					NonContract:	\$0	\$0	·
					Other:		\$0	
					Budget Transfer:		\$0	
Bollinger	С	052214	9/2010	Improve drainage structure 2 miles east of Rte. 51. Funds from the Missouri		\$238	<i>\$165</i>	-30.67%
				Department of Conservation.	PE:	\$20	\$0	\$ Difference
					CE Inc:	\$14 \$204	\$13 #153	
					CN: RW Inc:	\$204 \$0	\$152 \$0	
		Completion	Reason(s):	The cost estimate deviated from the actual cost due to practical design after the	RW:	<i>\$0</i>	\$0 \$0	CN Award
		8/5/2011		project was programmed and lower than expected engineering costs.	Utilities:	\$0	\$0	Cost + Cont. \$138
					NonContract:	\$0	\$0	31.30
					Other:		\$0	
					Budget Transfer:		\$0	

Sep 27, 2012 MoDOT Page 114 of 132

County	Route	Job Number	SFY Award Date	Description of Improvement / Location	Estimate		ost to mplete	Percent Difference
Bollinger	UU	0S2250	1/2011	Pavement improvements from Rte. B to Rte. 34.		\$381	<i>\$327</i>	-14.17%
					PE:	\$10	\$0	\$ Difference
					CE Inc:	\$24	\$48	-\$54
					CN:	\$347	\$279	
		Completion			RW Inc:	\$0	\$0	
		4/19/2012	Reason(s):	The cost estimate deviated from the actual cost due to performing projects in combination.	RW:	\$0	\$0	CN Award
		4/13/2012			Utilities:	\$0	\$0	Cost + Cont. \$258
					NonContract:	\$0	\$0	
					Other:		\$0	
					Budget Transfer:		\$0	
Butler	67	052203	2/2010	Intersection improvements at Bus. Rte. 67, OR 67 and Industrial Park Bypass.	\$1	1,124	<i>\$747</i>	-33.54%
				Economic Recovery Project	PE:	\$58	\$15	\$ Difference
	Completion				CE Inc:	\$66	\$56	-\$377
					CN:	\$960	\$671	
		Completion			RW Inc:	\$0	\$0	
		8/5/2011	Reason(s):	The cost estimate deviated from the actual cost due to practical design after the project was programmed, lower than expected engineering and right of way	RW:	\$40	\$0	CN Award
		6/3/2011		costs and changes made to project during construction.	Utilities:	\$0	\$0	Cost + Cont. \$708
					NonContract:	\$0	\$4	
					Other:		\$0	
					Budget Transfer:		\$0	
Butler	TT	0B0803	6/2010	Bridge painting on Rte. TT in Butler Co. over Ten Mile Cr., Rte. 177 in Cape		<i>\$637</i>	\$ 509	-20.09%
				Girardeau Co. over Indian Cr., on Rte. O in St. Francois Co., over Koen Cr., and Rte. N in Ste. Genevieve Co. over Saline Cr. Project involves bridges N0762,	PE:	\$2	\$43	\$ Difference
				A0764, A2276, N0849. Part of the Safe and Sound Program.	CE Inc:	\$41	\$26	-\$128
		Caman latina			CN: RW Inc:	\$594 \$0	\$440 \$0	
		Completion	Reason(s):	The cost estimate deviated from the actual cost due to competition among	RW:	\$0	\$0	CN Award
		12/20/2011		The cost estimate deviated from the actual cost due to competition among contractors, performing projects in combination, and lower than expected	Utilities:	\$0	\$0	\$0
			inspection costs.	, , , , , , , , , , , , , , , , , , , ,	NonContract:	\$0	\$0	
					Other:		\$0	
					Budget Transfer:		\$0	

(Dollars in Thousands)

County	Route	Job Number	SFY Award Date	Description of Improvement / Location	Estimate	Cost to Complete	Percent Difference
Cape	177	052248	1/2011	Pavement improvements from Rte. J to Rte. V.		\$212 \$1	<i>72</i> 18.87%
Girardeau					PE:	\$10	\$0 \$ Difference
					CE Inc:	\$13	- \$40
					CN:	\$189 \$1	58
		Completion			RW Inc:	\$0	\$0
		4/19/2012	Reason(s):	The cost estimate deviated from the actual cost due to performing projects in combination and lower than expected design cost.	RW:	\$0	80 CN Award
		4/13/2012			Utilities:	\$0	Cost + Cont. \$0 \$150
					NonContract:	\$0	\$0
					Other:		\$0
					Budget Transfer:		\$0
Cape	25	0L1111B	2/2011	Pavement improvements from Rte. 34/61 to Rte. 74.	4	\$610 \$5	-12.46%
Girardeau					PE:	\$10	\$6 \$ Difference
					CE Inc:	\$39	- \$76
					CN:	\$561 \$4	74
		Completion			RW Inc:	\$0	\$0
		2/21/2012	Reason(s):	The cost estimate deviated from the actual cost due to performing projects in combination.	RW:	\$0	80 CN Award
		2/21/2012			Utilities:	\$0	Cost + Cont. \$0 \$467
					NonContract:	\$0	\$0
					Other:		\$0
					Budget Transfer:		\$0
Cape	25	0P0904	1/2010	Intersection improvements at Rte. 77 at Blomeyer. To be awarded in combination	\$1	,304 \$1,6	23.93%
Girardeau				with 0S0860, an extension of Rte. AB.		\$252 \$1	
						\$62 \$2	
						\$904 \$1,1	
		Completion	Reason(s):	The cost estimate deviated from the actual cost due to additional requirements			23 CN Award
		8/5/2011	icasuli(s).	after estimates were established and higher than expected inspection costs.	RW: Utilities:		21 CN AWAI'U Cost + Cont. \$0 \$1,196
				and the control of th	NonContract:		\$0 \$1,186 \$8
					Other:		\$0
					Budget Transfer:		\$0

Sep 27, 2012 **MoDOT** Page 116 of 132

County	Route	Job Number	SFY Award Date	Description of Improvement / Location	Estimate	e	Cost to Complete	Percent Difference
Cape	72	0P0952	12/2008	Replace bridges over Whitewater River and Byrd Creek. Project involves bridges		\$ 5,853	\$4,849	-17.15%
Girardeau				G0467 and G0514, 0.2 mile west and 0.3 mile east of Whitewater River and 0.2 mile west and 0.2 mile east of Byrd Creek.	PE:	\$581	\$300	\$ Difference
				Time west and 0.2 time east of byta creek.	CE Inc:	\$306	\$419	-\$1004
					CN:	\$4,455	\$3,584	
		Completion			RW Inc:	\$29	\$47	
		8/5/2011	Reason(s):	The cost estimate deviated from the actual cost due to practical design after the	RW:	\$290	\$311	CN Award
		6/3/2011		project was programmed and lower than expected design costs.	Utilities:	\$192	\$188	Cost + Cont. \$3,719
					NonContract:	\$0	\$0	7-7-1-
					Other:		\$0	
					Budget Transfer	:	\$0	
Cape	D	052242	1/2011	Pavement improvements from Rte. KK to Cane Creek.		\$684	\$540	-21.05%
Girardeau					PE:	\$10	\$0	\$ Difference
					CE Inc:	\$43	\$38	-\$144
					CN:	\$631	\$502	
		Completion			RW Inc:	\$0	\$0	
		4/19/2012	Reason(s):	The cost estimate deviated from the actual cost due to performing projects in combination.	RW:	\$0	\$0	CN Award
		4/19/2012			Utilities:	\$0	\$0	Cost + Cont. \$480
					NonContract:	\$0	\$0	7
					Other:		\$0	
					Budget Transfer	.	\$0	
Cape	E	052243	1/2011	Pavement improvements from Rte. B to I-55.		\$270	\$272	0.74%
Girardeau					PE:	\$10	\$0	\$ Difference
					CE Inc:	\$17	\$21	\$2
					CN:	\$243	\$252	
		Completion	Reason(s):	The project cost to complete was within +/- 10 percent of the estimate.	RW Inc: RW:	\$0 \$0	\$0 \$0	CN Award
		4/19/2012	icason(s).	The project cost to complete was main 1/2 to percent of the commute.	Utilities:	\$0 \$0	\$0 \$0	Cost + Cont.
					NonContract:	<i>\$0</i>	\$0	0 31/2
					Other:	* -	\$0	
					Budget Transfer	:	\$0	

(Dollars in Thousands)

County	Route	Job Number	SFY Award Date	Description of Improvement / Location	Estimate		Cost to Complete	Percent Difference
Cape	RT AB	050860	1/2011	Grading and paving from the Rte. 25 & 77 intersection east to Rte. AB/Nash Road.		\$4,237	\$4,304	1.58%
Girardeau				Project in conjunction with the Cape Girardeau County Commission. Right of way acquisition by County and constructing embankment as a county road.	PE:	\$371	\$278	\$ Difference
				acquisition by county and constructing embandinent as a county road.	CE Inc:	\$234	\$356	\$67
					CN:	\$3,407	\$3,431	
		Completion			RW Inc:	\$5	\$15	
		6/6/2012	Reason(s):		RW:	\$0	\$8	CN Award
		0/0/2012		The project cost to complete was within +/- 10 percent of the estimate.	Utilities:	\$220	\$0	Cost + Cont. \$2,619
					NonContract:	\$0	<i>\$217</i>	, ,,,
					Other:		\$0	
					Budget Transfer:		\$0	
Cape	W	0P2183	10/2009	Resurface and improve shoulders from LaSalle Ave. to Lexington Ave. *Economic		\$2,420	<i>\$3,116</i>	28.76%
Girardeau				Recovery Project*	PE:	\$59	<i>\$51</i>	\$ Difference
					CE Inc:	\$151	<i>\$575</i>	\$696
					CN:	\$2,200	\$2,490	
		Camanlatian			RW Inc:	\$10	\$0	
		Completion 12/7/2011	Reason(s):	The cost estimate deviated from the actual cost due to higher than expected inspection costs, additional requirements after estimates were established and	RW:	\$0	\$0	CN Award
		12///2011		changes made to project during construction.	Utilities:	\$0	\$0	Cost + Cont. \$2,391
					NonContract:	\$0	\$0	<i>42,531</i>
					Other:		\$0	
					Budget Transfer:		\$0	
Dunklin	NN	052205	6/2010	Resurface pavement Rte. 412 to Arkansas state line.		\$902	\$962	6.65%
					PE:	\$20	\$0	\$ Difference
					CE Inc:	<i>\$57</i>	\$49	\$60
					CN:	\$825	\$913	
		Completion	_		RW Inc:	\$0	\$0	CN Award
		11/21/2011	Reason(s):	The project cost to complete was within +/- 10 percent of the estimate.	RW:	\$0	\$0	Cost + Cont.
					Utilities:	\$0 \$0	\$0 \$0	\$868
					NonContract: Other:	\$0	\$0 \$0	
					Budget Transfer:		\$0 \$0	
					Dauget Hansiel.		Ψ0	

Sep 27, 2012 **MoDOT** Page 118 of 132

County	Route	Job Number	SFY Award Date	Description of Improvement / Location	Estimate	Cost to Complete	Percent Difference
Howell	160	9L1111D	2/2011	Pavement improvements on Rte. 160 in West Plains and on Rte. ZZ in Howell	\$592	\$565	-4.56%
				County and Rte. FF in Shannon County. (Entire routes)	PE: \$2	\$2	\$ Difference
					CE Inc: \$38	\$22	-\$27
					CN: \$552	\$541	
		Completion			RW Inc: \$0	\$0	
		3/7/2012	Reason(s):	The project cost to complete was within +/- 10 percent of the estimate.	RW: \$0	\$0	CN Award
		3///2012			Utilities: \$0	\$0	Cost + Cont. \$538
					NonContract: \$0	\$0	
					Other:	\$0	
					Budget Transfer:	\$0	
Howell	17	9P2158B	2/2011	Pavement improvements from Rte. 63 South to the Arkansas State line.	\$1,162	\$1,040	-10.50%
					PE: \$41	\$14	\$ Difference
					CE Inc: \$72	\$19	-\$122
					CN: \$1,049	\$1,007	
		Completion			RW Inc: \$0	\$0	
		3/7/2012	Reason(s):	The cost estimate deviated from the actual cost due to performing projects in combination and lower than expected engineering costs.	RW: \$0	\$0	CN Award
		3///2012			Utilities: \$0	\$0	Cost + Cont. \$953
					NonContract: \$0	\$0	,
					Other:	\$0	
					Budget Transfer:	\$0	
Howell	63	9P0577C	1/2011	Pavement improvements on southbound and northbound lanes from Rte. N to	\$2,246	\$2,151	-4.23%
				Rte. 14.	PE: \$60		\$ Difference
					CE Inc: \$140		
					CN: \$2,046 RW Inc: \$0		
		Completion	Reason(s):		RW: \$0		CN Award
		6/6/2012		The project cost to complete was within +/- 10 percent of the estimate.	Utilities: \$0		Cost + Cont.
		3,0,2012			NonContract: \$0		50 \$1,701 50
					Other:	\$0	
					Budget Transfer:	\$0	

(Dollars in Thousands)

County	Route	Job Number	SFY Award Date	Description of Improvement / Location	Estimate	Cost to Complete	Percent Difference
Iron	21	9P2158D	2/2011	Pavement improvements from Rte. N to Rte. E.	\$ 2,717	\$ 2,193	-19.29%
					PE: \$101	\$20	\$ Difference
					CE Inc: \$168	\$122	-\$524
					CN: \$2,448	\$2,052	
		Completion			RW Inc: \$0	\$0	
		5/4/2012	Reason(s):	The cost estimate deviated from the actual cost due to performing projects in combination and lower than expected engineering costs.	RW: \$0	\$0	CN Award
		3/4/2012			Utilities: \$0	\$0	Cost + Cont. \$2,023
					NonContract: \$0	\$0	
					Other:	\$0	
					Budget Transfer:	\$0	
Iron	32	9P2158C	2/2011	Pavement improvements from Rte. KK to Rte. 21.	\$1,696	\$1,487	-12.32%
					PE: \$61	\$3	\$ Difference
					CE Inc: \$105	\$96	-\$209
					CN: \$1,530	\$1,388	
		Completion			RW Inc: \$0	\$0	
		5/4/2012	Reason(s):	The cost estimate deviated from the actual cost due to performing projects in combination and lower than expected engineering costs.	RW: \$0	\$0	CN Award
		3/4/2012		· · · ·	Utilities: \$0	\$0	Cost + Cont. \$1,340
					NonContract: \$0	\$0	
					Other:	\$0	
					Budget Transfer:	\$0	
Iron	49	952233	10/2011	ADA sidewalk improvements on Rte. 49 in Viburnum. \$101,000 District	\$141	\$ 96	-31.91%
				Enhancement funds.	PE: \$3	\$0	\$ Difference
					CE Inc: \$9	<i>\$26</i> <i>\$70</i>	
					CN: \$129 RW Inc: \$0	\$70 \$0	
		Completion	Reason(s):	The cost estimate deviated from the actual cost due to competition among	RW: \$0	\$0	CN Award
		3/7/2012		contractors and changes made to project during construction.	Utilities: \$0	\$0	Cost + Cont. \$81
					NonContract: \$0	\$0	
					Other:	\$0 \$0	
					Budget Transfer:	\$0	

Sep 27, 2012 **MoDOT** Page 120 of 132

County	Route	Job Number	SFY Award Date	Description of Improvement / Location	Estimate	Cost to Complete	Percent Difference
Madison	67	0P2229	9/2010	Improve median crossing 1 mile north of Rte. 72 to allow use as detour route for		\$316 \$25	2 -20.25%
				Safe and Sound Bridge project.	PE:	\$27	0 \$ Difference
					CE Inc:	\$19 \$3	9
					CN:	\$270 \$27	3
		Completion			RW Inc:	\$0	0
		8/5/2011	Reason(s):	The cost estimate deviated from the actual cost due to competition among	RW:	\$0	O CN Award
		6/3/2011		contractors and lower than expected design costs.	Utilities:	\$0	Cost + Cont. 0 \$219
					NonContract:	\$0	0
					Other:	5	0
					Budget Transfer:	5	0
Madison	72	0P0884B	12/2008	Grading and paving for relocation of Rte. 72 north of its current location with	\$6	537 \$5,47	-16.25%
				Rte. OO. MoDOT Economic Development/Cost Share project with Madison		5625 \$11	
				County Commission.		\$380 \$47	44000
						,532 \$4,44	
					RW Inc:		0
		Completion	Reason(s):	The cost estimate deviated from the actual cost due to a value engineering study	RW:		O CN Award
		8/18/2011		(cost savings), lower than expected design costs, and changes made to project	Utilities:	\$0 \$18	Cost + Cont.
				during construction.	NonContract:		0
					Other:	\$26	
					Budget Transfer:		0
Mississippi	60	0L1111C	2/2011	Pavement improvements from I-57 to Mississippi River.		,066 \$1,12	
				, and the same of			0 \$ Difference
					CE Inc:	\$68	3 \$62
					CN:	\$988 \$1,06	
		Completion	_ ,,		RW Inc:		0 CN Award
		2/21/2012	Reason(s):	The project cost to complete was within +/- 10 percent of the estimate.	RW:		Cost + Cont
					Utilities:		\$905
					NonContract: Other:		0 7000
					Budget Transfer:		0
					baaget Hansiel.	+	

(Dollars in Thousands)

County	Route	Job Number	SFY Award Date	Description of Improvement / Location	Estimate	Cost to Complete	Percent Difference
Oregon	63	9P2180	5/2011	Pavement improvements from Rte. 19 South to the Arkansas State line	\$1,946	\$1,814	-6.78%
				(southbound and northbound lanes).	PE: \$52	\$30	\$ Difference
					CE Inc: \$122	\$96	-\$132
					CN: \$1,772	\$1,687	
		Completion			RW Inc: \$0	\$0	
		3/7/2012	Reason(s):	The project cost to complete was within +/- 10 percent of the estimate.	RW: \$0	\$0	CN Award
		3///2012			Utilities: \$0	\$0	Cost + Cont. \$1,605
					NonContract: \$0	\$0	
					Other:	\$0	
					Budget Transfer:	\$0	
Pemiscot	55	010955	1/2011	Pavement improvements at Rte. 84/I-55 interchange in Hayti. Delta Regional	\$1,223	\$1,496	22.32%
				Authority is providing \$950,000 in FY 2011.	PE: \$73	\$58	\$ Difference
					CE Inc: \$74	\$228	\$273
					CN: \$1,076	\$1,211	
		Completion			RW Inc: \$0	\$0	
		4/5/2012	Reason(s):	The cost estimate deviated from the actual cost due to changing conditions after	RW: \$0	\$0	CN Award
		4/3/2012		the estimate was established and higher than expected inspection costs.	Utilities: \$0	\$0	Cost + Cont. \$1,310
					NonContract: \$0	\$0	
					Other:	\$0	
					Budget Transfer:	\$0	
Pemiscot	55	012188	12/2010	Interchange lighting at Rtes. O, E, U, and A.	\$588	\$334	-43.20%
					PE: \$32	\$0	\$ Difference
					CE Inc: \$36	\$55 \$373	
		C			CN: \$520 RW Inc: \$0	<i>\$273</i> <i>\$0</i>	
		Completion	Reason(s):	The cost estimate deviated from the actual cost due to practical design after the project was programmed and lower than expected design costs.	RW: \$0	\$0	CN Award
		2/21/2012		project was programmed and tower than expected design costs.	Utilities: \$0	\$0	Cost + Cont. \$276
					NonContract: \$0	\$6	, -
					Other: Budget Transfer:	\$0 \$0	
					Duuget Hallstel.	3 0	

Sep 27, 2012 **MoDOT** Page 122 of 132

County	Route	Job Number	SFY Award Date	Description of Improvement / Location	Estimate		Cost to Complete	Percent Difference
Perry	В	052244	1/2011	Pavement improvements from I-55 to Rte. 72.		\$862	\$674	-21.81%
					PE:	\$10	\$0	\$ Difference
					CE Inc:	\$55	\$29	-\$188
					CN:	\$797	\$646	
		Completion			RW Inc:	\$0	\$0	
		4/19/2012	Reason(s):	The cost estimate deviated from the actual cost due to performing projects in combination and lower than expected engineering costs.	RW:	\$0	\$0	CN Award
		4/13/2012			Utilities:	\$0	\$0	Cost + Cont. \$603
					NonContract:	\$0	\$0	
					Other:		\$0	
					Budget Transfer:		\$0	
Perry	В	052247	1/2011	Pavement improvements from Perryville to I-55.		\$324	<i>\$267</i>	-17.59%
					PE:	\$10	\$0	\$ Difference
					CE Inc:	\$20	\$12	-\$57
					CN:	\$294	\$254	
		Completion			RW Inc:	\$0	\$0	
		4/19/2012	Reason(s):	The cost estimate deviated from the actual cost due to performing projects in combination and lower than expected engineering costs.	RW:	\$0	\$0	CN Award
		4/13/2012			Utilities:	\$0	\$0	Cost + Cont. \$244
					NonContract:	\$0	\$0	
					Other:		\$0	
					Budget Transfer:		\$0	
Scott	55	2I2162U	4/2010	On-call preventive maintenance and pavement repair (concrete only) from Rte.		\$316	\$38	-87.97%
				60 in Scott County to the Arkansas state line and all of I-155.	PE:	\$0	\$0	\$ Difference
					CE Inc:	\$21	\$0	-\$278
					CN: RW Inc:	\$295 \$0	\$37 \$0	
		Completion	Reason(s):	The cost estimate deviated from the actual cost due to this being an on-call	RW:	\$0	\$0 \$0	CN Award
		9/7/2011		repair project. The need for repairs was not as high as estimated.	Utilities:	\$0	\$0	Cost + Cont. \$346
					NonContract:	\$0	\$0	<i>45</i> 70
					Other:		\$0	
					Budget Transfer:		\$0	

(Dollars in Thousands)

County	Route	Job Number	SFY Award Date	Description of Improvement / Location	Estimate		Cost to Complete	Percent Difference
Scott	55	2I2162V	4/2010	On-call preventive maintenance and pavement repair (asphalt only) from Rte. 60		\$ 316	<i>\$37</i>	-88.29%
				in Scott County to the Arkansas State line and all of I-155.	PE:	\$0	\$0	\$ Difference
					CE Inc:	\$21	\$0	-\$279
					CN:	\$295	<i>\$37</i>	
		Completion			RW Inc:	\$0	\$0	
		9/7/2011	Reason(s):	The cost estimate deviated from the actual cost due to this being an on-call	RW:	\$0	\$0	CN Award
		9///2011		repair project. The need for repairs was not as high as estimated.	Utilities:	\$0	\$0	Cost + Cont. \$656
					NonContract:	\$0	\$0	7050
					Other:		\$0	
					Budget Transfer:		\$0	
Scott	77	0L1111D	2/2011	Pavement improvements from Rte. 61 to 3.7 miles south of Chaffee.		\$610	<i>\$429</i>	-29.67%
					PE:	\$10	\$0	\$ Difference
					CE Inc:	\$39	\$26	-\$181
					CN:	\$561	\$404	
					RW Inc:	\$0	\$0	
		Completion	Reason(s):	The cost estimate deviated from the actual cost due to performing projects in combination and lower than expected engineering costs.	RW:	\$0	\$0	CN Award
		2/21/2012		combination and tower than expected engineering costs.	Utilities:	\$0	\$0	Cost + Cont. \$402
					NonContract:	\$0	\$0	<i>\$402</i>
					Other:		\$0	
					Budget Transfer:		\$0	
Scott	K	052269	12/2010	Intersection improvements at I-55 in Scott City.	-	\$138	<i>\$133</i>	-3.62%
					PE:	\$10	\$14	\$ Difference
					CE Inc:	\$8	\$20	\$5
					CN:	\$120	\$99	
		Completion			RW Inc:	\$0	\$0	CN Award
		12/7/2011	Reason(s):	The project cost to complete was within +/- 10 percent of the estimate.	RW:	\$0	\$0	Cost + Cont.
					Utilities:	\$0	\$0	\$106
					NonContract:	\$0	\$0	
					Other:		\$0	
					Budget Transfer:		\$0	

Sep 27, 2012 **MoDOT** Page 124 of 132

County	Route	Job Number	SFY Award Date	Description of Improvement / Location	Estimate	Cost to Complete	Percent Difference
Shannon	60	9P0359B	8/2007	Grading, paving and bridges to add lanes for divided highway from 0.35 miles	\$29,645	\$30,134	1.65%
				east of Rte. DD in Shannon County to 3.5 miles east of Rte. J in Carter County. Relates to 9P0359C and 9P0359.	PE: \$1,833	\$730	\$ Difference
				relates to 31 03350 and 31 0335.	CE Inc: \$1,715	\$1,465	\$489
					CN: \$24,997	\$25,920	
		Completion			RW Inc: \$56	\$104	
		7/6/2011	Reason(s):		RW: \$1,044	\$864	CN Award
		77072011		The project cost to complete was within +/- 10 percent of the estimate.	Utilities: \$0	\$950	Cost + Cont. \$25,411
					NonContract: \$0	\$11	, ,
					Other:	\$89	
					Budget Transfer:	\$0	
Shannon	60	9P0381D	8/2007	Grading, paving and bridges for additional lanes from 0.3 mile west of Rte. 19	\$11,920	\$12,085	1.38%
				south to 0.4 mile east of Rte. DD.	PE: \$245	\$79	\$ Difference
					CE Inc: \$750	\$417	\$165
					CN: \$10,925	\$11,589	
		Completion			RW Inc: \$0	\$0	
		7/6/2011	Reason(s):	The project cost to complete was within +/- 10 percent of the estimate.	RW: \$0	\$0	CN Award
		7/6/2011		The project costs to complete has mainly to parteneous and estimates	Utilities: \$0	\$0	Cost + Cont. \$11,673
					NonContract: \$0	\$0	7 ,
					Other:	\$0	
					Budget Transfer:	\$0	
St. Francois	32	0L1111E	2/2011	Pavement improvements from Rte. N to Rte. B.	\$971	\$951	-2.06%
					PE: \$10	\$0	\$ Difference
					CE Inc: \$62	\$105	
					CN: \$899	\$846 \$0	
		Completion	Reason(s):	The project cost to complete was within +/- 10 percent of the estimate.	RW Inc: \$0 RW: \$0	\$0	CN Award
		5/4/2012		, to percent a solution	Utilities: \$0	\$0	Cost + Cont.
					NonContract: \$0	\$0	\$749
					Other:	\$0	
					Budget Transfer:	\$0	

(Dollars in Thousands)

County	Route	Job Number	SFY Award Date	Description of Improvement / Location	Estimate	Cost to Complete	Percent Difference
Ste.	55	012187	6/2010	Interchange lighting at Routes Z, O, Y, and OO.	\$587	\$421	-28.28%
Genevieve					PE: \$31	\$0	\$ Difference
					CE Inc: \$36	\$48	-\$166
					CN: \$520	\$373	
		Completion			RW Inc: \$0	\$0	
		7/21/2011	Reason(s):	The cost estimate deviated from the actual cost due to competition among contractors and lower than expected design costs.	RW: \$0	\$0	CN Award
		772172011			Utilities: \$0	\$0	Cost + Cont. \$329
					NonContract: \$0	\$0	
					Other:	\$0	
					Budget Transfer:	\$0	
Ste.	55	2I2162T	4/2010	On-call preventive maintenance and pavement repair (asphalt only) from Rte. 32	\$316	\$61	-80.70%
Genevieve				in Ste. Genevieve county to Rte. 60 in Scott County, also all of I-57 in Mississippi County.	PE: \$0	\$0	\$ Difference
				County.	CE Inc: \$21	\$1	-\$255
					CN: \$295	\$60	
		Camaniatian			RW Inc: \$0	\$0	
		Completion 10/20/2011	Reason(s):	The cost estimate deviated from the actual cost due to this being an on-call	RW: \$0	\$0	CN Award
		10/20/2011		repair project. The need for repairs was not as high as estimated.	Utilities: \$0	\$0	Cost + Cont. \$295
					NonContract: \$0	\$0	7233
					Other:	\$0	
					Budget Transfer:	\$0	
Stoddard	25	0L1111F	2/2011	Pavement improvements from Rte. E to 2.5 miles north of Rte. H.	\$2,118	\$2,322	9.63%
					PE: \$10	\$0	\$ Difference
					CE Inc: \$135	\$164	\$204
					CN: \$1,973	\$2,159	
		Completion	Reason(s):	The project cost to complete was within +/- 10 percent of the estimate.	RW Inc: \$0 RW: \$0	\$0 \$0	CN Award
		2/21/2012	icason(s).	The project cost to complete was within 17- to percent of the estimate.	Utilities: \$0	\$0	Cost + Cont.
					NonContract: \$0	\$0	\$2,055
					Other:	\$0	
					Budget Transfer:	\$0	

Sep 27, 2012 **MoDOT** Page 126 of 132

County	Route	Job Number	SFY Award Date	Description of Improvement / Location	Estimate		Cost to Complete	Percent Difference
Stoddard	25	0L1111G	2/2011	Pavement improvements from 2.5 miles north of Rte. H to 1.8 miles north of Rte.		\$ 395	\$440	11.39%
				Z.	PE:	\$5	\$0	\$ Difference
					CE Inc:	\$25	\$45	\$45
					CN:	\$365	\$395	
		Completion			RW Inc:	\$0	\$0	
		2/21/2012	Reason(s):	The cost estimate deviated from the actual cost due to changing conditions after	RW:	\$0	\$0	CN Award
		2/21/2012		the estimate was established and higher than expected inspection costs.	Utilities:	\$0	\$0	Cost + Cont. \$402
					NonContract:	\$0	\$0	,
					Other:		\$0	
					Budget Transfer:		\$0	
Stoddard	25	0L1111H	2/2011	Pavement improvements from Rte. O to Rte. E.		\$ 997	\$ 936	-6.12%
					PE:	\$10	\$0	\$ Difference
					CE Inc:	\$63	\$70	-\$61
					CN:	\$924	\$865	
		Completion			RW Inc:	\$0	\$0	
		2/21/2012	Reason(s):	The project cost to complete was within +/- 10 percent of the estimate.	RW:	\$0	\$0	CN Award
		2/21/2012			Utilities:	\$0	\$0	Cost + Cont. \$844
					NonContract:	\$0	\$0	, -
					Other:		\$0	
					Budget Transfer:		\$0	
Stoddard	51	0S2275	5/2011	Widen and resurface at the entrance to Mingo National Wildlife Refuge.	5	1,043	<i>\$1,295</i>	24.16%
				\$900,000 from U.S. Fish and Wildlife Service.	PE:	\$40	\$104	\$ Difference
					CE Inc:	\$63	\$21	\$252
						\$925	\$1,170	
		Completion	Reason(s):	The cost estimate deviated from the actual cost due to changes made to project	RW Inc: RW:	\$0 \$15	\$0 \$0	CN Award
		3/21/2012	icason(s).	during construction and higher than expected design cost.	Utilities:	\$13	\$0 \$0	Cost + Cont.
					NonContract:	\$0	\$0 \$0	\$927
					Other:	7.0	\$0	
					Budget Transfer:		\$0	

(Dollars in Thousands)

County	Route	Job Number	SFY Award Date	Description of Improvement / Location	Estimate		Cost to Complete	Percent Difference
Stoddard	60	0P2235	5/2011	Pavement improvements on Rte. 60 south outer road 2 miles west of Rte. TT to		\$434	<i>\$376</i>	-13.36%
				Rte. TT.	PE:	\$20	\$15	\$ Difference
					CE Inc:	\$27	\$6	-\$58
					CN:	\$387	\$355	
		Completion			RW Inc:	\$0	\$0	
		3/21/2012	Reason(s):	The cost estimate deviated from the actual cost due to competition among	RW:	\$0	\$0	CN Award
		3/21/2012		contractors and lower than expected engineering costs.	Utilities:	\$0	\$0	Cost + Cont. \$351
					NonContract:	\$0	\$0	,
					Other:		\$0	
					Budget Transfer:		\$0	
Stoddard	91	0S2260	6/2011	Pavement improvements from Rte. 25 to Rte. 61.		<i>\$875</i>	\$804	-8.11%
					PE:	\$10	\$0	\$ Difference
				CE Inc:	\$56	\$34	-\$ 71	
					CN:	\$809	\$770	
		Completion			RW Inc:	\$0	\$0	
		1/5/2012	Reason(s):	The project cost to complete was within +/- 10 percent of the estimate.	RW:	\$0	\$0	CN Award
		1/3/2012			Utilities:	\$0	\$0	Cost + Cont. \$803
					NonContract:	\$0	\$0	,
					Other:		\$0	
					Budget Transfer:		\$0	
Texas	32	9P2158E	2/2011	Pavement improvements from Rte. 63 to Rte. 72.	3	1,363	<i>\$1,345</i>	-1.32%
					PE:	\$55	\$11	\$ Difference
					CE Inc:	\$84	<i>\$72</i>	
					CN: \$ RW Inc:	1,224 \$0	<i>\$1,263</i> <i>\$0</i>	
		Completion	Reason(s):	The project cost to complete was within +/- 10 percent of the estimate.	RW:	\$0 \$0	\$0 \$0	CN Award
		2/6/2012			Utilities:	\$0	\$0	Cost + Cont. \$1,198
					NonContract:	\$0	\$0	.p1,130
					Other:		\$0	
					Budget Transfer:		\$0	

Sep 27, 2012 MoDOT Page 128 of 132

Note: Estimates include actual right of way spent for jobs without programmed right of way.

(Dollars in Thousands)

County	Route	Job Number	SFY Award Date	Description of Improvement / Location	Estimate	Cost to Complete	Percent Difference
Texas	63	9P0382B	0/0	Acquisition of right of way for future construction of highway lanes north of	\$2,749	\$2,940	6.95%
				Cabool from 0.7 mile south of Rte. UU to Rte. 60. Relates to 9P0382C, 9P0382D, 9P0382E and 9P0382F.	PE: \$772	\$706	\$ Difference
				3, 3, 3, 3, 3, 3, 3, 3, 3, 3, 3, 3, 3, 3	CE Inc: \$0	\$0	\$191
					CN: \$0	\$0	
		Completion			RW Inc: \$0	\$171	
		6/7/2012	Reason(s):		RW: \$1,977	\$2,063	CN Award
		0/7/2012		The project cost to complete was within +/- 10 percent of the estimate.	Utilities: \$0	\$0	Cost + Cont. \$0
					NonContract: \$0	\$0	
					Other:	\$0	
					Budget Transfer:	\$0	
Texas	63	9P0577D	1/2011	Pavement improvements from from Rte. E north of Houston to Rte. B.	\$582	<i>\$637</i>	9.45%
					PE: \$25	\$3	\$ Difference
					CE Inc: \$36	\$41	\$55
					CN: \$521	\$593	
		Completion			RW Inc: \$0	\$0	
		6/6/2012	Reason(s):	The project cost to complete was within +/- 10 percent of the estimate.	RW: \$0	\$0	CN Award
		0/0/2012			Utilities: \$0	\$0	Cost + Cont. \$566
					NonContract: \$0	\$0	,
					Other:	\$0	
					Budget Transfer:	\$0	
Texas	63	9P2224	3/2011	Pavement improvements from 3.2 miles north of Rte. RA to Rte. U.	\$2,870	<i>\$3,511</i>	22.33%
					PE: \$60	\$4	\$ Difference
					CE Inc: \$180	\$126	\$641
					CN: \$2,630	\$3,381	
		Completion	Reason(s):	The cost estimate deviated from the actual cost due to additional requirements after estimates were established and changes made to project during	RW Inc: \$0 RW: \$0	\$0 \$0	CN Award
		6/6/2012		construction.	Utilities: \$0	\$0	Cost + Cont.
					NonContract: \$0	\$0	\$3,192
					Other:	\$0	
					Budget Transfer:	\$0	

(Dollars in Thousands)

County	Route	Job Number	SFY Award Date	Description of Improvement / Location	Estimate		Cost to Complete	Percent Difference
Various	IS 55	012212	1/2011	Striping along I-55 in the Southeast District.		\$ 393	\$4 16	5.85%
					PE:	\$11	\$4	\$ Difference
					CE Inc:	\$25	\$5	\$23
					CN:	<i>\$357</i>	\$407	
		Completion			RW Inc:	\$0	\$0	
		10/5/2011	Reason(s):	The project cost to complete was within +/- 10 percent of the estimate.	RW:	\$0	\$0	CN Award Cost + Cont.
		10/3/2011			Utilities:	\$0	\$0	\$435
					NonContract:	\$0	\$0	
					Other:		\$0	
					Budget Transfer:		\$0	
Various	Various	0P2240	0/0	On-call work zone enforcement at various locations in the Southeast District.		\$25	\$25	0.00%
					PE:	\$0	\$0	\$ Difference
					CE Inc:	\$0	\$0	\$0
					CN:	\$0	\$0	
		Completion			RW Inc:	\$0	\$0	
		6/7/2012	Reason(s):	The project cost to complete was within +/- 10 percent of the estimate.	RW:	\$0	\$0	CN Award
		0///2012			Utilities:	\$0	\$0	Cost + Cont. \$0
					NonContract:	\$25	\$0	
					Other:		\$25	
					Budget Transfer:		\$0	
Various	Various	8P2178	3/2011	Installation of guardrail and replacement of nonstandard guardrail in the rural		\$334	\$408	22.16%
				Southeast District.	PE:	\$7	\$17	\$ Difference
					CE Inc:	\$21	\$16	<u>\$74</u>
					CN: RW Inc:	\$306 \$0	<i>\$375</i> <i>\$0</i>	
		Completion	Reason(s):	The cost estimate deviated from the actual cost due to recent changes in market	RW:	\$0 \$0	\$0 \$0	CN Award
		2/6/2012		prices for project components and higher than expected design costs.	Utilities:	\$0	\$0	Cost + Cont.
					NonContract:	\$0	\$0	\$390
					Other:		\$0	
					Budget Transfer:		\$0	

Sep 27, 2012 MoDOT Page 130 of 132

Note: Estimates include actual right of way spent for jobs without programmed right of way.

(Dollars in Thousands)

				101110.21.755.2(5,0)	i		(2)	Juais III TTIOUSAL
County	Route	Job Number	SFY Award Date	Description of Improvement / Location	Estimate		Cost to Complete	Percent Difference
/arious	Various	8P2193	4/2010	SFY 2010 on-call asphalt pavement repair on major routes throughout non-		\$83	\$ 52	-37.35%
				metropolitan Southeast District.	PE:	\$1	\$0	\$ Difference
					CE Inc:	\$5	\$1	-\$31
					CN:	<i>\$77</i>	<i>\$52</i>	
		Completion			RW Inc:	\$0	\$0	
		2/21/2012	Reason(s):	The cost estimate deviated from the actual cost due to this being an on-call	RW:	\$0	\$0	CN Award Cost + Cont.
		,,_,		repair project. The need for repairs was not as high as estimated.	Utilities:	\$0	\$0	\$365
					NonContract:	\$0	\$0	
					Other:		\$0	
					Budget Transfer:		\$0	
Vayne	RD 30	0P0931D	9/2010	Construct wetlands mitigation area on USACE maintained property at Holliday		\$642	\$405	-36.92%
				Landing 4.2 miles east of Rte. 67. USACE participation in construction of mitigation area on USACE property.	PE:	\$70	<i>\$55</i>	\$ Difference
				CE Inc:	\$30	\$11	-\$237	
				eason(s): The cost estimate deviated from the actual cost due to changing conditions after the estimate was established and lower than expected non-contractual and	CN:	\$442	\$293	
		Completion			RW Inc:	\$0	\$0	
		2/21/2012	Reason(s):		RW:	\$0	\$0	CN Award Cost + Cont. \$276
				engineering costs.	Utilities:	\$0	\$0	
					NonContract:	\$100	<i>\$45</i>	
					Other:		\$1	
					Budget Transfer:		\$0	

(Dollars in Thousands)

	Estimate	Cost to Complete	Percent Difference
Total for Projects Completed in SFY 2012:	\$1,094,343	\$981,324	-10.33%
			\$ Difference
			-\$113,019

Total Number Completed Projects: 392

Estimate: The sum of preliminary engineering, construction estimate, construction engineering, construction contingencies, right of way incidentals, right of way acquired, utilities and noncontractual costs. This is from the EST_TOT field in the TMS_STIP_ALLJOBS_CURR database view.

Cost to Complete: The ACTUAL cost spent on a project consisting of the construction, construction engineering, preliminary engineering (internal and external), right of way incidentals, utilities and noncontractuals. This is from the TOTAL field in the TMS_PRJ_ACTL_COST_TOT database view.

CN Award Cost: This is the construction award cost (contractor's bid) that was approved by the Commission plus the programmed construction contingency.

PE: Preliminary Engineering (PRE_ENG)

CN Inc: Construction Estimated Incidentals: [TMS_STIP_ALLJOBS_CURR]![CN_ENG]; RW Inc: Right of Way Incidentals: [TMS_STIP_ALLJOBS_CURR]![RW_INC]

RW: Right of way acquisition (RW ACQ)

CN: Estimated Const ([TMS_STIP_ALLJOBS_CURR]![CN_EST])+nz([TMS_STIP_ALLJOBS_CURR]![CN_CONTIG])

Utilities: =IIf([SFY]>2002,[[TMS_STIP_ALLJOBS_CURR].[UTILITIES],0)

NonContractuals: =IIf([SFY]>2002,[[TMS_STIP_ALLJOBS_CURR].[Noncontrac],0)

Note: This total has been reconciled to the financial statements prepared in conformity with accounting principles generally accepted in the United States of America. These financial statements have been audited by BKD.

County	DOT#	URO Case No.	Award Year	Project Description	STIP Estimate	Cost to Complete	Percentage Difference
Knox	005 052J	08-0027	2008	New lights and gates installation	200,000		0%
Carroll	005 316C	07-0047	2009	New lights and gates installation Reason: Crossing improved at the same time as adjacent crossings lowering costs	200,000	128,533	-36%
Carroll	005 317J	07-0048	2009	New lights and gates installation Reason: Crossing improved at the same time as adjacent crossings lowering costs	200,000	133,714	-33%
Carroll	005 318R	07-0049	2009	New lights and gates installation Reason: Scope of work changed from closure to installation of new lights and gates	25,000	146,796	487%
Ray	005 357G	08-0064	2009	New lights and gates installation	200,000	194,596	-3%
Buchanan	063 121W	07-0171	2009	New lights and gates installation	175,000	187,365	7%
Buchanan	063 122D	07-0171	2009	Upgrade lights from incandescent to LEDs Reason: Actual construction costs were lower	80,000	30,010	-62%
Marion	072 684X	10-76	2011	Close crossing Reason: Larger incentive payment needed to accomplish crossing closure	7,500	15,000	100%
Newton	330 101W	09-16	2010	New lights and gates installation Reason: Crossing improved at the same time as adjacent crossings lowering costs	200,000	109,063	-45%
Newton	330 102D	09-17	2010	New lights and gates installation Reason: Crossing improved at the same time as adjacent crossings lowering costs	200,000	109,746	-45%
Newton	330 112J	09-18	2010	New lights and gates installation Reason: Crossing improved at the same time as adjacent crossings lowering costs	200,000	139,726	-30%
Newton	330 113R	09-19	2010	New lights and gates installation Reason: Crossing improved at the same time as adjacent crossings lowering costs	200,000	87,557	-56%
Jasper	435 212G	10-4	2011	Upgrade lights from incandescent to LEDs Reason: Actual construction costs were lower	263,839	190,247	-28%
Johnson	442 006L	07-0152	2008	New lights and gates installation Reason: Actual construction costs were lower	250,000	192,420	-23%
Moniteau	442 218P	07-0105	2005	New lights and gates installation	144,000	136,484	-5%
Moniteau	442 239H	11-01	2011	Permanently gate crossing Reason: Scope of work changed to include crossing closure incentive payment.	1,000	50,000	4900%
Moniteau	442 240C	11-02	2011	Realign roadway Reason: Actual construction costs were higher.	50,000	100,000	100%
Jackson	442 299S	10-11	2010	New lights and gates installation	250,000	76,398	-69%

MoDOT Page 1

				Reason: Crossing improved at the same time as adjacent crossings lowering costs			
Jackson	442 301R	09-46	2010	New lights and gates installation Reason: Crossing improved at the same time as adjacent crossings lowering costs	350,000	227,985	-35%
Saline	442 431M	10-8	2011	Close crossing	25,000	25,000	0%
Gasconade	442 786N	09-08	2009	Upgrade lights from incandescent to LEDs Reason: Actual construction costs were lower	25,000	5,924	-76%
Carroll	483 815J	07-0042	2010	New lights and gates installation Reason: Crossing improved at the same time as adjacent crossings lowering costs	187,500	124,850	-33%
Carroll	483 816R	07-0043	2010	New lights and gates installation Reason: Crossing improved at the same time as adjacent crossings lowering costs	187,500	118,787	-37%
Carroll	483 817X	07-0044	2010	New lights and gates installation Reason: Crossing improved at the same time as adjacent crossings lowering costs	187,500	121,358	-35%
Carroll	483 818E	07-0041	2010	New lights and gates installation	187,500	193,408	3%
Ray	605 504Y	10-29	2010	New lights and gates installation Reason: Actual construction costs were lower	250,000	213,019	-15%
Grundy	605 579X	10-25	2010	New lights and gates installation Reason: Actual construction costs were lower	250,000	182,016	-27%
Daviess	605 609M	09-27	2010	New lights and gates installation Reason: Crossing improved at the same time as adjacent crossings lowering costs	220,000	138,309	-37%
Caldwell	605 620M	09-28	2010	New lights and gates installation Reason: Crossing improved at the same time as adjacent crossings lowering costs	250,000	112,149	-55%
Perry	663 929U	10-28	2011	New crossbucks and permanent stop signs Reason: Actual construction costs were lower	1,500	974	-35%
Jefferson	663 860B	08-0071	2009	New lights and gates installation Reason: Actual construction costs were higher	200,000	226,002	13%
St. Louis	664 306N	08-0058	2009	Upgrade lights from incandescent to LEDs Reason: Actual construction costs were higher because light housings had to be replaced	25,000	52,874	111%
Crawford	664 414K	09-0025	2009	New lights and gates installation Reason: Actual construction costs were lower	200,000	134,729	-33%
Phelps	664 579H	08-0054	2008	Upgrade active warning devices	100,000	103,996	4%
Phelps	664 580C	08-0053	2008	Upgrade active warning devices Reason: Crossing improved at the same time as adjacent crossings lowering costs	100,000	83,988	-16%
Phelps	664 581J	08-0052	2008	Upgrade active warning devices	100,000	94,254	-6%
New Madrid	665 565D	09-56	2010	New lights and gates installation	82,000	158,281	93%

MoDOT Page 2

Newton	919 240A	06-0038	2006	crossing; close 3 crossings	500,000	496,219	-1%
					500,000	100.010	40
Macon	844 038D	10-47	2011	New crossbucks and yield signs Reason: Actual construction costs were lower Build new roadway & install lights & gates at new	1,500	677	-55%
Newton	668 370B	08-0069	2009	New lights and gates installation	150,000	141,067	-6%
Wright	667 692L	09-70	2010	Upgrade lights from incandescent to LEDs Reason: Actual construction costs were lower	30,000	25,427	-15%
Wright	667 672A	09-66	2009	New lights and gates installation Reason: Actual construction costs were lower	200,000	122,157	-39%
New Madrid	665 570A	09-51	2010	Close crossing	5,000	5,000	0%
New Madrid	665 569F	09-52	2010	New lights and gates installation Reason: Project changed to include installation of lights and gates at additional crossing	82,000	149,539	82%
New Madrid	665 568Y	09-53	2010	Close crossing	5,000	5,000	0%
New Madrid	665 567S	09-54	2010	New lights and gates installation	82,000	85,976	5%
New Madrid	665 566K	09-55	2010	Reason: Project changed to include installation of lights and gates at additional crossing New lights and gates installation Reason: Project changed to include installation of lights and gates at additional crossing	82,000	161,335	97%

AVIATION							
County	Airport	Project No.	Award Year	Project Description	STIP Estimate	Cost to Complete	Percentage Difference
Carroll	Carrollton	AIR 076-16A	2007	Feasibility study/update ALP/MP Reason: Scope came in higher than STIP estimate	45,000	66,330	47%
Jefferson	Festus	AIR 056-114A	2005	ALP update, feasibility study and airfield pavement Reason: Airfield pavement work not included in final scope	135,000	67,680	-50%
Camden	Grand Glaize	10-045A-1 AIR 106-45A	2010	Taxiway and runway pavement maintenance, windcone Reason: Received competitive bids	200,000	139,604	-30%
Dunklin	Hornersville	AIR 096-79D1	2009	Seal coat runway and expand apron	270,000	257,767	-5%
Clay	Mosby (Midwest National Air Center)	AIR 015-107B AIRE 015-107B AIRE 025-107B AIRE 035-107B	2001	Land, extend runway, parallel taxiway, install runway lighting, overlay and strengthen existing runway, taxiway and apron, design and construct hangar taxiways, wetland mitigation, remove obstructions	8,323,039	6,697,776	-20%

MoDOT Page 3

	Army)			Reason: Reduction in scope AVIATION TOTAL	10,323,039	8,601,783	-17%
Pulaski	Waynesville (US	09-057B-1	2009	T-Hangar taxilanes	855,000	182,107	-79%
	Skyhaven	08-109A-1		Reason: Reduced scope			
0011113011	Swisher	71111 000 10712	2000	Land doquisition	1,000,000	1,100,010	1270
Johnson	UCM Max B	AIR 086-19A2	2008	Land acquisition	1,350,000	1,190,519	-12%
		AIRE 075-107B					
		AIRE 065-107B					
		AIRE 055-107B					
		AIRE 045-107B					
		AIR 035-107B		Reason: Received competitive bids			

WATERWAY	WATERWAYS											
							Percentage					
County	Port	Project No.	Award Year	Project Description	STIP Estimate	Award Cost	Difference					
	St Joseph											
	Regional Port											
Buchanan	Authority	WCI09000141	2009	Land acquisition for truck staging and truck scale	528,442	528,442	0%					
				WATERWAYS TOTAL	\$528,442	\$528,442	0%					

TRANSIT -	TRANSIT - ARRA												
County	Transit Agency	Project / Purchase	Award Year	Project Description	STIP Estimate	Cost to Complete (*)	Percentage Difference						
	Mississippi County												
Mississippi		TM86001SMI1	2010	Construct transit facility for Mississippi County Transit	625,000	625,000	0%						
	Stoddard County			Construct transit administrative facility in Dexter for									
Stoddard	Transit, Inc.	TM86001SST1	2010	Stoddard County Transit, Inc. (*)	500,000	532,991	7%						
	Rural Transit			Purchase 315 rural transit vehicles to replace existing									
Statewide	Providers	56 purchase orders	2009	vehicles that have exceeded useful life.	13,000,000	12,645,391	-3%						
				TRANSIT TOTAL	\$14,125,000	\$13,803,382	-2%						

^(*) Stoddard County Transit Completion Cost covered by Federal Transit Administration approved grant budget revision using not utilitized grant administration funds in ARRA grant

AVIATION	TOTAL	\$10,323,039	\$8,601,783	-17%
RAIL	TOTAL	\$6,912,339	\$5,737,782	-17%
WATERWAYS	TOTAL	\$528,442	\$528,442	0%
TRANSIT - ARRA	TOTAL	\$14,125,000	\$13,803,382	-2%
Division Totals		\$31,888,820	\$28,671,389	-10%

MoDOT Page 4

7

Recommendations for Statutory or Regulatory Changes 21.795. 2(7) RSMo

The information in this section is in accordance with the following section of the reporting statute. "Specific recommendations for any statutory or regulatory changes necessary for the efficient and effective operation of the department;..." Section 21.795.2(7)

The MHTC and MoDOT have no recommendations for legislative changes for the 2013 session.

However, the commission and department stand ready to assist members of the Missouri General Assembly to promote transportation-related policies that benefit Missouri's traveling public.

Expenditures by Source of Funds by District RSMo 21.795.2(8)

The information in this section is in accordance with the following section of the reporting statute. "(8) An accounting of the total amount of state, federal and earmarked federal highway funds expended in each district of the department of transportation; and..."Section 21.795.2(8), RSMo Supp. 2009.

The Missouri Department of Transportation (MoDOT) is divided into seven districts that cover the state and work closely with local organizations to provide transportation improvements. The Central Office, located in Jefferson City, provides management of statewide issues as well as general guidance, support, and leadership. Districts handle the details of local expenditures and are held accountable for results. Cash expenditures of state and federal highway funds by the department totaled \$2.26 billion in fiscal year 2012. This does not include expenditures by other state agencies.

EXPENDITURES BY SOURCE OF FUNDS BY DISTRICT The FY12 expenditures by source of funds by District was prepared from the department's cash expenditures.

FISCAL YEAR 2012 EXPENDITURES BY SOURCE OF FUNDS BY DISTRICT TOTAL AMOUNT OF STATE, FEDERAL AND EARMARKED FEDERAL HIGHWAY FUNDS EXPENDED IN EACH DISTRICT

RSMo. 21.795.2(8)

	Total	Ctata Funda	Fodoval Freedo	*Earmarked
District	Total	State Funds	Federal Funds	Federal Funds
Northwest	\$ 159,177	\$ 89,260	\$ 69,917	\$ 10,044
Northeast	140,397	96,403	43,994	3,653
Kansas City	366,740	184,154	182,586	21,878
Central	193,085	97,016	96,069	7,797
St. Louis	464,722	173,933	290,789	83,874
Southwest	299,992	132,337	167,655	9,824
Southeast	217,931	128,311	89,620	6,149
Central Office**	416,930	403,361	13,569	8,586
Total	\$ 2,258,974	\$ 1,304,775	\$ 954,199	\$ 151,805

^{*}These funds are allocated for local transportation programs and are included in federal funds.

^{**}Funds expended by Central Office Divisions in support of, but not directly allocable to the Districts:

- System Delivery	47,727
- System Facilitation	64,245
- Organizational Support	11,648
- Escrow Refunds	954
- Retiree Medical State Share	13,318
- Bond and Accelerated Program Debt Service	279,038
Central Office Total	\$ <u>416,930</u>

Design-Build Projects Progress in FY 2012

Introduction

The information in this section is in accordance with the following section of the reporting statute.

Information in this section provides the progress on design-build projects currently in progress. As per Sec. 227.107, RSMo, MoDOT was given the authority for three pilot projects using the design-build project delivery technique: The New I-64, kcICON, and the Safe & Sound Bridge Improvement Program.

Susequently, the statute was amended to give MoDOT the opportunity to enter into design-build contracts on no more than two percent of the total number of all state highway system projects awarded to contracts for construction from projects listed in the commission's approved statewide transportation improvement project for that state fiscal year. Authority to enter into design-build projects granted by this section shall expire on July 1, 2018, unless extended by statute.

Design-build is a delivery method that includes hiring one contracting team to complete the design work and build the highway improvement under one contract. MoDOT provides the project goals, budget and schedule and the contractor team completes the work. This technique has been used by other department s of transportation around the country and has been known to significantly save time and provide cost savings.

The New I-64

This project – the largest, single highway construction project in MoDOT history – involved rebuilding 10 miles of Interstate 64 from west of Spoede Road in St. Louis County to Kingshighway Boulevard in St. Louis City, including about one-half mile of I-170 as it approaches the I-170/I-64 interchange. The \$535 million project was completed on Dec. 7, 2009 – three weeks early and \$11 million under budget.

kcICON

The kcICON design-build project improved 4.7 miles of Interstate 29/35 in Kansas City from just north of Route 210 (Armour Road) to the northeast corner of the downtown Kansas City, MO. Freeway loop. The project included the replacement of the Paseo Bridge with a landmark Missouri River crossing – the new Christopher S. Bond Bridge. The project was completed in December 2010, on budget and six months ahead of schedule.

Safe & Sound Bridge Improvement Program

More than 800 of Missouri's worst bridges were repaired or replaced under the Safe & Sound Bridge Improvement Program, which was completed in October 2012 – under its \$685 million budget and 14 months ahead of schedule.

I-64 Daniel Boone Bridge over the Missouri River

In July 2012, the Missouri Highways and Transportation Commission selected the Walsh-Alberici joint venture team as the design-build contractor for the new I-64 Daniel Boone Bridge. The \$125 million project will build a new bridge to replace the 80-year old westbound bridge, and will also include removal of the 1935 existing westbound bridge, and build a new Chesterfield Airport Road interchange including connecting the North Outer Road to the westbound I-64 on ramp. The project will build a continuous westbound fourth lane from the Chesterfield Airport Road entrance ramp westbound to the Route 94 exit ramp. It will also add a shared use path on the new eastbound bridge connecting the KATY trail to the Monarch Levee Trail. Construction is scheduled to begin in early 2013.

Route 364 Upgrade – Phase 3

MoDOT is seeking a design-build contractor to complete the final phase of Route 364 (Page Avenue), extending it from an improved connection from Page Phase 2 at Route 94 and Mid Rivers Mall Drive to I-64/US Route 40/61 at Route N. It is expected that the design-build team for the \$100 million project will be selected in early 2013 and construction should start in spring 2013. The cost of the project is being shared by MoDOT, St. Charles County and local municipalities.