

105 West Capitol Avenue P.O. Box 270 Jefferson City, Missouri 65102

1.888.ASK MODOT (275.6636)

Missouri Department of Transportation

Patrick K. McKenna, Director

January 31, 2019

Ms. Erin Meyer-Heidolph Missouri Department of Natural Resources Water Protection Program P.O. Box 176 Jefferson City, Missouri 65102

Subject: Design - Environmental Section State Operating Permit MO-0137910 TS4 Annual Report

Dear Ms. Meyer-Heidolph,

In accordance with 40 CFR 122.34(d)(3), MoDOT is submitting its annual report for permit MO-0137910 along with MS4 Stormwater Management Plan (SWMP) Report for 780-1846. MoDOT's last SWMP update was submitted to DNR on October 16, 2017. A "No Additional Controls Demonstration for Total Maximum Daily Load Attainment" was approved by DNR on March 9, 2017 for the TMDLs MoDOT has been assigned Waste Load Allocations (WLA). The plan is still appropriate and this annual report continues to support that demonstration.

If you have any questions regarding the report, please do not hesitate to contact me at (573) 526-2909 or Brian Williams at (573) 751-2790.

Sincerely,

Richard Moore

Environmental and Historic Preservation Manager

Mone

Enclosure

RM/bw



\bigcirc	≋≋
7	

MISSOURI DEPARTMENT OF NATURAL RESOURCES WATER PROTECTION PROGRAM

MUNICIPAL SEPARATE STORM SEWER SYSTEM (MS4) STORMWATER MANAGEMENT PLAN REPORT

FOR OFFICE USE	ONL.	Y
PROJECT ID NUMBER		
DATE RECEIVED		

5 TORIVIVATER WANAGEINE	INI FLAN REPORT		
Part A - MS4 PERMIT HOLDER INFORMATION			
1. MS4 NAME	2. NPDES PERMIT NUMBER	3. MS4 UNK	QUE ID NO.
Missouri Department of Transportation	Mo-0137910		
4. ADDRESS	5. CITY	6. STATE	7. ZIP CODE
P.O. Box 270	Jefferson City	Мо	65102
8. TELEPHONE NUMBER WITH AREA CODE	9. EMAIL		
573-751-2790	Brian.Williams@modot.mo.g	ov	
10. NAME OF MS4 CONTACT PERSON Brian Williams			
11. Have any areas of the MS4 been added or renmost recent permit application (renewal, new, mod Yes No If yes, please include a map along with a brief description.	ification), or most recent MS4 stormwate	nnexation or other I r management plar	egal means since the report?
Part B – REPORTING PERIOD			
1. Is your MS4 subject to a TMDL? ☑ Yes ☐ No			
If yes, you are required to submit the MS4 report at beginning date will be June 13, 2016, and the endit period of Jan. 1 to Dec. 31 each year.	nnually. Reports are due Feb. 28 each yng date will be Dec. 31, 2016. All other a	ear. For the first re annual reports shall	porting period, the cover the reporting
Is your MS4 new permitted (i.e., is this your first Yes ✓ No	MS4 permit)?		
If yes, you are required to submit the MS4 stormwa first reporting period, the beginning date will be the annual reports shall cover the reporting period of J	date of issuance of the permit and the e	Reports are due Fet nding date will be E	o. 28 each year. For the Dec. 31, 2016. All other
3. Is your MS4 a previously permitted MS4 and no ☐ Yes ☑ No	t subject to a TMDL?		
If yes, you are required to submit the MS4 stormwadue Feb. 28 every odd year. The first report will be Dec. 31, 2016. All other reports shall cover the rep	due February 2017, and will cover the r	eporting period fror	n June 13, 2016, to
4. If you are part of a co-permitted MS4 permit, su co-permitted MS4s have annual reporting based or annually by Feb. 28 of each year.			
IF you are part of a co-permitted MS4 permit and d co-permittee will submit their MS4 stormwater man			report, then each MS4
5. Reporting Period:			
BEGINNING: January 1, 2018	ENDING: Decembe	r 31, 2019	

MO 780-1846 (10-16)

Part C - STORMWATER MANAGEMENT PLAN REPORT PROGRESS AND COMPLIANCE

As an attachment, please provide information for each of the items below. Provide informative data, success stories, and experiences that support the successful implementation of your stormwater management plan report.

- Describe the status of compliance with permit conditions for the permitted MS4.
- 2. Provide information regarding the progress toward achieving the statutory goal of reducing the discharge of pollutants to the maximum extent practicable to the MS4.
- If another governmental entity implements any best management practice or minimum control measure, please provide the following:
 - a. Name of the government entity;
 - b. Name of the primary contact for the government entity;
 - c. Contact information (i.e., address, city, ZIP code, state, and phone number); and
 - d. Specific best management practices or minimum control measures being implemented by the government entity.

It is the responsibility of the permittee to provide all information under this report regardless if best management practices or minimum control measures are being implemented by another governmental entity. If a complete minimum control measure is being implemented by an alternative governmental entity, then only indicate the best management practice under the minimum control measure.

- 4. Provide a summary of any stormwater activities and known construction activities that will be covered under the authority of the MS4 permit that are scheduled to begin during the next reporting period.
- Provide a description of any changes to the stormwater management plan report, best management practices, measurable goals, and the iterative process that have occurred during the covered reporting period.
- Provide a list of best management practices that were evaluated during the covered reporting period, and provide information on how the best management practice was determined effective.
 - a. If any of the best management practices were determined to be ineffective, provide a summary on how the ineffective best management practice was resolved.
- If any water samples were collected and analyzed during the covered reporting period by the permitted MS4 or on behalf of the permitted MS4, please complete Part D – Water Sample(s) Analysis.

	FREQUENCY	RESULT	DRY WEATHER SAMPLE?	WET WEATHER SAMPLE?
			Yes No	Yes No
			Yes No	Yes No
			☐ Yes ☐ No	☐ Yes ☐ No
			☐ Yes ☐ No	☐ Yes ☐ No
,			☐ Yes ☐ No	☐ Yes ☐ No
			☐ Yes ☐ No	Yes No
			☐ Yes ☐ No	Yes No
			☐ Yes ☐ No	Yes No
f yes, please indicate the parameter N/A	r/pollutant.			
2. Does the data support water qua ☐ Yes ☑ No f yes, please describe.	lity attainment or support tre	end data toward wat	ter quality attainment?	
N/A				

Part E - TOTAL MAXIMUM DAILY LOAD (TMDL) ASSUMPTIONS AND REQ	UIREMENTS ATTAINMENT PLAN
1. Is your MS4 subject to an established or approved TMDL? If no, please indiof the TMDL Assumptions and Requirements Attainment Plan portion of this rep	cate "No" below and do not complete any other portion port.
☑ Yes □ No	
2. Has your TMDL Assumptions and Requirements Attainment Plan been comp as an attachment on the progress toward submitting and implementing the TMD	
☑ Yes ☐ No	
3. Has your TMDL Assumptions and Requirements Attainment Plan received a summary of the status of the plan and include implementation status of identified along with any changes to best management practices or measurable goals (if a	d best management practices and measurable goals
✓ Yes □ No	
4. Does the TMDL Assumptions and Requirements Attainment Plan incorporate summary of the status of the Integrated Plan.	Integrated Planning? If yes, please provide a
☐ Yes 🔽 No	
PART F – SUBMIT REPORT TO:	
Missouri Department of Natural Resources	
Water Protection Program MS4 Program Coordinator	
P.O. Box 176	
Jefferson City, MO 65102-0176	
PART G - CERTIFICATION	
I certify under penalty of law that this document and all attachments were prepar with a system designed to assure that qualified personnel properly gather and even of the person or persons who manage the system, or those persons directly resp submitted is, to the best of my knowledge and belief, true, accurate, and comple submitting false information, including the possibility of fine and imprisonment for	valuate the information submitted. Based on my inquiry consible for gathering the information, the information te. I am aware that there are significant penalties for
SIGNATURE OR PERMITTEE (LEGALLY RESPONSIBLE PERSON)	DATE SIGNED
Krehand Moord	1-31-19
NAME (PRINTED OR TYPED)	TITLE
Richard Moore	Environmental & Historic Preservation Manager
MO 780-1846 (10-16)	*

2018 Annual Report

Missouri Department of Transportation



INTRODUCTION

This annual report outlines the implementation status of each control measure, measurable goals, and a summary of activities that were achieved in the 2018 reporting cycle for each of the measures.

Public Education and Outreach
Public Involvement and Participation
Illicit Discharge Detection and Elimination
Construction Site Runoff Control
Post-Construction Site Runoff Control
Pollution Prevention/Good House Keeping

Measure 1: Public Education and Outreach

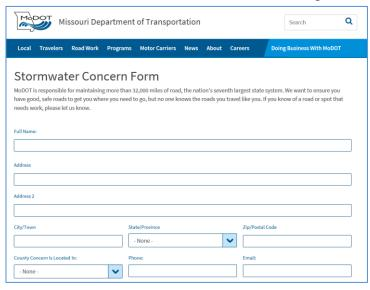
Action: MoDOT will educate the general public and MoDOT community on storm water issues primarily related to sediment and litter as it relates to the state's highway system through public meetings, public events, website, email and use of media and materials. MoDOT will continue the same level of effort to reach as many persons as in the previous year through all of the above mechanisms, and will use outreach tools to explain storm water quality issues.

Measurable Goal - MoDOT will track how many <u>external</u> visitors have used our storm water webpage (<u>www.modot.org/stormwater</u>) and content on the webpage each year and continually update the page with the best available information on MoDOT's role as a TS4.

- ⇒ The Stormwater webpage had 294 unique visitors during this permit year (2018). http://www.modot.org/stormwater/.
- \Rightarrow From this webpage:
 - The stormwater concern form was viewed 223 unique times.
 - o The stormwater brochure was viewed 19 unique times.
 - The stormwater snow removal fact sheet was viewed 0 unique times.
 - The Permit was viewed 22 unique times.
 - The SWMP was viewed 24 unique times.

Measurable Goal – MoDOT will track use of its stormwater email (stormwater@modot.mo.gov).

⇒ The stormwater email address received **0** emails during the reporting timeframe. stormwater@modot.mo.gov.



Measurable Goal -

MoDOT will track how many visitors have used/submitted the Report a Stormwater Concern form and how many of those were related to permit measures.

⇒ There were 112 forms submitted in the reporting cycle. Of those, 16 were applicable to IDDE measure. **Measurable Goal** - MoDOT will track how many stormwater brochures are disseminated each year in each district.

⇒ The brochure is on the stormwater webpage and also available at public meetings. Approximately 250 hard copies were distributed in 2018 in NW, NE, KC, Central, SW, and SE Districts.

Measurable Goal – MoDOT will track and report on education components related to litter prevention through its participation in No More Trash events

statewide and other media outlets.

- ⇒ The April 2018 No More Trash! Bash campaign had 180 educations events around the state with 65,185 bags of trash picked up.
- ⇒ Missouri Natural Resources Conference 2018 booth.
- ⇒ Signage is used to communicate with the general public. There are 654 No More Trash signs in place across the state. These are primarily used in roadside parks, rest areas, welcome centers, truck parking areas, commuter lots and areas of targeted issues. There are 80 Littering signs across the state. There are 24 No Dumping signs across the state. There are used for targeted location issues. The signage numbers remain stable from year to year since signs can last 10-15 years.
- ⇒ Missouri State Fair 2018 and Earth Day. The stormwater bean bag toss was run all **7** days of the fair.



Measurable Goal - MoDOT will continue to participate in events such as Earth Day and the State Fair. MoDOT will track participation in these events.

⇒ Earth Day at the State Capitol and the Missouri State Fair were attended in 2018 employing the bean bag toss and litter pledge.

Measure 2: Public Involvement and Participation

Action: Through the above mechanisms, MoDOT will collect and respond to public comments and concerns on water quality issues related to storm water management as it relates to expansion or operation and maintenance of the state's highway system.

Measurable Goal: MoDOT will report how many individuals are involved in programs MoDOT offers related to the TS4 permit including events like No More Trash Bash, Trees for Tomorrow, adopt a highway and sponsor a highway programs.

- ⇒ Adopt-A-Highway program. Volunteers pick up litter a minimum of four times a year. There are 5,286 volunteer groups who cover 6,451 miles of roadway.
- ⇒ Sponsor-A-Highway program. 13 miles of roadway are sponsored in the Kansas City District and 47 miles are sponsored in the St. Louis District.
- ⇒ "Trees for Tomorrow" program. 2014-2019. MoDOT committed to purchasing up to 250,000 seedlings each year, over a five-year period and MDC distributes the trees to youth groups throughout the state. The total breakdown of seedlings purchased in 2018 were as follows:

0	MoDOT orders	94,000
0	Mo Department of Conservation	135,900
0	FFA orders	12,725
0	Stream Team Orders	9,950
0	Promo Demo Orders	<u>29,210</u>
		201 70F T

281,785 Total seedlings

⇒ No More Trash Bash. There were 114 educational events and 43,000 bags of trash collected.

Action: MoDOT will continue a program to facilitate the public reporting of illicit discharges, including dumping, by providing a venue for the public to submit concerns to MoDOT.

Measurable Goals: MoDOT will report yearly how many visitors have submitted the Report a Stormwater Concern form and how many of those were related to permit components on MoDOT right-of-way or facilities.

⇒ Report a Stormwater Concern (See Measure 1 for numbers).


Measurable Goal: Additionally, MoDOT will report how many reports came from internal personnel or other methods.

⇒ Internal reports (See Measure 3 for numbers).

Action: MoDOT will continue to promote public awareness campaigns through the website and other media outlets.

Measurable Goal: MoDOT will report annually how many of these types of events were carried out.

- ⇒ Facebook posts on 2/7, 4/19 (CD Post), 4/30 (CD Post); 4/21, 5/1 (SW Post); 5/2 (SW Post), 5/15, 6/12, 6/18, 6/28,
- ⇒ Express Lane publication on 4/12, 6/21.
- ⇒ News Releases on 4/05, 4/10, 4/17, 5/04, 6/12, 12/10.
- ⇒ MoDOT Connections on 2/8, 4/5, 5/3, 5/31, 6/14, and 6/28.
- ⇒ E-Updates 4/17
- ⇒ MoDOT Guidance Center 7/25, 9/20.
- ⇒ Beanbag Toss on Earth Day and the State Fair.



Measurable Goal: MoDOT will report how many times it used media to promote awareness of stormwater issues.

⇒ MoDOT used media in at least 27 separate times to promote awareness of stormwater issues.

Action: MoDOT will continue to participate in watershed activities and coordination with other MS4 communities when appropriate including the Hinkson Creek Collaborative Adaptive Management (CAM) -Action Team.

Measurable Goal - MoDOT will report annually how many times MoDOT collaborated with other MS4s.

- ⇒ KCMO Coordinated to install storm water monitoring box on MoDOT R/W 1/12/2018.
- ⇒ Hinkson Creek Collaborative Adaptive Management MoDOT is an on-going participant on the Action Committee. The action committee meets monthly.
- ⇒ General Conferences for Outreach:
 - IECA Great Rivers Chapter 2018 fall conference.
 - Missouri Water Seminar 2018.
- ⇒ MSD Steering Committee Meeting, 8/15/2018, 9/06/2018, 12/18/2018.

Measure 3: Illicit Discharge Detection and Elimination (IDDE)

Action: MoDOT will continue a program to facilitate the public reporting of illicit discharges, including dumping, by providing a venue for the public to submit concerns to MoDOT and then forwarding confirmed instances to the proper authorities. Hazardous material spills will be reported within 24 hours upon discovery and will be made to the Missouri Department of Natural Resources (MDNR) Environmental Emergency Response (EER) – 573-634-2436 – in accordance with MoDOT procedures and Missouri RSMo 260.500 through 260.555.

Measurable Goal: MoDOT will report how many illicit discharge reports are received and investigated using information obtained through the website reporting form and by MoDOT staff.

⇒ MoDOT investigated a total of 71 instances of reports of illicit discharges, stormwater concerns, drainage issues, and/or illegal dumping; a majority of which were received through the website links (see Measure 1) and another 22 were through contacts with our Hazardous Waste specialists, other internal employees or other reports (MDNR/MSD/etc.).

Measurable Goal: MoDOT will report how many spills on right of way were reported to MDNR's EER System, including vehicular accidents. Cleanup is generally directed by MDNR, MoDOT, or Highway Patrol.

⇒ Approximately 253 spills were reported on MoDOT ROW, as reported to MDNR's EER system, including vehicular accidents. Vehicular accidents were included because it is impossible to determine from the EER reports whether the spill reached a waterway. Cleanup is generally directed by MDNR, MoDOT, private entity or Highway Patrol.

Action: MoDOT will educate and cross-train maintenance staff to assist with identification of illicit discharges on MoDOT right of way.

Measurable Goal: MoDOT will report the number of staff educated on the identification of illicit discharges that discharge into the MoDOT drainage system at least once annually through regular training or the refresher training.

- ⇒ A total of 194 employees were trained in the SPCC/IDDE training.
- \Rightarrow A total of 652 employees were trained in the SPCC/IDDE refresher training.

Action: MoDOT will continually inspect, through daily work and routine maintenance, the outfalls on MoDOT's system.

Measurable Goal: MoDOT will report how many bridges/outfalls have been inspected annually.

⇒ MoDOT inspected a total of 615 outfalls in 2018. There were 9 outfalls that failed inspection due to smell, color and flow.

Measure 4: Construction Site Runoff Control

Action: Continue training of MoDOT personnel through an annual Consent Decree training and Erosion and Sediment Control Training. MoDOT continues to conduct annual training of its design, construction and maintenance employees and contractors and consultants to ensure implementation of the SWPPP and compliance with the Land Disturbance permit.

- ⇒ MoDOT has training material (2014 Land Disturbance Refresher Course as well as the 2012 Land Disturbance Full Course) posted in three locations for ease of use to employees and contractor/consultants. The 2014 Land Disturbance Full Course is available in these same locations as well.
 - EPG: 806.8 Storm Water Pollution Prevention Plan (SWPPP) - In the box on the right, under "Additional Information".
 - Construction and Materials (CM) Intranet, under "Erosion Control".
 - MoDOT Internet: http://www.modot.org/Land Disturbance for MoDOT land disturbance items as a resource for MoDPcontractors and consultants.
 - MoDOT U: Consent Decree Recertification Training (2018)

Measurable Goal: MoDOT will report how many MoDOT employees and how many non-MoDOT employees have taken the training classes.

- ⇒ MoDOT conducted 12 training sessions in which a total of 84 MoDOT employees were trained in construction erosion and sediment control techniques and practices and the stormwater consent decree.
- ⇒ Additionally, 59 individuals from contracting or consulting firms, FHWA and some city and county officials attended MoDOT's training.
- ⇒ An online training was developed and launched through MoDOT U, MoDOTs on-line training database, to suffice the consent decree recertification element for 2018. This training also reinforced the elements of construction erosion and sediment control techniques and practices, elements of the consent decree, MoDOT's general operating NPDES permit, and MoDOT's Storm Water Pollution Prevention Plan. 59 MoDOT employees took the on-line training and 32 contractors, consultants, or city/county officials took the one line training.

Action: Perform statewide audits of construction sites to ensure that specifications and SWPPP are being followed. In addition to site inspections

conducted weekly and following significant rainfall events, MoDOT continues to conduct quality control audits of each project covered by the Land Disturbance permit. These audits are generally conducted at a minimum once a year per construction site to ensure consistent inspections and implementation of the SWPPP.

Measurable Goal: Evaluate erosion control elements of 90% of all land disturbance sites that involve 1 acre or more of land disturbance and report how many were done annually.

⇒ MoDOT conducted 61 audits on 68 construction sites that were subject to Land Disturbance permit requirements (statewide).

Action: Continue Contractor Performance Rating System for project to measure or recognize contractors' outstanding performance as well as those being disciplined for less than satisfactory performance. Disciplinary action results from unacceptable rating in the categories of quality, prosecution & progress, contract compliance, and overall. The contractor performance questionnaire (see attached) includes a section of six questions related to Section 800, Roadside Development to rate the contractor on items such as seeding, erosion inspection reports, correction of deficiencies within the 7-day requirement, etc. For more information refer to EPG 102.2

Measurable Goal: Utilize the existing performance rating system to notify contractors when erosion control elements of the project are less than desirable as determined by elements of the SWPPP yearly per project. A numeric goal is not desirable for this action due to the sensitive nature of the process of evaluating contractors. From EPG 102.2.1-The reporting period for the annual performance project evaluation is the calendar year, January 1 through December 31 with the report for each active project due on February 1 of the following year. Final reports on projects completed during the calendar year are due 30 days after project acceptance. From EPG 102.2.7-The resident engineer must discuss performance with the contractor. If performance deficiencies exist, the contractor needs the time during the remainder of the season to provide the opportunity to improve their ratings for the year. The department does not want a contractor disciplined at the end of a construction season without assurances efforts were made to timely communicate any poor performance. It is not MoDOT's intent or desire to disqualify contractors but we must insist on quality construction and timely completion of projects.

Action: MoDOT will continue to advance personnel knowledge of state of the art practices and policies by attending events and conferences.

Measurable Goal: At least one annually.

⇒ Seven MoDOT personnel attended the Clean and Green Sustainability Conference & Expo in St. Louis in March 2018.

- ⇒ Two MoDOT personnel attended the IECA Great River Chapter Conference in Kansas City in October 2018.
- ⇒ Two MoDOT personnel attended a Peer Exchange between Nebraska, Kansas, Iowa, and Missouri in October 2018 to discuss MS4 and Land disturbance best management practices.

Measure 5: Post-Construction Site Runoff Control

Action: Create a Stormwater Team to assist in development of policy regarding post-construction bmps and other MCMs. MoDOT's stormwater team is made up of construction, maintenance, design, and environmental personnel to assist in development of policies.

Measurable Goal: Report policy changes or additions in the reporting cycle.

- \Rightarrow EPG 127.29.7 was updated to address watersheads where MoDOT is assigned a wastload allocation for TMDL 4/9/2018
- ⇒ Updated Stormwater Compliance requirements published for construction projects following termination of the Consent Decree – 9/20/2018.

Action: Train MoDOT personnel to consider post-construction BMPs where required by policy definitions of new development and redevelopment in the STIP process. Proceed through the process of tracking and officially inspecting permanent BMPs on an every other year basis. They are inspected regularly during routine maintenance activities.

Measurable Goal: Report how many projects were evaluated in the reporting cycle. MoDOT evaluates and documents these considerations through the Request for Environmental Services (RES) process. RES's are submitted multiple times in the project development process and may have the same response.

- ⇒ In 2018, staff reviewed 1,121individual RES's.
 - 357 of those were in regulated TS4 areas.
 - 1 of those were potentially new development
 - 74 of those were potentially redevelopment
 - 178 of those were maintenance
 - 101 of those did not meet the one acre threshold for BMP consideration.
 - 3 of those were Americans with Disability Act (ADA) projects.

Measurable Goal: The number of post-construction bmps constructed during the reporting cycle.

⇒ In 2018 MoDOT constructed 19 BMPs within the TS4 area.

- Detention basin and three unique areas of grassy swales under job no. 8P3093 (Christian County Route 14).
- Detention basin and grassy swale under job no. 8P3101 (Christian County Bus. 65).
- Nine unique areas of grassy swales under job No. 4S3151 (Jackson County).
- o Grassy swale under job no. 4P2292 (Jackson Co. S.O.R. 50).
- o Grassy swale under job no. 6P3071 (St. Charles Route 61N.).
- Three unique under ground detention boxes under job no. 6l2418 (St Charles Route 70).

Measurable Goal: How many BMPs are inspected during the reporting cycle and if any fail inspection.

⇒ All were inspected in 2016 and the typical routine is once per permit cycle or at the most, every other year.

Measureable Goal: Train design staff at least every other year and report how many where trained in the reporting cycle.

 \Rightarrow 81 individuals were trained in 2018.

Action: MoDOT's system crosses other regulated MS4s. Coordination and partnering with other MS4 communities provides opportunities to work together to facilitate compliance with like goals.

Measureable Goal: MoDOT will report what types and how many coordination events are occurring.

- ⇒ MoDOT has been in contact with the following MS4s during this reporting cycle:
 - City of Columbia Hinkson CAM meetings.
 - City of Springfield IDDE related issues.
 - Metropolitan St. Louis Sewer District Steering Committee Meetings.

Measure 6: Pollution Prevention/Good House Keeping

Action: Continue to educate maintenance staff and MoDOT general staff on SPCC and NEPA. Evaluate the effectiveness of housekeeping activities and identify those processes and/or procedures that are impacting waters of the state using semi-annual inspections of all MoDOT facilities to assess compliance.

Measurable Goal: SPCC, IDDE, MCM6, and various other trainings at least every other year.

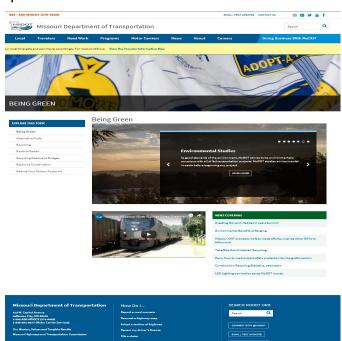
⇒ Winter Operations Training – approximately 3,500 employees state wide participated in the training November 7, 2018. This effort focuses on winter operation rolls from the emergency operations centers to

snow plow operators. Proper equipment function and plowing techniques are outlined. Guidance on beat juice, salt, sand, and brine applications are reviewed.

- ⇒ SPCC/IDDE Training
 - A total of 183 maintenance and 11 non-maintenance employees were trained in SPCC Spill Drill.
 - A total of 588 maintenance and 64 non-maintenance employees were trained in Spill Drill refresher training.
- ⇒ Good Housekeeping Training
 - A total of 18 maintenance and 5 non-maintenance employees were trained in the Good Housekeeping training.
- ⇒ FRCP inspections
 - All facilities (Table 1) that have FRCPs were inspected in 2018.

Action: Continue dialogue with the Environmental Steering Committee (ESC) to evaluate the effectiveness of housekeeping processes and procedures. Formed in 2007, the ESC was established to provide a venue to discuss storm water

issues and other environmental topics as they come up for the department. The ESC meets three times a year. The ESC has additionally provided guidance on issues concerning compliance with the consent decree with EPA and DOJ action regarding NOVs, and wastewater facility permits and compliance. Ongoing inspections of maintenance facilities found that not only storm water control has improved but all aspects of environmental compliance over the last several inspection cycles. Under direction of the ESC. MoDOT will continue to evaluate existing maintenance operation policies that have



potential to impact water quality. Many of the implemented and proposed changes in MoDOT's winter operations have had, or may have, a positive impact on water quality:

Measurable Goal: Document how many times and what topics regarding the TS4 are discussed at the quarterly ESC meetings.

⇒ There were three meetings in 2018 of the ESC. Various topics were discussed concerning this MCM including updating our Being Green website (http://modot.mo.org/being-green), discussing erosion and sediment control items under our Consent Decree, and briefing from TRB

Committee on Environmental and Sustainability where Stormwater audits from EPA were discussed.

Action: MoDOT uses chemicals and abrasives during winter operations to facilitate the safe travel of motorists using state roads. MoDOT's control of winter operations is governed by <u>EPG 133</u>.

Measurable Goal: Report materials used for statewide winter operations for calendar year 2018:

- ⇒ Beet Juice usage: 817,320 gallons.
- ⇒ Salt Usage:
 - Calcium chloride, dry flake and pellet 1,009,373 lbs. and 229,624 lbs., respectively
 - o Liquid calcium chloride 127,354 gallons
 - Salt brine 4,301,950 gallons
 - Salt, sodium chloride 182,069 tons
 - o Ice Ban (magnesium chloride) − 102,630 gallons
- ⇒ Other types of materials include aggregate chips, aggregate sand, etc.
 - Aggregate sand 49,659 tons
 - Aggregate clean cinders 6,794 tons
 - Aggregate limestone chips 18,187 tons
 - Aggregate snow & ice abrasives 38,710 tons

Action: Develop and test new housekeeping processes and procedures to add to current available resources and techniques including ways to minimize or prevent the spread of exotic/invasive plants, or pollutants.

Measurable Goal: Report any new processes' or procedures that are adopted.

⇒ MoDOT is pursuing more opportunities to partner with other state agencies and private non-profit agencies to apply herbicides. This allows more acres to be covered to target invasive species. By treating more affected connected acres, better control will be gained resulting in improved vegetation over the long term. The invasive numbers will be decreased over entire area instead of just up to the property line.

Action: Bridge cleaning and flushing are used to remove de-icing chemicals from the bridge deck, drains, expansion device drains, piers, abutments, and lower truss chords; thereby prolonging the life of the structure. Bridge cleaning activities use dry methods and equipment (scraping, sweeping, and vacuuming), to prevent debris, sediment, and other substances from entering waters of the State. Bridge flushing and cleaning shall adhere to the process and procedures

outlined in the $\underline{\mathsf{EPG}\ 771.2}$ and the beneficial use requirements outlined in $\underline{\mathsf{EPG}}\ 127.25.1.4$.

Measurable Goal: MoDOT will ensure the appropriate BMPs are being implemented prior to and during such activities and report approximately how many bridges are flushed/cleaned in a reporting cycle.

 \Rightarrow 6,921 bridges flushed/cleaned in 2018.

FID	NAME	DISTRICT	COUNTY_NAM	TYPE	TEXT_DIREC	Adjacent MS4 Operator	Name of Receiving Water Body
	OT 100FD1100MMHTES: 07	.	DUGUANAN	Commuter	10 00 AND 110 400 (0)	Ot January	Trib. One de One de
	ST. JOSEPH COMMUTER LOT		BUCHANAN	Lot	IS 29 AND US 169 (S)	St. Joseph	Trib. Candy Creek
2	ST JOSEPH	1	BUCHANAN	Shed	1/4 mile East of I-29 at the South US 169 exit	St. Joseph	Trib. Candy Creek
2	ST. JOSEPH DISTRICT OFFICE		BUCHANAN	Complex	3602 N. Belt hwy	Ct Joseph	Trib. Missouri River
	HANNIBAL COMPLEX		MARION		US 61 S, 1 Mile south of Rt MM 1.2 miles	St. Joseph Hannibal	Trib. Bear Creek
	LEES SUMMIT DISTRICT		WARION	Complex	Exit 10A from IS-470 S turn right, turn right on first road	Панныа	IIID. Deal Creek
	COMPLEX	3	JACKSON	Complex	right 1 mile up Independence Ave, Shed on right	Lee's Summit	Trib. Unity Lake #2
							Kansas City sewer system
6	18TH AND INDIANA	3	JACKSON	Shed	18TH AND INDIANA (Motorist Assist)	Kansas City UA	to treatment facility
					West Outer road South of US 71 and south of MO 58		
	BELTON		CASS	Shed	interchange	Kansas City UA	East Creek
	INDEPENDENCE		JACKSON	Shed	West Outer Rd of MO 291 1/2 mile N of US 24	Kansas City UA	Trib. Mill Creek
9	LEES SUMMIT STROTHER RD	3	JACKSON	Shed	West of 291 and south of Strother Rd	Lee's Summit	Trib. Lakewood Lakes
10	MARSHALL	3	SALINE	Shed	.25 miles West of Hwy 65 on Hwy 20	Marshall	Trib. North Fork Finney Creek
					, ,		Kansas City sewer system
11	MULBERRY	3	JACKSON	Shed	650 Mulberry St, Kansas City	Kansas City UA	to treatment facility
					take Riverside exit to 69 go left to Rt AA then left, building		
	NORTHMOOR		PLATTE	Shed	on westside of road	Kansas City UA	Line Creek
	SEDALIA		PETTIS	Shed	2200 South Limit, off 65 South by Mo State Fairgrounds	Sedalia	Trib. Flat Creek
14	SKILES	3	CLAY	Shed		Kansas City UA	Trib. Missouri River
					SE outer rd of I-70 and Blue Ridge Cutoff Behind Holiday		
	STADIUM	3	JACKSON	Shed	Inn	Kansas City UA	Little Blue River
	JEFFERSON CITY DISTRICT						
16	COMPLEX	4	COLE	Complex	DISTRICT 5 COMPLEX	Jefferson City	Wears Creek
					Paris Rd - Rt B North of US 63 1/4 miles north, on the		
17	COLUMBIA	4	BOONE	Shed	northside of the road	Columbia	Trib. Hinkson Creek
					.2 off US 54, Rt F exit Over overhead to 1st st on left, 1st		
	FULTON OUT		CALLAWAY	Shed	on drive rt	Fulton	Trib. Stinson Creek
19	JEFFERSON CITY	4	COLE	Shed	Off Big Horn and 50 West next to CDL site	Jefferson City	Trib. Binder Lake
-00	LEDANON		LACIERE	Charl	Off 127 exit. From LP44(Elm St) across from Case knife Outlet	Laborer	Trib Coody/- 11-11
	LEBANON BALLAS		LACLEDE ST. LOUIS	Shed Shed	Northeast corner of I-64/40 & Ballas road (Call Ahead)	Lebanon	Trib. Goodwin Hollow
21	BALLAS	5	S1. LOUIS	Snea		Town & Country-MSD	Irib. Deer Creek
22	BELLEFONTAINE	-	ST. LOUIS	Shed	1/2 mile S of 270 off 367. Turn off S367 to R go up hill by CDL site	St. Louis UA	Trib. Maline Creek
22	DELLEFONTAINE	5	31. LUUIS	oned	from 55 take Park Ave or 7th street exit turn east on Park	St. LOUIS UA	TID. IVIAIITIE CFEEK
23	BROADWAY	E	ST. LOUIS CITY	Shed	take it to Broadway go north 2 blocks	St. Louis UA	
	CEDAR HILL		JEFFERSON	Shed	Off of MO 30 on Local Hillsboro Road	St. Louis UA	Trib. Big River
2-7	OLD/IIITILE		OLI I LINGGIA	Oncu	On North Outer Rd, take 109 from I-44, turn left 1 mile	OL LOUIS ON	IIID. DIG TUVOI
25	EUREKA	5	ST. LOUIS	Shed	down on right	Eureka	Flat Creek
					1000 Airport Rd. Take U.S. 61 approximately 0.5 miles		
26	FESTUS	5	JEFFERSON	Shed	south of U.S 67 to Airport Rd.	St. Louis UA	Plattin Creek
27	HAMPTON	5	ST. LOUIS CITY	Shed	HAMPTON	St. Louis UA	River Des Peres
					Near I-55 & Bayless. From I-55 go W on Bayless to		
					Union, left on Union cross I-55 go left on Hoffmeister until		
28	LEMAY	5	ST. LOUIS	Shed	you reach shed	St. Louis UA	Gravois Creek
	NORMANDY		ST. LOUIS	Shed	Southwest corner of I-70 at Bermuda Road	Normandy-MSD	Marlene Creek
	BARRETT STATION	5	ST. LOUIS	Shed	BARRETT STATION	St. Louis UA	
	SPECIAL-MOTORIST ASSIST-						
	CHESTERFIELD		STLOUIS	Shed	CHESTERFIELD		Trib. Creve Coeur Creek
32	ST CHARLES	5	ST. CHARLES	Shed	Old 94 and Muegge Rd. Hwy 94 to Pralle, left on old 94	St. Louis UA	Dry Creek
							L
	SUNSET HILLS		ST. LOUIS	Shed	on Rt 30 between 270 and 141 on Rahning Rd, 1/4 on left		Trib. Meramec River
	WENTZVILLE		ST. CHARLES	Shed	0.75 miles North of Rt. A	St. Louis UA	Trib. Dry Branch Creek
35	BARNHART	5	JEFFERSON	Shed	Barnhart	St. Louis UA	Glaize Creek
00	ODDINGELE D OOMBLEY		ODEENE	0	off Mo 744, .4 mile west of 65, then .2 mile north on	Oifi-ld	Tells Counts Donn Co. St.
	SPRINGFIELD COMPLEX		GREENE		Fairview west side of road	Springfield	Trib. South Dry Sac Rive
	BOLIVAR		POLK	Shed	Rt 32, 1/2 mile East of Rt 13	Boliver	Branch Creek
	CARTHAGE JOPLIN		JASPER JASPER	Shed Shed	Corner of 171 & 96 one mile West of town .8 mile East of Bus 71 off Rt FF	Carthage Joplin	Trib. Spring River Trib. Silver Creek
39	JOFLIN	ь	JASPER	Sileu		Johin	IIID. Sliver Creek
40	NEOSHO	_	NEWTON	Shed	From Jct 60 & 59 Go N on Bus 60 1 mile on left next to Meeks	Neocho	Trib Hickory Crock
	NEOSHO OZARK		NEWTON	Shed		Neosho Springfield	Trib. Hickory Creek
	STRAFFORD INMATE LOT		CHRISTIAN	Shed	Rt F exit off 65, East to to 2nd stoplight, right 300 yards Strafford	Springfield	Trib. Elk Valley Pearson Creek
42	STRAFFORD INWATE LUT	ь	GREENE	Sileu	412 West to Rt O, right on O, 1 mile on right (white	Springfield	rearson Creek
42	KENNETT	7	DUNKLIN	Shed		Kennett	Ragland Slough
43	KENNETT	/	DOINCLIN	SHEU	fence)	Vettien	Trib. Black River and Trib
44	POPLAR BLUFF	7	BUTLER	Shed	Outer road of US 60 @ North end of Poplar Bluff	Poplar Bluff	Pike Creek
	I OI D III DEOI I	'	DOILLIN	Oileu	I-55 S to exit 67, left, East on E Malone 1.5 miles, N side	i opiai Diuli	I INC OTECK
			SCOTT	Shed	Edwards	Sikeston	

Table 1: MoDOT facilities within the TS4 coverage area that have operations activities and are required to have a FRCP.