

Northwest District Flooding & Recovery Update

Chris Redline, Northwest District Engineer Statewide Planning Partner Meeting Missouri Department of Transportation January 23, 2020

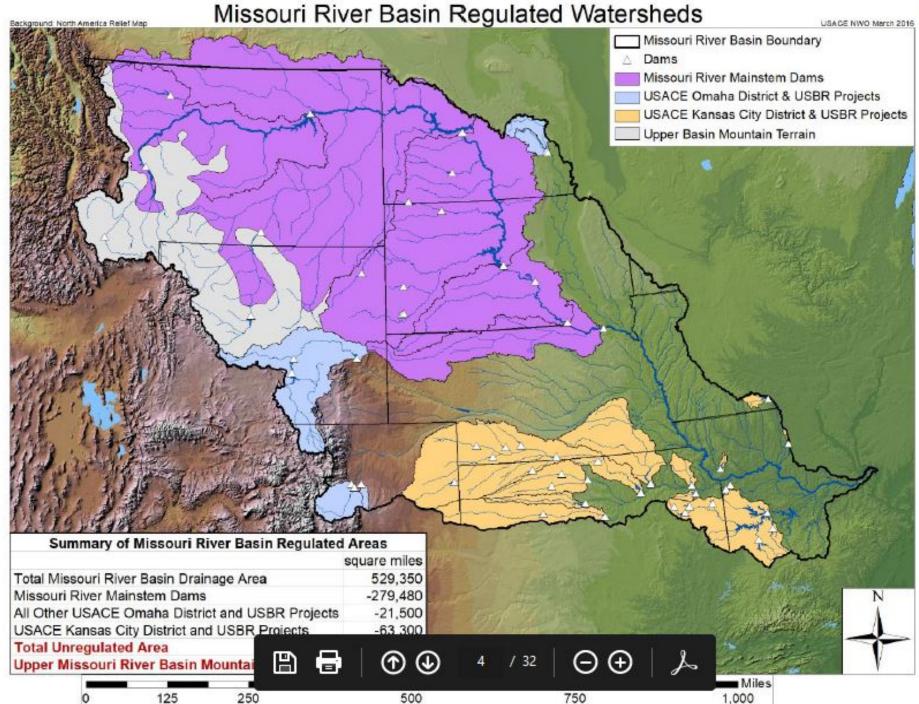


Presentation Outline

- Setting the Stage
- The Flood
- Response
- Ongoing Recovery.....
- Economic Transportation Impact
- Later this year?

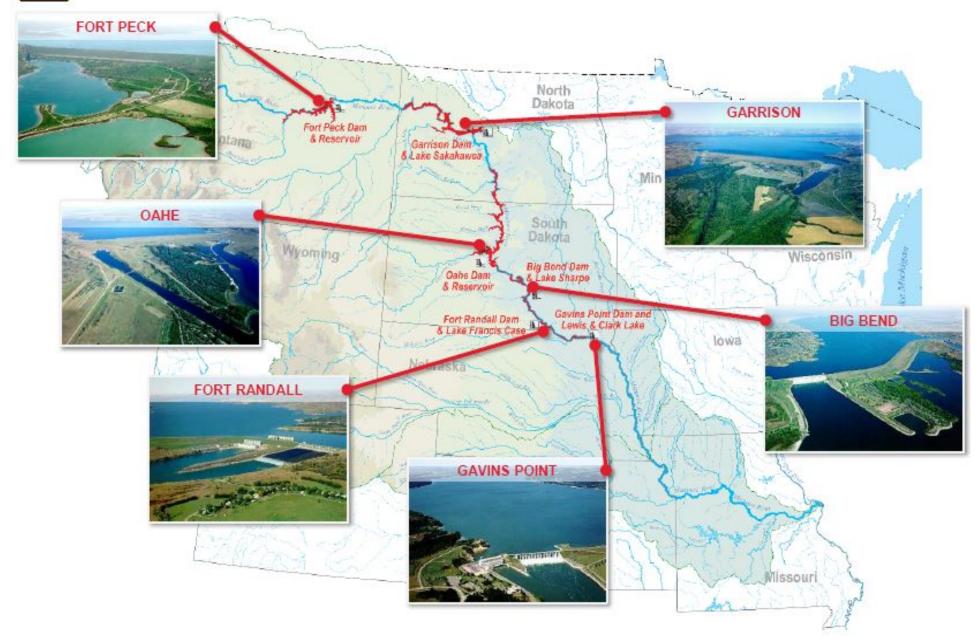


Setting the Stage



MISSOURI RIVER MAINSTEM RESERVOIR SYSTEM








Lincoln's temperatures dip to lowest in 25 years because of polar vortex


Grace Gorenflo Feb. 1, 2019



Latest News

- REVIEW: 'Queen & S culturally relevant o
- Week Four Big Ten
- Student uses Capston
 statement on minor

Trending Stories



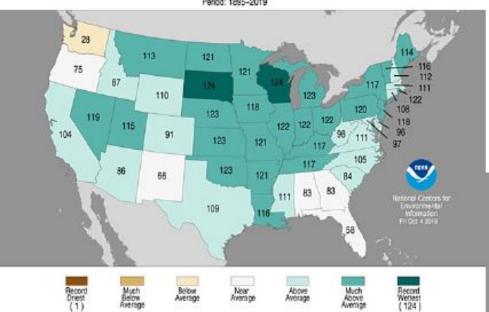




Last 12 months

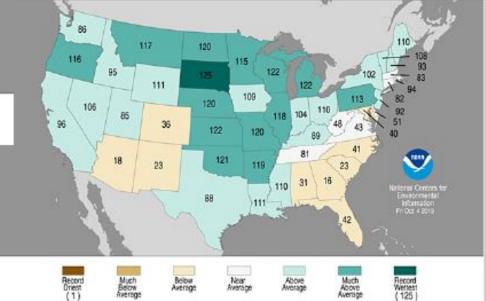
Statewide Precipitation Ranks

October 2018-September 2019 Period: 1895-2019



Last 6 months

Statewide Precipitation Ranks
April-September 2019
Period: 1895-2019



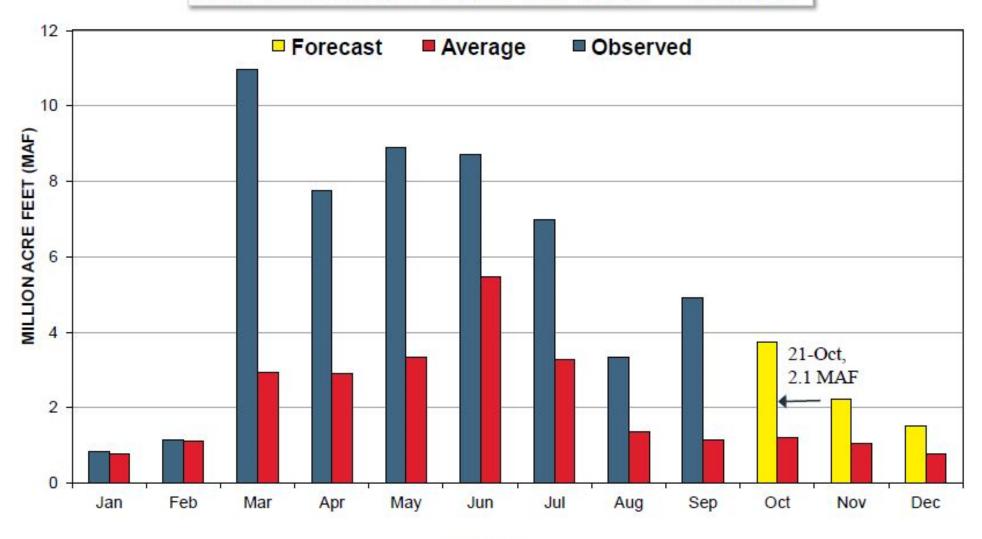
Source: NOAA National Centers for Environmental Information



MONTHLY RUNOFF ABOVE SIOUX CITY, IA



2019 CALENDAR YEAR FORECAST - 61.0 MAF



RUNOFF COMPONENTS

PLAINS SNOWPACK

MOUNTAIN SNOWPACK

RAINFALL



2019 FORECAST* = 61.0** MILLION ACRE FEET (MAF)

*OCTOBER 1 FORECAST – AVERAGE ANNUAL RUNOFF IS 25.3 MAF

**IF REALIZED, THE 2019 RUNOFF WOULD BE THE HIGHEST IN 121 YEARS OF RECORD-KEEPING, TYING THE RECORD RUNOFF OBSERVED IN 2011



The Flood



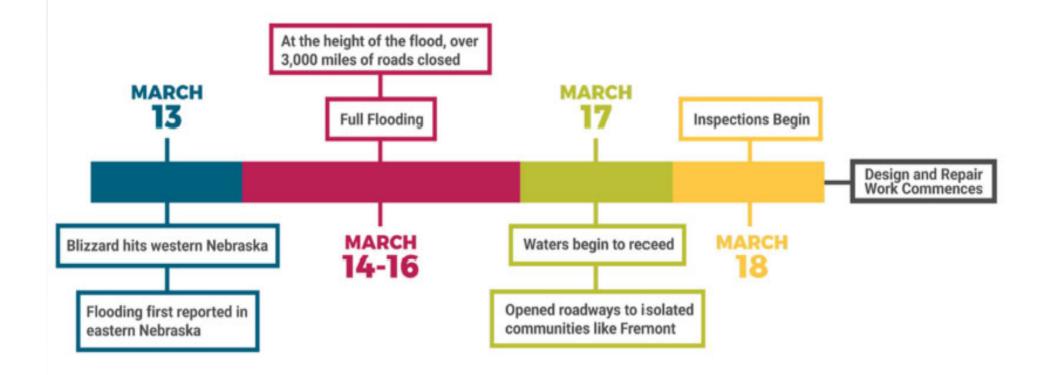








Timeline of Events





Missouri Major Highway Closures

-I-29 75 Days

US136 (Brownville)217 Days

US159 (Rulo) 224 Days

US59 (Atchison)115 Days

US65 (Waverly)170 Days

MO41 (Miami)50 Days




Not the 'Normal' Flood

Route 136, Atchison County



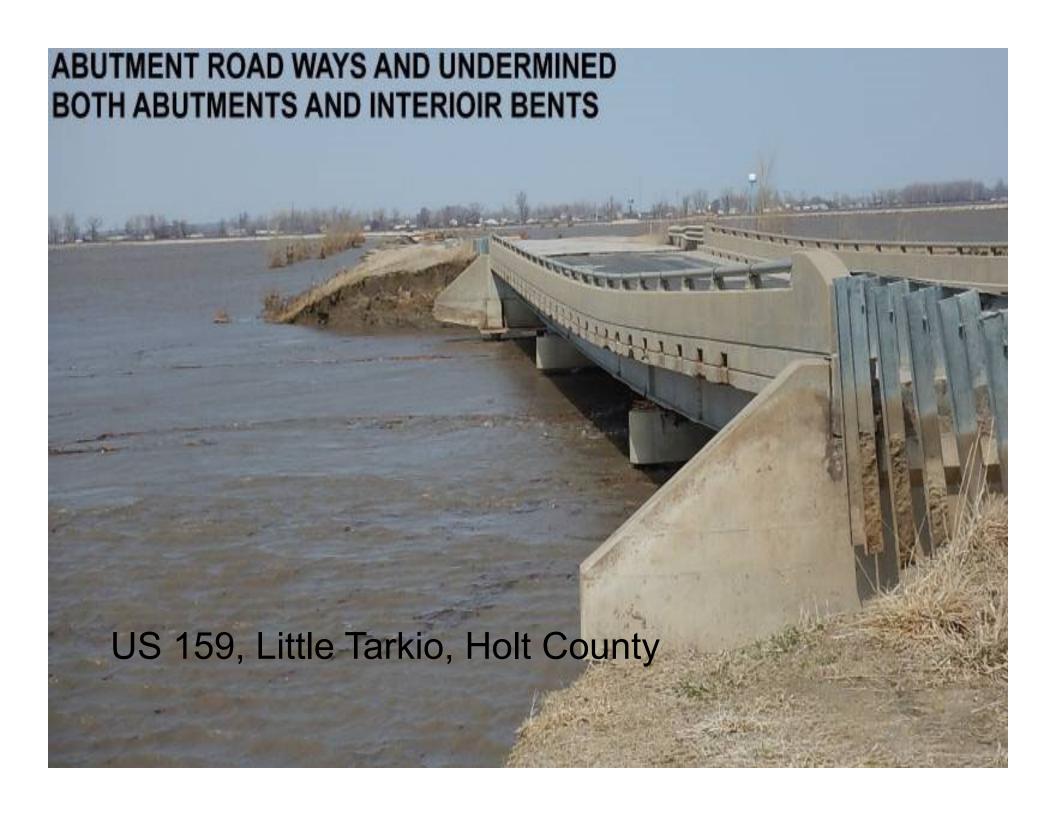



























Response





Maintenance: First Line of Defense





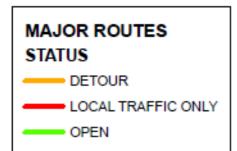


I-29 Decision Making Process

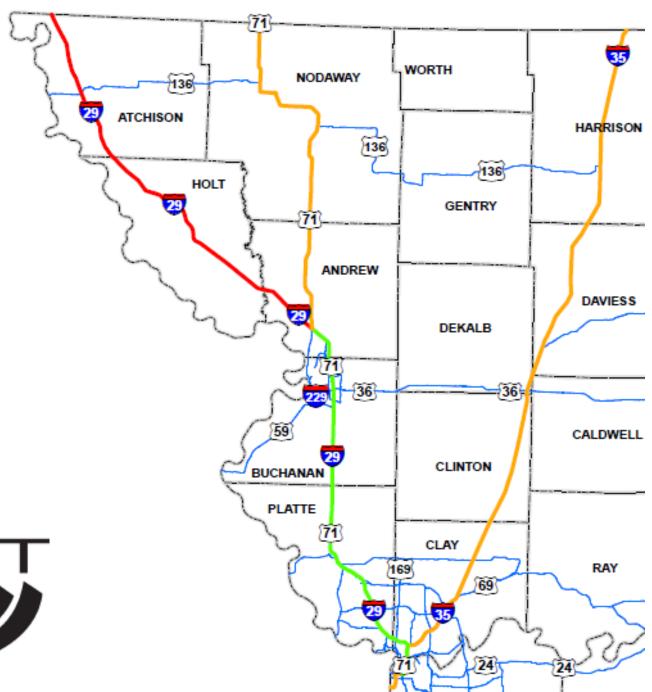
- 2011 Experience
- Consulted with MSHP and Local Law Enforcement
- Collaboration with Iowa DOT

I-29 DETOURS







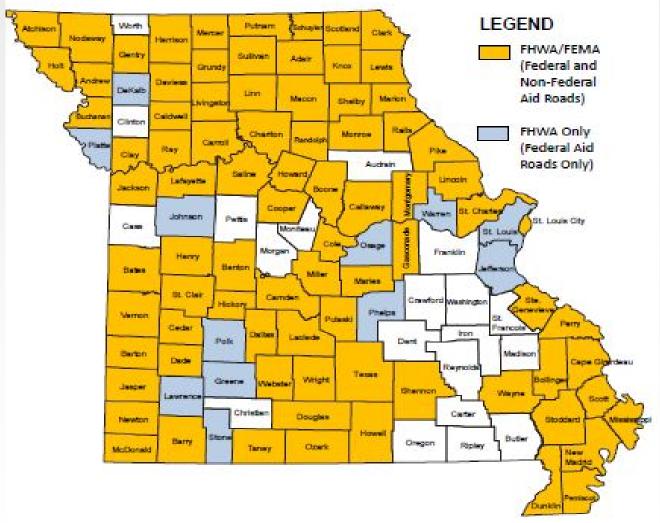




Ongoing Recovery.....

FEMA-DR-4451 FHWA MO-19-02 April 29 – July 5, 2019







Northwest Missouri Recovery

MoDOT Maintenance Repairs

Contracted Repairs



NW Estimated Repair Costs

Awarded Projects - \$14,682,000

Upcoming Projects – \$19,110,000

Operations Cost - \$2,400,000

Grand Total - \$36,192,000









Unknowns

- Matching Funds
- Economic Development Administration Grants
- FEMA
- FHWA resiliency
- Levee Setbacks





Economic Transportation Impact



I-29 Closure Costs – 75 Days

Detour and Delay costs = \$656,000 per day

Total impact = \$49,200,000 to drivers





US136 Closure Costs – 217 Days

With Iowa 2 closed = \$427,000 per day

With Iowa 2 open = \$137,000 per day





Other Modes Impacted

-Rail - \$40,500,000

Air - \$16,500,000

Ports - \$180,000,000









Later This Year?



- Above average releases this winter to evacuate stored flood waters.
- All designate flood storage will be available to start the 2020 runoff season
- Corps of Engineers is estimating 2020 to have been the 9th highest spring runoff in history.
- Snowpack melt will likely be on very wet soils
- Many levees have not been repaired



Don't Drive Around Barricades!





Thank You!