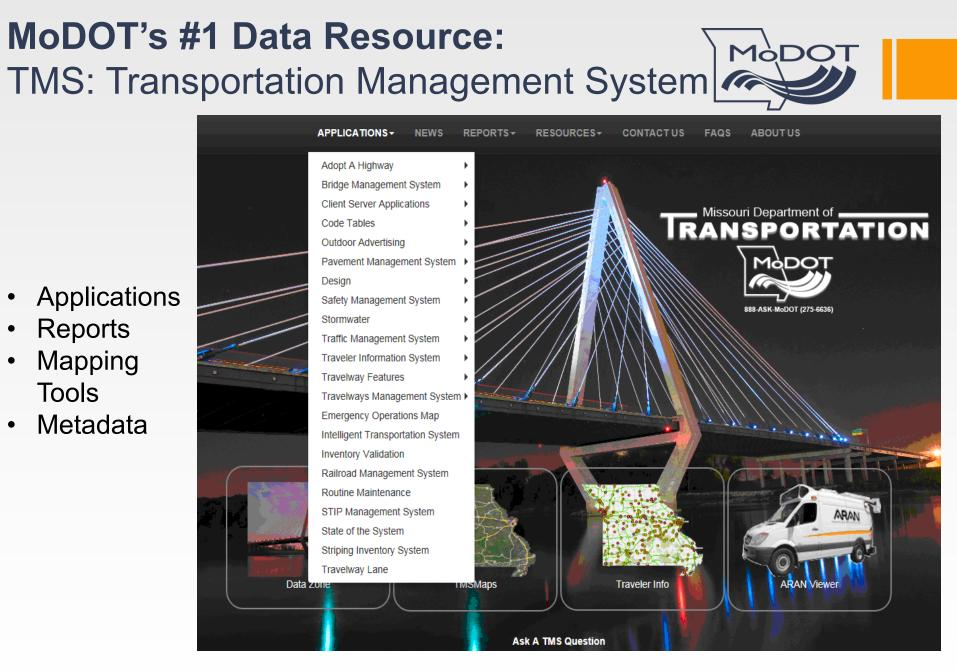


Leveraging MoDOT Data Resources

Myrna Tucker, MoDOT TMS Administrator Darrell Knierim, Senior Transportation Planner Statewide Planning Partner Meeting February 8, 2019

MoDOT's #1 Data Resource: TMS: Transportation Management System

- APPLICATIONS-NEWS **REPORTS**-**RESOURCES**-CONTACTUS FAQS ABOUTUS Missouri Department of òрот 888-ASK-MoDOT (275-6636 ARAN Viev Data Zone TMSMaps Traveler Info Ask A TMS Question
- Applications
- Reports
- Mapping Tools
- Metadata





Crash Data

- 2017 crashes finalized Nov. 1, 2018
- Paper reports May 2018
- Electronic reports October 2018



Crash Data

- 315 out of 600 agencies reporting electronically
- Large agencies still reporting by • paper
 - KCPD Lee's Summit ○ St. Louis City
 ○ St. Peters



Crash Data

- Crashes processed by MSHP show up in TMS the next day
- 2019 crash reports in TMS





"And should there be a sudden loss of consciousness during this meeting, oxygen masks will drop from the ceiling."



TMS Annual Data Freeze

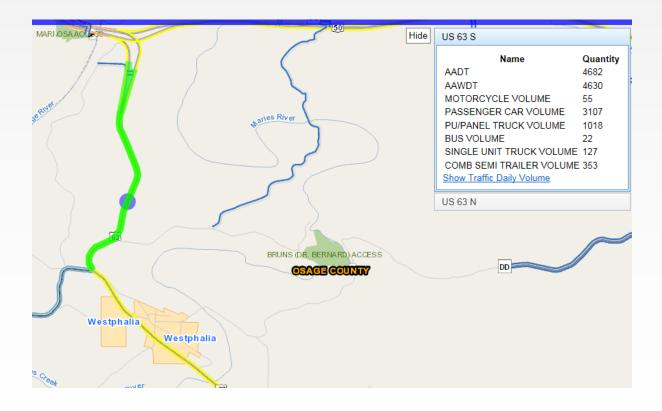
 Finalize all 2018 roadway, traffic and pavement data for official reporting

What does this mean to our partners?



Traffic Data

2018 AADT will be available





Mileage

2018 mileage and VMT will be available

All Systems VMT	- Home - Help					
My Layouts	Save Layout	Export to Excel	Summary	Туре	Sum	
Caution! This grid has fields tha	t are filtered. Those fields	are: YEAR = 2017				
Filter Area			Column Are			
YEAR		ଟ୍	FUNCTIONAL	CLASS		
		Ŷ				
2016		Ŷ				
√ 2017		Ŷ	~			
		∑ Data Area				
		▲ Ÿ		VMT		
OK Cancel						

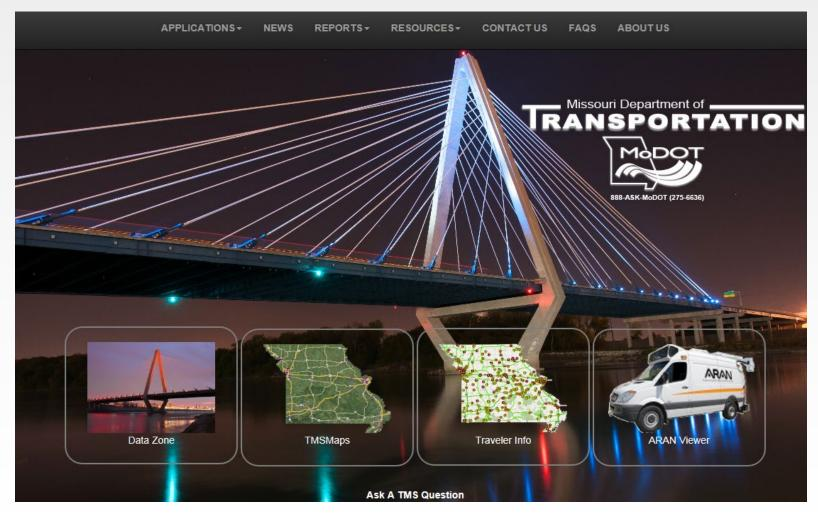


TMS route updates (quarterly)

- Update TMS line work to include new construction
- General corrections for missing roads, spelling errors, etc.

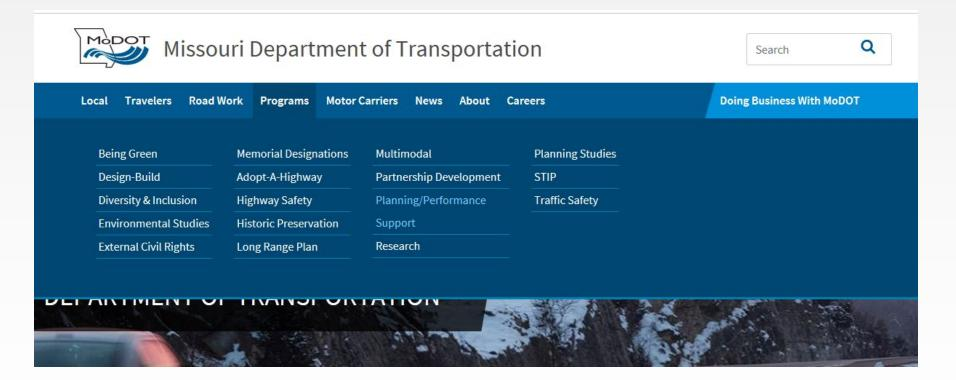


MoDOT Network (Virtual Machine)





Website available to external customers https://www.modot.org/





Website available to external customers https://www.modot.org/

PLANNING AND PERFORMANCE SUPPORT

EXPLORE THIS TOPIC

Home

Long-Range Transportation Plan

Statewide Transportation Improvement Program

 Metropolitan Planning Organizations

List of Missouri MPOs

Regional Planning Commissions

Planning and Performance Support

MODOT'S PLANNING AND PERFORMANCE SUPPORT

MoDOT maintains two primary planning documents: a five-year statewide transportation improvement plan and a 20-year long-range transportation plan. The STIP focuses on the next five years of transportation construction across the state, while the Long-Range Transportation Plan takes a broader look at transportation needs for all modes of transportation and sets the direction for the annual STIP updates.

MoDOT's Current Statewide Transportation Improvement Program

MoDOT's Current Long-Range Transportation Plan

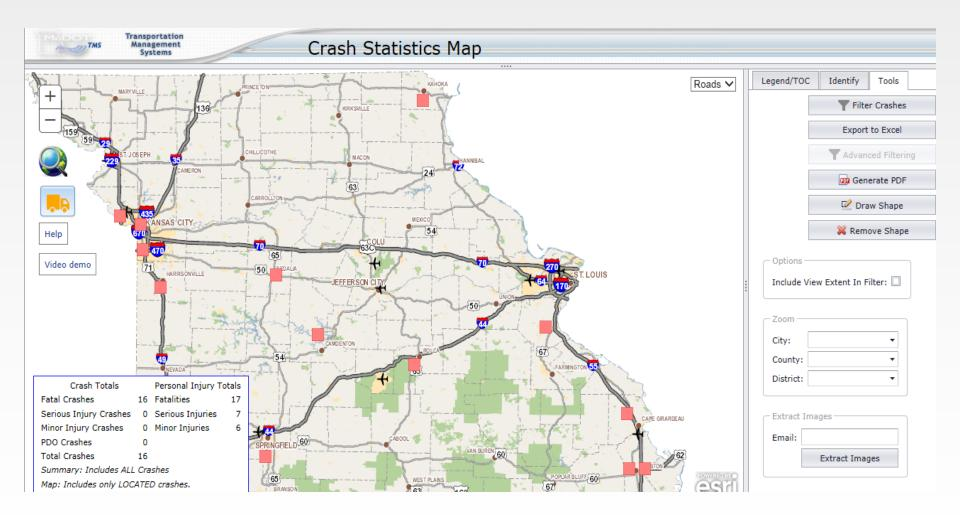
MoDOT's Datazone





Crash Statistics Map

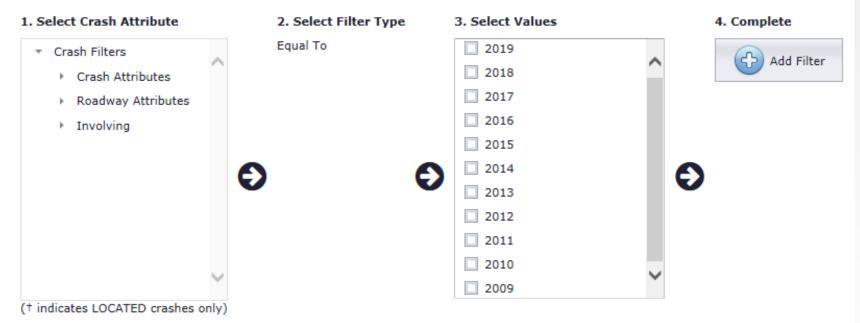






Crash Statistics Map

Crash Filter

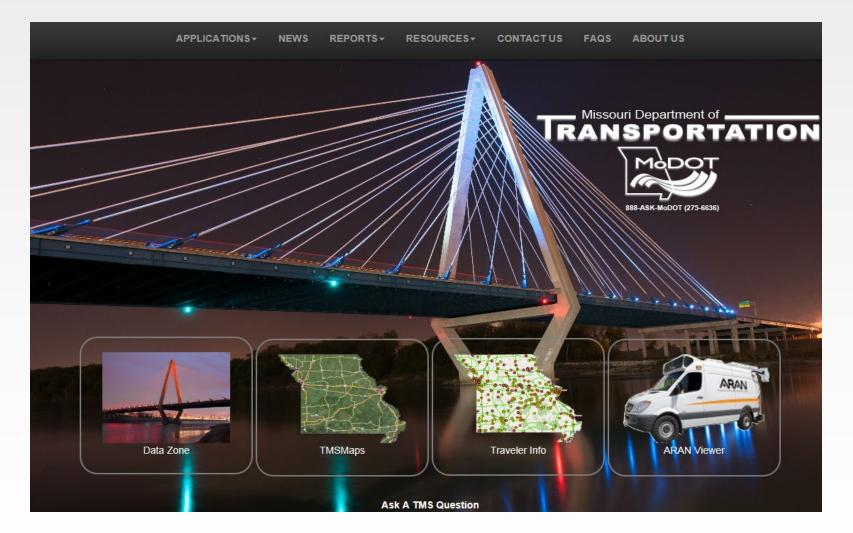


When you select a filter, information about the filter will appear in this area.

Filters Severity Equals 'FATAL' 🗰 Year Equals '2019' 🛱

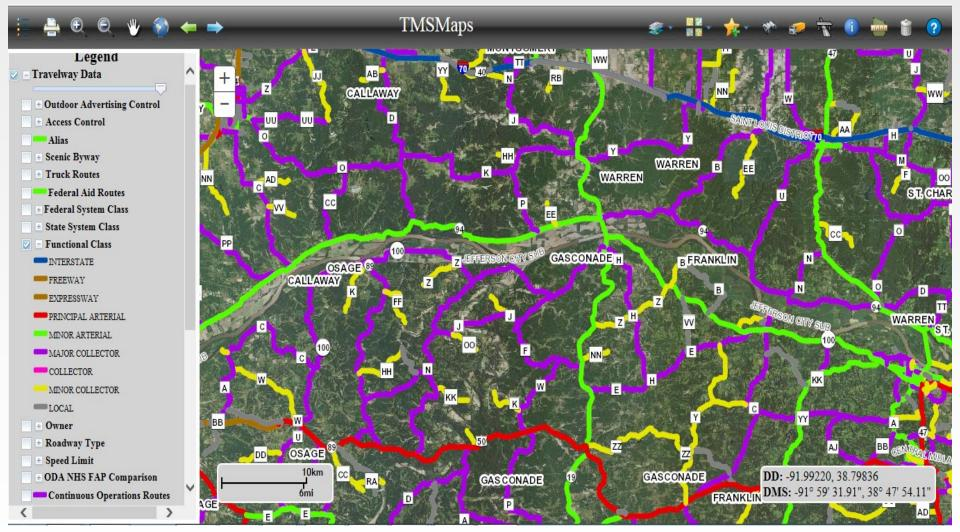
TMSMaps





TMSMaps





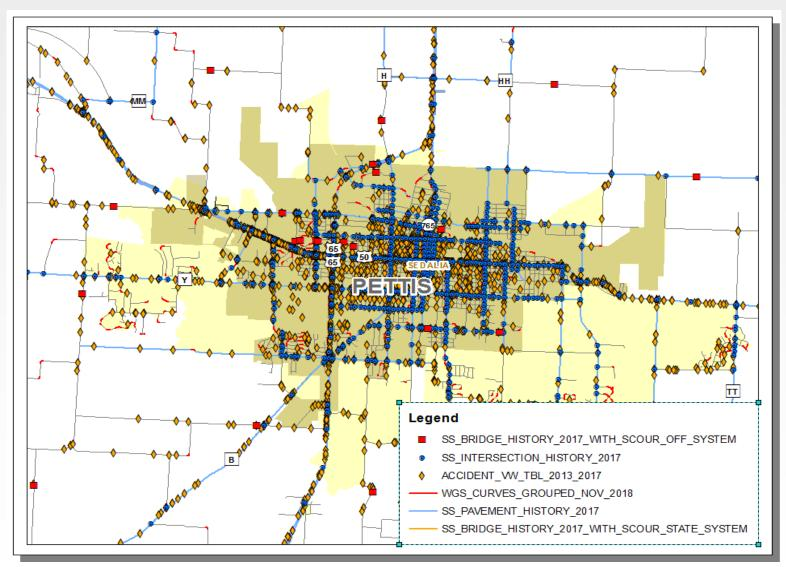




Crash Statistics Map

TMSMaps

What's included in the annual transportation data?



Access to TMS



- TMS DataZone Website:
 - Available to external customers: <u>http://datazone.modot.org/</u>
- Safety Data Access:
 - Contact Mike Henderson or Eva Voss, MoDOT Transportation Planning





MoDOT Transportation Planning:

Myrna Tucker myrna.tucker@modot.mo.gov

Darrell Knierim darrell.knierim@modot.mo.gov