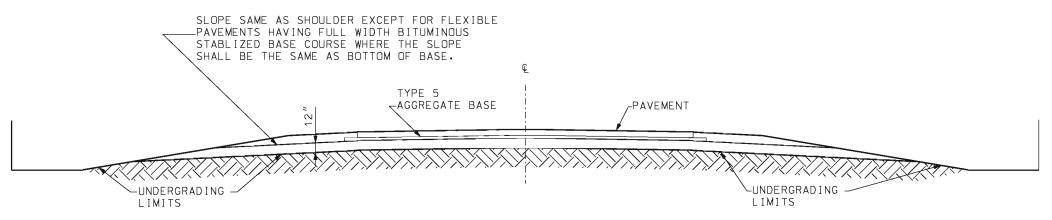
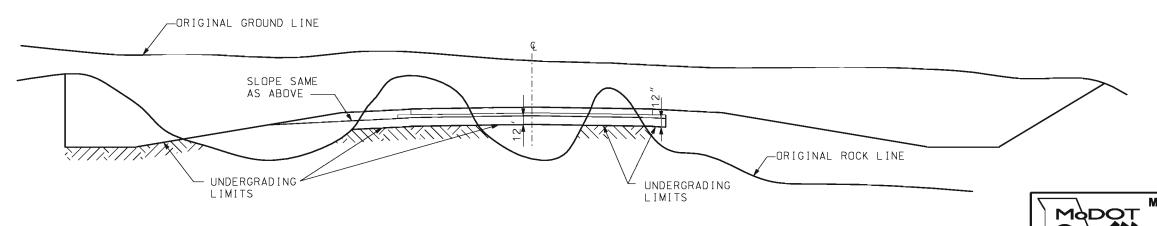


### IN ROCK OVER ENTIRE WIDTH OF ROADBED WITH 18" ROCK BASE



# IN ROCK OVER ENTIRE WIDTH OF ROADBED WITH TYPE 5 AGGREGATE BASE



# IN ROCK OVER PARTIAL WIDTH OF ROADBED

#### **MISSOURI HIGHWAYS AND TRANSPORTATION** COMMISSION

105 WEST CAPITOL JEFFERSON CITY, MO 65102 1-888-ASK-MODOT (1-888-275-6636)



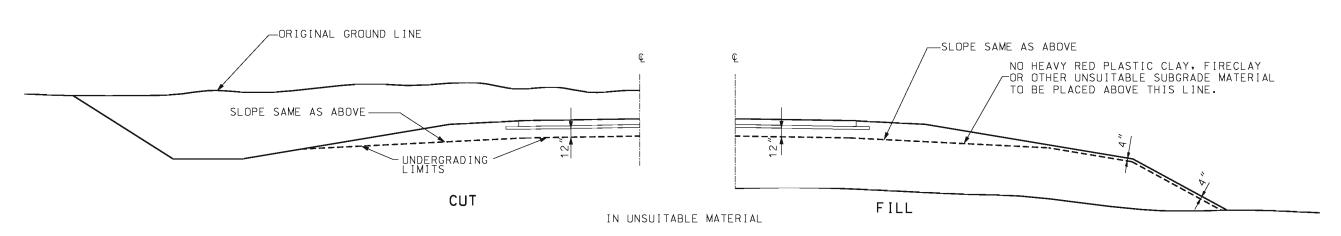
# UNDERGRADING

TYPICAL DETAILS

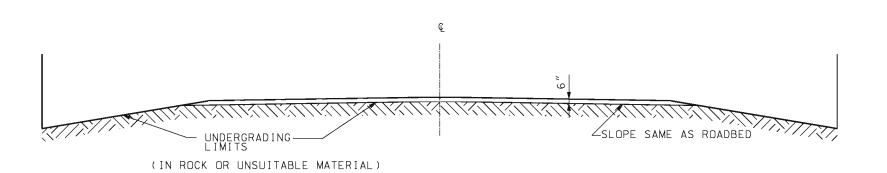
DATE EFFECTIVE: 01/01/2004 DATE PREPARED:

203.02F

SHEET NO. 1 OF 2



# UNDERGRADING LIMITS (FLEXIBLE OR RIGID PAVEMENTS)



#### UNDERGRADING LIMITS

(EARTH OR AGGREGATE TYPE SURFACE)

GENERAL NOTES:

