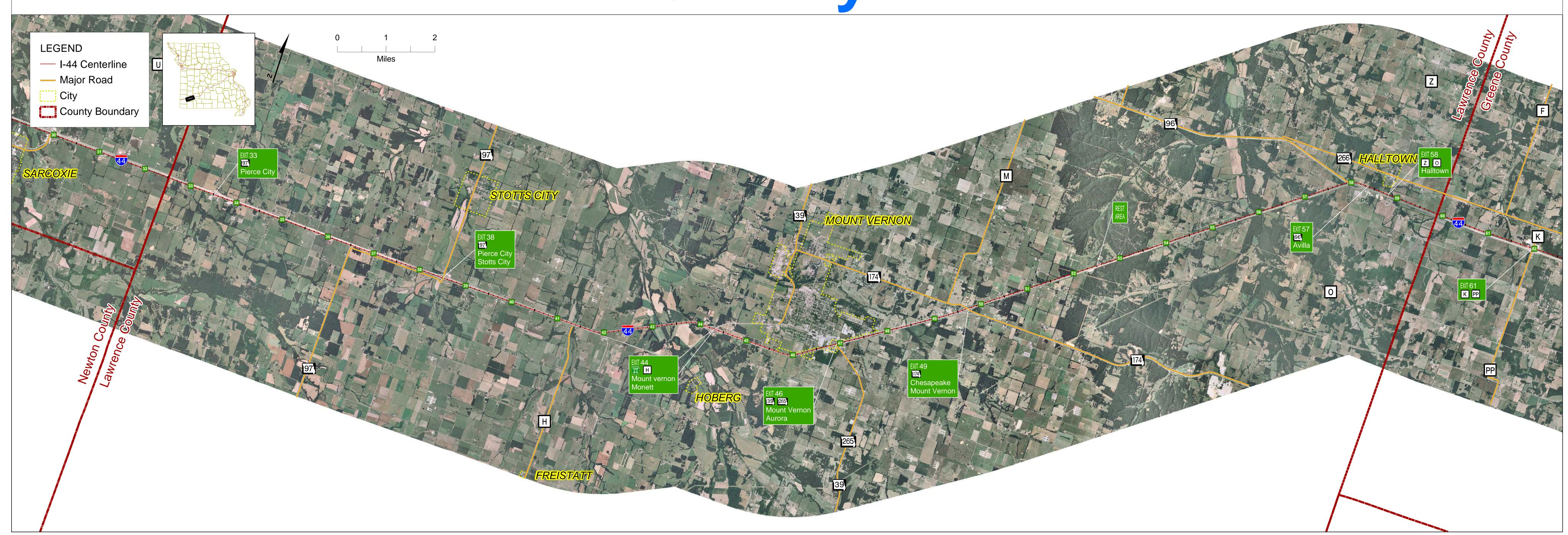
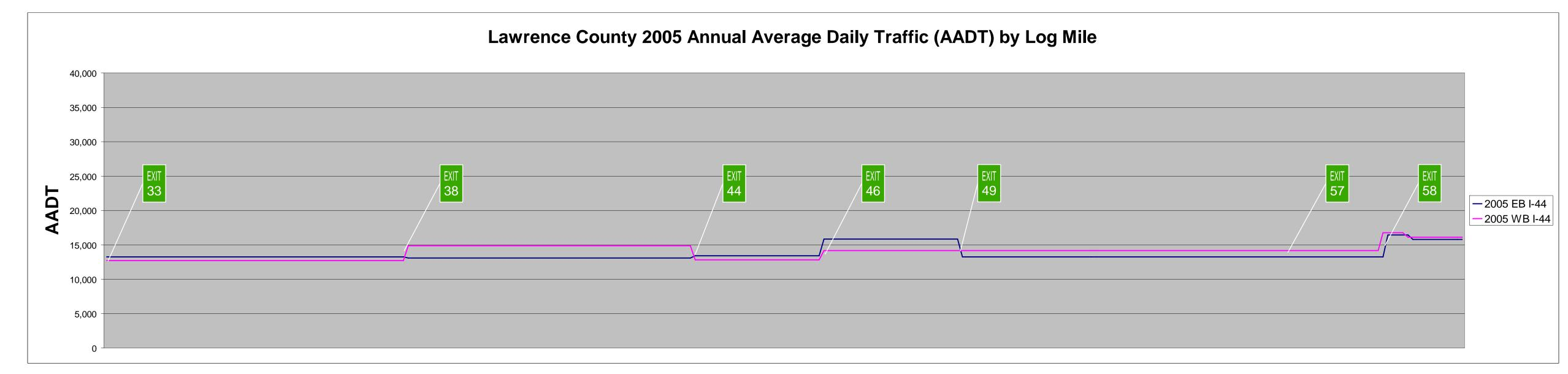
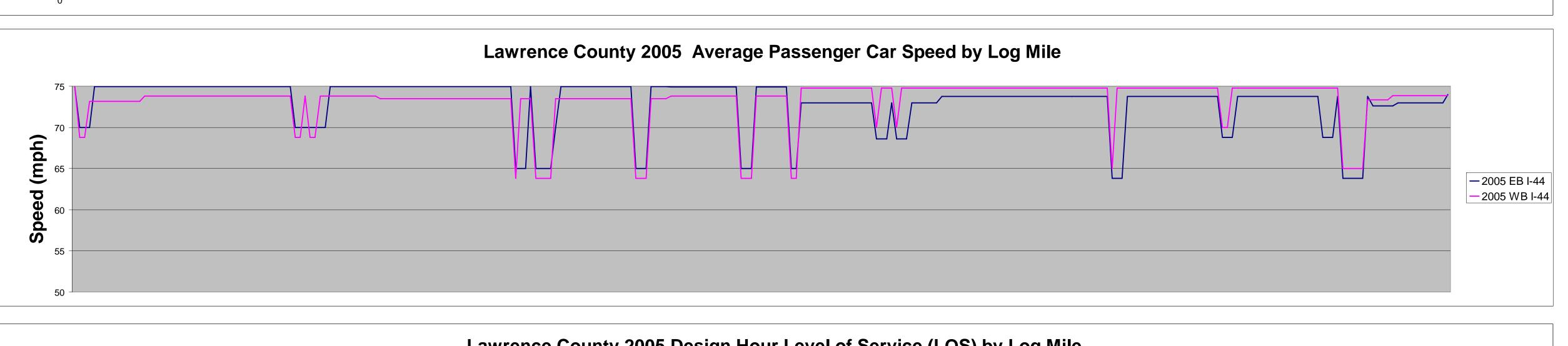
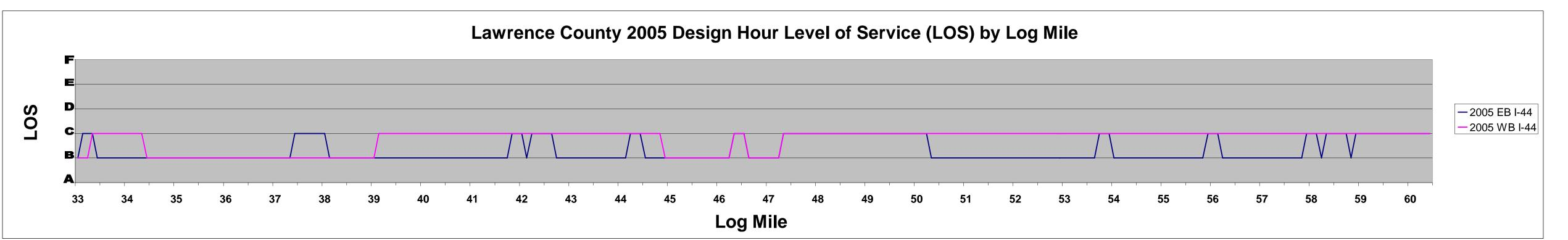
Lawrence County Traffic Data









2005 Analysis

Between Joplin and Springfield

Operations are generally good to fair, with all sections operating at level of service B or C. Commercial vehicles make up 28% of the total traffic in the westbound direction.

Quality of Operations	Level of Service	Evaluation Thresholds
Good	LOS A, LOS B	Suitable for rural
		Suitable for urban
Fair	LOS C	Suitable for rural
		Suitable for urban
Somewhat Congested	LOS D	Not desirable for rural
		Suitable for urban
Congested	LOS E	Not desirable for rural
		Not desirable for urban
Poor	LOS F	Not desirable for rural
		Not desirable for urban

Please see Level of Service board for definitions of LOS A, B, C, D, E, and F.



