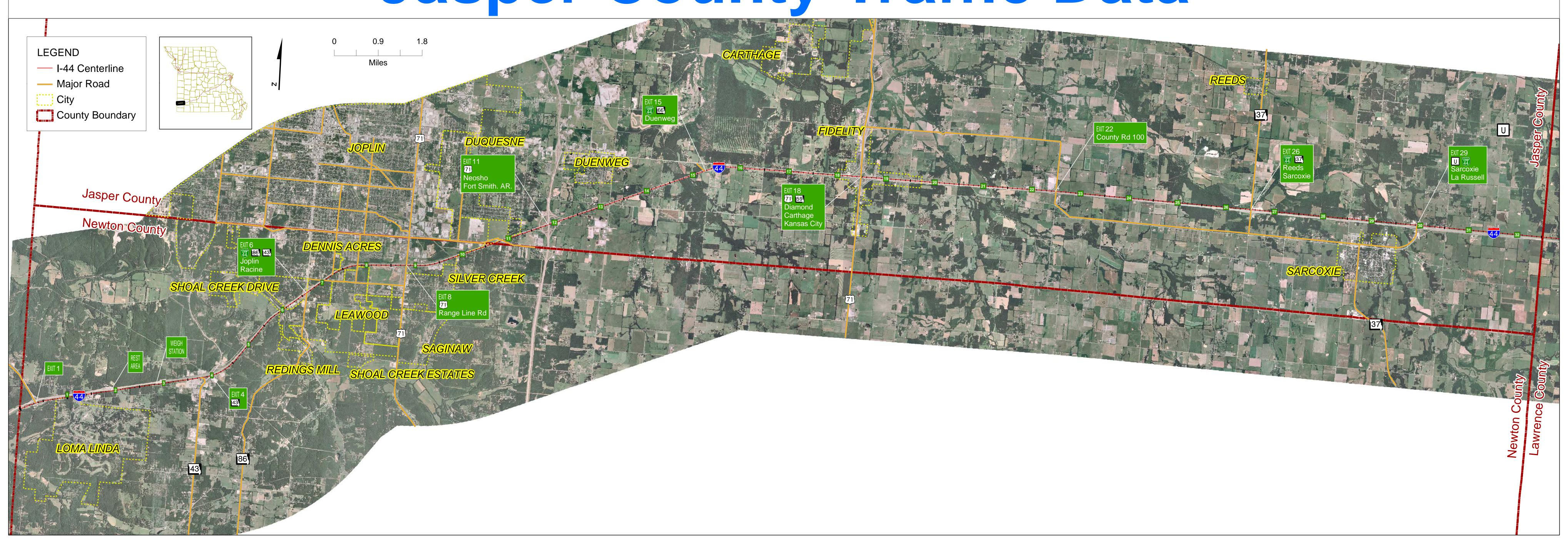
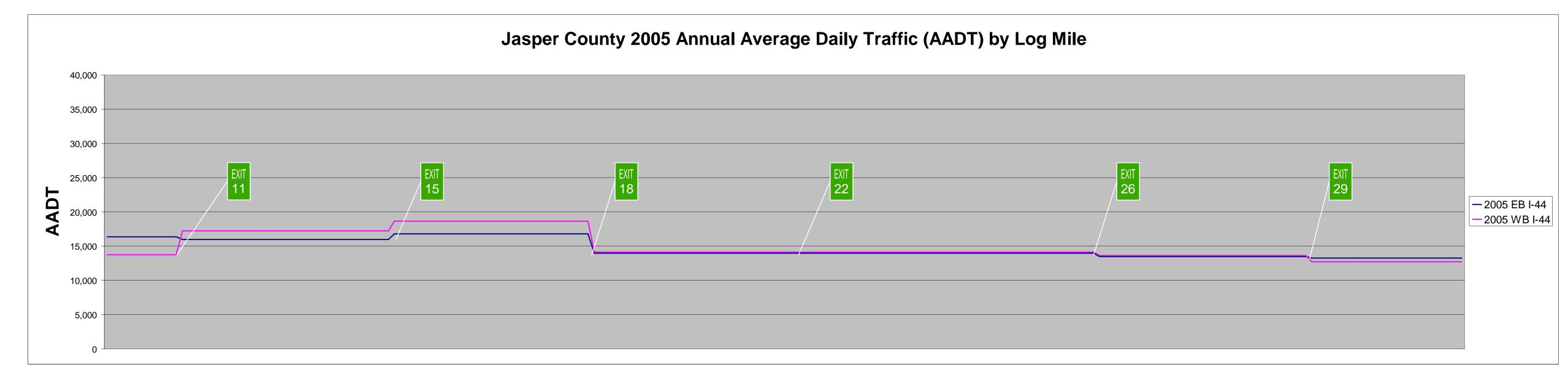

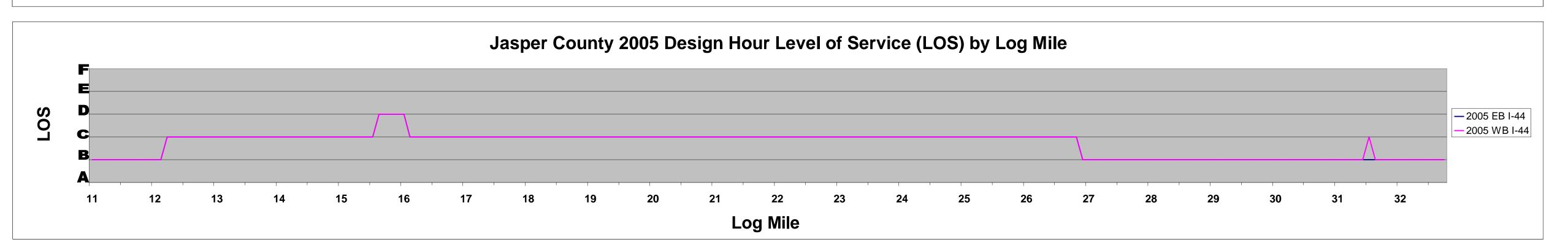
Jasper County Traffic Data









2005 Analysis

Through Joplin

Operations are generally good, with all sections operating at level of service B. Commercial vehicles make up 29% of the total traffic eastbound and 30% of the total traffic westbound.

Between Joplin and Springfield

Operations are generally good to fair, with most sections operating at level of service B or C. There is one section with a horizontal curve that was analyzed with a lower speed which resulted in level of service D. Commercial vehicles make up 28%-29% of the total traffic in the eastbound direction and 26%-30% of the total traffic in the westbound direction.

Quality of Operations	Level of Service	Evaluation Thresholds
Good	LOS A, LOS B	Suitable for rural
		Suitable for urban
Fair	LOS C	Suitable for rural
		Suitable for urban
Somewhat Congested	LOS D	Not desirable for rural
		Suitable for urban
Congested	LOS E	Not desirable for rural
		Not desirable for urban
Poor	LOS F	Not desirable for rural
		Not desirable for urban

Please see Level of Service board for definitions of LOS A, B, C, D, E, and F.



