



Route 141 and I-44 Design-Build Project Update

Community Information Group (CIG)

February 1, 2018



Project Area









- 1. Deliver the project within the program budget of \$25 million.
- 2. Maximize mobility on Route 141 and improve efficiency at the I-44 interchange and Vance Road intersection.
- 3. Deliver the project in a manner which demonstrates the importance of safety.
- 4. Provide a quality project resulting in a long-lasting transportation facility that minimizes future maintenance.
- 5. Deliver the project using a diverse workforce.
- 6. Complete the project by July 15, 2018.





- Maximize mobility and roadway improvements on Route 141 corridor
- Mitigate congestion and reduce delay at Vance Rd intersection
- Upgrade Route 141 and I-44 interchange
- Provide a design that reduces crashes
- Improve drainage





- "Off-line" construction
 - -Most work off of 141 and I-44
 - Commitments to off-peak temporary closures for impacts
- North Outer Rd connections with 141 closed
 - Detours required to access North Outer Rd
- Vance Rd Intersection
 - Summer of 2017 completion
- July 15, 2018 completion











Vance & Marshall Intersections

















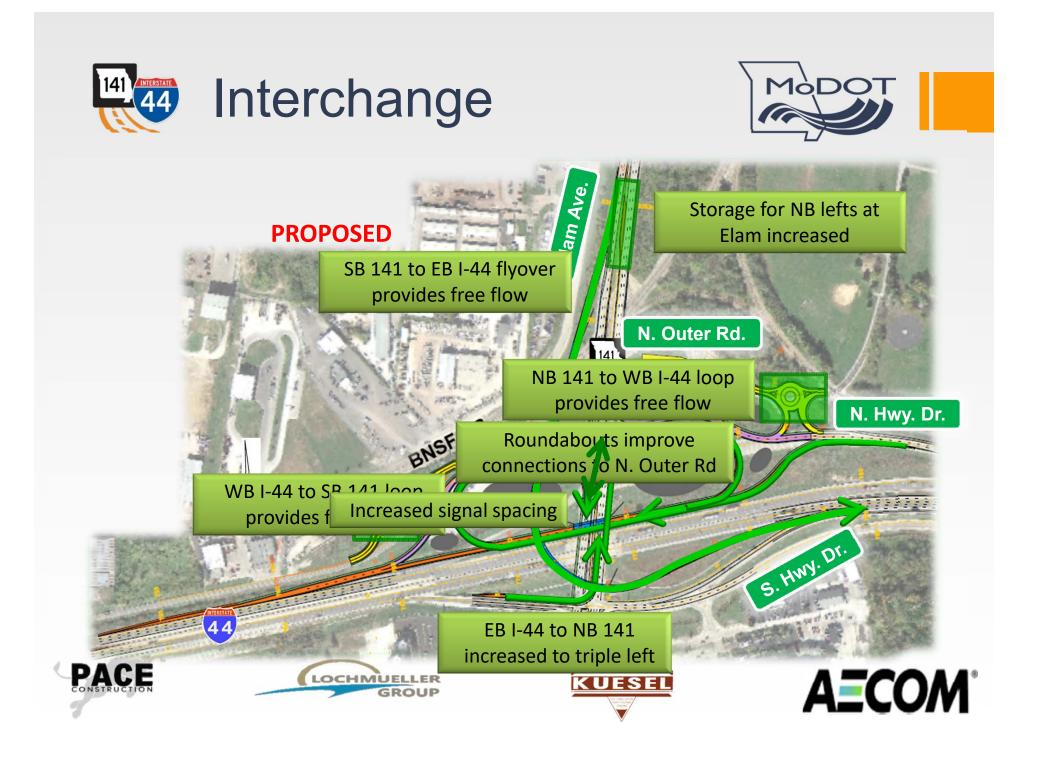


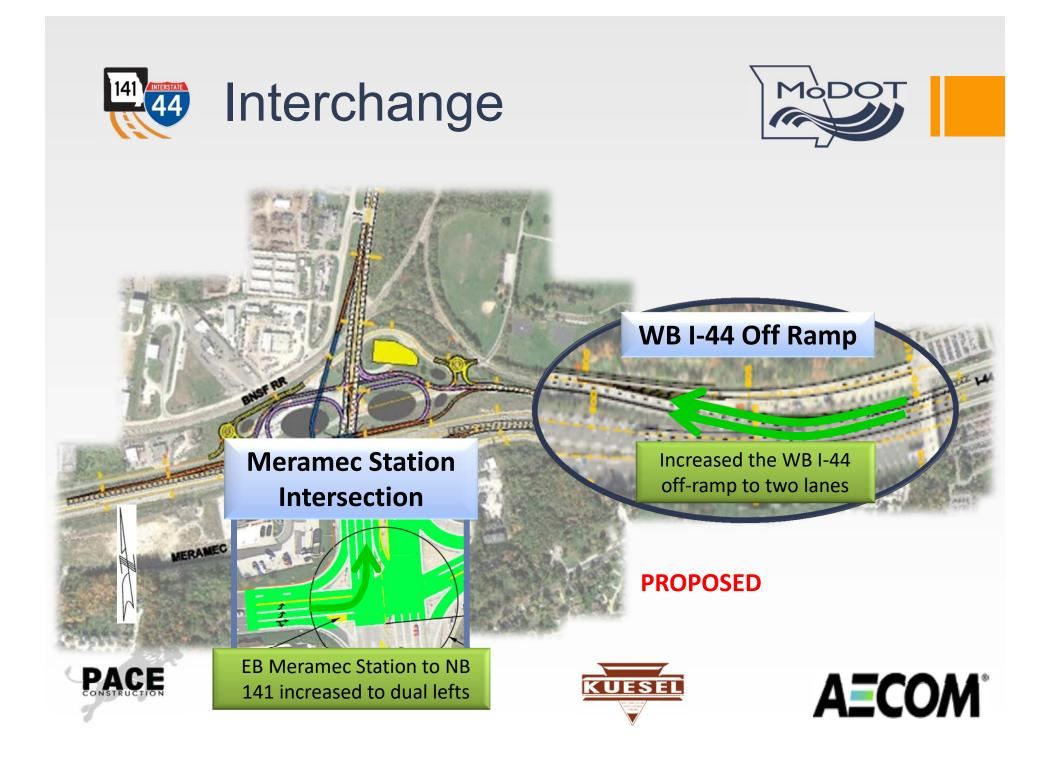


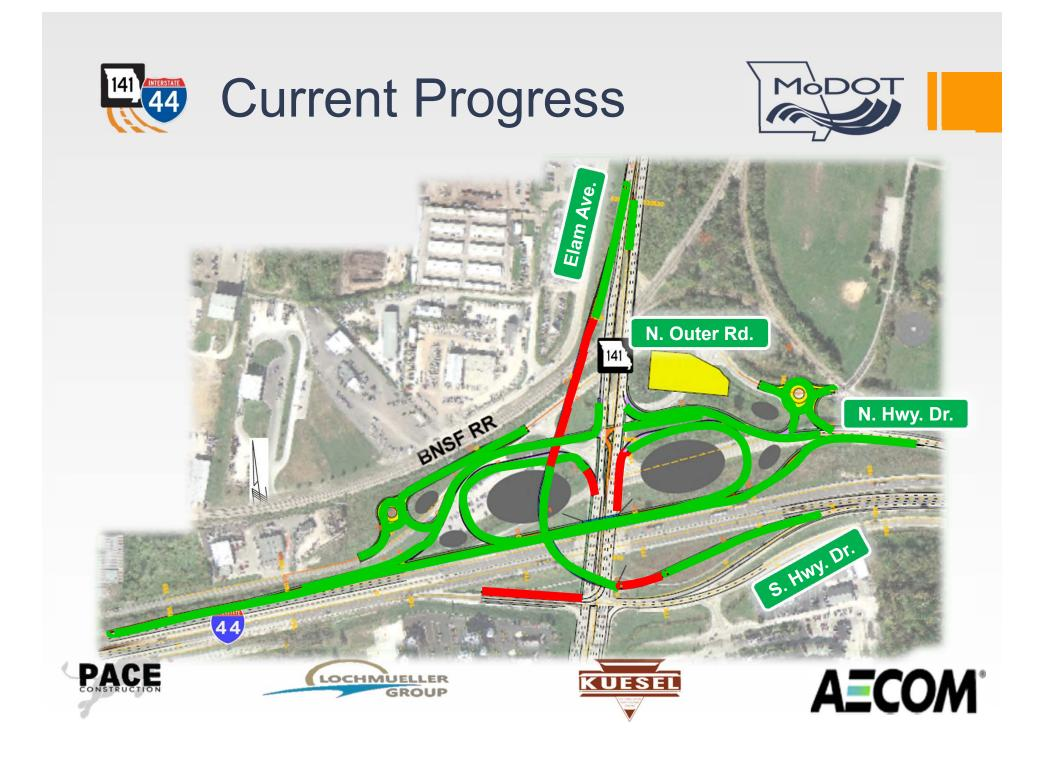





































































































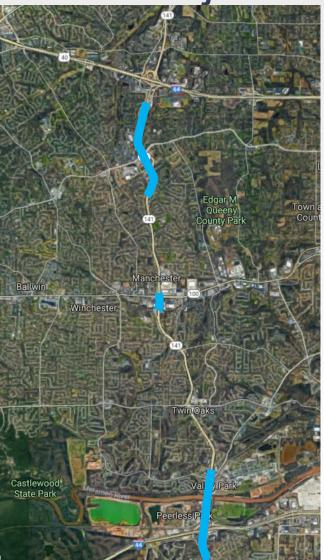






Upcoming Rte. 141 Projects



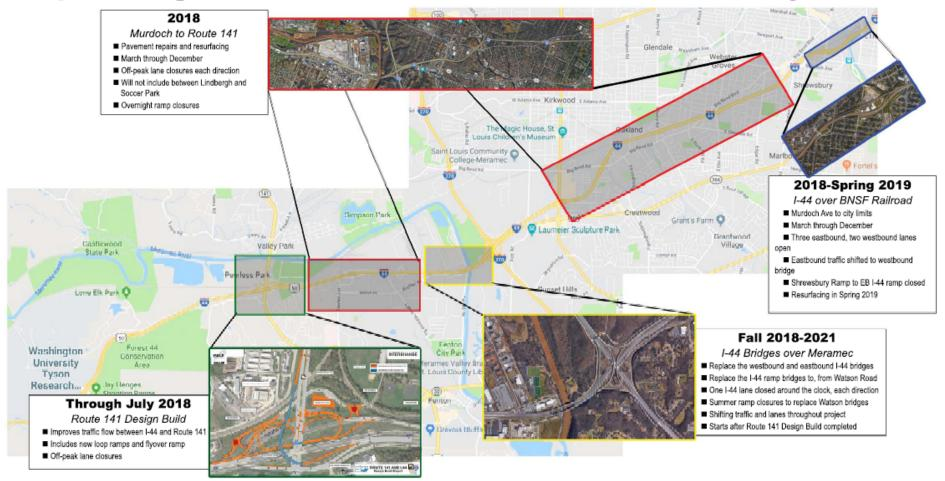


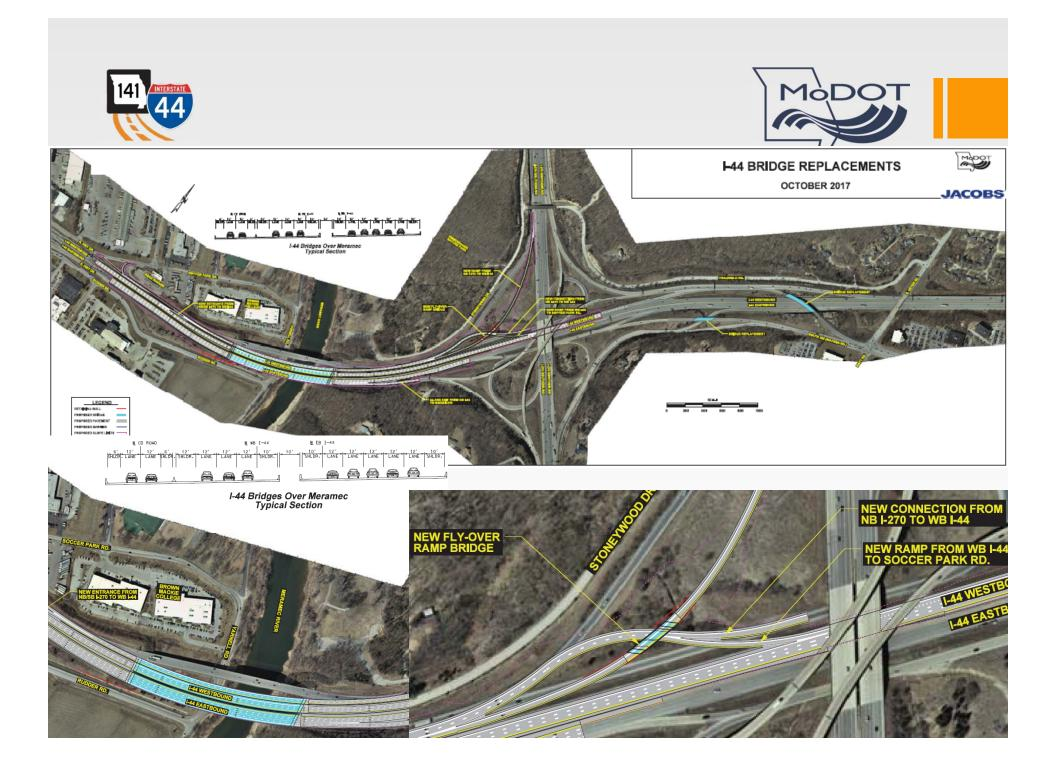
- Pavement repairs and asphalt overlay from south of South Outer Forty to north of Milldale
- Epoxy overlay on the bridges over Manchester Road and Grand Glaize Creek
- Pavement repairs and asphalt overlay from north of Vance to north of Meramec Station Road/River Valley Drive
- Epoxy overlay and joint replacements on the bridges over the Meramec River
- Epoxy overly on the bridges over BNSF RR/North Outer Road





Upcoming construction on I-44 in St. Louis County









Route 141 at Vance Looking North – PM Peak





Forest Ave at Route 141 Looking West – PM Peak





Route 141 Looking South AM Peak





Eastbound I-44 Offramp Looking Northwest – AM Peak





Crash History in Project Limits 2010 to 2014

Roadway	Total Crashes	Rear End Crashes*
Route 141	923	645
1-44	296	123

* Included in total crash number